* For Fiscal Year 01/01/2017 to 12/31/2017

* Warrant Date 01/01/2017

Bill No. Sequence No.

24.70

000001 1

Page No. 1 of 1

MAKE CHECKS PAYABLE TO:

Freedom Tax Collector 1188 Eagle Street POB 89 Sandusky, NY 14133

716-492-0961 ext 1

TO PAY IN PERSON

1188 Eagle St Mon 9:00AM-1PM Wed noon-3PM (Jan only) Thurs 12-3PM (Jan only) & 6-8 Fri 9:00AM-1PM

Sat 9:00AM - Noon

11099 Bixby Hill, LLC 11939 Route 98 S Arcade, NY 14009

SWIS S/B/L ADDRESS & LEGAL DESCRIPTION & CK DIGIT

13.002-1-24.10 044200

Address: Co Rd 73 Town of: Freedom

Yorkshire/pioneer School:

NYS Tax & Finance School District Code:

24,800

100.00

24,800

322 - Rural vac>10 Roll Sect. 1

Parcel Acreage:

Account No.

Bank Code

Estimated State Aid:

CNTY 21,300,484

TOWN 92,000

PROPERTY TAXPAYER'S BILL OF RIGHTS

The Total Assessed Value of this property is:

The Uniform Percentage of Value used to establish assessments in your municipality was: The assessor estimates the Full Market Value of this property as of July 1, 2015 was:

If you feel your assessment is too high, you have the right to seek a reduction in the future. For further information, please talk to your assessor or go to www.cattco.org/real_property. Please note that the period for filing complaints on the above assessment has passed.

For more information, call your assessor at 716/492-0961

Value Tax Purpose Full Value Estimate Value Exemption Exemption Tax Purpose Full Value Estimate

PROPERTY TAX Taxing Purpose	KES	Total Tax Levy	% Change From <u>Prior Year</u>	Taxable Assessed Value or Units	Rates per \$1000 or per Unit	Tax Amount		
County Tax - 2017	,	54,596,538	2.2	24,800.00	12.854959	318.80		
Town Tax - 2017		486,474	0.5	24,800.00	4.152014	102.97		
Delevan Fire	TOTAL	10,000	0.0	24,800.00	.422232	10.47		
If 65 or over, and this is your primary residence, you may be								
eligible for a Sr. C	eligible for a Sr. Citizen exemption. You must apply by 3/1.							

Property description(s): 29 06 04

PENALTY SCHEDULE	Penaity/Interest	<u>Amount</u>	Total Due
Due By: 01/31/2017	0.00	432.24	432.24
02/28/2017	4.32	432.24	436.56
03/31/2017	8.64	432.24	440.88

TOTAL TAXES DUE

\$432.24

Apply For Third Party Notification By: 12/15/2017

CHECK BOX [] AND RETURN ENTIRE BILL FOR RECEIPT

Bill No. 000001 2017 TOWN & COUNTY TAXES 044200 13.002-1-24.10 RECEIVER'S STUB Town of: Freedom Pay By: 01/31/2017 **Bank Code** 0.00 432.24 432.24 School: Yorkshire/pioneer 02/28/2017 4.32 432.24 436.56 Property Address: TOTAL TAXES DUE Co Rd 73 440.88 03/31/2017 432.24 8.64 \$432.24

11099 Bixby Hill, LLC 11939 Route 98 S Arcade, NY 14009



* For Fiscal Year 01/01/2017 to 12/31/2017

* Warrant Date 01/01/2017

Bill No. Sequence No.

000002 2

Page No. 1 of 1

MAKE CHECKS PAYABLE TO:

Freedom Tax Collector 1188 Eagle Street POB 89 Sandusky, NY 14133

Wed noon-3PM (Jan only) Thurs 12-3PM (Jan only) & 6-8 Fri 9:00AM-1PM 716-492-0961 ext 1 Sat 9:00AM - Noon

> 11099 Bixby Hill, LLC 11939 Rte 98 S Arcade, NY 14009

SWIS S/B/L ADDRESS & LEGAL DESCRIPTION & CK DIGIT

13.002-1-24.12 044200

Address: 11071 Marble Springs Rd

Town of: Freedom

School: Yorkshire/pioneer

NYS Tax & Finance School District Code:

322 - Rural vac>10 Roll Sect. 1

Parcel Acreage:

24.05

Account No.

Bank Code

CNTY 21,300,484 **Estimated State Aid:**

TOWN 92,000

PROPERTY TAXPAYER'S BILL OF RIGHTS The Total Assessed Value of this property is:

31.600 The Uniform Percentage of Value used to establish assessments in your municipality was: 100.00 The assessor estimates the Full Market Value of this property as of July 1, 2015 was: 31.600

TO PAY IN PERSON 1188 Eagle St Mon 9:00AM-1PM

If you feel your assessment is too high, you have the right to seek a reduction in the future. For further information, please talk to your assessor or go to www.cattco.org/real_property. Please note that the period for filing complaints

on the above assessment has passed.

Value Tax Purpose Full Value Estimate Value Exemption Exemption Tax Purpose Full Value Estimate

PROPERTY TAXE	<u>S</u>		% Change From	Taxable Assessed Value or Units	Rates per \$1000	
Taxing Purpose		Total Tax Levy	Prior Year		or per Unit	Tax Amount
County Tax - 2017		54,596,538	2.2	31,600.00	12.854959	406.22
Town Tax - 2017		486,474	0.5	31,600.00	4.152014	131.20
Delevan Fire	TOTAL	10,000	0.0	31,600.00	.422232	13.34
If 65 or over, and this	s is your prima	ary residence, you may be				
eligible for a Sr. Citizen exemption. You must apply by 3/1.						
For more information	n, call your ass	sessor at 716/492-0961				

Property description(s): 29 06 04

Penaity/Interest	<u>Amount</u>	<u> 1 otai Due</u>
0.00	550.76	550.76
5.51	550.76	556.27
11.02	550.76	561.78
	0.00 5.51	5.51 550.76

TOTAL TAXES DUE

\$550.76

Apply For Third Party Notification By: 12/15/2017

CHECK BOX [] AND RETURN ENTIRE BILL FOR RECEIPT

Bill No. 000002 2017 TOWN & COUNTY TAXES 044200 13.002-1-24.12 RECEIVER'S STUB Freedom Town of: Pay By: 01/31/2017 **Bank Code** 0.00 550.76 550.76 School: Yorkshire/pioneer 02/28/2017 5.51 550.76 556.27 Property Address: TOTAL TAXES DUE 11071 Marble Springs Rd 03/31/2017 11.02 550.76 561.78 \$550.76

11099 Bixby Hill, LLC 11939 Rte 98 S Arcade, NY 14009



* For Fiscal Year 01/01/2017 to 12/31/2017

* Warrant Date 01/01/2017

Bill No. Sequence No.

000003 3

Page No.

1 of 1

MAKE CHECKS PAYABLE TO:

Freedom Tax Collector 1188 Eagle Street POB 89 Sandusky, NY 14133

716-492-0961 ext 1

TO PAY IN PERSON

Sat 9:00AM - Noon

1188 Eagle St Mon 9:00AM-1PM Wed noon-3PM (Jan only) Thurs 12-3PM (Jan only) & 6-8 Fri 9:00AM-1PM

11909 Marble Springs LLC

3005 Walden Avenue Depew, NY 14043

SWIS S/B/L ADDRESS & LEGAL DESCRIPTION & CK DIGIT

13.002-1-24.17 044200

Address: Co Rd 73 Town of: Freedom

School: Yorkshire/pioneer

NYS Tax & Finance School District Code:

155.500

100.00

155,500

522 - Racetrack Roll Sect. 1

24.30

Parcel Acreage: 1567

Account No.

Bank Code

CNTY 21,300,484 **Estimated State Aid:**

TOWN 92,000

PROPERTY TAXPAYER'S BILL OF RIGHTS

The Total Assessed Value of this property is:

The Uniform Percentage of Value used to establish assessments in your municipality was:

The assessor estimates the Full Market Value of this property as of July 1, 2015 was:

If you feel your assessment is too high, you have the right to seek a reduction in the future. For further information, please talk to your assessor or go to www.cattco.org/real_property. Please note that the period for filing complaints on the above assessment has passed.

For more information, call your assessor at 716/492-0961

Value Tax Purpose Full Value Estimate Value Exemption Exemption Tax Purpose Full Value Estimate

PROPERTY TAX Taxing Purpose	<u>ES</u>	Total Tax Levy	% Change From Prior Year	Taxable Assessed Value or Units	Rates per \$1000 or per Unit	Tax Amount
County Tax - 2017		54,596,538	2.2	155,500.00	12.854959	1,998.95
County Tax - 2017		34,390,336	2.2	155,500.00	12.034939	1,990.93
Town Tax - 2017		486,474	0.5	155,500.00	4.152014	645.64
Delevan Fire	TOTAL	10,000	0.0	155,500.00	.422232	65.66
If 65 or over, and th	iis is your prima	ry residence, you may be				
eligible for a Sr. Cit	tizen exemption	You must apply by 3/1.				

Property description(s): 29 06 04

Penalty/Interest	<u>Amount</u>	Total Due
0.00	2,710.25	2,710.25
27.10	2,710.25	2,737.35
54.21	2,710.25	2,764.46
	0.00 27.10	0.00 2,710.25 27.10 2,710.25

TOTAL TAXES DUE

\$2,710.25

Apply For Third Party Notification By: 12/15/2017

CHECK BOX [] AND RETURN ENTIRE BILL FOR RECEIPT

Bill No. 000003 2017 TOWN & COUNTY TAXES 044200 13.002-1-24.17 RECEIVER'S STUB Town of: Freedom Pay By: 01/31/2017 **Bank Code** 0.00 2,710.25 2,710.25 School: Yorkshire/pioneer 02/28/2017 27.10 2,710.25 2,737.35 Property Address: Co Rd 73 TOTAL TAXES DUE 03/31/2017 54.21 2,710.25 2,764.46 \$2,710.25

11909 Marble Springs LLC 3005 Walden Avenue Depew, NY 14043



* For Fiscal Year 01/01/2017 to 12/31/2017

* Warrant Date 01/01/2017

Bill No. Sequence No.

000004 4

Page No. 1 of 1

MAKE CHECKS PAYABLE TO:

Freedom Tax Collector 1188 Eagle Street POB 89 Sandusky, NY 14133

716-492-0961 ext 1

TO PAY IN PERSON

Sat 9:00AM - Noon

1188 Eagle St Mon 9:00AM-1PM Wed noon-3PM (Jan only) Thurs 12-3PM (Jan only) & 6-8 Fri 9:00AM-1PM

11909 Marble Springs LLC 3005 Walden Avenue Depew, NY 14043

SWIS S/B/L ADDRESS & LEGAL DESCRIPTION & CK DIGIT

13.002-1-24.18 044200 Address: Marble Springs Rd

Town of: Freedom

School: Yorkshire/pioneer

NYS Tax & Finance School District Code:

7,800

7,800

100.00

314 - Rural vac<10 Roll Sect. 1

Parcel Acreage: Account No.

0.67

Bank Code

CNTY 21,300,484 **Estimated State Aid:**

TOWN 92,000

PROPERTY TAXPAYER'S BILL OF RIGHTS

The Total Assessed Value of this property is:

The Uniform Percentage of Value used to establish assessments in your municipality was: The assessor estimates the Full Market Value of this property as of July 1, 2015 was:

If you feel your assessment is too high, you have the right to seek a reduction in the future. For further information, please talk to your assessor or go to www.cattco.org/real_property. Please note that the period for filing complaints on the above assessment has passed.

Value Tax Purpose Full Value Estimate Value Exemption Exemption Tax Purpose Full Value Estimate

PROPERTY TAXE	E <u>S</u>		% Change From	Taxable Assessed Value or Units	Rates per \$1000	
Taxing Purpose		Total Tax Levy	Prior Year		or per Unit	Tax Amount
County Tax - 2017		54,596,538	2.2	7,800.00	12.854959	100.27
Town Tax - 2017		486,474	0.5	7,800.00	4.152014	32.39
Delevan Fire	TOTAL	10,000	0.0	7,800.00	.422232	3.29
If 65 or over, and the	is is your prima	ry residence, you may be				
eligible for a Sr. Citizen exemption. You must apply by 3/1.						
For more information	n call vour asse	essor at 716/492-0961				

Property description(s): 29 06 04

Penaity/Interest	<u>Amount</u>	<u> 1 otai Due</u>
0.00	135.95	135.95
1.36	135.95	137.31
2.72	135.95	138.67
	0.00 1.36	0.00 135.95 1.36 135.95

TOTAL TAXES DUE

\$135.95

Apply For Third Party Notification By: 12/15/2017

CHECK BOX [] AND RETURN ENTIRE BILL FOR RECEIPT

Bill No. 000004 2017 TOWN & COUNTY TAXES 044200 13.002-1-24.18 RECEIVER'S STUB Town of: Freedom Pay By: 01/31/2017 **Bank Code** 0.00 135.95 135.95 School: Yorkshire/pioneer 02/28/2017 1.36 135.95 137.31 Property Address: TOTAL TAXES DUE Marble Springs Rd 03/31/2017 2.72 135.95 138.67 \$135.95

11909 Marble Springs LLC 3005 Walden Avenue Depew, NY 14043



* For Fiscal Year 01/01/2017 to 12/31/2017

* Warrant Date 01/01/2017

Bill No. Sequence No.

1.79

000005 5

Page No.

1 of 1

MAKE CHECKS PAYABLE TO:

Freedom Tax Collector 1188 Eagle Street POB 89 Sandusky, NY 14133

TO PAY IN PERSON 1188 Eagle St Mon 9:00AM-1PM Wed noon-3PM (Jan only) Thurs 12-3PM (Jan only) & 6-8 Fri 9:00AM-1PM

Sat 9:00AM - Noon

716-492-0961 ext 1

Aarum Wesley Aarum Margaret 10541 Maple Grove Rd Delevan, NY 14042-9634 SWIS S/B/L ADDRESS & LEGAL DESCRIPTION & CK DIGIT

14.003-1-31 044200

Address: 10541 Maple Grove Rd

Town of: Freedom

School: Yorkshire/pioneer

NYS Tax & Finance School District Code:

164,900

100.00

164,900

210 - 1 Family Res Roll Sect. 1

Parcel Acreage: Account No.

Bank Code

Estimated State Aid:

CNTY 21,300,484

TOWN 92,000

PROPERTY TAXPAYER'S BILL OF RIGHTS

The Total Assessed Value of this property is:

The Uniform Percentage of Value used to establish assessments in your municipality was: The assessor estimates the Full Market Value of this property as of July 1, 2015 was:

If you feel your assessment is too high, you have the right to seek a reduction in the future. For further information, please talk to your assessor or go to www.cattco.org/real_property. Please note that the period for filing complaints

on the above assessment has passed.

For more information, call your assessor at 716/492-0961

Value Tax Purpose Full Value Estimate Value Exemption Exemption Tax Purpose Full Value Estimate

PROPERTY TAXES Taxing Purpose	Total Tax Levy	% Change From Prior Year	Taxable Assessed Value or Units	Rates per \$1000 or per Unit	Tax Amount
					
County Tax - 2017	54,596,538	2.2	164,900.00	12.854959	2,119.78
Town Tax - 2017	486,474	0.5	164,900.00	4.152014	684.67
Arcade Fire TO	OTAL 45,669	-13.8	164,900.00	.542396	89.44
If 65 or over, and this is yo	our primary residence, you may	be			
eligible for a Sr. Citizen ex	xemption. You must apply by 3	/1.			

Property description(s): 03 06 04

PENALTY SCHEDULE	Penaity/Interest	<u>Amount</u>	Total Due
Due By: 01/31/2017	0.00	2,893.89	2,893.89
02/28/2017	28.94	2,893.89	2,922.83
03/31/2017	57.88	2,893.89	2,951.77

TOTAL TAXES DUE

\$2,893.89

Apply For Third Party Notification By: 12/15/2017

CHECK BOX [] AND RETURN ENTIRE BILL FOR RECEIPT

Bill No. 000005 2017 TOWN & COUNTY TAXES 044200 RECEIVER'S STUB 14.003-1-31 Town of: Freedom Pay By: 01/31/2017 **Bank Code** 0.00 2,893.89 2,893.89 School: Yorkshire/pioneer 02/28/2017 28.94 2,893.89 2,922.83 Property Address: 10541 Maple Grove Rd TOTAL TAXES DUE 03/31/2017 57.88 2,893.89 2,951.77 \$2,893.89

Aarum Wesley Aarum Margaret 10541 Maple Grove Rd Delevan, NY 14042-9634



* For Fiscal Year 01/01/2017 to 12/31/2017

* Warrant Date 01/01/2017

Bill No. Sequence No.

000006 6

Page No.

6 1 of 1

MAKE CHECKS PAYABLE TO:

Freedom Tax Collector 1188 Eagle Street POB 89 Sandusky, NY 14133

716-492-0961 ext 1

TO PAY IN PERSON

Sat 9:00AM - Noon

1188 Eagle St Mon 9:00AM-1PM Wed noon-3PM (Jan only) Thurs 12-3PM (Jan only) & 6-8 Fri 9:00AM-1PM

Ackerman Andrew N 1007 Bray Road Arcade, NY 14009

SWIS S/B/L ADDRESS & LEGAL DESCRIPTION & CK DIGIT

 044200
 6.003-4-2

 Address:
 1007 Bray Rd

 Town of:
 Freedom

 School:
 Yorkshire/pion

School: Yorkshire/pioneer

NYS Tax & Finance School District Code:

210 - 1 Family Res **Roll Sect.** 1 **Parcel Acreage:** 3.57

62,000

100.00

62,000

Parcel Acreage: 3 Account No. 0330 Bank Code 017

Estimated State Aid:

CNTY 21,300,484

TOWN 92,000

PROPERTY TAXPAYER'S BILL OF RIGHTS

The Total Assessed Value of this property is:

The **Uniform Percentage of Value** used to establish assessments in your municipality was:

The assessor estimates the **Full Market Value** of this property **as of July 1, 2015 was:**

If you feel your assessment is too high, you have the right to seek a reduction in the future. For further information, please talk to your assessor or go to www.cattco.org/real_property. Please note that the period for filing complaints on the above assessment has passed.

Exemption Value Tax Purpose Full Value Estimate Exemption Value Tax Purpose Full Value Estimate

PROPERTY TAX	<u>ŒS</u>		% Change From	Taxable Assessed Value or Units	Rates per \$1000	
Taxing Purpose		Total Tax Levy	Prior Year		or per Unit	Tax Amount
County Tax - 2017	,	54,596,538	2.2	62,000.00	12.854959	797.01
Town Tax - 2017		486,474	0.5	62,000.00	4.152014	257.42
Arcade Fire	TOTAL	45,669	-13.8	62,000.00	.542396	33.63
If 65 or over, and t	his is your prima	ry residence, you may be				
eligible for a Sr. C	itizen exemption	You must apply by 3/1.				

Property description(s): 31 06 03 Roger Abell Sub Div

For more information, call your assessor at 716/492-0961

PENALTY SCHEDULE	Penalty/Interest	Amount
Due By: 01/31/2017	0.00	1,088.06
02/28/2017	10.88	1,088.06
03/31/2017	21.76	1,088.06

Total Due 1,088.061,098.94
1,109.82

TOTAL TAXES DUE

\$1,088.06

Apply For Third Party Notification By: 12/15/2017

Taxes paid by _____CA CH

CHECK BOX [] AND RETURN ENTIRE BILL FOR RECEIPT

Bill No. 000006 2017 TOWN & COUNTY TAXES 044200 RECEIVER'S STUB 6.003-4-2 Freedom Town of: Pay By: 01/31/2017 Bank Code 017 0.00 1.088.06 1.088.06 School: Yorkshire/pioneer 02/28/2017 10.88 1,088.06 1,098.94 Property Address: TOTAL TAXES DUE 1007 Bray Rd 03/31/2017 21.76 1,088.06 1,109.82 \$1,088.06

Ackerman Andrew N 1007 Bray Road Arcade, NY 14009



* For Fiscal Year 01/01/2017 to 12/31/2017

* Warrant Date 01/01/2017

Bill No. Sequence No.

000007

1 of 1

Page No.

MAKE CHECKS PAYABLE TO:

Freedom Tax Collector 1188 Eagle Street POB 89 Sandusky, NY 14133

716-492-0961 ext 1

TO PAY IN PERSON

1188 Eagle St Mon 9:00AM-1PM Wed noon-3PM (Jan only) Thurs 12-3PM (Jan only) & 6-8

Fri 9:00AM-1PM Sat 9:00AM - Noon

Acquard Bruce M Acquard Dawn M

11381 Brown School House Rd

Freedom, NY 14065

SWIS S/B/L ADDRESS & LEGAL DESCRIPTION & CK DIGIT

13.002-1-6.1 044200

Address: 11381 Brown School House Rd

Town of: Freedom

School: Yorkshire/pioneer

NYS Tax & Finance School District Code:

240 - Rural res Roll Sect. 1

Parcel Acreage: 10.19

152,000

100.00

152,000

Account No. 0363 **Bank Code** 032

Estimated State Aid:

CNTY 21,300,484

TOWN 92,000

PROPERTY TAXPAYER'S BILL OF RIGHTS

The Total Assessed Value of this property is:

The Uniform Percentage of Value used to establish assessments in your municipality was: The assessor estimates the Full Market Value of this property as of July 1, 2015 was:

If you feel your assessment is too high, you have the right to seek a reduction in the future. For further information, please talk to your assessor or go to www.cattco.org/real_property. Please note that the period for filing complaints

on the above assessment has passed.

Exemption	Value	Tax Purpose	Full Value Estimate	Exemption	Value	Tax Purpose	Full Value Estimate
Exchiption	v aruc	Tux Turpose	I dii value Estillate	Excliption	v aruc	Tax Turpose	Tull value Estillate

PROPERTY TAXES		% Change From	Taxable Assessed Value or Units	Rates per \$1000		
Taxing Purpose	Total Tax Levy	Prior Year		or per Unit	Tax Amount	
County Tax - 2017	54,596,538	2.2	152,000.00	12.854959	1,953.95	
Town Tax - 2017	486,474	0.5	152,000.00	4.152014	631.11	
Arcade Fire TOTAL	45,669	-13.8	152,000.00	.542396	82.44	
If 65 or over, and this is your prin	nary residence, you may be					
eligible for a Sr. Citizen exemption. You must apply by 3/1.						
For more information, call your as	ssessor at 716/492-0961					

Property description(s): 14 06 04

renaity/interest	Amount	1 otal Due	
0.00	2,667.50	2,667.50	_
26.68	2,667.50	2,694.18	
53.35	2,667.50	2,720.85	
	0.00 26.68	0.00 2,667.50 26.68 2,667.50	0.00 2,667.50 2,667.50 26.68 2,667.50 2,694.18

TOTAL TAXES DUE

\$2,667.50

Apply For Third Party Notification By: 12/15/2017

CHECK BOX [] AND RETURN ENTIRE BILL FOR RECEIPT

Bill No. 000007 2017 TOWN & COUNTY TAXES 044200 13.002-1-6.1 RECEIVER'S STUB Town of: Freedom Pay By: 01/31/2017 Bank Code 032 0.00 2,667.50 2,667.50 School: Yorkshire/pioneer 02/28/2017 26.68 2,667.50 2,694.18 Property Address: 11381 Brown School House Rd TOTAL TAXES DUE 03/31/2017 53.35 2,667.50 2,720.85 \$2,667.50

Acquard Bruce M Acquard Dawn M 11381 Brown School House Rd Freedom, NY 14065



* For Fiscal Year 01/01/2017 to 12/31/2017

* Warrant Date 01/01/2017

Bill No. Sequence No.

800000 8

Page No. 1 of 1

MAKE CHECKS PAYABLE TO:

Freedom Tax Collector 1188 Eagle Street POB 89 Sandusky, NY 14133

716-492-0961 ext 1

TO PAY IN PERSON

1188 Eagle St Mon 9:00AM-1PM Wed noon-3PM (Jan only) Thurs 12-3PM (Jan only) & 6-8 Fri 9:00AM-1PM

Sat 9:00AM - Noon

Adams Kenneth A Adams Kathleen 10075 Maple Grove Rd Delevan, NY 14042

SWIS S/B/L ADDRESS & LEGAL DESCRIPTION & CK DIGIT

22.002-3-14.2 044200

Address: 10075 Maple Grove Rd

Town of: Freedom

School: Yorkshire/pioneer

NYS Tax & Finance School District Code:

59,000

100.00

59,000

210 - 1 Family Res Roll Sect. 1 **Parcel Dimensions:** 195.40 X 166.20

Account No.

Bank Code

Estimated State Aid:

CNTY 21,300,484

TOWN 92,000

PROPERTY TAXPAYER'S BILL OF RIGHTS

The Total Assessed Value of this property is:

The Uniform Percentage of Value used to establish assessments in your municipality was: The assessor estimates the Full Market Value of this property as of July 1, 2015 was:

If you feel your assessment is too high, you have the right to seek a reduction in the future. For further information, please talk to your assessor or go to www.cattco.org/real_property. Please note that the period for filing complaints on the above assessment has passed.

Value Tax Purpose Full Value Estimate Value Exemption Exemption Tax Purpose Full Value Estimate

PROPERTY TAXE	E <u>S</u>		% Change From	Taxable Assessed Value or Units	Rates per \$1000			
Taxing Purpose		Total Tax Levy	<u>Prior Year</u>		<u>or per Unit</u>	Tax Amount		
County Tax - 2017		54,596,538	2.2	59,000.00	12.854959	758.44		
Town Tax - 2017		486,474	0.5	59,000.00	4.152014	244.97		
School Relevy						876.93		
Delevan Fire	TOTAL	10,000	0.0	59,000.00	.422232	24.91		
If 65 or over, and thi	If 65 or over, and this is your primary residence, you may be							
eligible for a Sr. Citi	zen exemption.	You must apply by 3/1.						
For more informatio	n, call your asso	essor at 716/492-0961						

Property description(s): 09 06 04

PENALTY SCHEDULE	Penaity/Interest	Amount	<u> 1 otal Due</u>
Due By: 01/31/2017	0.00	1,905.25	1,905.25
02/28/2017	19.05	1,905.25	1,924.30
03/31/2017	38.11	1,905.25	1,943.36

TOTAL TAXES DUE

\$1,905.25

Apply For Third Party Notification By: 12/15/2017

CHECK BOX [] AND RETURN ENTIRE BILL FOR RECEIPT

Bill No. 000008 2017 TOWN & COUNTY TAXES 044200 22.002-3-14.2 RECEIVER'S STUB Town of: Freedom Pay By: 01/31/2017 **Bank Code** 0.00 1,905.25 1.905.25 School: Yorkshire/pioneer 02/28/2017 19.05 1,905.25 1,924.30 Property Address: 10075 Maple Grove Rd TOTAL TAXES DUE 03/31/2017 38.11 1,905.25 1,943.36 \$1,905.25

Adams Kenneth A Adams Kathleen 10075 Maple Grove Rd Delevan, NY 14042



* For Fiscal Year 01/01/2017 to 12/31/2017

* Warrant Date 01/01/2017

Bill No. Sequence No.

49.70

000009 9

Page No.

1 of 1

MAKE CHECKS PAYABLE TO:

Freedom Tax Collector 1188 Eagle Street POB 89 Sandusky, NY 14133

716-492-0961 ext 1

TO PAY IN PERSON

1188 Eagle St Mon 9:00AM-1PM Wed noon-3PM (Jan only) Thurs 12-3PM (Jan only) & 6-8

Fri 9:00AM-1PM Sat 9:00AM - Noon

Adams Vanessa G PO Box 5

Freedom, NY 14065

SWIS S/B/L ADDRESS & LEGAL DESCRIPTION & CK DIGIT

13.002-1-2.8 044200

Address: 11442 Bixby Hill Rd

Town of: Freedom

School: Yorkshire/pioneer

NYS Tax & Finance School District Code:

270 - Mfg housing Roll Sect. 1

Parcel Acreage:

Account No. 1399

Bank Code

CNTY 21,300,484 **Estimated State Aid:**

69,500

100.00

69,500

TOWN 92,000

PROPERTY TAXPAYER'S BILL OF RIGHTS

The Total Assessed Value of this property is:

The Uniform Percentage of Value used to establish assessments in your municipality was: The assessor estimates the Full Market Value of this property as of July 1, 2015 was:

If you feel your assessment is too high, you have the right to seek a reduction in the future. For further information, please talk to your assessor or go to www.cattco.org/real_property. Please note that the period for filing complaints on the above assessment has passed.

Value Tax Purpose Full Value Estimate Value Exemption Exemption Tax Purpose Full Value Estimate

PROPERTY TAXE	<u>S</u>		% Change From	Taxable Assessed Value or Units	Rates per \$1000		
Taxing Purpose		Total Tax Levy	Prior Year		or per Unit	Tax Amount	
County Tax - 2017		54,596,538	2.2	69,500.00	12.854959	893.42	
Town Tax - 2017		486,474	0.5	69,500.00	4.152014	288.56	
Delevan Fire	TOTAL	10,000	0.0	69,500.00	.422232	29.35	
If 65 or over, and this	s is your prima	ry residence, you may be					
eligible for a Sr. Citi:	eligible for a Sr. Citizen exemption. You must apply by 3/1.						
For more information	n, call your ass	essor at 716/492-0961					

PENALTY SCHEDULE	Penalty/Interest	Amount	Total Due	TOTAL TAXES DUE	\$1,211.33
Due By: 01/31/2017	0.00	1,211.33	1,211.33	IOIAL IAXES DUE	\$1,211.33
02/28/2017	12.11	1,211.33	1,223.44		
03/31/2017	24.23	1 211 33	1 235 56		

Apply For Third Party Notification By: 12/15/2017

CHECK BOX [] AND RETURN ENTIRE BILL FOR RECEIPT

Bill No. 000009 2017 TOWN & COUNTY TAXES 044200 13.002-1-2.8 RECEIVER'S STUB Freedom Town of: Pay By: 01/31/2017 **Bank Code** 0.00 1.211.33 1.211.33 School: Yorkshire/pioneer 02/28/2017 12.11 1,211.33 1,223.44 Property Address: 11442 Bixby Hill Rd TOTAL TAXES DUE 03/31/2017 24.23 1,211.33 1,235.56 \$1,211.33

Adams Vanessa G PO Box 5 Freedom, NY 14065



* For Fiscal Year 01/01/2017 to 12/31/2017

* Warrant Date 01/01/2017

Bill No. Sequence No.

000010 10

Page No. 1 of 1

MAKE CHECKS PAYABLE TO:

Freedom Tax Collector 1188 Eagle Street POB 89 Sandusky, NY 14133

716-492-0961 ext 1

TO PAY IN PERSON

1188 Eagle St Mon 9:00AM-1PM Wed noon-3PM (Jan only) Thurs 12-3PM (Jan only) & 6-8 Fri 9:00AM-1PM

Sat 9:00AM - Noon

Agett Chelsea 1551 Green Rd Freedom, NY 14065

SWIS S/B/L ADDRESS & LEGAL DESCRIPTION & CK DIGIT

14.001-1-5.8 044200 Address: 1551 Green Rd Town of: Freedom

Yorkshire/pioneer School:

NYS Tax & Finance School District Code:

49,300

100.00

49,300

270 - Mfg housing Roll Sect. 1 4.00

Parcel Acreage: Account No.

Bank Code

Estimated State Aid:

CNTY 21,300,484

TOWN 92,000

PROPERTY TAXPAYER'S BILL OF RIGHTS

The Total Assessed Value of this property is:

The Uniform Percentage of Value used to establish assessments in your municipality was: The assessor estimates the Full Market Value of this property as of July 1, 2015 was:

If you feel your assessment is too high, you have the right to seek a reduction in the future. For further information, please talk to your assessor or go to www.cattco.org/real_property. Please note that the period for filing complaints on the above assessment has passed.

Value Tax Purpose Full Value Estimate Value Exemption Exemption Tax Purpose Full Value Estimate

PROPERTY TAXES <u>Taxing Purpose</u>	<u>S</u>	Total Tax Levy	% Change From <u>Prior Year</u>	Taxable Assessed Value or Units	Rates per \$1000 or per Unit	Tax Amount
County Tax - 2017		54,596,538	2.2	49,300.00	12.854959	633.75
Town Tax - 2017		486,474	0.5	49,300.00	4.152014	204.69
School Relevy						732.76
Arcade Fire	TOTAL	45,669	-13.8	49,300.00	.542396	26.74
If 65 or over, and this	s is your prima	ry residence, you may be				
		** 1 1 0/4				

eligible for a Sr. Citizen exemption. You must apply by 3/1. For more information, call your assessor at 716/492-0961 Taxes from one or more prior levies remain due and owing. For payment information contact the County Treasurers

Office at 716/701-3296 or 716/938-2290.

CONTINUED FAILURE TO PAY ALL OF THE TAXES LEVIED AGAINST THE

PROPERTY WILL RESULT IN THE LOSS OF YOUR PROPERTY.

Property description(s): 06 06 04

PENALTY SCHEDULE	Penaity/Interest	<u>Amount</u>	Total Due
Due By: 01/31/2017	0.00	1,597.94	1,597.94
02/28/2017	15.98	1,597.94	1,613.92
03/31/2017	31.96	1,597.94	1,629.90

TOTAL TAXES DUE

\$1,597.94

000010

Apply For Third Party Notification By: 12/15/2017

Freedom

1551 Green Rd

CHECK BOX [] AND RETURN ENTIRE BILL FOR RECEIPT

2017 TOWN & COUNTY TAXES RECEIVER'S STUB Yorkshire/pioneer

Pay By: 01/31/2017 0.00 1,597,94 1,597.94 02/28/2017 15.98 1,597.94 1,613.92 1,597.94 1,629.90 03/31/2017 31.96

\$1,597.94 ** Prior Taxes Due **

044200 14.001-1-5.8

TOTAL TAXES DUE

Bill No.

Bank Code

Agett Chelsea 1551 Green Rd Freedom, NY 14065

Town of:

School:

Property Address:



* For Fiscal Year 01/01/2017 to 12/31/2017

* Warrant Date 01/01/2017

Bill No. Sequence No.

000011

Page No.

11 1 of 1

MAKE CHECKS PAYABLE TO:

Freedom Tax Collector 1188 Eagle Street POB 89 Sandusky, NY 14133

716-492-0961 ext 1

TO PAY IN PERSON

1188 Eagle St Mon 9:00AM-1PM Wed noon-3PM (Jan only) Thurs 12-3PM (Jan only) & 6-8

Fri 9:00AM-1PM Sat 9:00AM - Noon

Albrecht Clayton E Albrecht Marcia L 7804 Cedar St Akron, NY 14001

SWIS S/B/L ADDRESS & LEGAL DESCRIPTION & CK DIGIT

5.004-1-9.1 044200

Address: 11888 Bixby Hill Rd

Town of: Freedom

School: Yorkshire/pioneer

NYS Tax & Finance School District Code:

353,600

100.00

353,600

552 - Golf course Roll Sect. 1

50.85

Parcel Acreage:

Account No.

Estimated State Aid:

Bank Code

CNTY 21,300,484

TOWN 92,000

PROPERTY TAXPAYER'S BILL OF RIGHTS

The Total Assessed Value of this property is:

The Uniform Percentage of Value used to establish assessments in your municipality was:

The assessor estimates the Full Market Value of this property as of July 1, 2015 was:

If you feel your assessment is too high, you have the right to seek a reduction in the future. For further information, please talk to your assessor or go to www.cattco.org/real_property. Please note that the period for filing complaints on the above assessment has passed.

Value Tax Purpose Full Value Estimate Value Exemption Exemption Tax Purpose Full Value Estimate

PROPERTY TAXE Taxing Purpose	E <u>S</u>	Total Tax Levy	% Change From <u>Prior Year</u>	Taxable Assessed Value or Units	Rates per \$1000 or per Unit	Tax Amount	
County Tax - 2017		54,596,538	2.2	353,600.00	12.854959	4,545.51	
Town Tax - 2017		486,474	0.5	353,600.00	4.152014	1,468.15	
Arcade Fire	TOTAL	45,669	-13.8	353,600.00	.542396	191.79	
If 65 or over, and the	is is your prima	ry residence, you may be					
eligible for a Sr. Citi	eligible for a Sr. Citizen exemption. You must apply by 3/1.						
For more informatio	n, call your asse	essor at 716/492-0961					

Property description(s): 24 06 04

PENALTY SCHEDULE	Penalty/Interest	Amount	Total Due
Due By: 01/31/2017	0.00	6,205.45	6,205.45
02/28/2017	62.05	6,205.45	6,267.50
03/31/2017	124.11	6.205.45	6.329.56

TOTAL TAXES DUE

\$6,205.45

Apply For Third Party Notification By: 12/15/2017

11888 Bixby Hill Rd

CHECK BOX [] AND RETURN ENTIRE BILL FOR RECEIPT

2017 TOWN & COUNTY TAXES RECEIVER'S STUB Freedom Town of: School: Yorkshire/pioneer

Pay By: 01/31/2017

02/28/2017

03/31/2017

0.00 6.205.45 62.05 6,205.45 124.11 6,205.45 6.205.45 6,267.50

6,329.56

Bill No. 000011 044200 5.004-1-9.1

Bank Code

TOTAL TAXES DUE

\$6,205.45

Albrecht Clayton E Albrecht Marcia L 7804 Cedar St Akron, NY 14001

Property Address:



* For Fiscal Year 01/01/2017 to 12/31/2017

* Warrant Date 01/01/2017

Bill No. Sequence No.

000012

12 1 of 1

Page No.

MAKE CHECKS PAYABLE TO:

Freedom Tax Collector

Sandusky, NY 14133

1188 Eagle Street POB 89

TO PAY IN PERSON

1188 Eagle St Mon 9:00AM-1PM Wed noon-3PM (Jan only)

Thurs 12-3PM (Jan only) & 6-8 Fri 9:00AM-1PM

716-492-0961 ext 1 Sat 9:00AM - Noon

> Anderson Bonnie M 822 Armory Pl

Niagara Falls, NY 14301-1102

SWIS S/B/L ADDRESS & LEGAL DESCRIPTION & CK DIGIT

6.004-1-25 044200

Address: 11709 Scotch/Blooming Hill Rd

Town of: Freedom

School: Yorkshire/pioneer

NYS Tax & Finance School District Code:

260 - Seasonal res Roll Sect. 1

1.11

Parcel Acreage:

Account No. 0826

Bank Code

CNTY 21,300,484 **Estimated State Aid:** 72,000

TOWN 92,000

The Total Assessed Value of this property is: The Uniform Percentage of Value used to establish assessments in your municipality was:

100.00 The assessor estimates the Full Market Value of this property as of July 1, 2015 was: 72,000

If you feel your assessment is too high, you have the right to seek a reduction in the future. For further information, please talk to your assessor or go to www.cattco.org/real_property. Please note that the period for filing complaints

on the above assessment has passed.

For more information, call your assessor at 716/492-0961

PROPERTY TAXPAYER'S BILL OF RIGHTS

Value Tax Purpose Full Value Estimate Value Exemption Exemption Tax Purpose Full Value Estimate

PROPERTY TAXI	E <u>S</u>		% Change From	Taxable Assessed Value or Units	Rates per \$1000				
Taxing Purpose		Total Tax Levy	Prior Year		or per Unit	Tax Amount			
County Tax - 2017		54,596,538	2.2	72,000.00	12.854959	925.56			
Town Tax - 2017		486,474	0.5	72,000.00	4.152014	298.95			
Arcade Fire	TOTAL	45,669	-13.8	72,000.00	.542396	39.05			
If 65 or over, and th	If 65 or over, and this is your primary residence, you may be								
eligible for a Sr. Cit	izen exemption.	You must apply by 3/1.							

Property description(s): 07 06 03 Blooming Hill Sd Lot 43

PENALTY SCHEDULE	renaity/interest	Amount	1 otal Due
Due By: 01/31/2017	0.00	1,263.56	1,263.56
02/28/2017	12.64	1,263.56	1,276.20
03/31/2017	25.27	1,263.56	1,288.83

TOTAL TAXES DUE

\$1,263.56

Apply For Third Party Notification By: 12/15/2017

CHECK BOX [] AND RETURN ENTIRE BILL FOR RECEIPT

Bill No. 000012 2017 TOWN & COUNTY TAXES RECEIVER'S STUB 044200 6.004-1-25 Town of: Freedom Pay By: 01/31/2017 **Bank Code** 0.00 1.263.56 1.263.56 School: Yorkshire/pioneer 02/28/2017 12.64 1,263.56 1,276.20 Property Address: 11709 Scotch/Blooming Hill Rd TOTAL TAXES DUE 03/31/2017 25.27 1,263.56 1,288.83 \$1,263.56

Anderson Bonnie M 822 Armory Pl Niagara Falls, NY 14301-1102



* For Fiscal Year 01/01/2017 to 12/31/2017

* Warrant Date 01/01/2017

Bill No. Sequence No.

000013

Page No.

13 1 of 1

MAKE CHECKS PAYABLE TO:

Freedom Tax Collector 1188 Eagle Street POB 89 Sandusky, NY 14133

716-492-0961 ext 1

TO PAY IN PERSON

1188 Eagle St Mon 9:00AM-1PM Wed noon-3PM (Jan only) Thurs 12-3PM (Jan only) & 6-8 Fri 9:00AM-1PM

Fri 9:00AM-1PM Sat 9:00AM - Noon

Anderson Gregory Anderson Lisa 10988 Witt Rd Freedom, NY 14065

SWIS S/B/L ADDRESS & LEGAL DESCRIPTION & CK DIGIT

044200 14.004-1-8 Address: 10988 Witt Rd **Town of:** Freedom

School: Yorkshire/pioneer

NYS Tax & Finance School District Code:

75,300

100.00

75,300

210 - 1 Family Res **Roll Sect.** 1 **Parcel Dimensions:** 200.00 X 200.00

Account No. 0635

Bank Code

Estimated State Aid:

CNTY 21,300,484

TOWN 92,000

PROPERTY TAXPAYER'S BILL OF RIGHTS

The Total Assessed Value of this property is:

The **Uniform Percentage of Value** used to establish assessments in your municipality was:

The assessor estimates the **Full Market Value** of this property **as of July 1, 2015 was:**

If you feel your assessment is too high, you have the right to seek a reduction in the future. For further information, please talk to your assessor or go to www.cattco.org/real_property. Please note that the period for filing complaints

on the above assessment has passed.

For more information, call your assessor at 716/492-0961

Exemption Value Tax Purpose Full Value Estimate **Exemption** Value Tax Purpose Full Value Estimate

PROPERTY TAXES <u>Taxing Purpose</u>		Total Tax Levy	% Change From <u>Prior Year</u>	Taxable Assessed Value or Units	Rates per \$1000 or per Unit	Tax Amount
County Tax - 2017		54,596,538	2.2	75,300.00	12.854959	967.98
Town Tax - 2017		486,474	0.5	75,300.00	4.152014	312.65
School Relevy						680.94
Arcade Fire	TOTAL	45,669	-13.8	75,300.00	.542396	40.84
If 65 or over, and this is your primary residence, you may be						
eligible for a Sr. Citize	en exemption.	You must apply by 3/1.				

Property description(s): 04 06 03

renaity/interest	Amount	1 otal Due
0.00	2,002.41	2,002.41
20.02	2,002.41	2,022.43
40.05	2,002.41	2,042.46
	0.00 20.02	0.00 2,002.41 20.02 2,002.41

TOTAL TAXES DUE

\$2,002.41

Apply For Third Party Notification By: 12/15/2017

Taxes paid by _____CA CF

CHECK BOX [] AND RETURN ENTIRE BILL FOR RECEIPT

Bill No. 000013 2017 TOWN & COUNTY TAXES 044200 RECEIVER'S STUB 14.004-1-8 Town of: Freedom Pay By: 01/31/2017 **Bank Code** 0.00 2.002.41 2,002,41 School: Yorkshire/pioneer 02/28/2017 20.02 2,002.41 2,022.43 Property Address: 10988 Witt Rd TOTAL TAXES DUE 03/31/2017 40.05 2,002.41 2,042.46 \$2,002.41

Anderson Gregory Anderson Lisa 10988 Witt Rd Freedom, NY 14065



* For Fiscal Year 01/01/2017 to 12/31/2017

* Warrant Date 01/01/2017

Bill No. Sequence No.

22.77

000014

Page No.

14 1 of 1

MAKE CHECKS PAYABLE TO:

Freedom Tax Collector 1188 Eagle Street POB 89 Sandusky, NY 14133

716-492-0961 ext 1

TO PAY IN PERSON

1188 Eagle St Mon 9:00AM-1PM Wed noon-3PM (Jan only) Thurs 12-3PM (Jan only) & 6-8 Fri 9:00AM-1PM

Sat 9:00AM - Noon

Anderson John R. 46 Pacecrest Ct West Seneca, NY 14224

SWIS S/B/L ADDRESS & LEGAL DESCRIPTION & CK DIGIT

6.004-1-6 044200 Address: 11842 North Rd

Town of: Freedom

Yorkshire/pioneer School:

NYS Tax & Finance School District Code:

48,000

100.00

48,000

270 - Mfg housing Roll Sect. 1

Parcel Acreage:

Account No.

Bank Code

Estimated State Aid:

CNTY 21,300,484

TOWN 92,000

PROPERTY TAXPAYER'S BILL OF RIGHTS

The Total Assessed Value of this property is:

The Uniform Percentage of Value used to establish assessments in your municipality was: The assessor estimates the Full Market Value of this property as of July 1, 2015 was:

If you feel your assessment is too high, you have the right to seek a reduction in the future. For further information, please talk to your assessor or go to www.cattco.org/real_property. Please note that the period for filing complaints on the above assessment has passed.

Value Tax Purpose Full Value Estimate Value Exemption Exemption Tax Purpose Full Value Estimate

PROPERTY TAX	E <u>S</u>		% Change From	Taxable Assessed Value or Units	Rates per \$1000	
Taxing Purpose		Total Tax Levy	Prior Year		or per Unit	Tax Amount
County Tax - 2017		54,596,538	2.2	48,000.00	12.854959	617.04
Town Tax - 2017		486,474	0.5	48,000.00	4.152014	199.30
School Relevy						713.43
Arcade Fire	TOTAL	45,669	-13.8	48,000.00	.542396	26.04
If 65 or over, and this is your primary residence, you may be						
eligible for a Sr. Citizen exemption. You must apply by 3/1.						
For more information, call your assessor at 716/492-0961						

Property description(s): 08/16 06 03

Penalty/Interest	Amount	<u> 1 otal Due</u>
0.00	1,555.81	1,555.81
15.56	1,555.81	1,571.37
31.12	1,555.81	1,586.93
	0.00 15.56	0.00 1,555.81 15.56 1,555.81

TOTAL TAXES DUE

\$1,555.81

Apply For Third Party Notification By: 12/15/2017

CHECK BOX [] AND RETURN ENTIRE BILL FOR RECEIPT

Bill No. 000014 2017 TOWN & COUNTY TAXES RECEIVER'S STUB 044200 6.004-1-6 Town of: Freedom Pay By: 01/31/2017 **Bank Code** 0.00 1.555.81 1.555.81 School: Yorkshire/pioneer 02/28/2017 15.56 1,555.81 1,571.37 Property Address: 11842 North Rd TOTAL TAXES DUE 03/31/2017 31.12 1,555.81 1,586.93 \$1,555.81

Anderson John R. 46 Pacecrest Ct West Seneca, NY 14224



* For Fiscal Year 01/01/2017 to 12/31/2017

* Warrant Date 01/01/2017

Bill No. Sequence No.

2.64

000015

Page No.

15 1 of 1

MAKE CHECKS PAYABLE TO:

Freedom Tax Collector 1188 Eagle Street POB 89 Sandusky, NY 14133

716-492-0961 ext 1

TO PAY IN PERSON

1188 Eagle St Mon 9:00AM-1PM Wed noon-3PM (Jan only) Thurs 12-3PM (Jan only) & 6-8

Fri 9:00AM-1PM Sat 9:00AM - Noon

Andrea/Rhoads Pamela 2319 Cheeseman Hill Rd Delevan, NY 14042

SWIS S/B/L ADDRESS & LEGAL DESCRIPTION & CK DIGIT

22.002-2-21 044200

Address: 2319 Cheeseman Hill Rd

Town of: Freedom

Yorkshire/pioneer School:

NYS Tax & Finance School District Code:

210 - 1 Family Res Roll Sect. 1

Parcel Acreage:

Account No.

Estimated State Aid:

Bank Code

CNTY 21,300,484

Full Value Estimate

TOWN 92,000

PROPERTY TAXPAYER'S BILL OF RIGHTS

The Total Assessed Value of this property is:

111.600 The Uniform Percentage of Value used to establish assessments in your municipality was: 100.00 The assessor estimates the Full Market Value of this property as of July 1, 2015 was: 111,600

If you feel your assessment is too high, you have the right to seek a reduction in the future. For further information, please talk to your assessor or go to www.cattco.org/real_property. Please note that the period for filing complaints

on the above assessment has passed. Value Tax Purpose Full Value Estimate Value Exemption Exemption Tax Purpose

12,000 CO/TOWN/SCH Vetwar Cts 12,000

PROPERTY TAXES		% Change From	Taxable Assessed Value or Units	Rates per \$1000	
Taxing Purpose	Total Tax			or per Unit	Tax Amount
County Tax - 2017	54,59	96,538 2.2	99,600.00	12.854959	1,280.35
Town Tax - 2017	48	36,474 0.5	99,600.00	4.152014	413.54
Delevan Fire T	OTAL 1	0.0	111,600.00	.422232	47.12
If 65 or over, and this is your primary residence, you may be					
eligible for a Sr. Citizen exemption. You must apply by 3/1.					
For more information, ca	ll your assessor at 716/492	2-0961			

Property description(s): 18 06 04

PENALTY SCHEDULE	Penaity/Interest	<u>Amount</u>	Total Due
Due By: 01/31/2017	0.00	1,741.01	1,741.01
02/28/2017	17.41	1,741.01	1,758.42
03/31/2017	34.82	1,741.01	1,775.83

TOTAL TAXES DUE

\$1,741.01

Apply For Third Party Notification By: 12/15/2017

CHECK BOX [] AND RETURN ENTIRE BILL FOR RECEIPT

Bill No. 000015 2017 TOWN & COUNTY TAXES 044200 22.002-2-21 RECEIVER'S STUB Freedom Town of: Pay By: 01/31/2017 **Bank Code** 0.00 1,741.01 1.741.01 School: Yorkshire/pioneer 02/28/2017 17.41 1,741.01 1,758.42 Property Address: 2319 Cheeseman Hill Rd TOTAL TAXES DUE 03/31/2017 34.82 1,741.01 1,775.83 \$1,741.01

Andrea/Rhoads Pamela 2319 Cheeseman Hill Rd Delevan, NY 14042



* For Fiscal Year 01/01/2017 to 12/31/2017

* Warrant Date 01/01/2017

Bill No. Sequence No.

000016 16

Page No.

1 of 1

MAKE CHECKS PAYABLE TO:

Freedom Tax Collector 1188 Eagle Street POB 89 Sandusky, NY 14133

716-492-0961 ext 1

TO PAY IN PERSON

1188 Eagle St Mon 9:00AM-1PM Wed noon-3PM (Jan only) Thurs 12-3PM (Jan only) & 6-8

Fri 9:00AM-1PM Sat 9:00AM - Noon

Andres Dale P Andres Wendy L 471 Freedom Rd Freedom, NY 14065 SWIS S/B/L ADDRESS & LEGAL DESCRIPTION & CK DIGIT

14.002-3-6.1 044200 Address: 471 Freedom Rd

Town of: Freedom

Yorkshire/pioneer School:

NYS Tax & Finance School District Code:

103,600

210 - 1 Family Res Roll Sect. 1 **Parcel Dimensions:** 125.00 X 294.80

Account No. 0293 **Bank Code** 045

Estimated State Aid:

CNTY 21,300,484

TOWN 92,000

PROPERTY TAXPAYER'S BILL OF RIGHTS

The Total Assessed Value of this property is:

The Uniform Percentage of Value used to establish assessments in your municipality was: 100.00 The assessor estimates the Full Market Value of this property as of July 1, 2015 was: 103,600

If you feel your assessment is too high, you have the right to seek a reduction in the future. For further information, please talk to your assessor or go to www.cattco.org/real_property. Please note that the period for filing complaints

on the above assessment has passed.

Value Tax Purpose Full Value Estimate Value Exemption Exemption Tax Purpose Full Value Estimate

PROPERTY TAXE Taxing Purpose	<u>ES</u>	Total Tax Levy	% Change From <u>Prior Year</u>	Taxable Assessed Value or Units	Rates per \$1000 or per Unit	Tax Amount
County Tax - 2017		54,596,538	2.2	103,600.00	12.854959	1,331.77
Town Tax - 2017		486,474	0.5	103,600.00	4.152014	430.15
Arcade Fire	TOTAL	45,669	-13.8	103,600.00	.542396	56.19
If 65 or over, and this is your primary residence, you may be						
eligible for a Sr. Citizen exemption. You must apply by 3/1.						
For more information, call your assessor at 716/492-0961						

Property description(s): 13 06 03

PENALTY SCHEDULE	renaity/interest	Amount	1 otai Due
Due By: 01/31/2017	0.00	1,818.11	1,818.11
02/28/2017	18.18	1,818.11	1,836.29
03/31/2017	36.36	1,818.11	1,854.47

TOTAL TAXES DUE

\$1,818.11

Apply For Third Party Notification By: 12/15/2017

CHECK BOX [] AND RETURN ENTIRE BILL FOR RECEIPT

Bill No. 000016 2017 TOWN & COUNTY TAXES 044200 14.002-3-6.1 RECEIVER'S STUB Town of: Freedom Pay By: 01/31/2017 Bank Code 045 0.00 1.818.11 1.818.11 School: Yorkshire/pioneer 02/28/2017 18.18 1,818.11 1,836.29 Property Address: 471 Freedom Rd TOTAL TAXES DUE 03/31/2017 1,818.11 1,854.47 36.36 \$1,818.11

Andres Dale P Andres Wendy L 471 Freedom Rd Freedom, NY 14065



* For Fiscal Year 01/01/2017 to 12/31/2017

* Warrant Date 01/01/2017

Bill No. Sequence No.

000017

Page No.

17 1 of 1

MAKE CHECKS PAYABLE TO:

Freedom Tax Collector 1188 Eagle Street POB 89 Sandusky, NY 14133

716-492-0961 ext 1

TO PAY IN PERSON

Sat 9:00AM - Noon

1188 Eagle St Mon 9:00AM-1PM Wed noon-3PM (Jan only) Thurs 12-3PM (Jan only) & 6-8 Fri 9:00AM-1PM

Andres David Jr Bakowski Kathleen PO Box 3212 Sandusky, NY 14133 SWIS S/B/L ADDRESS & LEGAL DESCRIPTION & CK DIGIT

14.005-2-30 044200 Address: 1381 Eagle St Town of: Freedom

School: Yorkshire/pioneer

NYS Tax & Finance School District Code: 210 - 1 Family Res Roll Sect. 1

76,000

100.00

76,000

Parcel Dimensions: 99.00 X 142.00

Account No.

Bank Code

Estimated State Aid:

CNTY 21,300,484

TOWN 92,000

PROPERTY TAXPAYER'S BILL OF RIGHTS

The Total Assessed Value of this property is:

The Uniform Percentage of Value used to establish assessments in your municipality was: The assessor estimates the Full Market Value of this property as of July 1, 2015 was:

If you feel your assessment is too high, you have the right to seek a reduction in the future. For further information, please talk to your assessor or go to www.cattco.org/real_property. Please note that the period for filing complaints on the above assessment has passed.

For more information, call your assessor at 716/492-0961

Value Tax Purpose Full Value Estimate Value Exemption Exemption Tax Purpose Full Value Estimate 11,400 CO/TOWN/SCH Vetwar Cts 11,400

PROPERTY TAX	<u>ES</u>		% Change From	Taxable Assessed Value or Units	Rates per \$1000	
Taxing Purpose		Total Tax Levy	Prior Year	Tunus Tassessed Value of Chills	or per Unit	Tax Amount
County Tax - 2017		54,596,538	2.2	64,600.00	12.854959	830.43
Town Tax - 2017		486,474	0.5	64,600.00	4.152014	268.22
Arcade Fire	TOTAL	45,669	-13.8	76,000.00	.542396	41.22
Light	TOTAL	2,500	0.0	76,000.00	.249813	18.99
If 65 or over, and this is your primary residence, you may be						
eligible for a Sr. Citizen exemption. You must apply by 3/1.						

Property description(s): 38 06 03

Penalty/Interest	<u>Amount</u>	Total Due
0.00	1,158.86	1,158.86
11.59	1,158.86	1,170.45
23.18	1,158.86	1,182.04
	0.00 11.59	0.00 1,158.86 11.59 1,158.86

TOTAL TAXES DUE

\$1,158.86

Apply For Third Party Notification By: 12/15/2017

CHECK BOX [] AND RETURN ENTIRE BILL FOR RECEIPT

Bill No. 000017 2017 TOWN & COUNTY TAXES 044200 RECEIVER'S STUB 14.005-2-30 Freedom Town of: Pay By: 01/31/2017 **Bank Code** 0.00 1.158.86 1.158.86 School: Yorkshire/pioneer 02/28/2017 11.59 1,158.86 1,170.45 Property Address: TOTAL TAXES DUE 1381 Eagle St 03/31/2017 1,158.86 1,182.04 23.18 \$1,158.86

Andres David Jr Bakowski Kathleen PO Box 3212 Sandusky, NY 14133



* For Fiscal Year 01/01/2017 to 12/31/2017

* Warrant Date 01/01/2017

Bill No. Sequence No.

000018

18 Page No. 1 of 1

MAKE CHECKS PAYABLE TO:

Freedom Tax Collector 1188 Eagle Street POB 89 Sandusky, NY 14133

716-492-0961 ext 1

TO PAY IN PERSON

1188 Eagle St Mon 9:00AM-1PM Wed noon-3PM (Jan only) Thurs 12-3PM (Jan only) & 6-8 Fri 9:00AM-1PM

Sat 9:00AM - Noon

Andress Melody 11630 North Rd Freedom, NY 14065

SWIS S/B/L ADDRESS & LEGAL DESCRIPTION & CK DIGIT

6.004-1-44.5 044200 Address: 11630 North Rd Town of: Freedom

Yorkshire/pioneer School:

NYS Tax & Finance School District Code:

271 - Mfg housings Roll Sect. 1

Parcel Acreage: 2.90 Account No.

Bank Code

CNTY 21,300,484 **Estimated State Aid:**

18,100

100.00

18,100

TOWN 92,000

PROPERTY TAXPAYER'S BILL OF RIGHTS

The Total Assessed Value of this property is:

The Uniform Percentage of Value used to establish assessments in your municipality was: The assessor estimates the Full Market Value of this property as of July 1, 2015 was:

If you feel your assessment is too high, you have the right to seek a reduction in the future. For further information, please talk to your assessor or go to www.cattco.org/real_property. Please note that the period for filing complaints on the above assessment has passed.

Value Tax Purpose Full Value Estimate Value Exemption Exemption Tax Purpose Full Value Estimate

PROPERTY TAXES		% Change From	Taxable Assessed Value or Units	Rates per \$1000	
Taxing Purpose	Total Tax Levy	Prior Year		or per Unit	Tax Amount
County Tax - 2017	54,596,538	2.2	18,100.00	12.854959	232.67
Town Tax - 2017	486,474	0.5	18,100.00	4.152014	75.15
Arcade Fire TOTAL	45,669	-13.8	18,100.00	.542396	9.82
If 65 or over, and this is your primary residence, you may be					
eligible for a Sr. Citizen exemption	on. You must apply by 3/1.				
For more information, call your as	ssessor at 716/492-0961				

Ff 209.10 Property description(s): 35 06 03

PENALTY SCHEDULE	renaity/interest	Amount	Total Due
Due By: 01/31/2017	0.00	317.64	317.64
02/28/2017	3.18	317.64	320.82
03/31/2017	6.35	317.64	323.99

TOTAL TAXES DUE

\$317.64

Apply For Third Party Notification By: 12/15/2017

CHECK BOX [] AND RETURN ENTIRE BILL FOR RECEIPT

Bill No. 000018 2017 TOWN & COUNTY TAXES 044200 6.004-1-44.5 RECEIVER'S STUB Town of: Freedom Pay By: 01/31/2017 **Bank Code** 0.00 317.64 317.64 School: Yorkshire/pioneer 02/28/2017 3.18 317.64 320.82 Property Address: 11630 North Rd TOTAL TAXES DUE 03/31/2017 317.64 323.99 6.35 \$317.64

Andress Melody 11630 North Rd Freedom, NY 14065



* For Fiscal Year 01/01/2017 to 12/31/2017

* Warrant Date 01/01/2017

Bill No. Sequence No.

000019

Page No. 1 of 1

19

MAKE CHECKS PAYABLE TO:

Freedom Tax Collector 1188 Eagle Street POB 89 Sandusky, NY 14133

716-492-0961 ext 1

TO PAY IN PERSON

1188 Eagle St Mon 9:00AM-1PM Wed noon-3PM (Jan only) Thurs 12-3PM (Jan only) & 6-8

Fri 9:00AM-1PM Sat 9:00AM - Noon

Andrews Curtis R Andrews Sara L 11447 Rte 98 Freedom, NY 14065 SWIS S/B/L ADDRESS & LEGAL DESCRIPTION & CK DIGIT

14.005-2-4 044200 Address: 11447 Rte 98 Town of: Freedom

Yorkshire/pioneer School: NYS Tax & Finance School District Code:

> 210 - 1 Family Res Roll Sect. 1

> > 83.300

100.00

83.300

Parcel Dimensions: Account No.

72.00 X 160.30

Bank Code

Estimated State Aid:

CNTY 21,300,484

TOWN 92,000

PROPERTY TAXPAYER'S BILL OF RIGHTS

The Total Assessed Value of this property is:

The Uniform Percentage of Value used to establish assessments in your municipality was: The assessor estimates the Full Market Value of this property as of July 1, 2015 was:

If you feel your assessment is too high, you have the right to seek a reduction in the future. For further information, please talk to your assessor or go to www.cattco.org/real_property. Please note that the period for filing complaints on the above assessment has passed.

For more information, call your assessor at 716/492-0961

Value Tax Purpose Full Value Estimate Value Exemption Exemption Tax Purpose Full Value Estimate 20,000 CO/TOWN/SCH Vetcom Cts 20,000

PROPERTY TAX	<u>ES</u>		% Change From	Taxable Assessed Value or Units	Rates per \$1000	
Taxing Purpose		Total Tax Levy	Prior Year	Tunus Tassessed Value of Chills	or per Unit	Tax Amount
County Tax - 2017		54,596,538	2.2	63,300.00	12.854959	813.72
Town Tax - 2017		486,474	0.5	63,300.00	4.152014	262.82
Arcade Fire	TOTAL	45,669	-13.8	83,300.00	.542396	45.18
Light	TOTAL	2,500	0.0	83,300.00	.249813	20.81
If 65 or over, and this is your primary residence, you may be						
eligible for a Sr. Citizen exemption. You must apply by 3/1.						

Property description(s): 38 06 03

PENALTY SCHEDULE	Penaity/Interest	<u>Amount</u>	Total Due
Due By: 01/31/2017	0.00	1,142.53	1,142.53
02/28/2017	11.43	1,142.53	1,153.96
03/31/2017	22.85	1,142.53	1,165.38

TOTAL TAXES DUE

\$1,142.53

Apply For Third Party Notification By: 12/15/2017

CHECK BOX [] AND RETURN ENTIRE BILL FOR RECEIPT

Bill No. 000019 2017 TOWN & COUNTY TAXES 044200 RECEIVER'S STUB 14.005-2-4 Town of: Freedom Pay By: 01/31/2017 **Bank Code** 0.00 1.142.53 1.142.53 School: Yorkshire/pioneer 02/28/2017 11.43 1,142.53 1,153.96 Property Address: 11447 Rte 98 TOTAL TAXES DUE 03/31/2017 22.85 1,142.53 1,165.38 \$1,142.53

Andrews Curtis R Andrews Sara L 11447 Rte 98 Freedom, NY 14065



* For Fiscal Year 01/01/2017 to 12/31/2017

* Warrant Date 01/01/2017

Bill No. Sequence No.

000020

20

Page No. 1 of 1

MAKE CHECKS PAYABLE TO:

Freedom Tax Collector 1188 Eagle Street POB 89 Sandusky, NY 14133

716-492-0961 ext 1

TO PAY IN PERSON

1188 Eagle St Mon 9:00AM-1PM Wed noon-3PM (Jan only) Thurs 12-3PM (Jan only) & 6-8

Fri 9:00AM-1PM Sat 9:00AM - Noon

Andrews Donald A Robinson Barbara PO Box 34 Freedom, NY 14065

SWIS S/B/L ADDRESS & LEGAL DESCRIPTION & CK DIGIT

13.002-1-27.12 044200 Address: 1738 Cheney Rd Town of: Freedom

School: Yorkshire/pioneer

NYS Tax & Finance School District Code:

144,200

100.00

144,200

210 - 1 Family Res Roll Sect. 1

1.75

Parcel Acreage: Account No.

Bank Code

Estimated State Aid:

CNTY 21,300,484

TOWN 92,000

PROPERTY TAXPAYER'S BILL OF RIGHTS

The Total Assessed Value of this property is:

The Uniform Percentage of Value used to establish assessments in your municipality was: The assessor estimates the Full Market Value of this property as of July 1, 2015 was:

If you feel your assessment is too high, you have the right to seek a reduction in the future. For further information, please talk to your assessor or go to www.cattco.org/real_property. Please note that the period for filing complaints on the above assessment has passed.

For more information, call your assessor at 716/492-0961

Value Tax Purpose Full Value Estimate Value Exemption Exemption Tax Purpose Full Value Estimate

PROPERTY TAXE	E <u>S</u>		% Change From	Taxable Assessed Value or Units	Rates per \$1000	
Taxing Purpose		Total Tax Levy	Prior Year	Tunus Tabbesseu Vuide 62 Cinus	or per Unit	Tax Amount
County Tax - 2017		54,596,538	2.2	144,200.00	12.854959	1,853.69
Town Tax - 2017		486,474	0.5	144,200.00	4.152014	598.72
Arcade Fire	TOTAL	45,669	-13.8	144,200.00	.542396	78.21
If 65 or over, and this is your primary residence, you may be						
eligible for a Sr. Citi	zen exemption.	You must apply by 3/1.				

Property description(s): 14 06 04

PENALTY SCHEDULE	Penaity/Interest	<u>Amount</u>	Total Due
Due By: 01/31/2017	0.00	2,530.62	2,530.62
02/28/2017	25.31	2,530.62	2,555.93
03/31/2017	50.61	2,530.62	2,581.23

TOTAL TAXES DUE

\$2,530.62

Apply For Third Party Notification By: 12/15/2017

CHECK BOX [] AND RETURN ENTIRE BILL FOR RECEIPT

Bill No. 000020 2017 TOWN & COUNTY TAXES 044200 13.002-1-27.12 RECEIVER'S STUB Freedom Town of: Pay By: 01/31/2017 **Bank Code** 0.00 2,530.62 2,530.62 School: Yorkshire/pioneer 02/28/2017 25.31 2,530.62 2,555.93 Property Address: TOTAL TAXES DUE 1738 Cheney Rd 03/31/2017 50.61 2,530.62 2,581.23 \$2,530.62

Andrews Donald A Robinson Barbara PO Box 34 Freedom, NY 14065



* For Fiscal Year 01/01/2017 to 12/31/2017

* Warrant Date 01/01/2017

Bill No. Sequence No.

4.60

SWIS S/B/L ADDRESS & LEGAL DESCRIPTION & CK DIGIT

000021 21 1 of 1

Roll Sect. 1

Page No.

MAKE CHECKS PAYABLE TO:

Freedom Tax Collector 1188 Eagle Street POB 89 Sandusky, NY 14133

716-492-0961 ext 1

Antonio Phillip 11900 Rte. 98 Freedom, NY 14065 TO PAY IN PERSON

1188 Eagle St Mon 9:00AM-1PM Wed noon-3PM (Jan only) Thurs 12-3PM (Jan only) & 6-8

Fri 9:00AM-1PM Sat 9:00AM - Noon

CNTY 21,300,484 TOWN 92,000

Account No. **Bank Code**

6.003-1-4.1

Freedom

11900 Rte 98

Yorkshire/pioneer

NYS Tax & Finance School District Code:

210 - 1 Family Res

Parcel Acreage:

044200

Address:

Town of:

School:

Estimated State Aid:

The Total Assessed Value of this property is: 145,000 The Uniform Percentage of Value used to establish assessments in your municipality was: 100.00 The assessor estimates the Full Market Value of this property as of July 1, 2015 was: 145,000

If you feel your assessment is too high, you have the right to seek a reduction in the future. For further information, please talk to your assessor or go to www.cattco.org/real_property. Please note that the period for filing complaints

on the above assessment has passed.

PROPERTY TAXPAYER'S BILL OF RIGHTS

Value Tax Purpose Full Value Estimate Value Exemption Exemption Tax Purpose Full Value Estimate 12,000 CO/TOWN/SCH Vetwar Cts 12,000

PROPERTY TAXE	E <u>S</u>		% Change From	Taxable Assessed Value or Units	Rates per \$1000	
Taxing Purpose		Total Tax Levy	Prior Year		or per Unit	Tax Amount
County Tax - 2017		54,596,538	2.2	133,000.00	12.854959	1,709.71
Town Tax - 2017		486,474	0.5	133,000.00	4.152014	552.22
Arcade Fire	TOTAL	45,669	-13.8	145,000.00	.542396	78.65
If 65 or over, and this is your primary residence, you may be						
eligible for a Sr. Citizen exemption. You must apply by 3/1.						
For more information, call your assessor at 716/492-0961						

Property description(s): 08 06 04

PENALTY SCHEDULE	renaity/interest	Amount	Total Due
Due By: 01/31/2017	0.00	2,340.58	2,340.58
02/28/2017	23.41	2,340.58	2,363.99
03/31/2017	46.81	2,340.58	2,387.39

TOTAL TAXES DUE

\$2,340.58

Apply For Third Party Notification By: 12/15/2017

CHECK BOX [] AND RETURN ENTIRE BILL FOR RECEIPT

Bill No. 000021 2017 TOWN & COUNTY TAXES 044200 RECEIVER'S STUB 6.003-1-4.1 Town of: Freedom Pay By: 01/31/2017 **Bank Code** 0.00 2.340.58 2,340.58 School: Yorkshire/pioneer 02/28/2017 23.41 2,340.58 2,363.99 Property Address: 11900 Rte 98 TOTAL TAXES DUE 03/31/2017 46.81 2,340.58 2,387.39 \$2,340.58

Antonio Phillip 11900 Rte. 98 Freedom, NY 14065



* For Fiscal Year 01/01/2017 to 12/31/2017

* Warrant Date 01/01/2017

Bill No. Sequence No.

000022

1 of 1

22

Page No.

MAKE CHECKS PAYABLE TO:

Freedom Tax Collector 1188 Eagle Street POB 89 Sandusky, NY 14133

716-492-0961 ext 1

TO PAY IN PERSON

Sat 9:00AM - Noon

1188 Eagle St Mon 9:00AM-1PM Wed noon-3PM (Jan only) Thurs 12-3PM (Jan only) & 6-8 Fri 9:00AM-1PM

Appleby Loren K

PO Box 55 Freedom, NY 14065

SWIS S/B/L ADDRESS & LEGAL DESCRIPTION & CK DIGIT

14.002-2-12.2 044200 Address: 189 Freedom Rd Town of: Freedom

Yorkshire/pioneer School:

NYS Tax & Finance School District Code:

95,900

100.00

95,900

210 - 1 Family Res Roll Sect. 1 Parcel Acreage: 1.50

Account No.

Bank Code

Estimated State Aid:

CNTY 21,300,484

TOWN 92,000

PROPERTY TAXPAYER'S BILL OF RIGHTS

The Total Assessed Value of this property is: The Uniform Percentage of Value used to establish assessments in your municipality was:

For more information, call your assessor at 716/492-0961

The assessor estimates the Full Market Value of this property as of July 1, 2015 was:

If you feel your assessment is too high, you have the right to seek a reduction in the future. For further information, please talk to your assessor or go to www.cattco.org/real_property. Please note that the period for filing complaints on the above assessment has passed.

Value Tax Purpose Full Value Estimate Value Exemption Exemption Tax Purpose Full Value Estimate 12,000 CO/TOWN/SCH Vetwar Cts 12,000

PROPERTY TAX	<u>ES</u>		% Change From	Taxable Assessed Value or Units	Rates per \$1000	
Taxing Purpose		Total Tax Levy	Prior Year		or per Unit	Tax Amount
County Tax - 2017		54,596,538	2.2	83,900.00	12.854959	1,078.53
Town Tax - 2017		486,474	0.5	83,900.00	4.152014	348.35
Arcade Fire	TOTAL	45,669	-13.8	95,900.00	.542396	52.02
If 65 or over, and this is your primary residence, you may be						
eligible for a Sr. Cit	izen exemption.	You must apply by 3/1.				

Property description(s): 05 06 03

PENALTY SCHEDULE	renaity/interest	Amount	1 otal Due
Due By: 01/31/2017	0.00	1,478.90	1,478.90
02/28/2017	14.79	1,478.90	1,493.69
03/31/2017	29.58	1,478.90	1,508.48

TOTAL TAXES DUE

\$1,478.90

CHECK BOX [] AND RETURN ENTIRE BILL FOR RECEIPT

Bill No. 000022 2017 TOWN & COUNTY TAXES 044200 14.002-2-12.2 RECEIVER'S STUB Town of: Freedom Pay By: 01/31/2017 **Bank Code** 0.00 1,478.90 1,478.90 School: Yorkshire/pioneer 02/28/2017 14.79 1,478.90 1,493.69 Property Address: 189 Freedom Rd TOTAL TAXES DUE 03/31/2017 29.58 1,478.90 1,508.48 \$1,478.90

Appleby Loren K PO Box 55 Freedom, NY 14065



Apply For Third Party Notification By: 12/15/2017

* For Fiscal Year 01/01/2017 to 12/31/2017

* Warrant Date 01/01/2017

Bill No. Sequence No.

000023 23

Page No.

1 of 1

MAKE CHECKS PAYABLE TO:

Freedom Tax Collector 1188 Eagle Street POB 89 Sandusky, NY 14133

716-492-0961 ext 1

TO PAY IN PERSON

Sat 9:00AM - Noon

1188 Eagle St Mon 9:00AM-1PM Wed noon-3PM (Jan only) Thurs 12-3PM (Jan only) & 6-8 Fri 9:00AM-1PM

ARC Sales & Service 11751 Rte 98 Freedom, NY 14065

SWIS S/B/L ADDRESS & LEGAL DESCRIPTION & CK DIGIT

6.003-1-26.5 044200

Address: Rte 98 Town of: Freedom

School: Yorkshire/pioneer

NYS Tax & Finance School District Code:

7,500

7,500

100.00

314 - Rural vac<10 Roll Sect. 1

Parcel Dimensions:

50.00 X 400.00

Account No.

Bank Code 017

Estimated State Aid:

CNTY 21,300,484

TOWN 92,000

PROPERTY TAXPAYER'S BILL OF RIGHTS

The Total Assessed Value of this property is:

The Uniform Percentage of Value used to establish assessments in your municipality was: The assessor estimates the Full Market Value of this property as of July 1, 2015 was:

If you feel your assessment is too high, you have the right to seek a reduction in the future. For further information, please talk to your assessor or go to www.cattco.org/real_property. Please note that the period for filing complaints on the above assessment has passed.

For more information, call your assessor at 716/492-0961

Value Tax Purpose Full Value Estimate Value Exemption Exemption Tax Purpose Full Value Estimate

PROPERTY TAXES <u>Taxing Purpose</u>	<u> 1</u>	Total Tax Levy	% Change From <u>Prior Year</u>	Taxable Assessed Value or Units	Rates per \$1000 or per Unit	Tax Amount
County Tax - 2017		54,596,538	2.2	7,500.00	12.854959	96.41
Town Tax - 2017		486,474	0.5	7,500.00	4.152014	31.14
School Relevy						111.47
Arcade Fire	TOTAL	45,669	-13.8	7,500.00	.542396	4.07
If 65 or over, and this is your primary residence, you may be						
eligible for a Sr. Citizen exemption. You must apply by 3/1.						

Property description(s): 07 06 04

Penalty/Interest	<u>Amount</u>	Total Due
0.00	243.09	243.09
2.43	243.09	245.52
4.86	243.09	247.95
	0.00 2.43	0.00 243.09 2.43 243.09

TOTAL TAXES DUE

\$243.09

Apply For Third Party Notification By: 12/15/2017

CHECK BOX [] AND RETURN ENTIRE BILL FOR RECEIPT

Bill No. 000023 2017 TOWN & COUNTY TAXES 044200 6.003-1-26.5 RECEIVER'S STUB Town of: Freedom Pay By: 01/31/2017 Bank Code 017 0.00 243.09 243.09 School: Yorkshire/pioneer 02/28/2017 2.43 243.09 245.52 Property Address: TOTAL TAXES DUE Rte 98 03/31/2017 4.86 243.09 247.95 \$243.09

ARC Sales & Service 11751 Rte 98 Freedom, NY 14065



* For Fiscal Year 01/01/2017 to 12/31/2017

* Warrant Date 01/01/2017

Bill No. Sequence No.

Page No.

MAKE CHECKS PAYABLE TO:

Freedom Tax Collector 1188 Eagle Street POB 89 Sandusky, NY 14133

716-492-0961 ext 1

TO PAY IN PERSON

1188 Eagle St Mon 9:00AM-1PM Wed noon-3PM (Jan only) Thurs 12-3PM (Jan only) & 6-8

Fri 9:00AM-1PM Sat 9:00AM - Noon

ARC Sales & Service 11751 Rte 98 Freedom, NY 14065

SWIS S/B/L ADDRESS & LEGAL DESCRIPTION & CK DIGIT

6.003-1-26.6 044200 Address: 11751 Rte 98 Town of: Freedom

School: Yorkshire/pioneer

NYS Tax & Finance School District Code:

283 - Res w/Comuse Roll Sect. 1

Parcel Acreage:

1.35

Account No.

Bank Code

017

156,200

100.00

156,200

Estimated State Aid:

CNTY 21,300,484

TOWN 92,000

PROPERTY TAXPAYER'S BILL OF RIGHTS

The Total Assessed Value of this property is:

The Uniform Percentage of Value used to establish assessments in your municipality was: The assessor estimates the Full Market Value of this property as of July 1, 2015 was:

If you feel your assessment is too high, you have the right to seek a reduction in the future. For further information, please talk to your assessor or go to www.cattco.org/real_property. Please note that the period for filing complaints on the above assessment has passed.

For more information, call your assessor at 716/492-0961

Value Tax Purpose Full Value Estimate Value Exemption Exemption Tax Purpose Full Value Estimate

PROPERTY TAXI Taxing Purpose	<u>ES</u>	Total Tax Levy	% Change From <u>Prior Year</u>	Taxable Assessed Value or Units	Rates per \$1000 or per Unit	Tax Amount
County Tax - 2017		54,596,538	2.2	156,200.00	12.854959	2,007.94
Town Tax - 2017		486,474	0.5	156,200.00	4.152014	648.54
School Relevy						2,321.63
Arcade Fire	TOTAL	45,669	-13.8	156,200.00	.542396	84.72
If 65 or over, and this is your primary residence, you may be						
eligible for a Sr. Cit	izen exemption.	You must apply by 3/1.				

Property description(s): 07 06 04

PENALTY SCHEDULE	Penalty/Interest	Amount	<u> 1 otal Due</u>
Due By: 01/31/2017	0.00	5,062.83	5,062.83
02/28/2017	50.63	5,062.83	5,113.46
03/31/2017	101.26	5,062.83	5,164.09

TOTAL TAXES DUE

\$5,062.83

Apply For Third Party Notification By: 12/15/2017

CHECK BOX [] AND RETURN ENTIRE BILL FOR RECEIPT

Bill No. 000024 2017 TOWN & COUNTY TAXES 044200 6.003-1-26.6 RECEIVER'S STUB Town of: Freedom Pay By: 01/31/2017 Bank Code 017 0.00 5.062.83 5.062.83 School: Yorkshire/pioneer 02/28/2017 50.63 5,062.83 5,113.46 Property Address: 11751 Rte 98 TOTAL TAXES DUE 03/31/2017 101.26 5,164.09 5.062.83 \$5,062.83

ARC Sales & Service 11751 Rte 98 Freedom, NY 14065



* For Fiscal Year 01/01/2017 to 12/31/2017

* Warrant Date 01/01/2017

Bill No. Sequence No.

Roll Sect. 1

Page No.

MAKE CHECKS PAYABLE TO:

Freedom Tax Collector 1188 Eagle Street POB 89 Sandusky, NY 14133

716-492-0961 ext 1

TO PAY IN PERSON

1188 Eagle St Mon 9:00AM-1PM Wed noon-3PM (Jan only) Thurs 12-3PM (Jan only) & 6-8

Fri 9:00AM-1PM Sat 9:00AM - Noon

Arnold Brian W Arnold Angela F 11775 Rte 98 Freedom, NY 14065 SWIS S/B/L ADDRESS & LEGAL DESCRIPTION & CK DIGIT

6.003-1-27 044200 Address: 11775 Rte 98 Town of: Freedom

School: Yorkshire/pioneer

NYS Tax & Finance School District Code:

131.600

210 - 1 Family Res Parcel Acreage: 6.55 Account No. 0395

Bank Code 017

Estimated State Aid:

CNTY 21,300,484

TOWN 92,000

PROPERTY TAXPAYER'S BILL OF RIGHTS

The Total Assessed Value of this property is:

The Uniform Percentage of Value used to establish assessments in your municipality was: 100.00 The assessor estimates the Full Market Value of this property as of July 1, 2015 was: 131,600

If you feel your assessment is too high, you have the right to seek a reduction in the future. For further information, please talk to your assessor or go to www.cattco.org/real_property. Please note that the period for filing complaints on the above assessment has passed.

Value Tax Purpose Full Value Estimate Value Exemption Exemption Tax Purpose Full Value Estimate

PROPERTY TAXI	E <u>S</u>		% Change From	Taxable Assessed Value or Units	Rates per \$1000					
Taxing Purpose		Total Tax Levy	Prior Year		or per Unit	Tax Amount				
County Tax - 2017		54,596,538	2.2	131,600.00	12.854959	1,691.71				
Town Tax - 2017		486,474	0.5	131,600.00	4.152014	546.41				
Arcade Fire	TOTAL	45,669	-13.8	131,600.00	.542396	71.38				
If 65 or over, and this is your primary residence, you may be										
eligible for a Sr. Citizen exemption. You must apply by 3/1.										
For more information	on, call your asso	essor at 716/492-0961		For more information, call your assessor at 716/492-0961						

Property description(s): 07 06 04

PENALTY SCHEDULE	Penaity/Interest	Amount	<u> 1 otal Due</u>	TOT
Due By: 01/31/2017	0.00	2,309.50	2,309.50	TOT
02/28/2017	23.10	2,309.50	2,332.60	
03/31/2017	46.19	2,309.50	2,355.69	

TAL TAXES DUE

\$2,309.50

Apply For Third Party Notification By: 12/15/2017

CHECK BOX [] AND RETURN ENTIRE BILL FOR RECEIPT

Bill No. 000025 2017 TOWN & COUNTY TAXES 044200 RECEIVER'S STUB 6.003-1-27 Town of: Freedom Pay By: 01/31/2017 Bank Code 017 0.00 2.309.50 2,309.50 School: Yorkshire/pioneer 02/28/2017 23.10 2,309.50 2,332.60 Property Address: TOTAL TAXES DUE 11775 Rte 98 03/31/2017 46.19 2,309.50 2,355.69 \$2,309.50

Arnold Brian W Arnold Angela F 11775 Rte 98 Freedom, NY 14065



* For Fiscal Year 01/01/2017 to 12/31/2017

* Warrant Date 01/01/2017

Bill No. Sequence No.

000026 26

Page No. 1 of 1

MAKE CHECKS PAYABLE TO:

Freedom Tax Collector 1188 Eagle Street POB 89 Sandusky, NY 14133

716-492-0961 ext 1

TO PAY IN PERSON

Sat 9:00AM - Noon

1188 Eagle St Mon 9:00AM-1PM Wed noon-3PM (Jan only) Thurs 12-3PM (Jan only) & 6-8 Fri 9:00AM-1PM

Aronson Barney Aronson Charlene 11520 Bixby Hill Rd Arcade, NY 14009

SWIS S/B/L ADDRESS & LEGAL DESCRIPTION & CK DIGIT

13.002-1-2.4 044200 Address: Bixby Hill Rd Town of: Freedom

School: Yorkshire/pioneer

NYS Tax & Finance School District Code:

20,600

100.00

20,600

105 - Vac farmland Roll Sect. 1

Parcel Acreage: 11.50 Account No. 1309

Bank Code

Estimated State Aid:

CNTY 21,300,484

TOWN 92,000

PROPERTY TAXPAYER'S BILL OF RIGHTS

The Total Assessed Value of this property is:

The Uniform Percentage of Value used to establish assessments in your municipality was: The assessor estimates the Full Market Value of this property as of July 1, 2015 was:

If you feel your assessment is too high, you have the right to seek a reduction in the future. For further information, please talk to your assessor or go to www.cattco.org/real_property. Please note that the period for filing complaints on the above assessment has passed.

Value Tax Purpose Full Value Estimate Value Exemption Exemption Tax Purpose Full Value Estimate Ag Dist 15,110 CO/TOWN/SCH 15,110

PROPERTY TAXE Taxing Purpose	<u>ES</u>	Total Tax Levy	% Change From <u>Prior Year</u>	Taxable Assessed Value or Units	Rates per \$1000 or per Unit	Tax Amount
County Tax - 2017		54,596,538	2.2	5,490.00	12.854959	70.57
Town Tax - 2017		486,474	0.5	5,490.00	4.152014	22.79
Delevan Fire	TOTAL	10,000	0.0	20,600.00	.422232	8.70
If 65 or over, and this is your primary residence, you may be						
eligible for a Sr. Citi	zen exemption	You must apply by 3/1				

MAY BE SUBJECT TO PAYMENT UNDER AG DIST LAW UNTIL 2020

For more information, call your assessor at 716/492-0961

Property description(s): 30 06 04

Penaity/Interest	Amount	<u> 1 otai Due</u>
0.00	102.06	102.06
1.02	102.06	103.08
2.04	102.06	104.10
	0.00 1.02	0.00 102.06 1.02 102.06

TOTAL TAXES DUE

\$102.06

Apply For Third Party Notification By: 12/15/2017

CHECK BOX [] AND RETURN ENTIRE BILL FOR RECEIPT

Bill No. 000026 2017 TOWN & COUNTY TAXES 044200 13.002-1-2.4 RECEIVER'S STUB Town of: Freedom Pay By: 01/31/2017 Bank Code 0.00 102.06 102.06 School: Yorkshire/pioneer 02/28/2017 1.02 102.06 103.08 Property Address: Bixby Hill Rd TOTAL TAXES DUE 03/31/2017 2.04 102.06 104.10 \$102.06

Aronson Barney Aronson Charlene 11520 Bixby Hill Rd Arcade, NY 14009



* For Fiscal Year 01/01/2017 to 12/31/2017

* Warrant Date 01/01/2017

Bill No. Sequence No.

5.00

000027

Page No.

27 1 of 1

MAKE CHECKS PAYABLE TO:

Freedom Tax Collector 1188 Eagle Street POB 89 Sandusky, NY 14133

716-492-0961 ext 1

TO PAY IN PERSON

1188 Eagle St Mon 9:00AM-1PM Wed noon-3PM (Jan only) Thurs 12-3PM (Jan only) & 6-8

Fri 9:00AM-1PM Sat 9:00AM - Noon

Aronson Barney P Aronson Charlene 11522 Bixby Hill Rd Arcade, NY 14009

SWIS S/B/L ADDRESS & LEGAL DESCRIPTION & CK DIGIT

13.002-1-1.2 044200

Address: 11522 Bixby Hill Rd

Town of: Freedom

School: Yorkshire/pioneer

NYS Tax & Finance School District Code:

275,600

100.00

275,600

210 - 1 Family Res Roll Sect. 1

Parcel Acreage:

Account No.

Bank Code

Estimated State Aid:

CNTY 21,300,484

TOWN 92,000

PROPERTY TAXPAYER'S BILL OF RIGHTS

The Total Assessed Value of this property is:

The Uniform Percentage of Value used to establish assessments in your municipality was:

The assessor estimates the Full Market Value of this property as of July 1, 2015 was:

If you feel your assessment is too high, you have the right to seek a reduction in the future. For further information, please talk to your assessor or go to www.cattco.org/real_property. Please note that the period for filing complaints on the above assessment has passed.

For more information, call your assessor at 716/492-0961

Value Tax Purpose Full Value Estimate Value Exemption Exemption Tax Purpose Full Value Estimate

PROPERTY TAXE	E <u>S</u>		% Change From	Taxable Assessed Value or Units	Rates per \$1000	
Taxing Purpose		Total Tax Levy	Prior Year	Tunusci i zisesseu Vuitue or einius	or per Unit	Tax Amount
County Tax - 2017		54,596,538	2.2	275,600.00	12.854959	3,542.83
Town Tax - 2017		486,474	0.5	275,600.00	4.152014	1,144.30
Delevan Fire	TOTAL	10,000	0.0	275,600.00	.422232	116.37
If 65 or over, and this is your primary residence, you may be						
eligible for a Sr. Citizen exemption. You must apply by 3/1.						

Property description(s): 22 06 04

Penalty/Interest	<u>Amount</u>	Total Due
0.00	4,803.50	4,803.50
48.04	4,803.50	4,851.54
96.07	4,803.50	4,899.57
	48.04	0.00 4,803.50 48.04 4,803.50

TOTAL TAXES DUE

\$4,803.50

Apply For Third Party Notification By: 12/15/2017

11522 Bixby Hill Rd

CHECK BOX [] AND RETURN ENTIRE BILL FOR RECEIPT

2017 TOWN & COUNTY TAXES RECEIVER'S STUB Town of: Freedom 0.00 School: Yorkshire/pioneer

Pay By: 01/31/2017 02/28/2017 03/31/2017

4.803.50 48.04 4,803.50 96.07 4,803.50 4.803.50 4,851.54 4,899.57

Bill No. 000027 044200 13.002-1-1.2

Bank Code

TOTAL TAXES DUE

\$4,803.50

Aronson Barney P Aronson Charlene 11522 Bixby Hill Rd Arcade, NY 14009

Property Address:



* For Fiscal Year 01/01/2017 to 12/31/2017

* Warrant Date 01/01/2017

Bill No. Sequence No.

95.20

000028

Page No.

28 1 of 1

MAKE CHECKS PAYABLE TO:

Freedom Tax Collector 1188 Eagle Street POB 89 Sandusky, NY 14133

716-492-0961 ext 1

TO PAY IN PERSON

1188 Eagle St Mon 9:00AM-1PM Wed noon-3PM (Jan only) Thurs 12-3PM (Jan only) & 6-8 Fri 9:00AM-1PM

Sat 9:00AM - Noon

Aronson Josephine R 11520 Bixby Hill Rd Arcade, NY 14009-1701

SWIS S/B/L ADDRESS & LEGAL DESCRIPTION & CK DIGIT

13.002-1-1.1 044200

Address: 11520 Bixby Hill Rd

Town of: Freedom

School: Yorkshire/pioneer

NYS Tax & Finance School District Code:

555 - Ridng stable Roll Sect. 1

Parcel Acreage: 0020

Account No.

Bank Code

CNTY 21,300,484 **Estimated State Aid:** 304.300

100.00

304,300

TOWN 92,000

PROPERTY TAXPAYER'S BILL OF RIGHTS

The Total Assessed Value of this property is:

The Uniform Percentage of Value used to establish assessments in your municipality was: The assessor estimates the Full Market Value of this property as of July 1, 2015 was:

If you feel your assessment is too high, you have the right to seek a reduction in the future. For further information, please talk to your assessor or go to www.cattco.org/real_property. Please note that the period for filing complaints on the above assessment has passed.

Exemption	Value <u>Tax Purpose</u>	Full Value Estimate	Exemption	Value	Tax Purpose	Full Value Estimate
Ag Dist	21,980 CO/TOWN/SCF	H 21,980	Tmp Ghouse	78,900	O CO/TOWN/SCH	78,900

PROPERTY TAXE Taxing Purpose	E <u>S</u>	Total Tax Levy	% Change From Prior Year	Taxable Assessed Value or Units	Rates per \$1000 or per Unit	Tax Amount
County Tax - 2017		54,596,538	2.2	203,420.00	12.854959	2,614.96
Town Tax - 2017		486,474	0.5	203,420.00	4.152014	844.60
Delevan Fire	TOTAL	10,000	0.0	304,300.00	.422232	128.49
If 65 or over, and this is your primary residence, you may be						
eligible for a Sr. Citizen exemption. You must apply by 3/1.						
For more information, call your assessor at 716/492-0961						

MAY BE SUBJECT TO PAYMENT UNDER AG DIST LAW UNTIL 2020

Property description(s): 22 06 04

PENALTY SCHEDULE	Penaity/Interest	<u>Amount</u>	Total Due
Due By: 01/31/2017	0.00	3,588.05	3,588.05
02/28/2017	35.88	3,588.05	3,623.93
03/31/2017	71.76	3,588.05	3,659.81

TOTAL TAXES DUE

\$3,588.05

Apply For Third Party Notification By: 12/15/2017

CHECK BOX [] AND RETURN ENTIRE BILL FOR RECEIPT

Bill No. 000028 2017 TOWN & COUNTY TAXES 044200 13.002-1-1.1 RECEIVER'S STUB Town of: Freedom Pay By: 01/31/2017 **Bank Code** 0.00 3,588.05 3,588.05 School: Yorkshire/pioneer 02/28/2017 35.88 3,588.05 3,623.93 Property Address: 11520 Bixby Hill Rd TOTAL TAXES DUE 03/31/2017 71.76 3,588.05 3,659.81 \$3,588.05

Aronson Josephine R 11520 Bixby Hill Rd Arcade, NY 14009-1701



* For Fiscal Year 01/01/2017 to 12/31/2017

* Warrant Date 01/01/2017

Bill No. Sequence No. Page No.

000029 29

1 of 1

SWIS S/B/L ADDRESS & LEGAL DESCRIPTION & CK DIGIT MAKE CHECKS PAYABLE TO: TO PAY IN PERSON

Freedom Tax Collector 1188 Eagle Street POB 89

Sandusky, NY 14133

716-492-0961 ext 1

1188 Eagle St Mon 9:00AM-1PM

Wed noon-3PM (Jan only) Thurs 12-3PM (Jan only) & 6-8

Fri 9:00AM-1PM Sat 9:00AM - Noon

Ashcroft Jeffery Ashcroft Kathleen 11891 Sunrise Ln Arcade, NY 14009

6.003-4-22.1 044200

Address: 11891 Sunrise Ln

Town of: Freedom

Yorkshire/pioneer School:

NYS Tax & Finance School District Code:

146,200

100.00

146,200

210 - 1 Family Res Roll Sect. 1

Parcel Acreage: 2.20 Account No. 0011 **Bank Code** 017

Estimated State Aid:

CNTY 21,300,484

TOWN 92,000

PROPERTY TAXPAYER'S BILL OF RIGHTS

The Total Assessed Value of this property is:

The Uniform Percentage of Value used to establish assessments in your municipality was: The assessor estimates the Full Market Value of this property as of July 1, 2015 was:

If you feel your assessment is too high, you have the right to seek a reduction in the future. For further information, please talk to your assessor or go to www.cattco.org/real_property. Please note that the period for filing complaints

on the above assessment has passed.

For more information, call your assessor at 716/492-0961

Value Tax Purpose Full Value Estimate Value Exemption Exemption Tax Purpose Full Value Estimate

PROPERTY TAX	<u>ES</u>		% Change From	Taxable Assessed Value or Units	Rates per \$1000	
Taxing Purpose		Total Tax Levy	Prior Year	Tunusci i zisesseu Vuitue or einius	or per Unit	Tax Amount
County Tax - 2017		54,596,538	2.2	146,200.00	12.854959	1,879.40
Town Tax - 2017		486,474	0.5	146,200.00	4.152014	607.02
Arcade Fire	TOTAL	45,669	-13.8	146,200.00	.542396	79.30
If 65 or over, and this is your primary residence, you may be						
eligible for a Sr. Citizen exemption. You must apply by 3/1.						

Property description(s): 32 06 03 Roger Abell Sub Div

Penalty/Interest	<u>Amount</u>	Total Due
0.00	2,565.72	2,565.72
25.66	2,565.72	2,591.38
51.31	2,565.72	2,617.03
	0.00 25.66	0.00 2,565.72 25.66 2,565.72

TOTAL TAXES DUE

\$2,565.72

Apply For Third Party Notification By: 12/15/2017

CHECK BOX [] AND RETURN ENTIRE BILL FOR RECEIPT

Bill No. 000029 2017 TOWN & COUNTY TAXES 044200 6.003-4-22.1 RECEIVER'S STUB Town of: Freedom Pay By: 01/31/2017 Bank Code 017 0.00 2,565.72 2,565.72 School: Yorkshire/pioneer 02/28/2017 25.66 2,565.72 2,591.38 Property Address: TOTAL TAXES DUE 11891 Sunrise Ln 03/31/2017 51.31 2,565.72 2,617.03 \$2,565.72

Ashcroft Jeffery Ashcroft Kathleen 11891 Sunrise Ln Arcade, NY 14009



* For Fiscal Year 01/01/2017 to 12/31/2017

* Warrant Date 01/01/2017

Bill No. Sequence No.

Page No.

000030

1 of 1

30

MAKE CHECKS PAYABLE TO:

Freedom Tax Collector 1188 Eagle Street POB 89 Sandusky, NY 14133

716-492-0961 ext 1

TO PAY IN PERSON

1188 Eagle St Mon 9:00AM-1PM Wed noon-3PM (Jan only) Thurs 12-3PM (Jan only) & 6-8

Fri 9:00AM-1PM Sat 9:00AM - Noon

Ashcroft Jeffrey 11891 Sunrise Ln Arcade, NY 14009 SWIS S/B/L ADDRESS & LEGAL DESCRIPTION & CK DIGIT

6.003-4-19 044200 Address: Beaver Ln Town of: Freedom

Yorkshire/pioneer School:

NYS Tax & Finance School District Code: 312 - Vac w/imprv Roll Sect. 1

25,400

100.00

25,400

Parcel Dimensions: 115.00 X 317.00

Account No.

Bank Code

Estimated State Aid:

CNTY 21,300,484

TOWN 92,000

Full Value Estimate

PROPERTY TAXPAYER'S BILL OF RIGHTS

The Total Assessed Value of this property is:

The Uniform Percentage of Value used to establish assessments in your municipality was:

The assessor estimates the Full Market Value of this property as of July 1, 2015 was:

If you feel your assessment is too high, you have the right to seek a reduction in the future. For further information, please talk to your assessor or go to www.cattco.org/real_property. Please note that the period for filing complaints on the above assessment has passed.

Value Tax Purpose Full Value Estimate Value Exemption Exemption Tax Purpose

PROPERTY TAX Taxing Purpose		Total Tax Levy	% Change From <u>Prior Year</u>	Taxable Assessed Value or Units	Rates per \$1000 or per Unit	Tax Amount
County Tax - 2017	7	54,596,538	2.2	25,400.00	12.854959	326.52
Town Tax - 2017		486,474	0.5	25,400.00	4.152014	105.46
Arcade Fire	TOTAL	45,669	-13.8	25,400.00	.542396	13.78
If 65 or over, and t	this is your prima	ry residence, you may be				
eligible for a Sr. Citizen exemption. You must apply by 3/1						

Roger Abell Sub Div Property description(s): 32 06 03

For more information, call your assessor at 716/492-0961

PENALTY SCHEDULE	Penalty/Interest	<u>Amount</u>	Total Due
Due By: 01/31/2017	0.00	445.76	445.76
02/28/2017	4.46	445.76	450.22
03/31/2017	8.92	445.76	454.68

TOTAL TAXES DUE

\$445.76

Apply For Third Party Notification By: 12/15/2017

CHECK BOX [] AND RETURN ENTIRE BILL FOR RECEIPT

Bill No. 2017 TOWN & COUNTY TAXES 000030 044200 RECEIVER'S STUB 6.003-4-19 Town of: Freedom Pay By: 01/31/2017 **Bank Code** 0.00 445.76 445.76 School: Yorkshire/pioneer 02/28/2017 4.46 445.76 450.22 Property Address: TOTAL TAXES DUE Beaver Ln 03/31/2017 8.92 445.76 454.68 \$445.76

Ashcroft Jeffrey 11891 Sunrise Ln Arcade, NY 14009



* For Fiscal Year 01/01/2017 to 12/31/2017

* Warrant Date 01/01/2017

Bill No. Sequence No.

000031

Page No.

31 1 of 1

MAKE CHECKS PAYABLE TO:

Freedom Tax Collector 1188 Eagle Street POB 89 Sandusky, NY 14133

716-492-0961 ext 1

TO PAY IN PERSON

1188 Eagle St Mon 9:00AM-1PM Wed noon-3PM (Jan only) Thurs 12-3PM (Jan only) & 6-8

Fri 9:00AM-1PM Sat 9:00AM - Noon

Ashworth Brennan R PO Box 123 Sandusky, NY 14131 SWIS S/B/L ADDRESS & LEGAL DESCRIPTION & CK DIGIT

14.005-2-42.1 044200 Address: 1229 Eagle St Town of: Freedom School:

Yorkshire/pioneer NYS Tax & Finance School District Code:

145,300

100.00

145,300

210 - 1 Family Res Roll Sect. 1

5.70

Parcel Acreage: Account No.

Bank Code

Estimated State Aid:

CNTY 21,300,484

TOWN 92,000

PROPERTY TAXPAYER'S BILL OF RIGHTS

The Total Assessed Value of this property is:

The Uniform Percentage of Value used to establish assessments in your municipality was: The assessor estimates the Full Market Value of this property as of July 1, 2015 was:

If you feel your assessment is too high, you have the right to seek a reduction in the future. For further information, please talk to your assessor or go to www.cattco.org/real_property. Please note that the period for filing complaints

on the above assessment has passed.

Value Tax Purpose Full Value Estimate Value Exemption Exemption Tax Purpose Full Value Estimate

PROPERTY TAXE	<u>S</u>		% Change From	Taxable Assessed Value or Units	Rates per \$1000	
Taxing Purpose		Total Tax Levy	Prior Year		or per Unit	Tax Amount
County Tax - 2017		54,596,538	2.2	145,300.00	12.854959	1,867.83
Town Tax - 2017		486,474	0.5	145,300.00	4.152014	603.29
Arcade Fire	TOTAL	45,669	-13.8	145,300.00	.542396	78.81
If 65 or over, and this is your primary residence, you may be						
eligible for a Sr. Citizen exemption. You must apply by 3/1.						
For more information, call your assessor at 716/492-0961						

Property description(s): 38 06 03

Penalty/Interest	Amount	<u> 1 otal Due</u>
0.00	2,549.93	2,549.93
25.50	2,549.93	2,575.43
51.00	2,549.93	2,600.93
	0.00 25.50	25.50 2,549.93

TOTAL TAXES DUE

\$2,549.93

Apply For Third Party Notification By: 12/15/2017

CHECK BOX [] AND RETURN ENTIRE BILL FOR RECEIPT

Bill No. 000031 2017 TOWN & COUNTY TAXES 044200 14.005-2-42.1 RECEIVER'S STUB Freedom Town of: Pay By: 01/31/2017 **Bank Code** 0.00 2,549,93 2,549,93 School: Yorkshire/pioneer 02/28/2017 25.50 2,549.93 2,575.43 Property Address: TOTAL TAXES DUE 1229 Eagle St 03/31/2017 51.00 2,549.93 2,600.93 \$2,549.93

Ashworth Brennan R PO Box 123 Sandusky, NY 14131



* For Fiscal Year 01/01/2017 to 12/31/2017

* Warrant Date 01/01/2017

Bill No. Sequence No.

000032 32

Page No. 1 of 1

MAKE CHECKS PAYABLE TO:

Freedom Tax Collector 1188 Eagle Street POB 89 Sandusky, NY 14133

716-492-0961 ext 1

TO PAY IN PERSON

1188 Eagle St Mon 9:00AM-1PM Wed noon-3PM (Jan only) Thurs 12-3PM (Jan only) & 6-8

Fri 9:00AM-1PM Sat 9:00AM - Noon

Ashworth Brennan R PO Box 123 Sandusky, NY 14131 SWIS S/B/L ADDRESS & LEGAL DESCRIPTION & CK DIGIT

14.005-2-42.2 044200 Address: 1239 Eagle St Town of: Freedom

School: Yorkshire/pioneer

NYS Tax & Finance School District Code:

127,000

100.00

127,000

433 - Auto body Roll Sect. 1 **Parcel Dimensions:** 176.80 X 120.00

Account No. 1510

Bank Code

Estimated State Aid:

CNTY 21,300,484

TOWN 92,000

PROPERTY TAXPAYER'S BILL OF RIGHTS

The Total Assessed Value of this property is:

The Uniform Percentage of Value used to establish assessments in your municipality was: The assessor estimates the Full Market Value of this property as of July 1, 2015 was:

If you feel your assessment is too high, you have the right to seek a reduction in the future. For further information, please talk to your assessor or go to www.cattco.org/real_property. Please note that the period for filing complaints on the above assessment has passed.

Value Tax Purpose Full Value Estimate Value Exemption Exemption Tax Purpose Full Value Estimate

PROPERTY TAXE	E <u>S</u>		% Change From	Taxable Assessed Value or Units	Rates per \$1000	
Taxing Purpose		Total Tax Levy	Prior Year	Tunusci i zisesseu Vuitue or einius	or per Unit	Tax Amount
County Tax - 2017		54,596,538	2.2	127,000.00	12.854959	1,632.58
Town Tax - 2017		486,474	0.5	127,000.00	4.152014	527.31
Arcade Fire	TOTAL	45,669	-13.8	127,000.00	.542396	68.88
If 65 or over, and this is your primary residence, you may be						
eligible for a Sr. Citizen exemption. You must apply by 3/1.						
For more information, call your assessor at 716/492-0961						

Property description(s): 38 06 03

renaity/interest	Amount	<u> 10tai Due</u>
0.00	2,228.77	2,228.77
22.29	2,228.77	2,251.06
44.58	2,228.77	2,273.35
	0.00 22.29	0.00 2,228.77 22.29 2,228.77

TOTAL TAXES DUE

\$2,228.77

Apply For Third Party Notification By: 12/15/2017

CHECK BOX [] AND RETURN ENTIRE BILL FOR RECEIPT

Bill No. 000032 2017 TOWN & COUNTY TAXES 044200 14.005-2-42.2 RECEIVER'S STUB Freedom Town of: Pay By: 01/31/2017 **Bank Code** 0.00 2,228,77 2,228,77 School: Yorkshire/pioneer 02/28/2017 22.29 2,228.77 2,251.06 Property Address: TOTAL TAXES DUE 1239 Eagle St 03/31/2017 44.58 2,273.35 2,228.77 \$2,228.77

Ashworth Brennan R PO Box 123 Sandusky, NY 14131



* For Fiscal Year 01/01/2017 to 12/31/2017

* Warrant Date 01/01/2017

Bill No. Sequence No. Page No.

000033 33

1 of 1

MAKE CHECKS PAYABLE TO:

Freedom Tax Collector 1188 Eagle Street POB 89 Sandusky, NY 14133

716-492-0961 ext 1

TO PAY IN PERSON

1188 Eagle St Mon 9:00AM-1PM Wed noon-3PM (Jan only) Thurs 12-3PM (Jan only) & 6-8

Fri 9:00AM-1PM Sat 9:00AM - Noon

Ashworth Ronald H Ashworth Brennan **PO Box 123** Sandusky, NY 14133 SWIS S/B/L ADDRESS & LEGAL DESCRIPTION & CK DIGIT

14.005-2-43 044200 Address: 1235 Eagle St Town of: Freedom

School: Yorkshire/pioneer

NYS Tax & Finance School District Code: 210 - 1 Family Res Roll Sect. 1

101.500

100.00

101.500

Parcel Dimensions: 166.67 X 125.00

Account No.

Bank Code

Estimated State Aid:

CNTY 21,300,484

TOWN 92,000

PROPERTY TAXPAYER'S BILL OF RIGHTS

The Total Assessed Value of this property is:

For more information, call your assessor at 716/492-0961

The Uniform Percentage of Value used to establish assessments in your municipality was: The assessor estimates the Full Market Value of this property as of July 1, 2015 was:

If you feel your assessment is too high, you have the right to seek a reduction in the future. For further information, please talk to your assessor or go to www.cattco.org/real_property. Please note that the period for filing complaints on the above assessment has passed.

Value Tax Purpose Full Value Estimate Value Exemption Exemption Tax Purpose Full Value Estimate 20,000 CO/TOWN/SCH Vetcom Cts 20,000

PROPERTY TAX Taxing Purpose		Total Tax Levy	% Change From <u>Prior Year</u>	Taxable Assessed Value or Units	Rates per \$1000 or per Unit	Tax Amount
County Tax - 201	7	54,596,538	2.2	81,500.00	12.854959	1,047.68
Town Tax - 2017		486,474	0.5	81,500.00	4.152014	338.39
Arcade Fire	TOTAL	45,669	-13.8	101,500.00	.542396	55.05
If 65 or over, and	this is your prima	ary residence, you may be				
eligible for a Sr. C	Citizen exemption	. You must apply by 3/1.				

Property description(s): 38 06 03

Penaity/Interest	<u>Amount</u>	<u> 1 otai Due</u>
0.00	1,441.12	1,441.12
14.41	1,441.12	1,455.53
28.82	1,441.12	1,469.94
	0.00 14.41	0.00 1,441.12 14.41 1,441.12

TOTAL TAXES DUE

\$1,441.12

Apply For Third Party Notification By: 12/15/2017

CHECK BOX [] AND RETURN ENTIRE BILL FOR RECEIPT

Bill No. 000033 2017 TOWN & COUNTY TAXES 044200 RECEIVER'S STUB 14.005-2-43 Freedom Town of: Pay By: 01/31/2017 **Bank Code** 0.00 1.441.12 1,441.12 School: Yorkshire/pioneer 02/28/2017 14.41 1,441.12 1,455.53 Property Address: TOTAL TAXES DUE 1235 Eagle St 1,441.12 03/31/2017 28.82 1,469.94 \$1,441.12

Ashworth Ronald H Ashworth Brennan PO Box 123 Sandusky, NY 14133



* For Fiscal Year 01/01/2017 to 12/31/2017

* Warrant Date 01/01/2017

Bill No. Sequence No.

Page No.

MAKE CHECKS PAYABLE TO:

Freedom Tax Collector

Sandusky, NY 14133

716-492-0961 ext 1

1188 Eagle Street POB 89

TO PAY IN PERSON

Wed noon-3PM (Jan only)

Fri 9:00AM-1PM

Sat 9:00AM - Noon

1188 Eagle St Mon 9:00AM-1PM

Thurs 12-3PM (Jan only) & 6-8

SWIS S/B/L ADDRESS & LEGAL DESCRIPTION & CK DIGIT 13.002-1-3.9 044200

Address: 11296 Bixby Hill Rd

Town of: Freedom

School: Yorkshire/pioneer

NYS Tax & Finance School District Code:

210 - 1 Family Res Roll Sect. 1

3.95

Parcel Acreage: Account No.

Bank Code

CNTY 21,300,484 **Estimated State Aid:**

166,500

100.00

166,500

TOWN 92,000

PROPERTY TAXPAYER'S BILL OF RIGHTS

Atzrott Sonia

11296 Bixby Hill Rd Delevan, NÝ 14042

The Total Assessed Value of this property is:

The Uniform Percentage of Value used to establish assessments in your municipality was:

The assessor estimates the Full Market Value of this property as of July 1, 2015 was:

If you feel your assessment is too high, you have the right to seek a reduction in the future. For further information, please talk to your assessor or go to www.cattco.org/real_property. Please note that the period for filing complaints on the above assessment has passed.

Value Tax Purpose Full Value Estimate Value Exemption Exemption Tax Purpose Full Value Estimate

PROPERTY TAXE	<u>S</u>		% Change From	Taxable Assessed Value or Units	Rates per \$1000	
Taxing Purpose		Total Tax Levy	Prior Year		or per Unit	Tax Amount
County Tax - 2017		54,596,538	2.2	166,500.00	12.854959	2,140.35
Town Tax - 2017		486,474	0.5	166,500.00	4.152014	691.31
Delevan Fire	TOTAL	10,000	0.0	166,500.00	.422232	70.30
If 65 or over, and this is your primary residence, you may be						
eligible for a Sr. Citizen exemption. You must apply by 3/1.						
For more information, call your assessor at 716/492-0961						

Property description(s): 22 06 04

PENALTY SCHEDULE	Penalty/Interest	Amount	Total Due
Due By: 01/31/2017	0.00	2,901.96	2,901.96
02/28/2017	29.02	2,901.96	2,930.98
03/31/2017	58.04	2.901.96	2,960.00

TOTAL TAXES DUE

\$2,901.96

Apply For Third Party Notification By: 12/15/2017

Yorkshire/pioneer

11296 Bixby Hill Rd

CHECK BOX [] AND RETURN ENTIRE BILL FOR RECEIPT

2017 TOWN & COUNTY TAXES RECEIVER'S STUB Freedom

Pay By: 01/31/2017 0.00

02/28/2017

03/31/2017

2,901.96 2,901.96 29.02 2,901.96 2,930.98 58.04 2,901.96 2,960.00

Bill No. 000034 044200 13.002-1-3.9

Bank Code

TOTAL TAXES DUE

\$2,901.96

Atzrott Sonja 11296 Bixby Hill Rd Delevan, NY 14042

Town of:

School:

Property Address:



* For Fiscal Year 01/01/2017 to 12/31/2017

* Warrant Date 01/01/2017

Bill No. Sequence No.

Page No.

MAKE CHECKS PAYABLE TO:

Freedom Tax Collector 1188 Eagle Street POB 89 Sandusky, NY 14133

716-492-0961 ext 1

TO PAY IN PERSON

1188 Eagle St Mon 9:00AM-1PM Wed noon-3PM (Jan only) Thurs 12-3PM (Jan only) & 6-8

Fri 9:00AM-1PM Sat 9:00AM - Noon

Atzrott Sonja L 11296 Bixby Hill Rd Delevan, NY 14042 SWIS S/B/L ADDRESS & LEGAL DESCRIPTION & CK DIGIT

044200 13.002-1-3.5

Address: 11294 Bixby Hill Rd

Town of: Freedom

School: Yorkshire/pioneer

NYS Tax & Finance School District Code:

31.600

100.00

31.600

270 - Mfg housing **Roll Sect.** 1 **Parcel Dimensions:** 228.00 X 176.30

Account No. 1081

Bank Code

Estimated State Aid:

CNTY 21,300,484

TOWN 92,000

PROPERTY TAXPAYER'S BILL OF RIGHTS

The Total Assessed Value of this property is:

The **Uniform Percentage of Value** used to establish assessments in your municipality was: The assessor estimates the **Full Market Value** of this property **as of July 1, 2015 was:**

If you feel your assessment is too high, you have the right to seek a reduction in the future. For further information, please talk to your assessor or go to www.cattco.org/real_property. Please note that the period for filing complaints on the above assessment has passed.

Exemption Value Tax Purpose Full Value Estimate Exemption Value Tax Purpose Full Value Estimate

PROPERTY TAXE	E <u>S</u>	m . 1 m . x	% Change From	Taxable Assessed Value or Units	Rates per \$1000	T
Taxing Purpose		Total Tax Levy	<u>Prior Year</u>		<u>or per Unit</u>	Tax Amount
County Tax - 2017		54,596,538	2.2	31,600.00	12.854959	406.22
Town Tax - 2017		486,474	0.5	31,600.00	4.152014	131.20
Delevan Fire	TOTAL	10,000	0.0	31,600.00	.422232	13.34
If 65 or over, and this is your primary residence, you may be						
eligible for a Sr. Citizen exemption. You must apply by 3/1.						
For more information	n call vour acce	essor at 716/492-0961				

Property description(s): 22 06 04

Penaity/Interest	<u>Amount</u>	<u> 1 otai Due</u>
0.00	550.76	550.76
5.51	550.76	556.27
11.02	550.76	561.78
	5.51	0.00 550.76 5.51 550.76

TOTAL TAXES DUE

\$550.76

Apply For Third Party Notification By: 12/15/2017

Taxes paid by _____CA CF

CHECK BOX [] AND RETURN ENTIRE BILL FOR RECEIPT

Bill No. 000035 2017 TOWN & COUNTY TAXES 044200 13.002-1-3.5 RECEIVER'S STUB Freedom Town of: Pay By: 01/31/2017 **Bank Code** 0.00 550.76 550.76 School: Yorkshire/pioneer 02/28/2017 5.51 550.76 556.27 Property Address: 11294 Bixby Hill Rd TOTAL TAXES DUE 03/31/2017 11.02 550.76 561.78 \$550.76

Atzrott Sonja L 11296 Bixby Hill Rd Delevan, NY 14042



* For Fiscal Year 01/01/2017 to 12/31/2017

* Warrant Date 01/01/2017

Bill No. Sequence No.

000036 36

Page No.

1 of 1

MAKE CHECKS PAYABLE TO:

Freedom Tax Collector 1188 Eagle Street POB 89 Sandusky, NY 14133

TO PAY IN PERSON

Sat 9:00AM - Noon

1188 Eagle St Mon 9:00AM-1PM Wed noon-3PM (Jan only) Thurs 12-3PM (Jan only) & 6-8 Fri 9:00AM-1PM

716-492-0961 ext 1

Austin -Lacerais Deborah A 11712 Rte 98 Freedom, NY 14065

SWIS S/B/L ADDRESS & LEGAL DESCRIPTION & CK DIGIT

6.003-2-26 044200 Address: 11712 Rte 98 Town of: Freedom

School: Yorkshire/pioneer

NYS Tax & Finance School District Code:

92,700

100.00

210 - 1 Family Res Roll Sect. 1 **Parcel Dimensions:**

Account No.

100.00 X 450.00

Bank Code

Estimated State Aid:

CNTY 21,300,484

TOWN 92,000

PROPERTY TAXPAYER'S BILL OF RIGHTS

The Total Assessed Value of this property is:

The Uniform Percentage of Value used to establish assessments in your municipality was: The assessor estimates the Full Market Value of this property as of July 1, 2015 was:

92,700 If you feel your assessment is too high, you have the right to seek a reduction in the future. For further information, please talk to your assessor or go to www.cattco.org/real_property. Please note that the period for filing complaints

on the above assessment has passed.

<u>Exemption</u>	<u>Value</u>	Tax Purpose	Full Value Estimate	Exemption	<u>Value</u>	Tax Purpose	Full Value Estimate

PROPERTY TAX Taxing Purpose	<u>ES</u>	Total Tax Levy	% Change From Prior Year	Taxable Assessed Value or Units	Rates per \$1000 or per Unit	Tax Amount	
County Tax - 2017		54.596.538	2.2	92.700.00	12.854959	1,191.65	
Town Tax - 2017		486,474	0.5	92,700.00	4.152014	384.89	
Arcade Fire	TOTAL	45,669	-13.8	92,700.00	.542396	50.28	
If 65 or over, and this is your primary residence, you may be							
eligible for a Sr. Citizen exemption. You must apply by 3/1.							
For more information, call your assessor at 716/492-0961							

Property description(s): 07 06 04

Penaity/Interest	Amount	<u> 1 otal Due</u>
0.00	1,626.82	1,626.82
16.27	1,626.82	1,643.09
32.54	1,626.82	1,659.36
	0.00 16.27	0.00 1,626.82 16.27 1,626.82

TOTAL TAXES DUE

\$1,626.82

Apply For Third Party Notification By: 12/15/2017

CHECK BOX [] AND RETURN ENTIRE BILL FOR RECEIPT

Bill No. 000036 2017 TOWN & COUNTY TAXES 044200 RECEIVER'S STUB 6.003-2-26 Town of: Freedom Pay By: 01/31/2017 **Bank Code** 0.00 1,626.82 1,626.82 School: Yorkshire/pioneer 02/28/2017 16.27 1,626.82 1,643.09 Property Address: 11712 Rte 98 TOTAL TAXES DUE 03/31/2017 32.54 1,626.82 1,659.36 \$1,626.82

Austin -Lacerais Deborah A 11712 Rte 98

Freedom, NY 14065



* For Fiscal Year 01/01/2017 to 12/31/2017

* Warrant Date 01/01/2017

Bill No. Sequence No.

000037

Page No. 1 of 1

37

MAKE CHECKS PAYABLE TO:

Freedom Tax Collector 1188 Eagle Street POB 89 Sandusky, NY 14133

716-492-0961 ext 1

TO PAY IN PERSON

1188 Eagle St Mon 9:00AM-1PM Wed noon-3PM (Jan only) Thurs 12-3PM (Jan only) & 6-8

Fri 9:00AM-1PM Sat 9:00AM - Noon

Backus James 3171 Center St Piffard, NY 14533

SWIS S/B/L ADDRESS & LEGAL DESCRIPTION & CK DIGIT

22.002-3-4.22 044200 Address: Maple Grove Rd

Town of: Freedom

School: Yorkshire/pioneer NYS Tax & Finance School District Code:

> 314 - Rural vac<10 Roll Sect. 1 **Parcel Dimensions:** 70.00 X 418.70

Account No.

Bank Code

CNTY 21,300,484 **Estimated State Aid:**

11.700

100.00

11.700

TOWN 92,000

PROPERTY TAXPAYER'S BILL OF RIGHTS

The Total Assessed Value of this property is:

The Uniform Percentage of Value used to establish assessments in your municipality was: The assessor estimates the Full Market Value of this property as of July 1, 2015 was:

If you feel your assessment is too high, you have the right to seek a reduction in the future. For further information, please talk to your assessor or go to www.cattco.org/real_property. Please note that the period for filing complaints on the above assessment has passed.

Value Tax Purpose Full Value Estimate Value Exemption Exemption Tax Purpose Full Value Estimate

PROPERTY TAXES	<u>S</u>		% Change From	Taxable Assessed Value or Units	Rates per \$1000			
Taxing Purpose		Total Tax Levy	Prior Year		or per Unit	Tax Amount		
County Tax - 2017		54,596,538	2.2	11,700.00	12.854959	150.40		
Town Tax - 2017		486,474	0.5	11,700.00	4.152014	48.58		
Famersville Fire	TOTAL	18,920	-6.8	11,700.00	.922197	10.79		
If 65 or over, and this	If 65 or over, and this is your primary residence, you may be							
eligible for a Sr. Citizen exemption. You must apply by 3/1.								
For more information	, call your ass	sessor at 716/492-0961						

Property description(s): 01/02 06 04

renaity/interest	Amount	1 otai Due
0.00	209.77	209.77
2.10	209.77	211.87
4.20	209.77	213.97
	0.00 2.10	0.00 209.77 2.10 209.77

TOTAL TAXES DUE

\$209.77

Apply For Third Party Notification By: 12/15/2017

CHECK BOX [] AND RETURN ENTIRE BILL FOR RECEIPT

Bill No. 000037 2017 TOWN & COUNTY TAXES 044200 22.002-3-4.22 RECEIVER'S STUB Town of: Freedom Pay By: 01/31/2017 **Bank Code** 0.00 209.77 209.77 School: Yorkshire/pioneer 02/28/2017 2.10 209.77 211.87 Property Address: Maple Grove Rd TOTAL TAXES DUE 03/31/2017 209.77 213.97 4.20 \$209.77

Backus James 3171 Center St Piffard, NY 14533



* For Fiscal Year 01/01/2017 to 12/31/2017

* Warrant Date 01/01/2017

Bill No. Sequence No.

Page No.

MAKE CHECKS PAYABLE TO:

Freedom Tax Collector 1188 Eagle Street POB 89 Sandusky, NY 14133

716-492-0961 ext 1

TO PAY IN PERSON

1188 Eagle St Mon 9:00AM-1PM Wed noon-3PM (Jan only) Thurs 12-3PM (Jan only) & 6-8

Fri 9:00AM-1PM Sat 9:00AM - Noon

BAILEY BENJAMIN W 11297 Brown School House Rd

Freedom, NY 14065

SWIS S/B/L ADDRESS & LEGAL DESCRIPTION & CK DIGIT

13.002-1-4 044200

Address: 11297 Brown School House Rd

Town of: Freedom

Yorkshire/pioneer School:

NYS Tax & Finance School District Code:

75,000

100.00

75,000

210 - 1 Family Res Roll Sect. 1

Parcel Acreage: 9.01

Account No.

Estimated State Aid:

Bank Code

CNTY 21,300,484

TOWN 92,000

PROPERTY TAXPAYER'S BILL OF RIGHTS

The Total Assessed Value of this property is:

The Uniform Percentage of Value used to establish assessments in your municipality was:

The assessor estimates the Full Market Value of this property as of July 1, 2015 was:

If you feel your assessment is too high, you have the right to seek a reduction in the future. For further information, please talk to your assessor or go to www.cattco.org/real_property. Please note that the period for filing complaints

on the above assessment has passed.

For more information, call your assessor at 716/492-0961

Value Tax Purpose Full Value Estimate Value Exemption Exemption Tax Purpose Full Value Estimate

PROPERTY TAXI	E <u>S</u>		% Change From	Taxable Assessed Value or Units	Rates per \$1000	
Taxing Purpose		Total Tax Levy	Prior Year	Tunusci i zisesseu Vuitue or einius	or per Unit	Tax Amount
County Tax - 2017		54,596,538	2.2	75,000.00	12.854959	964.12
Town Tax - 2017		486,474	0.5	75,000.00	4.152014	311.40
Arcade Fire	TOTAL	45,669	-13.8	75,000.00	.542396	40.68
If 65 or over, and this is your primary residence, you may be						
eligible for a Sr. Cit	izen exemption.	You must apply by 3/1.				

Property description(s): 14 06 04

PENALTY SCHEDULI	Penalty/Interest	<u>Amount</u>	Total Due
Due By: 01/31/2017	0.00	1,316.20	1,316.20
02/28/2017	13.16	1,316.20	1,329.36
03/31/2017	26.32	1,316.20	1,342.52

TOTAL TAXES DUE

\$1,316.20

Apply For Third Party Notification By: 12/15/2017

11297 Brown School House Rd

CHECK BOX [] AND RETURN ENTIRE BILL FOR RECEIPT

2017 TOWN & COUNTY TAXES RECEIVER'S STUB

02/28/2017

03/31/2017

Pay By: 01/31/2017

0.00 1.316.20 13.16 1,316.20 26.32 1,316.20

1.316.20

1,329.36

1,342.52

000038 13.002-1-4

Bank Code

044200

Bill No.

TOTAL TAXES DUE \$1,316.20

BAILEY BENJAMIN W 11297 Brown School House Rd Freedom, NY 14065

Freedom

Yorkshire/pioneer

Town of:

School:

Property Address:



* For Fiscal Year 01/01/2017 to 12/31/2017

* Warrant Date 01/01/2017

Bill No. Sequence No. Page No.

000039

1 of 1

39

SWIS S/B/L ADDRESS & LEGAL DESCRIPTION & CK DIGIT TO PAY IN PERSON

MAKE CHECKS PAYABLE TO:

Freedom Tax Collector 1188 Eagle Street POB 89 Sandusky, NY 14133

716-492-0961 ext 1

1188 Eagle St Mon 9:00AM-1PM Wed noon-3PM (Jan only) Thurs 12-3PM (Jan only) & 6-8 Fri 9:00AM-1PM

Sat 9:00AM - Noon

Bailey John P Bailey Erica

11446 Browns School House Rd

Freedom, NY 14065

13.002-1-14 044200

Address: 11446 Brown School House Rd

Town of: Freedom

School: Yorkshire/pioneer

NYS Tax & Finance School District Code:

210 - 1 Family Res Roll Sect. 1

Parcel Acreage: 3.39

Account No.

Bank Code

CNTY 21,300,484 **Estimated State Aid:**

TOWN 92,000

PROPERTY TAXPAYER'S BILL OF RIGHTS The Total Assessed Value of this property is:

130,000 The Uniform Percentage of Value used to establish assessments in your municipality was: 100.00 The assessor estimates the Full Market Value of this property as of July 1, 2015 was: 130,000

If you feel your assessment is too high, you have the right to seek a reduction in the future. For further information, please talk to your assessor or go to www.cattco.org/real_property. Please note that the period for filing complaints

on the above assessment has passed.

For more information, call your assessor at 716/492-0961

Value Tax Purpose Full Value Estimate Value Exemption Exemption Tax Purpose Full Value Estimate

PROPERTY TAXES Taxing Purpose	<u>3</u>	Total Tax Levy	% Change From <u>Prior Year</u>	Taxable Assessed Value or Units	Rates per \$1000 or per Unit	Tax Amount	
County Tax - 2017		54,596,538	2.2	130,000.00	12.854959	1,671.14	
Town Tax - 2017		486,474	0.5	130,000.00	4.152014	539.76	
Arcade Fire	TOTAL	45,669	-13.8	130,000.00	.542396	70.51	
If 65 or over, and this is your primary residence, you may be							
eligible for a Sr. Citizen exemption. You must apply by 3/1.							

Property description(s): 14 06 04

Penalty/Interest	Amount	<u> 1 otai Due</u>
0.00	2,281.41	2,281.41
22.81	2,281.41	2,304.22
45.63	2,281.41	2,327.04
	0.00 22.81	22.81 2,281.41

TOTAL TAXES DUE

\$2,281.41

Apply For Third Party Notification By: 12/15/2017

CHECK BOX [] AND RETURN ENTIRE BILL FOR RECEIPT

Bill No. 000039 2017 TOWN & COUNTY TAXES 044200 RECEIVER'S STUB 13.002-1-14 Town of: Freedom Pay By: 01/31/2017 **Bank Code** 0.00 2.281.41 2,281,41 School: Yorkshire/pioneer 02/28/2017 22.81 2,281.41 2,304.22 Property Address: 11446 Brown School House Rd TOTAL TAXES DUE 03/31/2017 45.63 2,281.41 2,327.04 \$2,281.41

Bailey John P Bailey Erica 11446 Browns School House Rd Freedom, NY 14065



* For Fiscal Year 01/01/2017 to 12/31/2017

* Warrant Date 01/01/2017

Bill No. Sequence No.

000040

Page No.

40 1 of 1

MAKE CHECKS PAYABLE TO:

Freedom Tax Collector 1188 Eagle Street POB 89 Sandusky, NY 14133

716-492-0961 ext 1

TO PAY IN PERSON

Sat 9:00AM - Noon

1188 Eagle St Mon 9:00AM-1PM Wed noon-3PM (Jan only) Thurs 12-3PM (Jan only) & 6-8 Fri 9:00AM-1PM

Baird Barbara M 10745 Osmun Rd

Farmersville Station, NY 14060

SWIS S/B/L ADDRESS & LEGAL DESCRIPTION & CK DIGIT

13.002-1-27.1 044200 Address: Cheney Rd Town of: Freedom

School: Yorkshire/pioneer

NYS Tax & Finance School District Code:

47,500

100.00

47,500

322 - Rural vac>10 Roll Sect. 1 Parcel Acreage: 49.25

Account No.

Estimated State Aid:

Bank Code

CNTY 21,300,484

TOWN 92,000

PROPERTY TAXPAYER'S BILL OF RIGHTS

The Total Assessed Value of this property is:

The Uniform Percentage of Value used to establish assessments in your municipality was: The assessor estimates the Full Market Value of this property as of July 1, 2015 was:

If you feel your assessment is too high, you have the right to seek a reduction in the future. For further information, please talk to your assessor or go to www.cattco.org/real_property. Please note that the period for filing complaints

on the above assessment has passed.

For more information, call your assessor at 716/492-0961

Value Tax Purpose Full Value Estimate Value Exemption Exemption Tax Purpose Full Value Estimate

PROPERTY TAX	<u>ES</u>		% Change From	Taxable Assessed Value or Units	Rates per \$1000	
Taxing Purpose		Total Tax Levy	Prior Year		or per Unit	Tax Amount
County Tax - 2017		54,596,538	2.2	47,500.00	12.854959	610.61
Town Tax - 2017		486,474	0.5	47,500.00	4.152014	197.22
Arcade Fire	TOTAL	45,669	-13.8	47,500.00	.542396	25.76
If 65 or over, and this is your primary residence, you may be						
eligible for a Sr. Ci	tizen exemption.	You must apply by 3/1.				

Property description(s): 14 06 04 Ff 480.00

Penalty/Interest	Amount	Total Due
0.00	833.59	833.59
8.34	833.59	841.93
16.67	833.59	850.26
	0.00 8.34	8.34 833.59

TOTAL TAXES DUE

\$833.59

Apply For Third Party Notification By: 12/15/2017

CHECK BOX [] AND RETURN ENTIRE BILL FOR RECEIPT

Bill No. 000040 2017 TOWN & COUNTY TAXES 044200 13.002-1-27.1 RECEIVER'S STUB Town of: Freedom Pay By: 01/31/2017 **Bank Code** 0.00 833.59 833.59 School: Yorkshire/pioneer 02/28/2017 8.34 833.59 841.93 Property Address: TOTAL TAXES DUE Cheney Rd 03/31/2017 833.59 850.26 16.67 \$833.59

Baird Barbara M 10745 Osmun Rd

Farmersville Station.NY 14060



* For Fiscal Year 01/01/2017 to 12/31/2017

* Warrant Date 01/01/2017

Bill No. Sequence No.

000041 41

Page No.

1 of 1

MAKE CHECKS PAYABLE TO:

Freedom Tax Collector 1188 Eagle Street POB 89 Sandusky, NY 14133

716-492-0961 ext 1

TO PAY IN PERSON

1188 Eagle St Mon 9:00AM-1PM Wed noon-3PM (Jan only) Thurs 12-3PM (Jan only) & 6-8

Fri 9:00AM-1PM Sat 9:00AM - Noon

Baird Barbara M 10745 Osmun Rd

Farmersville Sta., NY 14060

SWIS S/B/L ADDRESS & LEGAL DESCRIPTION & CK DIGIT

13.002-1-27.14 044200 Address: Cheney Rd

Town of: Freedom School: Yorkshire/pioneer

NYS Tax & Finance School District Code:

26,400

100.00

26,400

322 - Rural vac>10 Roll Sect. 1

Parcel Acreage: 27.00

Account No. 1509

Bank Code

Estimated State Aid:

CNTY 21,300,484

TOWN 92,000

PROPERTY TAXPAYER'S BILL OF RIGHTS

The Total Assessed Value of this property is:

The Uniform Percentage of Value used to establish assessments in your municipality was: The assessor estimates the Full Market Value of this property as of July 1, 2015 was:

If you feel your assessment is too high, you have the right to seek a reduction in the future. For further information, please talk to your assessor or go to www.cattco.org/real_property. Please note that the period for filing complaints

on the above assessment has passed.

Exemption	Value	Tax Purpose	Full Value Estimate	Exemption	Value	Tax Purpose	Full Value Estimate
Exchiption	v aruc	Tux Turpose	I dii value Estillate	Excliption	v aruc	Tax Turpose	Tull value Estillate

PROPERTY TAXE	E <u>S</u>		% Change From	Taxable Assessed Value or Units	Rates per \$1000			
Taxing Purpose		Total Tax Levy	Prior Year	Tunusci i zisesseu Vuitue or einius	or per Unit	Tax Amount		
County Tax - 2017		54,596,538	2.2	26,400.00	12.854959	339.37		
Town Tax - 2017		486,474	0.5	26,400.00	4.152014	109.61		
Arcade Fire	TOTAL	45,669	-13.8	26,400.00	.542396	14.32		
If 65 or over, and the	If 65 or over, and this is your primary residence, you may be							
eligible for a Sr. Citizen exemption. You must apply by 3/1.								
For more informatio	n, call your asse	essor at 716/492-0961						

PENALTY SCHEDULE	Penalty/Interest	Amount	Total Due	TOTAL TAXES DUE	\$463.30
Due By: 01/31/2017	0.00	463.30	463.30	IOIAL TAXES DUE	\$ 4 03.30
02/28/2017	4.63	463.30	467.93		
03/31/2017	9 27	463 30	472 57		

Apply For Third Party Notification By: 12/15/2017

CHECK BOX [] AND RETURN ENTIRE BILL FOR RECEIPT

Bill No. 000041 2017 TOWN & COUNTY TAXES 044200 13.002-1-27.14 RECEIVER'S STUB Town of: Freedom Pay By: 01/31/2017 **Bank Code** 0.00 463.30 463.30 School: Yorkshire/pioneer 02/28/2017 4.63 463.30 467.93 Property Address: TOTAL TAXES DUE Cheney Rd 03/31/2017 9.27 463.30 472.57 \$463.30

Baird Barbara M 10745 Osmun Rd Farmersville Sta., NY 14060



* For Fiscal Year 01/01/2017 to 12/31/2017

* Warrant Date 01/01/2017

Bill No. Sequence No.

000042 42

Page No.

1 of 1

MAKE CHECKS PAYABLE TO:

Freedom Tax Collector 1188 Eagle Street POB 89 Sandusky, NY 14133

716-492-0961 ext 1

TO PAY IN PERSON 1188 Eagle St Mon 9:00AM-1PM

Wed noon-3PM (Jan only) Thurs 12-3PM (Jan only) & 6-8

Fri 9:00AM-1PM Sat 9:00AM - Noon

Baird Barbara M

10745 Osmun Rd

Farmersville Station, NY 14065

SWIS S/B/L ADDRESS & LEGAL DESCRIPTION & CK DIGIT

13.002-1-27.15 044200

Address: Cheney Rd Town of: Freedom

School: Yorkshire/pioneer

NYS Tax & Finance School District Code:

14,200

100.00

14,200

314 - Rural vac<10 Roll Sect. 1

Parcel Acreage: 4.65

Account No.

Bank Code

Estimated State Aid:

CNTY 21,300,484

TOWN 92,000

PROPERTY TAXPAYER'S BILL OF RIGHTS

The Total Assessed Value of this property is:

The Uniform Percentage of Value used to establish assessments in your municipality was: The assessor estimates the Full Market Value of this property as of July 1, 2015 was:

If you feel your assessment is too high, you have the right to seek a reduction in the future. For further information, please talk to your assessor or go to www.cattco.org/real_property. Please note that the period for filing complaints

on the above assessment has passed.

For more information, call your assessor at 716/492-0961

Value Tax Purpose Full Value Estimate Value Exemption Exemption Tax Purpose Full Value Estimate

PROPERTY TAXES <u>Taxing Purpose</u>	_	Total Tax Levy	% Change From <u>Prior Year</u>	Taxable Assessed Value or Units	Rates per \$1000 or per Unit	Tax Amount	
County Tax - 2017		54,596,538	2.2	14,200.00	12.854959	182.54	
Town Tax - 2017		486,474	0.5	14,200.00	4.152014	58.96	
Arcade Fire	TOTAL	45,669	-13.8	14,200.00	.542396	7.70	
If 65 or over, and this is your primary residence, you may be							
eligible for a Sr. Citizen exemption. You must apply by 3/1.							

PENALTY SCHEDULE		Penalty/Interest	Amount	Total Due	
Due By:	01/31/2017	0.00	249.20	249.20	
	02/28/2017	2.49	249.20	251.69	
	03/31/2017	4.98	249.20	254.18	

TOTAL TAXES DUE

\$249.20

Apply For Third Party Notification By: 12/15/2017

CHECK BOX [] AND RETURN ENTIRE BILL FOR RECEIPT

2017 TOWN & COUNTY TAXES RECEIVER'S STUB

2.49

4.98

02/28/2017

03/31/2017

Bill No. 000042 044200 13.002-1-27.15

Pay By: 01/31/2017 **Bank Code** 0.00 249.20 249.20

249.20

249.20

251.69 TOTAL TAXES DUE 254.18

\$249.20

Baird Barbara M 10745 Osmun Rd Farmersville Station.NY 14065

Town of:

School:

Property Address:

Freedom

Cheney Rd

Yorkshire/pioneer



* For Fiscal Year 01/01/2017 to 12/31/2017

* Warrant Date 01/01/2017

Bill No. Sequence No.

Page No.

MAKE CHECKS PAYABLE TO:

Freedom Tax Collector 1188 Eagle Street POB 89 Sandusky, NY 14133

716-492-0961 ext 1

TO PAY IN PERSON

1188 Eagle St Mon 9:00AM-1PM Wed noon-3PM (Jan only) Thurs 12-3PM (Jan only) & 6-8

Fri 9:00AM-1PM Sat 9:00AM - Noon

Baird Ralph J Baird Barbara M 10745 Osmun Rd

Farmersville Station.NY 14060

SWIS S/B/L ADDRESS & LEGAL DESCRIPTION & CK DIGIT

14.004-1-28.2 044200 Address: 10745 Osmun Rd

Town of: Freedom

Yorkshire/pioneer School:

NYS Tax & Finance School District Code:

110,000

210 - 1 Family Res Roll Sect. 1

Parcel Acreage: 1.45

Account No.

Bank Code

Estimated State Aid:

CNTY 21,300,484

TOWN 92,000

PROPERTY TAXPAYER'S BILL OF RIGHTS

The Total Assessed Value of this property is:

The Uniform Percentage of Value used to establish assessments in your municipality was: 100.00 The assessor estimates the Full Market Value of this property as of July 1, 2015 was: 110,000

If you feel your assessment is too high, you have the right to seek a reduction in the future. For further information, please talk to your assessor or go to www.cattco.org/real_property. Please note that the period for filing complaints on the above assessment has passed.

For more information, call your assessor at 716/492-0961

Value Tax Purpose Full Value Estimate Value Exemption Exemption Tax Purpose Full Value Estimate

PROPERTY TAXES Taxing Purpose	<u>S</u>	Total Tax Levy	% Change From Prior Year	Taxable Assessed Value or Units	Rates per \$1000 or per Unit	Tax Amount
Taxing Ful pose		Total Tax Levy	riidi ieai		or per cint	1 ax Amount
County Tax - 2017		54,596,538	2.2	110,000.00	12.854959	1,414.05
Town Tax - 2017		486,474	0.5	110,000.00	4.152014	456.72
Famersville Fire	TOTAL	18,920	-6.8	110,000.00	.922197	101.44
If 65 or over, and this is your primary residence, you may be						
eligible for a Sr. Citizen exemption. You must apply by 3/1.						

Property description(s): 19 06 03

renaity/interest	Amount	Total Due
0.00	1,972.21	1,972.21
19.72	1,972.21	1,991.93
39.44	1,972.21	2,011.65
	0.00 19.72	0.00 1,972.21 19.72 1,972.21

TOTAL TAXES DUE

\$1,972.21

Apply For Third Party Notification By: 12/15/2017

CHECK BOX [] AND RETURN ENTIRE BILL FOR RECEIPT

Bill No. 000043 2017 TOWN & COUNTY TAXES 044200 14.004-1-28.2 RECEIVER'S STUB Town of: Freedom Pay By: 01/31/2017 **Bank Code** 0.00 1.972.21 1.972.21 School: Yorkshire/pioneer 02/28/2017 19.72 1,972.21 1,991.93 Property Address: 10745 Osmun Rd TOTAL TAXES DUE 03/31/2017 39.44 1,972.21 2,011.65 \$1,972.21

Baird Ralph J Baird Barbara M 10745 Osmun Rd Farmersville Station, NY 14060



* For Fiscal Year 01/01/2017 to 12/31/2017

* Warrant Date 01/01/2017

Bill No. Sequence No.

000044 44 1 of 1

Page No.

MAKE CHECKS PAYABLE TO:

Freedom Tax Collector 1188 Eagle Street POB 89 Sandusky, NY 14133

716-492-0961 ext 1

TO PAY IN PERSON

1188 Eagle St Mon 9:00AM-1PM Wed noon-3PM (Jan only) Thurs 12-3PM (Jan only) & 6-8

Fri 9:00AM-1PM Sat 9:00AM - Noon

BAKER ARTHUR PO Box 30

Freedom, NY 14065

SWIS S/B/L ADDRESS & LEGAL DESCRIPTION & CK DIGIT

6.003-4-27 044200 Address: Sunrise Ln Town of: Freedom

Yorkshire/pioneer School:

NYS Tax & Finance School District Code:

8,600

8,600

100.00

314 - Rural vac<10 Roll Sect. 1

3.48

Parcel Acreage:

Account No.

Bank Code

Estimated State Aid:

CNTY 21,300,484

TOWN 92,000

PROPERTY TAXPAYER'S BILL OF RIGHTS

The Total Assessed Value of this property is:

The Uniform Percentage of Value used to establish assessments in your municipality was: The assessor estimates the Full Market Value of this property as of July 1, 2015 was:

If you feel your assessment is too high, you have the right to seek a reduction in the future. For further information, please talk to your assessor or go to www.cattco.org/real_property. Please note that the period for filing complaints

on the above assessment has passed.

Value Tax Purpose Full Value Estimate Value Exemption Exemption Tax Purpose Full Value Estimate

PROPERTY TAXE	<u>S</u>		% Change From	Taxable Assessed Value or Units	Rates per \$1000	
Taxing Purpose		Total Tax Levy	Prior Year	Tunus Tassessed Value of Chills	or per Unit	Tax Amount
County Tax - 2017		54,596,538	2.2	8,600.00	12.854959	110.55
Town Tax - 2017		486,474	0.5	8,600.00	4.152014	35.71
Arcade Fire	TOTAL	45,669	-13.8	8,600.00	.542396	4.66
If 65 or over, and this is your primary residence, you may be						
eligible for a Sr. Citizen exemption. You must apply by 3/1.						
For more information, call your assessor at 716/492-0961						

Property description(s): 32 06 03 Roger Abell Sd Lot 24

PENALTY SCHEDULE	Penalty/Interest	<u>Amount</u>	Total Due
Due By: 01/31/2017	0.00	150.92	150.92
02/28/2017	1.51	150.92	152.43
03/31/2017	3.02	150.92	153.94

TOTAL TAXES DUE

\$150.92

Apply For Third Party Notification By: 12/15/2017

CHECK BOX [] AND RETURN ENTIRE BILL FOR RECEIPT

Bill No. 000044 2017 TOWN & COUNTY TAXES RECEIVER'S STUB 044200 6.003-4-27 Town of: Freedom Pay By: 01/31/2017 **Bank Code** 0.00 150.92 150.92 School: Yorkshire/pioneer 02/28/2017 1.51 150.92 152.43 Property Address: TOTAL TAXES DUE Sunrise Ln 150.92 03/31/2017 3.02 153.94 \$150.92

BAKER ARTHUR PO Box 30 Freedom, NY 14065



* For Fiscal Year 01/01/2017 to 12/31/2017

* Warrant Date 01/01/2017

Bill No. Sequence No.

000045 45 1 of 1

Page No.

MAKE CHECKS PAYABLE TO:

Freedom Tax Collector 1188 Eagle Street POB 89 Sandusky, NY 14133

716-492-0961 ext 1

TO PAY IN PERSON

1188 Eagle St Mon 9:00AM-1PM Wed noon-3PM (Jan only) Thurs 12-3PM (Jan only) & 6-8

Fri 9:00AM-1PM Sat 9:00AM - Noon

Baker Arthur J PO Box 30 Freedom, NY 14065

SWIS S/B/L ADDRESS & LEGAL DESCRIPTION & CK DIGIT

6.003-3-1.5 044200 Address: 1485 Sparks Rd Town of: Freedom

School: Yorkshire/pioneer

NYS Tax & Finance School District Code:

167,700

100.00

167,700

283 - Res w/Comuse Roll Sect. 1 Parcel Acreage: 3.60

Account No.

Bank Code

Estimated State Aid:

CNTY 21,300,484

TOWN 92,000

PROPERTY TAXPAYER'S BILL OF RIGHTS

The Total Assessed Value of this property is:

For more information, call your assessor at 716/492-0961

The Uniform Percentage of Value used to establish assessments in your municipality was: The assessor estimates the Full Market Value of this property as of July 1, 2015 was:

If you feel your assessment is too high, you have the right to seek a reduction in the future. For further information, please talk to your assessor or go to www.cattco.org/real_property. Please note that the period for filing complaints on the above assessment has passed.

Value Tax Purpose Full Value Estimate Value Exemption Exemption Tax Purpose Full Value Estimate

PROPERTY TAX	<u>ES</u>		% Change From	Taxable Assessed Value or Units	Rates per \$1000	
Taxing Purpose		Total Tax Levy	Prior Year		or per Unit	Tax Amount
County Tax - 2017		54,596,538	2.2	167,700.00	12.854959	2,155.78
Town Tax - 2017		486,474	0.5	167,700.00	4.152014	696.29
Arcade Fire	TOTAL	45,669	-13.8	167,700.00	.542396	90.96
If 65 or over, and this is your primary residence, you may be						
eligible for a Sr. Cit	tizen exemption.	You must apply by 3/1.				

Property description(s): 40 06 03

Penalty/Interest	Amount	<u> 1 otal Due</u>
0.00	2,943.03	2,943.03
29.43	2,943.03	2,972.46
58.86	2,943.03	3,001.89
	29.43	0.00 2,943.03 29.43 2,943.03

TOTAL TAXES DUE

\$2,943.03

Apply For Third Party Notification By: 12/15/2017

CHECK BOX [] AND RETURN ENTIRE BILL FOR RECEIPT

Bill No. 000045 2017 TOWN & COUNTY TAXES 044200 RECEIVER'S STUB 6.003-3-1.5 Freedom Town of: Pay By: 01/31/2017 **Bank Code** 0.00 2,943.03 2,943.03 School: Yorkshire/pioneer 02/28/2017 29.43 2,943.03 2,972.46 Property Address: TOTAL TAXES DUE 1485 Sparks Rd 03/31/2017 58.86 2,943.03 3,001.89 \$2,943.03



* For Fiscal Year 01/01/2017 to 12/31/2017

* Warrant Date 01/01/2017

Bill No. Sequence No.

000046 46 1 of 1

Page No.

MAKE CHECKS PAYABLE TO:

Freedom Tax Collector

Sandusky, NY 14133

716-492-0961 ext 1

1188 Eagle Street POB 89

TO PAY IN PERSON 1188 Eagle St Mon 9:00AM-1PM

Wed noon-3PM (Jan only)

Fri 9:00AM-1PM

Sat 9:00AM - Noon

Thurs 12-3PM (Jan only) & 6-8

6.003-4-3.2 044200

Address: 991 Bray Rd Town of: Freedom

School: Yorkshire/pioneer

NYS Tax & Finance School District Code:

12,000

100.00

12,000

SWIS S/B/L ADDRESS & LEGAL DESCRIPTION & CK DIGIT

210 - 1 Family Res Roll Sect. 1 **Parcel Dimensions:** 95.00 X 435.25

Account No.

Estimated State Aid:

Bank Code

CNTY 21,300,484

TOWN 92,000

Baker Arthur J PO Box 30 Freedom, NY 14065

PROPERTY TAXPAYER'S BILL OF RIGHTS

The Total Assessed Value of this property is:

The Uniform Percentage of Value used to establish assessments in your municipality was: The assessor estimates the Full Market Value of this property as of July 1, 2015 was:

If you feel your assessment is too high, you have the right to seek a reduction in the future. For further information, please talk to your assessor or go to www.cattco.org/real_property. Please note that the period for filing complaints on the above assessment has passed.

Value Tax Purpose Full Value Estimate Value Exemption Exemption Tax Purpose Full Value Estimate

PROPERTY TAXI Taxing Purpose	<u>ES</u>	Total Tax Levy	% Change From <u>Prior Year</u>	Taxable Assessed Value or Units	Rates per \$1000 or per Unit	Tax Amount	
County Tax - 2017		54,596,538	2.2	12,000.00	12.854959	154.26	
Town Tax - 2017		486,474	0.5	12,000.00	4.152014	49.82	
Arcade Fire	TOTAL	45,669	-13.8	12,000.00	.542396	6.51	
If 65 or over, and this is your primary residence, you may be							
eligible for a Sr. Citizen exemption. You must apply by 3/1.							
For more informatio	For more information, call your assessor at 716/492-0961						

Roger Abell Sub Div Property description(s): 32 06 03

Penalty/Interest	<u>Amount</u>	Total Due
0.00	210.59	210.59
2.11	210.59	212.70
4.21	210.59	214.80
	0.00 2.11	0.00 210.59 2.11 210.59

TOTAL TAXES DUE

\$210.59

Apply For Third Party Notification By: 12/15/2017

CHECK BOX [] AND RETURN ENTIRE BILL FOR RECEIPT

Bill No. 000046 2017 TOWN & COUNTY TAXES 044200 RECEIVER'S STUB 6.003-4-3.2 Freedom Town of: Pay By: 01/31/2017 **Bank Code** 0.00 210.59 210.59 School: Yorkshire/pioneer 02/28/2017 2.11 210.59 212.70 Property Address: 991 Bray Rd TOTAL TAXES DUE 03/31/2017 210.59 214.80 4.21 \$210.59



* For Fiscal Year 01/01/2017 to 12/31/2017

* Warrant Date 01/01/2017

Bill No. Sequence No.

Page No.

000047

47 1 of 1

MAKE CHECKS PAYABLE TO: TO PAY IN PERSON

Freedom Tax Collector 1188 Eagle Street POB 89 Sandusky, NY 14133

716-492-0961 ext 1

1188 Eagle St Mon 9:00AM-1PM Wed noon-3PM (Jan only) Thurs 12-3PM (Jan only) & 6-8 Fri 9:00AM-1PM

Sat 9:00AM - Noon

Town of: Freedom

044200

Address:

School: Yorkshire/pioneer

6.003-4-11

NYS Tax & Finance School District Code: 312 - Vac w/imprv Roll Sect. 1

SWIS S/B/L ADDRESS & LEGAL DESCRIPTION & CK DIGIT

11985 Sunrise Ln

Parcel Dimensions: 150.00 X 200.00

Account No.

Bank Code

PROPERTY TAXPAYER'S BILL OF RIGHTS

Baker Arthur J

Freedom, NY 14065

PO Box 30

Estimated State Aid:

CNTY 21,300,484

TOWN 92,000

The Total Assessed Value of this property is:

For more information, call your assessor at 716/492-0961

6,300 100.00

The Uniform Percentage of Value used to establish assessments in your municipality was: The assessor estimates the Full Market Value of this property as of July 1, 2015 was: 6,300

If you feel your assessment is too high, you have the right to seek a reduction in the future. For further information, please talk to your assessor or go to www.cattco.org/real_property. Please note that the period for filing complaints on the above assessment has passed.

Value Tax Purpose Full Value Estimate Value Exemption Exemption Tax Purpose Full Value Estimate

PROPERTY TAX Taxing Purpose	<u>XES</u>	Total Tax Levy	% Change From <u>Prior Year</u>	Taxable Assessed Value or Units	Rates per \$1000 or per Unit	Tax Amount
County Tax - 2017	7	54,596,538	2.2	6,300.00	12.854959	80.99
Town Tax - 2017		486,474	0.5	6,300.00	4.152014	26.16
Arcade Fire	TOTAL	45,669	-13.8	6,300.00	.542396	3.42
If 65 or over, and	this is your prima	ry residence, you may be				
eligible for a Sr. C	itizen exemption	You must apply by 3/1.				

Property description(s): 32 06 03 Wading Pond Roger Abell Sub Div

1 charty/interest	<u>Amount</u>	Total Due	TOTAL TAVECDIE
0.00	110.57	110.57	TOTAL TAXES DUE
1.11	110.57	111.68	
2.21	110.57	112.78	
	1.11	0.00 110.57 1.11 110.57	0.00 110.57 110.57 1.11 110.57 111.68

\$110.57

Apply For Third Party Notification By: 12/15/2017

CHECK BOX [] AND RETURN ENTIRE BILL FOR RECEIPT

Bill No. 000047 2017 TOWN & COUNTY TAXES RECEIVER'S STUB 044200 6.003-4-11 Town of: Freedom Pay By: 01/31/2017 **Bank Code** 0.00 110.57 110.57 School: Yorkshire/pioneer 02/28/2017 1.11 110.57 111.68 Property Address: TOTAL TAXES DUE 11985 Sunrise Ln 03/31/2017 2.21 110.57 112.78 \$110.57



* For Fiscal Year 01/01/2017 to 12/31/2017

* Warrant Date 01/01/2017

Bill No. Sequence No.

1.45

48

000048 Page No. 1 of 1

MAKE CHECKS PAYABLE TO:

Freedom Tax Collector 1188 Eagle Street POB 89 Sandusky, NY 14133

716-492-0961 ext 1

TO PAY IN PERSON

Sat 9:00AM - Noon

1188 Eagle St Mon 9:00AM-1PM Wed noon-3PM (Jan only) Thurs 12-3PM (Jan only) & 6-8 Fri 9:00AM-1PM

Baker Arthur J PO Box 30

Freedom, NY 14065

SWIS S/B/L ADDRESS & LEGAL DESCRIPTION & CK DIGIT

044200 6.003-4-26.1 Address: Sunrise Ln Town of: Freedom

Yorkshire/pioneer School:

NYS Tax & Finance School District Code:

34,000

100.00

34,000

260 - Seasonal res Roll Sect. 1

Parcel Acreage: Account No.

Bank Code

Estimated State Aid:

CNTY 21,300,484

TOWN 92,000

PROPERTY TAXPAYER'S BILL OF RIGHTS

The Total Assessed Value of this property is:

The Uniform Percentage of Value used to establish assessments in your municipality was: The assessor estimates the Full Market Value of this property as of July 1, 2015 was:

If you feel your assessment is too high, you have the right to seek a reduction in the future. For further information, please talk to your assessor or go to www.cattco.org/real_property. Please note that the period for filing complaints

on the above assessment has passed.

Value Tax Purpose Full Value Estimate Value Exemption Exemption Tax Purpose Full Value Estimate

PROPERTY TAXI Taxing Purpose	<u>ES</u>	Total Tax Levy	% Change From <u>Prior Year</u>	Taxable Assessed Value or Units	Rates per \$1000 or per Unit	Tax Amount
				24.000.00	12.05.1050	105.05
County Tax - 2017		54,596,538	2.2	34,000.00	12.854959	437.07
Town Tax - 2017		486,474	0.5	34,000.00	4.152014	141.17
Arcade Fire	TOTAL	45,669	-13.8	34,000.00	.542396	18.44
If 65 or over, and this is your primary residence, you may be						
eligible for a Sr. Citizen exemption. You must apply by 3/1.						
For more information, call your assessor at 716/492-0961						

Property description(s): 32	06 03 Lots	s 22 R Abell Sd	Ff 398.70
PENALTY SCHEDULE	Penalty/Interest	Amount	Total Due
Due By: 01/31/2017	0.00	596.68	596.68
02/28/2017	5.97	596.68	602.65
03/31/2017	11.93	596.68	608.61

TOTAL TAXES DUE

\$596.68

Apply For Third Party Notification By: 12/15/2017

CHECK BOX [] AND RETURN ENTIRE BILL FOR RECEIPT

Bill No. 000048 2017 TOWN & COUNTY TAXES 044200 6.003-4-26.1 RECEIVER'S STUB Town of: Freedom Pay By: 01/31/2017 **Bank Code** 0.00 596.68 596.68 School: Yorkshire/pioneer 02/28/2017 5.97 596.68 602.65 Property Address: TOTAL TAXES DUE Sunrise Ln 03/31/2017 11.93 596.68 608.61 \$596.68



* For Fiscal Year 01/01/2017 to 12/31/2017

* Warrant Date 01/01/2017

Bill No. Sequence No.

000049 49

1 of 1

Page No.

MAKE CHECKS PAYABLE TO:

Freedom Tax Collector 1188 Eagle Street POB 89 Sandusky, NY 14133

716-492-0961 ext 1

TO PAY IN PERSON

1188 Eagle St Mon 9:00AM-1PM Wed noon-3PM (Jan only) Thurs 12-3PM (Jan only) & 6-8 Fri 9:00AM-1PM

Sat 9:00AM - Noon

Baker Arthur J PO Box 30 Freedom, NY 14065

SWIS S/B/L ADDRESS & LEGAL DESCRIPTION & CK DIGIT

6.003-4-26.2 044200 Address: Sunrise Ln Town of: Freedom

Yorkshire/pioneer School:

NYS Tax & Finance School District Code: 314 - Rural vac<10 Roll Sect. 1

7,700

7,700

100.00

Parcel Dimensions: 143.20 X 0.00

Account No.

Bank Code

Estimated State Aid:

CNTY 21,300,484

TOWN 92,000

PROPERTY TAXPAYER'S BILL OF RIGHTS

The Total Assessed Value of this property is:

The Uniform Percentage of Value used to establish assessments in your municipality was: The assessor estimates the Full Market Value of this property as of July 1, 2015 was:

If you feel your assessment is too high, you have the right to seek a reduction in the future. For further information, please talk to your assessor or go to www.cattco.org/real_property. Please note that the period for filing complaints on the above assessment has passed.

Value Tax Purpose Full Value Estimate Value Exemption Exemption Tax Purpose Full Value Estimate

PROPERTY TAXI	E <u>S</u>		% Change From	Taxable Assessed Value or Units	Rates per \$1000	
Taxing Purpose		Total Tax Levy	Prior Year		or per Unit	Tax Amount
County Tax - 2017		54,596,538	2.2	7,700.00	12.854959	98.98
Town Tax - 2017		486,474	0.5	7,700.00	4.152014	31.97
Arcade Fire	TOTAL	45,669	-13.8	7,700.00	.542396	4.18
If 65 or over, and this is your primary residence, you may be						
eligible for a Sr. Citizen exemption. You must apply by 3/1.						
For more information, call your assessor at 716/492-0961						

Property description(s): 32 06 03

PENALTY SCHEDULE	Penaity/Interest	<u>Amount</u>	Total Due
Due By: 01/31/2017	0.00	135.13	135.13
02/28/2017	1.35	135.13	136.48
03/31/2017	2.70	135.13	137.83

TOTAL TAXES DUE

\$135.13

Apply For Third Party Notification By: 12/15/2017

CHECK BOX [] AND RETURN ENTIRE BILL FOR RECEIPT

Bill No. 000049 2017 TOWN & COUNTY TAXES 044200 6.003-4-26.2 RECEIVER'S STUB Town of: Freedom Pay By: 01/31/2017 **Bank Code** 0.00 135.13 135.13 School: Yorkshire/pioneer 02/28/2017 1.35 135.13 136.48 Property Address: TOTAL TAXES DUE Sunrise Ln 03/31/2017 2.70 135.13 137.83 \$135.13



* For Fiscal Year 01/01/2017 to 12/31/2017

* Warrant Date 01/01/2017

Bill No. Sequence No.

000050 50 1 of 1

Page No.

MAKE CHECKS PAYABLE TO:

Freedom Tax Collector 1188 Eagle Street POB 89 Sandusky, NY 14133

716-492-0961 ext 1

TO PAY IN PERSON

1188 Eagle St Mon 9:00AM-1PM Wed noon-3PM (Jan only) Thurs 12-3PM (Jan only) & 6-8 Fri 9:00AM-1PM

Sat 9:00AM - Noon

Baker Arthur J 1485 Sparks Rd PO Box 30 Freedom, NY 14065

SWIS S/B/L ADDRESS & LEGAL DESCRIPTION & CK DIGIT

044200 6.003-4-28 Address: Sunrise Ln **Town of:** Freedom

School: Yorkshire/pioneer

NYS Tax & Finance School District Code:

8,900

8,900

100.00

314 - Rural vac<10 **Roll Sect.** 1 **Parcel Acreage:** 2.68

Account No. 0734

Bank Code

Estimated State Aid:

CNTY 21,300,484

TOWN 92,000

PROPERTY TAXPAYER'S BILL OF RIGHTS

The Total Assessed Value of this property is:

The **Uniform Percentage of Value** used to establish assessments in your municipality was:

The assessor estimates the **Full Market Value** of this property **as of July 1, 2015 was:**

If you feel your assessment is too high, you have the right to seek a reduction in the future. For further information, please talk to your assessor or go to www.cattco.org/real_property. Please note that the period for filing complaints on the above assessment has passed.

Exemption Value Tax Purpose Full Value Estimate Exemption Value Tax Purpose Full Value Estimate

PROPERTY TAXE	E <u>S</u>	m	% Change From	Taxable Assessed Value or Units	Rates per \$1000	T
Taxing Purpose		Total Tax Levy	Prior Year		<u>or per Unit</u>	Tax Amount
County Tax - 2017		54,596,538	2.2	8,900.00	12.854959	114.41
Town Tax - 2017		486,474	0.5	8,900.00	4.152014	36.95
Arcade Fire	TOTAL	45,669	-13.8	8,900.00	.542396	4.83
If 65 or over, and this is your primary residence, you may be						
eligible for a Sr. Citizen exemption. You must apply by 3/1.						
For more information, call your assessor at 716/492-0961						

Property description(s): 32 06 03 Roger Abell Sd Lot 25

PENALTY SCHEDULE	Penalty/Interest	<u>Amount</u>	Total Due
Due By: 01/31/2017	0.00	156.19	156.19
02/28/2017	1.56	156.19	157.75
03/31/2017	3.12	156.19	159.31

TOTAL TAXES DUE

\$156.19

Apply For Third Party Notification By: 12/15/2017

Taxes paid by _____CA CH

CHECK BOX [] AND RETURN ENTIRE BILL FOR RECEIPT

Bill No. 000050 2017 TOWN & COUNTY TAXES RECEIVER'S STUB 044200 6.003-4-28 Town of: Freedom Pay By: 01/31/2017 **Bank Code** 0.00 156.19 156.19 School: Yorkshire/pioneer 02/28/2017 1.56 156.19 157.75 Property Address: TOTAL TAXES DUE Sunrise Ln 03/31/2017 156.19 159.31 3.12 \$156.19

Baker Arthur J 1485 Sparks Rd PO Box 30 Freedom, NY 14065



* For Fiscal Year 01/01/2017 to 12/31/2017

* Warrant Date 01/01/2017

Bill No. Sequence No.

8.55

000051 51 1 of 1

Page No.

MAKE CHECKS PAYABLE TO:

Freedom Tax Collector 1188 Eagle Street POB 89 Sandusky, NY 14133

716-492-0961 ext 1

TO PAY IN PERSON

1188 Eagle St Mon 9:00AM-1PM Wed noon-3PM (Jan only) Thurs 12-3PM (Jan only) & 6-8 Fri 9:00AM-1PM

Sat 9:00AM - Noon

Baker Arthur J 1485 Sparks Rd PO Box 30 Freedom, NY 14065

SWIS S/B/L ADDRESS & LEGAL DESCRIPTION & CK DIGIT

6.003-4-32 044200

Address: 11747 Sunrise Ln

Town of: Freedom

School: Yorkshire/pioneer

NYS Tax & Finance School District Code:

129,600

100.00

129,600

210 - 1 Family Res Roll Sect. 1

Parcel Acreage: Account No.

Bank Code

Estimated State Aid:

CNTY 21,300,484

TOWN 92,000

PROPERTY TAXPAYER'S BILL OF RIGHTS

The Total Assessed Value of this property is:

The Uniform Percentage of Value used to establish assessments in your municipality was: The assessor estimates the Full Market Value of this property as of July 1, 2015 was:

If you feel your assessment is too high, you have the right to seek a reduction in the future. For further information, please talk to your assessor or go to www.cattco.org/real_property. Please note that the period for filing complaints on the above assessment has passed.

Value Tax Purpose Full Value Estimate Value Exemption Exemption Tax Purpose Full Value Estimate

PROPERTY TAXI Taxing Purpose	<u>ES</u>	Total Tax Levy	% Change From <u>Prior Year</u>	Taxable Assessed Value or Units	Rates per \$1000 or per Unit	Tax Amount
County Tax - 2017		54,596,538	2.2	129,600.00	12.854959	1,666.00
Town Tax - 2017		486,474	0.5	129,600.00	4.152014	538.10
Arcade Fire	TOTAL	45,669	-13.8	129,600.00	.542396	70.29
If 65 or over, and this is your primary residence, you may be						
eligible for a Sr. Citizen exemption. You must apply by 3/1.						
For more information, call your assessor at 716/492-0961						

Property description(s): 31 06 03 Roger Abell Sd Lot 29

PENALTY SCHEDULE	Penalty/Interest	<u>Amount</u>	Total Due
Due By: 01/31/2017	0.00	2,274.39	2,274.39
02/28/2017	22.74	2,274.39	2,297.13
03/31/2017	45.49	2,274.39	2,319.88

TOTAL TAXES DUE

\$2,274.39

Apply For Third Party Notification By: 12/15/2017

CHECK BOX [] AND RETURN ENTIRE BILL FOR RECEIPT

Bill No. 000051 2017 TOWN & COUNTY TAXES RECEIVER'S STUB 044200 6.003-4-32 Town of: Freedom Pay By: 01/31/2017 **Bank Code** 0.00 2,274,39 2,274,39 School: Yorkshire/pioneer 02/28/2017 22.74 2,274.39 2,297.13 Property Address: TOTAL TAXES DUE 11747 Sunrise Ln 03/31/2017 45.49 2,274.39 2,319.88 \$2,274.39

Baker Arthur J 1485 Sparks Rd PO Box 30 Freedom, NY 14065



* For Fiscal Year 01/01/2017 to 12/31/2017

* Warrant Date 01/01/2017

Bill No. Sequence No.

000052 52

Page No. 1 of 1

MAKE CHECKS PAYABLE TO:

Freedom Tax Collector 1188 Eagle Street POB 89 Sandusky, NY 14133

716-492-0961 ext 1

TO PAY IN PERSON

1188 Eagle St Mon 9:00AM-1PM Wed noon-3PM (Jan only) Thurs 12-3PM (Jan only) & 6-8 Fri 9:00AM-1PM

Sat 9:00AM - Noon

Baker Arthur J PO Box 30 Freedom, NY 14065

SWIS S/B/L ADDRESS & LEGAL DESCRIPTION & CK DIGIT

6.003-5-2.1 044200 Address: Sunrise Ln Town of: Freedom

Yorkshire/pioneer School:

NYS Tax & Finance School District Code:

44,000

100.00

44,000

322 - Rural vac>10 Roll Sect. 1 Parcel Acreage: 46.81

Account No.

Bank Code

Estimated State Aid:

CNTY 21,300,484

TOWN 92,000

PROPERTY TAXPAYER'S BILL OF RIGHTS

The Total Assessed Value of this property is:

For more information, call your assessor at 716/492-0961

The Uniform Percentage of Value used to establish assessments in your municipality was: The assessor estimates the Full Market Value of this property as of July 1, 2015 was:

If you feel your assessment is too high, you have the right to seek a reduction in the future. For further information, please talk to your assessor or go to www.cattco.org/real_property. Please note that the period for filing complaints on the above assessment has passed.

Value Tax Purpose Full Value Estimate Value Exemption Exemption Tax Purpose Full Value Estimate

PROPERTY TAX Taxing Purpose	ŒS	Total Tax Levy	% Change From <u>Prior Year</u>	Taxable Assessed Value or Units	Rates per \$1000 or per Unit	Tax Amount
County Tax - 2017		54,596,538	2.2	44,000.00	12.854959	565.62
Town Tax - 2017		486,474	0.5	44,000.00	4.152014	182.69
Arcade Fire	TOTAL	45,669	-13.8	44,000.00	.542396	23.87
If 65 or over, and this is your primary residence, you may be						
eligible for a Sr. Ci	itizen exemption.	You must apply by 3/1.				

Property description(s): 31 06 03

Penalty/Interest	<u>Amount</u>	Total Due
0.00	772.18	772.18
7.72	772.18	779.90
15.44	772.18	787.62
	0.00 7.72	7.72 772.18

TOTAL TAXES DUE

\$772.18

Apply For Third Party Notification By: 12/15/2017

CHECK BOX [] AND RETURN ENTIRE BILL FOR RECEIPT

Bill No. 000052 2017 TOWN & COUNTY TAXES 044200 RECEIVER'S STUB 6.003-5-2.1 Town of: Freedom Pay By: 01/31/2017 **Bank Code** 0.00 772.18 772.18 School: Yorkshire/pioneer 02/28/2017 7.72 772.18 779.90 Property Address: TOTAL TAXES DUE Sunrise Ln 03/31/2017 15.44 772.18 787.62 \$772.18



* For Fiscal Year 01/01/2017 to 12/31/2017

* Warrant Date 01/01/2017

Bill No. Sequence No.

000053 53 1 of 1

Page No.

MAKE CHECKS PAYABLE TO:

Freedom Tax Collector 1188 Eagle Street POB 89 Sandusky, NY 14133

716-492-0961 ext 1

TO PAY IN PERSON

1188 Eagle St Mon 9:00AM-1PM Wed noon-3PM (Jan only) Thurs 12-3PM (Jan only) & 6-8

Fri 9:00AM-1PM Sat 9:00AM - Noon

Baker Arthur J. PO Box 30 Freedom, NY 14065

SWIS S/B/L ADDRESS & LEGAL DESCRIPTION & CK DIGIT

6.003-4-33 044200

Address: 11713 Sunrise Ln

Town of: Freedom

School: Yorkshire/pioneer

NYS Tax & Finance School District Code:

37,100

100.00

37,100

260 - Seasonal res Roll Sect. 1

Parcel Dimensions: 186.00 X 401.80

Account No.

Bank Code

Estimated State Aid:

CNTY 21,300,484

TOWN 92,000

PROPERTY TAXPAYER'S BILL OF RIGHTS

The Total Assessed Value of this property is:

The Uniform Percentage of Value used to establish assessments in your municipality was:

The assessor estimates the Full Market Value of this property as of July 1, 2015 was:

If you feel your assessment is too high, you have the right to seek a reduction in the future. For further information,

please talk to your assessor or go to www.cattco.org/real_property. Please note that the period for filing complaints on the above assessment has passed.

Value Tax Purpose Full Value Estimate Value Exemption Exemption Tax Purpose Full Value Estimate

PROPERTY TAX Taxing Purpose	<u>ES</u>	Total Tax Levy	% Change From Prior Year	Taxable Assessed Value or Units	Rates per \$1000 or per Unit	Tax Amount
County Tax - 2017		54,596,538	2.2	37,100.00	12.854959	476.92
Town Tax - 2017		486,474	0.5	37,100.00	4.152014	154.04
Arcade Fire	TOTAL	45,669	-13.8	37,100.00	.542396	20.12
If 65 or over, and this is your primary residence, you may be						
eligible for a Sr. Citizen exemption. You must apply by 3/1.						
For more information, call your assessor at 716/492-0961						

Roger Abell Sd Lot 32 Property description(s): 31 06 03

PENALTY SCHEDULE	Penalty/Interest	<u>Amount</u>	Total Due
Due By: 01/31/2017	0.00	651.08	651.08
02/28/2017	6.51	651.08	657.59
03/31/2017	13.02	651.08	664.10

TOTAL TAXES DUE

\$651.08

Apply For Third Party Notification By: 12/15/2017

CHECK BOX [] AND RETURN ENTIRE BILL FOR RECEIPT

Bill No. 000053 2017 TOWN & COUNTY TAXES 044200 RECEIVER'S STUB 6.003-4-33 Town of: Freedom Pay By: 01/31/2017 **Bank Code** 0.00 651.08 651.08 School: Yorkshire/pioneer 02/28/2017 6.51 651.08 657.59 Property Address: TOTAL TAXES DUE 11713 Sunrise Ln 651.08 03/31/2017 13.02 664.10 \$651.08



* For Fiscal Year 01/01/2017 to 12/31/2017

* Warrant Date 01/01/2017

Bill No. Sequence No.

000054 54

Page No. 1 of 1

MAKE CHECKS PAYABLE TO:

Freedom Tax Collector 1188 Eagle Street POB 89 Sandusky, NY 14133

716-492-0961 ext 1

TO PAY IN PERSON

1188 Eagle St Mon 9:00AM-1PM Wed noon-3PM (Jan only) Thurs 12-3PM (Jan only) & 6-8

Fri 9:00AM-1PM Sat 9:00AM - Noon

Baker Arthur J. PO Box 30 Freedom, NY 14065 SWIS S/B/L ADDRESS & LEGAL DESCRIPTION & CK DIGIT

6.003-4-34 044200

Address: 31 Baker St (Off Bray)

Town of: Freedom

School: Yorkshire/pioneer

NYS Tax & Finance School District Code:

314 - Rural vac<10 Roll Sect. 1

1.94

Account No.

Bank Code

Parcel Acreage:

CNTY 21,300,484 **Estimated State Aid:**

7,600

7,600

100.00

TOWN 92,000

PROPERTY TAXPAYER'S BILL OF RIGHTS

The Total Assessed Value of this property is:

The Uniform Percentage of Value used to establish assessments in your municipality was: The assessor estimates the Full Market Value of this property as of July 1, 2015 was:

If you feel your assessment is too high, you have the right to seek a reduction in the future. For further information, please talk to your assessor or go to www.cattco.org/real_property. Please note that the period for filing complaints

on the above assessment has passed.

For more information, call your assessor at 716/492-0961

Value Tax Purpose Full Value Estimate Value Exemption Exemption Tax Purpose Full Value Estimate

PROPERTY TAXES Taxing Purpose		Total Tax Levy	% Change From <u>Prior Year</u>	Taxable Assessed Value or Units	Rates per \$1000 or per Unit	Tax Amount
County Tax - 2017		54,596,538	2.2	7,600.00	12.854959	97.70
Town Tax - 2017		486,474	0.5	7,600.00	4.152014	31.56
Arcade Fire	TOTAL	45,669	-13.8	7,600.00	.542396	4.12
If 65 or over, and this is your primary residence, you may be						
eligible for a Sr. Citize	en exemption.	You must apply by 3/1.				

Property description(s): 31 06 03 Roger Abell Sd Lot 31

Penaity/Interest	Amount	<u> 1 otai Due</u>
0.00	133.38	133.38
1.33	133.38	134.71
2.67	133.38	136.05
	0.00 1.33	0.00 133.38 1.33 133.38

TOTAL TAXES DUE

\$133.38

Apply For Third Party Notification By: 12/15/2017

CHECK BOX [] AND RETURN ENTIRE BILL FOR RECEIPT

Bill No. 000054 2017 TOWN & COUNTY TAXES 044200 RECEIVER'S STUB 6.003-4-34 Freedom Town of: Pay By: 01/31/2017 **Bank Code** 0.00 133.38 133.38 School: Yorkshire/pioneer 02/28/2017 1.33 133.38 134.71 Property Address: 31 Baker St (Off Bray) TOTAL TAXES DUE 03/31/2017 133.38 136.05 2.67 \$133.38



* For Fiscal Year 01/01/2017 to 12/31/2017

* Warrant Date 01/01/2017

Bill No. Sequence No.

3.95

000055 55

Page No.

1 of 1

MAKE CHECKS PAYABLE TO:

Freedom Tax Collector 1188 Eagle Street POB 89 Sandusky, NY 14133

TO PAY IN PERSON

1188 Eagle St Mon 9:00AM-1PM Wed noon-3PM (Jan only) Thurs 12-3PM (Jan only) & 6-8

Fri 9:00AM-1PM Sat 9:00AM - Noon

716-492-0961 ext 1

Baker Elisabeth J Baker Phyllis J Russell Patricia A 30 Bigelow Rd

Cheektowaga, NY 14225

SWIS S/B/L ADDRESS & LEGAL DESCRIPTION & CK DIGIT

22.002-2-18 044200

Address: 10226 Delevan-Elton Rd

Town of: Freedom

School: Yorkshire/pioneer

NYS Tax & Finance School District Code:

63,300

100.00

63,300

210 - 1 Family Res Roll Sect. 1

Parcel Acreage:

Account No.

Bank Code

Estimated State Aid:

CNTY 21,300,484

TOWN 92,000

PROPERTY TAXPAYER'S BILL OF RIGHTS

The Total Assessed Value of this property is:

The Uniform Percentage of Value used to establish assessments in your municipality was: The assessor estimates the Full Market Value of this property as of July 1, 2015 was:

If you feel your assessment is too high, you have the right to seek a reduction in the future. For further information, please talk to your assessor or go to www.cattco.org/real_property. Please note that the period for filing complaints

on the above assessment has passed.

For more information, call your assessor at 716/492-0961

Value Tax Purpose Full Value Estimate Value Exemption Exemption Tax Purpose Full Value Estimate

PROPERTY TAX Taxing Purpose	<u>ES</u>	Total Tax Levy	% Change From <u>Prior Year</u>	Taxable Assessed Value or Units	Rates per \$1000 or per Unit	Tax Amount
County Tax - 2017		54,596,538	2.2	63,300.00	12.854959	813.72
Town Tax - 2017		486,474	0.5	63,300.00	4.152014	262.82
Delevan Fire	TOTAL	10,000	0.0	63,300.00	.422232	26.73
If 65 or over, and this is your primary residence, you may be						
eligible for a Sr. Ci	tizen exemption	You must apply by 3/1.				

Property description(s): 18 06 04

PENALTY SCHI	EDULE <u>Penaity/Int</u>	erest Amount	Total Due
Due By: 01/31/20	0.0	00 1,103.27	7 1,103.27
02/28/20	11.0	1,103.27	7 1,114.30
03/31/20	22.0	1,103.27	7 1,125.34

TOTAL TAXES DUE

\$1,103.27

Apply For Third Party Notification By: 12/15/2017

CHECK BOX [] AND RETURN ENTIRE BILL FOR RECEIPT

Bill No. 000055 2017 TOWN & COUNTY TAXES 044200 RECEIVER'S STUB 22.002-2-18 Town of: Freedom Pay By: 01/31/2017 **Bank Code** 0.00 1.103.27 1.103.27 School: Yorkshire/pioneer 02/28/2017 11.03 1,103.27 1,114.30 Property Address: TOTAL TAXES DUE 10226 Delevan-Elton Rd 03/31/2017 22.07 1,103.27 1,125.34 \$1,103.27

Baker Elisabeth J Baker Phyllis J Russell Patricia A 30 Bigelow Rd Cheektowaga, NY 14225



* For Fiscal Year 01/01/2017 to 12/31/2017

* Warrant Date 01/01/2017

Bill No. Sequence No.

000056 56 1 of 1

Page No.

MAKE CHECKS PAYABLE TO:

Freedom Tax Collector 1188 Eagle Street POB 89 Sandusky, NY 14133

716-492-0961 ext 1

TO PAY IN PERSON

1188 Eagle St Mon 9:00AM-1PM Wed noon-3PM (Jan only) Thurs 12-3PM (Jan only) & 6-8

Fri 9:00AM-1PM Sat 9:00AM - Noon

Baker Michael H Baker Barbara A 1900 Clear Meadow Dr Freedom, NY 14065

SWIS S/B/L ADDRESS & LEGAL DESCRIPTION & CK DIGIT

5.004-1-15.10 044200

Address: 1900 Clear Meadow Dr

Town of: Freedom

School: Yorkshire/pioneer

NYS Tax & Finance School District Code:

154.800

100.00

154,800

210 - 1 Family Res Roll Sect. 1

8.00

Parcel Acreage:

Account No.

Bank Code

Estimated State Aid:

CNTY 21,300,484

TOWN 92,000

PROPERTY TAXPAYER'S BILL OF RIGHTS

The Total Assessed Value of this property is:

The Uniform Percentage of Value used to establish assessments in your municipality was:

The assessor estimates the Full Market Value of this property as of July 1, 2015 was:

If you feel your assessment is too high, you have the right to seek a reduction in the future. For further information,

please talk to your assessor or go to www.cattco.org/real_property. Please note that the period for filing complaints on the above assessment has passed.

For more information, call your assessor at 716/492-0961

Value Tax Purpose Full Value Estimate Value Exemption Exemption Tax Purpose Full Value Estimate

PROPERTY TAX Taxing Purpose		Total Tax Levy	% Change From <u>Prior Year</u>	Taxable Assessed Value or Units	Rates per \$1000 or per Unit	Tax Amount
County Tax - 2017	7	54,596,538	2.2	154,800.00	12.854959	1,989.95
Town Tax - 2017		486,474	0.5	154,800.00	4.152014	642.73
Arcade Fire	TOTAL	45,669	-13.8	154,800.00	.542396	83.96
If 65 or over, and this is your primary residence, you may be						
eligible for a Sr. C	itizen exemption	You must apply by 3/1				

Property description(s): 15 06 04

PENALTY S	SCHEDULE	Penaity/Interest	<u>Amount</u>	Total Due
Due By: 01/	/31/2017	0.00	2,716.64	2,716.64
02/	/28/2017	27.17	2,716.64	2,743.81
03/	/31/2017	54.33	2,716.64	2,770.97

TOTAL TAXES DUE

\$2,716.64

Apply For Third Party Notification By: 12/15/2017

CHECK BOX [] AND RETURN ENTIRE BILL FOR RECEIPT

2017 TOWN & COUNTY TAXES RECEIVER'S STUB

Pay By: 01/31/2017

02/28/2017

03/31/2017

0.00 2,716.64 27.17 2,716.64 54.33 2,716.64

2,716.64 2,743.81 2,770.97

Bill No. 000056 044200 5.004-1-15.10

Bank Code

TOTAL TAXES DUE

\$2,716.64

Baker Michael H Baker Barbara A 1900 Clear Meadow Dr Freedom, NY 14065

Freedom

Yorkshire/pioneer

1900 Clear Meadow Dr

Town of:

School:

Property Address:



* For Fiscal Year 01/01/2017 to 12/31/2017

* Warrant Date 01/01/2017

Bill No. Sequence No.

000057 57 1 of 1

Page No.

MAKE CHECKS PAYABLE TO:

Freedom Tax Collector 1188 Eagle Street POB 89 Sandusky, NY 14133

TO PAY IN PERSON 1188 Eagle St Mon 9:00AM-1PM Wed noon-3PM (Jan only) Thurs 12-3PM (Jan only) & 6-8

Fri 9:00AM-1PM Sat 9:00AM - Noon

716-492-0961 ext 1

Baker Phyllis J 30 Bigelow Rd

Cheektowaga, NY 14225

SWIS S/B/L ADDRESS & LEGAL DESCRIPTION & CK DIGIT

22.002-2-17.2 044200 Address: Delevan-Elton Rd

Town of: Freedom

Yorkshire/pioneer School:

NYS Tax & Finance School District Code:

5,900

5,900

100.00

314 - Rural vac<10 Roll Sect. 1 **Parcel Dimensions:**

Account No.

65.00 X 144.00

Bank Code

Estimated State Aid:

CNTY 21,300,484

TOWN 92,000

PROPERTY TAXPAYER'S BILL OF RIGHTS

The Total Assessed Value of this property is:

For more information, call your assessor at 716/492-0961

The Uniform Percentage of Value used to establish assessments in your municipality was:

The assessor estimates the Full Market Value of this property as of July 1, 2015 was: If you feel your assessment is too high, you have the right to seek a reduction in the future. For further information,

please talk to your assessor or go to www.cattco.org/real_property. Please note that the period for filing complaints on the above assessment has passed.

Value Tax Purpose Full Value Estimate Value Exemption Exemption Tax Purpose Full Value Estimate

PROPERTY TAXE	<u>S</u>		% Change From	Taxable Assessed Value or Units	Rates per \$1000	
Taxing Purpose		Total Tax Levy	Prior Year	Tunus Tabbesseu Vuide 62 Cinus	or per Unit	Tax Amount
County Tax - 2017		54,596,538	2.2	5,900.00	12.854959	75.84
Town Tax - 2017		486,474	0.5	5,900.00	4.152014	24.50
Delevan Fire	TOTAL	10,000	0.0	5,900.00	.422232	2.49
If 65 or over, and this is your primary residence, you may be						
eligible for a Sr. Citiz	zen exemption.	You must apply by 3/1.				

Property description(s): 18 06 04

Penalty/Interest	Amount	<u> 1 otal Due</u>
0.00	102.83	102.83
1.03	102.83	103.86
2.06	102.83	104.89
	1.03	0.00 102.83 1.03 102.83

TOTAL TAXES DUE

\$102.83

Apply For Third Party Notification By: 12/15/2017

CHECK BOX [] AND RETURN ENTIRE BILL FOR RECEIPT

Bill No. 000057 2017 TOWN & COUNTY TAXES 044200 22.002-2-17.2 RECEIVER'S STUB Town of: Freedom Pay By: 01/31/2017 **Bank Code** 0.00 102.83 102.83 School: Yorkshire/pioneer 02/28/2017 1.03 102.83 103.86 Property Address: Delevan-Elton Rd TOTAL TAXES DUE 03/31/2017 102.83 104.89 2.06 \$102.83

Baker Phyllis J 30 Bigelow Rd Cheektowaga, NY 14225



* For Fiscal Year 01/01/2017 to 12/31/2017

* Warrant Date 01/01/2017

Bill No. Sequence No.

000058 58 1 of 1

Page No.

MAKE CHECKS PAYABLE TO:

Freedom Tax Collector 1188 Eagle Street POB 89 Sandusky, NY 14133

716-492-0961 ext 1

TO PAY IN PERSON

1188 Eagle St Mon 9:00AM-1PM Wed noon-3PM (Jan only) Thurs 12-3PM (Jan only) & 6-8

Fri 9:00AM-1PM Sat 9:00AM - Noon

Baker Richard Baker Barbara 1445 Bray Rd Arcade, NY 14009 SWIS S/B/L ADDRESS & LEGAL DESCRIPTION & CK DIGIT

6.003-5-13.6 044200 Address: 1035 Eagle St Town of: Freedom

School: Yorkshire/pioneer

NYS Tax & Finance School District Code:

89,300

100.00

89,300

210 - 1 Family Res Roll Sect. 1 1.15

Parcel Acreage: Account No.

Bank Code

Estimated State Aid:

CNTY 21,300,484

TOWN 92,000

PROPERTY TAXPAYER'S BILL OF RIGHTS

The Total Assessed Value of this property is:

The Uniform Percentage of Value used to establish assessments in your municipality was: The assessor estimates the Full Market Value of this property as of July 1, 2015 was:

If you feel your assessment is too high, you have the right to seek a reduction in the future. For further information, please talk to your assessor or go to www.cattco.org/real_property. Please note that the period for filing complaints on the above assessment has passed.

Value Tax Purpose Full Value Estimate Value Exemption Exemption Tax Purpose Full Value Estimate

PROPERTY TAXI Taxing Purpose	E <u>S</u>	Total Tax Levy	% Change From <u>Prior Year</u>	Taxable Assessed Value or Units	Rates per \$1000 or per Unit	Tax Amount
County Tax - 2017		54,596,538	2.2	89,300.00	12.854959	1,147.95
Town Tax - 2017		486,474	0.5	89,300.00	4.152014	370.77
Arcade Fire	TOTAL	45,669	-13.8	89,300.00	.542396	48.44
If 65 or over, and this is your primary residence, you may be						
eligible for a Sr. Citi	izen exemption.	You must apply by 3/1.				

Property description(s): 31 06 03

For more information, call your assessor at 716/492-0961

PENALTY SCHEDULE	Penalty/Interest	Amount	Total Due
Due By: 01/31/2017	0.00	1,567.16	1,567.16
02/28/2017	15.67	1,567.16	1,582.83
03/31/2017	31.34	1,567.16	1,598.50

TOTAL TAXES DUE

\$1,567.16

Apply For Third Party Notification By: 12/15/2017

CHECK BOX [] AND RETURN ENTIRE BILL FOR RECEIPT

Bill No. 000058 2017 TOWN & COUNTY TAXES 044200 6.003-5-13.6 RECEIVER'S STUB Freedom Town of: Pay By: 01/31/2017 **Bank Code** 0.00 1.567.16 1,567.16 School: Yorkshire/pioneer 02/28/2017 15.67 1,567.16 1,582.83 Property Address: TOTAL TAXES DUE 1035 Eagle St 03/31/2017 31.34 1,567.16 1,598.50 \$1,567.16

Baker Richard Baker Barbara 1445 Bray Rd Arcade, NY 14009



* For Fiscal Year 01/01/2017 to 12/31/2017

* Warrant Date 01/01/2017

Bill No. Sequence No.

Page No.

MAKE CHECKS PAYABLE TO:

Freedom Tax Collector

Sandusky, NY 14133

716-492-0961 ext 1

1188 Eagle Street POB 89

TO PAY IN PERSON 1188 Eagle St Mon 9:00AM-1PM

Wed noon-3PM (Jan only) Thurs 12-3PM (Jan only) & 6-8

Fri 9:00AM-1PM

Sat 9:00AM - Noon

Baker Richard J Baker Barbara A 1445 Bray Rd Arcade, NY 14009 SWIS S/B/L ADDRESS & LEGAL DESCRIPTION & CK DIGIT

6.003-3-1.1 044200 Address: 1445 Bray Rd Town of: Freedom

School: Yorkshire/pioneer

NYS Tax & Finance School District Code:

240 - Rural res Roll Sect. 1

20.15

Parcel Acreage: 0430

Account No.

Bank Code

CNTY 21,300,484 **Estimated State Aid:** 210,200

TOWN 92,000

PROPERTY TAXPAYER'S BILL OF RIGHTS

The Total Assessed Value of this property is:

The Uniform Percentage of Value used to establish assessments in your municipality was: 100.00 The assessor estimates the Full Market Value of this property as of July 1, 2015 was: 210,200

If you feel your assessment is too high, you have the right to seek a reduction in the future. For further information, please talk to your assessor or go to www.cattco.org/real_property. Please note that the period for filing complaints

on the above assessment has passed.

Value Tax Purpose Full Value Estimate Value Exemption Exemption Tax Purpose Full Value Estimate

PROPERTY TAXE	<u>ES</u>		% Change From	Taxable Assessed Value or Units	Rates per \$1000	
Taxing Purpose		Total Tax Levy	Prior Year		or per Unit	Tax Amount
County Tax - 2017		54,596,538	2.2	210,200.00	12.854959	2,702.11
Town Tax - 2017		486,474	0.5	210,200.00	4.152014	872.75
Arcade Fire	TOTAL	45,669	-13.8	210,200.00	.542396	114.01
If 65 or over, and this is your primary residence, you may be						
eligible for a Sr. Citizen exemption. You must apply by 3/1.						
For more information	n, call your asse	essor at 716/492-0961				

Property description(s): 40 06 03

Penalty/Interest	Amount	<u> 1 otal Due</u>
0.00	3,688.87	3,688.87
36.89	3,688.87	3,725.76
73.78	3,688.87	3,762.65
	0.00 36.89	36.89 3,688.87

TOTAL TAXES DUE

\$3,688.87

Apply For Third Party Notification By: 12/15/2017

CHECK BOX [] AND RETURN ENTIRE BILL FOR RECEIPT

Bill No. 000059 2017 TOWN & COUNTY TAXES 044200 RECEIVER'S STUB 6.003-3-1.1 Town of: Freedom Pay By: 01/31/2017 **Bank Code** 0.00 3,688.87 3,688.87 School: Yorkshire/pioneer 02/28/2017 36.89 3,688.87 3,725.76 Property Address: TOTAL TAXES DUE 1445 Bray Rd 03/31/2017 3,688.87 3,762.65 73.78 \$3,688.87

Baker Richard J Baker Barbara A 1445 Bray Rd Arcade, NY 14009



* For Fiscal Year 01/01/2017 to 12/31/2017

* Warrant Date 01/01/2017

Bill No. Sequence No.

48.42

Page No.

000060

60 1 of 1

MAKE CHECKS PAYABLE TO:

Freedom Tax Collector 1188 Eagle Street POB 89 Sandusky, NY 14133

716-492-0961 ext 1

TO PAY IN PERSON

1188 Eagle St Mon 9:00AM-1PM Wed noon-3PM (Jan only) Thurs 12-3PM (Jan only) & 6-8

Fri 9:00AM-1PM Sat 9:00AM - Noon

Baker Robert S Baker Sandra K PO Box 53 Arcade, NY 14009 SWIS S/B/L ADDRESS & LEGAL DESCRIPTION & CK DIGIT

14.003-1-26 044200 Address: 10572 Blue St Town of: Freedom

School: Yorkshire/pioneer

NYS Tax & Finance School District Code:

213,900

100.00

213,900

240 - Rural res Roll Sect. 1

Parcel Acreage: Account No. 0677

Bank Code

Estimated State Aid:

CNTY 21,300,484

TOWN 92,000

PROPERTY TAXPAYER'S BILL OF RIGHTS

The Total Assessed Value of this property is:

The Uniform Percentage of Value used to establish assessments in your municipality was: The assessor estimates the Full Market Value of this property as of July 1, 2015 was:

If you feel your assessment is too high, you have the right to seek a reduction in the future. For further information, please talk to your assessor or go to www.cattco.org/real_property. Please note that the period for filing complaints on the above assessment has passed.

Value Tax Purpose Full Value Estimate Value Exemption Exemption Tax Purpose Full Value Estimate

PROPERTY TAXES	<u>S</u>		% Change From	Taxable Assessed Value or Units	Rates per \$1000	
Taxing Purpose		Total Tax Levy	Prior Year	Tunusci i zisesseu Vuitue or einius	or per Unit	Tax Amount
County Tax - 2017		54,596,538	2.2	213,900.00	12.854959	2,749.68
Town Tax - 2017		486,474	0.5	213,900.00	4.152014	888.12
Famersville Fire	TOTAL	18,920	-6.8	213,900.00	.922197	197.26
If 65 or over, and this is your primary residence, you may be						
eligible for a Sr. Citizen exemption. You must apply by 3/1.						
For more information	, call your ass	essor at 716/492-0961				

Property description(s): 35 06 03

Penaity/Interest	<u>Amount</u>	<u> 1 otai Due</u>
0.00	3,835.06	3,835.06
38.35	3,835.06	3,873.41
76.70	3,835.06	3,911.76
	0.00 38.35	0.00 3,835.06 38.35 3,835.06

TOTAL TAXES DUE

\$3,835.06

Apply For Third Party Notification By: 12/15/2017

CHECK BOX [] AND RETURN ENTIRE BILL FOR RECEIPT

Bill No. 000060 2017 TOWN & COUNTY TAXES 044200 RECEIVER'S STUB 14.003-1-26 Town of: Freedom Pay By: 01/31/2017 **Bank Code** 0.00 3.835.06 3.835.06 School: Yorkshire/pioneer 02/28/2017 38.35 3,835.06 3,873.41 Property Address: 10572 Blue St TOTAL TAXES DUE 03/31/2017 76.70 3,835.06 3,911.76 \$3,835.06

Baker Robert S Baker Sandra K PO Box 53 Arcade, NY 14009



* For Fiscal Year 01/01/2017 to 12/31/2017

* Warrant Date 01/01/2017

Bill No. Sequence No.

1.50

000061 61

Page No. 1 of 1

MAKE CHECKS PAYABLE TO:

Freedom Tax Collector 1188 Eagle Street POB 89 Sandusky, NY 14133

716-492-0961 ext 1

TO PAY IN PERSON

1188 Eagle St Mon 9:00AM-1PM Wed noon-3PM (Jan only) Thurs 12-3PM (Jan only) & 6-8

Fri 9:00AM-1PM Sat 9:00AM - Noon

Baker Wavne H Baker Amber Lynn 2388 Edmunds Rd Delevan, NY 14042

SWIS S/B/L ADDRESS & LEGAL DESCRIPTION & CK DIGIT

13.004-1-2.3 044200

Address: 2388 Edmunds Rd

Town of: Freedom

School: Yorkshire/pioneer

NYS Tax & Finance School District Code:

140,000

100.00

140,000

210 - 1 Family Res Roll Sect. 1

Parcel Acreage:

Account No.

Bank Code

Estimated State Aid:

CNTY 21,300,484

TOWN 92,000

PROPERTY TAXPAYER'S BILL OF RIGHTS

The Total Assessed Value of this property is:

The Uniform Percentage of Value used to establish assessments in your municipality was: The assessor estimates the Full Market Value of this property as of July 1, 2015 was:

If you feel your assessment is too high, you have the right to seek a reduction in the future. For further information, please talk to your assessor or go to www.cattco.org/real_property. Please note that the period for filing complaints on the above assessment has passed.

Value Tax Purpose Full Value Estimate Value Exemption Exemption Tax Purpose Full Value Estimate

PROPERTY TAXES		% Change From	Taxable Assessed Value or Units	Rates per \$1000	
Taxing Purpose	Total Tax Levy	Prior Year		or per Unit	Tax Amount
County Tax - 2017	54,596,538	2.2	140,000.00	12.854959	1,799.69
Town Tax - 2017	486,474	0.5	140,000.00	4.152014	581.28
Delevan Fire TOTAL	10,000	0.0	140,000.00	.422232	59.11
If 65 or over, and this is your primary residence, you may be					
eligible for a Sr. Citizen exemption	on. You must apply by 3/1.				
For more information, call your a	ssessor at 716/492-0961				

PENALTY SCHEDULE	Penalty/Interest	Amount	Total Due	TOTAL TAXES DIE	¢2 440 00
Due By: 01/31/2017	0.00	2,440.08	2,440.08	TOTAL TAXES DUE	\$2,440.08
02/28/2017	24.40	2,440.08	2,464.48		
03/31/2017	48.80	2,440.08	2,488.88		

Apply For Third Party Notification By: 12/15/2017

CHECK BOX [] AND RETURN ENTIRE BILL FOR RECEIPT

Bill No. 000061 2017 TOWN & COUNTY TAXES 044200 13.004-1-2.3 RECEIVER'S STUB Town of: Freedom Pay By: 01/31/2017 **Bank Code** 0.00 2,440.08 2,440.08 School: Yorkshire/pioneer 02/28/2017 24.40 2,440.08 2,464.48 Property Address: 2388 Edmunds Rd TOTAL TAXES DUE 2,440.08 03/31/2017 48.80 2,488.88 \$2,440.08

Baker Wayne H Baker Amber Lvnn 2388 Edmunds Rd Delevan, NY 14042



* For Fiscal Year 01/01/2017 to 12/31/2017

* Warrant Date 01/01/2017

Bill No. Sequence No.

000062 62

1 of 1

Page No.

MAKE CHECKS PAYABLE TO:

Freedom Tax Collector 1188 Eagle Street POB 89 Sandusky, NY 14133

716-492-0961 ext 1

TO PAY IN PERSON

Sat 9:00AM - Noon

1188 Eagle St Mon 9:00AM-1PM Wed noon-3PM (Jan only) Thurs 12-3PM (Jan only) & 6-8 Fri 9:00AM-1PM

Baldwin Daniel S 11770 Rte. 98 Freedom, NY 14065

SWIS S/B/L ADDRESS & LEGAL DESCRIPTION & CK DIGIT

6.003-1-18 044200 Address: 11770 Rte 98 Town of: Freedom

School: Yorkshire/pioneer

NYS Tax & Finance School District Code:

137,300

100.00

137,300

210 - 1 Family Res Roll Sect. 1 **Parcel Dimensions:** 132.00 X 305.00

Account No. 0230 **Bank Code** 012

Estimated State Aid:

CNTY 21,300,484

TOWN 92,000

PROPERTY TAXPAYER'S BILL OF RIGHTS

The Total Assessed Value of this property is:

The Uniform Percentage of Value used to establish assessments in your municipality was: The assessor estimates the Full Market Value of this property as of July 1, 2015 was:

If you feel your assessment is too high, you have the right to seek a reduction in the future. For further information, please talk to your assessor or go to www.cattco.org/real_property. Please note that the period for filing complaints on the above assessment has passed.

Value Tax Purpose Full Value Estimate Value Exemption Exemption Tax Purpose Full Value Estimate

PROPERTY TAXE Taxing Purpose	E <u>S</u>	Total Tax Levy	% Change From <u>Prior Year</u>	Taxable Assessed Value or Units	Rates per \$1000 or per Unit	Tax Amount
County Tax - 2017		54,596,538	2.2	137,300.00	12.854959	1,764.99
Town Tax - 2017		486,474	0.5	137,300.00	4.152014	570.07
Arcade Fire	TOTAL	45,669	-13.8	137,300.00	.542396	74.47
If 65 or over, and this is your primary residence, you may be						
eligible for a Sr. Citizen exemption. You must apply by 3/1.						
For more information, call your assessor at 716/492-0961						

Property description(s): 07 06 04

PENALTY SCHEDULE	Penaity/Interest	<u>Amount</u>	Total Due
Due By: 01/31/2017	0.00	2,409.53	2,409.53
02/28/2017	24.10	2,409.53	2,433.63
03/31/2017	48.19	2,409.53	2,457.72

TOTAL TAXES DUE

\$2,409.53

Apply For Third Party Notification By: 12/15/2017

CHECK BOX [] AND RETURN ENTIRE BILL FOR RECEIPT

Bill No. 000062 2017 TOWN & COUNTY TAXES 044200 RECEIVER'S STUB 6.003-1-18 Town of: Freedom Pay By: 01/31/2017 Bank Code 012 0.00 2,409.53 2,409.53 School: Yorkshire/pioneer 02/28/2017 24.10 2,409.53 2,433.63 Property Address: 11770 Rte 98 TOTAL TAXES DUE 2,457.72 03/31/2017 48.19 2,409.53 \$2,409.53

Baldwin Daniel S 11770 Rte. 98 Freedom, NY 14065



* For Fiscal Year 01/01/2017 to 12/31/2017

* Warrant Date 01/01/2017

Bill No. Sequence No.

Page No.

MAKE CHECKS PAYABLE TO:

Freedom Tax Collector 1188 Eagle Street POB 89 Sandusky, NY 14133

716-492-0961 ext 1

TO PAY IN PERSON

Sat 9:00AM - Noon

1188 Eagle St Mon 9:00AM-1PM Wed noon-3PM (Jan only) Thurs 12-3PM (Jan only) & 6-8 Fri 9:00AM-1PM

Baldwin Lange Leslie 11400 Scotch Rd Freedom, NY 14065

SWIS S/B/L ADDRESS & LEGAL DESCRIPTION & CK DIGIT

6.004-1-37.9 044200 Address: 11400 Scotch Rd

Town of: Freedom

School: Yorkshire/pioneer

NYS Tax & Finance School District Code:

210 - 1 Family Res Roll Sect. 1 Parcel Acreage: 3.10

Account No.

Bank Code

CNTY 21,300,484 **Estimated State Aid:** 83,400

TOWN 92,000

PROPERTY TAXPAYER'S BILL OF RIGHTS

The Total Assessed Value of this property is:

The Uniform Percentage of Value used to establish assessments in your municipality was: 100.00 The assessor estimates the Full Market Value of this property as of July 1, 2015 was: 83,400

If you feel your assessment is too high, you have the right to seek a reduction in the future. For further information, please talk to your assessor or go to www.cattco.org/real_property. Please note that the period for filing complaints on the above assessment has passed.

Value Tax Purpose Full Value Estimate Value Exemption Exemption Tax Purpose Full Value Estimate

PROPERTY TAX	E <u>S</u>		% Change From	Taxable Assessed Value or Units	Rates per \$1000	
Taxing Purpose		Total Tax Levy	Prior Year		or per Unit	Tax Amount
County Tax - 2017		54,596,538	2.2	83,400.00	12.854959	1,072.10
Town Tax - 2017		486,474	0.5	83,400.00	4.152014	346.28
School Relevy						1,239.60
Arcade Fire	TOTAL	45,669	-13.8	83,400.00	.542396	45.24
If 65 or over, and this is your primary residence, you may be						
eligible for a Sr. Citizen exemption. You must apply by 3/1.						
For more information, call your assessor at 716/492-0961						

Property description(s): 06 06 03

PENALTY SCHEDULE	Penalty/Interest	<u>Amount</u>	Total Due	
Due By: 01/31/2017	0.00	2,703.22	2,703.22	
02/28/2017	27.03	2,703.22	2,730.25	
03/31/2017	54.06	2,703.22	2,757.28	

TOTAL TAXES DUE

\$2,703.22

Apply For Third Party Notification By: 12/15/2017

2,703,22

2,703.22

2,703.22

CHECK BOX [] AND RETURN ENTIRE BILL FOR RECEIPT

2017 TOWN & COUNTY TAXES RECEIVER'S STUB

Bank Code

Bill No.

000063 044200 6.004-1-37.9

Town of: Freedom School:

Yorkshire/pioneer Property Address: 11400 Scotch Rd

Pay By: 01/31/2017 0.00 02/28/2017 27.03 03/31/2017 54.06 2,703.22 2,730.25 2,757.28

TOTAL TAXES DUE

\$2,703.22

Baldwin Lange Leslie 11400 Scotch Rd Freedom, NY 14065



* For Fiscal Year 01/01/2017 to 12/31/2017

* Warrant Date 01/01/2017

Bill No. Sequence No.

Page No.

MAKE CHECKS PAYABLE TO:

Freedom Tax Collector 1188 Eagle Street POB 89 Sandusky, NY 14133

716-492-0961 ext 1

TO PAY IN PERSON

1188 Eagle St Mon 9:00AM-1PM Wed noon-3PM (Jan only) Thurs 12-3PM (Jan only) & 6-8 Fri 9:00AM-1PM

Sat 9:00AM - Noon

Ballou Carole A Hoffman Roberta 11700 Rte 98 Freedom, NY 14065

SWIS S/B/L ADDRESS & LEGAL DESCRIPTION & CK DIGIT

6.003-2-24 044200 Address: 11700 Rte 98 Town of: Freedom

Yorkshire/pioneer School:

NYS Tax & Finance School District Code:

210 - 1 Family Res Roll Sect. 1 1.50

Parcel Acreage: Account No.

Bank Code

CNTY 21,300,484 **Estimated State Aid:**

101,100

100.00

101,100

TOWN 92,000

PROPERTY TAXPAYER'S BILL OF RIGHTS

The Total Assessed Value of this property is:

The Uniform Percentage of Value used to establish assessments in your municipality was: The assessor estimates the Full Market Value of this property as of July 1, 2015 was:

If you feel your assessment is too high, you have the right to seek a reduction in the future. For further information, please talk to your assessor or go to www.cattco.org/real_property. Please note that the period for filing complaints on the above assessment has passed.

For more information, call your assessor at 716/492-0961

Value Tax Purpose Full Value Estimate Value Exemption Exemption Tax Purpose Full Value Estimate

PROPERTY TAX	<u>ES</u>		% Change From	Taxable Assessed Value or Units	Rates per \$1000	
Taxing Purpose		Total Tax Levy	Prior Year	1414070 115505500 (41140 01 01145	or per Unit	Tax Amount
County Tax - 2017		54,596,538	2.2	101,100.00	12.854959	1,299.64
Town Tax - 2017		486,474	0.5	101,100.00	4.152014	419.77
Arcade Fire	TOTAL	45,669	-13.8	101,100.00	.542396	54.84
If 65 or over, and this is your primary residence, you may be						
eligible for a Sr. Ci	tizen exemption	You must apply by 3/1.				

Property description(s): 07 06 04

PENALTY SCHEDULE	Penaity/Interest	<u>Amount</u>	Total Due
Due By: 01/31/2017	0.00	1,774.25	1,774.25
02/28/2017	17.74	1,774.25	1,791.99
03/31/2017	35.49	1,774.25	1,809.74

TOTAL TAXES DUE

\$1,774.25

Apply For Third Party Notification By: 12/15/2017

CHECK BOX [] AND RETURN ENTIRE BILL FOR RECEIPT

Bill No. 000064 2017 TOWN & COUNTY TAXES 044200 RECEIVER'S STUB 6.003-2-24 Town of: Freedom Pay By: 01/31/2017 **Bank Code** 0.00 1,774.25 1.774.25 School: Yorkshire/pioneer 02/28/2017 17.74 1,774.25 1,791.99 Property Address: 11700 Rte 98 TOTAL TAXES DUE 03/31/2017 35.49 1,774.25 1,809.74 \$1,774.25

Ballou Carole A Hoffman Roberta 11700 Rte 98 Freedom, NY 14065



* For Fiscal Year 01/01/2017 to 12/31/2017

* Warrant Date 01/01/2017

Bill No. Sequence No.

000065 65

Page No.

1 of 1

MAKE CHECKS PAYABLE TO:

Freedom Tax Collector 1188 Eagle Street POB 89 Sandusky, NY 14133

716-492-0961 ext 1

TO PAY IN PERSON

1188 Eagle St Mon 9:00AM-1PM Wed noon-3PM (Jan only) Thurs 12-3PM (Jan only) & 6-8

Fri 9:00AM-1PM Sat 9:00AM - Noon

Barber Charles L

Barber Janet 2242 Cheeseman Hill Rd Delevan, NY 14042

SWIS S/B/L ADDRESS & LEGAL DESCRIPTION & CK DIGIT

22.002-2-1.6 044200

Address: 2242 Cheeseman Hill Rd

Town of: Freedom

School: Yorkshire/pioneer

NYS Tax & Finance School District Code:

210 - 1 Family Res Roll Sect. 1

Parcel Acreage: 7.05

86,600

100.00

86,600

Account No.

Bank Code

CNTY 21,300,484 **Estimated State Aid:**

TOWN 92,000

PROPERTY TAXPAYER'S BILL OF RIGHTS

The Total Assessed Value of this property is:

The Uniform Percentage of Value used to establish assessments in your municipality was: The assessor estimates the Full Market Value of this property as of July 1, 2015 was:

If you feel your assessment is too high, you have the right to seek a reduction in the future. For further information, please talk to your assessor or go to www.cattco.org/real_property. Please note that the period for filing complaints

on the above assessment has passed.

For more information, call your assessor at 716/492-0961

Value Tax Purpose Full Value Estimate Value Exemption Exemption Tax Purpose Full Value Estimate

PROPERTY TAXE	<u>S</u>		% Change From	Taxable Assessed Value or Units	Rates per \$1000	
Taxing Purpose		Total Tax Levy	Prior Year		<u>or per Unit</u>	Tax Amount
County Tax - 2017		54,596,538	2.2	86,600.00	12.854959	1,113.24
Town Tax - 2017		486,474	0.5	86,600.00	4.152014	359.56
Delevan Fire	TOTAL	10,000	0.0	86,600.00	.422232	36.57
If 65 or over, and this is your primary residence, you may be						
eligible for a Sr. Citizen exemption. You must apply by 3/1.						

MAY BE SUBJECT TO PAYMENT UNDER AG DIST LAW UNTIL 2017

Property description(s): 18/19 06 04

PENALTY SCHEDULE	Penaity/Interest	<u>Amount</u>	<u> 1 otal Due</u>
Due By: 01/31/2017	0.00	1,509.37	1,509.37
02/28/2017	15.09	1,509.37	1,524.46
03/31/2017	30.19	1,509.37	1,539.56

TOTAL TAXES DUE

\$1,509.37

Apply For Third Party Notification By: 12/15/2017

CHECK BOX [] AND RETURN ENTIRE BILL FOR RECEIPT

2017 TOWN & COUNTY TAXES RECEIVER'S STUB

02/28/2017

03/31/2017

Pay By: 01/31/2017 0.00

1.509.37 15.09 1,509.37 30.19 1,509.37

1,509.37 1,524.46 1,539.56

044200 22.002-2-1.6

Bank Code

Bill No.

TOTAL TAXES DUE

\$1,509.37

000065

Barber Charles L Barber Janet 2242 Cheeseman Hill Rd Delevan, NY 14042

Freedom

Yorkshire/pioneer

2242 Cheeseman Hill Rd

Town of:

School:

Property Address:



* For Fiscal Year 01/01/2017 to 12/31/2017

* Warrant Date 01/01/2017

Bill No. Sequence No.

000066

Page No.

66 1 of 1

MAKE CHECKS PAYABLE TO:

Freedom Tax Collector 1188 Eagle Street POB 89

Sandusky, NY 14133

716-492-0961 ext 1

TO PAY IN PERSON

1188 Eagle St Mon 9:00AM-1PM Wed noon-3PM (Jan only) Thurs 12-3PM (Jan only) & 6-8

Fri 9:00AM-1PM Sat 9:00AM - Noon

Barber Randolph C 12260 Savage Rd Sardinia, NY 14134 SWIS S/B/L ADDRESS & LEGAL DESCRIPTION & CK DIGIT

044200 22.002-2-1.3

Address: Cheeseman Hill Rd

Town of: Freedom

School: Yorkshire/pioneer

NYS Tax & Finance School District Code:

13.500

100.00

13.500

314 - Rural vac<10 Roll Sect. 1

Account No.

Bank Code

Parcel Acreage:

CNTY 21,300,484 **Estimated State Aid:**

4.25

TOWN 92,000

PROPERTY TAXPAYER'S BILL OF RIGHTS

The Total Assessed Value of this property is:

The Uniform Percentage of Value used to establish assessments in your municipality was:

The assessor estimates the Full Market Value of this property as of July 1, 2015 was:

If you feel your assessment is too high, you have the right to seek a reduction in the future. For further information, please talk to your assessor or go to www.cattco.org/real_property. Please note that the period for filing complaints on the above assessment has passed.

Value Tax Purpose Full Value Estimate Value Exemption Exemption Tax Purpose Full Value Estimate

PROPERTY TAXES	<u>S</u>		% Change From	Taxable Assessed Value or Units	Rates per \$1000	
Taxing Purpose		Total Tax Levy	Prior Year		or per Unit	Tax Amount
County Tax - 2017		54,596,538	2.2	13,500.00	12.854959	173.54
Town Tax - 2017		486,474	0.5	13,500.00	4.152014	56.05
Delevan Fire	TOTAL	10,000	0.0	13,500.00	.422232	5.70
If 65 or over, and this is your primary residence, you may be						
eligible for a Sr. Citizen exemption. You must apply by 3/1.						
For more information	call your asse	essor at 716/492-0961				

Property description(s): 18 06 04

Penaity/Interest	Amount	<u> 1 otal Due</u>	
0.00	235.29	235.29	
2.35	235.29	237.64	
4.71	235.29	240.00	
	0.00 2.35	0.00 235.29 2.35 235.29	0.00 235.29 235.29 2.35 235.29 237.64

TOTAL TAXES DUE

\$235.29

Apply For Third Party Notification By: 12/15/2017

CHECK BOX [] AND RETURN ENTIRE BILL FOR RECEIPT

Bill No. 000066 2017 TOWN & COUNTY TAXES 044200 22.002-2-1.3 RECEIVER'S STUB Town of: Freedom Pay By: 01/31/2017 **Bank Code** 0.00 235.29 235.29 School: Yorkshire/pioneer 02/28/2017 2.35 235.29 237.64 Property Address: TOTAL TAXES DUE Cheeseman Hill Rd 240.00 03/31/2017 4.71 235.29 \$235.29

Barber Randolph C 12260 Savage Rd Sardinia, NY 14134



* For Fiscal Year 01/01/2017 to 12/31/2017

* Warrant Date 01/01/2017

Bill No. Sequence No.

Page No.

000067 67

1 of 1

SWIS S/B/L ADDRESS & LEGAL DESCRIPTION & CK DIGIT

MAKE CHECKS PAYABLE TO:

Freedom Tax Collector 1188 Eagle Street POB 89 Sandusky, NY 14133

716-492-0961 ext 1

1188 Eagle St Mon 9:00AM-1PM Wed noon-3PM (Jan only) Thurs 12-3PM (Jan only) & 6-8 Fri 9:00AM-1PM

Sat 9:00AM - Noon

Barber William L Barber Randolph C 2242 Cheeseman Hill Rd Delevan, NY 14042

13.004-1-30.1 044200

Address: Marble Springs Rd

Town of: Freedom

School: Yorkshire/pioneer

NYS Tax & Finance School District Code:

59,900

105 - Vac farmland Roll Sect. 1

Parcel Acreage: Account No.

57.65

Bank Code

Estimated State Aid:

CNTY 21,300,484

TOWN 92,000

PROPERTY TAXPAYER'S BILL OF RIGHTS

The Total Assessed Value of this property is:

The Uniform Percentage of Value used to establish assessments in your municipality was: 100.00 The assessor estimates the Full Market Value of this property as of July 1, 2015 was: 59,900

TO PAY IN PERSON

If you feel your assessment is too high, you have the right to seek a reduction in the future. For further information, please talk to your assessor or go to www.cattco.org/real_property. Please note that the period for filing complaints

on the above assessment has passed.

Value Tax Purpose Full Value Estimate Value Exemption Exemption Tax Purpose Full Value Estimate Ag Dist 27,061 CO/TOWN/SCH 27,061

PROPERTY TAXES	<u>S</u>		% Change From	Taxable Assessed Value or Units	Rates per \$1000	
Taxing Purpose		Total Tax Levy	<u>Prior Year</u>		or per Unit	Tax Amount
County Tax - 2017		54,596,538	2.2	32,839.00	12.854959	422.14
Town Tax - 2017		486,474	0.5	32,839.00	4.152014	136.35
Delevan Fire	TOTAL	10,000	0.0	59,900.00	.422232	25.29
If 65 or over, and this	is your prima	ry residence, you may be				

eligible for a Sr. Citizen exemption. You must apply by 3/1. For more information, call your assessor at 716/492-0961

MAY BE SUBJECT TO PAYMENT UNDER AG DIST LAW UNTIL 2020

Property description(s): 11,19 6 4 Split By 1018/22

PENALI	Y SCHEDULE	Penalty/Interest	<u>Amount</u>	Total Due
Due By:	01/31/2017	0.00	583.78	583.78
	02/28/2017	5.84	583.78	589.62
	03/31/2017	11.68	583.78	595.46

TOTAL TAXES DUE

\$583.78

Apply For Third Party Notification By: 12/15/2017

CHECK BOX [] AND RETURN ENTIRE BILL FOR RECEIPT

Bill No. 2017 TOWN & COUNTY TAXES 000067 044200 13.004-1-30.1 RECEIVER'S STUB Town of: Freedom Pay By: 01/31/2017 **Bank Code** 0.00 583.78 583.78 School: Yorkshire/pioneer 02/28/2017 5.84 583.78 589.62 Property Address: TOTAL TAXES DUE Marble Springs Rd 03/31/2017 11.68 583.78 595.46 \$583.78

Barber William L Barber Randolph C 2242 Cheeseman Hill Rd Delevan, NY 14042



* For Fiscal Year 01/01/2017 to 12/31/2017

* Warrant Date 01/01/2017

Bill No. Sequence No.

000068 68

1 of 1

Page No.

MAKE CHECKS PAYABLE TO:

Freedom Tax Collector 1188 Eagle Street POB 89 Sandusky, NY 14133

716-492-0961 ext 1

TO PAY IN PERSON

1188 Eagle St Mon 9:00AM-1PM Wed noon-3PM (Jan only) Thurs 12-3PM (Jan only) & 6-8

Fri 9:00AM-1PM Sat 9:00AM - Noon

Barber William L 10365 Ashcraft Rd Delevan, NY 14042-9664

SWIS S/B/L ADDRESS & LEGAL DESCRIPTION & CK DIGIT

044200 22.002-2-1.2

Address: 10365 Ashcraft Rd

Town of: Freedom

Yorkshire/pioneer School:

NYS Tax & Finance School District Code:

184,000

100.00

184,000

210 - 1 Family Res Roll Sect. 1

Parcel Acreage: 46.50

Account No.

Bank Code

CNTY 21,300,484 **Estimated State Aid:**

TOWN 92,000

PROPERTY TAXPAYER'S BILL OF RIGHTS

The Total Assessed Value of this property is:

The Uniform Percentage of Value used to establish assessments in your municipality was: The assessor estimates the Full Market Value of this property as of July 1, 2015 was:

If you feel your assessment is too high, you have the right to seek a reduction in the future. For further information, please talk to your assessor or go to www.cattco.org/real_property. Please note that the period for filing complaints

on the above assessment has passed.

For more information, call your assessor at 716/492-0961

Exemption	Value Tax Purp	bose Full Value Estimate	Exemption	Value	Tax Purpose	Full Value Estimate
Ag Dist	13,390 CO/TOW	/N/SCH 13,390				

PROPERTY TAXI Taxing Purpose	<u>ES</u>	Total Tax Levy	% Change From <u>Prior Year</u>	Taxable Assessed Value or Units	Rates per \$1000 or per Unit	Tax Amount
County Tax - 2017		54,596,538	2.2	170,610.00	12.854959	2,193.18
Town Tax - 2017		486,474	0.5	170,610.00	4.152014	708.38
Delevan Fire	TOTAL	10,000	0.0	184,000.00	.422232	77.69
If 65 or over, and th	is is your prima	ry residence, you may be				
eligible for a Sr. Citizen exemption. You must apply by 3/1.						

MAY BE SUBJECT TO PAYMENT UNDER AG DIST LAW UNTIL 2020

Property description(s): 11/19 06 04

PENALTY SCHEDULE	Penalty/Interest	Amount	Total Due	TOT
Due By: 01/31/2017	0.00	2,979.25	2,979.25	TOT
02/28/2017	29.79	2,979.25	3,009.04	
03/31/2017	59.59	2,979.25	3,038.84	

TAL TAXES DUE

\$2,979.25

Apply For Third Party Notification By: 12/15/2017

CHECK BOX [] AND RETURN ENTIRE BILL FOR RECEIPT

		2017 TOWN & (COUNTY TA	AXES		Bill No.	000068
Town of:	Freedom	RECEIVER'S	S STUB			044200	22.002-2-1.2
School:	Yorkshire/pioneer	Pay By: 01/31/2017	0.00	2,979.25	2,979.25	Bank Cod	e
Property Address:	10365 Ashcraft Rd	02/28/2017	29.79	2,979.25	3,009.04	TOTAL	TAXES DUE
		03/31/2017	59.59	2,979.25	3,038.84		\$2,979.25

Barber William L 10365 Ashcraft Rd Delevan, NY 14042-9664



* For Fiscal Year 01/01/2017 to 12/31/2017

* Warrant Date 01/01/2017

Bill No. Sequence No.

000069 69

Page No.

1 of 1

MAKE CHECKS PAYABLE TO:

Freedom Tax Collector 1188 Eagle Street POB 89 Sandusky, NY 14133

716-492-0961 ext 1

TO PAY IN PERSON

1188 Eagle St Mon 9:00AM-1PM Wed noon-3PM (Jan only) Thurs 12-3PM (Jan only) & 6-8

Fri 9:00AM-1PM Sat 9:00AM - Noon

Barber William L 10365 Ashcraft Rd Delevan, NY 14042 SWIS S/B/L ADDRESS & LEGAL DESCRIPTION & CK DIGIT

22.002-2-2.4 044200 Address: Ashcraft Rd Town of: Freedom

Yorkshire/pioneer School:

NYS Tax & Finance School District Code:

21,100

100.00

21,100

314 - Rural vac<10 Roll Sect. 1 Parcel Acreage: 9.80

Account No.

Bank Code

Estimated State Aid:

CNTY 21,300,484

TOWN 92,000

PROPERTY TAXPAYER'S BILL OF RIGHTS

The Total Assessed Value of this property is:

The Uniform Percentage of Value used to establish assessments in your municipality was: The assessor estimates the Full Market Value of this property as of July 1, 2015 was:

If you feel your assessment is too high, you have the right to seek a reduction in the future. For further information, please talk to your assessor or go to www.cattco.org/real_property. Please note that the period for filing complaints on the above assessment has passed.

Value Tax Purpose Full Value Estimate Value Exemption Exemption Tax Purpose Full Value Estimate

PROPERTY TAXE Taxing Purpose	<u>ES</u>	<u>Total Tax Levy</u>	% Change From <u>Prior Year</u>	Taxable Assessed Value or Units	Rates per \$1000 or per Unit	Tax Amount
County Tax - 2017		54,596,538	2.2	21,100.00	12.854959	271.24
Town Tax - 2017		486,474	0.5	21,100.00	4.152014	87.61
Delevan Fire	TOTAL	10,000	0.0	21,100.00	.422232	8.91
If 65 or over, and this is your primary residence, you may be						
eligible for a Sr. Citi	izen exemption	. You must apply by 3/1.				
For more informatio	n, call your ass	essor at 716/492-0961				

Property description(s): 18 06 04

PENALTY SCHE	DULE <u>Penaity/Interest</u>	Amount	Total Due
Due By: 01/31/201	0.00	367.76	367.76
02/28/201	17 3.68	367.76	371.44
03/31/201	7.36	367.76	375.12

TOTAL TAXES DUE

\$367.76

Apply For Third Party Notification By: 12/15/2017

CHECK BOX [] AND RETURN ENTIRE BILL FOR RECEIPT

Bill No. 000069 2017 TOWN & COUNTY TAXES 044200 22.002-2-2.4 RECEIVER'S STUB Town of: Freedom Pay By: 01/31/2017 **Bank Code** 0.00 367.76 367.76 School: Yorkshire/pioneer 02/28/2017 3.68 367.76 371.44 Property Address: TOTAL TAXES DUE Ashcraft Rd 03/31/2017 7.36 367.76 375.12 \$367.76

Barber William L 10365 Ashcraft Rd Delevan, NY 14042



* For Fiscal Year 01/01/2017 to 12/31/2017

* Warrant Date 01/01/2017

Bill No. Sequence No.

000070 70 1 of 1

Page No.

MAKE CHECKS PAYABLE TO:

Freedom Tax Collector 1188 Eagle Street POB 89 Sandusky, NY 14133

716-492-0961 ext 1

TO PAY IN PERSON

1188 Eagle St Mon 9:00AM-1PM Wed noon-3PM (Jan only) Thurs 12-3PM (Jan only) & 6-8 Fri 9:00AM-1PM

Fri 9:00AM-1PM Sat 9:00AM - Noon

Barber.Irrevocable Trust Charl

Barber William L 2242 Cheeseman Hill Rd Delevan, NY 14042

SWIS S/B/L ADDRESS & LEGAL DESCRIPTION & CK DIGIT

044200 22.002-2-1.1

Address: 2242 Cheeseman Hill Rd

Town of: Freedom

School: Yorkshire/pioneer

NYS Tax & Finance School District Code:

216,800

100.00

112 - Dairy farm Roll Sect. 1

Parcel Acreage: 127.40

Account No. 0040

Estimated State Aid:

Bank Code

CNTY 21,300,484

TOWN 92,000

PROPERTY TAXPAYER'S BILL OF RIGHTS

The Total Assessed Value of this property is:

The **Uniform Percentage of Value** used to establish assessments in your municipality was: The assessor estimates the **Full Market Value** of this property **as of July 1, 2015 was:**

The assessor estimates the Full Market Value of this property as of July 1, 2015 was: 216,800

If you feel your assessment is too high, you have the right to seek a reduction in the future. For further information, please talk to your assessor or go to www.cattco.org/real_property. Please note that the period for filing complaints

on the above assessment has passed.

Exemption Value Tax Purpose Full Value E

<u>Exemption</u>	<u>Value Tax Purpose</u> <u>Full Value Estimate</u>	<u>Exemption</u> Value	
Ag Dist	47,903 CO/TOWN/SCH 47,903		

PROPERTY TAXES Taxing Purpose		Total Tax Levy	% Change From <u>Prior Year</u>	Taxable Assessed Value or Units	Rates per \$1000 or per Unit	Tax Amount
County Tax - 2017		54,596,538	2.2	168,897.00	12.854959	2,171.16
Town Tax - 2017		486,474	0.5	168,897.00	4.152014	701.26
Delevan Fire	TOTAL	10,000	0.0	216,800.00	.422232	91.54
If 65 or over, and this i	s your primar	y residence, you may be				
eligible for a Sr. Citizen exemption. You must apply by 3/1.						

MAY BE SUBJECT TO PAYMENT UNDER AG DIST LAW UNTIL 2020

For more information, call your assessor at 716/492-0961

Property description(s): 18/19 06 04

Penalty/Interest	<u>Amount</u>	Total Due
0.00	2,963.96	2,963.96
29.64	2,963.96	2,993.60
59.28	2,963.96	3,023.24
	0.00 29.64	0.00 2,963.96 29.64 2,963.96

TOTAL TAXES DUE

\$2,963.96

Apply For Third Party Notification By: 12/15/2017

2242 Cheeseman Hill Rd

Taxes paid by _____CA CH

CHECK BOX [] AND RETURN ENTIRE BILL FOR RECEIPT

 2017 TOWN & COUNTY TAXES

 Town of:
 Freedom
 RECEIVER'S STUB

 School:
 Yorkshire/pioneer
 Pay By: 01/31/2017 0.00 2.5

Pay By: 01/31/2017 0.00 02/28/2017 29.64 03/31/2017 59.28

2,963.96 2,963.96 2,963.96

2,963.96 2,993.60 3,023.24

Bill No. 000070 044200 22.002-2-1.1

2,963.96 Bank Code

TOTAL TAXES DUE

\$2,963.96

Barber,Irrevocable Trust Charl Barber William L 2242 Cheeseman Hill Rd Delevan, NY 14042

Property Address:



* For Fiscal Year 01/01/2017 to 12/31/2017

* Warrant Date 01/01/2017

Bill No. Sequence No.

000071 71

Page No.

1 of 1

MAKE CHECKS PAYABLE TO:

Freedom Tax Collector 1188 Eagle Street POB 89 Sandusky, NY 14133

716-492-0961 ext 1

TO PAY IN PERSON

Sat 9:00AM - Noon

1188 Eagle St Mon 9:00AM-1PM Wed noon-3PM (Jan only) Thurs 12-3PM (Jan only) & 6-8 Fri 9:00AM-1PM

Barker Phillip 24 Rte 243

Farmersville Sta., NY 14060

SWIS S/B/L ADDRESS & LEGAL DESCRIPTION & CK DIGIT

23.002-2-11 044200 Address: 24 Rte 243 Town of: Freedom Cuba-Rush Cent School:

NYS Tax & Finance School District Code:

85,000

100.00

85,000

210 - 1 Family Res Roll Sect. 1 Parcel Acreage: 3.20

Account No.

Estimated State Aid:

Bank Code

CNTY 21,300,484

TOWN 92,000

PROPERTY TAXPAYER'S BILL OF RIGHTS

The Total Assessed Value of this property is:

For more information, call your assessor at 716/492-0961

The Uniform Percentage of Value used to establish assessments in your municipality was: The assessor estimates the Full Market Value of this property as of July 1, 2015 was:

If you feel your assessment is too high, you have the right to seek a reduction in the future. For further information, please talk to your assessor or go to www.cattco.org/real_property. Please note that the period for filing complaints

on the above assessment has passed. Value Tax Purpose Full Value Estimate Value Exemption Exemption Tax Purpose Full Value Estimate

PROPERTY TAXES Taxing Purpose	Total Tax l	% Change Levy Prior Y		Taxable Assessed Value or Units	Rates per \$1000 or per Unit	Tax Amount
County Tax - 2017	54,59	6,538	2.2	85,000.00	12.854959	1,092.67
Town Tax - 2017	48	6,474	0.5	85,000.00	4.152014	352.92
Famersville Fire T	TOTAL 1	8,920	-6.8	85,000.00	.922197	78.39
If 65 or over, and this is your primary residence, you may be						
eligible for a Sr. Citizen exemption. You must apply by 3/1.						

Property description(s): 01 06 03

PENALTY SCHEDULE	Penaity/Interest	<u>Amount</u>	Total Due
Due By: 01/31/2017	0.00	1,523.98	1,523.98
02/28/2017	15.24	1,523.98	1,539.22
03/31/2017	30.48	1,523.98	1,554.46

TOTAL TAXES DUE

\$1,523.98

Apply For Third Party Notification By: 12/15/2017

CHECK BOX [] AND RETURN ENTIRE BILL FOR RECEIPT

Bill No. 000071 2017 TOWN & COUNTY TAXES 044200 RECEIVER'S STUB 23.002-2-11 Freedom Town of: Pay By: 01/31/2017 **Bank Code** 0.00 1,523,98 1,523.98 School: Cuba-Rush Cent 02/28/2017 15.24 1,523.98 1,539.22 Property Address: 24 Rte 243 TOTAL TAXES DUE 03/31/2017 30.48 1,523.98 1,554.46 \$1,523.98

Barker Phillip 24 Rte 243

Farmersville Sta., NY 14060



* For Fiscal Year 01/01/2017 to 12/31/2017

* Warrant Date 01/01/2017

Bill No. Sequence No.

000072 72

Page No.

1 of 1

MAKE CHECKS PAYABLE TO:

Freedom Tax Collector 1188 Eagle Street POB 89 Sandusky, NY 14133

TO PAY IN PERSON 1188 Eagle St Mon 9:00AM-1PM Wed noon-3PM (Jan only)

Thurs 12-3PM (Jan only) & 6-8 Fri 9:00AM-1PM

716-492-0961 ext 1

Sat 9:00AM - Noon

Barkley Jude Barkley Stacy

10962 Brown School House Rd

Freedom, NY 14065

SWIS S/B/L ADDRESS & LEGAL DESCRIPTION & CK DIGIT

13.004-1-4.6 044200

Address: 10962 Brown School House Rd

Town of: Freedom

School: Yorkshire/pioneer

NYS Tax & Finance School District Code:

15,100

100.00

15,100

314 - Rural vac<10 Roll Sect. 1

Parcel Acreage: Account No.

5.20

Bank Code

CNTY 21,300,484 **Estimated State Aid:**

TOWN 92,000

PROPERTY TAXPAYER'S BILL OF RIGHTS

The Total Assessed Value of this property is:

For more information, call your assessor at 716/492-0961

The Uniform Percentage of Value used to establish assessments in your municipality was:

The assessor estimates the Full Market Value of this property as of July 1, 2015 was:

If you feel your assessment is too high, you have the right to seek a reduction in the future. For further information, please talk to your assessor or go to www.cattco.org/real_property. Please note that the period for filing complaints on the above assessment has passed.

Value Tax Purpose Full Value Estimate Value Exemption Exemption Tax Purpose Full Value Estimate

PROPERTY TAXES Taxing Purpose	Total Tax Levy	% Change From <u>Prior Year</u>	Taxable Assessed Value or Units	Rates per \$1000 or per Unit	Tax Amount	
County Tax - 2017	54,596,538	2.2	15,100.00	12.854959	194.11	
Town Tax - 2017	486,474	0.5	15,100.00	4.152014	62.70	
School Relevy					224.44	
Arcade Fire TOTAL	45,669	-13.8	15,100.00	.542396	8.19	
If 65 or over, and this is your primary residence, you may be						
eligible for a Sr. Citizen exemption. You must apply by 3/1.						

Property description(s): 12 06 04

Penalty/Interest	<u>Amount</u>	Total Due
0.00	489.44	489.44
4.89	489.44	494.33
9.79	489.44	499.23
	0.00 4.89	0.00 489.44 4.89 489.44

TOTAL TAXES DUE

\$489,44

Apply For Third Party Notification By: 12/15/2017

CHECK BOX [] AND RETURN ENTIRE BILL FOR RECEIPT

Bill No. 000072 2017 TOWN & COUNTY TAXES 044200 13.004-1-4.6 RECEIVER'S STUB Freedom Town of: Pay By: 01/31/2017 **Bank Code** 0.00 489.44 489.44 School: Yorkshire/pioneer 02/28/2017 4.89 489.44 494.33 Property Address: 10962 Brown School House Rd TOTAL TAXES DUE 489.44 499.23 03/31/2017 9.79 \$489.44

Barkley Jude Barkley Stacy 10962 Brown School House Rd Freedom, NY 14065



* For Fiscal Year 01/01/2017 to 12/31/2017

* Warrant Date 01/01/2017

Bill No. Sequence No.

000073

Page No.

73 1 of 1

MAKE CHECKS PAYABLE TO:

Freedom Tax Collector 1188 Eagle Street POB 89 Sandusky, NY 14133

716-492-0961 ext 1

TO PAY IN PERSON

1188 Eagle St Mon 9:00AM-1PM Wed noon-3PM (Jan only) Thurs 12-3PM (Jan only) & 6-8

Fri 9:00AM-1PM Sat 9:00AM - Noon

Barkley Jude L

Barkley Stacy R

10962 Brown Schoolhouse Rd

Freedom, NY 14065

SWIS S/B/L ADDRESS & LEGAL DESCRIPTION & CK DIGIT

044200 13.004-1-4.11

Address: 10962 Brown School House Rd

Town of: Freedom

School: Yorkshire/pioneer

NYS Tax & Finance School District Code:

210 - 1 Family Res Roll Sect. 1

Parcel Acreage: 4.85

107,800

100.00

107,800

Account No. 1413 Bank Code 017

Estimated State Aid:

CNTY 21,300,484

TOWN 92,000

PROPERTY TAXPAYER'S BILL OF RIGHTS

The Total Assessed Value of this property is:

The **Uniform Percentage of Value** used to establish assessments in your municipality was:

The assessor estimates the **Full Market Value** of this property **as of July 1, 2015 was:**

If you feel your assessment is too high, you have the right to seek a reduction in the future. For further information, please talk to your assessor or go to www.cattco.org/real_property. Please note that the period for filing complaints

on the above assessment has passed.

For more information, call your assessor at 716/492-0961

<u>Exemption</u> <u>Value Tax Purpose</u> <u>Full Value Estimate</u> <u>Exemption</u> <u>Value Tax Purpose</u> <u>Full Value Estimate</u>

PROPERTY TAXES <u>Taxing Purpose</u>	<u> </u>	Total Tax Levy	% Change From <u>Prior Year</u>	Taxable Assessed Value or Units	Rates per \$1000 or per Unit	Tax Amount
County Tax - 2017		54,596,538	2.2	107,800.00	12.854959	1,385.76
Town Tax - 2017		486,474	0.5	107,800.00	4.152014	447.59
Arcade Fire	TOTAL	45,669	-13.8	107,800.00	.542396	58.47
If 65 or over, and this is your primary residence, you may be						
eligible for a Sr. Citizen exemption. You must apply by 3/1.						

Property description(s): 12 06 04

Penaity/Interest	Amount	1 otal Due
0.00	1,891.82	1,891.82
18.92	1,891.82	1,910.74
37.84	1,891.82	1,929.66
	0.00 18.92	0.00 1,891.82 18.92 1,891.82

TOTAL TAXES DUE

\$1,891.82

Apply For Third Party Notification By: 12/15/2017

Taxes paid by _____CA CH

CHECK BOX [] AND RETURN ENTIRE BILL FOR RECEIPT

Bill No. 000073 2017 TOWN & COUNTY TAXES 044200 13.004-1-4.11 RECEIVER'S STUB Town of: Freedom Pay By: 01/31/2017 Bank Code 017 0.00 1.891.82 1.891.82 School: Yorkshire/pioneer 02/28/2017 18.92 1,891.82 1,910.74 Property Address: 10962 Brown School House Rd TOTAL TAXES DUE 03/31/2017 37.84 1,891.82 1,929.66 \$1,891.82

Barkley Jude L Barkley Stacy R 10962 Brown Schoolhouse Rd Freedom, NY 14065



* For Fiscal Year 01/01/2017 to 12/31/2017

* Warrant Date 01/01/2017

Bill No. Sequence No.

Page No.

MAKE CHECKS PAYABLE TO:

Freedom Tax Collector 1188 Eagle Street POB 89 Sandusky, NY 14133

716-492-0961 ext 1

TO PAY IN PERSON

1188 Eagle St Mon 9:00AM-1PM Wed noon-3PM (Jan only) Thurs 12-3PM (Jan only) & 6-8

Fri 9:00AM-1PM Sat 9:00AM - Noon

Barnetson William **Barnetson Tracey** 11125 Scotch Rď Freedom, NY 14065

SWIS S/B/L ADDRESS & LEGAL DESCRIPTION & CK DIGIT

14.002-2-17 044200 Address: 11125 Scotch Rd Town of: Freedom

School: Yorkshire/pioneer

NYS Tax & Finance School District Code:

220,200

100.00

220,200

416 - Mfg hsing pk Roll Sect. 1

4.39

Parcel Acreage: Account No.

Bank Code

Estimated State Aid:

CNTY 21,300,484

TOWN 92,000

PROPERTY TAXPAYER'S BILL OF RIGHTS

The Total Assessed Value of this property is:

The Uniform Percentage of Value used to establish assessments in your municipality was: The assessor estimates the Full Market Value of this property as of July 1, 2015 was:

If you feel your assessment is too high, you have the right to seek a reduction in the future. For further information, please talk to your assessor or go to www.cattco.org/real_property. Please note that the period for filing complaints

on the above assessment has passed.

Value Tax Purpose Full Value Estimate Value Exemption Exemption Tax Purpose Full Value Estimate

PROPERTY TAX	XES		% Change From	Taxable Assessed Value or Units	Rates per \$1000	
Taxing Purpose		Total Tax Levy	Prior Year		or per Unit	Tax Amount
County Tax - 2017	7	54,596,538	2.2	220,200.00	12.854959	2,830.66
Town Tax - 2017		486,474	0.5	220,200.00	4.152014	914.27
Arcade Fire	TOTAL	45,669	-13.8	220,200.00	.542396	119.44
If 65 or over, and this is your primary residence, you may be						
eligible for a Sr. Citizen exemption. You must apply by 3/1.						
For more informat	ion, call your asse	essor at 716/492-0961				

One or more residents of this parcel may be entitled to a STAR check from the NYS Tax Department.

Property description(s): 0	5 06 03	2 Trailers	Double Wide Home		
PENALTY SCHEDULE	Penalty/Interes	st Amount	Total Due	TOTAL TAXES DIE	Φ2 QC4 2F
Due By: 01/31/2017	0.00	3,864.37		TOTAL TAXES DUE	\$3,864.37
02/28/2017	38.64	3,864.37	3,903.01		
03/31/2017	77.29	3.864.37	3.941.66		

Apply For Third Party Notification By: 12/15/2017

CHECK BOX [] AND RETURN ENTIRE BILL FOR RECEIPT

Bill No. 000074 2017 TOWN & COUNTY TAXES 044200 RECEIVER'S STUB 14.002-2-17 Town of: Freedom Pay By: 01/31/2017 **Bank Code** 0.00 3.864.37 3.864.37 School: Yorkshire/pioneer 02/28/2017 38.64 3,864.37 3,903.01 Property Address: TOTAL TAXES DUE 11125 Scotch Rd 77.29 3,864.37 3,941.66 03/31/2017 \$3,864.37

Barnetson William **Barnetson Tracey** 11125 Scotch Rd Freedom, NY 14065



* For Fiscal Year 01/01/2017 to 12/31/2017

* Warrant Date 01/01/2017

Bill No. Sequence No.

3.41

000075

Page No.

75 1 of 1

MAKE CHECKS PAYABLE TO:

Freedom Tax Collector 1188 Eagle Street POB 89 Sandusky, NY 14133

716-492-0961 ext 1

TO PAY IN PERSON

1188 Eagle St Mon 9:00AM-1PM Wed noon-3PM (Jan only) Thurs 12-3PM (Jan only) & 6-8

Fri 9:00AM-1PM Sat 9:00AM - Noon

Barnett Dean C Barnett Roberta 11712 Sparks Rd Freedom, NY 14065

SWIS S/B/L ADDRESS & LEGAL DESCRIPTION & CK DIGIT

6.003-3-12 044200

Address: 11712 Sparks Rd

Town of: Freedom

School: Yorkshire/pioneer

NYS Tax & Finance School District Code:

105,000

100.00

105,000

Tax Purpose

210 - 1 Family Res Roll Sect. 1

Parcel Acreage: Account No.

Bank Code

Estimated State Aid:

Value

CNTY 21,300,484

TOWN 92,000

Full Value Estimate

PROPERTY TAXPAYER'S BILL OF RIGHTS

The Total Assessed Value of this property is:

The Uniform Percentage of Value used to establish assessments in your municipality was:

The assessor estimates the Full Market Value of this property as of July 1, 2015 was:

If you feel your assessment is too high, you have the right to seek a reduction in the future. For further information, please talk to your assessor or go to www.cattco.org/real_property. Please note that the period for filing complaints on the above assessment has passed.

Value Tax Purpose Full Value Estimate Exemption

Vetcom Cts	20,000 CO/TOWN/SCH	20,000	

PROPERTY TAXE Taxing Purpose	<u>ES</u>	Total Tax Levy	% Change From <u>Prior Year</u>	Taxable Assessed Value or Units	Rates per \$1000 or per Unit	Tax Amount	
County Tax - 2017		54,596,538	2.2	85,000.00	12.854959	1,092.67	
Town Tax - 2017		486,474	0.5	85,000.00	4.152014	352.92	
Arcade Fire	TOTAL	45,669	-13.8	105,000.00	.542396	56.95	
If 65 or over, and this is your primary residence, you may be							
eligible for a Sr. Citizen exemption. You must apply by 3/1.							
For more informatio	n, call your asse	For more information, call your assessor at 716/492-0961					

Property description(s): 39 06 03

PENALTY SCHEDULE	Penaity/Interest	<u>Amount</u>	Total Due
Due By: 01/31/2017	0.00	1,502.54	1,502.54
02/28/2017	15.03	1,502.54	1,517.57
03/31/2017	30.05	1,502.54	1,532.59

TOTAL TAXES DUE

Exemption

\$1,502.54

Apply For Third Party Notification By: 12/15/2017

CHECK BOX [] AND RETURN ENTIRE BILL FOR RECEIPT

Bill No. 000075 2017 TOWN & COUNTY TAXES 044200 RECEIVER'S STUB 6.003-3-12 Town of: Freedom Pay By: 01/31/2017 **Bank Code** 0.00 1.502.54 1,502.54 School: Yorkshire/pioneer 02/28/2017 15.03 1,502.54 1,517.57 Property Address: TOTAL TAXES DUE 11712 Sparks Rd 03/31/2017 30.05 1,502.54 1,532.59 \$1,502.54

Barnett Dean C Barnett Roberta 11712 Sparks Rd Freedom, NY 14065



* For Fiscal Year 01/01/2017 to 12/31/2017

* Warrant Date 01/01/2017

Bill No. Sequence No.

000076 76

Page No. 1 of 1

MAKE CHECKS PAYABLE TO:

Freedom Tax Collector 1188 Eagle Street POB 89 Sandusky, NY 14133

716-492-0961 ext 1

TO PAY IN PERSON

Sat 9:00AM - Noon

1188 Eagle St Mon 9:00AM-1PM Wed noon-3PM (Jan only) Thurs 12-3PM (Jan only) & 6-8 Fri 9:00AM-1PM

Baron Darin A 11713 North Rd SWIS S/B/L ADDRESS & LEGAL DESCRIPTION & CK DIGIT

6.004-1-43.3 044200 Address: 11713 North Rd Town of: Freedom

School: Yorkshire/pioneer

NYS Tax & Finance School District Code:

85,000

100.00

85,000

260 - Seasonal res Roll Sect. 1

Parcel Acreage: 36.95 Account No.

Bank Code

Estimated State Aid:

CNTY 21,300,484

TOWN 92,000

PROPERTY TAXPAYER'S BILL OF RIGHTS

Freedom, NY 14065

The Total Assessed Value of this property is:

The Uniform Percentage of Value used to establish assessments in your municipality was: The assessor estimates the Full Market Value of this property as of July 1, 2015 was:

If you feel your assessment is too high, you have the right to seek a reduction in the future. For further information, please talk to your assessor or go to www.cattco.org/real_property. Please note that the period for filing complaints on the above assessment has passed.

Value Tax Purpose Full Value Estimate Value Exemption Exemption Tax Purpose Full Value Estimate

PROPERTY TAX	<u>ES</u>		% Change From	Taxable Assessed Value or Units	Rates per \$1000	
Taxing Purpose		Total Tax Levy	Prior Year	Tunus Tissessed (und of cinis	or per Unit	Tax Amount
County Tax - 2017		54,596,538	2.2	85,000.00	12.854959	1,092.67
Town Tax - 2017		486,474	0.5	85,000.00	4.152014	352.92
Arcade Fire	TOTAL	45,669	-13.8	85,000.00	.542396	46.10
If 65 or over, and this is your primary residence, you may be						
eligible for a Sr. Citizen exemption. You must apply by 3/1.						
For more information, call your assessor at 716/492-0961						

Property description(s): 15 06 03 Ff 356.20

Penaity/Interest	Amount	<u> 1 otai Due</u>
0.00	1,491.69	1,491.69
14.92	1,491.69	1,506.61
29.83	1,491.69	1,521.52
	0.00 14.92	0.00 1,491.69 14.92 1,491.69

TOTAL TAXES DUE

\$1,491.69

Apply For Third Party Notification By: 12/15/2017

CHECK BOX [] AND RETURN ENTIRE BILL FOR RECEIPT

Bill No. 000076 2017 TOWN & COUNTY TAXES 044200 6.004-1-43.3 RECEIVER'S STUB Town of: Freedom Pay By: 01/31/2017 **Bank Code** 0.00 1,491.69 1,491.69 School: Yorkshire/pioneer 02/28/2017 14.92 1,491.69 1,506.61 Property Address: 11713 North Rd TOTAL TAXES DUE 03/31/2017 29.83 1,491.69 1,521.52 \$1,491.69

Baron Darin A 11713 North Rd Freedom, NY 14065



* For Fiscal Year 01/01/2017 to 12/31/2017

* Warrant Date 01/01/2017

Bill No. Sequence No.

1.10

000077 77

Page No.

1 of 1

MAKE CHECKS PAYABLE TO:

Freedom Tax Collector 1188 Eagle Street POB 89 Sandusky, NY 14133

716-492-0961 ext 1

TO PAY IN PERSON

1188 Eagle St Mon 9:00AM-1PM Wed noon-3PM (Jan only) Thurs 12-3PM (Jan only) & 6-8

Fri 9:00AM-1PM Sat 9:00AM - Noon

Barren Michael 350 Northrup Rd Elma, NY 14059

SWIS S/B/L ADDRESS & LEGAL DESCRIPTION & CK DIGIT

6.003-4-16.1 044200

Address: Sunrise / Beaver Ln

Town of: Freedom

Yorkshire/pioneer School:

NYS Tax & Finance School District Code:

6,200

6,200

100.00

314 - Rural vac<10 Roll Sect. 1

Parcel Acreage:

Estimated State Aid:

Account No.

Bank Code

CNTY 21,300,484

TOWN 92,000

PROPERTY TAXPAYER'S BILL OF RIGHTS

The Total Assessed Value of this property is:

The Uniform Percentage of Value used to establish assessments in your municipality was:

The assessor estimates the Full Market Value of this property as of July 1, 2015 was:

If you feel your assessment is too high, you have the right to seek a reduction in the future. For further information, please talk to your assessor or go to www.cattco.org/real_property. Please note that the period for filing complaints on the above assessment has passed.

Value Tax Purpose Full Value Estimate Value Exemption Exemption Tax Purpose Full Value Estimate

PROPERTY TAX	<u>ES</u>		% Change From	Taxable Assessed Value or Units	Rates per \$1000		
Taxing Purpose		Total Tax Levy	Prior Year		or per Unit	Tax Amount	
County Tax - 2017		54,596,538	2.2	6,200.00	12.854959	79.70	
Town Tax - 2017		486,474	0.5	6,200.00	4.152014	25.74	
Arcade Fire	TOTAL	45,669	-13.8	6,200.00	.542396	3.36	
If 65 or over, and this is your primary residence, you may be							
eligible for a Sr. Ci	eligible for a Sr. Citizen exemption. You must apply by 3/1.						

Roger Abell Sd Lot 11 Property description(s): 32 06 03

For more information, call your assessor at 716/492-0961

PENALTY SCHEDULE	Penaity/Interest	<u>Amount</u>	Total Due
Due By: 01/31/2017	0.00	108.80	108.80
02/28/2017	1.09	108.80	109.89
03/31/2017	2.18	108.80	110.98

TOTAL TAXES DUE

2.18

\$108.80

000077

\$108.80

Apply For Third Party Notification By: 12/15/2017

110.98

CHECK BOX [] AND RETURN ENTIRE BILL FOR RECEIPT

Bill No. 2017 TOWN & COUNTY TAXES 044200 6.003-4-16.1 RECEIVER'S STUB Town of: Freedom Pay By: 01/31/2017 **Bank Code** 0.00 108.80 108.80 School: Yorkshire/pioneer 02/28/2017 1.09 108.80 109.89 Property Address: TOTAL TAXES DUE Sunrise / Beaver Ln

03/31/2017

Barren Michael 350 Northrup Rd Elma, NY 14059



108.80

* For Fiscal Year 01/01/2017 to 12/31/2017

* Warrant Date 01/01/2017

Bill No. Sequence No.

Page No.

MAKE CHECKS PAYABLE TO:

Freedom Tax Collector 1188 Eagle Street POB 89 Sandusky, NY 14133

716-492-0961 ext 1

TO PAY IN PERSON

1188 Eagle St Mon 9:00AM-1PM Wed noon-3PM (Jan only) Thurs 12-3PM (Jan only) & 6-8

Fri 9:00AM-1PM Sat 9:00AM - Noon

Barrier Henry Box 211 1543 Cheney Rd Freedom, NY 14065 SWIS S/B/L ADDRESS & LEGAL DESCRIPTION & CK DIGIT

044200 14.001-1-10 Address: 1543 Cheney Rd

Town of: Freedom

School: Yorkshire/pioneer

NYS Tax & Finance School District Code:

32,500

100.00

32,500

271 - Mfg housings Roll Sect. 1
Parcel Acreage: 1.21

Parcel Acreage:
Account No. 0650

Bank Code

Estimated State Aid:

CNTY 21,300,484

TOWN 92,000

PROPERTY TAXPAYER'S BILL OF RIGHTS

The Total Assessed Value of this property is:

The Uniform Percentage of Value used to establish assessments in your municipality was:

The assessor estimates the Full Market Value of this property as of July 1, 2015 was:

If you feel your assessment is too high, you have the right to seek a reduction in the future. For further information, please talk to your assessor or go to www.cattco.org/real_property. Please note that the period for filing complaints on the above assessment has passed.

Exemption Value Tax Purpose Full Value Estimate Exemption Value Tax Purpose Full Value Estimate

PROPERTY TAXE Taxing Purpose	<u>ES</u>	Total Tax Levy	% Change From <u>Prior Year</u>	Taxable Assessed Value or Units	Rates per \$1000 or per Unit	Tax Amount
County Tax - 2017		54,596,538	2.2	32,500.00	12.854959	417.79
Town Tax - 2017		486,474	0.5	32,500.00	4.152014	134.94
Arcade Fire	TOTAL	45,669	-13.8	32,500.00	.542396	17.63
If 65 or over, and this is your primary residence, you may be						
eligible for a Sr. Citizen exemption. You must apply by 3/1.						
For more informatio	n, call your asse	essor at 716/492-0961				

Property description(s): 06 06 04

PENALTY SCHEDULE	Penaity/Interest	Amount	<u> 1 otal Due</u>
Due By: 01/31/2017	0.00	570.36	570.36
02/28/2017	5.70	570.36	576.06
03/31/2017	11.41	570.36	581.77

TOTAL TAXES DUE

\$570.36

Apply For Third Party Notification By: 12/15/2017

Taxes paid by _____CA CF

CHECK BOX [] AND RETURN ENTIRE BILL FOR RECEIPT

Bill No. 000078 2017 TOWN & COUNTY TAXES 044200 RECEIVER'S STUB 14.001-1-10 Freedom Town of: Pay By: 01/31/2017 **Bank Code** 0.00 570.36 570.36 School: Yorkshire/pioneer 02/28/2017 5.70 570.36 576.06 Property Address: 1543 Cheney Rd TOTAL TAXES DUE 03/31/2017 11.41 570.36 581.77 \$570.36

Barrier Henry Box 211 1543 Cheney Rd Freedom, NY 14065



* For Fiscal Year 01/01/2017 to 12/31/2017

* Warrant Date 01/01/2017

Bill No. Sequence No.

7.90

000079 79

Page No.

1 of 1

MAKE CHECKS PAYABLE TO:

Freedom Tax Collector 1188 Eagle Street POB 89 Sandusky, NY 14133

716-492-0961 ext 1

TO PAY IN PERSON

1188 Eagle St Mon 9:00AM-1PM Wed noon-3PM (Jan only) Thurs 12-3PM (Jan only) & 6-8 Fri 9:00AM-1PM

Sat 9:00AM - Noon

Bauer August H Bauer Wanda S 1808 Edmunds Rd Freedom, NY 14065

SWIS S/B/L ADDRESS & LEGAL DESCRIPTION & CK DIGIT

13.004-1-6.4 044200

Address: 1808 Edmunds Rd

Town of: Freedom

School: Yorkshire/pioneer

NYS Tax & Finance School District Code:

210 - 1 Family Res Roll Sect. 1

Parcel Acreage: Account No.

Bank Code

CNTY 21,300,484 **Estimated State Aid:**

58,700

100.00

58,700

TOWN 92,000

PROPERTY TAXPAYER'S BILL OF RIGHTS

The Total Assessed Value of this property is:

The Uniform Percentage of Value used to establish assessments in your municipality was:

The assessor estimates the Full Market Value of this property as of July 1, 2015 was:

If you feel your assessment is too high, you have the right to seek a reduction in the future. For further information, please talk to your assessor or go to www.cattco.org/real_property. Please note that the period for filing complaints on the above assessment has passed.

Value Tax Purpose Full Value Estimate Value Exemption Exemption Tax Purpose Full Value Estimate

PROPERTY TAXI	ES		% Change From	Taxable Assessed Value or Units	Rates per \$1000	
Taxing Purpose		Total Tax Levy	Prior Year	Tunusci i zisesseu Vuitue or einius	or per Unit	Tax Amount
County Tax - 2017		54,596,538	2.2	58,700.00	12.854959	754.59
Town Tax - 2017		486,474	0.5	58,700.00	4.152014	243.72
Arcade Fire	TOTAL	45,669	-13.8	58,700.00	.542396	31.84
If 65 or over, and this is your primary residence, you may be						
eligible for a Sr. Citizen exemption. You must apply by 3/1.						
For more information, call your assessor at 716/492-0961						

Property description(s): 12/13 06 04

Penalty/Interest	<u>Amount</u>	Total Due
0.00	1,030.15	1,030.15
10.30	1,030.15	1,040.45
20.60	1,030.15	1,050.75
	0.00 10.30	0.00 1,030.15 10.30 1,030.15

TOTAL TAXES DUE

\$1,030.15

Apply For Third Party Notification By: 12/15/2017

CHECK BOX [] AND RETURN ENTIRE BILL FOR RECEIPT

Bill No. 000079 2017 TOWN & COUNTY TAXES 044200 13.004-1-6.4 RECEIVER'S STUB Town of: Freedom Pay By: 01/31/2017 **Bank Code** 0.00 1.030.15 1.030.15 School: Yorkshire/pioneer 02/28/2017 10.30 1,030.15 1,040.45 Property Address: 1808 Edmunds Rd TOTAL TAXES DUE 03/31/2017 20.60 1,030.15 1,050.75 \$1,030.15

Bauer August H Bauer Wanda S 1808 Edmunds Rd Freedom, NY 14065



* For Fiscal Year 01/01/2017 to 12/31/2017

* Warrant Date 01/01/2017

Bill No. Sequence No.

6.70

Page No.

000080

1 of 1

80

MAKE CHECKS PAYABLE TO:

Freedom Tax Collector 1188 Eagle Street POB 89 Sandusky, NY 14133

716-492-0961 ext 1

TO PAY IN PERSON

1188 Eagle St Mon 9:00AM-1PM Wed noon-3PM (Jan only) Thurs 12-3PM (Jan only) & 6-8 Fri 9:00AM-1PM

Sat 9:00AM - Noon

Beaudoin Norman PO Box 204 Arcade, NY 14009

SWIS S/B/L ADDRESS & LEGAL DESCRIPTION & CK DIGIT

13.002-1-2.5 044200

Address: 11455 Bixby Hill Rd

Town of: Freedom

School: Yorkshire/pioneer

NYS Tax & Finance School District Code:

210 - 1 Family Res Roll Sect. 1

Parcel Acreage: Account No.

Bank Code

CNTY 21,300,484 **Estimated State Aid:**

181.000

100.00

181,000

TOWN 92,000

PROPERTY TAXPAYER'S BILL OF RIGHTS

The Total Assessed Value of this property is:

The Uniform Percentage of Value used to establish assessments in your municipality was: The assessor estimates the Full Market Value of this property as of July 1, 2015 was:

If you feel your assessment is too high, you have the right to seek a reduction in the future. For further information, please talk to your assessor or go to www.cattco.org/real_property. Please note that the period for filing complaints

on the above assessment has passed.

Value Tax Purpose Full Value Estimate Value Exemption Exemption Tax Purpose Full Value Estimate

PROPERTY TAXE	E <u>S</u>		% Change From	Taxable Assessed Value or Units	Rates per \$1000	
Taxing Purpose		Total Tax Levy	<u>Prior Year</u>		<u>or per Unit</u>	Tax Amount
County Tax - 2017		54,596,538	2.2	181,000.00	12.854959	2,326.75
Town Tax - 2017		486,474	0.5	181,000.00	4.152014	751.51
Delevan Fire	TOTAL	10,000	0.0	181,000.00	.422232	76.42
If 65 or over, and this is your primary residence, you may be						
eligible for a Sr. Citizen exemption. You must apply by 3/1.						
For more information, call your assessor at 716/492-0961						

Property description(s): 30 06 04

Penalty/Interest	<u>Amount</u>	Total Due	
0.00	3,154.68	3,154.68	
31.55	3,154.68	3,186.23	
63.09	3,154.68	3,217.77	
	0.00 31.55	0.00 3,154.68 31.55 3,154.68	

TOTAL TAXES DUE

\$3,154.68

Apply For Third Party Notification By: 12/15/2017

CHECK BOX [] AND RETURN ENTIRE BILL FOR RECEIPT

Bill No. 000080 2017 TOWN & COUNTY TAXES 044200 13.002-1-2.5 RECEIVER'S STUB Freedom Town of: Pay By: 01/31/2017 **Bank Code** 0.00 3.154.68 3.154.68 School: Yorkshire/pioneer 02/28/2017 31.55 3,154.68 3,186.23 Property Address: 11455 Bixby Hill Rd TOTAL TAXES DUE 03/31/2017 63.09 3,154.68 3,217.77 \$3,154.68

Beaudoin Norman PO Box 204 Arcade, NY 14009



* For Fiscal Year 01/01/2017 to 12/31/2017

* Warrant Date 01/01/2017

Bill No. Sequence No.

000081

Page No.

81 1 of 1

MAKE CHECKS PAYABLE TO:

Freedom Tax Collector 1188 Eagle Street POB 89 Sandusky, NY 14133

716-492-0961 ext 1

TO PAY IN PERSON

Sat 9:00AM - Noon

1188 Eagle St Mon 9:00AM-1PM Wed noon-3PM (Jan only) Thurs 12-3PM (Jan only) & 6-8 Fri 9:00AM-1PM

Beaudoin Norman PO Box 204 Arcade, NY 14009

SWIS S/B/L ADDRESS & LEGAL DESCRIPTION & CK DIGIT

13.002-1-2.6 044200 Address: Bixby Hill Rd Town of: Freedom

School: Yorkshire/pioneer

NYS Tax & Finance School District Code:

23,200

100.00

23,200

322 - Rural vac>10 Roll Sect. 1

11.95

Parcel Acreage: Account No. 1314

Bank Code

Estimated State Aid:

CNTY 21,300,484

TOWN 92,000

PROPERTY TAXPAYER'S BILL OF RIGHTS

The Total Assessed Value of this property is:

The Uniform Percentage of Value used to establish assessments in your municipality was: The assessor estimates the Full Market Value of this property as of July 1, 2015 was:

If you feel your assessment is too high, you have the right to seek a reduction in the future. For further information, please talk to your assessor or go to www.cattco.org/real_property. Please note that the period for filing complaints on the above assessment has passed.

Exemption	Value	Tax Purpose	Full Value Estimate	Exemption	Value	Tax Purpose	Full Value Estimate
Exchiption	v aruc	Tux Turpose	I dii value Estillate	Excliption	v aruc	Tax Turpose	Tull value Estillate

PROPERTY TAXE Taxing Purpose	<u> 2S</u>	Total Tax Levy	% Change From Prior Year	Taxable Assessed Value or Units	Rates per \$1000 or per Unit	Tax Amount
Taxing Turpose		Total Tax Ecvy	<u> 11101 1 Cu1</u>		or per eme	1 dx 2 mount
County Tax - 2017		54,596,538	2.2	23,200.00	12.854959	298.24
Town Tax - 2017		486,474	0.5	23,200.00	4.152014	96.33
Delevan Fire	TOTAL	10,000	0.0	23,200.00	.422232	9.80
If 65 or over, and this is your primary residence, you may be						
eligible for a Sr. Citizen exemption. You must apply by 3/1.						
For more information, call your assessor at 716/492-0961						

Property description(s): 30 06 04 Ff 406.50

PENALTY SCHEDULE	Penalty/Interest	Amount	Total Due
Due By: 01/31/2017	0.00	404.37	404.37
02/28/2017	4.04	404.37	408.41
03/31/2017	8.09	404.37	412.46

TOTAL TAXES DUE

\$404.37

Apply For Third Party Notification By: 12/15/2017

CHECK BOX [] AND RETURN ENTIRE BILL FOR RECEIPT

Bill No. 000081 2017 TOWN & COUNTY TAXES 044200 13.002-1-2.6 RECEIVER'S STUB Freedom Town of: Pay By: 01/31/2017 **Bank Code** 0.00 404.37 404.37 School: Yorkshire/pioneer 02/28/2017 4.04 404.37 408.41 Property Address: Bixby Hill Rd TOTAL TAXES DUE 03/31/2017 8.09 404.37 412.46 \$404.37

Beaudoin Norman PO Box 204 Arcade, NY 14009



* For Fiscal Year 01/01/2017 to 12/31/2017

* Warrant Date 01/01/2017

Bill No. Sequence No.

5.10

000082

Page No.

82 1 of 1

MAKE CHECKS PAYABLE TO:

Freedom Tax Collector 1188 Eagle Street POB 89 Sandusky, NY 14133

716-492-0961 ext 1

TO PAY IN PERSON

Sat 9:00AM - Noon

1188 Eagle St Mon 9:00AM-1PM Wed noon-3PM (Jan only) Thurs 12-3PM (Jan only) & 6-8 Fri 9:00AM-1PM

Beaudoin Scott J PO Box 204 Arcade, NY 14009 SWIS S/B/L ADDRESS & LEGAL DESCRIPTION & CK DIGIT

044200 22.002-3-4.33

Address: Cheeseman Hill Rd

Town of: Freedom

School: Yorkshire/pioneer

NYS Tax & Finance School District Code:

19,000

100.00

19,000

314 - Rural vac<10 **Roll Sect.** 1

Parcel Acreage:

Account No. 1481

Bank Code

Estimated State Aid:

CNTY 21,300,484

TOWN 92,000

PROPERTY TAXPAYER'S BILL OF RIGHTS

The Total Assessed Value of this property is:

The **Uniform Percentage of Value** used to establish assessments in your municipality was:

The assessor estimates the **Full Market Value** of this property **as of July 1, 2015 was:**

If you feel your assessment is too high, you have the right to seek a reduction in the future. For further information, please talk to your assessor or go to www.cattco.org/real_property. Please note that the period for filing complaints on the above assessment has passed.

Exemption Value Tax Purpose Full Value Estimate Exemption Value Tax Purpose Full Value Estimate

PROPERTY TAXE Taxing Purpose	<u>s</u>	Total Tax Levy	% Change From Prior Year	Taxable Assessed Value or Units	Rates per \$1000 or per Unit	Tax Amount
					<u></u>	
County Tax - 2017		54,596,538	2.2	19,000.00	12.854959	244.24
Town Tax - 2017		486,474	0.5	19,000.00	4.152014	78.89
Delevan Fire	TOTAL	10,000	0.0	19,000.00	.422232	8.02
If 65 or over, and this is your primary residence, you may be						
eligible for a Sr. Citizen exemption. You must apply by 3/1.						
For more information	For more information, call your assessor at 716/492-0961					

Property description(s): 10 06 04

Penaity/Interest	Amount	<u> 1 otal Due</u>
0.00	331.15	331.15
3.31	331.15	334.46
6.62	331.15	337.77
	0.00 3.31	0.00 331.15 3.31 331.15

TOTAL TAXES DUE

\$331.15

Apply For Third Party Notification By: 12/15/2017

Taxes paid by _____CA CI

CHECK BOX [] AND RETURN ENTIRE BILL FOR RECEIPT

Bill No. 000082 2017 TOWN & COUNTY TAXES 044200 22.002-3-4.33 RECEIVER'S STUB Town of: Freedom 331.15 Bank Code Pay By: 01/31/2017 0.00 331.15 School: Yorkshire/pioneer 02/28/2017 3.31 331.15 334.46 Property Address: TOTAL TAXES DUE Cheeseman Hill Rd 03/31/2017 331.15 337.77 6.62 \$331.15

Beaudoin Scott J PO Box 204 Arcade, NY 14009



* For Fiscal Year 01/01/2017 to 12/31/2017

* Warrant Date 01/01/2017

Bill No. Sequence No.

000083

83

Page No.

1 of 1

MAKE CHECKS PAYABLE TO:

Freedom Tax Collector 1188 Eagle Street POB 89 Sandusky, NY 14133

716-492-0961 ext 1

TO PAY IN PERSON

1188 Eagle St Mon 9:00AM-1PM Wed noon-3PM (Jan only) Thurs 12-3PM (Jan only) & 6-8

Fri 9:00AM-1PM Sat 9:00AM - Noon

Beaver Lake Assoc Inc 115 Kenton Pl Hamburg, NY 14075

SWIS S/B/L ADDRESS & LEGAL DESCRIPTION & CK DIGIT

22.002-3-4.8 044200

Address: 10251 Maple Grove Rd

Town of: Freedom

School: Yorkshire/pioneer

NYS Tax & Finance School District Code:

322 - Rural vac>10 Roll Sect. 1

Parcel Acreage: Account No.

1294

38,400

100.00

38,400

27.24

Bank Code

Estimated State Aid:

CNTY 21,300,484

TOWN 92,000

PROPERTY TAXPAYER'S BILL OF RIGHTS

The Total Assessed Value of this property is:

The Uniform Percentage of Value used to establish assessments in your municipality was: The assessor estimates the Full Market Value of this property as of July 1, 2015 was:

If you feel your assessment is too high, you have the right to seek a reduction in the future. For further information, please talk to your assessor or go to www.cattco.org/real_property. Please note that the period for filing complaints on the above assessment has passed.

Value Tax Purpose Full Value Estimate Value Exemption Exemption Tax Purpose Full Value Estimate

PROPERTY TAXES	<u>s</u>		% Change From	Taxable Assessed Value or Units	Rates per \$1000	
Taxing Purpose		Total Tax Levy	Prior Year	Tunuse Tassessed Value of Chilis	or per Unit	Tax Amount
County Tax - 2017		54,596,538	2.2	38,400.00	12.854959	493.63
Town Tax - 2017		486,474	0.5	38,400.00	4.152014	159.44
Famersville Fire	TOTAL	18,920	-6.8	38,400.00	.922197	35.41
If 65 or over, and this is your primary residence, you may be						
eligible for a Sr. Citizen exemption. You must apply by 3/1.						
For more information, call your assessor at 716/492-0961						

Property description(s): 01/02 06 04

PENALTY SCHEDULE	Penalty/Interest	<u>Amount</u>	Total Due
Due By: 01/31/2017	0.00	688.48	688.48
02/28/2017	6.88	688.48	695.36
03/31/2017	13.77	688.48	702.25

TOTAL TAXES DUE

\$688,48

Apply For Third Party Notification By: 12/15/2017

CHECK BOX [] AND RETURN ENTIRE BILL FOR RECEIPT

Bill No. 000083 2017 TOWN & COUNTY TAXES 044200 22.002-3-4.8 RECEIVER'S STUB Freedom Town of: Pay By: 01/31/2017 **Bank Code** 0.00 688.48 688.48 School: Yorkshire/pioneer 02/28/2017 6.88 688.48 695.36 Property Address: TOTAL TAXES DUE 10251 Maple Grove Rd 03/31/2017 13.77 688.48 702.25 \$688.48

Beaver Lake Assoc Inc 115 Kenton Pl Hamburg, NY 14075



* For Fiscal Year 01/01/2017 to 12/31/2017

* Warrant Date 01/01/2017

Bill No. Sequence No. Page No.

000084 84

1 of 1

MAKE CHECKS PAYABLE TO:

Freedom Tax Collector 1188 Eagle Street POB 89 Sandusky, NY 14133

716-492-0961 ext 1

TO PAY IN PERSON

1188 Eagle St Mon 9:00AM-1PM Wed noon-3PM (Jan only) Thurs 12-3PM (Jan only) & 6-8 Fri 9:00AM-1PM

Sat 9:00AM - Noon

Beaver Lake Assoc Inc 115 Kenton Pl Hamburg, NY 14075

SWIS S/B/L ADDRESS & LEGAL DESCRIPTION & CK DIGIT

044200 22.002-3-4.16 Address: Maple Grove Rd Town of: Freedom

School: Yorkshire/pioneer

NYS Tax & Finance School District Code:

19,000

100.00

19,000

314 - Rural vac<10 Roll Sect. 1

5.10

Parcel Acreage: Account No.

Bank Code

Estimated State Aid:

CNTY 21,300,484

TOWN 92,000

PROPERTY TAXPAYER'S BILL OF RIGHTS

The Total Assessed Value of this property is:

The Uniform Percentage of Value used to establish assessments in your municipality was:

The assessor estimates the Full Market Value of this property as of July 1, 2015 was:

If you feel your assessment is too high, you have the right to seek a reduction in the future. For further information, please talk to your assessor or go to www.cattco.org/real_property. Please note that the period for filing complaints on the above assessment has passed.

Value Tax Purpose Full Value Estimate Value Exemption Exemption Tax Purpose Full Value Estimate

PROPERTY TAXES		% Change From	Taxable Assessed Value or Units	Rates per \$1000		
Taxing Purpose	Total Tax Levy	Prior Year		or per Unit	Tax Amount	
County Tax - 2017	54,596,538	2.2	19,000.00	12.854959	244.24	
Town Tax - 2017	486,474	0.5	19,000.00	4.152014	78.89	
Famersville Fire TOTAL	18,920	-6.8	19,000.00	.922197	17.52	
If 65 or over, and this is your primary residence, you may be						
eligible for a Sr. Citizen exemption. You must apply by 3/1.						
For more information, call your as	sessor at 716/492-0961					

Property description(s): 01/02 06 04

PENALTY SCHEDULE	Penaity/Interest	<u>Amount</u>	Total Due
Due By: 01/31/2017	0.00	340.65	340.65
02/28/2017	3.41	340.65	344.06
03/31/2017	6.81	340.65	347.46

TOTAL TAXES DUE

\$340.65

Apply For Third Party Notification By: 12/15/2017

CHECK BOX [] AND RETURN ENTIRE BILL FOR RECEIPT

Bill No. 000084 2017 TOWN & COUNTY TAXES 044200 22.002-3-4.16 RECEIVER'S STUB Town of: Freedom Pay By: 01/31/2017 **Bank Code** 0.00 340.65 340.65 School: Yorkshire/pioneer 02/28/2017 3.41 340.65 344.06 Property Address: TOTAL TAXES DUE Maple Grove Rd 340.65 03/31/2017 347.46 6.81 \$340.65

Beaver Lake Assoc Inc 115 Kenton Pl Hamburg, NY 14075



* For Fiscal Year 01/01/2017 to 12/31/2017

* Warrant Date 01/01/2017

Bill No. Sequence No.

4.10

Page No.

000085

1 of 1

85

MAKE CHECKS PAYABLE TO:

Freedom Tax Collector 1188 Eagle Street POB 89 Sandusky, NY 14133

716-492-0961 ext 1

TO PAY IN PERSON

1188 Eagle St Mon 9:00AM-1PM Wed noon-3PM (Jan only) Thurs 12-3PM (Jan only) & 6-8

Fri 9:00AM-1PM Sat 9:00AM - Noon

Beaver Lake Assoc Inc 115 Kenton Pl Hamburg, NY 14075

SWIS S/B/L ADDRESS & LEGAL DESCRIPTION & CK DIGIT

22.002-3-4.25 044200 Address: Maple Grove Rd

Town of: Freedom

School: Yorkshire/pioneer

NYS Tax & Finance School District Code:

13.300

100.00

13.300

314 - Rural vac<10 Roll Sect. 1

Parcel Acreage:

Account No.

Bank Code

Estimated State Aid:

CNTY 21,300,484

TOWN 92,000

PROPERTY TAXPAYER'S BILL OF RIGHTS

The Total Assessed Value of this property is:

The Uniform Percentage of Value used to establish assessments in your municipality was: The assessor estimates the Full Market Value of this property as of July 1, 2015 was:

If you feel your assessment is too high, you have the right to seek a reduction in the future. For further information, please talk to your assessor or go to www.cattco.org/real_property. Please note that the period for filing complaints on the above assessment has passed.

For more information, call your assessor at 716/492-0961

Value Tax Purpose Full Value Estimate Value Exemption Exemption Tax Purpose Full Value Estimate

PROPERTY TAXE Taxing Purpose	<u>S</u>	Total Tax Levy	% Change From Prior Year	Taxable Assessed Value or Units	Rates per \$1000 or per Unit	Tax Amount
Taxing I ut pose		Total Tax Levy	11101 Tear		or per cint	Tax Amount
County Tax - 2017		54,596,538	2.2	13,300.00	12.854959	170.97
Town Tax - 2017		486,474	0.5	13,300.00	4.152014	55.22
Famersville Fire	TOTAL	18,920	-6.8	13,300.00	.922197	12.27
If 65 or over, and this is your primary residence, you may be						
eligible for a Sr. Citizen exemption. You must apply by 3/1.						

Property description(s): 01/02 06 04

PENALTY SCHEDULE		Penalty/Interest	<u>Amount</u>	<u>Total Due</u>	
Due By:	01/31/2017	0.00	238.46	238.46	
	02/28/2017	2.38	238.46	240.84	
	03/31/2017	4.77	238.46	243.23	

TOTAL TAXES DUE

\$238.46

Apply For Third Party Notification By: 12/15/2017

CHECK BOX [] AND RETURN ENTIRE BILL FOR RECEIPT

Bill No. 000085 2017 TOWN & COUNTY TAXES 044200 22.002-3-4.25 RECEIVER'S STUB Freedom Town of: Pay By: 01/31/2017 **Bank Code** 0.00 238.46 238.46 School: Yorkshire/pioneer 02/28/2017 2.38 238.46 240.84 Property Address: TOTAL TAXES DUE Maple Grove Rd 03/31/2017 4.77 238.46 243.23 \$238.46

Beaver Lake Assoc Inc 115 Kenton Pl Hamburg, NY 14075



* For Fiscal Year 01/01/2017 to 12/31/2017

* Warrant Date 01/01/2017

Bill No. Sequence No.

000086 86

Page No. 1 of 1

MAKE CHECKS PAYABLE TO:

Freedom Tax Collector 1188 Eagle Street POB 89 Sandusky, NY 14133

716-492-0961 ext 1

TO PAY IN PERSON

1188 Eagle St Mon 9:00AM-1PM Wed noon-3PM (Jan only) Thurs 12-3PM (Jan only) & 6-8

Fri 9:00AM-1PM Sat 9:00AM - Noon

Bechdel William R 11489 Mutton Hollow Rd Arcade, NY 14009

SWIS S/B/L ADDRESS & LEGAL DESCRIPTION & CK DIGIT

14.005-1-59 044200

Address: 11489 Mutton Hollow Rd

Town of: Freedom

School: Yorkshire/pioneer

NYS Tax & Finance School District Code:

84,900

210 - 1 Family Res Roll Sect. 1

Parcel Dimensions: 200.00 X 200.00

Account No.

Bank Code

Estimated State Aid:

CNTY 21,300,484

TOWN 92,000

PROPERTY TAXPAYER'S BILL OF RIGHTS

The Total Assessed Value of this property is:

The Uniform Percentage of Value used to establish assessments in your municipality was: 100.00 The assessor estimates the Full Market Value of this property as of July 1, 2015 was: 84,900

If you feel your assessment is too high, you have the right to seek a reduction in the future. For further information, please talk to your assessor or go to www.cattco.org/real_property. Please note that the period for filing complaints on the above assessment has passed.

For more information, call your assessor at 716/492-0961

Exemption	Value Tax Purpose	Full Value Estimate	Exemption	<u>Value</u> <u>Tax Purpose</u>	Full Value Estimate
------------------	-------------------	---------------------	------------------	---------------------------------	---------------------

PROPERTY TAX Taxing Purpose	<u>ES</u>	Total Tax Levy	% Change From <u>Prior Year</u>	Taxable Assessed Value or Units	Rates per \$1000 or per Unit	Tax Amount
County Tax - 2017		54,596,538	2.2	84,900.00	12.854959	1,091.39
Town Tax - 2017		486,474	0.5	84,900.00	4.152014	352.51
Arcade Fire	TOTAL	45,669	-13.8	84,900.00	.542396	46.05
Light	TOTAL	2,500	0.0	84,900.00	.249813	21.21
If 65 or over, and this is your primary residence, you may be eligible for a Sr. Citizen exemption. You must apply by 3/1.						

Property description(s): 38 06 03

PENALTY SCHEDULE	renaity/interest	Amount	Total Due
Due By: 01/31/2017	0.00	1,511.16	1,511.16
02/28/2017	15.11	1,511.16	1,526.27
03/31/2017	30.22	1,511.16	1,541.38

TOTAL TAXES DUE

\$1,511.16

Apply For Third Party Notification By: 12/15/2017

CHECK BOX [] AND RETURN ENTIRE BILL FOR RECEIPT

Bill No. 000086 2017 TOWN & COUNTY TAXES 044200 RECEIVER'S STUB 14.005-1-59 Freedom Town of: Pay By: 01/31/2017 **Bank Code** 0.00 1,511.16 1.511.16 School: Yorkshire/pioneer 02/28/2017 15.11 1,511.16 1,526.27 Property Address: 11489 Mutton Hollow Rd TOTAL TAXES DUE 03/31/2017 30.22 1,511.16 1,541.38 \$1,511.16

Bechdel William R 11489 Mutton Hollow Rd Arcade, NY 14009



* For Fiscal Year 01/01/2017 to 12/31/2017

* Warrant Date 01/01/2017

Bill No. Sequence No. Page No.

000087 87

1 of 1

SWIS S/B/L ADDRESS & LEGAL DESCRIPTION & CK DIGIT MAKE CHECKS PAYABLE TO: TO PAY IN PERSON

Freedom Tax Collector 1188 Eagle Street POB 89 Sandusky, NY 14133

1188 Eagle St Mon 9:00AM-1PM Wed noon-3PM (Jan only) Thurs 12-3PM (Jan only) & 6-8

14.005-2-5 044200 Address: 11441 Rte 98 Town of: Freedom School:

716-492-0961 ext 1

Fri 9:00AM-1PM Sat 9:00AM - Noon

Yorkshire/pioneer **NYS Tax & Finance School District Code:**

85,000

210 - 1 Family Res **Parcel Dimensions:**

Roll Sect. 1 86.00 X 295.00

Account No. 0429 **Bank Code** 017

Estimated State Aid:

CNTY 21,300,484

TOWN 92,000

11441 Nys Rte 98 Freedom, NY 14065

PROPERTY TAXPAYER'S BILL OF RIGHTS The Total Assessed Value of this property is:

For more information, call your assessor at 716/492-0961

Becker Kathleen M

The Uniform Percentage of Value used to establish assessments in your municipality was: 100.00 The assessor estimates the Full Market Value of this property as of July 1, 2015 was: 85,000

If you feel your assessment is too high, you have the right to seek a reduction in the future. For further information, please talk to your assessor or go to www.cattco.org/real_property. Please note that the period for filing complaints on the above assessment has passed.

Value Tax Purpose Full Value Estimate Value Exemption Exemption Tax Purpose Full Value Estimate

PROPERTY TAX	<u>ES</u>		% Change From	Taxable Assessed Value or Units	Rates per \$1000		
Taxing Purpose		Total Tax Levy	Prior Year		<u>or per Unit</u>	Tax Amount	
County Tax - 2017		54,596,538	2.2	85,000.00	12.854959	1,092.67	
Town Tax - 2017		486,474	0.5	85,000.00	4.152014	352.92	
Arcade Fire	TOTAL	45,669	-13.8	85,000.00	.542396	46.10	
Light	TOTAL	2,500	0.0	85,000.00	.249813	21.23	
If 65 or over, and this is your primary residence, you may be							
eligible for a Sr. Ci	eligible for a Sr. Citizen exemption. You must apply by 3/1.						

Property description(s): 38 06 03

Penalty/Interest	Amount	<u> 1 otal Due</u>
0.00	1,512.92	1,512.92
15.13	1,512.92	1,528.05
30.26	1,512.92	1,543.18
	0.00 15.13	0.00 1,512.92 15.13 1,512.92

TOTAL TAXES DUE

\$1,512.92

Apply For Third Party Notification By: 12/15/2017

CHECK BOX [] AND RETURN ENTIRE BILL FOR RECEIPT

Bill No. 000087 2017 TOWN & COUNTY TAXES 044200 RECEIVER'S STUB 14.005-2-5 Town of: Freedom Pay By: 01/31/2017 Bank Code 017 0.00 1,512,92 1.512.92 School: Yorkshire/pioneer 02/28/2017 15.13 1,512.92 1,528.05 Property Address: TOTAL TAXES DUE 11441 Rte 98 03/31/2017 30.26 1,512.92 1,543.18 \$1,512.92

Becker Kathleen M 11441 Nys Rte 98 Freedom, NY 14065



* For Fiscal Year 01/01/2017 to 12/31/2017

* Warrant Date 01/01/2017

Bill No. Sequence No.

000088

Page No.

MAKE CHECKS PAYABLE TO:

Freedom Tax Collector 1188 Eagle Street POB 89 Sandusky, NY 14133

716-492-0961 ext 1

TO PAY IN PERSON

Sat 9:00AM - Noon

1188 Eagle St Mon 9:00AM-1PM Wed noon-3PM (Jan only) Thurs 12-3PM (Jan only) & 6-8 Fri 9:00AM-1PM

Becker Randy A Becker Donna E 10362 Blue St Delevn, NY 14042 SWIS S/B/L ADDRESS & LEGAL DESCRIPTION & CK DIGIT

23.001-1-3.2 044200 Address: 10362 Blue St Town of: Freedom

Yorkshire/pioneer School:

NYS Tax & Finance School District Code:

141,600

100.00

141,600

210 - 1 Family Res Roll Sect. 1 1.30

Parcel Acreage: Account No.

Bank Code

Estimated State Aid:

CNTY 21,300,484

TOWN 92,000

PROPERTY TAXPAYER'S BILL OF RIGHTS

The Total Assessed Value of this property is:

For more information, call your assessor at 716/492-0961

The Uniform Percentage of Value used to establish assessments in your municipality was: The assessor estimates the Full Market Value of this property as of July 1, 2015 was:

If you feel your assessment is too high, you have the right to seek a reduction in the future. For further information, please talk to your assessor or go to www.cattco.org/real_property. Please note that the period for filing complaints on the above assessment has passed.

Value Tax Purpose Full Value Estimate Value Exemption Exemption Tax Purpose Full Value Estimate

PROPERTY TAXE	<u>S</u>	Takal Tan I ama	% Change From	Taxable Assessed Value or Units	Rates per \$1000	T A4	
Taxing Purpose		Total Tax Levy	Prior Year		<u>or per Unit</u>	Tax Amount	
County Tax - 2017		54,596,538	2.2	141,600.00	12.854959	1,820.26	
Town Tax - 2017		486,474	0.5	141,600.00	4.152014	587.93	
Famersville Fire	TOTAL	18,920	-6.8	141,600.00	.922197	130.58	
If 65 or over, and this is your primary residence, you may be							
eligible for a Sr. Citizen exemption. You must apply by 3/1.							

Property description(s): 34 06 03

Penalty/Interest	Amount	<u> 1 otal Due</u>
0.00	2,538.77	2,538.77
25.39	2,538.77	2,564.16
50.78	2,538.77	2,589.55
	25.39	0.00 2,538.77 25.39 2,538.77

TOTAL TAXES DUE

\$2,538.77

Apply For Third Party Notification By: 12/15/2017

CHECK BOX [] AND RETURN ENTIRE BILL FOR RECEIPT

Bill No. 000088 2017 TOWN & COUNTY TAXES 044200 23.001-1-3.2 RECEIVER'S STUB Town of: Freedom Pay By: 01/31/2017 **Bank Code** 0.00 2,538,77 2,538,77 School: Yorkshire/pioneer 02/28/2017 25.39 2,538.77 2,564.16 Property Address: 10362 Blue St TOTAL TAXES DUE 03/31/2017 50.78 2,589.55 2.538.77 \$2,538.77

Becker Randy A Becker Donna E 10362 Blue St Delevn, NY 14042



* For Fiscal Year 01/01/2017 to 12/31/2017

* Warrant Date 01/01/2017

Bill No. Sequence No.

000089 89

Page No. 1 of 1

MAKE CHECKS PAYABLE TO:

Freedom Tax Collector 1188 Eagle Street POB 89 Sandusky, NY 14133

716-492-0961 ext 1

TO PAY IN PERSON

Sat 9:00AM - Noon

1188 Eagle St Mon 9:00AM-1PM Wed noon-3PM (Jan only) Thurs 12-3PM (Jan only) & 6-8 Fri 9:00AM-1PM

Bednarek Paul S Bednarek Lynn Living 6452 Hope Ln Lockport, NY 14094

SWIS S/B/L ADDRESS & LEGAL DESCRIPTION & CK DIGIT

13.004-1-5.4 044200

Address: Brown School House Rd

Town of: Freedom

School: Yorkshire/pioneer

NYS Tax & Finance School District Code:

29,500

100.00

29,500

322 - Rural vac>10 Roll Sect. 1

20.95

Parcel Acreage:

Account No.

Estimated State Aid:

Bank Code

CNTY 21,300,484

TOWN 92,000

PROPERTY TAXPAYER'S BILL OF RIGHTS

The Total Assessed Value of this property is:

The Uniform Percentage of Value used to establish assessments in your municipality was: The assessor estimates the Full Market Value of this property as of July 1, 2015 was:

If you feel your assessment is too high, you have the right to seek a reduction in the future. For further information, please talk to your assessor or go to www.cattco.org/real_property. Please note that the period for filing complaints on the above assessment has passed.

Value Tax Purpose Full Value Estimate Value Exemption Exemption Tax Purpose Full Value Estimate

PROPERTY TAXI	E <u>S</u>		% Change From	Taxable Assessed Value or Units	Rates per \$1000		
Taxing Purpose		Total Tax Levy	Prior Year		or per Unit	Tax Amount	
County Tax - 2017		54,596,538	2.2	29,500.00	12.854959	379.22	
Town Tax - 2017		486,474	0.5	29,500.00	4.152014	122.48	
Arcade Fire	TOTAL	45,669	-13.8	29,500.00	.542396	16.00	
If 65 or over, and this is your primary residence, you may be							
eligible for a Sr. Citizen exemption. You must apply by 3/1.							
For more information	For more information, call your assessor at 716/492-0961						

Property description(s): 12/13 06 04 Trustees

PENALTY SCHEDULE	Penalty/Interest	<u>Amount</u>	Total Due
Due By: 01/31/2017	0.00	517.70	517.70
02/28/2017	5.18	517.70	522.88
03/31/2017	10.35	517.70	528.05

TOTAL TAXES DUE

\$517.70

Apply For Third Party Notification By: 12/15/2017

CHECK BOX [] AND RETURN ENTIRE BILL FOR RECEIPT

Bill No. 000089 2017 TOWN & COUNTY TAXES 044200 13.004-1-5.4 RECEIVER'S STUB Town of: Freedom Pay By: 01/31/2017 **Bank Code** 0.00 517.70 517.70 School: Yorkshire/pioneer 02/28/2017 5.18 517.70 522.88 Property Address: Brown School House Rd TOTAL TAXES DUE 03/31/2017 10.35 528.05 517.70 \$517.70

Bednarek Paul S Bednarek Lynn Living 6452 Hope Ln Lockport, NY 14094



* For Fiscal Year 01/01/2017 to 12/31/2017

* Warrant Date 01/01/2017

Bill No. Sequence No.

1.32

000090 90

Page No.

1 of 1

MAKE CHECKS PAYABLE TO:

Freedom Tax Collector 1188 Eagle Street POB 89 Sandusky, NY 14133

TO PAY IN PERSON

1188 Eagle St Mon 9:00AM-1PM Wed noon-3PM (Jan only) Thurs 12-3PM (Jan only) & 6-8

Fri 9:00AM-1PM Sat 9:00AM - Noon

716-492-0961 ext 1

Beicke Edward Beicke Mark

Southern Tier Property Mang

11493 Broadway Alden, NY 14004 SWIS S/B/L ADDRESS & LEGAL DESCRIPTION & CK DIGIT

22.002-3-4.27 044200

Address: Maple Grove Rd

Town of: Freedom

School: Yorkshire/pioneer

NYS Tax & Finance School District Code:

314 - Rural vac<10 Roll Sect. 1

8,500

100.00

Parcel Acreage:

Account No.

Bank Code

Estimated State Aid:

CNTY 21,300,484

TOWN 92,000

PROPERTY TAXPAYER'S BILL OF RIGHTS

The Total Assessed Value of this property is:

The Uniform Percentage of Value used to establish assessments in your municipality was:

The assessor estimates the Full Market Value of this property as of July 1, 2015 was: 8,500 If you feel your assessment is too high, you have the right to seek a reduction in the future. For further information, please talk to your assessor or go to www.cattco.org/real_property. Please note that the period for filing complaints

on the above assessment has passed.

For more information, call your assessor at 716/492-0961

Value Tax Purpose Full Value Estimate Value Exemption Exemption Tax Purpose Full Value Estimate

PROPERTY TAXE	E <u>S</u>		% Change From	Taxable Assessed Value or Units	Rates per \$1000	
Taxing Purpose		Total Tax Levy	Prior Year	Tunusci i zisesseu Vuitue or einius	or per Unit	Tax Amount
County Tax - 2017		54,596,538	2.2	8,500.00	12.854959	109.27
Town Tax - 2017		486,474	0.5	8,500.00	4.152014	35.29
Famersville Fire	TOTAL	18,920	-6.8	8,500.00	.922197	7.84
If 65 or over, and thi	s is your prima	ry residence, you may be				
eligible for a Sr. Citi	zen exemption	You must apply by 3/1				

Property description(s): 01/02 06 04

Penalty/Interest	<u>Amount</u>	Total Due
0.00	152.40	152.40
1.52	152.40	153.92
3.05	152.40	155.45
	0.00 1.52	0.00 152.40 1.52 152.40

TOTAL TAXES DUE

\$152,40

Apply For Third Party Notification By: 12/15/2017

CHECK BOX [] AND RETURN ENTIRE BILL FOR RECEIPT

Bill No. 000090 2017 TOWN & COUNTY TAXES 044200 22.002-3-4.27 RECEIVER'S STUB Town of: Freedom Pay By: 01/31/2017 **Bank Code** 0.00 152.40 152.40 School: Yorkshire/pioneer 02/28/2017 1.52 152.40 153.92 Property Address: Maple Grove Rd TOTAL TAXES DUE 03/31/2017 152.40 155.45 3.05 \$152.40

Beicke Edward Beicke Mark Southern Tier Property Mang 11493 Broadway Alden, NY 14004



* For Fiscal Year 01/01/2017 to 12/31/2017

* Warrant Date 01/01/2017

Bill No. Sequence No.

000091

Page No.

91 1 of 1

MAKE CHECKS PAYABLE TO:

Freedom Tax Collector 1188 Eagle Street POB 89 Sandusky, NY 14133

716-492-0961 ext 1

TO PAY IN PERSON

1188 Eagle St Mon 9:00AM-1PM Wed noon-3PM (Jan only) Thurs 12-3PM (Jan only) & 6-8 Fri 9:00AM-1PM

Sat 9:00AM - Noon

Beicke Scott 11493 Broadway St Alden, NY 14004

SWIS S/B/L ADDRESS & LEGAL DESCRIPTION & CK DIGIT

22.002-3-4.29 044200 Address: Maple Grove Rd

Town of: Freedom

School: Yorkshire/pioneer

NYS Tax & Finance School District Code:

314 - Rural vac<10 Roll Sect. 1 Parcel Acreage:

1.18

Account No.

Bank Code

CNTY 21,300,484 **Estimated State Aid:**

8,300

8,300

100.00

TOWN 92,000

PROPERTY TAXPAYER'S BILL OF RIGHTS

The Total Assessed Value of this property is:

For more information, call your assessor at 716/492-0961

The Uniform Percentage of Value used to establish assessments in your municipality was: The assessor estimates the Full Market Value of this property as of July 1, 2015 was:

If you feel your assessment is too high, you have the right to seek a reduction in the future. For further information, please talk to your assessor or go to www.cattco.org/real_property. Please note that the period for filing complaints on the above assessment has passed.

Value Tax Purpose Full Value Estimate Value Exemption Exemption Tax Purpose Full Value Estimate

PROPERTY TAXE	<u>S</u>		% Change From	Taxable Assessed Value or Units	Rates per \$1000	
Taxing Purpose		Total Tax Levy	Prior Year		or per Unit	Tax Amount
County Tax - 2017		54,596,538	2.2	8,300.00	12.854959	106.70
Town Tax - 2017		486,474	0.5	8,300.00	4.152014	34.46
Famersville Fire	TOTAL	18,920	-6.8	8,300.00	.922197	7.65
If 65 or over, and this is your primary residence, you may be						
eligible for a Sr. Citiz	zen exemption.	You must apply by 3/1.				

Property description(s): 01/02 06 04

PENALTY SCHEDULE	Penaity/Interest	<u>Amount</u>	Total Due
Due By: 01/31/2017	0.00	148.81	148.81
02/28/2017	1.49	148.81	150.30
03/31/2017	2.98	148.81	151.79

TOTAL TAXES DUE

\$148.81

Apply For Third Party Notification By: 12/15/2017

CHECK BOX [] AND RETURN ENTIRE BILL FOR RECEIPT

Bill No. 000091 2017 TOWN & COUNTY TAXES 044200 22.002-3-4.29 RECEIVER'S STUB Town of: Freedom Pay By: 01/31/2017 **Bank Code** 0.00 148.81 148.81 School: Yorkshire/pioneer 02/28/2017 1.49 148.81 150.30 Property Address: TOTAL TAXES DUE Maple Grove Rd 03/31/2017 2.98 148.81 151.79 \$148.81

Beicke Scott 11493 Broadway St Alden, NY 14004



* For Fiscal Year 01/01/2017 to 12/31/2017

* Warrant Date 01/01/2017

Bill No. Sequence No.

000092 92

Page No. 1 of 1

MAKE CHECKS PAYABLE TO:

Freedom Tax Collector 1188 Eagle Street POB 89 Sandusky, NY 14133

716-492-0961 ext 1

TO PAY IN PERSON

Sat 9:00AM - Noon

1188 Eagle St Mon 9:00AM-1PM Wed noon-3PM (Jan only) Thurs 12-3PM (Jan only) & 6-8 Fri 9:00AM-1PM

Beicke Scott 11493 Broadway St Alden, NY 14004

SWIS S/B/L ADDRESS & LEGAL DESCRIPTION & CK DIGIT

044200 22.002-3-4.30 Address: Maple Grove Rd Town of: Freedom

School: Yorkshire/pioneer

NYS Tax & Finance School District Code:

314 - Rural vac<10 Roll Sect. 1

1.25

Parcel Acreage:

Account No.

Bank Code

CNTY 21,300,484 **Estimated State Aid:**

8,400

8,400

100.00

TOWN 92,000

PROPERTY TAXPAYER'S BILL OF RIGHTS

The Total Assessed Value of this property is:

The Uniform Percentage of Value used to establish assessments in your municipality was: The assessor estimates the Full Market Value of this property as of July 1, 2015 was:

If you feel your assessment is too high, you have the right to seek a reduction in the future. For further information, please talk to your assessor or go to www.cattco.org/real_property. Please note that the period for filing complaints on the above assessment has passed.

Value Tax Purpose Full Value Estimate Value Exemption Exemption Tax Purpose Full Value Estimate

PROPERTY TAXES	<u>S</u>		% Change From	Taxable Assessed Value or Units	Rates per \$1000	
Taxing Purpose		Total Tax Levy	<u>Prior Year</u>		<u>or per Unit</u>	Tax Amount
County Tax - 2017		54,596,538	2.2	8,400.00	12.854959	107.98
Town Tax - 2017		486,474	0.5	8,400.00	4.152014	34.88
Famersville Fire	TOTAL	18,920	-6.8	8,400.00	.922197	7.75
If 65 or over, and this is your primary residence, you may be						
eligible for a Sr. Citizen exemption. You must apply by 3/1.						
For more information, call your assessor at 716/492-0961						

Property description(s): 01/02 06 04

PENALTY SCHEDULE	Penaity/Interest	Amount	<u> 1 otal Due</u>
Due By: 01/31/2017	0.00	150.61	150.61
02/28/2017	1.51	150.61	152.12
03/31/2017	3.01	150.61	153.62

TOTAL TAXES DUE

\$150.61

Apply For Third Party Notification By: 12/15/2017

CHECK BOX [] AND RETURN ENTIRE BILL FOR RECEIPT

Bill No. 000092 2017 TOWN & COUNTY TAXES 044200 22.002-3-4.30 RECEIVER'S STUB Town of: Freedom Pay By: 01/31/2017 **Bank Code** 0.00 150.61 150.61 School: Yorkshire/pioneer 02/28/2017 1.51 150.61 152.12 Property Address: TOTAL TAXES DUE Maple Grove Rd 03/31/2017 3.01 150.61 153.62 \$150.61

Beicke Scott 11493 Broadway St Alden, NY 14004



* For Fiscal Year 01/01/2017 to 12/31/2017

* Warrant Date 01/01/2017

Bill No. Sequence No.

Page No.

MAKE CHECKS PAYABLE TO:

Freedom Tax Collector 1188 Eagle Street POB 89 Sandusky, NY 14133

716-492-0961 ext 1

TO PAY IN PERSON

1188 Eagle St Mon 9:00AM-1PM Wed noon-3PM (Jan only) Thurs 12-3PM (Jan only) & 6-8

Fri 9:00AM-1PM Sat 9:00AM - Noon

Belscher Mark J Belscher Tammy L 11076 Sandbank Rd Freedom, NY 14065 SWIS S/B/L ADDRESS & LEGAL DESCRIPTION & CK DIGIT

14.003-1-5.3 044200

Address: 11076 Sandbank Rd

Town of: Freedom

School: Yorkshire/pioneer

NYS Tax & Finance School District Code:

52,800

100.00

52,800

270 - Mfg housing Roll Sect. 1

Parcel Acreage: 4.87 Account No. 1060 **Bank Code** 017

Estimated State Aid:

CNTY 21,300,484

TOWN 92,000

PROPERTY TAXPAYER'S BILL OF RIGHTS

The Total Assessed Value of this property is:

The Uniform Percentage of Value used to establish assessments in your municipality was:

The assessor estimates the Full Market Value of this property as of July 1, 2015 was:

If you feel your assessment is too high, you have the right to seek a reduction in the future. For further information, please talk to your assessor or go to www.cattco.org/real_property. Please note that the period for filing complaints on the above assessment has passed.

Value Tax Purpose Full Value Estimate Value Exemption Exemption Tax Purpose Full Value Estimate

PROPERTY TAXES	<u>s</u>		% Change From	Taxable Assessed Value or Units	Rates per \$1000	
Taxing Purpose		Total Tax Levy	Prior Year		or per Unit	Tax Amount
County Tax - 2017		54,596,538	2.2	52,800.00	12.854959	678.74
Town Tax - 2017		486,474	0.5	52,800.00	4.152014	219.23
Famersville Fire	TOTAL	18,920	-6.8	52,800.00	.922197	48.69
If 65 or over, and this is your primary residence, you may be						
eligible for a Sr. Citizen exemption. You must apply by 3/1.						
For more information, call your assessor at 716/492-0961						

Property description(s): 37 06 03

Penaity/Interest	<u>Amount</u>	<u> 1 otai Due</u>
0.00	946.66	946.66
9.47	946.66	956.13
18.93	946.66	965.59
	0.00 9.47	0.00 946.66 9.47 946.66

TOTAL TAXES DUE

\$946.66

Apply For Third Party Notification By: 12/15/2017

CHECK BOX [] AND RETURN ENTIRE BILL FOR RECEIPT

Bill No. 000093 2017 TOWN & COUNTY TAXES 044200 14.003-1-5.3 RECEIVER'S STUB Town of: Freedom Pay By: 01/31/2017 Bank Code 017 0.00 946.66 946.66 School: Yorkshire/pioneer 02/28/2017 9.47 946.66 956.13 Property Address: TOTAL TAXES DUE 11076 Sandbank Rd 03/31/2017 18.93 946.66 965.59 \$946.66

Belscher Mark J Belscher Tammy L 11076 Sandbank Rd Freedom, NY 14065



* For Fiscal Year 01/01/2017 to 12/31/2017

* Warrant Date 01/01/2017

Bill No. Sequence No.

Page No.

MAKE CHECKS PAYABLE TO:

Freedom Tax Collector 1188 Eagle Street POB 89 Sandusky, NY 14133

716-492-0961 ext 1

TO PAY IN PERSON

1188 Eagle St Mon 9:00AM-1PM Wed noon-3PM (Jan only) Thurs 12-3PM (Jan only) & 6-8

Fri 9:00AM-1PM Sat 9:00AM - Noon

Bennett Donald G. 10396 Osmun Road

Farmersville Station, NY 14060

SWIS S/B/L ADDRESS & LEGAL DESCRIPTION & CK DIGIT

14.004-1-18.12 044200

Address: East County Line Rd

Town of: Freedom Cuba-Rush Cent School:

NYS Tax & Finance School District Code:

21,900

100.00

21,900

322 - Rural vac>10 Roll Sect. 1

Parcel Acreage: 20.62

Account No.

Estimated State Aid:

Bank Code

CNTY 21,300,484

TOWN 92,000

PROPERTY TAXPAYER'S BILL OF RIGHTS

The Total Assessed Value of this property is:

The Uniform Percentage of Value used to establish assessments in your municipality was:

The assessor estimates the Full Market Value of this property as of July 1, 2015 was:

If you feel your assessment is too high, you have the right to seek a reduction in the future. For further information, please talk to your assessor or go to www.cattco.org/real_property. Please note that the period for filing complaints

on the above assessment has passed.

Value Tax Purpose Full Value Estimate Value Exemption Exemption Tax Purpose Full Value Estimate

PROPERTY TAXE Taxing Purpose	<u> </u>	Total Tax Levy	% Change From <u>Prior Year</u>	Taxable Assessed Value or Units	Rates per \$1000 or per Unit	Tax Amount
County Tax - 2017		54,596,538	2.2	21,900.00	12.854959	281.52
Town Tax - 2017		486,474	0.5	21,900.00	4.152014	90.93
School Relevy						346.70
Arcade Fire	TOTAL	45,669	-13.8	21,900.00	.542396	11.88
If 65 or over, and this is your primary residence, you may be						

eligible for a Sr. Citizen exemption. You must apply by 3/1. For more information, call your assessor at 716/492-0961 Taxes from one or more prior levies remain due and owing. For payment information contact the County Treasurers

Office at 716/701-3296 or 716/938-2290.

CONTINUED FAILURE TO PAY ALL OF THE TAXES LEVIED AGAINST THE

PROPERTY WILL RESULT IN THE LOSS OF YOUR PROPERTY.

PENALTY SCHEDULE	Penalty/Interest	Amount	Total Due	TOTAL TAXES DUE
Due By: 01/31/2017	0.00	731.03	731.03	IUIAL IAAES DUE
02/28/2017	7.31	731.03	738.34	
03/31/2017	14.62	731.03	745.65	

Apply For Third Party Notification By: 12/15/2017

CHECK BOX [] AND RETURN ENTIRE BILL FOR RECEIPT

RECEIVER'S STUB Freedom Town of: Pay By: 01/31/2017 0.00 731.03 School: Cuba-Rush Cent 02/28/2017 7.31 731.03 Property Address: East County Line Rd

Bennett Donald G. 10396 Osmun Road Farmersville Station.NY 14060

731.03 738.34 03/31/2017 745.65 14.62 731.03

2017 TOWN & COUNTY TAXES

TOTAL TAXES DUE \$731.03

\$731.03

000094

** Prior Taxes Due **

044200 14.004-1-18.12

Bill No.

Bank Code



* For Fiscal Year 01/01/2017 to 12/31/2017

* Warrant Date 01/01/2017

Bill No. Sequence No.

000095

Page No.

95 1 of 1

MAKE CHECKS PAYABLE TO:

Freedom Tax Collector 1188 Eagle Street POB 89 Sandusky, NY 14133

716-492-0961 ext 1

TO PAY IN PERSON

1188 Eagle St Mon 9:00AM-1PM Wed noon-3PM (Jan only) Thurs 12-3PM (Jan only) & 6-8

Fri 9:00AM-1PM Sat 9:00AM - Noon

Bennett Robert P Bennett Pamela H 820 Hughes Rd Arcade, NY 14009

SWIS S/B/L ADDRESS & LEGAL DESCRIPTION & CK DIGIT

6.004-1-48.1 044200 Address: 820 Hughes Rd Town of: Freedom

School: Yorkshire/pioneer

NYS Tax & Finance School District Code: 210 - 1 Family Res Roll Sect. 1

89,800

100.00

89,800

Parcel Acreage: 3.60 Account No. 0847 **Bank Code** 017

Estimated State Aid:

CNTY 21,300,484

TOWN 92,000

PROPERTY TAXPAYER'S BILL OF RIGHTS

The Total Assessed Value of this property is:

The Uniform Percentage of Value used to establish assessments in your municipality was: The assessor estimates the Full Market Value of this property as of July 1, 2015 was:

If you feel your assessment is too high, you have the right to seek a reduction in the future. For further information, please talk to your assessor or go to www.cattco.org/real_property. Please note that the period for filing complaints on the above assessment has passed.

Value Tax Purpose Full Value Estimate Value Exemption Exemption Tax Purpose Full Value Estimate

PROPERTY TAXE Taxing Purpose	<u>ES</u>	Total Tax Levy	% Change From <u>Prior Year</u>	Taxable Assessed Value or Units	Rates per \$1000 or per Unit	Tax Amount
County Tax - 2017		54,596,538	2.2	89,800.00	12.854959	1,154.38
Town Tax - 2017		486,474	0.5	89,800.00	4.152014	372.85
Arcade Fire	TOTAL	45,669	-13.8	89,800.00	.542396	48.71
If 65 or over, and this is your primary residence, you may be						
eligible for a Sr. Citizen exemption. You must apply by 3/1.						
For more information, call your assessor at 716/492-0961						

Property description(s): 23 06 03

renaity/interest	Amount	1 otal Due
0.00	1,575.94	1,575.94
15.76	1,575.94	1,591.70
31.52	1,575.94	1,607.46
	0.00 15.76	0.00 1,575.94 15.76 1,575.94

TOTAL TAXES DUE

\$1,575.94

Apply For Third Party Notification By: 12/15/2017

CHECK BOX [] AND RETURN ENTIRE BILL FOR RECEIPT

Bill No. 000095 2017 TOWN & COUNTY TAXES 044200 6.004-1-48.1 RECEIVER'S STUB Town of: Freedom Pay By: 01/31/2017 Bank Code 017 0.00 1,575.94 1,575.94 School: Yorkshire/pioneer 02/28/2017 15.76 1,575.94 1,591.70 Property Address: 820 Hughes Rd TOTAL TAXES DUE 03/31/2017 31.52 1,575.94 1,607.46 \$1,575.94

Bennett Robert P Bennett Pamela H 820 Hughes Rd Arcade, NY 14009



* For Fiscal Year 01/01/2017 to 12/31/2017

* Warrant Date 01/01/2017

Bill No. Sequence No.

000096 96

Page No.

1 of 1

MAKE CHECKS PAYABLE TO:

Freedom Tax Collector 1188 Eagle Street POB 89 Sandusky, NY 14133

716-492-0961 ext 1

TO PAY IN PERSON

1188 Eagle St Mon 9:00AM-1PM Wed noon-3PM (Jan only) Thurs 12-3PM (Jan only) & 6-8

Fri 9:00AM-1PM Sat 9:00AM - Noon

Benzel Gary C Jr 1741 Cheny Rd Freedom, NY 14065 SWIS S/B/L ADDRESS & LEGAL DESCRIPTION & CK DIGIT

13.002-1-27.3 044200 Address: 1741 Cheney Rd

Town of: Freedom

School: Yorkshire/pioneer NYS Tax & Finance School District Code:

314 - Rural vac<10 Roll Sect. 1

9,400

9,400

100.00

Parcel Acreage: 1.80

Account No.

Bank Code

Estimated State Aid:

CNTY 21,300,484

TOWN 92,000

PROPERTY TAXPAYER'S BILL OF RIGHTS

The Total Assessed Value of this property is:

For more information, call your assessor at 716/492-0961

The Uniform Percentage of Value used to establish assessments in your municipality was: The assessor estimates the Full Market Value of this property as of July 1, 2015 was:

If you feel your assessment is too high, you have the right to seek a reduction in the future. For further information, please talk to your assessor or go to www.cattco.org/real_property. Please note that the period for filing complaints on the above assessment has passed.

Value Tax Purpose Full Value Estimate Value Exemption Exemption Tax Purpose Full Value Estimate

PROPERTY TAX Taxing Purpose	ŒS	Total Tax Levy	% Change From <u>Prior Year</u>	Taxable Assessed Value or Units	Rates per \$1000 or per Unit	Tax Amount
County Tax - 2017		54,596,538	2.2	9,400.00	12.854959	120.84
Town Tax - 2017		486,474	0.5	9,400.00	4.152014	39.03
Arcade Fire	TOTAL	45,669	-13.8	9,400.00	.542396	5.10
If 65 or over, and this is your primary residence, you may be						
eligible for a Sr. Citizen exemption. You must apply by 3/1.						

Property description(s): 14 06 04

PENALTY SCHEDULE	Penaity/Interest	<u>Amount</u>	Total Due
Due By: 01/31/2017	0.00	164.97	164.97
02/28/2017	1.65	164.97	166.62
03/31/2017	3.30	164.97	168.27

TOTAL TAXES DUE

\$164.97

Apply For Third Party Notification By: 12/15/2017

CHECK BOX [] AND RETURN ENTIRE BILL FOR RECEIPT

Bill No. 000096 2017 TOWN & COUNTY TAXES 044200 13.002-1-27.3 RECEIVER'S STUB Town of: Freedom Pay By: 01/31/2017 **Bank Code** 0.00 164.97 164.97 School: Yorkshire/pioneer 02/28/2017 1.65 164.97 166.62 Property Address: 1741 Cheney Rd TOTAL TAXES DUE 03/31/2017 164.97 168.27 3.30 \$164.97

Benzel Gary C Jr 1741 Cheny Rd Freedom, NY 14065



* For Fiscal Year 01/01/2017 to 12/31/2017

* Warrant Date 01/01/2017

Bill No. Sequence No. Page No.

000097 97

1 of 1

MAKE CHECKS PAYABLE TO:

Freedom Tax Collector 1188 Eagle Street POB 89 Sandusky, NY 14133

716-492-0961 ext 1

TO PAY IN PERSON

Sat 9:00AM - Noon

1188 Eagle St Mon 9:00AM-1PM Wed noon-3PM (Jan only) Thurs 12-3PM (Jan only) & 6-8 Fri 9:00AM-1PM

Benzel Gary C Jr 1741 Cheney Rd Freedom, NY 14065

SWIS S/B/L ADDRESS & LEGAL DESCRIPTION & CK DIGIT

14.001-1-1 044200 Address: 1741 Cheney Rd Town of: Freedom

School: Yorkshire/pioneer

NYS Tax & Finance School District Code:

79,100

100.00

79,100

240 - Rural res Roll Sect. 1

17.00

Parcel Acreage: Account No. 0595

Bank Code

Estimated State Aid:

CNTY 21,300,484

TOWN 92,000

PROPERTY TAXPAYER'S BILL OF RIGHTS

The Total Assessed Value of this property is:

The Uniform Percentage of Value used to establish assessments in your municipality was: The assessor estimates the Full Market Value of this property as of July 1, 2015 was:

If you feel your assessment is too high, you have the right to seek a reduction in the future. For further information, please talk to your assessor or go to www.cattco.org/real_property. Please note that the period for filing complaints on the above assessment has passed.

Value Tax Purpose Full Value Estimate Value Exemption Exemption Tax Purpose Full Value Estimate

PROPERTY TAXE	E <u>S</u>		% Change From	Taxable Assessed Value or Units	Rates per \$1000	
Taxing Purpose		Total Tax Levy	Prior Year	Tunusci i zisesseu Vuitue or einius	or per Unit	Tax Amount
County Tax - 2017		54,596,538	2.2	79,100.00	12.854959	1,016.83
Town Tax - 2017		486,474	0.5	79,100.00	4.152014	328.42
Arcade Fire	TOTAL	45,669	-13.8	79,100.00	.542396	42.90
If 65 or over, and this is your primary residence, you may be						
eligible for a Sr. Citizen exemption. You must apply by 3/1.						
For more informatio	For more information, call your assessor at 716/492-0961					

Property description(s): 06 06 04

PENALTY SCHEDULE	renaity/interest	Amount	10tal Due
Due By: 01/31/2017	0.00	1,388.15	1,388.15
02/28/2017	13.88	1,388.15	1,402.03
03/31/2017	27.76	1,388.15	1,415.91

TOTAL TAXES DUE

\$1,388.15

Apply For Third Party Notification By: 12/15/2017

CHECK BOX [] AND RETURN ENTIRE BILL FOR RECEIPT

Bill No. 000097 2017 TOWN & COUNTY TAXES 044200 RECEIVER'S STUB 14.001-1-1 Town of: Freedom Pay By: 01/31/2017 **Bank Code** 0.00 1.388.15 1.388.15 School: Yorkshire/pioneer 02/28/2017 13.88 1,388.15 1,402.03 Property Address: 1741 Cheney Rd TOTAL TAXES DUE 03/31/2017 27.76 1,388.15 1,415.91 \$1,388.15

Benzel Gary C Jr 1741 Cheney Rd Freedom, NY 14065



* For Fiscal Year 01/01/2017 to 12/31/2017

MAKE CHECKS PAYABLE TO:

* Warrant Date 01/01/2017

Bill No. Sequence No. Page No.

000098 98 1 of 1

TO PAY IN PERSON

Sat 9:00AM - Noon

Freedom Tax Collector 1188 Eagle Street POB 89 Sandusky, NY 14133

716-492-0961 ext 1

1188 Eagle St Mon 9:00AM-1PM Wed noon-3PM (Jan only) Thurs 12-3PM (Jan only) & 6-8 Fri 9:00AM-1PM

Bernard David P Bernard Sherry M 328 Freedom Řd Freedom, NY 14065 SWIS S/B/L ADDRESS & LEGAL DESCRIPTION & CK DIGIT

14.002-2-31.1 044200 Address: 328 Freedom Rd Town of: Freedom

Yorkshire/pioneer School:

NYS Tax & Finance School District Code:

131.000

210 - 1 Family Res Roll Sect. 1 7.05

Parcel Acreage: Account No.

Bank Code

Estimated State Aid:

CNTY 21,300,484

TOWN 92,000

PROPERTY TAXPAYER'S BILL OF RIGHTS

The Total Assessed Value of this property is:

The Uniform Percentage of Value used to establish assessments in your municipality was: 100.00 The assessor estimates the Full Market Value of this property as of July 1, 2015 was: 131.000

If you feel your assessment is too high, you have the right to seek a reduction in the future. For further information, please talk to your assessor or go to www.cattco.org/real_property. Please note that the period for filing complaints

on the above assessment has passed.

Value Tax Purpose Full Value Estimate Value Exemption Exemption Tax Purpose Full Value Estimate

PROPERTY TAXE	<u>S</u>		% Change From	Taxable Assessed Value or Units	Rates per \$1000	
Taxing Purpose		Total Tax Levy	Prior Year		or per Unit	Tax Amount
County Tax - 2017		54,596,538	2.2	131,000.00	12.854959	1,684.00
Town Tax - 2017		486,474	0.5	131,000.00	4.152014	543.91
Arcade Fire	TOTAL	45,669	-13.8	131,000.00	.542396	71.05
If 65 or over, and this is your primary residence, you may be						
eligible for a Sr. Citizen exemption. You must apply by 3/1.						
For more information	n, call your asse	essor at 716/492-0961				

Property description(s): 13 06 03

PENALTY SCHEDULE	Penaity/Interest	<u>Amount</u>	Total Due
Due By: 01/31/2017	0.00	2,298.96	2,298.96
02/28/2017	22.99	2,298.96	2,321.95
03/31/2017	45.98	2,298.96	2,344.94

TOTAL TAXES DUE

\$2,298.96

Apply For Third Party Notification By: 12/15/2017

CHECK BOX [] AND RETURN ENTIRE BILL FOR RECEIPT

Bill No. 000098 2017 TOWN & COUNTY TAXES 044200 14.002-2-31.1 RECEIVER'S STUB Town of: Freedom Pay By: 01/31/2017 **Bank Code** 0.00 2,298,96 2,298,96 School: Yorkshire/pioneer 02/28/2017 22.99 2,298.96 2,321.95 Property Address: 328 Freedom Rd TOTAL TAXES DUE 03/31/2017 45.98 2,298.96 2,344.94 \$2,298.96

Bernard David P Bernard Sherry M 328 Freedom Rd Freedom, NY 14065



* For Fiscal Year 01/01/2017 to 12/31/2017

* Warrant Date 01/01/2017

Bill No. Sequence No.

4.35

Page No.

000099 99

99 1 of 1

MAKE CHECKS PAYABLE TO:

Freedom Tax Collector 1188 Eagle Street POB 89 Sandusky, NY 14133

716-492-0961 ext 1

TO PAY IN PERSON

Sat 9:00AM - Noon

1188 Eagle St Mon 9:00AM-1PM Wed noon-3PM (Jan only) Thurs 12-3PM (Jan only) & 6-8 Fri 9:00AM-1PM

Bernard David P Bernard Sherry M 328 Freedom Rd

SWIS S/B/L ADDRESS & LEGAL DESCRIPTION & CK DIGIT

044200 14.002-2-32 Address: 300 Freedom Rd Freedom

School: Yorkshire/pioneer

NYS Tax & Finance School District Code:

68,200

100.00

68,200

312 - Vac w/imprv Roll Sect. 1

Parcel Acreage: Account No. 0049

Bank Code

Estimated State Aid:

CNTY 21,300,484

TOWN 92,000

PROPERTY TAXPAYER'S BILL OF RIGHTS

Freedom, NY 14065

The Total Assessed Value of this property is:

The **Uniform Percentage of Value** used to establish assessments in your municipality was: The assessor estimates the **Full Market Value** of this property **as of July 1, 2015 was:**

If you feel your assessment is too high, you have the right to seek a reduction in the future. For further information, please talk to your assessor or go to www.cattco.org/real_property. Please note that the period for filing complaints on the charge agreement has pessed

on the above assessment has passed.

For more information, call your assessor at 716/492-0961

<u>Exemption</u> <u>Value Tax Purpose</u> <u>Full Value Estimate</u> <u>Exemption</u> <u>Value Tax Purpose</u> <u>Full Value Estimate</u>

PROPERTY TAXES Taxing Purpose	<u>3</u>	Total Tax Levy	% Change From Prior Year	Taxable Assessed Value or Units	Rates per \$1000 or per Unit	Tax Amount
Turing Turpose		Total Tax Berg	11101 1 011		or per eme	Tun mount
County Tax - 2017		54,596,538	2.2	68,200.00	12.854959	876.71
Town Tax - 2017		486,474	0.5	68,200.00	4.152014	283.17
Arcade Fire	TOTAL	45,669	-13.8	68,200.00	.542396	36.99
If 65 or over, and this is your primary residence, you may be						
eligible for a Sr. Citizen exemption. You must apply by 3/1.						

Property description(s): 13 06 03

Penaity/Interest	Amount	<u> 1 otai Due</u>
0.00	1,196.87	1,196.87
11.97	1,196.87	1,208.84
23.94	1,196.87	1,220.81
	0.00 11.97	0.00 1,196.87 11.97 1,196.87

TOTAL TAXES DUE

\$1,196.87

Apply For Third Party Notification By: 12/15/2017

Taxes paid by _____CA CH

CHECK BOX [] AND RETURN ENTIRE BILL FOR RECEIPT

Bill No. 000099 2017 TOWN & COUNTY TAXES 044200 RECEIVER'S STUB 14.002-2-32 Town of: Freedom Pay By: 01/31/2017 **Bank Code** 0.00 1.196.87 1.196.87 School: Yorkshire/pioneer 02/28/2017 11.97 1,196.87 1,208.84 Property Address: 300 Freedom Rd TOTAL TAXES DUE 03/31/2017 23.94 1,196.87 1,220.81 \$1,196.87

Bernard David P Bernard Sherry M 328 Freedom Rd Freedom, NY 14065



* For Fiscal Year 01/01/2017 to 12/31/2017

* Warrant Date 01/01/2017

Bill No. Sequence No.

000100

Page No.

100 1 of 1

MAKE CHECKS PAYABLE TO:

Freedom Tax Collector 1188 Eagle Street POB 89 Sandusky, NY 14133

716-492-0961 ext 1

TO PAY IN PERSON

1188 Eagle St Mon 9:00AM-1PM Wed noon-3PM (Jan only) Thurs 12-3PM (Jan only) & 6-8

Fri 9:00AM-1PM Sat 9:00AM - Noon

Besch James J Besch Tracy D 1000 Fawn Ln Arcade, NY 14009 SWIS S/B/L ADDRESS & LEGAL DESCRIPTION & CK DIGIT

6.003-4-22.2 044200 Address: 1000 Fawn Ln Town of: Freedom

Yorkshire/pioneer School:

NYS Tax & Finance School District Code:

210 - 1 Family Res Roll Sect. 1 Parcel Acreage: 2.20

45,200

100.00

45,200

Account No.

Estimated State Aid:

Bank Code

CNTY 21,300,484

TOWN 92,000

PROPERTY TAXPAYER'S BILL OF RIGHTS

The Total Assessed Value of this property is:

The Uniform Percentage of Value used to establish assessments in your municipality was:

The assessor estimates the Full Market Value of this property as of July 1, 2015 was:

If you feel your assessment is too high, you have the right to seek a reduction in the future. For further information, please talk to your assessor or go to www.cattco.org/real_property. Please note that the period for filing complaints

on the above assessment has passed.

Value Tax Purpose Full Value Estimate Value Exemption Exemption Tax Purpose Full Value Estimate

PROPERTY TAXES <u>Taxing Purpose</u>	<u>S</u>	Total Tax Levy	% Change From <u>Prior Year</u>	Taxable Assessed Value or Units	Rates per \$1000 or per Unit	Tax Amount
County Tax - 2017		54,596,538	2.2	45,200.00	12.854959	581.04
Town Tax - 2017		486,474	0.5	45,200.00	4.152014	187.67
School Relevy						233.55
Arcade Fire	TOTAL	45,669	-13.8	45,200.00	.542396	24.52
If 65 or over, and this is your primary residence, you may be						

eligible for a Sr. Citizen exemption. You must apply by 3/1. For more information, call your assessor at 716/492-0961 Taxes from one or more prior levies remain due and owing. For payment information contact the County Treasurers

Office at 716/701-3296 or 716/938-2290.

CONTINUED FAILURE TO PAY ALL OF THE TAXES LEVIED AGAINST THE

PROPERTY WILL RESULT IN THE LOSS OF YOUR PROPERTY.

Property description(s): 32 06 03 Roger Abell Sub Div

Penalty/Interest	<u>Amount</u>	<u>Total Due</u>
0.00	1,026.78	1,026.78
10.27	1,026.78	1,037.05
20.54	1,026.78	1,047.32
	0.00 10.27	0.00 1,026.78 10.27 1,026.78

TOTAL TAXES DUE

\$1,026.78

000100

Apply For Third Party Notification By: 12/15/2017

1000 Fawn Ln

CHECK BOX [] AND RETURN ENTIRE BILL FOR RECEIPT

2017 TOWN & COUNTY TAXES RECEIVER'S STUB Town of: Freedom School: Yorkshire/pioneer

Pay By: 01/31/2017 0.00 1.026.78 1.026.78 02/28/2017 10.27 1,026.78 1,037.05 1,047.32 03/31/2017 20.54 1,026.78

\$1,026.78 ** Prior Taxes Due **

044200 6.003-4-22.2

TOTAL TAXES DUE

Bill No.

Bank Code

Besch James J Besch Tracy D 1000 Fawn Ln Arcade, NY 14009

Property Address:



* For Fiscal Year 01/01/2017 to 12/31/2017

* Warrant Date 01/01/2017

Bill No. Sequence No.

1.15

000101 101

Page No. 1 of 1

MAKE CHECKS PAYABLE TO:

Freedom Tax Collector 1188 Eagle Street POB 89 Sandusky, NY 14133

716-492-0961 ext 1

TO PAY IN PERSON

Sat 9:00AM - Noon

1188 Eagle St Mon 9:00AM-1PM Wed noon-3PM (Jan only) Thurs 12-3PM (Jan only) & 6-8 Fri 9:00AM-1PM

Besch James J. 1000 Fawn Lane Arcade, NY 14009

SWIS S/B/L ADDRESS & LEGAL DESCRIPTION & CK DIGIT

6.003-5-17.3 044200

Address: 1000 Eagle St (Off)

Town of: Freedom

School: Yorkshire/pioneer

NYS Tax & Finance School District Code:

312 - Vac w/imprv Roll Sect. 1

Parcel Acreage:

Account No.

Bank Code

CNTY 21,300,484 **Estimated State Aid:** 18,300

100.00

18,300

TOWN 92,000

PROPERTY TAXPAYER'S BILL OF RIGHTS

The Total Assessed Value of this property is:

The Uniform Percentage of Value used to establish assessments in your municipality was: The assessor estimates the Full Market Value of this property as of July 1, 2015 was:

If you feel your assessment is too high, you have the right to seek a reduction in the future. For further information, please talk to your assessor or go to www.cattco.org/real_property. Please note that the period for filing complaints on the above assessment has passed.

Value Tax Purpose Full Value Estimate Value Exemption Exemption Tax Purpose Full Value Estimate

PROPERTY TAXE Taxing Purpose	<u>ES</u>	Total Tax Levy	% Change From <u>Prior Year</u>	Taxable Assessed Value or Units	Rates per \$1000 or per Unit	Tax Amount
County Tax - 2017		54,596,538	2.2	18,300.00	12.854959	235.25
Town Tax - 2017		486,474	0.5	18,300.00	4.152014	75.98
School Relevy						271.99
Arcade Fire	TOTAL	45,669	-13.8	18,300.00	.542396	9.93
If 65 or over, and this is your primary residence, you may be						
-1: -: 1-1 - f C - C:4:		V2/1				

eligible for a Sr. Citizen exemption. You must apply by 3/1. For more information, call your assessor at 716/492-0961 Taxes from one or more prior levies remain due and owing. For payment information contact the County Treasurers

Office at 716/701-3296 or 716/938-2290.

CONTINUED FAILURE TO PAY ALL OF THE TAXES LEVIED AGAINST THE

PROPERTY WILL RESULT IN THE LOSS OF YOUR PROPERTY.

Property description(s): 31 06 03

PENALTY SCHEDULE	Penalty/Interest	<u>Amount</u>	Total Due
Due By: 01/31/2017	0.00	593.15	593.15
02/28/2017	5.93	593.15	599.08
03/31/2017	11.86	593.15	605.01

TOTAL TAXES DUE

\$593.15

000101

Apply For Third Party Notification By: 12/15/2017

CHECK BOX [] AND RETURN ENTIRE BILL FOR RECEIPT

Bill No. 2017 TOWN & COUNTY TAXES 044200 6.003-5-17.3 RECEIVER'S STUB Freedom Town of: Pay By: 01/31/2017 **Bank Code** 0.00 593.15 593.15 School: Yorkshire/pioneer 02/28/2017 5.93 593.15 599.08 Property Address: 1000 Eagle St (Off)

Besch James J. 1000 Fawn Lane Arcade, NY 14009

TOTAL TAXES DUE 03/31/2017 11.86 593.15 605.01 \$593.15

** Prior Taxes Due **



* For Fiscal Year 01/01/2017 to 12/31/2017

* Warrant Date 01/01/2017

Bill No. Sequence No.

Page No.

000102 103

1 of 1

MAKE CHECKS PAYABLE TO:

Freedom Tax Collector 1188 Eagle Street POB 89 Sandusky, NY 14133

716-492-0961 ext 1

TO PAY IN PERSON

1188 Eagle St Mon 9:00AM-1PM Wed noon-3PM (Jan only) Thurs 12-3PM (Jan only) & 6-8

Fri 9:00AM-1PM Sat 9:00AM - Noon

Moore Earl

10437 Galen Hill Rd Freedom, NY 14065

SWIS S/B/L ADDRESS & LEGAL DESCRIPTION & CK DIGIT

23.001-1-7.3 044200

Address: 10437 Galen Hill Road

Town of: Freedom

School: Yorkshire/pioneer

NYS Tax & Finance School District Code:

240 - Rural res Roll Sect. 1

42.45

Parcel Acreage: Account No. 1511

Bank Code

CNTY 21,300,484 **Estimated State Aid:**

141.300

100.00

141.300

TOWN 92,000

PROPERTY TAXPAYER'S BILL OF RIGHTS

The Total Assessed Value of this property is:

The Uniform Percentage of Value used to establish assessments in your municipality was: The assessor estimates the Full Market Value of this property as of July 1, 2015 was:

If you feel your assessment is too high, you have the right to seek a reduction in the future. For further information, please talk to your assessor or go to www.cattco.org/real_property. Please note that the period for filing complaints on the above assessment has passed.

Value Tax Purpose Full Value Estimate Value Exemption Exemption Tax Purpose Full Value Estimate

PROPERTY TAXES Taxing Purpose	<u>S</u>	Total Tax Levy	% Change From Prior Year	Taxable Assessed Value or Units	Rates per \$1000 or per Unit	Tax Amount
Taxing I ut post		Total Tax Levy	11101 1 Cal		or per cint	1 ax Amount
County Tax - 2017		54,596,538	2.2	141,300.00	12.854959	1,816.41
Town Tax - 2017		486,474	0.5	141,300.00	4.152014	586.68
Famersville Fire	TOTAL	18,920	-6.8	141,300.00	.922197	130.31
If 65 or over, and this	is your prima	ary residence, you may be				
eligible for a Sr. Citizen exemption. You must apply by 3/1.						
For more information	, call your ass	sessor at 716/492-0961				

PENALTY SCHEDULE	Penalty/Interest	Amount	Total Due	TOTAL TAXES DUE	\$2,533.40
Due By: 01/31/2017	0.00	2,533.40	2,533.40	IUIAL IAAES DUE	\$2,555.40
02/28/2017	25.33	2,533.40	2,558.73		
03/31/2017	50.67	2 533 40	2 584 07		

Apply For Third Party Notification By: 12/15/2017

CHECK BOX [] AND RETURN ENTIRE BILL FOR RECEIPT

Bill No. 000102 2017 TOWN & COUNTY TAXES 044200 23.001-1-7.3 RECEIVER'S STUB Town of: Freedom **Bank Code** Pay By: 01/31/2017 0.00 2,533,40 2,533,40 School: Yorkshire/pioneer 02/28/2017 25.33 2,533.40 2,558.73 Property Address: 10437 Galen Hill Road TOTAL TAXES DUE 03/31/2017 50.67 2,584.07 2.533.40 \$2,533.40

Moore Earl 10437 Galen Hill Rd Freedom, NY 14065



* For Fiscal Year 01/01/2017 to 12/31/2017

* Warrant Date 01/01/2017

Bill No. Sequence No.

Page No.

000103 104

1 of 1

MAKE CHECKS PAYABLE TO:

Freedom Tax Collector 1188 Eagle Street POB 89 Sandusky, NY 14133

716-492-0961 ext 1

TO PAY IN PERSON

1188 Eagle St Mon 9:00AM-1PM Wed noon-3PM (Jan only) Thurs 12-3PM (Jan only) & 6-8

Fri 9:00AM-1PM Sat 9:00AM - Noon

Bialy John D Bialy Marcia L 11806 Rte 98

Freedom, NY 14065-9789

SWIS S/B/L ADDRESS & LEGAL DESCRIPTION & CK DIGIT

6.003-1-13 044200 Address: 11806 Rte 98 Town of: Freedom

School: Yorkshire/pioneer

NYS Tax & Finance School District Code: 210 - 1 Family Res Roll Sect. 1

Parcel Dimensions: 100.00 X 285.00

86,600

100.00

86,600

Account No.

Bank Code

Estimated State Aid:

CNTY 21,300,484

TOWN 92,000

PROPERTY TAXPAYER'S BILL OF RIGHTS

The Total Assessed Value of this property is:

The Uniform Percentage of Value used to establish assessments in your municipality was: The assessor estimates the Full Market Value of this property as of July 1, 2015 was:

If you feel your assessment is too high, you have the right to seek a reduction in the future. For further information, please talk to your assessor or go to www.cattco.org/real_property. Please note that the period for filing complaints on the above assessment has passed.

For more information, call your assessor at 716/492-0961

Value Tax Purpose Full Value Estimate Value Exemption Exemption Tax Purpose Full Value Estimate 20,000 CO/TOWN/SCH Vetcom Cts 20,000

PROPERTY TAX Taxing Purpose	<u>ES</u>	Total Tax Levy	% Change From <u>Prior Year</u>	Taxable Assessed Value or Units	Rates per \$1000 or per Unit	Tax Amount
County Tax - 2017		54,596,538	2.2	66,600.00	12.854959	856.14
Town Tax - 2017		486,474	0.5	66,600.00	4.152014	276.52
Arcade Fire	TOTAL	45,669	-13.8	86,600.00	.542396	46.97
If 65 or over, and the	nis is your prima	ary residence, you may be				
eligible for a Sr. Cit	tizen exemption	. You must apply by 3/1.				

Property description(s): 07 06 04

PENALTY SCHEDULE	Penalty/Interest	<u>Amount</u>	Total Due
Due By: 01/31/2017	0.00	1,179.63	1,179.63
02/28/2017	11.80	1,179.63	1,191.43
03/31/2017	23.59	1,179.63	1,203.22

TOTAL TAXES DUE


\$1,179.63

Apply For Third Party Notification By: 12/15/2017

CHECK BOX [] AND RETURN ENTIRE BILL FOR RECEIPT

Bill No. 000103 2017 TOWN & COUNTY TAXES 044200 RECEIVER'S STUB 6.003-1-13 Town of: Freedom Pay By: 01/31/2017 **Bank Code** 0.00 1.179.63 1.179.63 School: Yorkshire/pioneer 02/28/2017 11.80 1,179.63 1,191.43 Property Address: 11806 Rte 98 TOTAL TAXES DUE 03/31/2017 1,179.63 1,203.22 23.59 \$1,179.63

Bialy John D Bialy Marcia L 11806 Rte 98 Freedom, NY 14065-9789



* For Fiscal Year 01/01/2017 to 12/31/2017

* Warrant Date 01/01/2017

Bill No. Sequence No.

000104 105

Page No. 1 of 1

MAKE CHECKS PAYABLE TO:

Freedom Tax Collector 1188 Eagle Street POB 89 Sandusky, NY 14133

716-492-0961 ext 1

TO PAY IN PERSON

Sat 9:00AM - Noon

1188 Eagle St Mon 9:00AM-1PM Wed noon-3PM (Jan only) Thurs 12-3PM (Jan only) & 6-8 Fri 9:00AM-1PM

Bialy Terry M Bialy Marie E 11124 Galen Hill Rd Freedom, NY 14065

SWIS S/B/L ADDRESS & LEGAL DESCRIPTION & CK DIGIT

14.001-3-17 044200 Address: Galen Hill Rd Town of: Freedom

School: Yorkshire/pioneer

NYS Tax & Finance School District Code:

314 - Rural vac<10 Roll Sect. 1 Parcel Acreage: 1.47

4,800

4,800

100.00

Account No. 0877 **Bank Code** 032

Estimated State Aid:

CNTY 21,300,484

TOWN 92,000

PROPERTY TAXPAYER'S BILL OF RIGHTS

The Total Assessed Value of this property is:

The Uniform Percentage of Value used to establish assessments in your municipality was: The assessor estimates the Full Market Value of this property as of July 1, 2015 was:

If you feel your assessment is too high, you have the right to seek a reduction in the future. For further information, please talk to your assessor or go to www.cattco.org/real_property. Please note that the period for filing complaints on the above assessment has passed.

Value Tax Purpose Full Value Estimate Value Exemption Exemption Tax Purpose Full Value Estimate

PROPERTY TAXES	<u>S</u>		% Change From	Taxable Assessed Value or Units	Rates per \$1000		
Taxing Purpose		Total Tax Levy	Prior Year	Tunus Tabbesseu Vunue of Chins	or per Unit	Tax Amount	
County Tax - 2017		54,596,538	2.2	4,800.00	12.854959	61.70	
Town Tax - 2017		486,474	0.5	4,800.00	4.152014	19.93	
Famersville Fire	TOTAL	18,920	-6.8	4,800.00	.922197	4.43	
If 65 or over, and this	If 65 or over, and this is your primary residence, you may be						
eligible for a Sr. Citizen exemption. You must apply by 3/1.							
For more information	i, call your ass	essor at 716/492-0961					

Property description(s): 29 06 03

PENALTY SCHEDULE		naity/interest	<u>Amount</u>	Total Due
Due By: 01/31/2	2017	0.00	86.06	86.06
02/28/2	2017	0.86	86.06	86.92
03/31/2	2017	1.72	86.06	87.78

TOTAL TAXES DUE

\$86.06

Apply For Third Party Notification By: 12/15/2017

CHECK BOX [] AND RETURN ENTIRE BILL FOR RECEIPT

Bill No. 000104 2017 TOWN & COUNTY TAXES 044200 14.001-3-17 RECEIVER'S STUB Town of: Freedom Pay By: 01/31/2017 Bank Code 032 0.00 86.06 86.06 School: Yorkshire/pioneer 02/28/2017 0.86 86.06 86.92 Property Address: Galen Hill Rd TOTAL TAXES DUE 03/31/2017 1.72 86.06 87.78 \$86.06

Bialy Terry M Bialy Marie E 11124 Galen Hill Rd Freedom, NY 14065



* For Fiscal Year 01/01/2017 to 12/31/2017

* Warrant Date 01/01/2017

Bill No. Sequence No.

Page No.

000105 106

1 of 1

MAKE CHECKS PAYABLE TO:

Freedom Tax Collector 1188 Eagle Street POB 89 Sandusky, NY 14133

716-492-0961 ext 1

TO PAY IN PERSON

1188 Eagle St Mon 9:00AM-1PM Wed noon-3PM (Jan only) Thurs 12-3PM (Jan only) & 6-8

Fri 9:00AM-1PM Sat 9:00AM - Noon

Bialy Terry M Bialy Marie E 11124 Galen Hill Rd Freedom, NY 14065

SWIS S/B/L ADDRESS & LEGAL DESCRIPTION & CK DIGIT

14.001-3-18 044200

Address: 11124 Galen Hill Rd

Town of: Freedom

School: Yorkshire/pioneer

NYS Tax & Finance School District Code:

99,600

210 - 1 Family Res Roll Sect. 1

Parcel Acreage: 8.86 Account No. 0384 **Bank Code** 032

Estimated State Aid:

CNTY 21,300,484

TOWN 92,000

PROPERTY TAXPAYER'S BILL OF RIGHTS

The Total Assessed Value of this property is:

The Uniform Percentage of Value used to establish assessments in your municipality was: 100.00 The assessor estimates the Full Market Value of this property as of July 1, 2015 was: 99,600

If you feel your assessment is too high, you have the right to seek a reduction in the future. For further information, please talk to your assessor or go to www.cattco.org/real_property. Please note that the period for filing complaints

on the above assessment has passed.

For more information, call your assessor at 716/492-0961

Value Tax Purpose Full Value Estimate Value Exemption Exemption Tax Purpose Full Value Estimate Vetwar Cts 12,000 CO/TOWN/SCH 12,000

PROPERTY TAXE	<u>S</u>		% Change From	Taxable Assessed Value or Units	Rates per \$1000		
Taxing Purpose		Total Tax Levy	Prior Year		<u>or per Unit</u>	Tax Amount	
County Tax - 2017		54,596,538	2.2	87,600.00	12.854959	1,126.09	
Town Tax - 2017		486,474	0.5	87,600.00	4.152014	363.72	
Famersville Fire	TOTAL	18,920	-6.8	99,600.00	.922197	91.85	
If 65 or over, and this is your primary residence, you may be							
eligible for a Sr. Citizen exemption. You must apply by 3/1.							

Property description(s): 29 06 03

PENALTY SCHEDULE	Penaity/Interest	<u>Amount</u>	Total Due
Due By: 01/31/2017	0.00	1,581.66	1,581.66
02/28/2017	15.82	1,581.66	1,597.48
03/31/2017	31.63	1,581.66	1,613.29

TOTAL TAXES DUE


\$1,581.66

Apply For Third Party Notification By: 12/15/2017

CHECK BOX [] AND RETURN ENTIRE BILL FOR RECEIPT

Bill No. 000105 2017 TOWN & COUNTY TAXES 044200 RECEIVER'S STUB 14.001-3-18 Town of: Freedom Pay By: 01/31/2017 Bank Code 032 0.00 1.581.66 1,581.66 School: Yorkshire/pioneer 02/28/2017 15.82 1,581.66 1,597.48 Property Address: 11124 Galen Hill Rd TOTAL TAXES DUE 03/31/2017 31.63 1,581.66 1,613.29 \$1,581.66

Bialy Terry M Bialy Marie E 11124 Galen Hill Rd Freedom, NY 14065



* For Fiscal Year 01/01/2017 to 12/31/2017

* Warrant Date 01/01/2017

Bill No. Sequence No.

Page No.

000106 108

1 of 1

MAKE CHECKS PAYABLE TO:

Freedom Tax Collector 1188 Eagle Street POB 89 Sandusky, NY 14133

716-492-0961 ext 1

TO PAY IN PERSON

Sat 9:00AM - Noon

1188 Eagle St Mon 9:00AM-1PM Wed noon-3PM (Jan only) Thurs 12-3PM (Jan only) & 6-8 Fri 9:00AM-1PM

Bigelow Robert L 11711 Rte 98 Freedom, NY 14065

SWIS S/B/L ADDRESS & LEGAL DESCRIPTION & CK DIGIT

6.003-2-4 044200 Address: 11711 Rte 98 Town of: Freedom

Yorkshire/pioneer School:

NYS Tax & Finance School District Code:

210 - 1 Family Res Roll Sect. 1 **Parcel Dimensions:** 100.00 X 416.90

Account No.

Bank Code

Estimated State Aid:

CNTY 21,300,484

TOWN 92,000

PROPERTY TAXPAYER'S BILL OF RIGHTS The Total Assessed Value of this property is:

For more information, call your assessor at 716/492-0961

82,500 The Uniform Percentage of Value used to establish assessments in your municipality was: 100.00 The assessor estimates the Full Market Value of this property as of July 1, 2015 was: 82,500

If you feel your assessment is too high, you have the right to seek a reduction in the future. For further information, please talk to your assessor or go to www.cattco.org/real_property. Please note that the period for filing complaints on the above assessment has passed.

Value Tax Purpose Full Value Estimate Value Exemption Exemption Tax Purpose Full Value Estimate

PROPERTY TAXES Taxing Purpose		Total Tax Levy	% Change From <u>Prior Year</u>	Taxable Assessed Value or Units	Rates per \$1000 or per Unit	Tax Amount
County Tax - 2017		54,596,538	2.2	82,500.00	12.854959	1,060.53
Town Tax - 2017		486,474	0.5	82,500.00	4.152014	342.54
Arcade Fire	TOTAL	45,669	-13.8	82,500.00	.542396	44.75
If 65 or over, and this is your primary residence, you may be						
eligible for a Sr. Citizen exemption. You must apply by 3/1.						

Property description(s): 07 06 04

Penaity/Interest	<u>Amount</u>	<u> 1 otai Due</u>
0.00	1,447.82	1,447.82
14.48	1,447.82	1,462.30
28.96	1,447.82	1,476.78
	0.00 14.48	0.00 1,447.82 14.48 1,447.82

TOTAL TAXES DUE

\$1,447.82

Apply For Third Party Notification By: 12/15/2017

CHECK BOX [] AND RETURN ENTIRE BILL FOR RECEIPT

Bill No. 000106 2017 TOWN & COUNTY TAXES RECEIVER'S STUB 044200 6.003-2-4 Town of: Freedom Pay By: 01/31/2017 **Bank Code** 0.00 1.447.82 1,447.82 School: Yorkshire/pioneer 02/28/2017 14.48 1,447.82 1,462.30 Property Address: 11711 Rte 98 TOTAL TAXES DUE 03/31/2017 28.96 1,447.82 1,476.78 \$1,447.82

Bigelow Robert L 11711 Rte 98 Freedom, NY 14065



* For Fiscal Year 01/01/2017 to 12/31/2017

* Warrant Date 01/01/2017

Bill No. Sequence No.

000107 110 1 of 1

Page No.

MAKE CHECKS PAYABLE TO:

Freedom Tax Collector 1188 Eagle Street POB 89 Sandusky, NY 14133

716-492-0961 ext 1

TO PAY IN PERSON

Sat 9:00AM - Noon

1188 Eagle St Mon 9:00AM-1PM Wed noon-3PM (Jan only) Thurs 12-3PM (Jan only) & 6-8 Fri 9:00AM-1PM

Bishoff Allen L Bishoff Mary L 11340 North Rd Freedom, NY 14065

SWIS S/B/L ADDRESS & LEGAL DESCRIPTION & CK DIGIT

044200 14.002-2-1 Address: 11340 North Rd Freedom

School: Yorkshire/pioneer

NYS Tax & Finance School District Code:

353,000

100.00

353,000

240 - Rural res Roll Sect. 1 Parcel Acreage: 177.90

Account No. 0058

Estimated State Aid:

Bank Code

CNTY 21,300,484

TOWN 92,000

PROPERTY TAXPAYER'S BILL OF RIGHTS

The Total Assessed Value of this property is:

The **Uniform Percentage of Value** used to establish assessments in your municipality was: The assessor estimates the **Full Market Value** of this property **as of July 1, 2015 was:**

If you feel your assessment is too high, you have the right to seek a reduction in the future. For further information, please talk to your assessor or go to www.cattco.org/real_property. Please note that the period for filing complaints on the above assessment has passed.

 Exemption
 Value
 Tax Purpose
 Full Value Estimate
 Exemption
 Value
 Tax Purpose
 Full Value Estimate

 Vetwar Cts
 12,000 CO/TOWN/SCH
 12,000
 Ag Dist
 122,950 CO/TOWN/SCH
 122,950

PROPERTY TAXI Taxing Purpose	<u>ES</u>	Total Tax Levy	% Change From <u>Prior Year</u>	Taxable Assessed Value or Units	Rates per \$1000 or per Unit	Tax Amount
County Tax - 2017		54,596,538	2.2	218,050.00	12.854959	2,803.02
Town Tax - 2017		486,474	0.5	218,050.00	4.152014	905.35
Arcade Fire	TOTAL	45,669	-13.8	353,000.00	.542396	191.47
If 65 or over, and th	is is your prima	ry residence, you may be				

If 65 or over, and this is your primary residence, you may be eligible for a Sr. Citizen exemption. You must apply by 3/1. For more information, call your assessor at 716/492-0961

MAY BE SUBJECT TO PAYMENT UNDER AG DIST LAW UNTIL 2020

Property description(s): 14 06 03

Penalty/Interest	<u>Amount</u>	Total Due
0.00	3,899.84	3,899.84
39.00	3,899.84	3,938.84
78.00	3,899.84	3,977.84
	0.00 39.00	0.00 3,899.84 39.00 3,899.84

TOTAL TAXES DUE

\$3,899.84

Apply For Third Party Notification By: 12/15/2017

Yorkshire/pioneer

11340 North Rd

Taxes paid by _____CA CH

CHECK BOX [] AND RETURN ENTIRE BILL FOR RECEIPT

Town of: Freedom 2017 TOWN & COUNTY TAXES RECEIVER'S STUB

Pay By: 01/31/2017 02/28/2017 03/31/2017

 0.00
 3,899.84

 39.00
 3,899.84

 78.00
 3,899.84

3,899.84 3,938.84 3,977.84

Bill No. 000107 044200 14.002-2-1

Bank Code

TOTAL TAXES DUE

\$3,899.84

Bishoff Allen L Bishoff Mary L 11340 North Rd Freedom, NY 14065

School:

Property Address:



* For Fiscal Year 01/01/2017 to 12/31/2017

* Warrant Date 01/01/2017

Bill No. Sequence No.

000108 111

1 of 1 Page No.

MAKE CHECKS PAYABLE TO:

Freedom Tax Collector 1188 Eagle Street POB 89 Sandusky, NY 14133

716-492-0961 ext 1

TO PAY IN PERSON

1188 Eagle St Mon 9:00AM-1PM Wed noon-3PM (Jan only) Thurs 12-3PM (Jan only) & 6-8 Fri 9:00AM-1PM

Bishoff Jennifer 1567 Cheney Rd Freedom, NY 14065

SWIS S/B/L ADDRESS & LEGAL DESCRIPTION & CK DIGIT

044200 14.001-1-9.2 Address: 1567 Cheney Rd Town of: Freedom

School: Yorkshire/pioneer NYS Tax & Finance School District Code:

> 210 - 1 Family Res Roll Sect. 1 3.75

Parcel Acreage: Account No.

Bank Code

CNTY 21,300,484 **Estimated State Aid:**

161,700

100.00

161,700

TOWN 92,000

PROPERTY TAXPAYER'S BILL OF RIGHTS

The Total Assessed Value of this property is: The Uniform Percentage of Value used to establish assessments in your municipality was: The assessor estimates the Full Market Value of this property as of July 1, 2015 was:

Sat 9:00AM - Noon

If you feel your assessment is too high, you have the right to seek a reduction in the future. For further information, please talk to your assessor or go to www.cattco.org/real_property. Please note that the period for filing complaints on the above assessment has passed.

Value Tax Purpose Full Value Estimate Value Exemption Exemption Tax Purpose Full Value Estimate

PROPERTY TAX Taxing Purpose	<u>ES</u>	Total Tax Levy	% Change From <u>Prior Year</u>	Taxable Assessed Value or Units	Rates per \$1000 or per Unit	Tax Amount
County Tax - 2017		54,596,538	2.2	161,700.00	12.854959	2,078.65
Town Tax - 2017		486,474	0.5	161,700.00	4.152014	671.38
Arcade Fire	TOTAL	45,669	-13.8	161,700.00	.542396	87.71
If 65 or over, and this is your primary residence, you may be						
eligible for a Sr. Citizen exemption. You must apply by 3/1.						
For more information, call your assessor at 716/492-0961						

Property description(s): 06 06 04

PENALTY SCHEDULE	Penalty/Interest	Amount	Total Due
Due By: 01/31/2017	0.00	2,837.74	2,837.74
02/28/2017	28.38	2,837.74	2,866.12
03/31/2017	56.75	2,837.74	2,894.49

TOTAL TAXES DUE

\$2,837.74

\$2,837.74

Apply For Third Party Notification By: 12/15/2017

CHECK BOX [] AND RETURN ENTIRE BILL FOR RECEIPT

Bill No. 000108 2017 TOWN & COUNTY TAXES 044200 14.001-1-9.2 RECEIVER'S STUB Town of: Freedom Pay By: 01/31/2017 **Bank Code** 0.00 2.837.74 2,837,74 School: Yorkshire/pioneer 02/28/2017 28.38 2,837.74 2,866.12 Property Address: 1567 Cheney Rd TOTAL TAXES DUE 03/31/2017 2,837.74 2,894.49 56.75

Bishoff Jennifer 1567 Cheney Rd Freedom, NY 14065



* For Fiscal Year 01/01/2017 to 12/31/2017

* Warrant Date 01/01/2017

Bill No. Sequence No.

Page No.

000109

112 1 of 1

MAKE CHECKS PAYABLE TO:

Freedom Tax Collector 1188 Eagle Street POB 89 Sandusky, NY 14133

716-492-0961 ext 1

TO PAY IN PERSON

Sat 9:00AM - Noon

1188 Eagle St Mon 9:00AM-1PM Wed noon-3PM (Jan only) Thurs 12-3PM (Jan only) & 6-8 Fri 9:00AM-1PM

Bishoff Sandon A Bishoff Stacy L 11622 Scotch Rd Freedom, NY 14065

SWIS S/B/L ADDRESS & LEGAL DESCRIPTION & CK DIGIT

6.004-1-37.12 044200 Address: 11622 Scotch Rd Town of: Freedom

Yorkshire/pioneer School:

NYS Tax & Finance School District Code:

210 - 1 Family Res Roll Sect. 1 1.30

Parcel Acreage: Account No.

Bank Code

CNTY 21,300,484 **Estimated State Aid:**

145,200

100.00

145,200

TOWN 92,000

PROPERTY TAXPAYER'S BILL OF RIGHTS

The Total Assessed Value of this property is:

The Uniform Percentage of Value used to establish assessments in your municipality was: The assessor estimates the Full Market Value of this property as of July 1, 2015 was:

If you feel your assessment is too high, you have the right to seek a reduction in the future. For further information, please talk to your assessor or go to www.cattco.org/real_property. Please note that the period for filing complaints on the above assessment has passed.

Value Tax Purpose Full Value Estimate Value Exemption Exemption Tax Purpose Full Value Estimate

PROPERTY TAXE Taxing Purpose	E <u>S</u>	Total Tax Levy	% Change From Prior Year	Taxable Assessed Value or Units	Rates per \$1000 or per Unit	Tax Amount
			<u></u>			
County Tax - 2017		54,596,538	2.2	145,200.00	12.854959	1,866.54
Town Tax - 2017		486,474	0.5	145,200.00	4.152014	602.87
Arcade Fire	TOTAL	45,669	-13.8	145,200.00	.542396	78.76
If 65 or over, and this is your primary residence, you may be						
eligible for a Sr. Citizen exemption. You must apply by 3/1.						
For more information, call your assessor at 716/492-0961						

Property description(s): 07 06 03

Penalty/Interest	Amount	<u> 1 otal Due</u>
0.00	2,548.17	2,548.17
25.48	2,548.17	2,573.65
50.96	2,548.17	2,599.13
	0.00 25.48	0.00 2,548.17 25.48 2,548.17

TOTAL TAXES DUE

\$2,548.17

Apply For Third Party Notification By: 12/15/2017

CHECK BOX [] AND RETURN ENTIRE BILL FOR RECEIPT

Bill No. 000109 2017 TOWN & COUNTY TAXES 044200 6.004-1-37.12 RECEIVER'S STUB Town of: Freedom Pay By: 01/31/2017 **Bank Code** 0.00 2,548.17 2,548,17 School: Yorkshire/pioneer 02/28/2017 25.48 2,548.17 2,573.65 Property Address: 11622 Scotch Rd TOTAL TAXES DUE 03/31/2017 50.96 2,548.17 2,599.13 \$2,548.17

Bishoff Sandon A Bishoff Stacy L 11622 Scotch Rd Freedom, NY 14065



* For Fiscal Year 01/01/2017 to 12/31/2017

* Warrant Date 01/01/2017

Bill No. Sequence No.

000110 113

Page No.

1 of 1

MAKE CHECKS PAYABLE TO:

Freedom Tax Collector 1188 Eagle Street POB 89 Sandusky, NY 14133

716-492-0961 ext 1

TO PAY IN PERSON

Sat 9:00AM - Noon

1188 Eagle St Mon 9:00AM-1PM Wed noon-3PM (Jan only) Thurs 12-3PM (Jan only) & 6-8 Fri 9:00AM-1PM

Blakeslee Coleen . K Morrison Jan E 11423 Rte. 98 Freedom, NY 14065

SWIS S/B/L ADDRESS & LEGAL DESCRIPTION & CK DIGIT

14.005-2-10 044200 Address: 11423 Rte 98 Town of: Freedom

Yorkshire/pioneer School: **NYS Tax & Finance School District Code:**

> 210 - 1 Family Res Roll Sect. 1 Parcel Acreage: 2.35

> > 60,000

100.00

60,000

Account No. 0600 **Bank Code** 017

Estimated State Aid:

CNTY 21,300,484

TOWN 92,000

PROPERTY TAXPAYER'S BILL OF RIGHTS

The Total Assessed Value of this property is:

For more information, call your assessor at 716/492-0961

The Uniform Percentage of Value used to establish assessments in your municipality was: The assessor estimates the Full Market Value of this property as of July 1, 2015 was:

If you feel your assessment is too high, you have the right to seek a reduction in the future. For further information, please talk to your assessor or go to www.cattco.org/real_property. Please note that the period for filing complaints on the above assessment has passed.

Value Tax Purpose Full Value Estimate Value Exemption Exemption Tax Purpose Full Value Estimate

PROPERTY TAX Taxing Purpose	ES	Total Tax Levy	% Change From <u>Prior Year</u>	Taxable Assessed Value or Units	Rates per \$1000 or per Unit	Tax Amount
County Tax - 2017		54,596,538	2.2	60,000.00	12.854959	771.30
Town Tax - 2017		486,474	0.5	60,000.00	4.152014	249.12
Arcade Fire	TOTAL	45,669	-13.8	60,000.00	.542396	32.54
Light	TOTAL	2,500	0.0	60,000.00	.249813	14.99
If 65 or over, and this is your primary residence, you may be						
eligible for a Sr. Citizen exemption. You must apply by 3/1.						

Property description(s): 38 06 03

PENALTY SCHEDULE	Penaity/Interest	<u>Amount</u>	Total Due
Due By: 01/31/2017	0.00	1,067.95	1,067.95
02/28/2017	10.68	1,067.95	1,078.63
03/31/2017	21.36	1,067.95	1,089.31

TOTAL TAXES DUE

\$1,067.95

Apply For Third Party Notification By: 12/15/2017

CHECK BOX [] AND RETURN ENTIRE BILL FOR RECEIPT

Bill No. 000110 2017 TOWN & COUNTY TAXES 044200 14.005-2-10 RECEIVER'S STUB Freedom Town of: Pay By: 01/31/2017 Bank Code 017 0.00 1.067.95 1.067.95 School: Yorkshire/pioneer 02/28/2017 10.68 1,067.95 1,078.63 Property Address: 11423 Rte 98 TOTAL TAXES DUE 03/31/2017 21.36 1,067.95 1,089.31 \$1,067.95

Blakeslee Coleen . K Morrison Jan E 11423 Rte. 98 Freedom, NY 14065



* For Fiscal Year 01/01/2017 to 12/31/2017

* Warrant Date 01/01/2017

Bill No. Sequence No.

000111 114

Roll Sect. 1

Page No. 1 of 1

MAKE CHECKS PAYABLE TO:

Freedom Tax Collector 1188 Eagle Street POB 89 Sandusky, NY 14133

716-492-0961 ext 1

TO PAY IN PERSON

1188 Eagle St Mon 9:00AM-1PM Wed noon-3PM (Jan only) Thurs 12-3PM (Jan only) & 6-8 Fri 9:00AM-1PM

Sat 9:00AM - Noon

Blakeslee Shane L Blakeslee Elizabeth M 409 Bray Rd Arcade, NY 14009

SWIS S/B/L ADDRESS & LEGAL DESCRIPTION & CK DIGIT

6.004-1-4.10 044200 Address: 409 Bray Rd Town of: Freedom

School: Yorkshire/pioneer

NYS Tax & Finance School District Code:

106,900

100.00

106,900

210 - 1 Family Res Parcel Acreage: 4.10 Account No. 1239 **Bank Code** 017

Estimated State Aid:

CNTY 21,300,484

TOWN 92,000

PROPERTY TAXPAYER'S BILL OF RIGHTS

The Total Assessed Value of this property is:

The Uniform Percentage of Value used to establish assessments in your municipality was: The assessor estimates the Full Market Value of this property as of July 1, 2015 was:

If you feel your assessment is too high, you have the right to seek a reduction in the future. For further information, please talk to your assessor or go to www.cattco.org/real_property. Please note that the period for filing complaints

on the above assessment has passed.

For more information, call your assessor at 716/492-0961

Value Tax Purpose Full Value Estimate Value Exemption Exemption Tax Purpose Full Value Estimate

PROPERTY TAXES <u>Taxing Purpose</u>		Total Tax Levy	% Change From <u>Prior Year</u>	Taxable Assessed Value or Units	Rates per \$1000 or per Unit	Tax Amount
County Tax - 2017		54,596,538	2.2	106,900.00	12.854959	1,374.20
Town Tax - 2017		486,474	0.5	106,900.00	4.152014	443.85
Arcade Fire	TOTAL	45,669	-13.8	106,900.00	.542396	57.98
If 65 or over, and this is your primary residence, you may be						
eligible for a Sr. Citizen exemption. You must apply by 3/1.						

Property description(s): 16 06 03

Penalty/Interest	<u>Amount</u>	Total Due
0.00	1,876.03	1,876.03
18.76	1,876.03	1,894.79
37.52	1,876.03	1,913.55
	0.00 18.76	0.00 1,876.03 18.76 1,876.03

TOTAL TAXES DUE

\$1,876.03

Apply For Third Party Notification By: 12/15/2017

CHECK BOX [] AND RETURN ENTIRE BILL FOR RECEIPT

Bill No. 000111 2017 TOWN & COUNTY TAXES 044200 6.004-1-4.10 RECEIVER'S STUB Freedom Town of: Pay By: 01/31/2017 Bank Code 017 0.00 1.876.03 1.876.03 School: Yorkshire/pioneer 02/28/2017 18.76 1,876.03 1,894.79 Property Address: TOTAL TAXES DUE 409 Bray Rd 03/31/2017 37.52 1,876.03 1,913.55 \$1,876.03

Blakeslee Shane L Blakeslee Elizabeth M 409 Brav Rd Arcade, NY 14009



* For Fiscal Year 01/01/2017 to 12/31/2017

* Warrant Date 01/01/2017

Bill No. Sequence No.

000112 115 1 of 1

Page No.

MAKE CHECKS PAYABLE TO:

Freedom Tax Collector 1188 Eagle Street POB 89 TO PAY IN PERSON

1188 Eagle St Mon 9:00AM-1PM Wed noon-3PM (Jan only) Thurs 12-3PM (Jan only) & 6-8

Fri 9:00AM-1PM Sat 9:00AM - Noon

Sandusky, NY 14133

716-492-0961 ext 1

Blasdell Jov B 1317 Elton Rd PO Box 95

Farmersville Sta., NY 14060

SWIS S/B/L ADDRESS & LEGAL DESCRIPTION & CK DIGIT

22.002-3-11.5 044200 Address: 1585 Siloam Rd

Town of: Freedom

Yorkshire/pioneer School:

NYS Tax & Finance School District Code:

28,000

100.00

28,000

270 - Mfg housing Roll Sect. 1 **Parcel Dimensions:** 400.00 X 172.00

Account No. 1519

Bank Code

Estimated State Aid:

CNTY 21,300,484

TOWN 92,000

PROPERTY TAXPAYER'S BILL OF RIGHTS

The Total Assessed Value of this property is:

The Uniform Percentage of Value used to establish assessments in your municipality was: The assessor estimates the Full Market Value of this property as of July 1, 2015 was:

If you feel your assessment is too high, you have the right to seek a reduction in the future. For further information, please talk to your assessor or go to www.cattco.org/real_property. Please note that the period for filing complaints

on the above assessment has passed.

Value Tax Purpose Full Value Estimate Value Exemption Exemption Tax Purpose Full Value Estimate

PROPERTY TAXES			% Change From	Taxable Assessed Value or Units	Rates per \$1000	
Taxing Purpose		Total Tax Levy	Prior Year		or per Unit	Tax Amount
County Tax - 2017		54,596,538	2.2	28,000.00	12.854959	359.94
Town Tax - 2017		486,474	0.5	28,000.00	4.152014	116.26
Famersville Fire	TOTAL	18,920	-6.8	28,000.00	.922197	25.82
If 65 or over, and this is your primary residence, you may be						
eligible for a Sr. Citizen exemption. You must apply by 3/1.						
For more information, call your assessor at 716/492-0961						

PENALTY SCHEDULE	Penalty/Interest	Amount	Total Due	TOTAL TAXES DUE
Due By: 01/31/2017	0.00	502.02	502.02	TOTAL TAXES DUE
02/28/2017	5.02	502.02	507.04	
03/31/2017	10.04	502.02	512.06	

\$502.02

Apply For Third Party Notification By: 12/15/2017

CHECK BOX [] AND RETURN ENTIRE BILL FOR RECEIPT

Bill No. 000112 2017 TOWN & COUNTY TAXES 044200 22.002-3-11.5 RECEIVER'S STUB Town of: Freedom Pay By: 01/31/2017 **Bank Code** 0.00 502.02 502.02 School: Yorkshire/pioneer 02/28/2017 5.02 502.02 507.04 Property Address: 1585 Siloam Rd TOTAL TAXES DUE 03/31/2017 10.04 502.02 512.06 \$502.02

Blasdell Joy B 1317 Elton Rd PO Box 95 Farmersville Sta., NY 14060



* For Fiscal Year 01/01/2017 to 12/31/2017

* Warrant Date 01/01/2017

Bill No. Sequence No.

5.05

000113

Page No.

116 1 of 1

MAKE CHECKS PAYABLE TO:

Freedom Tax Collector 1188 Eagle Street POB 89 Sandusky, NY 14133

716-492-0961 ext 1

TO PAY IN PERSON

Sat 9:00AM - Noon

1188 Eagle St Mon 9:00AM-1PM Wed noon-3PM (Jan only) Thurs 12-3PM (Jan only) & 6-8 Fri 9:00AM-1PM

Blesv Dawn 44 Delevan Ave Delevan, NY 14042

SWIS S/B/L ADDRESS & LEGAL DESCRIPTION & CK DIGIT

044200 22.002-3-4.31

Address: Cheeseman Hill Rd

Town of: Freedom

Yorkshire/pioneer School:

NYS Tax & Finance School District Code:

314 - Rural vac<10 Roll Sect. 1

Parcel Acreage:

Account No.

Bank Code

CNTY 21,300,484 **Estimated State Aid:**

18,900

100.00

18,900

TOWN 92,000

PROPERTY TAXPAYER'S BILL OF RIGHTS

The Total Assessed Value of this property is:

The Uniform Percentage of Value used to establish assessments in your municipality was:

The assessor estimates the Full Market Value of this property as of July 1, 2015 was: If you feel your assessment is too high, you have the right to seek a reduction in the future. For further information,

please talk to your assessor or go to www.cattco.org/real_property. Please note that the period for filing complaints on the above assessment has passed.

Value Tax Purpose Full Value Estimate Value Exemption Exemption Tax Purpose Full Value Estimate

PROPERTY TAXES			% Change From	Taxable Assessed Value or Units	Rates per \$1000	
Taxing Purpose		Total Tax Levy	Prior Year		or per Unit	Tax Amount
County Tax - 2017		54,596,538	2.2	18,900.00	12.854959	242.96
Town Tax - 2017		486,474	0.5	18,900.00	4.152014	78.47
Delevan Fire	TOTAL	10,000	0.0	18,900.00	.422232	7.98
If 65 or over, and this is your primary residence, you may be						
eligible for a Sr. Citizen exemption. You must apply by 3/1.						
For more information, call your assessor at 716/492-0961						

Property description(s): 10 06 04

Penaity/Interest	Amount	<u> 1 otai Due</u>
0.00	329.41	329.41
3.29	329.41	332.70
6.59	329.41	336.00
	0.00 3.29	0.00 329.41 3.29 329.41

TOTAL TAXES DUE

\$329,41

Apply For Third Party Notification By: 12/15/2017

CHECK BOX [] AND RETURN ENTIRE BILL FOR RECEIPT

Bill No. 000113 2017 TOWN & COUNTY TAXES 044200 22.002-3-4.31 RECEIVER'S STUB Town of: Freedom Pay By: 01/31/2017 **Bank Code** 0.00 329.41 329.41 School: Yorkshire/pioneer 02/28/2017 3.29 329.41 332.70 Property Address: TOTAL TAXES DUE Cheeseman Hill Rd 03/31/2017 329.41 336.00 6.59 \$329.41

Blesy Dawn 44 Delevan Ave Delevan, NY 14042



* For Fiscal Year 01/01/2017 to 12/31/2017

* Warrant Date 01/01/2017

Bill No. Sequence No.

000114

Page No.

117 1 of 1

MAKE CHECKS PAYABLE TO:

Freedom Tax Collector 1188 Eagle Street POB 89 Sandusky, NY 14133

716-492-0961 ext 1

TO PAY IN PERSON

Sat 9:00AM - Noon

1188 Eagle St Mon 9:00AM-1PM Wed noon-3PM (Jan only) Thurs 12-3PM (Jan only) & 6-8 Fri 9:00AM-1PM

Bliss Bradley M Bliss Jaclyn A 1354 Eagle St Arcade, NY 14009

SWIS S/B/L ADDRESS & LEGAL DESCRIPTION & CK DIGIT

044200 14.005-1-45.1 Address: 1354 Eagle St **Town of:** Freedom

School: Yorkshire/pioneer

NYS Tax & Finance School District Code:

210 - 1 Family Res **Roll Sect.** 1 **Parcel Acreage:** 7.08

Account No. 0366

Bank Code 017

75,900

100.00

75,900

Estimated State Aid:

CNTY 21,300,484

TOWN 92,000

PROPERTY TAXPAYER'S BILL OF RIGHTS

The Total Assessed Value of this property is:

The **Uniform Percentage of Value** used to establish assessments in your municipality was: The assessor estimates the **Full Market Value** of this property **as of July 1, 2015 was:**

If you feel your assessment is too high, you have the right to seek a reduction in the future. For further information, please talk to your assessor or go to www.cattco.org/real_property. Please note that the period for filing complaints on the charge agreement has pessed

on the above assessment has passed.

For more information, call your assessor at 716/492-0961

Exemption Value Tax Purpose Full Value Estimate Exemption Value Tax Purpose Full Value Estimate

PROPERTY TAX	<u>ES</u>		% Change From	Taxable Assessed Value or Units	Rates per \$1000	
Taxing Purpose		Total Tax Levy	<u>Prior Year</u>		<u>or per Unit</u>	Tax Amount
County Tax - 2017		54,596,538	2.2	75,900.00	12.854959	975.69
Town Tax - 2017		486,474	0.5	75,900.00	4.152014	315.14
Arcade Fire	TOTAL	45,669	-13.8	75,900.00	.542396	41.17
Light	TOTAL	2,500	0.0	75,900.00	.249813	18.96
If 65 or over, and this is your primary residence, you may be						
eligible for a Sr. Citizen exemption. You must apply by 3/1.						

Property description(s): 38 06 03

Penalty/Interest	Amount	<u> 1 otal Due</u>
0.00	1,350.96	1,350.96
13.51	1,350.96	1,364.47
27.02	1,350.96	1,377.98
	0.00 13.51	0.00 1,350.96 13.51 1,350.96

TOTAL TAXES DUE

\$1,350.96

Apply For Third Party Notification By: 12/15/2017

Taxes paid by _____CA CF

CHECK BOX [] AND RETURN ENTIRE BILL FOR RECEIPT

Bill No. 000114 2017 TOWN & COUNTY TAXES 044200 14.005-1-45.1 RECEIVER'S STUB Town of: Freedom Pay By: 01/31/2017 Bank Code 017 0.00 1.350.96 1,350.96 School: Yorkshire/pioneer 02/28/2017 13.51 1,350.96 1,364.47 Property Address: TOTAL TAXES DUE 1354 Eagle St 03/31/2017 27.02 1,350.96 1,377.98 \$1,350.96

Bliss Bradley M Bliss Jaclyn A 1354 Eagle St Arcade, NY 14009



* For Fiscal Year 01/01/2017 to 12/31/2017

* Warrant Date 01/01/2017

Bill No. Sequence No.

Page No.

000115 118

1 of 1

MAKE CHECKS PAYABLE TO:

Freedom Tax Collector 1188 Eagle Street POB 89 Sandusky, NY 14133

716-492-0961 ext 1

1188 Eagle St Mon 9:00AM-1PM

Wed noon-3PM (Jan only) Thurs 12-3PM (Jan only) & 6-8

TO PAY IN PERSON

Fri 9:00AM-1PM Sat 9:00AM - Noon

Bliss Dustin E

10365 Maple Grove Rd Delevan, NY 14042

SWIS S/B/L ADDRESS & LEGAL DESCRIPTION & CK DIGIT

22.002-3-6.2 044200 Address: 1700 Siloam Rd Town of: Freedom

Yorkshire/pioneer School:

NYS Tax & Finance School District Code:

110,600

210 - 1 Family Res Roll Sect. 1

8.05

Parcel Acreage:

Account No.

Estimated State Aid:

Bank Code

CNTY 21,300,484

TOWN 92,000

PROPERTY TAXPAYER'S BILL OF RIGHTS

The Total Assessed Value of this property is:

The Uniform Percentage of Value used to establish assessments in your municipality was: 100.00 The assessor estimates the Full Market Value of this property as of July 1, 2015 was: 110,600

If you feel your assessment is too high, you have the right to seek a reduction in the future. For further information, please talk to your assessor or go to www.cattco.org/real_property. Please note that the period for filing complaints

on the above assessment has passed.

Exemption	Value	Tax Purpose	Full Value Estimate	Exemption	Value	Tax Purpose	Full Value Estimate
------------------	-------	-------------	---------------------	------------------	-------	-------------	---------------------

PROPERTY TAXES			% Change From	Taxable Assessed Value or Units	Rates per \$1000	
Taxing Purpose	Tot	al Tax Levy	Prior Year		or per Unit	Tax Amount
County Tax - 2017		54,596,538	2.2	110,600.00	12.854959	1,421.76
Town Tax - 2017		486,474	0.5	110,600.00	4.152014	459.21
Famersville Fire T	TOTAL	18,920	-6.8	110,600.00	.922197	101.99
If 65 or over, and this is your primary residence, you may be						
eligible for a Sr. Citizen exemption. You must apply by 3/1.						
For more information, ca	all your assessor at	716/492-0961				

Property description(s): 01 06 04

LE <u>Penaity/Interest</u>	<u>Amount</u>	<u> 1 otai Due</u>
0.00	1,982.96	1,982.96
19.83	1,982.96	2,002.79
39.66	1,982.96	2,022.62
	0.00 19.83	0.00 1,982.96 19.83 1,982.96

TOTAL TAXES DUE

\$1,982.96

Apply For Third Party Notification By: 12/15/2017

CHECK BOX [] AND RETURN ENTIRE BILL FOR RECEIPT

2017 TOWN & COUNTY TAXES RECEIVER'S STUB

Pay By: 01/31/2017 0.00 1.982.96 1.982.96 02/28/2017 19.83 1,982.96 2,002.79 03/31/2017 39.66 1,982.96 2,022.62

TOTAL TAXES DUE

044200 22.002-3-6.2

Bill No.

Bank Code

\$1,982.96

000115

Bliss Dustin E 10365 Maple Grove Rd Delevan, NY 14042

Town of:

School:

Property Address:

Freedom

Yorkshire/pioneer

1700 Siloam Rd



* For Fiscal Year 01/01/2017 to 12/31/2017

* Warrant Date 01/01/2017

Bill No. Sequence No.

000116

Page No.

119 1 of 1

MAKE CHECKS PAYABLE TO:

Freedom Tax Collector 1188 Eagle Street POB 89 Sandusky, NY 14133

716-492-0961 ext 1

TO PAY IN PERSON

Sat 9:00AM - Noon

1188 Eagle St Mon 9:00AM-1PM Wed noon-3PM (Jan only) Thurs 12-3PM (Jan only) & 6-8 Fri 9:00AM-1PM

Bliss Dustin E 10365 Maple Grove Rd Delevan, NY 14042

SWIS S/B/L ADDRESS & LEGAL DESCRIPTION & CK DIGIT

23.001-1-3.1 044200 Address: 10448 Blue St Town of: Freedom

School: Yorkshire/pioneer

NYS Tax & Finance School District Code:

112 - Dairy farm Roll Sect. 1 82.20

Parcel Acreage: Account No.

Bank Code

CNTY 21,300,484 **Estimated State Aid:**

127,700

TOWN 92,000

PROPERTY TAXPAYER'S BILL OF RIGHTS

The Total Assessed Value of this property is:

The Uniform Percentage of Value used to establish assessments in your municipality was: 100.00 The assessor estimates the Full Market Value of this property as of July 1, 2015 was: 127,700

If you feel your assessment is too high, you have the right to seek a reduction in the future. For further information, please talk to your assessor or go to www.cattco.org/real_property. Please note that the period for filing complaints on the above assessment has passed.

For more information, call your assessor at 716/492-0961

Exemption	<u>Value</u>	Tax Purpose	Full Value Estimate	<u>Exemption</u>	Value	Tax Purpose	Full Value Estimate
Ag Dist		CO/TOWN/SC					

PROPERTY TAXES	<u>s</u>		% Change From	Taxable Assessed Value or Units	Rates per \$1000	
Taxing Purpose		Total Tax Levy	Prior Year		or per Unit	Tax Amount
County Tax - 2017		54,596,538	2.2	127,700.00	12.854959	1,641.58
Town Tax - 2017		486,474	0.5	127,700.00	4.152014	530.21
Famersville Fire	TOTAL	18,920	-6.8	127,700.00	.922197	117.76
If 65 or over, and this is your primary residence, you may be						
eligible for a Sr. Citiz	en exemption	. You must apply by 3/1.				

MAY BE SUBJECT TO PAYMENT UNDER AG DIST LAW UNTIL 2020

Property description(s): 34 06 03 Ff 1878.10

PENALTY	TY SCHEDULE	Penalty/Interest	<u>Amount</u>	Total Due
Due By:	: 01/31/2017	0.00	2,289.55	2,289.55
	02/28/2017	22.90	2,289.55	2,312.45
	03/31/2017	45.79	2,289.55	2,335.34
·	02/28/2017	22.90	2,289.55	2,3

TOTAL TAXES DUE

\$2,289.55

Apply For Third Party Notification By: 12/15/2017

CHECK BOX [] AND RETURN ENTIRE BILL FOR RECEIPT

Bill No. 000116 2017 TOWN & COUNTY TAXES 044200 23.001-1-3.1 RECEIVER'S STUB Town of: Freedom Pay By: 01/31/2017 Bank Code 0.00 2.289.55 2.289.55 School: Yorkshire/pioneer 02/28/2017 22.90 2,289.55 2,312.45 Property Address: 10448 Blue St TOTAL TAXES DUE 03/31/2017 45.79 2,289.55 2,335.34 \$2,289.55

Bliss Dustin E 10365 Maple Grove Rd Delevan, NY 14042



* For Fiscal Year 01/01/2017 to 12/31/2017

* Warrant Date 01/01/2017

Bill No. Sequence No.

000117

Page No.

120 1 of 1

MAKE CHECKS PAYABLE TO:

Freedom Tax Collector 1188 Eagle Street POB 89 Sandusky, NY 14133

716-492-0961 ext 1

TO PAY IN PERSON

Sat 9:00AM - Noon

1188 Eagle St Mon 9:00AM-1PM Wed noon-3PM (Jan only) Thurs 12-3PM (Jan only) & 6-8 Fri 9:00AM-1PM

Bliss Ernestine L Jeffery Pringle 247 Bray Rd Arcade, NY 14009

SWIS S/B/L ADDRESS & LEGAL DESCRIPTION & CK DIGIT

6.004-1-4.4 044200 Address: 247 Bray Rd Town of: Freedom

School: Yorkshire/pioneer

NYS Tax & Finance School District Code:

270 - Mfg housing Roll Sect. 1 2.30

24,400

100.00

24,400

Parcel Acreage: Account No.

Bank Code

CNTY 21,300,484 **Estimated State Aid:**

TOWN 92,000

PROPERTY TAXPAYER'S BILL OF RIGHTS

The Total Assessed Value of this property is:

For more information, call your assessor at 716/492-0961

The Uniform Percentage of Value used to establish assessments in your municipality was: The assessor estimates the Full Market Value of this property as of July 1, 2015 was:

If you feel your assessment is too high, you have the right to seek a reduction in the future. For further information, please talk to your assessor or go to www.cattco.org/real_property. Please note that the period for filing complaints on the above assessment has passed.

Value Tax Purpose Full Value Estimate Value Exemption Exemption Tax Purpose Full Value Estimate

PROPERTY TAXE	E <u>S</u>		% Change From	Taxable Assessed Value or Units	Rates per \$1000	
Taxing Purpose		Total Tax Levy	Prior Year		or per Unit	Tax Amount
County Tax - 2017		54,596,538	2.2	24,400.00	12.854959	313.66
Town Tax - 2017		486,474	0.5	24,400.00	4.152014	101.31
Arcade Fire	TOTAL	45,669	-13.8	24,400.00	.542396	13.23
If 65 or over, and this is your primary residence, you may be						
eligible for a Sr. Citi	zen exemption	You must apply by 3/1.				

Property description(s): 08/16 06 03

PENALTY SCHEDULE	Penalty/Interest	Amount	Total Due	TO
Due By: 01/31/2017	0.00	428.20	428.20	TO
02/28/2017	4.28	428.20	432.48	
03/31/2017	8.56	428.20	436.76	

DTAL TAXES DUE

\$428,20

Apply For Third Party Notification By: 12/15/2017

CHECK BOX [] AND RETURN ENTIRE BILL FOR RECEIPT

Bill No. 000117 2017 TOWN & COUNTY TAXES 044200 RECEIVER'S STUB 6.004-1-4.4 Town of: Freedom Pay By: 01/31/2017 **Bank Code** 0.00 428.20 428.20 School: Yorkshire/pioneer 02/28/2017 4.28 428.20 432.48 Property Address: TOTAL TAXES DUE 247 Bray Rd 03/31/2017 428.20 436.76 8.56 \$428.20

Bliss Ernestine L Jeffery Pringle 247 Bray Rd Arcade, NY 14009



* For Fiscal Year 01/01/2017 to 12/31/2017

* Warrant Date 01/01/2017

Bill No. Sequence No.

000118

Page No.

121

1 of 1

MAKE CHECKS PAYABLE TO:

Freedom Tax Collector 1188 Eagle Street POB 89 Sandusky, NY 14133

716-492-0961 ext 1

TO PAY IN PERSON

1188 Eagle St Mon 9:00AM-1PM Wed noon-3PM (Jan only) Thurs 12-3PM (Jan only) & 6-8

Fri 9:00AM-1PM Sat 9:00AM - Noon

Bliss Mark D Bliss Dawn M 757 Eagle St Arcade, NY 14009 SWIS S/B/L ADDRESS & LEGAL DESCRIPTION & CK DIGIT

6.004-1-51.2 044200 Address: 757 Eagle St Town of: Freedom

School: Yorkshire/pioneer

NYS Tax & Finance School District Code: 210 - 1 Family Res Roll Sect. 1

Parcel Dimensions: 120.00 X 220.41 Account No. 1132 **Bank Code** 017

CNTY 21,300,484 TOWN 92,000

Estimated State Aid:

PROPERTY TAXPAYER'S BILL OF RIGHTS The Total Assessed Value of this property is:

For more information, call your assessor at 716/492-0961

116,800 The Uniform Percentage of Value used to establish assessments in your municipality was: 100.00 The assessor estimates the Full Market Value of this property as of July 1, 2015 was: 116,800

If you feel your assessment is too high, you have the right to seek a reduction in the future. For further information, please talk to your assessor or go to www.cattco.org/real_property. Please note that the period for filing complaints

on the above assessment has passed.

Value Tax Purpose Full Value Estimate Value Exemption Exemption Tax Purpose Full Value Estimate

PROPERTY TAX Taxing Purpose		Total Tax Levy	% Change From <u>Prior Year</u>	Taxable Assessed Value or Units	Rates per \$1000 or per Unit	Tax Amount
County Tax - 2017	7	54,596,538	2.2	116,800.00	12.854959	1,501.46
Town Tax - 2017		486,474	0.5	116,800.00	4.152014	484.96
Arcade Fire	TOTAL	45,669	-13.8	116,800.00	.542396	63.35
If 65 or over, and	this is your prima	ry residence, you may be				
eligible for a Sr. C	itizen exemption	. You must apply by 3/1.				

Property description(s): 24 06 03

PENALTY SCHEDULE	Penaity/Interest	Amount	<u> 1 otai Due</u>	TOTAL TAVECDIE
Due By: 01/31/2017	0.00	2,049.77	2,049.77	TOTAL TAXES DUE
02/28/2017	20.50	2,049.77	2,070.27	
03/31/2017	41.00	2,049.77	2,090.77	

\$2,049.77

Apply For Third Party Notification By: 12/15/2017

CHECK BOX [] AND RETURN ENTIRE BILL FOR RECEIPT

Bill No. 000118 2017 TOWN & COUNTY TAXES 044200 6.004-1-51.2 RECEIVER'S STUB Freedom Town of: Pay By: 01/31/2017 Bank Code 017 0.00 2,049,77 2,049,77 School: Yorkshire/pioneer 02/28/2017 20.50 2,049.77 2,070.27 Property Address: TOTAL TAXES DUE 757 Eagle St 03/31/2017 41.00 2,049.77 2,090.77 \$2,049.77

Bliss Mark D Bliss Dawn M 757 Eagle St Arcade, NY 14009



* For Fiscal Year 01/01/2017 to 12/31/2017

* Warrant Date 01/01/2017

Bill No. Sequence No.

Page No.

000119 122

1 of 1

MAKE CHECKS PAYABLE TO:

Freedom Tax Collector 1188 Eagle Street POB 89 Sandusky, NY 14133

716-492-0961 ext 1

TO PAY IN PERSON

1188 Eagle St Mon 9:00AM-1PM Wed noon-3PM (Jan only) Thurs 12-3PM (Jan only) & 6-8 Fri 9:00AM-1PM

Sat 9:00AM - Noon

Bliss Stephen R Bliss Patricia 819 Eagle St Arcade, NY 14009

SWIS S/B/L ADDRESS & LEGAL DESCRIPTION & CK DIGIT

6.004-1-51.4 044200 Address: 819 Eagle St Town of: Freedom

School: Yorkshire/pioneer

NYS Tax & Finance School District Code: 270 - Mfg housing Roll Sect. 1

39,200

100.00

39,200

Parcel Dimensions: 141.27 X 153.10

Account No. 1134

Bank Code

Estimated State Aid:

CNTY 21,300,484

TOWN 92,000

PROPERTY TAXPAYER'S BILL OF RIGHTS

The Total Assessed Value of this property is:

The Uniform Percentage of Value used to establish assessments in your municipality was: The assessor estimates the Full Market Value of this property as of July 1, 2015 was:

If you feel your assessment is too high, you have the right to seek a reduction in the future. For further information, please talk to your assessor or go to www.cattco.org/real_property. Please note that the period for filing complaints on the above assessment has passed.

Value Tax Purpose Full Value Estimate Value Exemption Exemption Tax Purpose Full Value Estimate

PROPERTY TAXES			% Change From	Taxable Assessed Value or Units	Rates per \$1000	
Taxing Purpose		Total Tax Levy	Prior Year		or per Unit	Tax Amount
County Tax - 2017		54,596,538	2.2	39,200.00	12.854959	503.91
Town Tax - 2017		486,474	0.5	39,200.00	4.152014	162.76
Arcade Fire	TOTAL	45,669	-13.8	39,200.00	.542396	21.26
If 65 or over, and this is	If 65 or over, and this is your primary residence, you may be					
eligible for a Sr. Citizen exemption. You must apply by 3/1.						
For more information, c	call your assess	sor at 716/492-0961				

Property description(s): 24 06 03

PENALTY SCHEDULE	renaity/interest	Amount	1 otal Due
Due By: 01/31/2017	0.00	687.93	687.93
02/28/2017	6.88	687.93	694.81
03/31/2017	13.76	687.93	701.69

TOTAL TAXES DUE

\$687.93

Apply For Third Party Notification By: 12/15/2017

CHECK BOX [] AND RETURN ENTIRE BILL FOR RECEIPT

Bill No. 000119 2017 TOWN & COUNTY TAXES 044200 6.004-1-51.4 RECEIVER'S STUB Freedom Town of: Pay By: 01/31/2017 **Bank Code** 0.00 687.93 687.93 School: Yorkshire/pioneer 02/28/2017 6.88 687.93 694.81 Property Address: TOTAL TAXES DUE 819 Eagle St 03/31/2017 13.76 687.93 701.69 \$687.93

Bliss Stephen R Bliss Patricia 819 Eagle St Arcade, NY 14009



* For Fiscal Year 01/01/2017 to 12/31/2017

* Warrant Date 01/01/2017

Bill No. Sequence No.

2.35

000120

Page No.

123 1 of 1

MAKE CHECKS PAYABLE TO:

Freedom Tax Collector 1188 Eagle Street POB 89 Sandusky, NY 14133

716-492-0961 ext 1

TO PAY IN PERSON

1188 Eagle St Mon 9:00AM-1PM Wed noon-3PM (Jan only) Thurs 12-3PM (Jan only) & 6-8 Fri 9:00AM-1PM

Sat 9:00AM - Noon

Bliss Steven R Bliss Patricia A 819 Eagle St Aracade, NY 14009

SWIS S/B/L ADDRESS & LEGAL DESCRIPTION & CK DIGIT

6.004-1-51.5 044200 Address: Eagle St Town of: Freedom

Parcel Acreage:

School: Yorkshire/pioneer

NYS Tax & Finance School District Code:

314 - Rural vac<10 Roll Sect. 1

Account No.

Bank Code

CNTY 21,300,484 **Estimated State Aid:**

10.300

100.00

10.300

TOWN 92,000

PROPERTY TAXPAYER'S BILL OF RIGHTS

The Total Assessed Value of this property is:

The Uniform Percentage of Value used to establish assessments in your municipality was:

The assessor estimates the Full Market Value of this property as of July 1, 2015 was:

If you feel your assessment is too high, you have the right to seek a reduction in the future. For further information, please talk to your assessor or go to www.cattco.org/real_property. Please note that the period for filing complaints on the above assessment has passed.

Value Tax Purpose Full Value Estimate Value Exemption Exemption Tax Purpose Full Value Estimate

PROPERTY TAXE Taxing Purpose	<u>ES</u>	Total Tax Levy	% Change From <u>Prior Year</u>	Taxable Assessed Value or Units	Rates per \$1000 or per Unit	Tax Amount	
County Tax - 2017		54,596,538	2.2	10,300.00	12.854959	132.41	
Town Tax - 2017		486,474	0.5	10,300.00	4.152014	42.77	
Arcade Fire	TOTAL	45,669	-13.8	10,300.00	.542396	5.59	
If 65 or over, and thi	is is your prima	ry residence, you may be					
eligible for a Sr. Citi	eligible for a Sr. Citizen exemption. You must apply by 3/1.						
For more informatio	n, call your asse	essor at 716/492-0961					

Property description(s): 23/24 06 03

PENALTY SCHEDULE	Penalty/Interest	Amount	Total Due
Due By: 01/31/2017	0.00	180.77	180.77
02/28/2017	1.81	180.77	182.58
03/31/2017	3.62	180.77	184.39

TOTAL TAXES DUE

\$180.77

Apply For Third Party Notification By: 12/15/2017

CHECK BOX [] AND RETURN ENTIRE BILL FOR RECEIPT

Bill No. 2017 TOWN & COUNTY TAXES 000120 044200 6.004-1-51.5 RECEIVER'S STUB Freedom Town of: Pay By: 01/31/2017 **Bank Code** 0.00 180.77 180.77 School: Yorkshire/pioneer 02/28/2017 1.81 180.77 182.58 Property Address: TOTAL TAXES DUE Eagle St 03/31/2017 180.77 184.39 3.62 \$180.77

Bliss Steven R Bliss Patricia A 819 Eagle St Aracade, NY 14009



* For Fiscal Year 01/01/2017 to 12/31/2017

* Warrant Date 01/01/2017

Bill No. Sequence No. 000121 124

ience No. 124 Page No. 1 of 1

MAKE CHECKS PAYABLE TO:

Freedom Tax Collector 1188 Eagle Street POB 89 Sandusky, NY 14133

716-492-0961 ext 1

TO PAY IN PERSON

1188 Eagle St Mon 9:00AM-1PM Wed noon-3PM (Jan only) Thurs 12-3PM (Jan only) & 6-8

Fri 9:00AM-1PM Sat 9:00AM - Noon

BLOCK GARY C.

BLOCK DAWN K. 222 STENZIL STREET

NORTH TONAWANDA, NY 14120

SWIS S/B/L ADDRESS & LEGAL DESCRIPTION & CK DIGIT

044200 22.002-3-4.19

Address: Maple Grove Rd

Town of: Freedom

School: Yorkshire/pioneer

NYS Tax & Finance School District Code:

50,400

100.00

50,400

260 - Seasonal res Roll Sect. 1

Parcel Dimensions: 78.10 X 342.90

Account No. 1349

Bank Code

Estimated State Aid:

CNTY 21,300,484

TOWN 92,000

PROPERTY TAXPAYER'S BILL OF RIGHTS

The Total Assessed Value of this property is:

The **Uniform Percentage of Value** used to establish assessments in your municipality was:

The assessor estimates the **Full Market Value** of this property **as of July 1, 2015 was:**

If you feel your assessment is too high, you have the right to seek a reduction in the future. For further information, please talk to your assessor or go to www.cattco.org/real_property. Please note that the period for filing complaints

on the above assessment has passed.

For more information, call your assessor at 716/492-0961

Exemption Value Tax Purpose Full Value Estimate **Exemption** Value Tax Purpose Full Value Estimate

PROPERTY TAXE	<u>S</u>		% Change From	Taxable Assessed Value or Units	Rates per \$1000	
Taxing Purpose		Total Tax Levy	Prior Year		or per Unit	Tax Amount
County Tax - 2017		54,596,538	2.2	50,400.00	12.854959	647.89
Town Tax - 2017		486,474	0.5	50,400.00	4.152014	209.26
Famersville Fire	TOTAL	18,920	-6.8	50,400.00	.922197	46.48
If 65 or over, and this	s is your prima	ry residence, you may be				
eligible for a Sr. Citiz	en exemption.	You must apply by 3/1.				

Property description(s): 01/02 06 04

PENALT	Y SCHEDULE	Penalty/Interest	<u>Amount</u>	Total Due
Due By:	01/31/2017	0.00	903.63	903.63
	02/28/2017	9.04	903.63	912.67
	03/31/2017	18.07	903.63	921.70

TOTAL TAXES DUE

\$903.63

Apply For Third Party Notification By: 12/15/2017

Taxes paid by _____CA CI

CHECK BOX [] AND RETURN ENTIRE BILL FOR RECEIPT

Bill No. 000121 2017 TOWN & COUNTY TAXES 044200 22.002-3-4.19 RECEIVER'S STUB Town of: Freedom 903.63 Bank Code Pay By: 01/31/2017 0.00 903.63 School: Yorkshire/pioneer 02/28/2017 9.04 903.63 912.67 Property Address: TOTAL TAXES DUE Maple Grove Rd 03/31/2017 18.07 903.63 921.70 \$903.63

BLOCK GARY C. BLOCK DAWN K. 222 STENZIL STREET NORTH TONAWANDA, NY 14120



* For Fiscal Year 01/01/2017 to 12/31/2017

* Warrant Date 01/01/2017

Bill No. Sequence No.

000122

Page No.

125 1 of 1

MAKE CHECKS PAYABLE TO:

Freedom Tax Collector 1188 Eagle Street POB 89 Sandusky, NY 14133

716-492-0961 ext 1

TO PAY IN PERSON

1188 Eagle St Mon 9:00AM-1PM Wed noon-3PM (Jan only) Thurs 12-3PM (Jan only) & 6-8

Fri 9:00AM-1PM Sat 9:00AM - Noon

Blooming Hill Inc Meg Lawrence Treas. 46 Šummit Ave Buffalo, NY 14214

SWIS S/B/L ADDRESS & LEGAL DESCRIPTION & CK DIGIT

6.004-1-11 044200

Address: 8111 Scotch/ Blooming Hill Rd

Town of: Freedom

School: Yorkshire/pioneer

NYS Tax & Finance School District Code:

119,500

100.00

119,500

312 - Vac w/imprv Roll Sect. 1

Parcel Acreage: 164.75

Account No.

Bank Code

CNTY 21,300,484 **Estimated State Aid:**

TOWN 92,000

PROPERTY TAXPAYER'S BILL OF RIGHTS

The Total Assessed Value of this property is:

The Uniform Percentage of Value used to establish assessments in your municipality was: The assessor estimates the Full Market Value of this property as of July 1, 2015 was:

If you feel your assessment is too high, you have the right to seek a reduction in the future. For further information, please talk to your assessor or go to www.cattco.org/real_property. Please note that the period for filing complaints on the above assessment has passed.

Value Tax Purpose Full Value Estimate Value Exemption Exemption Tax Purpose Full Value Estimate

PROPERTY TAXES		% Change From	Taxable Assessed Value or Units	Rates per \$1000			
Taxing Purpose	Total Tax Levy	Prior Year		or per Unit	Tax Amount		
County Tax - 2017	54,596,538	2.2	119,500.00	12.854959	1,536.17		
Town Tax - 2017	486,474	0.5	119,500.00	4.152014	496.17		
Arcade Fire TOTAL	45,669	-13.8	119,500.00	.542396	64.82		
If 65 or over, and this is your p	If 65 or over, and this is your primary residence, you may be						
eligible for a Sr. Citizen exemp	tion. You must apply by 3/1.						
For more information, call your	assessor at 716/492-0961						

Property description(s): 07 06 03 Blooming Hill Sub Div

PENALTY SCHEDULE	Penaity/Interest	<u>Amount</u>	Total Due
Due By: 01/31/2017	0.00	2,097.16	2,097.16
02/28/2017	20.97	2,097.16	2,118.13
03/31/2017	41.94	2,097.16	2,139.10

TOTAL TAXES DUE

\$2,097.16

Apply For Third Party Notification By: 12/15/2017

8111 Scotch/ Blooming Hill Rd

Freedom

Yorkshire/pioneer

CHECK BOX [] AND RETURN ENTIRE BILL FOR RECEIPT

2017 TOWN & COUNTY TAXES RECEIVER'S STUB Pay By: 01/31/2017

02/28/2017

03/31/2017

0.00 2.097.16

20.97

41.94

2.097.16 2,118.13 2,139.10

000122 6.004-1-11

044200 **Bank Code**

Bill No.

TOTAL TAXES DUE

\$2,097.16

Blooming Hill Inc Meg Lawrence Treas. 46 Summit Ave Buffalo, NY 14214

Town of:

School:

Property Address:



2,097.16

2,097.16

* For Fiscal Year 01/01/2017 to 12/31/2017

* Warrant Date 01/01/2017

Bill No. Sequence No.

000123

Page No.

126 1 of 1

MAKE CHECKS PAYABLE TO:

Freedom Tax Collector 1188 Eagle Street POB 89 Sandusky, NY 14133

716-492-0961 ext 1

TO PAY IN PERSON

Sat 9:00AM - Noon

1188 Eagle St Mon 9:00AM-1PM Wed noon-3PM (Jan only) Thurs 12-3PM (Jan only) & 6-8 Fri 9:00AM-1PM

Blv Alan

10781 Sandbank Rd Rd Freedom, NY 14065

SWIS S/B/L ADDRESS & LEGAL DESCRIPTION & CK DIGIT

14.003-1-18.2 044200 Address: Sandbank Rd Town of: Freedom

School: Yorkshire/pioneer

NYS Tax & Finance School District Code:

314 - Rural vac<10 Roll Sect. 1

Parcel Acreage: 131.30 Account No. 1563

Bank Code

CNTY 21,300,484 **Estimated State Aid:**

144,700

100.00

144,700

TOWN 92,000

PROPERTY TAXPAYER'S BILL OF RIGHTS

The Total Assessed Value of this property is:

The Uniform Percentage of Value used to establish assessments in your municipality was: The assessor estimates the Full Market Value of this property as of July 1, 2015 was:

If you feel your assessment is too high, you have the right to seek a reduction in the future. For further information, please talk to your assessor or go to www.cattco.org/real_property. Please note that the period for filing complaints

on the above assessment has passed.

For more information, call your assessor at 716/492-0961

Exemption	<u>Value</u> <u>Tax Purpose</u> <u>F</u>	ull Value Estimate	Exemption	Value	Tax Purpose	Full Value Estimate
Ag Dist	37,780 CO/TOWN/SCH	37,780				

PROPERTY TAXES	<u>S</u>		% Change From	Taxable Assessed Value or Units	Rates per \$1000	
Taxing Purpose		Total Tax Levy	Prior Year		or per Unit	Tax Amount
County Tax - 2017		54,596,538	2.2	106,920.00	12.854959	1,374.45
Town Tax - 2017		486,474	0.5	106,920.00	4.152014	443.93
Famersville Fire	TOTAL	18,920	-6.8	144,700.00	.922197	133.44
If 65 or over, and this is your primary residence, you may be						
eligible for a Sr. Citiz	en exemption.	You must apply by 3/1.				

MAY BE SUBJECT TO PAYMENT UNDER AG DIST LAW UNTIL 2020

Property description(s): 35 06 03

Penaity/Interest	<u>Amount</u>	<u> 1 otai Due</u>
0.00	1,951.82	1,951.82
19.52	1,951.82	1,971.34
39.04	1,951.82	1,990.86
	0.00 19.52	0.00 1,951.82 19.52 1,951.82

TOTAL TAXES DUE

\$1,951.82

Apply For Third Party Notification By: 12/15/2017

CHECK BOX [] AND RETURN ENTIRE BILL FOR RECEIPT

Bill No. 000123 2017 TOWN & COUNTY TAXES 044200 14.003-1-18.2 RECEIVER'S STUB Town of: Freedom 1,951.82 Bank Code Pay By: 01/31/2017 0.00 1.951.82 School: Yorkshire/pioneer 02/28/2017 19.52 1,951.82 1,971.34 Property Address: TOTAL TAXES DUE Sandbank Rd 39.04 1,951.82 1,990.86 03/31/2017 \$1,951.82

Bly Alan 10781 Sandbank Rd Rd Freedom, NY 14065



* For Fiscal Year 01/01/2017 to 12/31/2017

* Warrant Date 01/01/2017

Bill No. Sequence No.

000124

Page No.

127 1 of 1

MAKE CHECKS PAYABLE TO:

Freedom Tax Collector 1188 Eagle Street POB 89 Sandusky, NY 14133

716-492-0961 ext 1

TO PAY IN PERSON

1188 Eagle St Mon 9:00AM-1PM Wed noon-3PM (Jan only) Thurs 12-3PM (Jan only) & 6-8

Fri 9:00AM-1PM Sat 9:00AM - Noon

Blv Alan L

10781 Sandbank Rd Freedom, NY 14065

SWIS S/B/L ADDRESS & LEGAL DESCRIPTION & CK DIGIT

14.003-1-20.3 044200

Address: 10781 Sandbank Rd

Town of: Freedom

School: Yorkshire/pioneer

NYS Tax & Finance School District Code:

203,500

100.00

203,500

240 - Rural res Roll Sect. 1

24.00

Parcel Acreage: Account No. 0986

Bank Code

Estimated State Aid:

CNTY 21,300,484

TOWN 92,000

PROPERTY TAXPAYER'S BILL OF RIGHTS

The Total Assessed Value of this property is:

The Uniform Percentage of Value used to establish assessments in your municipality was: The assessor estimates the Full Market Value of this property as of July 1, 2015 was:

If you feel your assessment is too high, you have the right to seek a reduction in the future. For further information, please talk to your assessor or go to www.cattco.org/real_property. Please note that the period for filing complaints on the above assessment has passed.

Value Tax Purpose Full Value Estimate Value Exemption Exemption Tax Purpose Full Value Estimate

PROPERTY TAXES Taxing Purpose	<u>S</u>	Total Tax Levy	% Change From Prior Year	Taxable Assessed Value or Units	Rates per \$1000 or per Unit	Tax Amount
Taxing I ut post		Total Tax Levy	11101 I Cai		or per cint	1 ax Amount
County Tax - 2017		54,596,538	2.2	203,500.00	12.854959	2,615.98
Town Tax - 2017		486,474	0.5	203,500.00	4.152014	844.93
Famersville Fire	TOTAL	18,920	-6.8	203,500.00	.922197	187.67
If 65 or over, and this	is your prima	ary residence, you may be				
eligible for a Sr. Citizen exemption. You must apply by 3/1.						
For more information	, call your ass	sessor at 716/492-0961				

Property description(s): 36 06 03

Ff 835.00

PENALTY SCHEDULE Penalty/Interest Amount **Total Due** Due By: 01/31/2017 3,648.58 3.648.58 0.0002/28/2017 3,648.58 3,685.07 36.49 03/31/2017 72.97 3,648.58 3,721.55

TOTAL TAXES DUE

\$3,648.58

Apply For Third Party Notification By: 12/15/2017

Freedom

Yorkshire/pioneer

10781 Sandbank Rd

CHECK BOX [] AND RETURN ENTIRE BILL FOR RECEIPT

2017 TOWN & COUNTY TAXES RECEIVER'S STUB

0.00 3,648.58 36.49 3,648.58 Bill No. 044200 14.003-1-20.3

000124

Pay By: 01/31/2017 **Bank Code** 3,648.58

> 02/28/2017 3,685.07 03/31/2017 72.97 3,648.58 3,721.55

TOTAL TAXES DUE \$3,648.58

Bly Alan L 10781 Sandbank Rd Freedom, NY 14065

Town of:

School:

Property Address:



* For Fiscal Year 01/01/2017 to 12/31/2017

* Warrant Date 01/01/2017

Bill No. Sequence No.

000125

Page No.

128 1 of 1

MAKE CHECKS PAYABLE TO:

Freedom Tax Collector 1188 Eagle Street POB 89 Sandusky, NY 14133

716-492-0961 ext 1

TO PAY IN PERSON

1188 Eagle St Mon 9:00AM-1PM Wed noon-3PM (Jan only) Thurs 12-3PM (Jan only) & 6-8 Fri 9:00AM-1PM Sat 9:00AM - Noon

Blv Joan Skretny Elaine S 11639 Rte 98

PO Box 15 Sandusky, NY 14133

SWIS S/B/L ADDRESS & LEGAL DESCRIPTION & CK DIGIT

6.003-2-14 044200 Address: 11639 Rte 98 Town of: Freedom

School: Yorkshire/pioneer

NYS Tax & Finance School District Code:

210 - 1 Family Res Roll Sect. 1 **Parcel Dimensions:** 160.00 X 390.00

Account No.

Bank Code

Estimated State Aid:

CNTY 21,300,484

TOWN 92,000

PROPERTY TAXPAYER'S BILL OF RIGHTS

The Total Assessed Value of this property is:

For more information, call your assessor at 716/492-0961

The Uniform Percentage of Value used to establish assessments in your municipality was: The assessor estimates the Full Market Value of this property as of July 1, 2015 was:

If you feel your assessment is too high, you have the right to seek a reduction in the future. For further information,

106,200

106,200 100.00

please talk to your assessor or go to www.cattco.org/real_property. Please note that the period for filing complaints on the above assessment has passed.

Exemption	<u>Value</u> <u>Tax Purpose</u>	Full Value Estimate	Exemption	<u>Value</u> <u>Tax Purpose</u>	Full Value Estimate
Aged C/t	53,100 COUNTY	53,100	Aged C/t	53,100 TOWN	53,100

PROPERTY TAX	<u>ES</u>		% Change From	Taxable Assessed Value or Units	Rates per \$1000		
Taxing Purpose		Total Tax Levy	<u>Prior Year</u>		<u>or per Unit</u>	Tax Amount	
County Tax - 2017		54,596,538	2.2	53,100.00	12.854959	682.60	
Town Tax - 2017		486,474	0.5	53,100.00	4.152014	220.47	
Arcade Fire	TOTAL	45,669	-13.8	106,200.00	.542396	57.60	
Light	TOTAL	2,500	0.0	106,200.00	.249813	26.53	
If 65 or over, and th	If 65 or over, and this is your primary residence, you may be						
eligible for a Sr. Cit	tizen exemption.	You must apply by 3/1.					

Property description(s): 07 06 04

Penalty/Interest	Amount	<u> 1 otal Due</u>
0.00	987.20	987.20
9.87	987.20	997.07
19.74	987.20	1,006.94
	0.00 9.87	0.00 987.20 9.87 987.20

TOTAL TAXES DUE

\$987.20

Apply For Third Party Notification By: 12/15/2017

CHECK BOX [] AND RETURN ENTIRE BILL FOR RECEIPT

Bill No. 000125 2017 TOWN & COUNTY TAXES 044200 RECEIVER'S STUB 6.003-2-14 Town of: Freedom Pay By: 01/31/2017 **Bank Code** 0.00 987.20 987.20 School: Yorkshire/pioneer 02/28/2017 9.87 987.20 997.07 Property Address: 11639 Rte 98 TOTAL TAXES DUE 03/31/2017 19.74 987.20 1,006.94 \$987.20

Bly Joan Skretny Elaine S 11639 Rte 98 PO Box 15 Sandusky, NY 14133



* For Fiscal Year 01/01/2017 to 12/31/2017

* Warrant Date 01/01/2017

Bill No. Sequence No.

Page No.

000126

129 1 of 1

MAKE CHECKS PAYABLE TO:

Freedom Tax Collector 1188 Eagle Street POB 89 Sandusky, NY 14133

716-492-0961 ext 1

TO PAY IN PERSON

1188 Eagle St Mon 9:00AM-1PM Wed noon-3PM (Jan only) Thurs 12-3PM (Jan only) & 6-8

Fri 9:00AM-1PM Sat 9:00AM - Noon

Bob Mckerrow & Sons Inc

PO Box 125

Sandusky, NY 14133

SWIS S/B/L ADDRESS & LEGAL DESCRIPTION & CK DIGIT

14.005-1-31.2 044200

Address: Eagle St Town of: Freedom

School: Yorkshire/pioneer

NYS Tax & Finance School District Code:

100

100.00

314 - Rural vac<10 Roll Sect. 1 **Parcel Dimensions:** 23.00 X 35.00

Account No.

Estimated State Aid:

Bank Code

CNTY 21,300,484

TOWN 92,000

PROPERTY TAXPAYER'S BILL OF RIGHTS

The Total Assessed Value of this property is:

For more information, call your assessor at 716/492-0961

The Uniform Percentage of Value used to establish assessments in your municipality was:

The assessor estimates the Full Market Value of this property as of July 1, 2015 was:

100 If you feel your assessment is too high, you have the right to seek a reduction in the future. For further information, please talk to your assessor or go to www.cattco.org/real_property. Please note that the period for filing complaints on the above assessment has passed.

Value Tax Purpose Full Value Estimate Value Exemption Exemption Tax Purpose Full Value Estimate

PROPERTY TAX	<u>ES</u>		% Change From	Taxable Assessed Value or Units	Rates per \$1000	
Taxing Purpose		Total Tax Levy	<u>Prior Year</u>		<u>or per Unit</u>	Tax Amount
County Tax - 2017		54,596,538	2.2	100.00	12.854959	1.29
Town Tax - 2017		486,474	0.5	100.00	4.152014	0.42
Arcade Fire	TOTAL	45,669	-13.8	100.00	.542396	0.05
Light	TOTAL	2,500	0.0	100.00	.249813	0.02
If 65 or over, and the	his is your prima	ry residence, you may be				
eligible for a Sr. Ci	tizen exemption.	You must apply by 3/1.				

Property description(s): 38 06 03

PENALTY SCH	EDULE <u>Penaity/Intere</u>	<u>est</u> <u>Amount</u>	Total Due
Due By: 01/31/20	0.00	1.78	1.78
02/28/20	0.02	1.78	1.80
03/31/20	0.04	1.78	1.82

TOTAL TAXES DUE

\$1.78

Apply For Third Party Notification By: 12/15/2017

CHECK BOX [] AND RETURN ENTIRE BILL FOR RECEIPT

Bill No. 000126 2017 TOWN & COUNTY TAXES 044200 14.005-1-31.2 RECEIVER'S STUB Town of: Freedom 1.78 Bank Code Pay By: 01/31/2017 0.00 1.78 School: Yorkshire/pioneer 02/28/2017 0.02 1.78 1.80 Property Address: TOTAL TAXES DUE Eagle St 03/31/2017 0.04 1.78 1.82 \$1.78

Bob Mckerrow & Sons Inc PO Box 125

Sandusky, NY 14133



* For Fiscal Year 01/01/2017 to 12/31/2017

* Warrant Date 01/01/2017

Bill No. Sequence No.

000127 130

Page No. 1 of 1

MAKE CHECKS PAYABLE TO:

Freedom Tax Collector 1188 Eagle Street POB 89 Sandusky, NY 14133

716-492-0961 ext 1

TO PAY IN PERSON

1188 Eagle St Mon 9:00AM-1PM Wed noon-3PM (Jan only) Thurs 12-3PM (Jan only) & 6-8

Fri 9:00AM-1PM Sat 9:00AM - Noon

Bob McKerrow & Sons Inc

PO Box 125

Sandusky, NY 14133

SWIS S/B/L ADDRESS & LEGAL DESCRIPTION & CK DIGIT

14.005-1-34 044200 Address: 11460 Rte 98 Town of: Freedom

School: Yorkshire/pioneer

NYS Tax & Finance School District Code:

500

500

100.00

314 - Rural vac<10 Roll Sect. 1 **Parcel Dimensions:** 122.64 X 69.96

Account No.

Estimated State Aid:

Bank Code

CNTY 21,300,484

TOWN 92,000

PROPERTY TAXPAYER'S BILL OF RIGHTS

The Total Assessed Value of this property is:

The Uniform Percentage of Value used to establish assessments in your municipality was: The assessor estimates the Full Market Value of this property as of July 1, 2015 was:

If you feel your assessment is too high, you have the right to seek a reduction in the future. For further information, please talk to your assessor or go to www.cattco.org/real_property. Please note that the period for filing complaints

on the above assessment has passed.

For more information, call your assessor at 716/492-0961

Value Tax Purpose Full Value Estimate Value Exemption Exemption Tax Purpose Full Value Estimate

PROPERTY TAX	<u>ES</u>	m	% Change From	Taxable Assessed Value or Units	Rates per \$1000	
Taxing Purpose		Total Tax Levy	<u>Prior Year</u>		<u>or per Unit</u>	Tax Amount
County Tax - 2017		54,596,538	2.2	500.00	12.854959	6.43
Town Tax - 2017		486,474	0.5	500.00	4.152014	2.08
Arcade Fire	TOTAL	45,669	-13.8	500.00	.542396	0.27
Light	TOTAL	2,500	0.0	500.00	.249813	0.12
If 65 or over, and this is your primary residence, you may be						
eligible for a Sr. Citizen exemption. You must apply by 3/1.						

Property description(s): 38 06 03

Penaity/Interest	<u>Amount</u>	<u> 1 otai Due</u>
0.00	8.90	8.90
0.09	8.90	8.99
0.18	8.90	9.08
	0.00 0.09	0.00 8.90 0.09 8.90

TOTAL TAXES DUE

\$8.90

Apply For Third Party Notification By: 12/15/2017

CHECK BOX [] AND RETURN ENTIRE BILL FOR RECEIPT

Bill No. 000127 2017 TOWN & COUNTY TAXES 044200 RECEIVER'S STUB 14.005-1-34 Town of: Freedom Pay By: 01/31/2017 **Bank Code** 0.00 8.90 8.90 School: Yorkshire/pioneer 02/28/2017 0.09 8.90 8.99 Property Address: 11460 Rte 98 TOTAL TAXES DUE 03/31/2017 0.18 8.90 9.08 \$8.90

Bob McKerrow & Sons Inc

PO Box 125

Sandusky, NY 14133



* For Fiscal Year 01/01/2017 to 12/31/2017

* Warrant Date 01/01/2017

Bill No. Sequence No.

000128 131

Page No. 1 of 1

MAKE CHECKS PAYABLE TO:

Freedom Tax Collector 1188 Eagle Street POB 89 Sandusky, NY 14133

TO PAY IN PERSON 1188 Eagle St Mon 9:00AM-1PM Wed noon-3PM (Jan only)

Thurs 12-3PM (Jan only) & 6-8

Fri 9:00AM-1PM Sat 9:00AM - Noon

716-492-0961 ext 1

PO Box 125

Sandusky, NY 14133

Bob McKerrow & Sons, Inc.

SWIS S/B/L ADDRESS & LEGAL DESCRIPTION & CK DIGIT

14.005-1-35 044200

Address: Rte 98 Town of: Freedom

School: Yorkshire/pioneer

NYS Tax & Finance School District Code:

68,800

100.00

68,800

411 - Apartment Roll Sect. 1 **Parcel Dimensions:** 125.00 X 140.00

Account No.

Bank Code

Estimated State Aid:

CNTY 21,300,484

TOWN 92,000

PROPERTY TAXPAYER'S BILL OF RIGHTS

The Total Assessed Value of this property is:

The Uniform Percentage of Value used to establish assessments in your municipality was: The assessor estimates the Full Market Value of this property as of July 1, 2015 was:

If you feel your assessment is too high, you have the right to seek a reduction in the future. For further information, please talk to your assessor or go to www.cattco.org/real_property. Please note that the period for filing complaints

on the above assessment has passed.

For more information, call your assessor at 716/492-0961

Value Tax Purpose Full Value Estimate Value Exemption Exemption Tax Purpose Full Value Estimate

PROPERTY TAXI	<u>ES</u>		% Change From	Taxable Assessed Value or Units	Rates per \$1000	
Taxing Purpose		Total Tax Levy	Prior Year		or per Unit	Tax Amount
County Tax - 2017		54,596,538	2.2	68,800.00	12.854959	884.42
Town Tax - 2017		486,474	0.5	68,800.00	4.152014	285.66
Arcade Fire	TOTAL	45,669	-13.8	68,800.00	.542396	37.32
Light	TOTAL	2,500	0.0	68,800.00	.249813	17.19
If 65 or over, and this is your primary residence, you may be						
eligible for a Sr. Citizen exemption. You must apply by 3/1.						

Property description(s): 38 06 03

Penalty/Interest	<u>Amount</u>	Total Due
0.00	1,224.59	1,224.59
12.25	1,224.59	1,236.84
24.49	1,224.59	1,249.08
	0.00 12.25	0.00 1,224.59 12.25 1,224.59

TOTAL TAXES DUE

\$1,224.59

Apply For Third Party Notification By: 12/15/2017

CHECK BOX [] AND RETURN ENTIRE BILL FOR RECEIPT

Bill No. 000128 2017 TOWN & COUNTY TAXES 044200 RECEIVER'S STUB 14.005-1-35 Town of: Freedom Pay By: 01/31/2017 **Bank Code** 0.00 1,224.59 1.224.59 School: Yorkshire/pioneer 02/28/2017 12.25 1,224.59 1,236.84 Property Address: TOTAL TAXES DUE Rte 98 03/31/2017 24.49 1,224.59 1,249.08 \$1,224.59

Bob McKerrow & Sons, Inc.

PO Box 125

Sandusky, NY 14133



* For Fiscal Year 01/01/2017 to 12/31/2017

* Warrant Date 01/01/2017

Bill No. Sequence No.

000129 132

Page No. 1 of 1

MAKE CHECKS PAYABLE TO: Freedom Tax Collector

1188 Eagle Street POB 89 Sandusky, NY 14133

716-492-0961 ext 1

TO PAY IN PERSON

1188 Eagle St Mon 9:00AM-1PM Wed noon-3PM (Jan only) Thurs 12-3PM (Jan only) & 6-8

Fri 9:00AM-1PM Sat 9:00AM - Noon

Boberg Agnes

Boberg, Daniel; Boberg, Alan;

2298 Edmunds Rd Freedom, NY 14042 SWIS S/B/L ADDRESS & LEGAL DESCRIPTION & CK DIGIT

13.004-1-2.1 044200

Address: 2298 Edmunds Rd

Town of: Freedom

Yorkshire/pioneer School:

NYS Tax & Finance School District Code:

96,400

100.00

210 - 1 Family Res Roll Sect. 1

Parcel Acreage: Account No.

2.00

Bank Code

Estimated State Aid:

CNTY 21,300,484

TOWN 92,000

PROPERTY TAXPAYER'S BILL OF RIGHTS

The Total Assessed Value of this property is:

The Uniform Percentage of Value used to establish assessments in your municipality was: The assessor estimates the Full Market Value of this property as of July 1, 2015 was:

96,400 If you feel your assessment is too high, you have the right to seek a reduction in the future. For further information, please talk to your assessor or go to www.cattco.org/real_property. Please note that the period for filing complaints

on the above assessment has passed.

Exemption	<u>Value</u> <u>Tax Purpose</u>	Full Value Estimate	Exemption	Value	Tax Purpose	Full Value Estimate
Aged C/t/s	48,200 COUNTY	48,200	Aged C/t/s	48,200) TOWN	48,200

PROPERTY TAX	<u>ES</u>		% Change From	Taxable Assessed Value or Units	Rates per \$1000	
Taxing Purpose		Total Tax Levy	Prior Year		or per Unit	Tax Amount
County Tax - 2017		54,596,538	2.2	48,200.00	12.854959	619.61
Town Tax - 2017		486,474	0.5	48,200.00	4.152014	200.13
Delevan Fire	TOTAL	10,000	0.0	96,400.00	.422232	40.70
If 65 or over, and this is your primary residence, you may be						
eligible for a Sr. Citizen exemption. You must apply by 3/1.						
For more information	on call your asse	ssor at 716/492-0961				

Property description(s): 12/20 06 04

PENALTY SCHEDULE	Penalty/Interest	Amount	Total Due
Due By: 01/31/2017	0.00	860.44	860.44
02/28/2017	8.60	860.44	869.04
03/31/2017	17.21	860.44	877.65

TOTAL TAXES DUE

\$860.44

Apply For Third Party Notification By: 12/15/2017

CHECK BOX [] AND RETURN ENTIRE BILL FOR RECEIPT

Bill No. 000129 2017 TOWN & COUNTY TAXES 044200 13.004-1-2.1 RECEIVER'S STUB Freedom Town of: Pay By: 01/31/2017 **Bank Code** 0.00 860.44 860.44 School: Yorkshire/pioneer 02/28/2017 8.60 860.44 869.04 Property Address: 2298 Edmunds Rd TOTAL TAXES DUE 03/31/2017 17.21 860.44 877.65 \$860.44

Boberg Agnes Boberg, Daniel; Boberg, Alan; 2298 Edmunds Rd Freedom, NY 14042



* For Fiscal Year 01/01/2017 to 12/31/2017

Bill No. Sequence No.

000130 133

Page No.

1 of 1

MAKE CHECKS PAYABLE TO:

* Warrant Date 01/01/2017

Freedom Tax Collector 1188 Eagle Street POB 89 Sandusky, NY 14133

716-492-0961 ext 1

PROPERTY TAXES

TO PAY IN PERSON

1188 Eagle St Mon 9:00AM-1PM Wed noon-3PM (Jan only) Thurs 12-3PM (Jan only) & 6-8

Fri 9:00AM-1PM Sat 9:00AM - Noon

Boberg Alan F Boberg Georgette E 2322 Edmunds Rd Delevan, NY 14042

SWIS S/B/L ADDRESS & LEGAL DESCRIPTION & CK DIGIT

13.004-1-2.2 044200 Address: 2322 Edmunds Rd

Town of: Freedom

School: Yorkshire/pioneer

NYS Tax & Finance School District Code:

333,400

100.00

333,400

Rates per \$1000

112 - Dairy farm Roll Sect. 1

Parcel Acreage: 195.75 Account No. 1127

Value

Bank Code

CNTY 21,300,484 **Estimated State Aid:**

Tax Purpose

TOWN 92,000

Full Value Estimate

PROPERTY TAXPAYER'S BILL OF RIGHTS

The Total Assessed Value of this property is:

The Uniform Percentage of Value used to establish assessments in your municipality was:

The assessor estimates the Full Market Value of this property as of July 1, 2015 was:

If you feel your assessment is too high, you have the right to seek a reduction in the future. For further information, please talk to your assessor or go to www.cattco.org/real_property. Please note that the period for filing complaints on the above assessment has passed.

% Change From

For more information, call your assessor at 716/492-0961

Value Tax Purpose Full Value Estimate Exemption Ag D

Distout	99,330 CO/TOWN/SCH	99,330

Taxing Purpose		Total Tax Levy	Prior Year		or per Unit	Tax Amount
County Tax - 2017	7	54,596,538	2.2	234,070.00	12.854959	3,008.96
Town Tax - 2017		486,474	0.5	234,070.00	4.152014	971.86
Delevan Fire	TOTAL	10,000	0.0	333,400.00	.422232	140.77
If 65 or over, and t	his is your prima	ry residence, you may be				
eligible for a Sr. C	itizen exemption	You must apply by 3/1				

MAY BE SUBJECT TO PAYMENT UNDER AG DIST LAW UNTIL 2023

Property description(s): 12/20 06 04

Penalty/Interest	<u>Amount</u>	Total Due
0.00	4,121.59	4,121.59
41.22	4,121.59	4,162.81
82.43	4,121.59	4,204.02
	0.00 41.22	41.22 4,121.59

TOTAL TAXES DUE

82.43

Exemption

Taxable Assessed Value or Units

\$4,121.59

000130

\$4,121.59

044200 13.004-1-2.2

TOTAL TAXES DUE

Bill No.

Bank Code

Apply For Third Party Notification By: 12/15/2017

4,204.02

CHECK BOX [] AND RETURN ENTIRE BILL FOR RECEIPT

2017 TOWN & COUNTY TAXES RECEIVER'S STUB Town of: Freedom Pay By: 01/31/2017 0.00 4.121.59 4.121.59 School: Yorkshire/pioneer 02/28/2017 41.22 4,121.59 4,162.81 Property Address: 2322 Edmunds Rd

03/31/2017

Boberg Alan F Boberg Georgette E 2322 Edmunds Rd Delevan, NY 14042

4,121.59

* For Fiscal Year 01/01/2017 to 12/31/2017

PROPERTY TAXPAYER'S BILL OF RIGHTS

The Total Assessed Value of this property is:

* Warrant Date 01/01/2017

Bill No. Sequence No. Page No.

000131 134

1 of 1

MAKE CHECKS PAYABLE TO:

Freedom Tax Collector 1188 Eagle Street POB 89 Sandusky, NY 14133

716-492-0961 ext 1

TO PAY IN PERSON

1188 Eagle St Mon 9:00AM-1PM Wed noon-3PM (Jan only) Thurs 12-3PM (Jan only) & 6-8

Fri 9:00AM-1PM Sat 9:00AM - Noon

Boberg Daniel F 11123 Brown School House Freedom, NY 14065

SWIS S/B/L ADDRESS & LEGAL DESCRIPTION & CK DIGIT

13.002-1-21.1 044200

Address: 11123 Brown School House Rd

Town of: Freedom

School: Yorkshire/pioneer

NYS Tax & Finance School District Code:

112 - Dairy farm Roll Sect. 1

Parcel Acreage: 0065

216.32

Account No.

Bank Code

Estimated State Aid:

CNTY 21,300,484

TOWN 92,000

324,600

100.00

The Uniform Percentage of Value used to establish assessments in your municipality was: The assessor estimates the Full Market Value of this property as of July 1, 2015 was: 324,600

If you feel your assessment is too high, you have the right to seek a reduction in the future. For further information, please talk to your assessor or go to www.cattco.org/real_property. Please note that the period for filing complaints on the above assessment has passed.

Value Tax Purpose Full Value Estimate Value Exemption Exemption Tax Purpose Full Value Estimate Ag Dist 91,380 CO/TOWN/SCH 91,380

PROPERTY TAX Taxing Purpose		Total Tax Levy	% Change From <u>Prior Year</u>	Taxable Assessed Value or Units	Rates per \$1000 or per Unit	Tax Amount
County Tax - 2017	7	54,596,538	2.2	233,220.00	12.854959	2,998.03
Town Tax - 2017		486,474	0.5	233,220.00	4.152014	968.33
Arcade Fire	TOTAL	45,669	-13.8	324,600.00	.542396	176.06
If 65 or over, and this is your primary residence, you may be						
eligible for a Sr. C	itizen exemption	You must apply by 3/1				

MAY BE SUBJECT TO PAYMENT UNDER AG DIST LAW UNTIL 2020

For more information, call your assessor at 716/492-0961

Property description(s): 13 06 04

PENALTY SCHEDULE	Penalty/Interest	<u>Amount</u>	Total Due
Due By: 01/31/2017	0.00	4,142.42	4,142.42
02/28/2017	41.42	4,142.42	4,183.84
03/31/2017	82.85	4,142.42	4,225.27

TOTAL TAXES DUE

\$4,142.42

Apply For Third Party Notification By: 12/15/2017

CHECK BOX [] AND RETURN ENTIRE BILL FOR RECEIPT

Bill No. 000131 2017 TOWN & COUNTY TAXES 044200 13.002-1-21.1 RECEIVER'S STUB Town of: Freedom Pay By: 01/31/2017 **Bank Code** 0.00 4.142.42 4.142.42 School: Yorkshire/pioneer 02/28/2017 41.42 4,142.42 4,183.84 Property Address: 11123 Brown School House Rd TOTAL TAXES DUE 03/31/2017 82.85 4,142.42 4,225.27 \$4,142.42

Boberg Daniel F 11123 Brown School House Freedom, NY 14065



* For Fiscal Year 01/01/2017 to 12/31/2017

MAKE CHECKS PAYABLE TO:

* Warrant Date 01/01/2017

Bill No. Sequence No.

000132 135

Page No. 1 of 1

TO PAY IN PERSON

Sat 9:00AM - Noon

Freedom Tax Collector 1188 Eagle Street POB 89 Sandusky, NY 14133

716-492-0961 ext 1

1188 Eagle St Mon 9:00AM-1PM Wed noon-3PM (Jan only) Thurs 12-3PM (Jan only) & 6-8 Fri 9:00AM-1PM

Town of: Freedom

044200

Address:

School: Yorkshire/pioneer

NYS Tax & Finance School District Code:

SWIS S/B/L ADDRESS & LEGAL DESCRIPTION & CK DIGIT

10716 Marble Springs Rd

13.004-1-11.3

210 - 1 Family Res Parcel Acreage: 3.20

Account No.

Bank Code

Roll Sect. 1

PROPERTY TAXPAYER'S BILL OF RIGHTS

Boberg Joseph F

Boberg Cindy S

Delevan, NY 14042

10716 Marble Springs Rd

Estimated State Aid:

CNTY 21,300,484 TOWN 92,000

The Total Assessed Value of this property is:

For more information, call your assessor at 716/492-0961

155,600

The Uniform Percentage of Value used to establish assessments in your municipality was: 100.00 The assessor estimates the Full Market Value of this property as of July 1, 2015 was: 155,600

If you feel your assessment is too high, you have the right to seek a reduction in the future. For further information, please talk to your assessor or go to www.cattco.org/real_property. Please note that the period for filing complaints on the above assessment has passed.

Value Tax Purpose Full Value Estimate Value Exemption Exemption Tax Purpose Full Value Estimate

PROPERTY TAXES Taxing Purpose	_	Total Tax Levy	% Change From <u>Prior Year</u>	Taxable Assessed Value or Units	Rates per \$1000 or per Unit	Tax Amount
County Tax - 2017		54,596,538	2.2	155,600.00	12.854959	2,000.23
Town Tax - 2017		486,474	0.5	155,600.00	4.152014	646.05
Delevan Fire	TOTAL	10,000	0.0	155,600.00	.422232	65.70
If 65 or over, and this is your primary residence, you may be						
eligible for a Sr. Citizen exemption. You must apply by 3/1.						

Property description(s): 19 06 05

Penaity/Interest	<u>Amount</u>	<u> 1 otai Due</u>
0.00	2,711.98	2,711.98
27.12	2,711.98	2,739.10
54.24	2,711.98	2,766.22
	0.00 27.12	0.00 2,711.98 27.12 2,711.98

TOTAL TAXES DUE

\$2,711.98

Apply For Third Party Notification By: 12/15/2017

CHECK BOX [] AND RETURN ENTIRE BILL FOR RECEIPT

Bill No. 000132 2017 TOWN & COUNTY TAXES 044200 13.004-1-11.3 RECEIVER'S STUB Freedom Town of: Pay By: 01/31/2017 **Bank Code** 0.00 2,711.98 2,711.98 School: Yorkshire/pioneer 02/28/2017 27.12 2,711.98 2,739.10 Property Address: 10716 Marble Springs Rd TOTAL TAXES DUE 03/31/2017 54.24 2,766.22 2.711.98 \$2,711.98

Boberg Joseph F Boberg Cindy S 10716 Marble Springs Rd Delevan, NY 14042



* For Fiscal Year 01/01/2017 to 12/31/2017

* Warrant Date 01/01/2017

Bill No. Sequence No. Page No.

000133

136 1 of 1

MAKE CHECKS PAYABLE TO:

Freedom Tax Collector 1188 Eagle Street POB 89 Sandusky, NY 14133

716-492-0961 ext 1

TO PAY IN PERSON

Sat 9:00AM - Noon

1188 Eagle St Mon 9:00AM-1PM Wed noon-3PM (Jan only) Thurs 12-3PM (Jan only) & 6-8 Fri 9:00AM-1PM

Bonds Heidi L 100 Electric Ave Rochester, NY 14643

SWIS S/B/L ADDRESS & LEGAL DESCRIPTION & CK DIGIT

14.002-2-37.1 044200 Address: 11233 Scotch Rd Town of: Freedom

School: Yorkshire/pioneer

NYS Tax & Finance School District Code:

37,300

100.00

37,300

270 - Mfg housing Roll Sect. 1 Parcel Acreage: 1.60

Account No.

Bank Code

Estimated State Aid:

CNTY 21,300,484

TOWN 92,000

PROPERTY TAXPAYER'S BILL OF RIGHTS

The Total Assessed Value of this property is:

The Uniform Percentage of Value used to establish assessments in your municipality was: The assessor estimates the Full Market Value of this property as of July 1, 2015 was:

If you feel your assessment is too high, you have the right to seek a reduction in the future. For further information, please talk to your assessor or go to www.cattco.org/real_property. Please note that the period for filing complaints on the above assessment has passed.

Value Tax Purpose Full Value Estimate Value Exemption Exemption Tax Purpose Full Value Estimate

PROPERTY TAXE Taxing Purpose	<u>ES</u>	Total Tax Levy	% Change From <u>Prior Year</u>	Taxable Assessed Value or Units	Rates per \$1000 or per Unit	Tax Amount
County Tax - 2017		54,596,538	2.2	37,300.00	12.854959	479.49
Town Tax - 2017		486,474	0.5	37,300.00	4.152014	154.87
School Relevy						554.40
Arcade Fire	TOTAL	45,669	-13.8	37,300.00	.542396	20.23
If 65 or over, and thi	is is your prima	ry residence, you may be				

eligible for a Sr. Citizen exemption. You must apply by 3/1. For more information, call your assessor at 716/492-0961 Taxes from one or more prior levies remain due and owing. For payment information contact the County Treasurers

Office at 716/701-3296 or 716/938-2290.

Town of:

School:

Property Address:

CONTINUED FAILURE TO PAY ALL OF THE TAXES LEVIED AGAINST THE

PROPERTY WILL RESULT IN THE LOSS OF YOUR PROPERTY.

Ff 108.80 Property description(s): 05 06 03

PENALTY SCHEDULE	Penalty/Interest	Amount	Total Due
Due By: 01/31/2017	0.00	1,208.99	1,208.99
02/28/2017	12.09	1,208.99	1,221.08
03/31/2017	24.18	1,208.99	1,233.17

TOTAL TAXES DUE

\$1,208.99

000133

Apply For Third Party Notification By: 12/15/2017

Freedom

Yorkshire/pioneer

11233 Scotch Rd

CHECK BOX [] AND RETURN ENTIRE BILL FOR RECEIPT

2017 TOWN & COUNTY TAXES RECEIVER'S STUB

Pay By: 01/31/2017 0.00 1,208,99 1,208,99 02/28/2017 12.09 1,208.99 1,221.08 03/31/2017 24.18 1,208.99 1,233.17

TOTAL TAXES DUE \$1,208.99

044200 14.002-2-37.1

Bill No.

Bank Code

Bonds Heidi L 100 Electric Ave Rochester, NY 14643 ** Prior Taxes Due **



* For Fiscal Year 01/01/2017 to 12/31/2017

* Warrant Date 01/01/2017

Bill No. Sequence No.

2.83

000134 137

Page No. 1 of 1

MAKE CHECKS PAYABLE TO:

Freedom Tax Collector 1188 Eagle Street POB 89 Sandusky, NY 14133

716-492-0961 ext 1

TO PAY IN PERSON

1188 Eagle St Mon 9:00AM-1PM Wed noon-3PM (Jan only) Thurs 12-3PM (Jan only) & 6-8 Fri 9:00AM-1PM

Sat 9:00AM - Noon

Bookmiller Charles F Bookmiller Kathleen A 11801 Sparks Rd Freedom, NY 14065

SWIS S/B/L ADDRESS & LEGAL DESCRIPTION & CK DIGIT

6.003-1-8 044200

Address: 11801 Sparks Rd

Town of: Freedom

School: Yorkshire/pioneer

NYS Tax & Finance School District Code:

25,100

100.00

270 - Mfg housing Roll Sect. 1 Parcel Acreage:

Account No.

Estimated State Aid:

Bank Code

CNTY 21,300,484

TOWN 92,000

PROPERTY TAXPAYER'S BILL OF RIGHTS

The Total Assessed Value of this property is:

The Uniform Percentage of Value used to establish assessments in your municipality was:

The assessor estimates the Full Market Value of this property as of July 1, 2015 was:

25,100 If you feel your assessment is too high, you have the right to seek a reduction in the future. For further information, please talk to your assessor or go to www.cattco.org/real_property. Please note that the period for filing complaints

on the above assessment has passed.

For more information, call your assessor at 716/492-0961

Value Tax Purpose Full Value Estimate Value Exemption Exemption Tax Purpose Full Value Estimate 3,765 CO/TOWN/SCH Vetwar Cts 3,765

PROPERTY TAXI Taxing Purpose	<u>ES</u>	Total Tax Levy	% Change From <u>Prior Year</u>	Taxable Assessed Value or Units	Rates per \$1000 or per Unit	Tax Amount
County Tax - 2017		54,596,538	2.2	21,335.00	12.854959	274.26
Town Tax - 2017		486,474	0.5	21,335.00	4.152014	88.58
Arcade Fire	TOTAL	45,669	-13.8	25,100.00	.542396	13.61
If 65 or over, and this is your primary residence, you may be						
eligible for a Sr. Citizen exemption. You must apply by 3/1.						

Property description(s): 07 06 04

PENALTY SCHEDULE	Penaity/Interest	<u>Amount</u>	Total Due
Due By: 01/31/2017	0.00	376.45	376.45
02/28/2017	3.76	376.45	380.21
03/31/2017	7.53	376.45	383.98

TOTAL TAXES DUE

\$376.45

Apply For Third Party Notification By: 12/15/2017

CHECK BOX [] AND RETURN ENTIRE BILL FOR RECEIPT

Bill No. 000134 2017 TOWN & COUNTY TAXES 044200 RECEIVER'S STUB 6.003-1-8 Freedom Town of: Pay By: 01/31/2017 **Bank Code** 0.00 376.45 376.45 School: Yorkshire/pioneer 02/28/2017 3.76 376.45 380.21 Property Address: TOTAL TAXES DUE 11801 Sparks Rd 03/31/2017 7.53 376.45 383.98 \$376.45

Bookmiller Charles F Bookmiller Kathleen A 11801 Sparks Rd Freedom, NY 14065



* For Fiscal Year 01/01/2017 to 12/31/2017

* Warrant Date 01/01/2017

Bill No. Sequence No.

000135 138

Page No.

1 of 1

MAKE CHECKS PAYABLE TO:

Freedom Tax Collector 1188 Eagle Street POB 89 Sandusky, NY 14133

716-492-0961 ext 1

TO PAY IN PERSON

1188 Eagle St Mon 9:00AM-1PM Wed noon-3PM (Jan only) Thurs 12-3PM (Jan only) & 6-8

Fri 9:00AM-1PM Sat 9:00AM - Noon

Boquard Gregg 2054 Cheeseman Hill Rd Delevan, NY 14042

SWIS S/B/L ADDRESS & LEGAL DESCRIPTION & CK DIGIT

22.002-2-8.2 044200

Address: 2054 Cheeseman Hill Rd

Town of: Freedom

School: Yorkshire/pioneer

NYS Tax & Finance School District Code:

182,600

100.00

182,600

210 - 1 Family Res Roll Sect. 1

Parcel Acreage:

Account No.

Bank Code

CNTY 21,300,484 **Estimated State Aid:**

9.45

TOWN 92,000

PROPERTY TAXPAYER'S BILL OF RIGHTS

The Total Assessed Value of this property is:

The Uniform Percentage of Value used to establish assessments in your municipality was: The assessor estimates the Full Market Value of this property as of July 1, 2015 was:

If you feel your assessment is too high, you have the right to seek a reduction in the future. For further information, please talk to your assessor or go to www.cattco.org/real_property. Please note that the period for filing complaints

on the above assessment has passed.

For more information, call your assessor at 716/492-0961

Value Tax Purpose Full Value Estimate Value Exemption Exemption Tax Purpose Full Value Estimate

PROPERTY TAXES	<u>S</u>	Takal Tan I ama	% Change From	Taxable Assessed Value or Units	Rates per \$1000	T A4
Taxing Purpose		Total Tax Levy	Prior Year		<u>or per Unit</u>	Tax Amount
County Tax - 2017		54,596,538	2.2	182,600.00	12.854959	2,347.32
Town Tax - 2017		486,474	0.5	182,600.00	4.152014	758.16
Delevan Fire	TOTAL	10,000	0.0	182,600.00	.422232	77.10
If 65 or over, and this is your primary residence, you may be						
eligible for a Sr. Citizen exemption. You must apply by 3/1.						

Property description(s): 10 06 04

Penalty/Interest	<u>Amount</u>	Total Due	
0.00	3,182.58	3,182.58	
31.83	3,182.58	3,214.41	
63.65	3,182.58	3,246.23	
	0.00 31.83	0.00 3,182.58 31.83 3,182.58	

TOTAL TAXES DUE

\$3,182.58

Apply For Third Party Notification By: 12/15/2017

CHECK BOX [] AND RETURN ENTIRE BILL FOR RECEIPT

Bill No. 000135 2017 TOWN & COUNTY TAXES 044200 22.002-2-8.2 RECEIVER'S STUB Freedom Town of: Pay By: 01/31/2017 **Bank Code** 0.00 3.182.58 3.182.58 School: Yorkshire/pioneer 02/28/2017 31.83 3,182.58 3,214.41 Property Address: 2054 Cheeseman Hill Rd TOTAL TAXES DUE 03/31/2017 3,182.58 3,246.23 63.65 \$3,182.58

Boquard Gregg 2054 Cheeseman Hill Rd Delevan, NY 14042



* For Fiscal Year 01/01/2017 to 12/31/2017

* Warrant Date 01/01/2017

Bill No. Sequence No.

000136

Page No.

139 1 of 1

MAKE CHECKS PAYABLE TO:

Freedom Tax Collector 1188 Eagle Street POB 89 Sandusky, NY 14133

716-492-0961 ext 1

TO PAY IN PERSON

1188 Eagle St Mon 9:00AM-1PM Wed noon-3PM (Jan only) Thurs 12-3PM (Jan only) & 6-8

Fri 9:00AM-1PM Sat 9:00AM - Noon

Borer John 250 Baird Road Freedom, NY 14065 SWIS S/B/L ADDRESS & LEGAL DESCRIPTION & CK DIGIT

14.002-3-7.2 044200 Address: 10982 Osmun Rd

Town of: Freedom

School: Yorkshire/pioneer

NYS Tax & Finance School District Code:

147,600

210 - 1 Family Res Roll Sect. 1 Parcel Acreage: 9.00

Account No.

Bank Code

Estimated State Aid:

CNTY 21,300,484

TOWN 92,000

PROPERTY TAXPAYER'S BILL OF RIGHTS

The Total Assessed Value of this property is:

The Uniform Percentage of Value used to establish assessments in your municipality was: 100.00 The assessor estimates the Full Market Value of this property as of July 1, 2015 was: 147,600

If you feel your assessment is too high, you have the right to seek a reduction in the future. For further information, please talk to your assessor or go to www.cattco.org/real_property. Please note that the period for filing complaints on the above assessment has passed.

For more information, call your assessor at 716/492-0961

Value Tax Purpose Full Value Estimate Value Exemption Exemption Tax Purpose Full Value Estimate

PROPERTY TAX Taxing Purpose	<u>ES</u>	Total Tax Levy	% Change From <u>Prior Year</u>	Taxable Assessed Value or Units	Rates per \$1000 or per Unit	Tax Amount
County Tax - 2017		54,596,538	2.2	147,600.00	12.854959	1,897.39
Town Tax - 2017		486,474	0.5	147,600.00	4.152014	612.84
Arcade Fire	TOTAL	45,669	-13.8	147,600.00	.542396	80.06
If 65 or over, and this is your primary residence, you may be						
eligible for a Sr. Citizen exemption. You must apply by 3/1.						

Property description(s): 12/13 06 03

Freedom

Yorkshire/pioneer

10982 Osmun Rd

PENALTY SCHEDULE	Penalty/Interest	<u>Amount</u>	Total Due
Due By: 01/31/2017	0.00	2,590.29	2,590.29
02/28/2017	25.90	2,590.29	2,616.19
03/31/2017	51.81	2,590.29	2,642.10

TOTAL TAXES DUE

\$2,590.29

000136

Apply For Third Party Notification By: 12/15/2017

CHECK BOX [] AND RETURN ENTIRE BILL FOR RECEIPT

2017 TOWN & COUNTY TAXES RECEIVER'S STUB

Pay By: 01/31/2017 **Bank Code** 0.00 2,590,29 2,590.29 02/28/2017 25.90 2,590.29 2,616.19 03/31/2017 51.81 2,590.29 2,642.10

TOTAL TAXES DUE \$2,590.29

044200 14.002-3-7.2

Bill No.

Borer John 250 Baird Road Freedom, NY 14065

Town of:

School:

Property Address:



* For Fiscal Year 01/01/2017 to 12/31/2017

* Warrant Date 01/01/2017

Bill No. Sequence No.

000137

Page No.

140 1 of 1

MAKE CHECKS PAYABLE TO:

Freedom Tax Collector 1188 Eagle Street POB 89 Sandusky, NY 14133

716-492-0961 ext 1

TO PAY IN PERSON

Sat 9:00AM - Noon

1188 Eagle St Mon 9:00AM-1PM Wed noon-3PM (Jan only) Thurs 12-3PM (Jan only) & 6-8 Fri 9:00AM-1PM

Borer John

250 Baird Rd Farmersville Station, NY 14060 SWIS S/B/L ADDRESS & LEGAL DESCRIPTION & CK DIGIT

14.004-1-7.2 044200 Address: 250 Baird Rd Town of: Freedom

School: Yorkshire/pioneer

NYS Tax & Finance School District Code:

240 - Rural res Roll Sect. 1 125.60

Parcel Acreage:

Account No.

Bank Code

Estimated State Aid:

CNTY 21,300,484 TOWN 92,000

414.500

100.00

414,500

PROPERTY TAXPAYER'S BILL OF RIGHTS

The Total Assessed Value of this property is: The Uniform Percentage of Value used to establish assessments in your municipality was:

The assessor estimates the Full Market Value of this property as of July 1, 2015 was:

If you feel your assessment is too high, you have the right to seek a reduction in the future. For further information, please talk to your assessor or go to www.cattco.org/real_property. Please note that the period for filing complaints on the above assessment has passed.

Full Value Estimate Value Exemption Value Tax Purpose Exemption Tax Purpose Full Value Estimate Ag Dist 68,040 CO/TOWN/SCH 68,040

PROPERTY TAX Taxing Purpose	KES	Total Tax Levy	% Change From <u>Prior Year</u>	Taxable Assessed Value or Units	Rates per \$1000 or per Unit	Tax Amount
County Tax - 2017		54,596,538	2.2	346,460.00	12.854959	4,453.73
Town Tax - 2017		486,474	0.5	346,460.00	4.152014	1,438.51
Arcade Fire	TOTAL	45,669	-13.8	414,500.00	.542396	224.82
If 65 or over, and this is your primary residence, you may be						
eligible for a Sr. Ci	itizen exemption	You must apply by 3/1				

MAY BE SUBJECT TO PAYMENT UNDER AG DIST LAW UNTIL 2020

For more information, call your assessor at 716/492-0961

PENALTY SCHEDULE	Penalty/Interest	Amount	Total Due	TOTAL TAXES DUE	¢८ 11 7 ೧८
Due By: 01/31/2017	0.00	6,117.06	6,117.06	TOTAL TAXES DUE	\$6,117.06
02/28/2017	61.17	6,117.06	6,178.23		
03/31/2017	122 34	6 117 06	6 239 40		

Apply For Third Party Notification By: 12/15/2017

CHECK BOX [] AND RETURN ENTIRE BILL FOR RECEIPT

Bill No. 000137 2017 TOWN & COUNTY TAXES 044200 14.004-1-7.2 RECEIVER'S STUB Town of: Freedom Pay By: 01/31/2017 **Bank Code** 0.00 6.117.06 6.117.06 School: Yorkshire/pioneer 02/28/2017 61.17 6,117.06 6,178.23 Property Address: 250 Baird Rd TOTAL TAXES DUE 03/31/2017 122.34 6,117.06 6,239.40 \$6,117.06

Borer John 250 Baird Rd

Farmersville Station.NY 14060



* For Fiscal Year 01/01/2017 to 12/31/2017

* Warrant Date 01/01/2017

Bill No. Sequence No.

000138 141

Page No.

1 of 1

MAKE CHECKS PAYABLE TO:

Freedom Tax Collector 1188 Eagle Street POB 89 Sandusky, NY 14133

716-492-0961 ext 1

TO PAY IN PERSON

Sat 9:00AM - Noon

1188 Eagle St Mon 9:00AM-1PM Wed noon-3PM (Jan only) Thurs 12-3PM (Jan only) & 6-8 Fri 9:00AM-1PM

Borer John M Borer Bethany A 10946 Osmun Rd Freedom, NY 14065

SWIS S/B/L ADDRESS & LEGAL DESCRIPTION & CK DIGIT

6.004-1-10.3 044200 Address: 175 Bray Rd Town of: Freedom

School: Yorkshire/pioneer

NYS Tax & Finance School District Code:

212,600

100.00

212,600

120 - Field crops Roll Sect. 1

208.80

Parcel Acreage: Account No.

Bank Code

Estimated State Aid:

CNTY 21,300,484

TOWN 92,000

PROPERTY TAXPAYER'S BILL OF RIGHTS

The Total Assessed Value of this property is:

The Uniform Percentage of Value used to establish assessments in your municipality was: The assessor estimates the Full Market Value of this property as of July 1, 2015 was:

If you feel your assessment is too high, you have the right to seek a reduction in the future. For further information, please talk to your assessor or go to www.cattco.org/real_property. Please note that the period for filing complaints on the above assessment has passed.

Value Tax Purpose Full Value Estimate Value Exemption Exemption Tax Purpose Full Value Estimate Ag Dist 108,233 CO/TOWN/SCH 108,233

PROPERTY TAXI	ES		% Change From	Taxable Assessed Value or Units	Rates per \$1000	
Taxing Purpose		Total Tax Levy	Prior Year	Tunuse Tablessed Value of Chills	or per Unit	Tax Amount
County Tax - 2017		54,596,538	2.2	104,367.00	12.854959	1,341.63
Town Tax - 2017		486,474	0.5	104,367.00	4.152014	433.33
Arcade Fire	TOTAL	45,669	-13.8	212,600.00	.542396	115.31
If 65 or over, and this is your primary residence, you may be						
eligible for a Sr. Citizen exemption. You must apply by 3/1.						
For more information	For more information, call your assessor at 716/492-0961					

MAY BE SUBJECT TO PAYMENT UNDER AG DIST LAW UNTIL 2020

Property description(s): 08 06 03

Penalty/Interest	<u>Amount</u>	Total Due
0.00	1,890.27	1,890.27
18.90	1,890.27	1,909.17
37.81	1,890.27	1,928.08
	0.00 18.90	0.00 1,890.27 18.90 1,890.27

TOTAL TAXES DUE

\$1,890.27

Apply For Third Party Notification By: 12/15/2017

CHECK BOX [] AND RETURN ENTIRE BILL FOR RECEIPT

Bill No. 000138 2017 TOWN & COUNTY TAXES 044200 6.004-1-10.3 RECEIVER'S STUB Freedom Town of: Pay By: 01/31/2017 **Bank Code** 0.00 1.890.27 1.890.27 School: Yorkshire/pioneer 02/28/2017 18.90 1,890.27 1,909.17 Property Address: TOTAL TAXES DUE 175 Bray Rd 03/31/2017 37.81 1,890.27 1,928.08 \$1,890.27

Borer John M Borer Bethany A 10946 Osmun Rd Freedom, NY 14065



* For Fiscal Year 01/01/2017 to 12/31/2017

* Warrant Date 01/01/2017

Bill No. Sequence No.

000139 142

Page No. 1 of 1

MAKE CHECKS PAYABLE TO:

Freedom Tax Collector 1188 Eagle Street POB 89 Sandusky, NY 14133

716-492-0961 ext 1

TO PAY IN PERSON

1188 Eagle St Mon 9:00AM-1PM Wed noon-3PM (Jan only) Thurs 12-3PM (Jan only) & 6-8 Fri 9:00AM-1PM

Sat 9:00AM - Noon

Borer John M 10826 Osmund Rd Freedom, NY 14065

SWIS S/B/L ADDRESS & LEGAL DESCRIPTION & CK DIGIT

14.002-1-7.2 044200 Address: 492 Freedom Rd

Town of: Freedom

School: Yorkshire/pioneer

NYS Tax & Finance School District Code: 314 - Rural vac<10 Roll Sect. 1

Parcel Dimensions: 362.00 X 98.00

7,900

7,900

100.00

Account No.

Bank Code

Estimated State Aid:

CNTY 21,300,484

TOWN 92,000

PROPERTY TAXPAYER'S BILL OF RIGHTS

The Total Assessed Value of this property is:

The Uniform Percentage of Value used to establish assessments in your municipality was:

The assessor estimates the Full Market Value of this property as of July 1, 2015 was:

If you feel your assessment is too high, you have the right to seek a reduction in the future. For further information, please talk to your assessor or go to www.cattco.org/real_property. Please note that the period for filing complaints on the above assessment has passed.

For more information, call your assessor at 716/492-0961

Value Tax Purpose Full Value Estimate Value Exemption Exemption Tax Purpose Full Value Estimate

PROPERTY TAXES	<u>5</u>		% Change From	Taxable Assessed Value or Units	Rates per \$1000	
Taxing Purpose		Total Tax Levy	Prior Year		or per Unit	Tax Amount
County Tax - 2017		54,596,538	2.2	7,900.00	12.854959	101.55
Town Tax - 2017		486,474	0.5	7,900.00	4.152014	32.80
Arcade Fire	TOTAL	45,669	-13.8	7,900.00	.542396	4.28
If 65 or over, and this is your primary residence, you may be						
eligible for a Sr. Citizen exemption. You must apply by 3/1.						

Property description(s): 13 06 03

Penaity/Interest	Amount	<u> 1 otai Due</u>
0.00	138.63	138.63
1.39	138.63	140.02
2.77	138.63	141.40
	0.00 1.39	0.00 138.63 1.39 138.63

TOTAL TAXES DUE

\$138.63

Apply For Third Party Notification By: 12/15/2017

CHECK BOX [] AND RETURN ENTIRE BILL FOR RECEIPT

Bill No. 000139 2017 TOWN & COUNTY TAXES 044200 14.002-1-7.2 RECEIVER'S STUB Town of: Freedom Pay By: 01/31/2017 Bank Code 0.00 138.63 138.63 School: Yorkshire/pioneer 02/28/2017 1.39 138.63 140.02 Property Address: 492 Freedom Rd TOTAL TAXES DUE 03/31/2017 2.77 138.63 141.40 \$138.63

Borer John M 10826 Osmund Rd Freedom, NY 14065



* For Fiscal Year 01/01/2017 to 12/31/2017

* Warrant Date 01/01/2017

Bill No. Sequence No.

000140 143

Page No. 1 of 1

MAKE CHECKS PAYABLE TO:

Freedom Tax Collector 1188 Eagle Street POB 89 Sandusky, NY 14133

716-492-0961 ext 1

TO PAY IN PERSON

Sat 9:00AM - Noon

1188 Eagle St Mon 9:00AM-1PM Wed noon-3PM (Jan only) Thurs 12-3PM (Jan only) & 6-8 Fri 9:00AM-1PM

Borer John M 250 Baird Rd Freedom, NY 14065

SWIS S/B/L ADDRESS & LEGAL DESCRIPTION & CK DIGIT

044200 14.002-1-18.2 Address: Hughes Rd Town of: Freedom

School: Yorkshire/pioneer

NYS Tax & Finance School District Code:

23,100

100.00

23,100

322 - Rural vac>10 Roll Sect. 1 Parcel Acreage: 11.85

Account No. **Bank Code**

Estimated State Aid:

CNTY 21,300,484

TOWN 92,000

PROPERTY TAXPAYER'S BILL OF RIGHTS

The Total Assessed Value of this property is:

For more information, call your assessor at 716/492-0961

The Uniform Percentage of Value used to establish assessments in your municipality was: The assessor estimates the Full Market Value of this property as of July 1, 2015 was:

If you feel your assessment is too high, you have the right to seek a reduction in the future. For further information, please talk to your assessor or go to www.cattco.org/real_property. Please note that the period for filing complaints on the above assessment has passed.

Value Tax Purpose Full Value Estimate Value Exemption Exemption Tax Purpose Full Value Estimate

PROPERTY TAXES Taxing Purpose	<u>S</u>	Total Tax Levy	% Change From <u>Prior Year</u>	Taxable Assessed Value or Units	Rates per \$1000 or per Unit	Tax Amount
County Tax - 2017		54,596,538	2.2	23,100.00	12.854959	296.95
Town Tax - 2017		486,474	0.5	23,100.00	4.152014	95.91
Arcade Fire	TOTAL	45,669	-13.8	23,100.00	.542396	12.53
If 65 or over, and this is your primary residence, you may be						
eligible for a Sr. Citizen exemption. You must apply by 3/1.						

Property description(s): 21/22 06 03

Penalty/Interest	<u>Amount</u>	Total Due
0.00	405.39	405.39
4.05	405.39	409.44
8.11	405.39	413.50
	0.00 4.05	0.00 405.39 4.05 405.39

TOTAL TAXES DUE

\$405.39

000140

\$405.39

044200 14.002-1-18.2

TOTAL TAXES DUE

Apply For Third Party Notification By: 12/15/2017

Hughes Rd

CHECK BOX [] AND RETURN ENTIRE BILL FOR RECEIPT

2017 TOWN & COUNTY TAXES RECEIVER'S STUB Freedom Town of: School: Yorkshire/pioneer

Pay By: 01/31/2017 0.00 405.39 405.39 02/28/2017 4.05 405.39 409.44 03/31/2017 405.39 413.50 8.11

Borer John M 250 Baird Rd Freedom, NY 14065

Property Address:

Bill No.

Bank Code

* For Fiscal Year 01/01/2017 to 12/31/2017

* Warrant Date 01/01/2017

Bill No. Sequence No.

000141 144

Page No.

1 of 1

MAKE CHECKS PAYABLE TO:

Freedom Tax Collector 1188 Eagle Street POB 89 Sandusky, NY 14133

716-492-0961 ext 1

TO PAY IN PERSON

1188 Eagle St Mon 9:00AM-1PM Wed noon-3PM (Jan only) Thurs 12-3PM (Jan only) & 6-8

Fri 9:00AM-1PM Sat 9:00AM - Noon

Borer John M 250 Baird Rd Freedom, NY 14065 SWIS S/B/L ADDRESS & LEGAL DESCRIPTION & CK DIGIT

044200 14.002-1-20.4 Address: Hughes Rd Town of: Freedom

School: Yorkshire/pioneer

NYS Tax & Finance School District Code:

7,100

7,100

100.00

314 - Rural vac<10 Roll Sect. 1 Parcel Acreage: 4.20

Account No. **Bank Code**

Estimated State Aid:

CNTY 21,300,484

TOWN 92,000

PROPERTY TAXPAYER'S BILL OF RIGHTS

The Total Assessed Value of this property is:

For more information, call your assessor at 716/492-0961

The Uniform Percentage of Value used to establish assessments in your municipality was: The assessor estimates the Full Market Value of this property as of July 1, 2015 was:

If you feel your assessment is too high, you have the right to seek a reduction in the future. For further information, please talk to your assessor or go to www.cattco.org/real_property. Please note that the period for filing complaints on the above assessment has passed.

Value Tax Purpose Full Value Estimate Value Exemption Exemption Tax Purpose Full Value Estimate

PROPERTY TAXES		% Change From	Taxable Assessed Value or Units	Rates per \$1000	
Taxing Purpose	Total Tax Levy	Prior Year		or per Unit	Tax Amount
County Tax - 2017	54,596,538	2.2	7,100.00	12.854959	91.27
Town Tax - 2017	486,474	0.5	7,100.00	4.152014	29.48
If 65 or over, and this is your pr	rimary residence, you may be				
eligible for a Sr. Citizen exemp	tion. You must apply by 3/1.				

PENALTY SCHEDULE	Penalty/Interest	Amount	Total Due	TOTAL TAYES DIE
Due By: 01/31/2017	0.00	120.75	120.75	TOTAL TAXES DUE
02/28/2017	1.21	120.75	121.96	
03/31/2017	2 42	120.75	123 17	

\$120.75

Apply For Third Party Notification By: 12/15/2017

CHECK BOX [] AND RETURN ENTIRE BILL FOR RECEIPT

Bill No. 000141 2017 TOWN & COUNTY TAXES 044200 14.002-1-20.4 RECEIVER'S STUB Freedom Town of: Pay By: 01/31/2017 Bank Code 0.00 120.75 120.75 School: Yorkshire/pioneer 02/28/2017 1.21 120.75 121.96 Property Address: TOTAL TAXES DUE Hughes Rd 03/31/2017 2.42 120.75 123.17 \$120.75

Borer John M 250 Baird Rd Freedom, NY 14065



* For Fiscal Year 01/01/2017 to 12/31/2017

* Warrant Date 01/01/2017

Bill No. Sequence No.

000142

Page No.

145 1 of 1

MAKE CHECKS PAYABLE TO:

Freedom Tax Collector 1188 Eagle Street POB 89 Sandusky, NY 14133

716-492-0961 ext 1

TO PAY IN PERSON

1188 Eagle St Mon 9:00AM-1PM Wed noon-3PM (Jan only) Thurs 12-3PM (Jan only) & 6-8 Fri 9:00AM-1PM

Sat 9:00AM - Noon

Borer John M. 250 Baird Rd Freedom, NY 14065

SWIS S/B/L ADDRESS & LEGAL DESCRIPTION & CK DIGIT

044200 14.002-1-19 Address: Hughes Rd Town of: Freedom

School: Yorkshire/pioneer

NYS Tax & Finance School District Code:

17,200

314 - Rural vac<10 Roll Sect. 1 Parcel Acreage: 6.60

Account No.

Bank Code

Estimated State Aid:

CNTY 21,300,484

TOWN 92,000

PROPERTY TAXPAYER'S BILL OF RIGHTS

The Total Assessed Value of this property is:

The Uniform Percentage of Value used to establish assessments in your municipality was: 100.00 The assessor estimates the Full Market Value of this property as of July 1, 2015 was: 17,200

If you feel your assessment is too high, you have the right to seek a reduction in the future. For further information, please talk to your assessor or go to www.cattco.org/real_property. Please note that the period for filing complaints on the above assessment has passed.

Value Tax Purpose Full Value Estimate Value Exemption Exemption Tax Purpose Full Value Estimate

PROPERTY TAXE	E <u>S</u>		% Change From	Taxable Assessed Value or Units	Rates per \$1000	
Taxing Purpose		Total Tax Levy	Prior Year		or per Unit	Tax Amount
County Tax - 2017		54,596,538	2.2	17,200.00	12.854959	221.11
Town Tax - 2017		486,474	0.5	17,200.00	4.152014	71.41
Arcade Fire	TOTAL	45,669	-13.8	17,200.00	.542396	9.33
If 65 or over, and this is your primary residence, you may be						
eligible for a Sr. Citizen exemption. You must apply by 3/1.						
For more information, call your assessor at 716/492-0961						

Property description(s): 22 06 03

Penaity/Interest	Amount	<u> 1 otal Due</u>
0.00	301.85	301.85
3.02	301.85	304.87
6.04	301.85	307.89
	0.00 3.02	0.00 301.85 3.02 301.85

TOTAL TAXES DUE

\$301.85

Apply For Third Party Notification By: 12/15/2017

CHECK BOX [] AND RETURN ENTIRE BILL FOR RECEIPT

Bill No. 000142 2017 TOWN & COUNTY TAXES 044200 14.002-1-19 RECEIVER'S STUB Town of: Freedom Pay By: 01/31/2017 **Bank Code** 0.00 301.85 301.85 School: Yorkshire/pioneer 02/28/2017 3.02 301.85 304.87 Property Address: TOTAL TAXES DUE Hughes Rd 03/31/2017 6.04 301.85 307.89 \$301.85

Borer John M. 250 Baird Rd Freedom, NY 14065



* For Fiscal Year 01/01/2017 to 12/31/2017

* Warrant Date 01/01/2017

Bill No. Sequence No.

000143

146

Page No. 1 of 1

MAKE CHECKS PAYABLE TO:

Freedom Tax Collector 1188 Eagle Street POB 89 Sandusky, NY 14133

716-492-0961 ext 1

TO PAY IN PERSON

1188 Eagle St Mon 9:00AM-1PM Wed noon-3PM (Jan only) Thurs 12-3PM (Jan only) & 6-8

Fri 9:00AM-1PM Sat 9:00AM - Noon

Borer John M. 250 Baird Rd

Farmersville Station, NY 14060

SWIS S/B/L ADDRESS & LEGAL DESCRIPTION & CK DIGIT

14.003-1-11.3 044200 Address: Galen Hill Rd Town of: Freedom

Yorkshire/pioneer School:

NYS Tax & Finance School District Code:

71.300

100.00

71.300

105 - Vac farmland Roll Sect. 1 Parcel Acreage: 59.45

Account No. **Bank Code**

Estimated State Aid:

CNTY 21,300,484

TOWN 92,000

PROPERTY TAXPAYER'S BILL OF RIGHTS

The Total Assessed Value of this property is:

The Uniform Percentage of Value used to establish assessments in your municipality was: The assessor estimates the Full Market Value of this property as of July 1, 2015 was:

If you feel your assessment is too high, you have the right to seek a reduction in the future. For further information, please talk to your assessor or go to www.cattco.org/real_property. Please note that the period for filing complaints

on the above assessment has passed.

For more information, call your assessor at 716/492-0961

Value Tax Purpose Full Value Estimate Value Exemption Exemption Tax Purpose Full Value Estimate Ag Dist 48,000 CO/TOWN/SCH 48,000

PROPERTY TAXE	<u>s</u>		% Change From	Taxable Assessed Value or Units	Rates per \$1000	
Taxing Purpose		Total Tax Levy	Prior Year		<u>or per Unit</u>	Tax Amount
County Tax - 2017		54,596,538	2.2	23,300.00	12.854959	299.52
Town Tax - 2017		486,474	0.5	23,300.00	4.152014	96.74
Famersville Fire	TOTAL	18,920	-6.8	71,300.00	.922197	65.75
If 65 or over, and this is your primary residence, you may be						
eligible for a Sr. Citizen exemption. You must apply by 3/1.						

MAY BE SUBJECT TO PAYMENT UNDER AG DIST LAW UNTIL 2020

Property description(s): 27/35 06 03

Penalty/Interest	<u>Amount</u>	Total Due
0.00	462.01	462.01
4.62	462.01	466.63
9.24	462.01	471.25
	0.00 4.62	0.00 462.01 4.62 462.01

TOTAL TAXES DUE

\$462.01

Apply For Third Party Notification By: 12/15/2017

CHECK BOX [] AND RETURN ENTIRE BILL FOR RECEIPT

Bill No. 000143 2017 TOWN & COUNTY TAXES 044200 14.003-1-11.3 RECEIVER'S STUB Freedom Town of: Pay By: 01/31/2017 **Bank Code** 0.00 462.01 462.01 School: Yorkshire/pioneer 02/28/2017 4.62 462.01 466.63 Property Address: Galen Hill Rd TOTAL TAXES DUE 03/31/2017 9.24 462.01 471.25 \$462.01

Borer John M. 250 Baird Rd

Farmersville Station.NY 14060



* For Fiscal Year 01/01/2017 to 12/31/2017

* Warrant Date 01/01/2017

Bill No. Sequence No.

000144 147

Page No.

1 of 1

MAKE CHECKS PAYABLE TO:

Freedom Tax Collector 1188 Eagle Street POB 89 Sandusky, NY 14133

716-492-0961 ext 1

TO PAY IN PERSON

1188 Eagle St Mon 9:00AM-1PM Wed noon-3PM (Jan only) Thurs 12-3PM (Jan only) & 6-8

Fri 9:00AM-1PM Sat 9:00AM - Noon

BORER JOHN M. 10826 Osmun Rd Freedom, NY 14065 SWIS S/B/L ADDRESS & LEGAL DESCRIPTION & CK DIGIT

044200 23.002-2-4 Address: Osmun Rd Town of: Freedom

Yorkshire/pioneer School:

NYS Tax & Finance School District Code:

322 - Rural vac>10 Roll Sect. 1

22.75

Parcel Acreage: 0656

Account No.

Bank Code

Estimated State Aid:

30,700

100.00

30,700

CNTY 21,300,484

TOWN 92,000

PROPERTY TAXPAYER'S BILL OF RIGHTS

The Total Assessed Value of this property is:

The Uniform Percentage of Value used to establish assessments in your municipality was: The assessor estimates the Full Market Value of this property as of July 1, 2015 was:

If you feel your assessment is too high, you have the right to seek a reduction in the future. For further information, please talk to your assessor or go to www.cattco.org/real_property. Please note that the period for filing complaints

on the above assessment has passed.

Value Tax Purpose Full Value Estimate Value Exemption Exemption Tax Purpose Full Value Estimate

PROPERTY TAXES	<u>s</u>		% Change From	Taxable Assessed Value or Units	Rates per \$1000	
Taxing Purpose		Total Tax Levy	Prior Year		or per Unit	Tax Amount
County Tax - 2017		54,596,538	2.2	30,700.00	12.854959	394.65
Town Tax - 2017		486,474	0.5	30,700.00	4.152014	127.47
Famersville Fire	TOTAL	18,920	-6.8	30,700.00	.922197	28.31
If 65 or over, and this is your primary residence, you may be						
eligible for a Sr. Citizen exemption. You must apply by 3/1.						
For more information, call your assessor at 716/492-0961						

Property description(s): 09/17 06 03

PENALTY SCHEDULE	Penalty/Interest	Amount	Total Due	
Due By: 01/31/2017	0.00	550.43	550.43	
02/28/2017	5.50	550.43	555.93	
03/31/2017	11.01	550.43	561.44	

TOTAL TAXES DUE

\$550.43

Apply For Third Party Notification By: 12/15/2017

CHECK BOX [] AND RETURN ENTIRE BILL FOR RECEIPT

Bill No. 000144 2017 TOWN & COUNTY TAXES 044200 RECEIVER'S STUB 23.002-2-4 Town of: Freedom Pay By: 01/31/2017 **Bank Code** 0.00 550.43 550.43 School: Yorkshire/pioneer 02/28/2017 5.50 550.43 555.93 Property Address: TOTAL TAXES DUE Osmun Rd 03/31/2017 11.01 550.43 561.44 \$550.43

BORER JOHN M. 10826 Osmun Rd Freedom, NY 14065



* For Fiscal Year 01/01/2017 to 12/31/2017

* Warrant Date 01/01/2017

Bill No. Sequence No.

000145 148

Page No. 1 of 1

MAKE CHECKS PAYABLE TO:

Freedom Tax Collector 1188 Eagle Street POB 89 Sandusky, NY 14133

716-492-0961 ext 1

Exemption

TO PAY IN PERSON

1188 Eagle St Mon 9:00AM-1PM Wed noon-3PM (Jan only) Thurs 12-3PM (Jan only) & 6-8 Fri 9:00AM-1PM

Sat 9:00AM - Noon

BORER JOHN M. 10826 Osmun Rd Freedom, NY 14065

Value

Tax Purpose

SWIS S/B/L ADDRESS & LEGAL DESCRIPTION & CK DIGIT

23.002-2-6 044200

Address: Rte 98 & B&S Rd

Town of: Freedom

School: Yorkshire/pioneer

NYS Tax & Finance School District Code:

48,400

322 - Rural vac>10 Roll Sect. 1

Parcel Acreage: Account No.

50.87

Bank Code

Estimated State Aid:

CNTY 21,300,484

TOWN 92,000

PROPERTY TAXPAYER'S BILL OF RIGHTS

The Total Assessed Value of this property is:

The Uniform Percentage of Value used to establish assessments in your municipality was: The assessor estimates the Full Market Value of this property as of July 1, 2015 was:

If you feel your assessment is too high, you have the right to seek a reduction in the future. For further information,

please talk to your assessor or go to www.cattco.org/real_property. Please note that the period for filing complaints on the above assessment has passed.

eligible for a Sr. Citizen exemption. You must apply by 3/1. For more information, call your assessor at 716/492-0961

100.00 48,400

Full Value Estimate Value Exemption Tax Purpose Full Value Estimate

PROPERTY TAXES <u>Taxing Purpose</u>	<u>S</u>	Total Tax Levy	% Change From <u>Prior Year</u>	Taxable Assessed Value or Units	Rates per \$1000 or per Unit	Tax Amount
County Tax - 2017		54,596,538	2.2	48,400.00	12.854959	622.18
Town Tax - 2017		486,474	0.5	48,400.00	4.152014	200.96
Famersville Fire	TOTAL	18,920	-6.8	48,400.00	.922197	44.63
If 65 or over, and this is your primary residence, you may be						

Property description(s): 09 06 03

Penalty/Interest	<u>Amount</u>	Total Due
0.00	867.77	867.77
8.68	867.77	876.45
17.36	867.77	885.13
	0.00 8.68	0.00 867.77 8.68 867.77

TOTAL TAXES DUE

\$867.77

Apply For Third Party Notification By: 12/15/2017

CHECK BOX [] AND RETURN ENTIRE BILL FOR RECEIPT

Bill No. 000145 2017 TOWN & COUNTY TAXES 044200 RECEIVER'S STUB 23.002-2-6 Town of: Freedom Pay By: 01/31/2017 **Bank Code** 0.00 867.77 867.77 School: Yorkshire/pioneer 02/28/2017 8.68 867.77 876.45 Property Address: Rte 98 & B&S Rd TOTAL TAXES DUE 03/31/2017 885.13 17.36 867.77 \$867.77

BORER JOHN M. 10826 Osmun Rd Freedom, NY 14065



* For Fiscal Year 01/01/2017 to 12/31/2017

* Warrant Date 01/01/2017

Bill No. Sequence No.

4.90

000146 149

Page No.

1 of 1

MAKE CHECKS PAYABLE TO:

Freedom Tax Collector 1188 Eagle Street POB 89 Sandusky, NY 14133

716-492-0961 ext 1

TO PAY IN PERSON

1188 Eagle St Mon 9:00AM-1PM Wed noon-3PM (Jan only) Thurs 12-3PM (Jan only) & 6-8

Fri 9:00AM-1PM Sat 9:00AM - Noon

Borth Karen A 7553 Scotland Rd Akron, NY 14009

SWIS S/B/L ADDRESS & LEGAL DESCRIPTION & CK DIGIT

044200 13.002-1-3.4

Address: 11272 Bixby Hill Rd

Town of: Freedom

Yorkshire/pioneer School:

NYS Tax & Finance School District Code:

14,600

100.00

14,600

314 - Rural vac<10 Roll Sect. 1

Parcel Acreage: Account No.

Bank Code

Estimated State Aid:

CNTY 21,300,484

TOWN 92,000

PROPERTY TAXPAYER'S BILL OF RIGHTS

The Total Assessed Value of this property is:

The Uniform Percentage of Value used to establish assessments in your municipality was:

The assessor estimates the Full Market Value of this property as of July 1, 2015 was:

If you feel your assessment is too high, you have the right to seek a reduction in the future. For further information, please talk to your assessor or go to www.cattco.org/real_property. Please note that the period for filing complaints on the above assessment has passed.

For more information, call your assessor at 716/492-0961

Value Tax Purpose Full Value Estimate Value Tax Purpose Full Value Estimate Exemption Exemption

PROPERTY TAXES <u>Taxing Purpose</u>	Total Tax Levy	% Change From <u>Prior Year</u>	Taxable Assessed Value or Units	Rates per \$1000 or per Unit	Tax Amount			
County Tax - 2017	54,596,538	2.2	14,600.00	12.854959	187.68			
Town Tax - 2017	486,474	0.5	14,600.00	4.152014	60.62			
School Relevy					217.01			
Delevan Fire TOTAL	10,000	0.0	14,600.00	.422232	6.16			
If 65 or over, and this is your primary residence, you may be								
eligible for a Sr. Citizen exempti	eligible for a Sr. Citizen exemption. You must apply by 3/1.							

Property description(s): 22 06 04

Penaity/Interest	<u>Amount</u>	<u> 1 otai Due</u>
0.00	471.47	471.47
4.71	471.47	476.18
9.43	471.47	480.90
	0.00 4.71	0.00 471.47 4.71 471.47

TOTAL TAXES DUE

\$471.47

Apply For Third Party Notification By: 12/15/2017

CHECK BOX [] AND RETURN ENTIRE BILL FOR RECEIPT

		2017 TOWN & 0	COUNTY TA	XES		Bill No. 000146
Town of:	Freedom	RECEIVER'S	STUB			044200 13.002-1-3.4
School:	Yorkshire/pioneer	Pay By: 01/31/2017	0.00	471.47	471.47	Bank Code
Property Address:	11272 Bixby Hill Rd	02/28/2017	4.71	471.47	476.18	TOTAL TAXES DUE
1	11272 Billey 11111 Ita	03/31/2017	9.43	471.47	480.90	\$471.47

Borth Karen A 7553 Scotland Rd Akron, NY 14009



* For Fiscal Year 01/01/2017 to 12/31/2017

* Warrant Date 01/01/2017

Bill No. Sequence No. Page No.

000147

1 of 1

150

MAKE CHECKS PAYABLE TO:

Freedom Tax Collector 1188 Eagle Street POB 89 Sandusky, NY 14133

716-492-0961 ext 1

TO PAY IN PERSON

1188 Eagle St Mon 9:00AM-1PM Wed noon-3PM (Jan only) Thurs 12-3PM (Jan only) & 6-8 Fri 9:00AM-1PM

Sat 9:00AM - Noon

Borth Michael F 13456 Stage Rd Akron, NY 14001

SWIS S/B/L ADDRESS & LEGAL DESCRIPTION & CK DIGIT

044200 13.002-1-3.1 Address: Bixby Hill Rd Town of: Freedom

School: Yorkshire/pioneer

NYS Tax & Finance School District Code:

55,700

100.00

55,700

322 - Rural vac>10 Roll Sect. 1 Parcel Acreage: 65.40

Account No.

Bank Code

Estimated State Aid:

CNTY 21,300,484

TOWN 92,000

PROPERTY TAXPAYER'S BILL OF RIGHTS

The Total Assessed Value of this property is:

The Uniform Percentage of Value used to establish assessments in your municipality was: The assessor estimates the Full Market Value of this property as of July 1, 2015 was:

If you feel your assessment is too high, you have the right to seek a reduction in the future. For further information, please talk to your assessor or go to www.cattco.org/real_property. Please note that the period for filing complaints on the above assessment has passed.

Value Tax Purpose Full Value Estimate Value Exemption Exemption Tax Purpose Full Value Estimate

PROPERTY TAX	<u>ES</u>		% Change From	Taxable Assessed Value or Units	Rates per \$1000		
Taxing Purpose		Total Tax Levy	Prior Year		or per Unit	Tax Amount	
County Tax - 2017		54,596,538	2.2	55,700.00	12.854959	716.02	
Town Tax - 2017		486,474	0.5	55,700.00	4.152014	231.27	
Delevan Fire	TOTAL	10,000	0.0	55,700.00	.422232	23.52	
If 65 or over, and this is your primary residence, you may be							
eligible for a Sr. Citizen exemption. You must apply by 3/1.							
For more information	on call your asse	ssor at 716/492-0961					

Property description(s): 22 06 04 Ff 348.14

PENALTY SCHEDULE	Penalty/Interest	Amount	Total Due
Due By: 01/31/2017	0.00	970.81	970.81
02/28/2017	9.71	970.81	980.52
03/31/2017	19.42	970.81	990.23

TOTAL TAXES DUE

\$970.81

Apply For Third Party Notification By: 12/15/2017

CHECK BOX [] AND RETURN ENTIRE BILL FOR RECEIPT

Bill No. 000147 2017 TOWN & COUNTY TAXES 044200 13.002-1-3.1 RECEIVER'S STUB Town of: Freedom Pay By: 01/31/2017 **Bank Code** 0.00 970.81 970.81 School: Yorkshire/pioneer 02/28/2017 9.71 970.81 980.52 Property Address: Bixby Hill Rd TOTAL TAXES DUE 970.81 03/31/2017 19.42 990.23 \$970.81

Borth Michael F 13456 Stage Rd Akron, NY 14001



* For Fiscal Year 01/01/2017 to 12/31/2017

* Warrant Date 01/01/2017

Bill No. Sequence No.

000148 151

Page No. 1 of 1

MAKE CHECKS PAYABLE TO:

Freedom Tax Collector 1188 Eagle Street POB 89 Sandusky, NY 14133

716-492-0961 ext 1

TO PAY IN PERSON

1188 Eagle St Mon 9:00AM-1PM Wed noon-3PM (Jan only) Thurs 12-3PM (Jan only) & 6-8

Fri 9:00AM-1PM Sat 9:00AM - Noon

Bowers William S 10544 Sandbank Rd Freedom, NY 14065

SWIS S/B/L ADDRESS & LEGAL DESCRIPTION & CK DIGIT

14.003-1-16 044200

Address: 10544 Sandbank Rd

Town of: Freedom

School: Yorkshire/pioneer

NYS Tax & Finance School District Code:

160,200

100.00

160,200

240 - Rural res Roll Sect. 1 Parcel Acreage: 65.06

Account No.

Estimated State Aid:

Bank Code

CNTY 21,300,484

TOWN 92,000

PROPERTY TAXPAYER'S BILL OF RIGHTS

The Total Assessed Value of this property is:

The Uniform Percentage of Value used to establish assessments in your municipality was:

The assessor estimates the Full Market Value of this property as of July 1, 2015 was:

If you feel your assessment is too high, you have the right to seek a reduction in the future. For further information, please talk to your assessor or go to www.cattco.org/real_property. Please note that the period for filing complaints on the above assessment has passed.

Value Tax Purpose Full Value Estimate Exemption Exemption Value Tax Purpose Full Value Estimate Vetwar Cts 12,000 CO/TOWN/SCH 12,000 Ag Dist 42.010 CO/TOWN/SCH 42,010

PROPERTY TAXE Taxing Purpose	<u>SS</u>	Total Tax Levy	% Change From <u>Prior Year</u>	Taxable Assessed Value or Units	Rates per \$1000 or per Unit	Tax Amount		
County Tax - 2017		54,596,538	2.2	106,190.00	12.854959	1,365.07		
Town Tax - 2017		486,474	0.5	106,190.00	4.152014	440.90		
Famersville Fire	TOTAL	18,920	-6.8	160,200.00	.922197	147.74		
If 65 or over, and this is your primary residence, you may be								
eligible for a Sr. Citi	eligible for a Sr. Citizen exemption. You must apply by 3/1							

MAY BE SUBJECT TO PAYMENT UNDER AG DIST LAW UNTIL 2020

For more information, call your assessor at 716/492-0961

Property description(s): 27/35 06 03

Freedom

Yorkshire/pioneer

10544 Sandbank Rd

PENALTY SCHEDULE	renaity/interest	Amount	<u> 1 otai Due</u>
Due By: 01/31/2017	0.00	1,953.71	1,953.71
02/28/2017	19.54	1,953.71	1,973.25
03/31/2017	39.07	1,953.71	1,992.78

TOTAL TAXES DUE

\$1,953.71

000148

\$1,953.71

14.003-1-16

Apply For Third Party Notification By: 12/15/2017

1,992.78

CHECK BOX [] AND RETURN ENTIRE BILL FOR RECEIPT

Bill No. 2017 TOWN & COUNTY TAXES 044200 RECEIVER'S STUB Pay By: 01/31/2017 **Bank Code** 0.00 1.953.71 1.953.71 02/28/2017 19.54 1,953.71 1,973.25 TOTAL TAXES DUE

39.07

03/31/2017

Bowers William S 10544 Sandbank Rd Freedom, NY 14065

Town of:

School:

Property Address:



1,953.71

* For Fiscal Year 01/01/2017 to 12/31/2017

* Warrant Date 01/01/2017

Bill No. Sequence No.

000149 152

Page No.

27.00

1 of 1

MAKE CHECKS PAYABLE TO:

Freedom Tax Collector 1188 Eagle Street POB 89 Sandusky, NY 14133

716-492-0961 ext 1

TO PAY IN PERSON

Sat 9:00AM - Noon

1188 Eagle St Mon 9:00AM-1PM Wed noon-3PM (Jan only) Thurs 12-3PM (Jan only) & 6-8 Fri 9:00AM-1PM

Brasky James P PO Box 163 Sandusky, NY 14133 SWIS S/B/L ADDRESS & LEGAL DESCRIPTION & CK DIGIT

044200 6.003-3-4.9

Address: Sparks Rd (Off)

Town of: Freedom

School: Yorkshire/pioneer

NYS Tax & Finance School District Code:

26,400

100.00

26,400

322 - Rural vac>10 Roll Sect. 1

Parcel Acreage:

Account No.

Bank Code

Estimated State Aid:

CNTY 21,300,484

TOWN 92,000

PROPERTY TAXPAYER'S BILL OF RIGHTS

The Total Assessed Value of this property is:

The Uniform Percentage of Value used to establish assessments in your municipality was: The assessor estimates the Full Market Value of this property as of July 1, 2015 was:

If you feel your assessment is too high, you have the right to seek a reduction in the future. For further information, please talk to your assessor or go to www.cattco.org/real_property. Please note that the period for filing complaints on the above assessment has passed.

Value Tax Purpose Full Value Estimate Value Exemption Exemption Tax Purpose Full Value Estimate

PROPERTY TAXE Taxing Purpose	<u>S</u>	Total Tax Levy	% Change From <u>Prior Year</u>	Taxable Assessed Value or Units	Rates per \$1000 or per Unit	Tax Amount
County Tax - 2017		54,596,538	2.2	26,400.00	12.854959	339.37
Town Tax - 2017		486,474	0.5	26,400.00	4.152014	109.61
School Relevy						392.38
Arcade Fire	TOTAL	45,669	-13.8	26,400.00	.542396	14.32
If 65 or over, and this is your primary residence, you may be						

eligible for a Sr. Citizen exemption. You must apply by 3/1. For more information, call your assessor at 716/492-0961 Taxes from one or more prior levies remain due and owing. For payment information contact the County Treasurers

Office at 716/701-3296 or 716/938-2290.

CONTINUED FAILURE TO PAY ALL OF THE TAXES LEVIED AGAINST THE

PROPERTY WILL RESULT IN THE LOSS OF YOUR PROPERTY.

Property description(s): 39 06 03

PENALTY SCHEDULE	Penalty/Interest	Amount	Total Due	TOTAL
Due By: 01/31/2017	0.00	855.68	855.68	TOTAL T
02/28/2017	8.56	855.68	864.24	
03/31/2017	17.11	855.68	872.79	

TAXES DUE

\$855.68

000149

6.003-3-4.9

Apply For Third Party Notification By: 12/15/2017

Freedom

Yorkshire/pioneer

Sparks Rd (Off)

CHECK BOX [] AND RETURN ENTIRE BILL FOR RECEIPT

2017 TOWN & COUNTY TAXES RECEIVER'S STUB

Pay By: 01/31/2017 0.00 855.68 855.68 02/28/2017 8.56 855.68 864.24 03/31/2017 17.11 855.68 872.79

TOTAL TAXES DUE \$855.68

** Prior Taxes Due **

Bill No.

044200

Bank Code

Brasky James P PO Box 163 Sandusky, NY 14133

Property Address:

Town of:

School:



* For Fiscal Year 01/01/2017 to 12/31/2017

* Warrant Date 01/01/2017

Bill No. Sequence No.

000150

Page No.

153 1 of 1

MAKE CHECKS PAYABLE TO:

Freedom Tax Collector 1188 Eagle Street POB 89 Sandusky, NY 14133

716-492-0961 ext 1

TO PAY IN PERSON

1188 Eagle St Mon 9:00AM-1PM Wed noon-3PM (Jan only) Thurs 12-3PM (Jan only) & 6-8 Fri 9:00AM-1PM

Sat 9:00AM - Noon

Brasky Joseph Brasky Joyce 283 Rt 39 Bliss, NY 14024

SWIS S/B/L ADDRESS & LEGAL DESCRIPTION & CK DIGIT

14.005-1-4 044200 Address: 11545 Rte 98 Town of: Freedom

School: Yorkshire/pioneer

NYS Tax & Finance School District Code:

270 - Mfg housing Roll Sect. 1 Parcel Acreage: 1.24

8,600

8,600

100.00

Account No.

Bank Code

Estimated State Aid:

CNTY 21,300,484

TOWN 92,000

PROPERTY TAXPAYER'S BILL OF RIGHTS

The Total Assessed Value of this property is:

The Uniform Percentage of Value used to establish assessments in your municipality was: The assessor estimates the Full Market Value of this property as of July 1, 2015 was:

If you feel your assessment is too high, you have the right to seek a reduction in the future. For further information, please talk to your assessor or go to www.cattco.org/real_property. Please note that the period for filing complaints on the above assessment has passed.

Value Tax Purpose Full Value Estimate Value Exemption Exemption Tax Purpose Full Value Estimate

PROPERTY TAX	<u>KES</u>		% Change From	Taxable Assessed Value or Units	Rates per \$1000	
Taxing Purpose		Total Tax Levy	Prior Year	1 mm 20 115505500	or per Unit	Tax Amount
County Tax - 2017	7	54,596,538	2.2	8,600.00	12.854959	110.55
Town Tax - 2017		486,474	0.5	8,600.00	4.152014	35.71
School Relevy						127.82
Arcade Fire	TOTAL	45,669	-13.8	8,600.00	.542396	4.66
Light	TOTAL	2,500	0.0	8,600.00	.249813	2.15
If 65 or over, and	this is your prima	ry residence, you may be				
eligible for a Sr. C	itizen exemption.	You must apply by 3/1.				

For more information, call your assessor at 716/492-0961 Taxes from one or more prior levies remain due and owing. For payment information contact the County Treasurers

Office at 716/701-3296 or 716/938-2290.

CONTINUED FAILURE TO PAY ALL OF THE TAXES LEVIED AGAINST THE

PROPERTY WILL RESULT IN THE LOSS OF YOUR PROPERTY.

Property description(s): 06/38 06 04

PENALTY SCHEDULE	Penalty/Interest	Amount	Total Due	
Due By: 01/31/2017	0.00	280.89	280.89	T
02/28/2017	2.81	280.89	283.70	
03/31/2017	5.62	280.89	286.51	

OTAL TAXES DUE

\$280.89

000150

\$280.89

14.005-1-4

Apply For Third Party Notification By: 12/15/2017

CHECK BOX [] AND RETURN ENTIRE BILL FOR RECEIPT

2017 TOWN & COUNTY TAXES RECEIVER'S STUB Town of: Freedom Pay By: 01/31/2017 0.00 280.89 School: Yorkshire/pioneer Property Address: 11545 Rte 98

Brasky Joseph Brasky Joyce 283 Rt 39 Bliss, NY 14024

280.89 02/28/2017 2.81 280.89 283.70 03/31/2017 280.89 286.51 5.62

** Prior Taxes Due **

TOTAL TAXES DUE

Bill No.

044200

Bank Code



* For Fiscal Year 01/01/2017 to 12/31/2017

* Warrant Date 01/01/2017

Bill No. Sequence No.

000151

Page No.

MAKE CHECKS PAYABLE TO:

Freedom Tax Collector 1188 Eagle Street POB 89 Sandusky, NY 14133

716-492-0961 ext 1

TO PAY IN PERSON

1188 Eagle St Mon 9:00AM-1PM Wed noon-3PM (Jan only) Thurs 12-3PM (Jan only) & 6-8 Fri 9:00AM-1PM

Sat 9:00AM - Noon

Bray Brian M Bray Meg A 10940 Witt Rd Freedom, NY 14065 SWIS S/B/L ADDRESS & LEGAL DESCRIPTION & CK DIGIT

14.004-1-9.4 044200 Address: 10940 Witt Rd Town of: Freedom

School: Yorkshire/pioneer

NYS Tax & Finance School District Code:

132,600

210 - 1 Family Res Roll Sect. 1 Parcel Acreage: 5.10

Account No.

Bank Code

Estimated State Aid:

CNTY 21,300,484

TOWN 92,000

PROPERTY TAXPAYER'S BILL OF RIGHTS

The Total Assessed Value of this property is:

The Uniform Percentage of Value used to establish assessments in your municipality was: 100.00 The assessor estimates the Full Market Value of this property as of July 1, 2015 was: 132,600

If you feel your assessment is too high, you have the right to seek a reduction in the future. For further information, please talk to your assessor or go to www.cattco.org/real_property. Please note that the period for filing complaints on the above assessment has passed.

For more information, call your assessor at 716/492-0961

Value Tax Purpose Full Value Estimate Value Exemption Exemption Tax Purpose Full Value Estimate

PROPERTY TAXES			% Change From	Taxable Assessed Value or Units	Rates per \$1000	
Taxing Purpose		Total Tax Levy	Prior Year		or per Unit	Tax Amount
County Tax - 2017		54,596,538	2.2	132,600.00	12.854959	1,704.57
Town Tax - 2017		486,474	0.5	132,600.00	4.152014	550.56
Arcade Fire	TOTAL	45,669	-13.8	132,600.00	.542396	71.92
If 65 or over, and this is your primary residence, you may be						
eligible for a Sr. Citiz	zen exemption.	You must apply by 3/1.				

Property description(s): 04 06 03

Freedom

Yorkshire/pioneer

10940 Witt Rd

Ff 90.00

PENALTY SCHEDULE Penalty/Interest Amount **Total Due** Due By: 01/31/2017 0.00 2,327.05 2.327.05 2,327.05 02/28/2017 2,350.32 23.27 03/31/2017 46.54 2,327.05 2,373.59

TOTAL TAXES DUE

\$2,327.05

Apply For Third Party Notification By: 12/15/2017

2,350.32

2,373.59

CHECK BOX [] AND RETURN ENTIRE BILL FOR RECEIPT

2017 TOWN & COUNTY TAXES RECEIVER'S STUB

02/28/2017

03/31/2017

2.327.05

2,327.05

2,327.05

Bill No. 000151 044200 14.004-1-9.4

Pay By: 01/31/2017 **Bank Code** 0.00 2,327.05

23.27

46.54

TOTAL TAXES DUE \$2,327.05

Bray Brian M Bray Meg A 10940 Witt Rd Freedom, NY 14065

Town of:

School:

Property Address:



* For Fiscal Year 01/01/2017 to 12/31/2017

* Warrant Date 01/01/2017

Bill No. Sequence No.

000152 155

Page No.

1 of 1

MAKE CHECKS PAYABLE TO:

Freedom Tax Collector 1188 Eagle Street POB 89 Sandusky, NY 14133

716-492-0961 ext 1

TO PAY IN PERSON

1188 Eagle St Mon 9:00AM-1PM Wed noon-3PM (Jan only) Thurs 12-3PM (Jan only) & 6-8

Fri 9:00AM-1PM Sat 9:00AM - Noon

Brav Gordon R Bray Martha E 663 Freedom Rd PO Box 73 Freedom, NY 14065 SWIS S/B/L ADDRESS & LEGAL DESCRIPTION & CK DIGIT

14.002-3-18.2 044200 Address: 663 Freedom Rd Town of: Freedom

Yorkshire/pioneer School:

NYS Tax & Finance School District Code:

95,300

100.00

95,300

280 - Res Multiple Roll Sect. 1 Parcel Acreage: 1.86

Account No.

Bank Code

Estimated State Aid:

CNTY 21,300,484

TOWN 92,000

PROPERTY TAXPAYER'S BILL OF RIGHTS

The Total Assessed Value of this property is:

The Uniform Percentage of Value used to establish assessments in your municipality was: The assessor estimates the Full Market Value of this property as of July 1, 2015 was:

If you feel your assessment is too high, you have the right to seek a reduction in the future. For further information, please talk to your assessor or go to www.cattco.org/real_property. Please note that the period for filing complaints on the above assessment has passed.

For more information, call your assessor at 716/492-0961

Value Tax Purpose Full Value Estimate Value Exemption Exemption Tax Purpose Full Value Estimate Vet War Cs 12,000 CO/SCHOOL 12,000

PROPERTY TAX Taxing Purpose	KES	Total Tax Levy	% Change From <u>Prior Year</u>	Taxable Assessed Value or Units	Rates per \$1000 or per Unit	Tax Amount
County Tax - 2017	,	54,596,538	2.2	83,300.00	12.854959	1,070.82
Town Tax - 2017		486,474	0.5	95,300.00	4.152014	395.69
Arcade Fire	TOTAL	45,669	-13.8	95,300.00	.542396	51.69
If 65 or over, and this is your primary residence, you may be						
eligible for a Sr. C	itizen exemption	You must apply by 3/1.				

Property description(s): 21 06 03

PENALTY SCHEDULE	Penaity/Interest	<u>Amount</u>	Total Due
Due By: 01/31/2017	0.00	1,518.20	1,518.20
02/28/2017	15.18	1,518.20	1,533.38
03/31/2017	30.36	1,518.20	1,548.56

TOTAL TAXES DUE

\$1,518.20

Apply For Third Party Notification By: 12/15/2017

CHECK BOX [] AND RETURN ENTIRE BILL FOR RECEIPT

Bill No. 000152 2017 TOWN & COUNTY TAXES 044200 14.002-3-18.2 RECEIVER'S STUB Town of: Freedom Pay By: 01/31/2017 **Bank Code** 0.00 1.518.20 1,518.20 School: Yorkshire/pioneer 02/28/2017 15.18 1,518.20 1,533.38 Property Address: 663 Freedom Rd TOTAL TAXES DUE 03/31/2017 30.36 1,518.20 1,548.56 \$1,518.20

Bray Gordon R Bray Martha E 663 Freedom Rd PO Box 73 Freedom, NY 14065



* For Fiscal Year 01/01/2017 to 12/31/2017

* Warrant Date 01/01/2017

Bill No. Sequence No.

Page No.

000153

156 1 of 1

MAKE CHECKS PAYABLE TO:

Freedom Tax Collector 1188 Eagle Street POB 89 Sandusky, NY 14133

716-492-0961 ext 1

TO PAY IN PERSON

Sat 9:00AM - Noon

1188 Eagle St Mon 9:00AM-1PM Wed noon-3PM (Jan only) Thurs 12-3PM (Jan only) & 6-8 Fri 9:00AM-1PM

Brav Gordon R Bray Martha E 663 Freedom Rd PO Box 73

Freedom, NY 14065

SWIS S/B/L ADDRESS & LEGAL DESCRIPTION & CK DIGIT

044200 14.004-1-9.1 Address: 10900 Witt Rd Town of: Freedom

School: Yorkshire/pioneer

NYS Tax & Finance School District Code:

322 - Rural vac>10 Roll Sect. 1 Parcel Acreage: 13.80

Account No.

Bank Code

Estimated State Aid:

CNTY 21,300,484

TOWN 92,000

PROPERTY TAXPAYER'S BILL OF RIGHTS The Total Assessed Value of this property is:

24,500 The Uniform Percentage of Value used to establish assessments in your municipality was: 100.00 The assessor estimates the Full Market Value of this property as of July 1, 2015 was: 24,500

If you feel your assessment is too high, you have the right to seek a reduction in the future. For further information, please talk to your assessor or go to www.cattco.org/real_property. Please note that the period for filing complaints

on the above assessment has passed.

Value Tax Purpose Full Value Estimate Value Exemption Exemption Tax Purpose Full Value Estimate

PROPERTY TAXE	<u> S</u>		% Change From	Taxable Assessed Value or Units	Rates per \$1000	
Taxing Purpose		Total Tax Levy	Prior Year		or per Unit	Tax Amount
County Tax - 2017		54,596,538	2.2	24,500.00	12.854959	314.95
Town Tax - 2017		486,474	0.5	24,500.00	4.152014	101.72
Arcade Fire	TOTAL	45,669	-13.8	24,500.00	.542396	13.29
If 65 or over, and thi	s is your prima	ry residence, you may be				
eligible for a Sr. Citizen exemption. You must apply by 3/1.						
For more information	n, call your asso	essor at 716/492-0961				

Property description(s): 04 06 03

Ff 370.00

PENALTY SCHEDULE	Penalty/Interest	Amount	Total Due	
Due By: 01/31/2017	0.00	429.96	429.96	
02/28/2017	4.30	429.96	434.26	
03/31/2017	8.60	429.96	438.56	

TOTAL TAXES DUE

\$429.96

Apply For Third Party Notification By: 12/15/2017

CHECK BOX [] AND RETURN ENTIRE BILL FOR RECEIPT

Bill No. 000153 2017 TOWN & COUNTY TAXES 044200 14.004-1-9.1 RECEIVER'S STUB Town of: Freedom Pay By: 01/31/2017 Bank Code 0.00 429.96 429.96 School: Yorkshire/pioneer 02/28/2017 4.30 429.96 434.26 Property Address: 10900 Witt Rd TOTAL TAXES DUE 429.96 03/31/2017 8.60 438.56 \$429.96

Bray Gordon R Bray Martha E 663 Freedom Rd PO Box 73 Freedom, NY 14065



* For Fiscal Year 01/01/2017 to 12/31/2017

* Warrant Date 01/01/2017

Bill No. Sequence No.

000154 157

Page No.

1 of 1

MAKE CHECKS PAYABLE TO:

Freedom Tax Collector 1188 Eagle Street POB 89 Sandusky, NY 14133

716-492-0961 ext 1

TO PAY IN PERSON

Sat 9:00AM - Noon

1188 Eagle St Mon 9:00AM-1PM Wed noon-3PM (Jan only) Thurs 12-3PM (Jan only) & 6-8 Fri 9:00AM-1PM

Bray John Paul PO Box 206

Bray Lillian Beth Harder

Sandusky, NY 14133

SWIS S/B/L ADDRESS & LEGAL DESCRIPTION & CK DIGIT

14.005-1-14 044200 Address: 11497 Rte 98 Town of: Freedom

School: Yorkshire/pioneer

NYS Tax & Finance School District Code:

57,800

100.00

210 - 1 Family Res Roll Sect. 1 **Parcel Dimensions:** 102.00 X 200.00

Account No.

Bank Code

Estimated State Aid:

CNTY 21,300,484

TOWN 92,000

PROPERTY TAXPAYER'S BILL OF RIGHTS

The Total Assessed Value of this property is:

The Uniform Percentage of Value used to establish assessments in your municipality was: The assessor estimates the Full Market Value of this property as of July 1, 2015 was:

57,800 If you feel your assessment is too high, you have the right to seek a reduction in the future. For further information, please talk to your assessor or go to www.cattco.org/real_property. Please note that the period for filing complaints

on the above assessment has passed.

Value Tax Purpose Full Value Estimate Value Exemption Exemption Tax Purpose Full Value Estimate

PROPERTY TAX	<u>ES</u>		% Change From	Taxable Assessed Value or Units	Rates per \$1000	
Taxing Purpose		Total Tax Levy	Prior Year	Tunusci i zisesseu Vuitue or einius	or per Unit	Tax Amount
County Tax - 2017		54,596,538	2.2	57,800.00	12.854959	743.02
Town Tax - 2017		486,474	0.5	57,800.00	4.152014	239.99
Arcade Fire	TOTAL	45,669	-13.8	57,800.00	.542396	31.35
Light	TOTAL	2,500	0.0	57,800.00	.249813	14.44
If 65 or over, and this is your primary residence, you may be						
eligible for a Sr. Cit	tizen exemption.	You must apply by 3/1.				

Property description(s): 38 06 03 L/u - Lillian PENALTY SCHEDULE Penalty/Interest Amount

Freedom

Yorkshire/pioneer

11497 Rte 98

For more information, call your assessor at 716/492-0961

Total Due Due By: 01/31/2017 0.00 1.028.80 1.028.80 02/28/2017 10.29 1,028.80 1,039.09 03/31/2017 20.58 1,028.80 1,049.38

TOTAL TAXES DUE

\$1,028.80

Apply For Third Party Notification By: 12/15/2017

CHECK BOX [] AND RETURN ENTIRE BILL FOR RECEIPT

2017 TOWN & COUNTY TAXES RECEIVER'S STUB

03/31/2017

Pay By: 01/31/2017 0.00 1.028.80 02/28/2017 10.29 1,028.80

20.58

1.028.80 1,039.09 1,028.80 1,049.38

Bill No. 000154 044200 14.005-1-14

Bank Code

TOTAL TAXES DUE

\$1,028.80

Bray John Paul Bray Lillian Beth Harder PO Box 206 Sandusky, NY 14133

Town of:

School:

Property Address:



* For Fiscal Year 01/01/2017 to 12/31/2017

* Warrant Date 01/01/2017

Bill No. Sequence No.

000155

Page No.

158 1 of 1

MAKE CHECKS PAYABLE TO:

Freedom Tax Collector 1188 Eagle Street POB 89 Sandusky, NY 14133

716-492-0961 ext 1

TO PAY IN PERSON

Sat 9:00AM - Noon

1188 Eagle St Mon 9:00AM-1PM Wed noon-3PM (Jan only) Thurs 12-3PM (Jan only) & 6-8 Fri 9:00AM-1PM

Brav Leland E Bray Barbara J 1248 Bray Rd Arcade, NY 14009

SWIS S/B/L ADDRESS & LEGAL DESCRIPTION & CK DIGIT

6.003-1-1044200 Address: 1667 Bray Rd Town of: Freedom

School: Yorkshire/pioneer

NYS Tax & Finance School District Code:

140,000

100.00

140,000

210 - 1 Family Res Roll Sect. 1 Parcel Acreage: 1.35

Account No.

Bank Code

Estimated State Aid:

CNTY 21,300,484

TOWN 92,000

PROPERTY TAXPAYER'S BILL OF RIGHTS

The Total Assessed Value of this property is:

The Uniform Percentage of Value used to establish assessments in your municipality was: The assessor estimates the Full Market Value of this property as of July 1, 2015 was:

If you feel your assessment is too high, you have the right to seek a reduction in the future. For further information, please talk to your assessor or go to www.cattco.org/real_property. Please note that the period for filing complaints

on the above assessment has passed.

For more information, call your assessor at 716/492-0961

Value Tax Purpose Full Value Estimate Value Exemption Exemption Tax Purpose Full Value Estimate Vetwar Cts 12,000 CO/TOWN/SCH 12,000

PROPERTY TAX Taxing Purpose		Total Tax Levy	% Change From <u>Prior Year</u>	Taxable Assessed Value or Units	Rates per \$1000 or per Unit	Tax Amount
County Tax - 2017	7	54,596,538	2.2	128,000.00	12.854959	1,645.43
Town Tax - 2017		486,474	0.5	128,000.00	4.152014	531.46
Arcade Fire	TOTAL	45,669	-13.8	140,000.00	.542396	75.94
If 65 or over, and this is your primary residence, you may be						
eligible for a Sr. C	itizen exemption	You must apply by 3/1				

Property description(s): 08 06 04

Penaity/Interest	Amount	<u> 1 otal Due</u>
0.00	2,252.83	2,252.83
22.53	2,252.83	2,275.36
45.06	2,252.83	2,297.89
	0.00 22.53	0.00 2,252.83 22.53 2,252.83

TOTAL TAXES DUE

\$2,252.83

Apply For Third Party Notification By: 12/15/2017

CHECK BOX [] AND RETURN ENTIRE BILL FOR RECEIPT

Bill No. 000155 2017 TOWN & COUNTY TAXES RECEIVER'S STUB 044200 6.003-1-1 Freedom Town of: Pay By: 01/31/2017 **Bank Code** 0.00 2,252,83 2,252,83 School: Yorkshire/pioneer 02/28/2017 22.53 2,252.83 2,275.36 Property Address: TOTAL TAXES DUE 1667 Bray Rd 03/31/2017 45.06 2,252.83 2,297.89 \$2,252.83

Bray Leland E Bray Barbara J 1248 Brav Rd Arcade, NY 14009



* For Fiscal Year 01/01/2017 to 12/31/2017

* Warrant Date 01/01/2017

Bill No. Sequence No.

000156 159

Page No.

1 of 1

MAKE CHECKS PAYABLE TO:

Freedom Tax Collector 1188 Eagle Street POB 89 Sandusky, NY 14133

716-492-0961 ext 1

TO PAY IN PERSON

1188 Eagle St Mon 9:00AM-1PM Wed noon-3PM (Jan only) Thurs 12-3PM (Jan only) & 6-8 Fri 9:00AM-1PM

Sat 9:00AM - Noon

Bray Randy J 681 Freedom Rd Freedom, NY 14065

SWIS S/B/L ADDRESS & LEGAL DESCRIPTION & CK DIGIT

14.002-3-13 044200 Address: 681 Freedom Rd

Town of: Freedom

Yorkshire/pioneer School:

NYS Tax & Finance School District Code: 210 - 1 Family Res Roll Sect. 1

Parcel Dimensions: 177.00 X 140.00

104,000

100.00

104,000

Account No.

Bank Code

Estimated State Aid:

CNTY 21,300,484

TOWN 92,000

PROPERTY TAXPAYER'S BILL OF RIGHTS

The Total Assessed Value of this property is:

The Uniform Percentage of Value used to establish assessments in your municipality was:

The assessor estimates the Full Market Value of this property as of July 1, 2015 was:

If you feel your assessment is too high, you have the right to seek a reduction in the future. For further information, please talk to your assessor or go to www.cattco.org/real_property. Please note that the period for filing complaints on the above assessment has passed.

Value Tax Purpose Full Value Estimate Value Exemption Exemption Tax Purpose Full Value Estimate

PROPERTY TAX	<u>ES</u>		% Change From	Taxable Assessed Value or Units	Rates per \$1000	
Taxing Purpose		Total Tax Levy	Prior Year		or per Unit	Tax Amount
County Tax - 2017		54,596,538	2.2	104,000.00	12.854959	1,336.92
Town Tax - 2017		486,474	0.5	104,000.00	4.152014	431.81
Arcade Fire	TOTAL	45,669	-13.8	104,000.00	.542396	56.41
If 65 or over, and this is your primary residence, you may be						
eligible for a Sr. Citizen exemption. You must apply by 3/1.						
For more information	For more information, call your assessor at 716/492-0961					

Property description(s): 21 06 03

Penaity/Interest	Amount	<u> 1 otal Due</u>
0.00	1,825.14	1,825.14
18.25	1,825.14	1,843.39
36.50	1,825.14	1,861.64
	0.00 18.25	0.00 1,825.14 18.25 1,825.14

TOTAL TAXES DUE

\$1,825.14

Apply For Third Party Notification By: 12/15/2017

CHECK BOX [] AND RETURN ENTIRE BILL FOR RECEIPT

Bill No. 000156 2017 TOWN & COUNTY TAXES 044200 RECEIVER'S STUB 14.002-3-13 Town of: Freedom Pay By: 01/31/2017 **Bank Code** 0.00 1.825.14 1.825.14 School: Yorkshire/pioneer 02/28/2017 18.25 1,825.14 1,843.39 Property Address: 681 Freedom Rd TOTAL TAXES DUE 1,825.14 03/31/2017 1,861.64 36.50 \$1,825.14

Bray Randy J 681 Freedom Rd Freedom, NY 14065



* For Fiscal Year 01/01/2017 to 12/31/2017

* Warrant Date 01/01/2017

Bill No. Sequence No.

2.30

000157

Page No.

160 1 of 1

MAKE CHECKS PAYABLE TO:

Freedom Tax Collector 1188 Eagle Street POB 89 Sandusky, NY 14133

716-492-0961 ext 1

TO PAY IN PERSON

1188 Eagle St Mon 9:00AM-1PM Wed noon-3PM (Jan only) Thurs 12-3PM (Jan only) & 6-8

Fri 9:00AM-1PM Sat 9:00AM - Noon

Bray Randy J 681 Freedom Rd Freedom, NY 14065

SWIS S/B/L ADDRESS & LEGAL DESCRIPTION & CK DIGIT

044200 14.002-3-18.3

Address: 681 Freedom Rd (Off)

Town of: Freedom

Yorkshire/pioneer School:

NYS Tax & Finance School District Code:

Roll Sect. 1 314 - Rural vac<10

Parcel Acreage:

Account No.

Bank Code

Estimated State Aid:

3,900

3,900

100.00

CNTY 21,300,484

TOWN 92,000

PROPERTY TAXPAYER'S BILL OF RIGHTS

The Total Assessed Value of this property is:

The Uniform Percentage of Value used to establish assessments in your municipality was: The assessor estimates the Full Market Value of this property as of July 1, 2015 was:

If you feel your assessment is too high, you have the right to seek a reduction in the future. For further information, please talk to your assessor or go to www.cattco.org/real_property. Please note that the period for filing complaints

on the above assessment has passed.

Exemption	Value	Tax Purpose	Full Value Estimate	Exemption	Value	Tax Purpose	Full Value Estimate
Exchiption	v aruc	Tux Turpose	I dii value Estillate	Excliption	v aruc	Tax Turpose	Tull value Estillate

PROPERTY TAX	<u>ES</u>		% Change From	Taxable Assessed Value or Units	Rates per \$1000		
Taxing Purpose		Total Tax Levy	Prior Year		or per Unit	Tax Amount	
County Tax - 2017		54,596,538	2.2	3,900.00	12.854959	50.13	
Town Tax - 2017		486,474	0.5	3,900.00	4.152014	16.19	
Arcade Fire	TOTAL	45,669	-13.8	3,900.00	.542396	2.12	
If 65 or over, and th	If 65 or over, and this is your primary residence, you may be						
eligible for a Sr. Citizen exemption. You must apply by 3/1.							
For more information	on call your asses	ssor at 716/492-0961					

Property description(s): 21 06 03

PENALTY SCHEDULE	Penalty/Interest	Amount	Total Due	
Due By: 01/31/2017	0.00	68.44	68.44	J
02/28/2017	0.68	68.44	69.12	
03/31/2017	1.37	68.44	69.81	

TOTAL TAXES DUE

\$68.44

Apply For Third Party Notification By: 12/15/2017

CHECK BOX [] AND RETURN ENTIRE BILL FOR RECEIPT

T	F	2017 TOWN & COUNTY TAXES RECEIVER'S STUB				Bill No. 000157 044200 14.002-3-18.3
Town of: School:	Freedom Yorkshire/pioneer	Pay By: 01/31/2017	0.00	68.44	68.44	Bank Code
Property Address:	681 Freedom Rd (Off)	02/28/2017 03/31/2017	0.68 1.37	68.44 68.44	69.12 69.81	TOTAL TAXES DUE

Bray Randy J 681 Freedom Rd Freedom, NY 14065



* For Fiscal Year 01/01/2017 to 12/31/2017

* Warrant Date 01/01/2017

Bill No. Sequence No. Page No.

000158

161 1 of 1

MAKE CHECKS PAYABLE TO:

Freedom Tax Collector 1188 Eagle Street POB 89 Sandusky, NY 14133

716-492-0961 ext 1

TO PAY IN PERSON

1188 Eagle St Mon 9:00AM-1PM Wed noon-3PM (Jan only) Thurs 12-3PM (Jan only) & 6-8

Fri 9:00AM-1PM Sat 9:00AM - Noon

Briggs Grace A Briggs Gary L

439 Freedom Rd Freedom, NY 14065-9732 SWIS S/B/L ADDRESS & LEGAL DESCRIPTION & CK DIGIT

14.002-3-2 044200 Address: 439 Freedom Rd

Town of: Freedom

School: Yorkshire/pioneer

NYS Tax & Finance School District Code:

210 - 1 Family Res Roll Sect. 1 **Parcel Dimensions:** 150.00 X 140.00

Account No.

Bank Code

CNTY 21,300,484 **Estimated State Aid:** 94,500

100.00

94,500

TOWN 92,000

PROPERTY TAXPAYER'S BILL OF RIGHTS

The Total Assessed Value of this property is:

The Uniform Percentage of Value used to establish assessments in your municipality was: The assessor estimates the Full Market Value of this property as of July 1, 2015 was:

If you feel your assessment is too high, you have the right to seek a reduction in the future. For further information, please talk to your assessor or go to www.cattco.org/real_property. Please note that the period for filing complaints on the above assessment has passed.

Value Tax Purpose Full Value Estimate Value Exemption Exemption Tax Purpose Full Value Estimate 1,500 CO/TOWN/SCH Clergy 1,500

PROPERTY TAXE	<u> S</u>		% Change From	Taxable Assessed Value or Units	Rates per \$1000	
Taxing Purpose		Total Tax Levy	Prior Year		or per Unit	Tax Amount
County Tax - 2017		54,596,538	2.2	93,000.00	12.854959	1,195.51
Town Tax - 2017		486,474	0.5	93,000.00	4.152014	386.14
Arcade Fire	TOTAL	45,669	-13.8	94,500.00	.542396	51.26
If 65 or over, and thi	s is your prima	ry residence, you may be				
eligible for a Sr. Citizen exemption. You must apply by 3/1.						
For more information	n, call your asse	essor at 716/492-0961				

Property description(s): 13 06 03 L/u - Arthur-Lois

PENALTY SCHEDULE	Penalty/Interest	Amount	Total Due	
Due By: 01/31/2017	0.00	1,632.91	1,632.91	
02/28/2017	16.33	1,632.91	1,649.24	
03/31/2017	32.66	1,632.91	1,665.57	

TOTAL TAXES DUE

\$1,632.91

Apply For Third Party Notification By: 12/15/2017

CHECK BOX [] AND RETURN ENTIRE BILL FOR RECEIPT

Bill No. 000158 2017 TOWN & COUNTY TAXES 044200 RECEIVER'S STUB 14.002-3-2 Town of: Freedom Pay By: 01/31/2017 **Bank Code** 0.00 1.632.91 1.632.91 School: Yorkshire/pioneer 02/28/2017 16.33 1,632.91 1,649.24 Property Address: 439 Freedom Rd TOTAL TAXES DUE 03/31/2017 1,632.91 1,665.57 32.66 \$1,632.91

Briggs Grace A Briggs Gary L 439 Freedom Rd Freedom, NY 14065-9732



* For Fiscal Year 01/01/2017 to 12/31/2017

* Warrant Date 01/01/2017

Bill No. Sequence No.

000159 162 1 of 1

Page No.

MAKE CHECKS PAYABLE TO:

Freedom Tax Collector 1188 Eagle Street POB 89 Sandusky, NY 14133

716-492-0961 ext 1

TO PAY IN PERSON

Sat 9:00AM - Noon

1188 Eagle St Mon 9:00AM-1PM Wed noon-3PM (Jan only) Thurs 12-3PM (Jan only) & 6-8 Fri 9:00AM-1PM

Brown Billy L 433 Freedom Rd Freedom, NY 14065

SWIS S/B/L ADDRESS & LEGAL DESCRIPTION & CK DIGIT

14.002-3-6.5 044200 Address: 433 Freedom Rd Town of: Freedom

School: Yorkshire/pioneer

NYS Tax & Finance School District Code:

108,100

100.00

108,100

210 - 1 Family Res Roll Sect. 1 **Parcel Dimensions:** 120.00 X 305.00

1199 Account No. **Bank Code** 017

Estimated State Aid:

CNTY 21,300,484

TOWN 92,000

PROPERTY TAXPAYER'S BILL OF RIGHTS

The Total Assessed Value of this property is:

The Uniform Percentage of Value used to establish assessments in your municipality was: The assessor estimates the Full Market Value of this property as of July 1, 2015 was:

If you feel your assessment is too high, you have the right to seek a reduction in the future. For further information, please talk to your assessor or go to www.cattco.org/real_property. Please note that the period for filing complaints on the above assessment has passed.

For more information, call your assessor at 716/492-0961

Value Tax Purpose Full Value Estimate Value Exemption Exemption Tax Purpose Full Value Estimate

PROPERTY TAXES <u>Taxing Purpose</u>		Total Tax Levy	% Change From <u>Prior Year</u>	Taxable Assessed Value or Units	Rates per \$1000 or per Unit	Tax Amount
County Tax - 2017		54,596,538	2.2	108,100.00	12.854959	1,389.62
Town Tax - 2017		486,474	0.5	108,100.00	4.152014	448.83
Arcade Fire	TOTAL	45,669	-13.8	108,100.00	.542396	58.63
If 65 or over, and this is your primary residence, you may be						
eligible for a Sr. Citizen exemption. You must apply by 3/1.						

Property description(s): 13 06 03

<u>Amount</u>	Total Due
1,897.08	1,897.08
1,897.08	1,916.05
1,897.08	1,935.02
	1,897.08 1,897.08

TOTAL TAXES DUE

\$1,897.08

Apply For Third Party Notification By: 12/15/2017

CHECK BOX [] AND RETURN ENTIRE BILL FOR RECEIPT

Bill No. 000159 2017 TOWN & COUNTY TAXES 044200 14.002-3-6.5 RECEIVER'S STUB Town of: Freedom Pay By: 01/31/2017 Bank Code 017 0.00 1.897.08 1.897.08 School: Yorkshire/pioneer 02/28/2017 18.97 1,897.08 1,916.05 Property Address: 433 Freedom Rd TOTAL TAXES DUE 03/31/2017 37.94 1,897.08 1,935.02 \$1,897.08

Brown Billy L 433 Freedom Rd Freedom, NY 14065



* For Fiscal Year 01/01/2017 to 12/31/2017

* Warrant Date 01/01/2017

Bill No. Sequence No.

000160

Page No.

163 1 of 1

MAKE CHECKS PAYABLE TO:

Freedom Tax Collector 1188 Eagle Street POB 89 Sandusky, NY 14133

716-492-0961 ext 1

TO PAY IN PERSON

1188 Eagle St Mon 9:00AM-1PM Wed noon-3PM (Jan only) Thurs 12-3PM (Jan only) & 6-8 Fri 9:00AM-1PM

Sat 9:00AM - Noon

Brown David M Brown Michelle A 451 Freedom Rd Freedom, NY 14065

SWIS S/B/L ADDRESS & LEGAL DESCRIPTION & CK DIGIT

14.002-3-4 044200 Address: 451 Freedom Rd Town of: Freedom

Yorkshire/pioneer School:

NYS Tax & Finance School District Code:

77,800

100.00

77,800

210 - 1 Family Res Roll Sect. 1 **Parcel Dimensions:** 132.00 X 140.00

Account No.

Bank Code

Estimated State Aid:

CNTY 21,300,484

TOWN 92,000

PROPERTY TAXPAYER'S BILL OF RIGHTS

The Total Assessed Value of this property is:

For more information, call your assessor at 716/492-0961

The Uniform Percentage of Value used to establish assessments in your municipality was: The assessor estimates the Full Market Value of this property as of July 1, 2015 was:

If you feel your assessment is too high, you have the right to seek a reduction in the future. For further information, please talk to your assessor or go to www.cattco.org/real_property. Please note that the period for filing complaints on the above assessment has passed.

Value Tax Purpose Full Value Estimate Value Exemption Exemption Tax Purpose Full Value Estimate

PROPERTY TAX Taxing Purpose		Total Tax Levy	% Change From <u>Prior Year</u>	Taxable Assessed Value or Units	Rates per \$1000 or per Unit	Tax Amount		
County Tax - 201	7	54,596,538	2.2	77,800.00	12.854959	1,000.12		
Town Tax - 2017		486,474	0.5	77,800.00	4.152014	323.03		
Arcade Fire	TOTAL	45,669	-13.8	77,800.00	.542396	42.20		
If 65 or over, and this is your primary residence, you may be								
eligible for a Sr. C	eligible for a Sr. Citizen exemption. You must apply by 3/1.							

Property description(s): 13 06 03

PENALTY SCHEDUL	E Penalty/Interest	<u>Amount</u>	Total Due
Due By: 01/31/2017	0.00	1,365.35	1,365.35
02/28/2017	13.65	1,365.35	1,379.00
03/31/2017	27.31	1,365.35	1,392.66

TOTAL TAXES DUE

\$1,365.35

Apply For Third Party Notification By: 12/15/2017

CHECK BOX [] AND RETURN ENTIRE BILL FOR RECEIPT

Bill No. 000160 2017 TOWN & COUNTY TAXES 044200 RECEIVER'S STUB 14.002-3-4 Town of: Freedom Pay By: 01/31/2017 **Bank Code** 0.00 1.365.35 1.365.35 School: Yorkshire/pioneer 02/28/2017 13.65 1,365.35 1,379.00 Property Address: 451 Freedom Rd TOTAL TAXES DUE 03/31/2017 27.31 1,365.35 1,392.66 \$1,365.35

Brown David M Brown Michelle A 451 Freedom Rd Freedom, NY 14065



* For Fiscal Year 01/01/2017 to 12/31/2017

Freedom Tax Collector

Sandusky, NY 14133

716-492-0961 ext 1

1188 Eagle Street POB 89

* Warrant Date 01/01/2017

Bill No. Sequence No.

Page No.

000161

1 of 1

164

MAKE CHECKS PAYABLE TO: TO PAY IN PERSON

1188 Eagle St Mon 9:00AM-1PM

Thurs 12-3PM (Jan only) & 6-8

Wed noon-3PM (Jan only)

Fri 9:00AM-1PM

Sat 9:00AM - Noon

14.002-3-6.4 044200 Address: Freedom Rd Town of: Freedom

Yorkshire/pioneer School:

NYS Tax & Finance School District Code:

SWIS S/B/L ADDRESS & LEGAL DESCRIPTION & CK DIGIT

311 - Res vac land Roll Sect. 1 Parcel Acreage: 1.49

8,800

100.00

Account No.

Bank Code

CNTY 21,300,484 **Estimated State Aid:**

TOWN 92,000

Freedom, NY 14065

PROPERTY TAXPAYER'S BILL OF RIGHTS

Brown David M

Brown Michelle A 451 Freedom Rd

The Total Assessed Value of this property is:

The Uniform Percentage of Value used to establish assessments in your municipality was: The assessor estimates the Full Market Value of this property as of July 1, 2015 was:

8,800 If you feel your assessment is too high, you have the right to seek a reduction in the future. For further information, please talk to your assessor or go to www.cattco.org/real_property. Please note that the period for filing complaints

on the above assessment has passed.

For more information, call your assessor at 716/492-0961

Value Tax Purpose Full Value Estimate Value Exemption Exemption Tax Purpose Full Value Estimate

PROPERTY TAXES Taxing Purpose		Total Tax Levy	% Change From <u>Prior Year</u>	Taxable Assessed Value or Units	Rates per \$1000 or per Unit	Tax Amount
County Tax - 2017		54,596,538	2.2	8,800.00	12.854959	113.12
Town Tax - 2017		486,474	0.5	8,800.00	4.152014	36.54
Arcade Fire	TOTAL	45,669	-13.8	8,800.00	.542396	4.77
If 65 or over, and this i	is your primar	y residence, you may be				
eligible for a Sr. Citizen exemption. You must apply by 3/1.						

Property description(s): 13 06 03

PENALTY SCHEDULE	Penaity/Interest	<u>Amount</u>	<u> 1 otai Due</u>
Due By: 01/31/2017	0.00	154.43	154.43
02/28/2017	1.54	154.43	155.97
03/31/2017	3.09	154.43	157.52

TOTAL TAXES DUE

\$154.43

Apply For Third Party Notification By: 12/15/2017

CHECK BOX [] AND RETURN ENTIRE BILL FOR RECEIPT

Bill No. 000161 2017 TOWN & COUNTY TAXES 044200 14.002-3-6.4 RECEIVER'S STUB Town of: Freedom 154.43 Bank Code Pay By: 01/31/2017 0.00 154.43 School: Yorkshire/pioneer 02/28/2017 1.54 154.43 155.97 Property Address: TOTAL TAXES DUE Freedom Rd 03/31/2017 3.09 154.43 157.52 \$154.43

Brown David M Brown Michelle A 451 Freedom Rd Freedom, NY 14065



* For Fiscal Year 01/01/2017 to 12/31/2017

* Warrant Date 01/01/2017

Bill No. Sequence No.

000162 165 1 of 1

Page No.

MAKE CHECKS PAYABLE TO:

Freedom Tax Collector 1188 Eagle Street POB 89 Sandusky, NY 14133

716-492-0961 ext 1

TO PAY IN PERSON

1188 Eagle St Mon 9:00AM-1PM Wed noon-3PM (Jan only) Thurs 12-3PM (Jan only) & 6-8 Fri 9:00AM-1PM

Fri 9:00AM-1PM Sat 9:00AM - Noon

Brown Garth A Brown Linda D 321 Freedom Rd Freedom, NY 14065

SWIS S/B/L ADDRESS & LEGAL DESCRIPTION & CK DIGIT

044200 14.002-2-21 Address: 321 Freedom Rd

Town of: Freedom

School: Yorkshire/pioneer

NYS Tax & Finance School District Code:

210 - 1 Family Res Roll Sect. 1 Parcel Acreage: 0.50

93.500

100.00

93.500

Account No. 0083

Bank Code

Estimated State Aid:

CNTY 21,300,484

TOWN 92,000

PROPERTY TAXPAYER'S BILL OF RIGHTS

The Total Assessed Value of this property is:

For more information, call your assessor at 716/492-0961

The **Uniform Percentage of Value** used to establish assessments in your municipality was:

The assessor estimates the **Full Market Value** of this property **as of July 1, 2015 was:**

If you feel your assessment is too high, you have the right to seek a reduction in the future. For further information, please talk to your assessor or go to www.cattco.org/real_property. Please note that the period for filing complaints on the above assessment has passed.

Exemption Value Tax Purpose Full Value Estimate Exemption Value Tax Purpose Full Value Estimate

PROPERTY TAXI	E <u>S</u>		% Change From	Taxable Assessed Value or Units	Rates per \$1000			
Taxing Purpose		Total Tax Levy	Prior Year		or per Unit	Tax Amount		
County Tax - 2017		54,596,538	2.2	93,500.00	12.854959	1,201.94		
Town Tax - 2017		486,474	0.5	93,500.00	4.152014	388.21		
Arcade Fire	TOTAL	45,669	-13.8	93,500.00	.542396	50.71		
If 65 or over, and this is your primary residence, you may be								
eligible for a Sr. Cit	eligible for a Sr. Citizen exemption. You must apply by 3/1.							

Property description(s): 13 06 03

PENALTY SCHE	DULE <u>Penaity/Interest</u>	<u>Amount</u>	Total Due
Due By: 01/31/201	0.00	1,640.86	1,640.86
02/28/201	17 16.41	1,640.86	1,657.27
03/31/201	17 32.82	1,640.86	1,673.68

TOTAL TAXES DUE

\$1,640.86

Apply For Third Party Notification By: 12/15/2017

Taxes paid by _____CA CI

CHECK BOX [] AND RETURN ENTIRE BILL FOR RECEIPT

Bill No. 000162 2017 TOWN & COUNTY TAXES 044200 RECEIVER'S STUB 14.002-2-21 Town of: Freedom Pay By: 01/31/2017 **Bank Code** 0.00 1,640.86 1,640.86 School: Yorkshire/pioneer 02/28/2017 16.41 1,640.86 1,657.27 Property Address: TOTAL TAXES DUE 321 Freedom Rd 1,640.86 03/31/2017 1,673.68 32.82 \$1,640.86

Brown Garth A Brown Linda D 321 Freedom Rd Freedom, NY 14065



* For Fiscal Year 01/01/2017 to 12/31/2017

* Warrant Date 01/01/2017

Bill No. Sequence No.

000163

Page No.

166 1 of 1

MAKE CHECKS PAYABLE TO:

Freedom Tax Collector 1188 Eagle Street POB 89 Sandusky, NY 14133

716-492-0961 ext 1

TO PAY IN PERSON

1188 Eagle St Mon 9:00AM-1PM Wed noon-3PM (Jan only) Thurs 12-3PM (Jan only) & 6-8

Fri 9:00AM-1PM Sat 9:00AM - Noon

Brown John Michael Brown Kim M 244 Freedom Rd Freedom, NY 14065

SWIS S/B/L ADDRESS & LEGAL DESCRIPTION & CK DIGIT

14.002-2-18.2 044200 Address: 244 Freedom Rd

Town of: Freedom

Yorkshire/pioneer School:

NYS Tax & Finance School District Code:

133,300

100.00

133,300

210 - 1 Family Res Roll Sect. 1 2.40

Parcel Acreage: Account No.

Bank Code

Estimated State Aid:

CNTY 21,300,484

TOWN 92,000

PROPERTY TAXPAYER'S BILL OF RIGHTS

The Total Assessed Value of this property is:

The Uniform Percentage of Value used to establish assessments in your municipality was: The assessor estimates the Full Market Value of this property as of July 1, 2015 was:

If you feel your assessment is too high, you have the right to seek a reduction in the future. For further information, please talk to your assessor or go to www.cattco.org/real_property. Please note that the period for filing complaints on the above assessment has passed.

Value Tax Purpose Full Value Estimate Value Exemption Exemption Tax Purpose Full Value Estimate

PROPERTY TAXES		% Change From	Taxable Assessed Value or Units	Rates per \$1000	
Taxing Purpose	Total Tax Levy	Prior Year		or per Unit	Tax Amount
County Tax - 2017	54,596,538	2.2	133,300.00	12.854959	1,713.57
Town Tax - 2017	486,474	0.5	133,300.00	4.152014	553.46
Arcade Fire TOTAL	45,669	-13.8	133,300.00	.542396	72.30
If 65 or over, and this is your primary residence, you may be					
eligible for a Sr. Citizen exemption. You must apply by 3/1.					
For more information, call your	assessor at 716/492-0961				

Property description(s): 05 06 03

Penaity/Interest	Amount	<u> 1 otai Due</u>
0.00	2,339.33	2,339.33
23.39	2,339.33	2,362.72
46.79	2,339.33	2,386.12
	0.00 23.39	0.00 2,339.33 23.39 2,339.33

TOTAL TAXES DUE

\$2,339.33

Apply For Third Party Notification By: 12/15/2017

CHECK BOX [] AND RETURN ENTIRE BILL FOR RECEIPT

Bill No. 000163 2017 TOWN & COUNTY TAXES 044200 14.002-2-18.2 RECEIVER'S STUB Town of: Freedom Pay By: 01/31/2017 Bank Code 0.00 2,339,33 2,339,33 School: Yorkshire/pioneer 02/28/2017 23.39 2,339.33 2,362.72 Property Address: 244 Freedom Rd TOTAL TAXES DUE 03/31/2017 46.79 2,339.33 2,386.12 \$2,339.33

Brown John Michael Brown Kim M 244 Freedom Rd Freedom, NY 14065



* For Fiscal Year 01/01/2017 to 12/31/2017

* Warrant Date 01/01/2017

1188 Eagle St Mon 9:00AM-1PM

Bill No. Sequence No.

000164 167

Page No. 1 of 1

MAKE CHECKS PAYABLE TO: TO PAY IN PERSON

Freedom Tax Collector 1188 Eagle Street POB 89 Sandusky, NY 14133

Wed noon-3PM (Jan only) Thurs 12-3PM (Jan only) & 6-8 Fri 9:00AM-1PM 716-492-0961 ext 1 Sat 9:00AM - Noon

> Brown Raymond L 2541 California Hill Rd Delevan, NY 14042

SWIS S/B/L ADDRESS & LEGAL DESCRIPTION & CK DIGIT

13.002-1-24.5 044200

Address: 2541 California Hill Rd

Town of: Freedom

School: Yorkshire/pioneer

NYS Tax & Finance School District Code:

270 - Mfg housing Roll Sect. 1

9.71

Parcel Acreage: Account No.

Bank Code

Estimated State Aid:

CNTY 21,300,484

TOWN 92,000

PROPERTY TAXPAYER'S BILL OF RIGHTS The Total Assessed Value of this property is:

49,600 The Uniform Percentage of Value used to establish assessments in your municipality was: 100.00 The assessor estimates the Full Market Value of this property as of July 1, 2015 was: 49,600

If you feel your assessment is too high, you have the right to seek a reduction in the future. For further information, please talk to your assessor or go to www.cattco.org/real_property. Please note that the period for filing complaints on the above assessment has passed.

Value Tax Purpose Full Value Estimate Value Exemption Exemption Tax Purpose Full Value Estimate

PROPERTY TAXE	<u>S</u>		% Change From	Taxable Assessed Value or Units	Rates per \$1000	
Taxing Purpose		Total Tax Levy	Prior Year		or per Unit	Tax Amount
County Tax - 2017		54,596,538	2.2	49,600.00	12.854959	637.61
Town Tax - 2017		486,474	0.5	49,600.00	4.152014	205.94
Delevan Fire	TOTAL	10,000	0.0	49,600.00	.422232	20.94
If 65 or over, and this is your primary residence, you may be						
eligible for a Sr. Citizen exemption. You must apply by 3/1.						
For more information	n, call your ass	essor at 716/492-0961				

Property description(s): 29 06 04

Penalty/Interest	<u>Amount</u>	Total Due
0.00	864.49	864.49
8.64	864.49	873.13
17.29	864.49	881.78
	0.00 8.64	0.00 864.49 8.64 864.49

TOTAL TAXES DUE

\$864.49

Apply For Third Party Notification By: 12/15/2017

CHECK BOX [] AND RETURN ENTIRE BILL FOR RECEIPT

Bill No. 000164 2017 TOWN & COUNTY TAXES 044200 13.002-1-24.5 RECEIVER'S STUB Freedom Town of: Pay By: 01/31/2017 **Bank Code** 0.00 864.49 864.49 School: Yorkshire/pioneer 02/28/2017 8.64 864.49 873.13 Property Address: 2541 California Hill Rd TOTAL TAXES DUE 881.78 03/31/2017 17.29 864.49 \$864.49

Brown Raymond L 2541 California Hill Rd Delevan, NY 14042



* For Fiscal Year 01/01/2017 to 12/31/2017

* Warrant Date 01/01/2017

Bill No. Sequence No.

000165 168 1 of 1

Page No.

MAKE CHECKS PAYABLE TO:

Freedom Tax Collector 1188 Eagle Street POB 89 Sandusky, NY 14133

716-492-0961 ext 1

TO PAY IN PERSON

1188 Eagle St Mon 9:00AM-1PM Wed noon-3PM (Jan only) Thurs 12-3PM (Jan only) & 6-8 Fri 9:00AM-1PM

Sat 9:00AM - Noon

Brown Richard R Brown Joan M 618 Keeneland Terrace Woodstock, GA 30189

SWIS S/B/L ADDRESS & LEGAL DESCRIPTION & CK DIGIT

6.003-4-25 044200 Address: Fawn Ln Town of: Freedom

Yorkshire/pioneer School:

NYS Tax & Finance School District Code:

7,700

7,700

100.00

270 - Mfg housing Roll Sect. 1 Parcel Acreage: 1.93

Account No.

Bank Code

Estimated State Aid:

CNTY 21,300,484

TOWN 92,000

PROPERTY TAXPAYER'S BILL OF RIGHTS

The Total Assessed Value of this property is:

The Uniform Percentage of Value used to establish assessments in your municipality was: The assessor estimates the Full Market Value of this property as of July 1, 2015 was:

If you feel your assessment is too high, you have the right to seek a reduction in the future. For further information, please talk to your assessor or go to www.cattco.org/real_property. Please note that the period for filing complaints on the above assessment has passed.

Value Tax Purpose Full Value Estimate Value Exemption Exemption Tax Purpose Full Value Estimate

PROPERTY TAXI Taxing Purpose	<u>ES</u>	Total Tax Levy	% Change From <u>Prior Year</u>	Taxable Assessed Value or Units	Rates per \$1000 or per Unit	Tax Amount
County Tax - 2017		54,596,538	2.2	7,700.00	12.854959	98.98
Town Tax - 2017		486,474	0.5	7,700.00	4.152014	31.97
School Relevy						114.46
Arcade Fire	TOTAL	45,669	-13.8	7,700.00	.542396	4.18
If 65 or over, and th	is is your prima	ry residence, you may be				

eligible for a Sr. Citizen exemption. You must apply by 3/1. For more information, call your assessor at 716/492-0961 Taxes from one or more prior levies remain due and owing. For payment information contact the County Treasurers

Office at 716/701-3296 or 716/938-2290.

CONTINUED FAILURE TO PAY ALL OF THE TAXES LEVIED AGAINST THE

PROPERTY WILL RESULT IN THE LOSS OF YOUR PROPERTY.

Property description(s): 32 06 03 Roger Abell Sd Lot 21

PENALTY SCHEDULE	Penalty/Interest	<u>Amount</u>	<u>Total Due</u>
Due By: 01/31/2017	0.00	249.59	249.59
02/28/2017	2.50	249.59	252.09
03/31/2017	4.99	249.59	254.58

TOTAL TAXES DUE

\$249.59

** Prior Taxes Due **

Apply For Third Party Notification By: 12/15/2017

CHECK BOX [] AND RETURN ENTIRE BILL FOR RECEIPT

Bill No. 000165 2017 TOWN & COUNTY TAXES 044200 RECEIVER'S STUB 6.003-4-25 Town of: Freedom Pay By: 01/31/2017 **Bank Code** 0.00 249.59 249.59 School: Yorkshire/pioneer 02/28/2017 2.50 249.59 252.09 TOTAL TAXES DUE Property Address: Fawn Ln 03/31/2017 4.99 249.59 254.58 \$249.59

Brown Richard R Brown Joan M 618 Keeneland Terrace Woodstock, GA 30189



* For Fiscal Year 01/01/2017 to 12/31/2017

* Warrant Date 01/01/2017

Bill No. Sequence No.

000166

Page No.

169 1 of 1

MAKE CHECKS PAYABLE TO:

Freedom Tax Collector 1188 Eagle Street POB 89 Sandusky, NY 14133

716-492-0961 ext 1

TO PAY IN PERSON

1188 Eagle St Mon 9:00AM-1PM Wed noon-3PM (Jan only) Thurs 12-3PM (Jan only) & 6-8 Fri 9:00AM-1PM

Sat 9:00AM - Noon

Brown Ronald W Brown Rhonda J 11614 North Rd Freedom, NY 14065

SWIS S/B/L ADDRESS & LEGAL DESCRIPTION & CK DIGIT

6.004-1-44.3 044200 Address: 11614 North Rd Town of: Freedom

School: Yorkshire/pioneer

NYS Tax & Finance School District Code:

162,600

100.00

162,600

240 - Rural res Roll Sect. 1 Parcel Acreage: 12.65

Account No.

Estimated State Aid:

Bank Code

CNTY 21,300,484

TOWN 92,000

PROPERTY TAXPAYER'S BILL OF RIGHTS

The Total Assessed Value of this property is:

The Uniform Percentage of Value used to establish assessments in your municipality was:

The assessor estimates the Full Market Value of this property as of July 1, 2015 was:

If you feel your assessment is too high, you have the right to seek a reduction in the future. For further information, please talk to your assessor or go to www.cattco.org/real_property. Please note that the period for filing complaints on the above assessment has passed.

Value Tax Purpose Full Value Estimate Value Exemption Exemption Tax Purpose Full Value Estimate

PROPERTY TAXI Taxing Purpose	<u>ES</u>	Total Tax Levy	% Change From <u>Prior Year</u>	Taxable Assessed Value or Units	Rates per \$1000 or per Unit	Tax Amount
County Tax - 2017		54,596,538	2.2	162,600.00	12.854959	2,090.22
Town Tax - 2017		486,474	0.5	162,600.00	4.152014	675.12
Arcade Fire	TOTAL	45,669	-13.8	162,600.00	.542396	88.19
If 65 or over, and this is your primary residence, you may be						
eligible for a Sr. Citizen exemption. You must apply by 3/1.						
For more informatio	n, call your asse	essor at 716/492-0961				

Property description(s): 15 06 03

PENALTY SCHEDULE	renaity/interest	Amount	Total Due
Due By: 01/31/2017	0.00	2,853.53	2,853.53
02/28/2017	28.54	2,853.53	2,882.07
03/31/2017	57.07	2,853.53	2,910.60

TOTAL TAXES DUE

\$2,853.53

Apply For Third Party Notification By: 12/15/2017

CHECK BOX [] AND RETURN ENTIRE BILL FOR RECEIPT

Bill No. 000166 2017 TOWN & COUNTY TAXES 044200 6.004-1-44.3 RECEIVER'S STUB Town of: Freedom Pay By: 01/31/2017 **Bank Code** 0.00 2.853.53 2.853.53 School: Yorkshire/pioneer 02/28/2017 28.54 2,853.53 2,882.07 Property Address: 11614 North Rd TOTAL TAXES DUE 03/31/2017 57.07 2,853.53 2,910.60 \$2,853.53

Brown Ronald W Brown Rhonda J 11614 North Rd Freedom, NY 14065



* For Fiscal Year 01/01/2017 to 12/31/2017

* Warrant Date 01/01/2017

Bill No. Sequence No.

87.00

000167 170

Page No.

1 of 1

MAKE CHECKS PAYABLE TO:

Freedom Tax Collector 1188 Eagle Street POB 89 Sandusky, NY 14133

716-492-0961 ext 1

TO PAY IN PERSON

Sat 9:00AM - Noon

1188 Eagle St Mon 9:00AM-1PM Wed noon-3PM (Jan only) Thurs 12-3PM (Jan only) & 6-8 Fri 9:00AM-1PM

Brown Scott L Day Ardean E 11966 Rte. 98 Aarcade, NY 14009

SWIS S/B/L ADDRESS & LEGAL DESCRIPTION & CK DIGIT

6.003-1-2 044200 Address: 11966 Rte 98 Town of: Freedom

School: Yorkshire/pioneer

NYS Tax & Finance School District Code:

156,900

100.00

156,900

113 - Cattle farm Roll Sect. 1

Parcel Acreage: Account No. 0176

Estimated State Aid:

Bank Code

CNTY 21,300,484

TOWN 92,000

PROPERTY TAXPAYER'S BILL OF RIGHTS

The Total Assessed Value of this property is:

The Uniform Percentage of Value used to establish assessments in your municipality was:

The assessor estimates the Full Market Value of this property as of July 1, 2015 was:

If you feel your assessment is too high, you have the right to seek a reduction in the future. For further information, please talk to your assessor or go to www.cattco.org/real_property. Please note that the period for filing complaints on the above assessment has passed.

Value Tax Purpose Full Value Estimate Value Exemption Exemption Tax Purpose Full Value Estimate Ag Dist 15,790 CO/TOWN/SCH 15,790

PROPERTY TAXI Taxing Purpose	<u>ES</u>	Total Tax Levy	% Change From <u>Prior Year</u>	Taxable Assessed Value or Units	Rates per \$1000 or per Unit	Tax Amount
County Tax - 2017		54,596,538	2.2	141,110.00	12.854959	1,813.96
Town Tax - 2017		486,474	0.5	141,110.00	4.152014	585.89
Arcade Fire	TOTAL	45,669	-13.8	156,900.00	.542396	85.10
If 65 or over, and this is your primary residence, you may be						
eligible for a Sr. Cit	izen exemption.	You must apply by 3/1.				

MAY BE SUBJECT TO PAYMENT UNDER AG DIST LAW UNTIL 2020

Property description(s): 08 06 04 L/u - Ardean Day

For more information, call your assessor at 716/492-0961

Penalty/Interest	<u>Amount</u>	Total Due
0.00	2,484.95	2,484.95
24.85	2,484.95	2,509.80
49.70	2,484.95	2,534.65
	0.00 24.85	0.00 2,484.95 24.85 2,484.95

TOTAL TAXES DUE

\$2,484.95

\$2,484.95

Apply For Third Party Notification By: 12/15/2017

CHECK BOX [] AND RETURN ENTIRE BILL FOR RECEIPT

Bill No. 000167 2017 TOWN & COUNTY TAXES RECEIVER'S STUB 044200 6.003-1-2 Town of: Freedom Pay By: 01/31/2017 **Bank Code** 0.00 2,484.95 2,484.95 School: Yorkshire/pioneer 02/28/2017 24.85 2,484.95 2,509.80 Property Address: 11966 Rte 98 TOTAL TAXES DUE 03/31/2017 49.70 2,484.95 2,534.65

Brown Scott L Day Ardean E 11966 Rte. 98 Aarcade, NY 14009



* For Fiscal Year 01/01/2017 to 12/31/2017

* Warrant Date 01/01/2017

Bill No. Sequence No.

000168 171

1 of 1

Page No.

MAKE CHECKS PAYABLE TO:

Freedom Tax Collector 1188 Eagle Street POB 89 Sandusky, NY 14133

716-492-0961 ext 1

TO PAY IN PERSON

1188 Eagle St Mon 9:00AM-1PM Wed noon-3PM (Jan only) Thurs 12-3PM (Jan only) & 6-8

Fri 9:00AM-1PM Sat 9:00AM - Noon

Brown Timothy L 11447 North Rd Freedom, NY 14065 SWIS S/B/L ADDRESS & LEGAL DESCRIPTION & CK DIGIT

14.002-1-2.4 044200 Address: 11447 North Rd Town of: Freedom

Yorkshire/pioneer School:

NYS Tax & Finance School District Code:

51.100

100.00

51.100

270 - Mfg housing Roll Sect. 1 Parcel Acreage: 7.28

Account No.

Bank Code

Estimated State Aid:

CNTY 21,300,484

TOWN 92,000

PROPERTY TAXPAYER'S BILL OF RIGHTS

The Total Assessed Value of this property is:

The Uniform Percentage of Value used to establish assessments in your municipality was: The assessor estimates the Full Market Value of this property as of July 1, 2015 was:

If you feel your assessment is too high, you have the right to seek a reduction in the future. For further information, please talk to your assessor or go to www.cattco.org/real_property. Please note that the period for filing complaints on the above assessment has passed.

For more information, call your assessor at 716/492-0961

Value Tax Purpose Full Value Estimate Value Exemption Exemption Tax Purpose Full Value Estimate

PROPERTY TAX	<u>ES</u>		% Change From	Taxable Assessed Value or Units	Rates per \$1000	
Taxing Purpose		Total Tax Levy	Prior Year	14.40.02 1155.05500 (41.40 01 01.415	or per Unit	Tax Amount
County Tax - 2017		54,596,538	2.2	51,100.00	12.854959	656.89
Town Tax - 2017		486,474	0.5	51,100.00	4.152014	212.17
Arcade Fire	TOTAL	45,669	-13.8	51,100.00	.542396	27.72
If 65 or over, and the	nis is your prima	ry residence, you may be				
eligible for a Sr. Ci	tizen exemption	You must apply by 3/1.				

Property description(s): 14 06 03

Penalty/Interest	<u>Amount</u>	Total Due
0.00	896.78	896.78
8.97	896.78	905.75
17.94	896.78	914.72
	0.00 8.97	0.00 896.78 8.97 896.78

TOTAL TAXES DUE

\$896.78

Apply For Third Party Notification By: 12/15/2017

CHECK BOX [] AND RETURN ENTIRE BILL FOR RECEIPT

Bill No. 000168 2017 TOWN & COUNTY TAXES 044200 14.002-1-2.4 RECEIVER'S STUB Town of: Freedom Pay By: 01/31/2017 **Bank Code** 0.00 896.78 896.78 School: Yorkshire/pioneer 02/28/2017 8.97 896.78 905.75 Property Address: 11447 North Rd TOTAL TAXES DUE 03/31/2017 17.94 896.78 914.72 \$896.78

Brown Timothy L 11447 North Rd Freedom, NY 14065



* For Fiscal Year 01/01/2017 to 12/31/2017

* Warrant Date 01/01/2017

Bill No. Sequence No.

000169

Page No.

172 1 of 1

MAKE CHECKS PAYABLE TO:

Freedom Tax Collector 1188 Eagle Street POB 89 Sandusky, NY 14133

716-492-0961 ext 1

TO PAY IN PERSON

1188 Eagle St Mon 9:00AM-1PM Wed noon-3PM (Jan only) Thurs 12-3PM (Jan only) & 6-8

Fri 9:00AM-1PM Sat 9:00AM - Noon

BROWN TIMOTHY L. BROWN ANN E.

7173 Lake Rd Belfast, NY 14711 SWIS S/B/L ADDRESS & LEGAL DESCRIPTION & CK DIGIT

044200 14.002-1-2.2 Address: North Rd Town of: Freedom

Yorkshire/pioneer School:

NYS Tax & Finance School District Code:

25,000

100.00

25,000

322 - Rural vac>10 Roll Sect. 1

14.55

Parcel Acreage:

Account No.

Bank Code

Estimated State Aid:

CNTY 21,300,484

TOWN 92,000

PROPERTY TAXPAYER'S BILL OF RIGHTS

The Total Assessed Value of this property is:

The Uniform Percentage of Value used to establish assessments in your municipality was: The assessor estimates the Full Market Value of this property as of July 1, 2015 was:

If you feel your assessment is too high, you have the right to seek a reduction in the future. For further information, please talk to your assessor or go to www.cattco.org/real_property. Please note that the period for filing complaints

on the above assessment has passed.

For more information, call your assessor at 716/492-0961

Value Tax Purpose Full Value Estimate Value Exemption Exemption Tax Purpose Full Value Estimate

PROPERTY TAX	ES		% Change From	Taxable Assessed Value or Units	Rates per \$1000		
Taxing Purpose		Total Tax Levy	Prior Year		or per Unit	Tax Amount	
County Tax - 2017		54,596,538	2.2	25,000.00	12.854959	321.37	
Town Tax - 2017		486,474	0.5	25,000.00	4.152014	103.80	
Arcade Fire	TOTAL	45,669	-13.8	25,000.00	.542396	13.56	
If 65 or over, and this is your primary residence, you may be							
eligible for a Sr. Cit	eligible for a Sr. Citizen exemption. You must apply by 3/1.						

Property description(s): 14/15 06 03

Penalty/Interest	<u>Amount</u>	Total Due
0.00	438.73	438.73
4.39	438.73	443.12
8.77	438.73	447.50
	0.00 4.39	0.00 438.73 4.39 438.73

TOTAL TAXES DUE

\$438.73

Apply For Third Party Notification By: 12/15/2017

CHECK BOX [] AND RETURN ENTIRE BILL FOR RECEIPT

Bill No. 000169 2017 TOWN & COUNTY TAXES 044200 14.002-1-2.2 RECEIVER'S STUB Town of: Freedom Pay By: 01/31/2017 Bank Code 0.00 438.73 438.73 School: Yorkshire/pioneer 02/28/2017 4.39 438.73 443.12 Property Address: TOTAL TAXES DUE North Rd 447.50 03/31/2017 8.77 438.73 \$438.73

BROWN TIMOTHY L. BROWN ANN E. 7173 Lake Rd Belfast, NY 14711



* For Fiscal Year 01/01/2017 to 12/31/2017

* Warrant Date 01/01/2017

Bill No. Sequence No.

000170 173

Page No.

1 of 1

MAKE CHECKS PAYABLE TO:

Freedom Tax Collector 1188 Eagle Street POB 89 Sandusky, NY 14133

716-492-0961 ext 1

TO PAY IN PERSON

1188 Eagle St Mon 9:00AM-1PM Wed noon-3PM (Jan only) Thurs 12-3PM (Jan only) & 6-8

Fri 9:00AM-1PM Sat 9:00AM - Noon

BROWN TIMOTHY L. BROWN ANN E. 7173 Lake Rd Belfast, NY 14711

SWIS S/B/L ADDRESS & LEGAL DESCRIPTION & CK DIGIT

14.002-1-2.7 044200 Address: 11585 North Rd Town of: Freedom

School: Yorkshire/pioneer

NYS Tax & Finance School District Code:

270 - Mfg housing Roll Sect. 1 Parcel Acreage: 5.65

Account No. 1566

Estimated State Aid:

Bank Code

CNTY 21,300,484

TOWN 92,000

PROPERTY TAXPAYER'S BILL OF RIGHTS

The Total Assessed Value of this property is:

For more information, call your assessor at 716/492-0961

89,900 The Uniform Percentage of Value used to establish assessments in your municipality was: 100.00 The assessor estimates the Full Market Value of this property as of July 1, 2015 was: 89,900

If you feel your assessment is too high, you have the right to seek a reduction in the future. For further information, please talk to your assessor or go to www.cattco.org/real_property. Please note that the period for filing complaints on the above assessment has passed.

Value Tax Purpose Full Value Estimate Value Exemption Exemption Tax Purpose Full Value Estimate

PROPERTY TAXE	<u>S</u>		% Change From	Taxable Assessed Value or Units	Rates per \$1000		
Taxing Purpose		Total Tax Levy	Prior Year		or per Unit	Tax Amount	
County Tax - 2017		54,596,538	2.2	89,900.00	12.854959	1,155.66	
Town Tax - 2017		486,474	0.5	89,900.00	4.152014	373.27	
Arcade Fire	TOTAL	45,669	-13.8	89,900.00	.542396	48.76	
If 65 or over, and this is your primary residence, you may be							
eligible for a Sr. Citiz	eligible for a Sr. Citizen exemption. You must apply by 3/1.						

Property description(s): 14/15 06 03

Penaity/Interest	Amount	<u> 1 otai Due</u>
0.00	1,577.69	1,577.69
15.78	1,577.69	1,593.47
31.55	1,577.69	1,609.24
	0.00 15.78	0.00 1,577.69 15.78 1,577.69

TOTAL TAXES DUE

\$1,577.69

Apply For Third Party Notification By: 12/15/2017

CHECK BOX [] AND RETURN ENTIRE BILL FOR RECEIPT

Bill No. 000170 2017 TOWN & COUNTY TAXES 044200 14.002-1-2.7 RECEIVER'S STUB Town of: Freedom Pay By: 01/31/2017 **Bank Code** 0.00 1.577.69 1,577.69 School: Yorkshire/pioneer 02/28/2017 15.78 1,577.69 1,593.47 Property Address: TOTAL TAXES DUE 11585 North Rd 1,577.69 03/31/2017 31.55 1,609.24 \$1,577.69

BROWN TIMOTHY L. BROWN ANN E. 7173 Lake Rd Belfast, NY 14711



* For Fiscal Year 01/01/2017 to 12/31/2017

* Warrant Date 01/01/2017

Bill No. Sequence No.

000171

Page No.

174 1 of 1

MAKE CHECKS PAYABLE TO:

Freedom Tax Collector 1188 Eagle Street POB 89 Sandusky, NY 14133

716-492-0961 ext 1

TO PAY IN PERSON

1188 Eagle St Mon 9:00AM-1PM Wed noon-3PM (Jan only) Thurs 12-3PM (Jan only) & 6-8 Fri 9:00AM-1PM

Sat 9:00AM - Noon

Brunner Robert A 1396 Eagle St Sandusky, NY 14133

SWIS S/B/L ADDRESS & LEGAL DESCRIPTION & CK DIGIT

14.005-1-40 044200 Address: 1396 Eagle St Town of: Freedom

School: Yorkshire/pioneer

NYS Tax & Finance School District Code:

99,500

100.00

99,500

210 - 1 Family Res Roll Sect. 1 **Parcel Dimensions:** 113.00 X 259.00

Account No. 0210 **Bank Code** 017

Estimated State Aid:

CNTY 21,300,484

TOWN 92,000

PROPERTY TAXPAYER'S BILL OF RIGHTS

The Total Assessed Value of this property is:

The Uniform Percentage of Value used to establish assessments in your municipality was: The assessor estimates the Full Market Value of this property as of July 1, 2015 was:

If you feel your assessment is too high, you have the right to seek a reduction in the future. For further information, please talk to your assessor or go to www.cattco.org/real_property. Please note that the period for filing complaints on the above assessment has passed.

For more information, call your assessor at 716/492-0961

Value Tax Purpose Full Value Estimate Value Exemption Exemption Tax Purpose Full Value Estimate

PROPERTY TAX Taxing Purpose	<u>ES</u>	Total Tax Levy	% Change From Prior Year	Taxable Assessed Value or Units	Rates per \$1000 or per Unit	Tax Amount	
1 axing 1 ui pose		Total Tax Levy	11101 Teat		or per cint	1 ax Amount	
County Tax - 2017		54,596,538	2.2	99,500.00	12.854959	1,279.07	
Town Tax - 2017		486,474	0.5	99,500.00	4.152014	413.13	
Arcade Fire	TOTAL	45,669	-13.8	99,500.00	.542396	53.97	
Light	TOTAL	2,500	0.0	99,500.00	.249813	24.86	
If 65 or over, and this is your primary residence, you may be							
eligible for a Sr. Cit	eligible for a Sr. Citizen exemption. You must apply by 3/1.						

Property description(s): 38 06 03

Penaity/Interest	Amount	<u> 1 otai Due</u>
0.00	1,771.03	1,771.03
17.71	1,771.03	1,788.74
35.42	1,771.03	1,806.45
	17.71	0.00 1,771.03 17.71 1,771.03

TOTAL TAXES DUE

\$1,771.03

Apply For Third Party Notification By: 12/15/2017

CHECK BOX [] AND RETURN ENTIRE BILL FOR RECEIPT

Bill No. 000171 2017 TOWN & COUNTY TAXES 044200 14.005-1-40 RECEIVER'S STUB Freedom Town of: Pay By: 01/31/2017 Bank Code 017 0.00 1.771.03 1,771.03 School: Yorkshire/pioneer 02/28/2017 17.71 1,771.03 1,788.74 Property Address: TOTAL TAXES DUE 1396 Eagle St 1,771.03 03/31/2017 35.42 1,806.45 \$1,771.03

Brunner Robert A 1396 Eagle St Sandusky, NY 14133



* For Fiscal Year 01/01/2017 to 12/31/2017

* Warrant Date 01/01/2017

Bill No. Sequence No.

000172

Page No.

MAKE CHECKS PAYABLE TO:

Freedom Tax Collector 1188 Eagle Street POB 89

716-492-0961 ext 1

Sandusky, NY 14133

TO PAY IN PERSON

1188 Eagle St Mon 9:00AM-1PM Wed noon-3PM (Jan only) Thurs 12-3PM (Jan only) & 6-8

Fri 9:00AM-1PM Sat 9:00AM - Noon

Brzezicki Brian 10320 Sandbank Rd Freedom, NY 14065

SWIS S/B/L ADDRESS & LEGAL DESCRIPTION & CK DIGIT

23.001-1-19.6 044200

Address: 10320 Sandbank Rd

Town of: Freedom

School: Yorkshire/pioneer

NYS Tax & Finance School District Code:

144,800

100.00

144,800

210 - 1 Family Res Roll Sect. 1 **Parcel Dimensions:** 203.30 X 0.00

Account No. 1334 **Bank Code** 017

Estimated State Aid:

CNTY 21,300,484

TOWN 92,000

PROPERTY TAXPAYER'S BILL OF RIGHTS

The Total Assessed Value of this property is:

The Uniform Percentage of Value used to establish assessments in your municipality was: The assessor estimates the Full Market Value of this property as of July 1, 2015 was:

If you feel your assessment is too high, you have the right to seek a reduction in the future. For further information, please talk to your assessor or go to www.cattco.org/real_property. Please note that the period for filing complaints on the above assessment has passed.

Value Tax Purpose Full Value Estimate Value Exemption Exemption Tax Purpose Full Value Estimate

PROPERTY TAXES	<u>S</u>	m. A. I. m T	% Change From	Taxable Assessed Value or Units	Rates per \$1000	T. A
Taxing Purpose		Total Tax Levy	Prior Year		<u>or per Unit</u>	Tax Amount
County Tax - 2017		54,596,538	2.2	144,800.00	12.854959	1,861.40
Town Tax - 2017		486,474	0.5	144,800.00	4.152014	601.21
Famersville Fire	TOTAL	18,920	-6.8	144,800.00	.922197	133.53
If 65 or over, and this is your primary residence, you may be						
eligible for a Sr. Citizen exemption. You must apply by 3/1.						
For more information	, call your asso	essor at 716/492-0961				

Property description(s): 34 06 03

PENALTY SCHEDULE	renaity/interest	Amount	1 otai Due
Due By: 01/31/2017	0.00	2,596.14	2,596.14
02/28/2017	25.96	2,596.14	2,622.10
03/31/2017	51.92	2,596.14	2,648.06

TOTAL TAXES DUE

\$2,596.14

Apply For Third Party Notification By: 12/15/2017

CHECK BOX [] AND RETURN ENTIRE BILL FOR RECEIPT

Bill No. 000172 2017 TOWN & COUNTY TAXES 044200 23.001-1-19.6 RECEIVER'S STUB Town of: Freedom Pay By: 01/31/2017 Bank Code 017 0.00 2,596,14 2,596.14 School: Yorkshire/pioneer 02/28/2017 25.96 2,596.14 2,622.10 Property Address: TOTAL TAXES DUE 10320 Sandbank Rd 03/31/2017 51.92 2,596.14 2,648.06 \$2,596.14

Brzezicki Brian 10320 Sandbank Rd Freedom, NY 14065



* For Fiscal Year 01/01/2017 to 12/31/2017

* Warrant Date 01/01/2017

Bill No. Sequence No.

000173

Page No.

176 1 of 1

MAKE CHECKS PAYABLE TO:

Freedom Tax Collector 1188 Eagle Street POB 89 Sandusky, NY 14133

716-492-0961 ext 1

TO PAY IN PERSON

1188 Eagle St Mon 9:00AM-1PM Wed noon-3PM (Jan only) Thurs 12-3PM (Jan only) & 6-8

Fri 9:00AM-1PM Sat 9:00AM - Noon

Buchanan James L Buchanan Deborah M 12080 Gales Court Chaffee, NY 14030

SWIS S/B/L ADDRESS & LEGAL DESCRIPTION & CK DIGIT

6.003-1-24 044200 Address: 11734 Rte 98 Town of: Freedom

School: Yorkshire/pioneer

NYS Tax & Finance School District Code: 210 - 1 Family Res Roll Sect. 1

Parcel Dimensions: 100.00 X 317.00

Account No.

Bank Code

Estimated State Aid:

74,800

100.00

74,800

CNTY 21,300,484

TOWN 92,000

PROPERTY TAXPAYER'S BILL OF RIGHTS

The Total Assessed Value of this property is:

The Uniform Percentage of Value used to establish assessments in your municipality was: The assessor estimates the Full Market Value of this property as of July 1, 2015 was:

If you feel your assessment is too high, you have the right to seek a reduction in the future. For further information, please talk to your assessor or go to www.cattco.org/real_property. Please note that the period for filing complaints

on the above assessment has passed.

For more information, call your assessor at 716/492-0961

Value Tax Purpose Full Value Estimate Value Exemption Exemption Tax Purpose Full Value Estimate

PROPERTY TAXE Taxing Purpose	<u>S</u>	Total Tax Levy	% Change From <u>Prior Year</u>	Taxable Assessed Value or Units	Rates per \$1000 or per Unit	Tax Amount
County Tax - 2017		54,596,538	2.2	74,800.00	12.854959	961.55
Town Tax - 2017		486,474	0.5	74,800.00	4.152014	310.57
Arcade Fire	TOTAL	45,669	-13.8	74,800.00	.542396	40.57
If 65 or over, and this is your primary residence, you may be						
eligible for a Sr. Citizen exemption. You must apply by 3/1.						

Property description(s): 07 06 04

Penaity/Interest	<u>Amount</u>	<u> 1 otai Due</u>
0.00	1,312.69	1,312.69
13.13	1,312.69	1,325.82
26.25	1,312.69	1,338.94
	0.00 13.13	0.00 1,312.69 13.13 1,312.69

TOTAL TAXES DUE

\$1,312.69

Apply For Third Party Notification By: 12/15/2017

CHECK BOX [] AND RETURN ENTIRE BILL FOR RECEIPT

Bill No. 000173 2017 TOWN & COUNTY TAXES 044200 RECEIVER'S STUB 6.003-1-24 Town of: Freedom Pay By: 01/31/2017 **Bank Code** 0.00 1.312.69 1.312.69 School: Yorkshire/pioneer 02/28/2017 13.13 1,312.69 1,325.82 Property Address: 11734 Rte 98 TOTAL TAXES DUE 03/31/2017 26.25 1,312.69 1,338.94 \$1,312.69

Buchanan James L Buchanan Deborah M 12080 Gales Court Chaffee, NY 14030



* For Fiscal Year 01/01/2017 to 12/31/2017

* Warrant Date 01/01/2017

Bill No. Sequence No.

000174 177

Page No.

1 of 1

MAKE CHECKS PAYABLE TO:

Freedom Tax Collector 1188 Eagle Street POB 89 Sandusky, NY 14133

716-492-0961 ext 1

TO PAY IN PERSON

1188 Eagle St Mon 9:00AM-1PM Wed noon-3PM (Jan only) Thurs 12-3PM (Jan only) & 6-8

Fri 9:00AM-1PM Sat 9:00AM - Noon

Buchner Bruce R Buchner Mary K

6235 Country Walk Ct Clarence Center, NY 14032

SWIS S/B/L ADDRESS & LEGAL DESCRIPTION & CK DIGIT

044200 23.002-1-16

Address: East County Line Rd

Town of: Freedom **School:** Cuba-Rush Cent

NYS Tax & Finance School District Code:

16,800

100.00

16,800

322 - Rural vac>10 Roll Sect. 1

Parcel Acreage: 13.30

Account No.

Estimated State Aid:

Bank Code

CNTY 21,300,484

TOWN 92,000

PROPERTY TAXPAYER'S BILL OF RIGHTS

The Total Assessed Value of this property is:

For more information, call your assessor at 716/492-0961

The Uniform Percentage of Value used to establish assessments in your municipality was:

The assessor estimates the Full Market Value of this property as of July 1, 2015 was:

If you feel your assessment is too high, you have the right to seek a reduction in the future. For further information, please talk to your assessor or go to www.cattco.org/real_property. Please note that the period for filing complaints on the above assessment has passed.

Value Tax Purpose Full Value Estimate Value Exemption Exemption Tax Purpose Full Value Estimate

PROPERTY TAX Taxing Purpose	<u>XES</u>	Total Tax Levy	% Change From <u>Prior Year</u>	Taxable Assessed Value or Units	Rates per \$1000 or per Unit	Tax Amount
County Tax - 2017	7	54,596,538	2.2	16,800.00	12.854959	215.96
Town Tax - 2017		486,474	0.5	16,800.00	4.152014	69.75
Arcade Fire	TOTAL	45,669	-13.8	16,800.00	.542396	9.11
If 65 or over, and this is your primary residence, you may be						
eligible for a Sr. C	Citizen exemption	You must apply by 3/1.				

PENALTY SCHEDULE	Penalty/Interest	Amount	Total Due	TOTAL TAXES DUE
Due By: 01/31/2017	0.00	294.82	294.82	IUIAL IAXES DUE
02/28/2017	2.95	294.82	297.77	
03/31/2017	5.90	29/1/82	300.72	

\$294.82

Apply For Third Party Notification By: 12/15/2017

CHECK BOX [] AND RETURN ENTIRE BILL FOR RECEIPT

Bill No. 000174 2017 TOWN & COUNTY TAXES 044200 RECEIVER'S STUB 23.002-1-16 Freedom Town of: Pay By: 01/31/2017 294.82 Bank Code 0.00 294.82 School: Cuba-Rush Cent 02/28/2017 2.95 294.82 297.77 Property Address: TOTAL TAXES DUE East County Line Rd 03/31/2017 5.90 294.82 300.72 \$294.82

Buchner Bruce R Buchner Mary K 6235 Country Walk Ct Clarence Center, NY 14032



* For Fiscal Year 01/01/2017 to 12/31/2017

* Warrant Date 01/01/2017

Bill No. Sequence No.

000175

178 1 of 1

Page No.

MAKE CHECKS PAYABLE TO:

Freedom Tax Collector 1188 Eagle Street POB 89 Sandusky, NY 14133

716-492-0961 ext 1

TO PAY IN PERSON

1188 Eagle St Mon 9:00AM-1PM Wed noon-3PM (Jan only) Thurs 12-3PM (Jan only) & 6-8 Fri 9:00AM-1PM Sat 9:00AM - Noon

Buck Dana 1616 Green Rd Freedom, NY 14065

SWIS S/B/L ADDRESS & LEGAL DESCRIPTION & CK DIGIT

044200 6.003-2-40.11 Address: Green Rd Town of: Freedom

Yorkshire/pioneer School:

NYS Tax & Finance School District Code:

10.300

100.00

10.300

314 - Rural vac<10 Roll Sect. 1 2.35

Parcel Acreage: Account No.

Bank Code

CNTY 21,300,484 **Estimated State Aid:**

TOWN 92,000

PROPERTY TAXPAYER'S BILL OF RIGHTS

The Total Assessed Value of this property is:

The Uniform Percentage of Value used to establish assessments in your municipality was: The assessor estimates the Full Market Value of this property as of July 1, 2015 was:

If you feel your assessment is too high, you have the right to seek a reduction in the future. For further information, please talk to your assessor or go to www.cattco.org/real_property. Please note that the period for filing complaints on the above assessment has passed.

Value Tax Purpose Full Value Estimate Value Exemption Exemption Tax Purpose Full Value Estimate

PROPERTY TAX Taxing Purpose	<u>KES</u>	Total Tax Levy	% Change From <u>Prior Year</u>	Taxable Assessed Value or Units	Rates per \$1000 or per Unit	Tax Amount	
County Tax - 2017	,	54,596,538	2.2	10,300.00	12.854959	132.41	
Town Tax - 2017		486,474	0.5	10,300.00	4.152014	42.77	
Arcade Fire	TOTAL	45,669	-13.8	10,300.00	.542396	5.59	
If 65 or over, and t	If 65 or over, and this is your primary residence, you may be						
eligible for a Sr. Ci	itizen exemption.	You must apply by 3/1.					
For more informati	ion call your acce	escor at 716/492-0961					

PENALTY SCHEDULE	Penalty/Interest	Amount	Total Due	TOTAL TAXES DUE	\$180.77
Due By: 01/31/2017	0.00	180.77	180.77	IUIAL IAAES DUE	\$100.77
02/28/2017	1.81	180.77	182.58		
03/31/2017	3.62	180.77	18/130		

Apply For Third Party Notification By: 12/15/2017

CHECK BOX [] AND RETURN ENTIRE BILL FOR RECEIPT

Bill No. 000175 2017 TOWN & COUNTY TAXES 044200 6.003-2-40.11 RECEIVER'S STUB Town of: Freedom Pay By: 01/31/2017 **Bank Code** 0.00 180.77 180.77 School: Yorkshire/pioneer 02/28/2017 1.81 180.77 182.58 Property Address: TOTAL TAXES DUE Green Rd 03/31/2017 180.77 184.39 3.62 \$180.77

Buck Dana 1616 Green Rd Freedom, NY 14065



* For Fiscal Year 01/01/2017 to 12/31/2017

* Warrant Date 01/01/2017

Bill No. Sequence No.

000176 179

Page No.

1 of 1

MAKE CHECKS PAYABLE TO:

Freedom Tax Collector 1188 Eagle Street POB 89 Sandusky, NY 14133

716-492-0961 ext 1

TO PAY IN PERSON

1188 Eagle St Mon 9:00AM-1PM Wed noon-3PM (Jan only) Thurs 12-3PM (Jan only) & 6-8

Fri 9:00AM-1PM Sat 9:00AM - Noon

Buck Dana C 1616 Green Rd Freedom, NY 14065

SWIS S/B/L ADDRESS & LEGAL DESCRIPTION & CK DIGIT

6.003-2-40.3 044200 Address: 1616 Green Rd Town of: Freedom

Yorkshire/pioneer School:

NYS Tax & Finance School District Code:

33,100

100.00

33,100

270 - Mfg housing Roll Sect. 1 **Parcel Dimensions:** 144.00 X 277.75

Account No.

Bank Code

Estimated State Aid:

CNTY 21,300,484

TOWN 92,000

PROPERTY TAXPAYER'S BILL OF RIGHTS

The Total Assessed Value of this property is:

The Uniform Percentage of Value used to establish assessments in your municipality was: The assessor estimates the Full Market Value of this property as of July 1, 2015 was:

If you feel your assessment is too high, you have the right to seek a reduction in the future. For further information, please talk to your assessor or go to www.cattco.org/real_property. Please note that the period for filing complaints

on the above assessment has passed.

Value Tax Purpose Full Value Estimate Value Exemption Exemption Tax Purpose Full Value Estimate

PROPERTY TAXES		% Change From	Taxable Assessed Value or Units	Rates per \$1000		
Taxing Purpose	Total Tax Levy	Prior Year		<u>or per Unit</u>	Tax Amount	
County Tax - 2017	54,596,538	2.2	33,100.00	12.854959	425.50	
Town Tax - 2017	486,474	0.5	33,100.00	4.152014	137.43	
Arcade Fire TOTAL	45,669	-13.8	33,100.00	.542396	17.95	
If 65 or over, and this is your primary residence, you may be						
eligible for a Sr. Citizen exempti	on. You must apply by 3/1.					
For more information, call your a	assessor at 716/492-0961					

Property description(s): 07 06 04

PENALTY SCHEDULE	Penaity/Interest	<u>Amount</u>	Total Due
Due By: 01/31/2017	0.00	580.88	580.88
02/28/2017	5.81	580.88	586.69
03/31/2017	11.62	580.88	592.50

TOTAL TAXES DUE

\$580.88

Apply For Third Party Notification By: 12/15/2017

CHECK BOX [] AND RETURN ENTIRE BILL FOR RECEIPT

Bill No. 000176 2017 TOWN & COUNTY TAXES 044200 6.003-2-40.3 RECEIVER'S STUB Town of: Freedom Pay By: 01/31/2017 **Bank Code** 0.00 580.88 580.88 School: Yorkshire/pioneer 02/28/2017 5.81 580.88 586.69 Property Address: 1616 Green Rd TOTAL TAXES DUE 03/31/2017 580.88 592.50 11.62 \$580.88

Buck Dana C 1616 Green Rd Freedom, NY 14065



* For Fiscal Year 01/01/2017 to 12/31/2017

* Warrant Date 01/01/2017

Bill No. Sequence No. Page No.

000177 180

1 of 1

MAKE CHECKS PAYABLE TO:

Freedom Tax Collector 1188 Eagle Street POB 89 Sandusky, NY 14133

716-492-0961 ext 1

TO PAY IN PERSON

Sat 9:00AM - Noon

1188 Eagle St Mon 9:00AM-1PM Wed noon-3PM (Jan only) Thurs 12-3PM (Jan only) & 6-8 Fri 9:00AM-1PM

Bukaty Gordon D 36 Breezewood Dr Orchard Park, NY 14127

SWIS S/B/L ADDRESS & LEGAL DESCRIPTION & CK DIGIT

14.001-1-18.2 044200

Address: 11729 Maple Grove Rd

Town of: Freedom

School: Yorkshire/pioneer

NYS Tax & Finance School District Code:

217,600

100.00

217,600

312 - Vac w/imprv Roll Sect. 1

Parcel Acreage: Account No. 1251

237.20

Bank Code

Estimated State Aid:

CNTY 21,300,484

TOWN 92,000

PROPERTY TAXPAYER'S BILL OF RIGHTS

The Total Assessed Value of this property is:

The Uniform Percentage of Value used to establish assessments in your municipality was:

The assessor estimates the Full Market Value of this property as of July 1, 2015 was:

If you feel your assessment is too high, you have the right to seek a reduction in the future. For further information, please talk to your assessor or go to www.cattco.org/real_property. Please note that the period for filing complaints on the above assessment has passed.

Value Tax Purpose Full Value Estimate Value Exemption Exemption Tax Purpose Full Value Estimate Ag Dist 23,580 CO/TOWN/SCH 23,580

PROPERTY TAXI	E <u>S</u>		% Change From	Taxable Assessed Value or Units	Rates per \$1000	
Taxing Purpose		Total Tax Levy	Prior Year	Tunusci i zisesseu Vuitue or einius	or per Unit	Tax Amount
County Tax - 2017		54,596,538	2.2	194,020.00	12.854959	2,494.12
Town Tax - 2017		486,474	0.5	194,020.00	4.152014	805.57
Arcade Fire	TOTAL	45,669	-13.8	217,600.00	.542396	118.03
If 65 or over, and this is your primary residence, you may be						
eligible for a Sr. Cit	izen exemption.	You must apply by 3/1.				

MAY BE SUBJECT TO PAYMENT UNDER AG DIST LAW UNTIL 2020

For more information, call your assessor at 716/492-0961

Property description(s): 05/06/37/38 06 04

PENALT	Y SCHEDULE	Penaity/Interest	<u>Amount</u>	Total Due
Due By:	01/31/2017	0.00	3,417.72	3,417.72
	02/28/2017	34.18	3,417.72	3,451.90
	03/31/2017	68.35	3,417.72	3,486.07

TOTAL TAXES DUE

\$3,417.72

Apply For Third Party Notification By: 12/15/2017

Yorkshire/pioneer

11729 Maple Grove Rd

CHECK BOX [] AND RETURN ENTIRE BILL FOR RECEIPT

2017 TOWN & COUNTY TAXES RECEIVER'S STUB Town of: Freedom 0.00

Pay By: 01/31/2017 02/28/2017 03/31/2017 3,417.72 3,417.72 3,417.72

34.18

68.35

3,417.72 3,451.90 3,486.07

Bill No. 000177 044200 14.001-1-18.2

Bank Code

TOTAL TAXES DUE \$3,417.72

Bukaty Gordon D 36 Breezewood Dr Orchard Park, NY 14127

School:

Property Address:



* For Fiscal Year 01/01/2017 to 12/31/2017

* Warrant Date 01/01/2017

Bill No. Sequence No.

000178 181 1 of 1

Page No.

MAKE CHECKS PAYABLE TO:

Freedom Tax Collector 1188 Eagle Street POB 89 Sandusky, NY 14133

716-492-0961 ext 1

TO PAY IN PERSON

1188 Eagle St Mon 9:00AM-1PM Wed noon-3PM (Jan only) Thurs 12-3PM (Jan only) & 6-8

Fri 9:00AM-1PM Sat 9:00AM - Noon

Buncy Jeffery Buncy Bonnie 10086 Blue St Delevan, NY 14042

SWIS S/B/L ADDRESS & LEGAL DESCRIPTION & CK DIGIT

23.001-1-16 044200 Address: 10084 Blue St Town of: Freedom

Yorkshire/pioneer School:

NYS Tax & Finance School District Code:

102,600

100.00

102,600

210 - 1 Family Res Roll Sect. 1 **Parcel Dimensions:** 125.00 X 175.00

Account No.

Bank Code

Estimated State Aid:

CNTY 21,300,484

TOWN 92,000

PROPERTY TAXPAYER'S BILL OF RIGHTS

The Total Assessed Value of this property is:

The Uniform Percentage of Value used to establish assessments in your municipality was: The assessor estimates the Full Market Value of this property as of July 1, 2015 was:

If you feel your assessment is too high, you have the right to seek a reduction in the future. For further information, please talk to your assessor or go to www.cattco.org/real_property. Please note that the period for filing complaints

on the above assessment has passed.

For more information, call your assessor at 716/492-0961

Value Tax Purpose Full Value Estimate Value Exemption Exemption Tax Purpose Full Value Estimate

PROPERTY TAXES Taxing Purpose	<u> </u>	Total Tax Levy	% Change From Prior Year	Taxable Assessed Value or Units	Rates per \$1000 or per Unit	Tax Amount
					. <u></u>	
County Tax - 2017		54,596,538	2.2	102,600.00	12.854959	1,318.92
Town Tax - 2017		486,474	0.5	102,600.00	4.152014	426.00
Famersville Fire	TOTAL	18,920	-6.8	102,600.00	.922197	94.62
If 65 or over, and this is your primary residence, you may be						
eligible for a Sr. Citize	en exemption.	You must apply by 3/1.				

Property description(s): 33 06 04

PENALTY SCHI	EDULE <u>Penaity/intere</u>	<u>Amount</u>	Total Due
Due By: 01/31/20	0.00	1,839.54	1,839.54
02/28/20	18.40	1,839.54	1,857.94
03/31/20	36.79	1,839.54	1,876.33

TOTAL TAXES DUE

\$1,839.54

Apply For Third Party Notification By: 12/15/2017

CHECK BOX [] AND RETURN ENTIRE BILL FOR RECEIPT

Bill No. 2017 TOWN & COUNTY TAXES 000178 044200 RECEIVER'S STUB 23.001-1-16 Town of: Freedom Pay By: 01/31/2017 **Bank Code** 0.00 1.839.54 1.839.54 School: Yorkshire/pioneer 02/28/2017 18.40 1,839.54 1,857.94 Property Address: 10084 Blue St TOTAL TAXES DUE 1.839.54 03/31/2017 36.79 1,876.33 \$1,839.54

Buncy Jeffery Buncy Bonnie 10086 Blue St Delevan, NY 14042



* For Fiscal Year 01/01/2017 to 12/31/2017

* Warrant Date 01/01/2017

Bill No. Sequence No.

000179 182

1 of 1

Page No.

MAKE CHECKS PAYABLE TO:

Freedom Tax Collector 1188 Eagle Street POB 89 Sandusky, NY 14133

716-492-0961 ext 1

TO PAY IN PERSON

1188 Eagle St Mon 9:00AM-1PM Wed noon-3PM (Jan only) Thurs 12-3PM (Jan only) & 6-8

Fri 9:00AM-1PM Sat 9:00AM - Noon

Buncy John D 22 Mill St Arcade, NY 14065 SWIS S/B/L ADDRESS & LEGAL DESCRIPTION & CK DIGIT

14.003-1-18.1 044200

Address: 10601 Sandbank Rd

Town of: Freedom

School: Yorkshire/pioneer

NYS Tax & Finance School District Code:

38,600

100.00

38,600

322 - Rural vac>10 Roll Sect. 1

34.42

Parcel Acreage:

Account No.

Bank Code

Estimated State Aid:

CNTY 21,300,484

TOWN 92,000

PROPERTY TAXPAYER'S BILL OF RIGHTS

The Total Assessed Value of this property is:

The Uniform Percentage of Value used to establish assessments in your municipality was: The assessor estimates the Full Market Value of this property as of July 1, 2015 was:

If you feel your assessment is too high, you have the right to seek a reduction in the future. For further information, please talk to your assessor or go to www.cattco.org/real_property. Please note that the period for filing complaints on the above assessment has passed.

Value Tax Purpose Full Value Estimate Value Exemption Exemption Tax Purpose Full Value Estimate

PROPERTY TAXES	<u>S</u>		% Change From	Taxable Assessed Value or Units	Rates per \$1000		
Taxing Purpose		Total Tax Levy	Prior Year		<u>or per Unit</u>	Tax Amount	
County Tax - 2017		54,596,538	2.2	38,600.00	12.854959	496.20	
Town Tax - 2017		486,474	0.5	38,600.00	4.152014	160.27	
Famersville Fire	TOTAL	18,920	-6.8	38,600.00	.922197	35.60	
If 65 or over, and this	If 65 or over, and this is your primary residence, you may be						
eligible for a Sr. Citizen exemption. You must apply by 3/1.							
For more information	, call your ass	sessor at 716/492-0961					

Property description(s): 35 06 03

PENALTY SCHEDULE	Penalty/Interest	<u>Amount</u>	Total Due
Due By: 01/31/2017	0.00	692.07	692.07
02/28/2017	6.92	692.07	698.99
03/31/2017	13.84	692.07	705.91

TOTAL TAXES DUE

\$692.07

Apply For Third Party Notification By: 12/15/2017

CHECK BOX [] AND RETURN ENTIRE BILL FOR RECEIPT

Bill No. 000179 2017 TOWN & COUNTY TAXES 044200 14.003-1-18.1 RECEIVER'S STUB Freedom Town of: Pay By: 01/31/2017 **Bank Code** 0.00 692.07 692.07 School: Yorkshire/pioneer 02/28/2017 6.92 692.07 698.99 Property Address: 10601 Sandbank Rd TOTAL TAXES DUE 03/31/2017 13.84 692.07 705.91 \$692.07

Buncy John D 22 Mill St Arcade, NY 14065

* For Fiscal Year 01/01/2017 to 12/31/2017

* Warrant Date 01/01/2017

Bill No. Sequence No.

000180 183

Page No. 1 of 1

MAKE CHECKS PAYABLE TO:

Freedom Tax Collector 1188 Eagle Street POB 89 Sandusky, NY 14133

716-492-0961 ext 1

TO PAY IN PERSON

1188 Eagle St Mon 9:00AM-1PM Wed noon-3PM (Jan only) Thurs 12-3PM (Jan only) & 6-8

Fri 9:00AM-1PM Sat 9:00AM - Noon

Buncy John D PO Box 234 Sandusky, NY 14133 SWIS S/B/L ADDRESS & LEGAL DESCRIPTION & CK DIGIT

14.005-1-15 044200 Address: 14193 Rte 98 Town of: Freedom

School: Yorkshire/pioneer **NYS Tax & Finance School District Code:**

> 230 - 3 Family Res Roll Sect. 1 **Parcel Dimensions:** 105.00 X 190.00

Account No. 0437 **Bank Code** 017

Estimated State Aid:

92,800

CNTY 21,300,484

Full Value Estimate

TOWN 92,000

PROPERTY TAXPAYER'S BILL OF RIGHTS

eligible for a Sr. Citizen exemption. You must apply by 3/1. For more information, call your assessor at 716/492-0961

The Total Assessed Value of this property is:

The Uniform Percentage of Value used to establish assessments in your municipality was: 100.00 The assessor estimates the Full Market Value of this property as of July 1, 2015 was: 92,800

If you feel your assessment is too high, you have the right to seek a reduction in the future. For further information, please talk to your assessor or go to www.cattco.org/real_property. Please note that the period for filing complaints on the above assessment has passed.

Value Tax Purpose Full Value Estimate Value Exemption Exemption Tax Purpose

PROPERTY TAX	<u>ES</u>		% Change From	Taxable Assessed Value or Units	Rates per \$1000	
Taxing Purpose		Total Tax Levy	Prior Year		or per Unit	Tax Amount
County Tax - 2017		54,596,538	2.2	92,800.00	12.854959	1,192.94
Town Tax - 2017		486,474	0.5	92,800.00	4.152014	385.31
Arcade Fire	TOTAL	45,669	-13.8	92,800.00	.542396	50.33
Light	TOTAL	2,500	0.0	92,800.00	.249813	23.18
If 65 or over, and th	nis is your prima	ry residence, you may be				

Property description(s): 38 06 03

PENALTY SCHEDULE	renaity/interest	Amount	Total Due	
Due By: 01/31/2017	0.00	1,651.76	1,651.76	
02/28/2017	16.52	1,651.76	1,668.28	
03/31/2017	33.04	1,651.76	1,684.80	

TOTAL TAXES DUE

\$1,651.76

Apply For Third Party Notification By: 12/15/2017

CHECK BOX [] AND RETURN ENTIRE BILL FOR RECEIPT

Bill No. 000180 2017 TOWN & COUNTY TAXES 044200 14.005-1-15 RECEIVER'S STUB Town of: Freedom Pay By: 01/31/2017 Bank Code 017 0.00 1.651.76 1.651.76 School: Yorkshire/pioneer 02/28/2017 16.52 1,651.76 1,668.28 Property Address: 14193 Rte 98 TOTAL TAXES DUE 03/31/2017 33.04 1,651.76 1,684.80 \$1,651.76

Buncy John D PO Box 234 Sandusky, NY 14133



* For Fiscal Year 01/01/2017 to 12/31/2017

* Warrant Date 01/01/2017

Bill No. Sequence No.

000181

Page No.

184 1 of 1

MAKE CHECKS PAYABLE TO:

Freedom Tax Collector 1188 Eagle Street POB 89 Sandusky, NY 14133

716-492-0961 ext 1

TO PAY IN PERSON

1188 Eagle St Mon 9:00AM-1PM Wed noon-3PM (Jan only) Thurs 12-3PM (Jan only) & 6-8 Fri 9:00AM-1PM

Sat 9:00AM - Noon

Burch Steven B Burch Lorraine P 369 Freedom Rd Freedom, NY 14065

SWIS S/B/L ADDRESS & LEGAL DESCRIPTION & CK DIGIT

14.002-2-29 044200 Address: 369 Freedom Rd

Town of: Freedom

Yorkshire/pioneer School:

NYS Tax & Finance School District Code: 210 - 1 Family Res Roll Sect. 1 **Parcel Dimensions:** 99.00 X 302.03

Account No.

Bank Code

Estimated State Aid:

93,900

100.00

93,900

CNTY 21,300,484

TOWN 92,000

PROPERTY TAXPAYER'S BILL OF RIGHTS

The Total Assessed Value of this property is:

For more information, call your assessor at 716/492-0961

The Uniform Percentage of Value used to establish assessments in your municipality was: The assessor estimates the Full Market Value of this property as of July 1, 2015 was:

If you feel your assessment is too high, you have the right to seek a reduction in the future. For further information, please talk to your assessor or go to www.cattco.org/real_property. Please note that the period for filing complaints on the above assessment has passed.

Value Tax Purpose Full Value Estimate Value Exemption Exemption Tax Purpose Full Value Estimate

PROPERTY TAXES Taxing Purpose	<u>S</u>	Total Tax Levy	% Change From <u>Prior Year</u>	Taxable Assessed Value or Units	Rates per \$1000 or per Unit	Tax Amount
County Tax - 2017		54,596,538	2.2	93,900.00	12.854959	1,207.08
Town Tax - 2017		486,474	0.5	93,900.00	4.152014	389.87
Arcade Fire	TOTAL	45,669	-13.8	93,900.00	.542396	50.93
If 65 or over, and this is your primary residence, you may be						
eligible for a Sr. Citizen exemption. You must apply by 3/1.						

Property description(s): 13 06 03

PENALTY SCHEDULE	renaity/interest	Amount	1 otai Due
Due By: 01/31/2017	0.00	1,647.88	1,647.88
02/28/2017	16.48	1,647.88	1,664.36
03/31/2017	32.96	1,647.88	1,680.84

TOTAL TAXES DUE

\$1,647.88

Apply For Third Party Notification By: 12/15/2017

CHECK BOX [] AND RETURN ENTIRE BILL FOR RECEIPT

Bill No. 000181 2017 TOWN & COUNTY TAXES 044200 RECEIVER'S STUB 14.002-2-29 Town of: Freedom Pay By: 01/31/2017 **Bank Code** 0.00 1.647.88 1.647.88 School: Yorkshire/pioneer 02/28/2017 16.48 1,647.88 1,664.36 Property Address: 369 Freedom Rd TOTAL TAXES DUE 03/31/2017 32.96 1,647.88 1,680.84 \$1,647.88

Burch Steven B Burch Lorraine P 369 Freedom Rd Freedom, NY 14065



* For Fiscal Year 01/01/2017 to 12/31/2017

* Warrant Date 01/01/2017

Bill No. Sequence No.

20.65

000182 185

Page No.

1 of 1

MAKE CHECKS PAYABLE TO:

Freedom Tax Collector 1188 Eagle Street POB 89 Sandusky, NY 14133

716-492-0961 ext 1

TO PAY IN PERSON

1188 Eagle St Mon 9:00AM-1PM Wed noon-3PM (Jan only) Thurs 12-3PM (Jan only) & 6-8

Fri 9:00AM-1PM Sat 9:00AM - Noon

Burns Eric L Kirchmeyer Sandra J 2091 Edmunds Rd Freedom, NY 14065

SWIS S/B/L ADDRESS & LEGAL DESCRIPTION & CK DIGIT

13.004-1-4.7 044200

Address: 2091 Edmunds Rd

Town of: Freedom

School: Yorkshire/pioneer

NYS Tax & Finance School District Code:

181.000

100.00

181.000

240 - Rural res Roll Sect. 1

Parcel Acreage:

Account No. 1208

Bank Code

Estimated State Aid:

CNTY 21,300,484

TOWN 92,000

PROPERTY TAXPAYER'S BILL OF RIGHTS

The Total Assessed Value of this property is:

The Uniform Percentage of Value used to establish assessments in your municipality was: The assessor estimates the Full Market Value of this property as of July 1, 2015 was:

If you feel your assessment is too high, you have the right to seek a reduction in the future. For further information, please talk to your assessor or go to www.cattco.org/real_property. Please note that the period for filing complaints on the above assessment has passed.

Exemption	<u>Value Tax Purpose</u> <u>Full Value Estimate</u>	<u>Exemption</u>	Value <u>Tax Purpose</u>	Full Value Estimate
Ag Bldg	7,600 CO/TOWN/SCH 7,600	Ag Bldg	1,000 CO/TOWN/SCH	1,000
Ag Bldg	26,000 CO/TOWN/SCH 26,000	Ag Dist	6,650 CO/TOWN/SCH	6,650

PROPERTY TAXES Taxing Purpose	<u>S</u>	Total Tax Levy	% Change From <u>Prior Year</u>	Taxable Assessed Value or Units	Rates per \$1000 or per Unit	Tax Amount
County Tax - 2017		54,596,538	2.2	139,750.00	12.854959	1,796.48
Town Tax - 2017		486,474	0.5	139,750.00	4.152014	580.24
Arcade Fire	TOTAL	45,669	-13.8	181,000.00	.542396	98.17
If 65 or over, and this is your primary residence, you may be						
eligible for a Sr. Citizen exemption. You must apply by 3/1.						

MAY BE SUBJECT TO PAYMENT UNDER RPTL 483 UNTIL 2024

For more information, call your assessor at 716/492-0961

Property description(s): 12 06 04

PENALTY SCHEDULE	Penalty/Interest	<u>Amount</u>	Total Due
Due By: 01/31/2017	0.00	2,474.89	2,474.89
02/28/2017	24.75	2,474.89	2,499.64
03/31/2017	49.50	2,474.89	2,524.39

TOTAL TAXES DUE

\$2,474.89

Apply For Third Party Notification By: 12/15/2017

CHECK BOX [] AND RETURN ENTIRE BILL FOR RECEIPT

Bill No. 000182 2017 TOWN & COUNTY TAXES 044200 13.004-1-4.7 RECEIVER'S STUB Town of: Freedom Pay By: 01/31/2017 **Bank Code** 0.00 2,474.89 2,474.89 School: Yorkshire/pioneer 02/28/2017 24.75 2,474.89 2,499.64 Property Address: 2091 Edmunds Rd TOTAL TAXES DUE 03/31/2017 49.50 2,474.89 2,524.39 \$2,474.89

Burns Eric L Kirchmever Sandra J 2091 Edmunds Rd Freedom, NY 14065



* For Fiscal Year 01/01/2017 to 12/31/2017

* Warrant Date 01/01/2017

Bill No. Sequence No.

000183

Page No.

186 1 of 1

MAKE CHECKS PAYABLE TO:

Freedom Tax Collector 1188 Eagle Street POB 89 Sandusky, NY 14133

716-492-0961 ext 1

TO PAY IN PERSON

1188 Eagle St Mon 9:00AM-1PM Wed noon-3PM (Jan only) Thurs 12-3PM (Jan only) & 6-8 Fri 9:00AM-1PM

Sat 9:00AM - Noon

Burns James Burns Amy 1512 Cheney Rd Freedom, NY 14065

SWIS S/B/L ADDRESS & LEGAL DESCRIPTION & CK DIGIT

14.001-1-11.4 044200 Address: 1512 Cheney Rd Town of: Freedom

School: Yorkshire/pioneer NYS Tax & Finance School District Code:

270 - Mfg housing Roll Sect. 1

41,700

1.70

Parcel Acreage: Account No.

Bank Code

Estimated State Aid:

CNTY 21,300,484

TOWN 92,000

PROPERTY TAXPAYER'S BILL OF RIGHTS

The Total Assessed Value of this property is:

The Uniform Percentage of Value used to establish assessments in your municipality was: 100.00 The assessor estimates the Full Market Value of this property as of July 1, 2015 was: 41,700

If you feel your assessment is too high, you have the right to seek a reduction in the future. For further information, please talk to your assessor or go to www.cattco.org/real_property. Please note that the period for filing complaints on the above assessment has passed.

Value Tax Purpose Full Value Estimate Value Exemption Exemption Tax Purpose Full Value Estimate

PROPERTY TAXE	E <u>S</u>		% Change From	Taxable Assessed Value or Units	Rates per \$1000		
Taxing Purpose		Total Tax Levy	Prior Year	Tunuse Tablessed Value of Chills	or per Unit	Tax Amount	
County Tax - 2017		54,596,538	2.2	41,700.00	12.854959	536.05	
Town Tax - 2017		486,474	0.5	41,700.00	4.152014	173.14	
Arcade Fire	TOTAL	45,669	-13.8	41,700.00	.542396	22.62	
If 65 or over, and the	If 65 or over, and this is your primary residence, you may be						
eligible for a Sr. Citizen exemption. You must apply by 3/1.							
For more informatio	For more information, call your assessor at 716/492-0961						

Property description(s): 06 06 04

Penalty/Interest	<u>Amount</u>	<u> 1 otai Due</u>
0.00	731.81	731.81
7.32	731.81	739.13
14.64	731.81	746.45
	0.00 7.32	0.00 731.81 7.32 731.81

TOTAL TAXES DUE

\$731.81

Apply For Third Party Notification By: 12/15/2017

CHECK BOX [] AND RETURN ENTIRE BILL FOR RECEIPT

Bill No. 000183 2017 TOWN & COUNTY TAXES 044200 14.001-1-11.4 RECEIVER'S STUB Freedom Town of: Pay By: 01/31/2017 **Bank Code** 0.00 731.81 731.81 School: Yorkshire/pioneer 02/28/2017 7.32 731.81 739.13 Property Address: TOTAL TAXES DUE 1512 Cheney Rd 03/31/2017 14.64 746.45 731.81 \$731.81

Burns James Burns Amy 1512 Cheney Rd Freedom, NY 14065



* For Fiscal Year 01/01/2017 to 12/31/2017

* Warrant Date 01/01/2017

Bill No. Sequence No.

000184 187

Page No.

1 of 1

MAKE CHECKS PAYABLE TO:

Freedom Tax Collector 1188 Eagle Street POB 89 Sandusky, NY 14133

716-492-0961 ext 1

TO PAY IN PERSON

Sat 9:00AM - Noon

1188 Eagle St Mon 9:00AM-1PM Wed noon-3PM (Jan only) Thurs 12-3PM (Jan only) & 6-8 Fri 9:00AM-1PM

Burns Jason Burns Eric L. 2091 Edmunds Rd Freedom, NY 14065

SWIS S/B/L ADDRESS & LEGAL DESCRIPTION & CK DIGIT

13.002-1-20.5 044200

Address: Brown School House Rd

Town of: Freedom

School: Yorkshire/pioneer

NYS Tax & Finance School District Code:

24,500

100.00

24,500

322 - Rural vac>10 Roll Sect. 1

13.85

Parcel Acreage:

Account No. 1496

Estimated State Aid:

Bank Code

CNTY 21,300,484

TOWN 92,000

PROPERTY TAXPAYER'S BILL OF RIGHTS

The Total Assessed Value of this property is:

The Uniform Percentage of Value used to establish assessments in your municipality was:

The assessor estimates the Full Market Value of this property as of July 1, 2015 was:

If you feel your assessment is too high, you have the right to seek a reduction in the future. For further information, please talk to your assessor or go to www.cattco.org/real_property. Please note that the period for filing complaints on the above assessment has passed.

Value Tax Purpose Full Value Estimate Value Exemption Exemption Tax Purpose Full Value Estimate

PROPERTY TAX	<u>ES</u>		% Change From	Taxable Assessed Value or Units	Rates per \$1000	
Taxing Purpose		Total Tax Levy	Prior Year	Tunus Tissessed (und of cinis	or per Unit	Tax Amount
County Tax - 2017		54,596,538	2.2	24,500.00	12.854959	314.95
Town Tax - 2017		486,474	0.5	24,500.00	4.152014	101.72
Arcade Fire	TOTAL	45,669	-13.8	24,500.00	.542396	13.29
If 65 or over, and th	If 65 or over, and this is your primary residence, you may be					
eligible for a Sr. Citizen exemption. You must apply by 3/1.						
For more information, call your assessor at 716/492-0961						

PENALTY SCHEDULE	Penalty/Interest	Amount	Total Due	TOTAL TAXES DUE	\$429.96
Due By: 01/31/2017	0.00	429.96	429.96	IOIAL TAXES DUE	\$429.90
02/28/2017	4.30	429.96	434.26		
03/31/2017	8.60	129.96	138 56		

Apply For Third Party Notification By: 12/15/2017

CHECK BOX [] AND RETURN ENTIRE BILL FOR RECEIPT

Bill No. 000184 2017 TOWN & COUNTY TAXES 044200 13.002-1-20.5 RECEIVER'S STUB Town of: Freedom Pay By: 01/31/2017 **Bank Code** 0.00 429.96 429.96 School: Yorkshire/pioneer 02/28/2017 4.30 429.96 434.26 Property Address: Brown School House Rd TOTAL TAXES DUE 03/31/2017 8.60 429.96 438.56 \$429.96

Burns Jason Burns Eric L. 2091 Edmunds Rd Freedom, NY 14065



* For Fiscal Year 01/01/2017 to 12/31/2017

* Warrant Date 01/01/2017

Bill No. Sequence No.

000185 188

Page No.

1 of 1

MAKE CHECKS PAYABLE TO:

Freedom Tax Collector 1188 Eagle Street POB 89 Sandusky, NY 14133

716-492-0961 ext 1

TO PAY IN PERSON

1188 Eagle St Mon 9:00AM-1PM Wed noon-3PM (Jan only) Thurs 12-3PM (Jan only) & 6-8

Fri 9:00AM-1PM Sat 9:00AM - Noon

Burrows William E Tomasik Grace 253 Baird Rd

Farmersville Sta, NY 14060

SWIS S/B/L ADDRESS & LEGAL DESCRIPTION & CK DIGIT

14.004-1-19.2 044200 Address: 187 Baird Rd Town of: Freedom

Yorkshire/pioneer School:

NYS Tax & Finance School District Code:

260 - Seasonal res Roll Sect. 1 Parcel Acreage: 49.56

57,700

100.00

57,700

Account No.

Bank Code

CNTY 21,300,484 **Estimated State Aid:**

TOWN 92,000

PROPERTY TAXPAYER'S BILL OF RIGHTS

The Total Assessed Value of this property is:

For more information, call your assessor at 716/492-0961

The Uniform Percentage of Value used to establish assessments in your municipality was: The assessor estimates the Full Market Value of this property as of July 1, 2015 was:

If you feel your assessment is too high, you have the right to seek a reduction in the future. For further information, please talk to your assessor or go to www.cattco.org/real_property. Please note that the period for filing complaints on the above assessment has passed.

Value Tax Purpose Full Value Estimate Value Exemption Exemption Tax Purpose Full Value Estimate

PROPERTY TAXES	<u>S</u>		% Change From	Taxable Assessed Value or Units	Rates per \$1000		
Taxing Purpose		Total Tax Levy	Prior Year	Tulium 1 1 1 1 1 1 1 1 1 1 1 1 1 1 1 1 1 1 1	or per Unit	Tax Amount	
County Tax - 2017		54,596,538	2.2	57,700.00	12.854959	741.73	
Town Tax - 2017		486,474	0.5	57,700.00	4.152014	239.57	
Arcade Fire	TOTAL	45,669	-13.8	57,700.00	.542396	31.30	
If 65 or over, and this is your primary residence, you may be							
eligible for a Sr. Citizen exemption. You must apply by 3/1.							

Property description(s): 03 06 03

Penalty/Interest	<u>Amount</u>	Total Due
0.00	1,012.60	1,012.60
10.13	1,012.60	1,022.73
20.25	1,012.60	1,032.85
	0.00 10.13	0.00 1,012.60 10.13 1,012.60

TOTAL TAXES DUE

\$1,012.60

Apply For Third Party Notification By: 12/15/2017

CHECK BOX [] AND RETURN ENTIRE BILL FOR RECEIPT

Bill No. 000185 2017 TOWN & COUNTY TAXES 044200 14.004-1-19.2 RECEIVER'S STUB Town of: Freedom Pay By: 01/31/2017 **Bank Code** 0.00 1.012.60 1.012.60 School: Yorkshire/pioneer 02/28/2017 10.13 1,012.60 1,022.73 Property Address: TOTAL TAXES DUE 187 Baird Rd 20.25 03/31/2017 1,012.60 1,032.85 \$1,012.60

Burrows William E Tomasik Grace 253 Baird Rd Farmersville Sta, NY 14060



* For Fiscal Year 01/01/2017 to 12/31/2017

* Warrant Date 01/01/2017

Bill No. Sequence No.

000186 189

Page No.

1 of 1

MAKE CHECKS PAYABLE TO:

Freedom Tax Collector 1188 Eagle Street POB 89 Sandusky, NY 14133

716-492-0961 ext 1

TO PAY IN PERSON

Sat 9:00AM - Noon

1188 Eagle St Mon 9:00AM-1PM Wed noon-3PM (Jan only) Thurs 12-3PM (Jan only) & 6-8 Fri 9:00AM-1PM

Burrows William Earl

253 Baird Rd

Farmersville Sta, NY 14060

SWIS S/B/L ADDRESS & LEGAL DESCRIPTION & CK DIGIT

14.004-1-19.1 044200 Address: 253 Baird Rd Town of: Freedom

Yorkshire/pioneer School:

NYS Tax & Finance School District Code:

270 - Mfg housing Roll Sect. 1

33.82

Parcel Acreage:

Account No.

Bank Code

CNTY 21,300,484 **Estimated State Aid:** 42,200

100.00

42,200

TOWN 92,000

PROPERTY TAXPAYER'S BILL OF RIGHTS

The Total Assessed Value of this property is:

The Uniform Percentage of Value used to establish assessments in your municipality was: The assessor estimates the Full Market Value of this property as of July 1, 2015 was:

If you feel your assessment is too high, you have the right to seek a reduction in the future. For further information, please talk to your assessor or go to www.cattco.org/real_property. Please note that the period for filing complaints

on the above assessment has passed. Value Tax Purpose Full Value Estimate Value Tax Purpose Exemption Exemption Full Value Estimate

PROPERTY TAXE	<u> </u>		% Change From	Taxable Assessed Value or Units	Rates per \$1000	
Taxing Purpose		Total Tax Levy	Prior Year		or per Unit	Tax Amount
County Tax - 2017		54,596,538	2.2	42,200.00	12.854959	542.48
Town Tax - 2017		486,474	0.5	42,200.00	4.152014	175.21
Arcade Fire	TOTAL	45,669	-13.8	42,200.00	.542396	22.89
If 65 or over, and this is your primary residence, you may be						

eligible for a Sr. Citizen exemption. You must apply by 3/1. For more information, call your assessor at 716/492-0961

MAY BE SUBJECT TO PAYMENT UNDER AG DIST LAW UNTIL 2016

Property description(s): 03 06 03

PENALTY SCHEDULE		Penalty/Interest	Amount	Total Due	TOTAL TA
	Due By: 01/31/2017	0.00	740.58	740.58	TOTAL TA
	02/28/2017	7.41	740.58	747.99	
	03/31/2017	14.81	740.58	755.39	

AXES DUE

\$740.58

000186

Apply For Third Party Notification By: 12/15/2017

CHECK BOX [] AND RETURN ENTIRE BILL FOR RECEIPT

2017 TOWN & COUNTY TAXES RECEIVER'S STUB

Pay By: 01/31/2017 0.00 740.58 740.58 02/28/2017 7.41 740.58 747.99 740.58 03/31/2017 14.81 755.39

TOTAL TAXES DUE \$740.58

044200 14.004-1-19.1

Bill No.

Bank Code

Burrows William Earl 253 Baird Rd

Town of:

School:

Property Address:

Farmersville Sta. NY 14060

Freedom

Yorkshire/pioneer

253 Baird Rd



* For Fiscal Year 01/01/2017 to 12/31/2017

* Warrant Date 01/01/2017

Bill No. Sequence No.

Page No.

000187

Roll Sect. 1

190 1 of 1

MAKE CHECKS PAYABLE TO: TO PAY IN PERSON

Freedom Tax Collector 1188 Eagle Street POB 89 Sandusky, NY 14133

1188 Eagle St Mon 9:00AM-1PM Wed noon-3PM (Jan only) Thurs 12-3PM (Jan only) & 6-8 Fri 9:00AM-1PM

Sat 9:00AM - Noon

Town of: School:

044200

Address:

Yorkshire/pioneer

716-492-0961 ext 1

Burruano Samuel J. 5208 NE 24th Ter 115F

Ft. Lauderdale, FL 33308

NYS Tax & Finance School District Code:

14.005-1-30

Freedom

11482 Rte 98

SWIS S/B/L ADDRESS & LEGAL DESCRIPTION & CK DIGIT

210 - 1 Family Res

Parcel Dimensions: 64.88 X 182.76

Account No.

Bank Code

Estimated State Aid:

CNTY 21,300,484

TOWN 92,000

PROPERTY TAXPAYER'S BILL OF RIGHTS

The Total Assessed Value of this property is:

91.300 The Uniform Percentage of Value used to establish assessments in your municipality was: 100.00 The assessor estimates the Full Market Value of this property as of July 1, 2015 was: 91,300

If you feel your assessment is too high, you have the right to seek a reduction in the future. For further information, please talk to your assessor or go to www.cattco.org/real_property. Please note that the period for filing complaints

on the above assessment has passed.

For more information, call your assessor at 716/492-0961

Value Tax Purpose Full Value Estimate Value Exemption Exemption Tax Purpose Full Value Estimate

PROPERTY TAX	<u>ES</u>		% Change From	Taxable Assessed Value or Units	Rates per \$1000	
Taxing Purpose		Total Tax Levy	Prior Year		<u>or per Unit</u>	Tax Amount
County Tax - 2017		54,596,538	2.2	91,300.00	12.854959	1,173.66
Town Tax - 2017		486,474	0.5	91,300.00	4.152014	379.08
Arcade Fire	TOTAL	45,669	-13.8	91,300.00	.542396	49.52
Light	TOTAL	2,500	0.0	91,300.00	.249813	22.81
If 65 or over, and this is your primary residence, you may be						
eligible for a Sr. Citizen exemption. You must apply by 3/1.						

Property description(s): 38 06 03

PENALTY SCHEDULE	Penaity/Interest	<u>Amount</u>	Total Due
Due By: 01/31/2017	0.00	1,625.07	1,625.07
02/28/2017	16.25	1,625.07	1,641.32
03/31/2017	32.50	1,625.07	1,657.57

TOTAL TAXES DUE

\$1,625.07

Apply For Third Party Notification By: 12/15/2017

CHECK BOX [] AND RETURN ENTIRE BILL FOR RECEIPT

Bill No. 2017 TOWN & COUNTY TAXES 000187 044200 RECEIVER'S STUB 14.005-1-30 Freedom Town of: Pay By: 01/31/2017 **Bank Code** 0.00 1,625.07 1,625.07 School: Yorkshire/pioneer 02/28/2017 16.25 1,625.07 1,641.32 11482 Rte 98 Property Address: TOTAL TAXES DUE 03/31/2017 32.50 1,625.07 1,657.57 \$1,625.07

Burruano Samuel J. 5208 NE 24th Ter 115F Ft. Lauderdale, FL 33308



* For Fiscal Year 01/01/2017 to 12/31/2017

* Warrant Date 01/01/2017

Bill No. Sequence No.

000188

Page No.

MAKE CHECKS PAYABLE TO:

Freedom Tax Collector 1188 Eagle Street POB 89 Sandusky, NY 14133

716-492-0961 ext 1

TO PAY IN PERSON

Sat 9:00AM - Noon

1188 Eagle St Mon 9:00AM-1PM Wed noon-3PM (Jan only) Thurs 12-3PM (Jan only) & 6-8 Fri 9:00AM-1PM

Burton Russell L 10338 Blue St Delevan, NY 14042

SWIS S/B/L ADDRESS & LEGAL DESCRIPTION & CK DIGIT

23.001-1-20.3 044200 Address: 10338 Blue St Town of: Freedom

Yorkshire/pioneer School:

NYS Tax & Finance School District Code: 210 - 1 Family Res Roll Sect. 1

162,100

100.00

162,100

Parcel Acreage: 4.90 Account No. 1387 **Bank Code** 032

Estimated State Aid:

CNTY 21,300,484

TOWN 92,000

PROPERTY TAXPAYER'S BILL OF RIGHTS

The Total Assessed Value of this property is:

The Uniform Percentage of Value used to establish assessments in your municipality was: The assessor estimates the Full Market Value of this property as of July 1, 2015 was:

If you feel your assessment is too high, you have the right to seek a reduction in the future. For further information, please talk to your assessor or go to www.cattco.org/real_property. Please note that the period for filing complaints

on the above assessment has passed.

For more information, call your assessor at 716/492-0961

Value Tax Purpose Full Value Estimate Value Exemption Exemption Tax Purpose Full Value Estimate

PROPERTY TAXES Taxing Purpose	<u>S</u>	Total Tax Levy	% Change From <u>Prior Year</u>	Taxable Assessed Value or Units	Rates per \$1000 or per Unit	Tax Amount
County Tax - 2017 Town Tax - 2017		54,596,538 486,474	2.2 0.5	162,100.00 162,100.00	12.854959 4.152014	2,083.79 673.04
Famersville Fire	TOTAL	18,920	-6.8	162,100.00	.922197	149.49
If 65 or over, and this is your primary residence, you may be eligible for a Sr. Citizen exemption. You must apply by 3/1.						

Property description(s): 34 06 03

Ff 658.50

al Due
,906.32
,935.38
,964.45

TOTAL TAXES DUE

\$2,906.32

Apply For Third Party Notification By: 12/15/2017

Freedom

Yorkshire/pioneer

10338 Blue St

CHECK BOX [] AND RETURN ENTIRE BILL FOR RECEIPT

2017 TOWN & COUNTY TAXES RECEIVER'S STUB

03/31/2017

Pay By: 01/31/2017 0.00 2,906.32 02/28/2017 29.06 2,906.32

58.13

2,906.32 2,935.38 2,964.45

Bill No. 000188 044200 23.001-1-20.3 Bank Code 032

TOTAL TAXES DUE

\$2,906.32

Burton Russell L 10338 Blue St Delevan, NY 14042

Property Address:

Town of:

School:



2,906.32

* For Fiscal Year 01/01/2017 to 12/31/2017

* Warrant Date 01/01/2017

Bill No. Sequence No.

000189 192

Page No. 1 of 1

MAKE CHECKS PAYABLE TO:

Freedom Tax Collector 1188 Eagle Street POB 89 Sandusky, NY 14133

716-492-0961 ext 1

TO PAY IN PERSON

1188 Eagle St Mon 9:00AM-1PM Wed noon-3PM (Jan only) Thurs 12-3PM (Jan only) & 6-8

Fri 9:00AM-1PM Sat 9:00AM - Noon

C J Dairy Farms Inc 2679 Hooper Rd Delevan, NY 14042

SWIS S/B/L ADDRESS & LEGAL DESCRIPTION & CK DIGIT

22.002-1-24 044200 Address: Co Rd 73 Town of: Freedom School:

Yorkshire/pioneer NYS Tax & Finance School District Code:

105 - Vac farmland Roll Sect. 1

Parcel Acreage: 46.90

65,600

100.00

65,600

Account No.

Bank Code

Estimated State Aid:

CNTY 21,300,484

TOWN 92,000

PROPERTY TAXPAYER'S BILL OF RIGHTS

The Total Assessed Value of this property is:

The Uniform Percentage of Value used to establish assessments in your municipality was: The assessor estimates the Full Market Value of this property as of July 1, 2015 was:

If you feel your assessment is too high, you have the right to seek a reduction in the future. For further information, please talk to your assessor or go to www.cattco.org/real_property. Please note that the period for filing complaints

on the above assessment has passed. Value Tax Purpose Full Value Estimate Value Exemption Exemption Tax Purpose Full Value Estimate Ag Dist 21,590 CO/TOWN/SCH 21,590

PROPERTY TAXE	E <u>S</u>		% Change From	Taxable Assessed Value or Units	Rates per \$1000	
Taxing Purpose		Total Tax Levy	Prior Year	Tunuse Tablessed Value of Chills	or per Unit	Tax Amount
County Tax - 2017		54,596,538	2.2	44,010.00	12.854959	565.75
Town Tax - 2017		486,474	0.5	44,010.00	4.152014	182.73
Delevan Fire	TOTAL	10,000	0.0	65,600.00	.422232	27.70
If 65 or over, and this is your primary residence, you may be						
eligible for a Sr. Citizen exemption. You must apply by 3/1.						

MAY BE SUBJECT TO PAYMENT UNDER AG DIST LAW UNTIL 2020

For more information, call your assessor at 716/492-0961

Property description(s): 17/25 06 04

Penalty/Interest	<u>Amount</u>	<u> 1 otai Due</u>
0.00	776.18	776.18
7.76	776.18	783.94
15.52	776.18	791.70
	0.00 7.76	0.00 776.18 7.76 776.18

TOTAL TAXES DUE

\$776.18

Apply For Third Party Notification By: 12/15/2017

CHECK BOX [] AND RETURN ENTIRE BILL FOR RECEIPT

Bill No. 000189 2017 TOWN & COUNTY TAXES 044200 22.002-1-24 RECEIVER'S STUB Town of: Freedom Pay By: 01/31/2017 **Bank Code** 0.00 776.18 776.18 School: Yorkshire/pioneer 02/28/2017 7.76 776.18 783.94 Property Address: Co Rd 73 TOTAL TAXES DUE 03/31/2017 15.52 776.18 791.70 \$776.18

C J Dairy Farms Inc 2679 Hooper Rd Delevan, NY 14042



* For Fiscal Year 01/01/2017 to 12/31/2017

* Warrant Date 01/01/2017

Bill No. Sequence No.

1.38

000190

Page No.

193 1 of 1

MAKE CHECKS PAYABLE TO:

Freedom Tax Collector 1188 Eagle Street POB 89 Sandusky, NY 14133

716-492-0961 ext 1

TO PAY IN PERSON

1188 Eagle St Mon 9:00AM-1PM Wed noon-3PM (Jan only) Thurs 12-3PM (Jan only) & 6-8

Fri 9:00AM-1PM Sat 9:00AM - Noon

C J Dairy Farms Inc 2679 Hooper Rd Delevan, NY 14042

SWIS S/B/L ADDRESS & LEGAL DESCRIPTION & CK DIGIT

22.002-1-25 044200

Address: 10131 Pigeon Hill Rd

Town of: Freedom

School: Yorkshire/pioneer

NYS Tax & Finance School District Code:

137,100

100.00

137,100

210 - 1 Family Res Roll Sect. 1

Parcel Acreage:

Account No.

Estimated State Aid:

Bank Code

CNTY 21,300,484

TOWN 92,000

PROPERTY TAXPAYER'S BILL OF RIGHTS

The Total Assessed Value of this property is:

For more information, call your assessor at 716/492-0961

The Uniform Percentage of Value used to establish assessments in your municipality was:

The assessor estimates the Full Market Value of this property as of July 1, 2015 was:

If you feel your assessment is too high, you have the right to seek a reduction in the future. For further information, please talk to your assessor or go to www.cattco.org/real_property. Please note that the period for filing complaints on the above assessment has passed.

Value Tax Purpose Full Value Estimate Value Exemption Exemption Tax Purpose Full Value Estimate

PROPERTY TAXES Taxing Purpose	<u>S</u>	Total Tax Levy	% Change From <u>Prior Year</u>	Taxable Assessed Value or Units	Rates per \$1000 or per Unit	Tax Amount
County Tax - 2017		54,596,538	2.2	137,100.00	12.854959	1,762.41
Town Tax - 2017		486,474	0.5	137,100.00	4.152014	569.24
Delevan Fire	TOTAL	10,000	0.0	137,100.00	.422232	57.89
If 65 or over, and this is your primary residence, you may be eligible for a Sr. Citizen exemption. You must apply by 3/1.						

Property description(s): 17 06 04

Penalty/Interest	<u>Amount</u>	Total Due
0.00	2,389.54	2,389.54
23.90	2,389.54	2,413.44
47.79	2,389.54	2,437.33
	0.00 23.90	0.00 2,389.54 23.90 2,389.54

TOTAL TAXES DUE

\$2,389.54

Apply For Third Party Notification By: 12/15/2017

CHECK BOX [] AND RETURN ENTIRE BILL FOR RECEIPT

Bill No. 000190 2017 TOWN & COUNTY TAXES 044200 RECEIVER'S STUB 22.002-1-25 Freedom Town of: Pay By: 01/31/2017 **Bank Code** 0.00 2,389,54 2,389,54 School: Yorkshire/pioneer 02/28/2017 23.90 2,389.54 2,413.44 Property Address: 10131 Pigeon Hill Rd TOTAL TAXES DUE 03/31/2017 47.79 2,389.54 2,437.33 \$2,389.54

C J Dairy Farms Inc 2679 Hooper Rd Delevan, NY 14042



* For Fiscal Year 01/01/2017 to 12/31/2017

* Warrant Date 01/01/2017

Bill No. Sequence No.

000191 194 1 of 1

Page No.

MAKE CHECKS PAYABLE TO:

Freedom Tax Collector 1188 Eagle Street POB 89 Sandusky, NY 14133

716-492-0961 ext 1

TO PAY IN PERSON

Sat 9:00AM - Noon

1188 Eagle St Mon 9:00AM-1PM Wed noon-3PM (Jan only) Thurs 12-3PM (Jan only) & 6-8 Fri 9:00AM-1PM

C J Dairy Farms Inc 2679 Hooper Rd Delevan, NY 14042

SWIS S/B/L ADDRESS & LEGAL DESCRIPTION & CK DIGIT

22.002-1-27 044200 Address: Railroad St Town of: Freedom

Yorkshire/pioneer School:

NYS Tax & Finance School District Code:

61.700

105 - Vac farmland Roll Sect. 1 Parcel Acreage: 50.36

Account No.

Bank Code

Estimated State Aid:

CNTY 21,300,484

TOWN 92,000

PROPERTY TAXPAYER'S BILL OF RIGHTS

The Total Assessed Value of this property is:

The Uniform Percentage of Value used to establish assessments in your municipality was: 100.00 The assessor estimates the Full Market Value of this property as of July 1, 2015 was: 61.700

If you feel your assessment is too high, you have the right to seek a reduction in the future. For further information, please talk to your assessor or go to www.cattco.org/real_property. Please note that the period for filing complaints on the above assessment has passed.

For more information, call your assessor at 716/492-0961

Value Tax Purpose Full Value Estimate Value Exemption Exemption Tax Purpose Full Value Estimate Ag Dist 38,310 CO/TOWN/SCH 38,310

PROPERTY TAXES		% Change From	Taxable Assessed Value or Units	Rates per \$1000				
Taxing Purpose		Total Tax Levy	Prior Year		or per Unit	Tax Amount		
County Tax - 2017		54,596,538	2.2	23,390.00	12.854959	300.68		
Town Tax - 2017		486,474	0.5	23,390.00	4.152014	97.12		
Delevan Fire	TOTAL	10,000	0.0	61,700.00	.422232	26.05		
If 65 or over, and this is your primary residence, you may be								
eligible for a Sr. Cit	eligible for a Sr. Citizen exemption. You must apply by 3/1							

MAY BE SUBJECT TO PAYMENT UNDER AG DIST LAW UNTIL 2020

Property description(s): 25 06 04

PENALTY SCHEDULE	Penalty/Interest	Amount	Total Due	TOTAL TAY
Due By: 01/31/2017	0.00	423.85	423.85	TOTAL TAX
02/28/2017	4.24	423.85	428.09	
03/31/2017	8.48	423.85	432.33	

ES DUE \$423.85

Apply For Third Party Notification By: 12/15/2017

CHECK BOX [] AND RETURN ENTIRE BILL FOR RECEIPT

Bill No. 000191 2017 TOWN & COUNTY TAXES 044200 22.002-1-27 RECEIVER'S STUB Freedom Town of: Pay By: 01/31/2017 **Bank Code** 0.00 423.85 423.85 School: Yorkshire/pioneer 02/28/2017 4.24 423.85 428.09 Property Address: Railroad St TOTAL TAXES DUE 03/31/2017 8.48 423.85 432.33 \$423.85

C J Dairy Farms Inc 2679 Hooper Rd Delevan, NY 14042



* For Fiscal Year 01/01/2017 to 12/31/2017

* Warrant Date 01/01/2017

Bill No. Sequence No.

000192 195

Page No. 1 of 1

MAKE CHECKS PAYABLE TO:

Freedom Tax Collector 1188 Eagle Street POB 89 Sandusky, NY 14133

716-492-0961 ext 1

TO PAY IN PERSON

1188 Eagle St Mon 9:00AM-1PM Wed noon-3PM (Jan only) Thurs 12-3PM (Jan only) & 6-8

Fri 9:00AM-1PM Sat 9:00AM - Noon

C J Dairy Farms Inc 2679 Hooper Rd Delevan, NY 14042

SWIS S/B/L ADDRESS & LEGAL DESCRIPTION & CK DIGIT

22.002-2-8.1 044200

Address: 2240 Delevan-Elton Rd

Town of: Freedom

School: Yorkshire/pioneer

NYS Tax & Finance School District Code:

112 - Dairy farm Roll Sect. 1

Parcel Acreage: 243.55

Account No.

Bank Code

Estimated State Aid:

CNTY 21,300,484

TOWN 92,000

PROPERTY TAXPAYER'S BILL OF RIGHTS

The Total Assessed Value of this property is:

The Uniform Percentage of Value used to establish assessments in your municipality was:

The assessor estimates the Full Market Value of this property as of July 1, 2015 was:

If you feel your assessment is too high, you have the right to seek a reduction in the future. For further information, please talk to your assessor or go to www.cattco.org/real_property. Please note that the period for filing complaints

on the above assessment has passed.

Full Value Estimate

Value Exemption Tax Purpose Full Value Estimate

379,300

100.00

379,300

Value Tax Purpose Exemption

Ag Dist 126,610 CO/TOWN/SCH 126,610

PROPERTY TAXE Taxing Purpose	<u>ES</u>	Total Tax Levy	% Change From <u>Prior Year</u>	Taxable Assessed Value or Units	Rates per \$1000 or per Unit	Tax Amount
County Tax - 2017		54,596,538	2.2	252,690.00	12.854959	3,248.32
Town Tax - 2017		486,474	0.5	252,690.00	4.152014	1,049.17
Delevan Fire	TOTAL	10,000	0.0	379,300.00	.422232	160.15
If 65 or over, and this is your primary residence, you may be						

eligible for a Sr. Citizen exemption. You must apply by 3/1. For more information, call your assessor at 716/492-0961

MAY BE SUBJECT TO PAYMENT UNDER AG DIST LAW UNTIL 2020

Property description(s): 09/17 06 04

Penalty/Interest	<u>Amount</u>	Total Due
0.00	4,457.64	4,457.64
44.58	4,457.64	4,502.22
89.15	4,457.64	4,546.79
	0.00 44.58	0.00 4,457.64 44.58 4,457.64

TOTAL TAXES DUE

\$4,457.64

Apply For Third Party Notification By: 12/15/2017

Freedom

Yorkshire/pioneer

2240 Delevan-Elton Rd

CHECK BOX [] AND RETURN ENTIRE BILL FOR RECEIPT

2017 TOWN & COUNTY TAXES RECEIVER'S STUB

Pay By: 01/31/2017

02/28/2017

03/31/2017

0.00 4,457.64

44.58

89.15

4,457.64 4,502.22 4,546.79

000192 044200 22.002-2-8.1

Bank Code

Bill No.

TOTAL TAXES DUE

\$4,457.64

C J Dairy Farms Inc 2679 Hooper Rd Delevan, NY 14042

Town of:

School:

Property Address:



4,457.64

4,457.64

* For Fiscal Year 01/01/2017 to 12/31/2017

* Warrant Date 01/01/2017

Bill No. Sequence No.

000193

Page No.

196 1 of 1

MAKE CHECKS PAYABLE TO:

Freedom Tax Collector 1188 Eagle Street POB 89 Sandusky, NY 14133

716-492-0961 ext 1

TO PAY IN PERSON

Sat 9:00AM - Noon

1188 Eagle St Mon 9:00AM-1PM Wed noon-3PM (Jan only) Thurs 12-3PM (Jan only) & 6-8 Fri 9:00AM-1PM

Cadle Robert D Jr Herdzik Mary L 163 Ameriage Pk Rochester, NY 14617

SWIS S/B/L ADDRESS & LEGAL DESCRIPTION & CK DIGIT

5.004-1-11.9 044200 Address: Bixby Hill Rd Town of: Freedom

School: Yorkshire/pioneer

NYS Tax & Finance School District Code:

37,700

100.00

37,700

312 - Vac w/imprv Roll Sect. 1

Parcel Acreage: Account No. 1030

Bank Code

CNTY 21,300,484 **Estimated State Aid:**

28.20

TOWN 92,000

PROPERTY TAXPAYER'S BILL OF RIGHTS

The Total Assessed Value of this property is:

For more information, call your assessor at 716/492-0961

The Uniform Percentage of Value used to establish assessments in your municipality was: The assessor estimates the Full Market Value of this property as of July 1, 2015 was:

If you feel your assessment is too high, you have the right to seek a reduction in the future. For further information, please talk to your assessor or go to www.cattco.org/real_property. Please note that the period for filing complaints on the above assessment has passed.

Value Tax Purpose Full Value Estimate Value Exemption Exemption Tax Purpose Full Value Estimate

PROPERTY TAXI	E <u>S</u>		% Change From	Taxable Assessed Value or Units	Rates per \$1000	
Taxing Purpose		Total Tax Levy	Prior Year		or per Unit	Tax Amount
County Tax - 2017		54,596,538	2.2	37,700.00	12.854959	484.63
Town Tax - 2017		486,474	0.5	37,700.00	4.152014	156.53
Arcade Fire	TOTAL	45,669	-13.8	37,700.00	.542396	20.45
If 65 or over, and this is your primary residence, you may be						
eligible for a Sr. Cit	izen exemption.	You must apply by 3/1.				

Property description(s): 23 06 04

Penalty/Interest	<u>Amount</u>	Total Due
0.00	661.61	661.61
6.62	661.61	668.23
13.23	661.61	674.84
	0.00 6.62	0.00 661.61 6.62 661.61

TOTAL TAXES DUE

\$661.61

Apply For Third Party Notification By: 12/15/2017

CHECK BOX [] AND RETURN ENTIRE BILL FOR RECEIPT

Bill No. 000193 2017 TOWN & COUNTY TAXES 044200 5.004-1-11.9 RECEIVER'S STUB Town of: Freedom Pay By: 01/31/2017 **Bank Code** 0.00 661.61 661.61 School: Yorkshire/pioneer 02/28/2017 6.62 661.61 668.23 Property Address: Bixby Hill Rd TOTAL TAXES DUE 661.61 03/31/2017 674.84 13.23 \$661.61

Cadle Robert D Jr Herdzik Mary L 163 Ameriage Pk Rochester, NY 14617



* For Fiscal Year 01/01/2017 to 12/31/2017

* Warrant Date 01/01/2017

Bill No. Sequence No.

000194 197

Page No.

1 of 1

MAKE CHECKS PAYABLE TO:

Freedom Tax Collector 1188 Eagle Street POB 89 Sandusky, NY 14133

716-492-0961 ext 1

TO PAY IN PERSON 1188 Eagle St Mon 9:00AM-1PM Wed noon-3PM (Jan only) Thurs 12-3PM (Jan only) & 6-8

Fri 9:00AM-1PM Sat 9:00AM - Noon

Campanella Brett Campanella Dean 345 MacAruther

Williamsville, NY 14221

SWIS S/B/L ADDRESS & LEGAL DESCRIPTION & CK DIGIT

23.002-1-14 044200

Address: Rte 98 Town of: Freedom

School: Yorkshire/pioneer

NYS Tax & Finance School District Code:

46,500

100.00

46,500

260 - Seasonal res Roll Sect. 1

Parcel Acreage:

Account No.

Estimated State Aid:

Bank Code

CNTY 21,300,484

49.62

TOWN 92,000

PROPERTY TAXPAYER'S BILL OF RIGHTS

The Total Assessed Value of this property is:

The Uniform Percentage of Value used to establish assessments in your municipality was: The assessor estimates the Full Market Value of this property as of July 1, 2015 was:

If you feel your assessment is too high, you have the right to seek a reduction in the future. For further information, please talk to your assessor or go to www.cattco.org/real_property. Please note that the period for filing complaints

on the above assessment has passed.

For more information, call your assessor at 716/492-0961

Value Tax Purpose Full Value Estimate Value Exemption Exemption Tax Purpose Full Value Estimate

PROPERTY TAXES	<u>S</u>		% Change From	Taxable Assessed Value or Units	Rates per \$1000		
Taxing Purpose		Total Tax Levy	Prior Year		or per Unit	Tax Amount	
County Tax - 2017		54,596,538	2.2	46,500.00	12.854959	597.76	
Town Tax - 2017		486,474	0.5	46,500.00	4.152014	193.07	
Famersville Fire	TOTAL	18,920	-6.8	46,500.00	.922197	42.88	
If 65 or over, and this is your primary residence, you may be							
eligible for a Sr. Citiz	eligible for a Sr. Citizen exemption. You must apply by 3/1.						

Property description(s): 17/18 06 03

Penalty/Interest	Amount	<u> 1 otal Due</u>
0.00	833.71	833.71
8.34	833.71	842.05
16.67	833.71	850.38
	0.00 8.34	0.00 833.71 8.34 833.71

TOTAL TAXES DUE

\$833.71

Apply For Third Party Notification By: 12/15/2017

CHECK BOX [] AND RETURN ENTIRE BILL FOR RECEIPT

Bill No. 000194 2017 TOWN & COUNTY TAXES 044200 23.002-1-14 RECEIVER'S STUB Town of: Freedom Pay By: 01/31/2017 **Bank Code** 0.00 833.71 833.71 School: Yorkshire/pioneer 02/28/2017 8.34 833.71 842.05 Property Address: TOTAL TAXES DUE Rte 98 03/31/2017 850.38 16.67 833.71 \$833.71

Campanella Brett Campanella Dean 345 MacAruther Williamsville, NY 14221



* For Fiscal Year 01/01/2017 to 12/31/2017

* Warrant Date 01/01/2017

Bill No. Sequence No.

000195 198

Page No.

1 of 1

MAKE CHECKS PAYABLE TO:

Freedom Tax Collector 1188 Eagle Street POB 89 Sandusky, NY 14133

716-492-0961 ext 1

TO PAY IN PERSON

1188 Eagle St Mon 9:00AM-1PM Wed noon-3PM (Jan only) Thurs 12-3PM (Jan only) & 6-8

Fri 9:00AM-1PM Sat 9:00AM - Noon

Campanella Dean Campanella Jeffrey 22 Canterbury LN Kenmore, NY 14217 SWIS S/B/L ADDRESS & LEGAL DESCRIPTION & CK DIGIT

23.002-2-1 044200 Address: 10233 Rte 98 Town of: Freedom

School: Yorkshire/pioneer

NYS Tax & Finance School District Code:

164,000

100.00

164,000

210 - 1 Family Res Roll Sect. 1

Parcel Acreage: 89.58 Account No.

Estimated State Aid:

Bank Code

CNTY 21,300,484

TOWN 92,000

PROPERTY TAXPAYER'S BILL OF RIGHTS

The Total Assessed Value of this property is:

The Uniform Percentage of Value used to establish assessments in your municipality was: The assessor estimates the Full Market Value of this property as of July 1, 2015 was:

If you feel your assessment is too high, you have the right to seek a reduction in the future. For further information, please talk to your assessor or go to www.cattco.org/real_property. Please note that the period for filing complaints

on the above assessment has passed.

For more information, call your assessor at 716/492-0961

Value Tax Purpose Full Value Estimate Value Exemption Exemption Tax Purpose Full Value Estimate

PROPERTY TAXE Taxing Purpose	<u>S</u>	Total Tax Levy	% Change From <u>Prior Year</u>	Taxable Assessed Value or Units	Rates per \$1000 or per Unit	Tax Amount
County Tax - 2017		54,596,538	2.2	164,000.00	12.854959	2,108.21
Town Tax - 2017		486,474	0.5	164,000.00	4.152014	680.93
Famersville Fire	TOTAL	18,920	-6.8	164,000.00	.922197	151.24
If 65 or over, and this is your primary residence, you may be						
eligible for a Sr. Citiz	zen exemption	You must apply by 3/1.				

Property description(s): 17 06 03

PENALTY SCHEDULE	Penalty/Interest	Amount	Total Due	
Due By: 01/31/2017	0.00	2,940.38	2,940.38	
02/28/2017	29.40	2,940.38	2,969.78	
03/31/2017	58.81	2,940.38	2,999.19	

TOTAL TAXES DUE

\$2,940.38

Apply For Third Party Notification By: 12/15/2017

CHECK BOX [] AND RETURN ENTIRE BILL FOR RECEIPT

Bill No. 000195 2017 TOWN & COUNTY TAXES 044200 RECEIVER'S STUB 23.002-2-1 Town of: Freedom Pay By: 01/31/2017 **Bank Code** 0.00 2,940.38 2,940.38 School: Yorkshire/pioneer 02/28/2017 29.40 2,940.38 2,969.78 Property Address: 10233 Rte 98 TOTAL TAXES DUE 03/31/2017 58.81 2,940.38 2,999.19 \$2,940.38

Campanella Dean Campanella Jeffrey 22 Canterbury LN Kenmore, NY 14217



* For Fiscal Year 01/01/2017 to 12/31/2017

* Warrant Date 01/01/2017

Bill No. Sequence No.

000196 199 1 of 1

Page No.

MAKE CHECKS PAYABLE TO:

Freedom Tax Collector 1188 Eagle Street POB 89 Sandusky, NY 14133

716-492-0961 ext 1

TO PAY IN PERSON

Sat 9:00AM - Noon

1188 Eagle St Mon 9:00AM-1PM Wed noon-3PM (Jan only) Thurs 12-3PM (Jan only) & 6-8 Fri 9:00AM-1PM

Campbell Eric Campbell Katherine 11726 Rte 98 Freedom, NY 14065

SWIS S/B/L ADDRESS & LEGAL DESCRIPTION & CK DIGIT

6.003-1-25 044200 Address: 11726 Rte 98 Town of: Freedom

School: Yorkshire/pioneer

NYS Tax & Finance School District Code:

88,100

100.00

88,100

210 - 1 Family Res Roll Sect. 1 Parcel Acreage: 1.88

Account No.

Bank Code

Estimated State Aid:

CNTY 21,300,484

TOWN 92,000

PROPERTY TAXPAYER'S BILL OF RIGHTS

The Total Assessed Value of this property is:

The Uniform Percentage of Value used to establish assessments in your municipality was: The assessor estimates the Full Market Value of this property as of July 1, 2015 was:

If you feel your assessment is too high, you have the right to seek a reduction in the future. For further information, please talk to your assessor or go to www.cattco.org/real_property. Please note that the period for filing complaints on the above assessment has passed.

For more information, call your assessor at 716/492-0961

Value Tax Purpose Full Value Estimate Value Exemption Exemption Tax Purpose Full Value Estimate 12,000 CO/TOWN/SCH Vetwar Cts 12,000

PROPERTY TAXES Taxing Purpose		Total Tax Levy	% Change From <u>Prior Year</u>	Taxable Assessed Value or Units	Rates per \$1000 or per Unit	Tax Amount
County Tax - 2017		54,596,538	2.2	76,100.00	12.854959	978.26
Town Tax - 2017		486,474	0.5	76,100.00	4.152014	315.97
Arcade Fire	TOTAL	45,669	-13.8	88,100.00	.542396	47.79
If 65 or over, and this is your primary residence, you may be						
eligible for a Sr. Citize	n exemption.	You must apply by 3/1.				

Property description(s): 07 06 04

PENALTY SCHEDULE	Penalty/Interest	Amount	Total Due
Due By: 01/31/2017	0.00	1,342.02	1,342.02
02/28/2017	13.42	1,342.02	1,355.44
03/31/2017	26.84	1,342.02	1,368.86

TOTAL TAXES DUE

\$1,342.02

Apply For Third Party Notification By: 12/15/2017

CHECK BOX [] AND RETURN ENTIRE BILL FOR RECEIPT

Bill No. 000196 2017 TOWN & COUNTY TAXES 044200 RECEIVER'S STUB 6.003-1-25 Town of: Freedom Pay By: 01/31/2017 **Bank Code** 0.00 1.342.02 1,342.02 School: Yorkshire/pioneer 02/28/2017 13.42 1,342.02 1,355.44 11726 Rte 98 Property Address: TOTAL TAXES DUE 1,368.86 03/31/2017 26.84 1,342.02 \$1,342.02

Campbell Eric Campbell Katherine 11726 Rte 98 Freedom, NY 14065



* For Fiscal Year 01/01/2017 to 12/31/2017

* Warrant Date 01/01/2017

Bill No. Sequence No.

000197 200

Page No. 1 of 1

MAKE CHECKS PAYABLE TO:

Freedom Tax Collector 1188 Eagle Street POB 89 Sandusky, NY 14133

716-492-0961 ext 1

TO PAY IN PERSON

Sat 9:00AM - Noon

1188 Eagle St Mon 9:00AM-1PM Wed noon-3PM (Jan only) Thurs 12-3PM (Jan only) & 6-8 Fri 9:00AM-1PM

Campbell Jovce M 1576 Green Rd PO Box 45 Sandusky, NY 14133

SWIS S/B/L ADDRESS & LEGAL DESCRIPTION & CK DIGIT

6.003-2-40.2 044200 Address: 1576 Green Rd Town of: Freedom

Yorkshire/pioneer School:

NYS Tax & Finance School District Code:

90,800

100.00

90,800

210 - 1 Family Res Roll Sect. 1 **Parcel Dimensions:** 200.00 X 193.05

Account No.

Bank Code

Estimated State Aid:

CNTY 21,300,484

TOWN 92,000

PROPERTY TAXPAYER'S BILL OF RIGHTS

The Total Assessed Value of this property is:

The Uniform Percentage of Value used to establish assessments in your municipality was: The assessor estimates the Full Market Value of this property as of July 1, 2015 was:

If you feel your assessment is too high, you have the right to seek a reduction in the future. For further information, please talk to your assessor or go to www.cattco.org/real_property. Please note that the period for filing complaints on the above assessment has passed.

For more information, call your assessor at 716/492-0961

Value Tax Purpose Full Value Estimate Value Exemption Exemption Tax Purpose Full Value Estimate

PROPERTY TAXES <u>Taxing Purpose</u>	Total Tax Levy	% Change From <u>Prior Year</u>	Taxable Assessed Value or Units	Rates per \$1000 or per Unit	Tax Amount
County Tax - 2017	54,596,538	2.2	90,800.00	12.854959	1,167.23
Town Tax - 2017	486,474	0.5	90,800.00	4.152014	377.00
School Relevy					911.32
Arcade Fire TOTAL	L 45,669	-13.8	90,800.00	.542396	49.25
If 65 or over, and this is your p	orimary residence, you may be				
eligible for a Sr. Citizen exemp	otion. You must apply by 3/1.				

Property description(s): 07 06 04

Penaity/Interest	Amount	<u> 1 otai Due</u>
0.00	2,504.80	2,504.80
25.05	2,504.80	2,529.85
50.10	2,504.80	2,554.90
	0.00 25.05	0.00 2,504.80 25.05 2,504.80

TOTAL TAXES DUE

\$2,504.80

Apply For Third Party Notification By: 12/15/2017

CHECK BOX [] AND RETURN ENTIRE BILL FOR RECEIPT

Bill No. 000197 2017 TOWN & COUNTY TAXES 044200 6.003-2-40.2 RECEIVER'S STUB Town of: Freedom Pay By: 01/31/2017 **Bank Code** 0.00 2,504.80 2,504.80 School: Yorkshire/pioneer 02/28/2017 25.05 2,504.80 2,529.85 1576 Green Rd Property Address: TOTAL TAXES DUE 03/31/2017 50.10 2,504.80 2,554.90 \$2,504.80

Campbell Joyce M 1576 Green Rd PO Box 45 Sandusky, NY 14133



* For Fiscal Year 01/01/2017 to 12/31/2017

* Warrant Date 01/01/2017

Bill No. Sequence No.

000198 201

Page No.

1 of 1

MAKE CHECKS PAYABLE TO:

Freedom Tax Collector 1188 Eagle Street POB 89 Sandusky, NY 14133

TO PAY IN PERSON

1188 Eagle St Mon 9:00AM-1PM Wed noon-3PM (Jan only)

Thurs 12-3PM (Jan only) & 6-8

716-492-0961 ext 1

Fri 9:00AM-1PM Sat 9:00AM - Noon

Carley Edward D Carley Kimberly J

11821 Brown School House Freedom, NY 14065

SWIS S/B/L ADDRESS & LEGAL DESCRIPTION & CK DIGIT

5.004-1-15.33 044200

Address: 11821 Brown School House Rd

Town of: Freedom

School: Yorkshire/pioneer

NYS Tax & Finance School District Code:

283 - Res w/Comuse Roll Sect. 1

Parcel Acreage:

Account No.

Bank Code

CNTY 21,300,484 **Estimated State Aid:**

1.85

TOWN 92,000

PROPERTY TAXPAYER'S BILL OF RIGHTS

The Total Assessed Value of this property is:

The Uniform Percentage of Value used to establish assessments in your municipality was: The assessor estimates the Full Market Value of this property as of July 1, 2015 was:

If you feel your assessment is too high, you have the right to seek a reduction in the future. For further information, please talk to your assessor or go to www.cattco.org/real_property. Please note that the period for filing complaints on the above assessment has passed.

For more information, call your assessor at 716/492-0961

Value Tax Purpose Full Value Estimate Exemption Bus C/t/s 28,000 CO/TOWN/SCH 28,000

Value Exemption Tax Purpose Full Value Estimate

244,100

100.00

244,100

PROPERTY TAX Taxing Purpose		Total Tax Levy	% Change From <u>Prior Year</u>	Taxable Assessed Value or Units	Rates per \$1000 or per Unit	Tax Amount
County Tax - 2017	7	54,596,538	2.2	216,100.00	12.854959	2,777.96
Town Tax - 2017		486,474	0.5	216,100.00	4.152014	897.25
Arcade Fire	TOTAL	45,669	-13.8	244,100.00	.542396	132.40
If 65 or over, and this is your primary residence, you may be						
eligible for a Sr. C	itizen exemption	You must apply by 3/1				

Property description(s): 7,8,15&16 06 04

PENALTY SCHEDULE	Penalty/Interest	<u>Amount</u>	Total Due
Due By: 01/31/2017	0.00	3,807.61	3,807.61
02/28/2017	38.08	3,807.61	3,845.69
03/31/2017	76.15	3,807.61	3,883.76

TOTAL TAXES DUE

\$3,807.61

000198

Apply For Third Party Notification By: 12/15/2017

CHECK BOX [] AND RETURN ENTIRE BILL FOR RECEIPT

Bill No. 2017 TOWN & COUNTY TAXES 044200 5.004-1-15.33 RECEIVER'S STUB Freedom Pay By: 01/31/2017 **Bank Code** 0.00 3.807.61 3.807.61 Yorkshire/pioneer

02/28/2017 38.08 3,807.61 3,845.69 Property Address: 11821 Brown School House Rd TOTAL TAXES DUE 03/31/2017 76.15 3,807.61 3,883.76 \$3,807.61

Carley Edward D Carley Kimberly J 11821 Brown School House Freedom, NY 14065

Town of:

School:



* For Fiscal Year 01/01/2017 to 12/31/2017

* Warrant Date 01/01/2017

Bill No. Sequence No.

1.72

000199

202

Page No. 1 of 1

MAKE CHECKS PAYABLE TO:

Freedom Tax Collector 1188 Eagle Street POB 89 Sandusky, NY 14133

716-492-0961 ext 1

TO PAY IN PERSON

1188 Eagle St Mon 9:00AM-1PM Wed noon-3PM (Jan only) Thurs 12-3PM (Jan only) & 6-8 Fri 9:00AM-1PM

Sat 9:00AM - Noon

Carlson William C Carlson Joan B 11606 Sparks Rd Freedom, NY 14065

SWIS S/B/L ADDRESS & LEGAL DESCRIPTION & CK DIGIT

6.003-3-10 044200

Address: 11606 Sparks Rd

Town of: Freedom

School: Yorkshire/pioneer

NYS Tax & Finance School District Code:

69,900

100.00

69,900

Tax Purpose

210 - 1 Family Res Roll Sect. 1

Parcel Acreage: Account No.

Estimated State Aid:

Value

Bank Code

CNTY 21,300,484

TOWN 92,000

Full Value Estimate

PROPERTY TAXPAYER'S BILL OF RIGHTS

The Total Assessed Value of this property is:

The Uniform Percentage of Value used to establish assessments in your municipality was:

The assessor estimates the Full Market Value of this property as of July 1, 2015 was:

If you feel your assessment is too high, you have the right to seek a reduction in the future. For further information, please talk to your assessor or go to www.cattco.org/real_property. Please note that the period for filing complaints

on the above assessment has passed.

For more information, call your assessor at 716/492-0961

Value Tax Purpose Full Value Estimate Exemption

Vetwar Cts 10,485	5 CO/TOWN/SCH 1	10,485

PROPERTY TAXE	E <u>S</u>		% Change From	Taxable Assessed Value or Units	Rates per \$1000	
Taxing Purpose		Total Tax Levy	Prior Year		or per Unit	Tax Amount
County Tax - 2017		54,596,538	2.2	59,415.00	12.854959	763.78
Town Tax - 2017		486,474	0.5	59,415.00	4.152014	246.69
Arcade Fire	TOTAL	45,669	-13.8	69,900.00	.542396	37.91
Light	TOTAL	2,500	0.0	69,900.00	.249813	17.46
If 65 or over, and this is your primary residence, you may be						
eligible for a Sr. Citizen exemption. You must apply by 3/1.						

Property description(s): 39 06 03

PENALTY SCHEDULE	Penaity/Interest	<u>Amount</u>	Total Due
Due By: 01/31/2017	0.00	1,065.84	1,065.84
02/28/2017	10.66	1,065.84	1,076.50
03/31/2017	21.32	1,065.84	1,087.16

TOTAL TAXES DUE

Exemption

\$1,065.84

Apply For Third Party Notification By: 12/15/2017

11606 Sparks Rd

CHECK BOX [] AND RETURN ENTIRE BILL FOR RECEIPT

2017 TOWN & COUNTY TAXES RECEIVER'S STUB Freedom Town of: Pay By: 01/31/2017 School: Yorkshire/pioneer

02/28/2017 03/31/2017

0.00 1.065.84 10.66 1,065.84 21.32 1,065.84 1.065.84 1,076.50 1,087.16

Bill No. 000199 044200 6.003-3-10

Bank Code

TOTAL TAXES DUE

\$1,065.84

Carlson William C Carlson Joan B 11606 Sparks Rd Freedom, NY 14065

Property Address:



* For Fiscal Year 01/01/2017 to 12/31/2017

* Warrant Date 01/01/2017

Bill No. Sequence No.

000200

203

Page No. 1 of 1

MAKE CHECKS PAYABLE TO:

Freedom Tax Collector 1188 Eagle Street POB 89 Sandusky, NY 14133

716-492-0961 ext 1

TO PAY IN PERSON

1188 Eagle St Mon 9:00AM-1PM Wed noon-3PM (Jan only) Thurs 12-3PM (Jan only) & 6-8 Fri 9:00AM-1PM

Sat 9:00AM - Noon

Carnahan Justin R 880 Hughes Rd Arcade, NY 14009

SWIS S/B/L ADDRESS & LEGAL DESCRIPTION & CK DIGIT

6.004-1-48.2 044200 Address: 800 Hughes Rd Town of: Freedom

School: Yorkshire/pioneer

NYS Tax & Finance School District Code:

210 - 1 Family Res Roll Sect. 1 Parcel Acreage: 3.75

Account No.

Bank Code

CNTY 21,300,484 **Estimated State Aid:**

71.500

100.00

71.500

TOWN 92,000

PROPERTY TAXPAYER'S BILL OF RIGHTS

The Total Assessed Value of this property is:

For more information, call your assessor at 716/492-0961

The Uniform Percentage of Value used to establish assessments in your municipality was: The assessor estimates the Full Market Value of this property as of July 1, 2015 was:

If you feel your assessment is too high, you have the right to seek a reduction in the future. For further information, please talk to your assessor or go to www.cattco.org/real_property. Please note that the period for filing complaints on the above assessment has passed.

Value Tax Purpose Full Value Estimate Value Exemption Exemption Tax Purpose Full Value Estimate

PROPERTY TAX Taxing Purpose	<u>XES</u>	Total Tax Levy	% Change From <u>Prior Year</u>	Taxable Assessed Value or Units	Rates per \$1000 or per Unit	Tax Amount
County Tax - 2017	7	54,596,538	2.2	71,500.00	12.854959	919.13
Town Tax - 2017		486,474	0.5	71,500.00	4.152014	296.87
Arcade Fire	TOTAL	45,669	-13.8	71,500.00	.542396	38.78
If 65 or over, and this is your primary residence, you may be						
eligible for a Sr. Citizen exemption. You must apply by 3/1.						

Property description(s): 23 06 03

Penaity/Interest	Amount	<u> 1 otai Due</u>
0.00	1,254.78	1,254.78
12.55	1,254.78	1,267.33
25.10	1,254.78	1,279.88
	0.00 12.55	0.00 1,254.78 12.55 1,254.78

TOTAL TAXES DUE

\$1,254.78

Apply For Third Party Notification By: 12/15/2017

CHECK BOX [] AND RETURN ENTIRE BILL FOR RECEIPT

Bill No. 000200 2017 TOWN & COUNTY TAXES 044200 6.004-1-48.2 RECEIVER'S STUB Town of: Freedom Pay By: 01/31/2017 **Bank Code** 0.00 1.254.78 1.254.78 School: Yorkshire/pioneer 02/28/2017 12.55 1,254.78 1,267.33 Property Address: 800 Hughes Rd TOTAL TAXES DUE 03/31/2017 25.10 1,254.78 1,279.88 \$1,254.78

Carnahan Justin R 880 Hughes Rd Arcade, NY 14009



* For Fiscal Year 01/01/2017 to 12/31/2017

* Warrant Date 01/01/2017

Bill No. Sequence No.

000201

204

Page No. 1 of 1

MAKE CHECKS PAYABLE TO:

Freedom Tax Collector 1188 Eagle Street POB 89 Sandusky, NY 14133

716-492-0961 ext 1

TO PAY IN PERSON

1188 Eagle St Mon 9:00AM-1PM Wed noon-3PM (Jan only) Thurs 12-3PM (Jan only) & 6-8

Fri 9:00AM-1PM Sat 9:00AM - Noon

Carnahan Richard Carnahan Cynthia

11388 Brown Schoolhouse Rd

Freedom, NY 14065

SWIS S/B/L ADDRESS & LEGAL DESCRIPTION & CK DIGIT

13.002-1-15.2 044200

Address: 11388 Brown School House Rd

Town of: Freedom

School: Yorkshire/pioneer

NYS Tax & Finance School District Code:

210 - 1 Family Res Roll Sect. 1

Parcel Acreage: 4.65 Account No. 0998 **Bank Code** 017

Estimated State Aid:

107,200

100.00

107,200

CNTY 21,300,484

TOWN 92,000

PROPERTY TAXPAYER'S BILL OF RIGHTS

The Total Assessed Value of this property is:

The Uniform Percentage of Value used to establish assessments in your municipality was: The assessor estimates the Full Market Value of this property as of July 1, 2015 was:

If you feel your assessment is too high, you have the right to seek a reduction in the future. For further information, please talk to your assessor or go to www.cattco.org/real_property. Please note that the period for filing complaints

on the above assessment has passed.

Exemption	Value Tax Purpose	Full Value Estimate	Exemption	<u>Value</u> <u>Tax Purpose</u>	Full Value Estimate
------------------	-------------------	---------------------	------------------	---------------------------------	---------------------

PROPERTY TAXE	E <u>S</u>		% Change From	Taxable Assessed Value or Units	Rates per \$1000	
Taxing Purpose		Total Tax Levy	Prior Year	Tunusci i zisesseu Vuitue or einius	or per Unit	Tax Amount
County Tax - 2017		54,596,538	2.2	107,200.00	12.854959	1,378.05
Town Tax - 2017		486,474	0.5	107,200.00	4.152014	445.10
Arcade Fire	TOTAL	45,669	-13.8	107,200.00	.542396	58.14
If 65 or over, and this is your primary residence, you may be						
eligible for a Sr. Citizen exemption. You must apply by 3/1.						
For more informatio	n, call your asse	essor at 716/492-0961				

Property description(s): 14 03 06

PENALTY SCHEDULE	renaity/interest	Amount	1 otal Due
Due By: 01/31/2017	0.00	1,881.29	1,881.29
02/28/2017	18.81	1,881.29	1,900.10
03/31/2017	37.63	1,881.29	1,918.92

TOTAL TAXES DUE

\$1,881.29

Apply For Third Party Notification By: 12/15/2017

CHECK BOX [] AND RETURN ENTIRE BILL FOR RECEIPT

Bill No. 000201 2017 TOWN & COUNTY TAXES 044200 13.002-1-15.2 RECEIVER'S STUB Town of: Freedom Pay By: 01/31/2017 Bank Code 017 0.00 1.881.29 1.881.29 School: Yorkshire/pioneer 02/28/2017 18.81 1,881.29 1,900.10 Property Address: 11388 Brown School House Rd TOTAL TAXES DUE 03/31/2017 37.63 1.881.29 1,918.92 \$1,881.29

Carnahan Richard Carnahan Cynthia 11388 Brown Schoolhouse Rd Freedom, NY 14065



* For Fiscal Year 01/01/2017 to 12/31/2017

* Warrant Date 01/01/2017

Bill No. Sequence No.

000202 205

1 of 1

Page No.

MAKE CHECKS PAYABLE TO:

Freedom Tax Collector 1188 Eagle Street POB 89 Sandusky, NY 14133

716-492-0961 ext 1

TO PAY IN PERSON

1188 Eagle St Mon 9:00AM-1PM Wed noon-3PM (Jan only) Thurs 12-3PM (Jan only) & 6-8

Fri 9:00AM-1PM Sat 9:00AM - Noon

Carolus Alan E Carolus Doris E 388 Freedom Rd Freedom, NY 14065

SWIS S/B/L ADDRESS & LEGAL DESCRIPTION & CK DIGIT

14.002-1-5 044200 Address: 388 North Rd Town of: Freedom

School: Yorkshire/pioneer

NYS Tax & Finance School District Code: 240 - Rural res Roll Sect. 1

Parcel Acreage: 32.28

149,100

100.00

149,100

Account No. 0116

Bank Code

Estimated State Aid:

CNTY 21,300,484

TOWN 92,000

PROPERTY TAXPAYER'S BILL OF RIGHTS

The Total Assessed Value of this property is:

The Uniform Percentage of Value used to establish assessments in your municipality was: The assessor estimates the Full Market Value of this property as of July 1, 2015 was:

If you feel your assessment is too high, you have the right to seek a reduction in the future. For further information, please talk to your assessor or go to www.cattco.org/real_property. Please note that the period for filing complaints on the above assessment has passed.

For more information, call your assessor at 716/492-0961

Value Tax Purpose Full Value Estimate Value Exemption Exemption Tax Purpose Full Value Estimate Ag Dist 4,550 CO/TOWN/SCH 4,550

PROPERTY TAXE	<u>S</u>	m.4.1m. r.	% Change From	Taxable Assessed Value or Units	Rates per \$1000	70° A 4	
Taxing Purpose		Total Tax Levy	Prior Year		<u>or per Unit</u>	Tax Amount	
County Tax - 2017		54,596,538	2.2	144,550.00	12.854959	1,858.18	
Town Tax - 2017		486,474	0.5	144,550.00	4.152014	600.17	
Arcade Fire	TOTAL	45,669	-13.8	149,100.00	.542396	80.87	
If 65 or over, and this is your primary residence, you may be							
eligible for a Sr. Citiz	eligible for a Sr. Citizen exemption. You must apply by 3/1.						

MAY BE SUBJECT TO PAYMENT UNDER AG DIST LAW UNTIL 2020

Property description(s): 13 06 03

PENALTY SCHEDULE	renaity/interest	Amount	10tai Due	TOTA
Due By: 01/31/2017	0.00	2,539.22	2,539.22	TOTA
02/28/2017	25.39	2,539.22	2,564.61	
03/31/2017	50.78	2,539.22	2,590.00	
*****	30.70	2,337.22	2,570.00	

AL TAXES DUE

\$2,539.22

Apply For Third Party Notification By: 12/15/2017

CHECK BOX [] AND RETURN ENTIRE BILL FOR RECEIPT

Bill No. 000202 2017 TOWN & COUNTY TAXES 044200 RECEIVER'S STUB 14.002-1-5 Town of: Freedom Pay By: 01/31/2017 **Bank Code** 0.00 2,539,22 2,539,22 School: Yorkshire/pioneer 02/28/2017 25.39 2,539.22 2,564.61 Property Address: TOTAL TAXES DUE 388 North Rd 03/31/2017 50.78 2,539.22 2,590.00 \$2,539.22

Carolus Alan E Carolus Doris E 388 Freedom Rd Freedom, NY 14065



* For Fiscal Year 01/01/2017 to 12/31/2017

* Warrant Date 01/01/2017

Bill No. Sequence No.

000203 206

Page No. 1 of 1

MAKE CHECKS PAYABLE TO:

Freedom Tax Collector 1188 Eagle Street POB 89 Sandusky, NY 14133

716-492-0961 ext 1

TO PAY IN PERSON

1188 Eagle St Mon 9:00AM-1PM Wed noon-3PM (Jan only) Thurs 12-3PM (Jan only) & 6-8 Fri 9:00AM-1PM

Sat 9:00AM - Noon

Carpenter Marjorie 10638 Maple Grove Rd Freedom, NY 14065

SWIS S/B/L ADDRESS & LEGAL DESCRIPTION & CK DIGIT

14.003-1-22.2 044200

Address: 10638 Maple Grove Rd

Town of: Freedom

School: Yorkshire/pioneer

NYS Tax & Finance School District Code:

68,100

100.00

68,100

210 - 1 Family Res Roll Sect. 1 1.34

Parcel Acreage:

Account No.

Estimated State Aid:

Bank Code

CNTY 21,300,484

TOWN 92,000

PROPERTY TAXPAYER'S BILL OF RIGHTS

The Total Assessed Value of this property is:

For more information, call your assessor at 716/492-0961

The Uniform Percentage of Value used to establish assessments in your municipality was:

The assessor estimates the Full Market Value of this property as of July 1, 2015 was:

If you feel your assessment is too high, you have the right to seek a reduction in the future. For further information, please talk to your assessor or go to www.cattco.org/real_property. Please note that the period for filing complaints on the above assessment has passed.

Value Tax Purpose Full Value Estimate Value Tax Purpose Exemption Exemption Full Value Estimate Aged C/t 34,050 COUNTY 34,050 Aged C/t 34.050 TOWN 34,050

PROPERTY TAXE	E <u>S</u>		% Change From	Taxable Assessed Value or Units	Rates per \$1000		
Taxing Purpose		Total Tax Levy	Prior Year		or per Unit	Tax Amount	
County Tax - 2017		54,596,538	2.2	34,050.00	12.854959	437.71	
Town Tax - 2017		486,474	0.5	34,050.00	4.152014	141.38	
Arcade Fire	TOTAL	45,669	-13.8	68,100.00	.542396	36.94	
If 65 or over, and this is your primary residence, you may be							
eligible for a Sr. Citi	eligible for a Sr. Citizen exemption. You must apply by 3/1.						

Property description(s): 35 06 03

PENALTY SCHE	DULE <u>Penaity/Interes</u>	<u>Amount</u>	Total Due
Due By: 01/31/201	0.00	616.03	616.03
02/28/201	17 6.16	616.03	622.19
03/31/201	17 12.32	616.03	628.35

TOTAL TAXES DUE

\$616.03

Apply For Third Party Notification By: 12/15/2017

CHECK BOX [] AND RETURN ENTIRE BILL FOR RECEIPT

Bill No. 000203 2017 TOWN & COUNTY TAXES 044200 14.003-1-22.2 RECEIVER'S STUB Town of: Freedom Pay By: 01/31/2017 **Bank Code** 0.00 616.03 616.03 School: Yorkshire/pioneer 02/28/2017 6.16 616.03 622.19 Property Address: TOTAL TAXES DUE 10638 Maple Grove Rd 03/31/2017 12.32 628.35 616.03 \$616.03

Carpenter Marjorie 10638 Maple Grove Rd Freedom, NY 14065



* For Fiscal Year 01/01/2017 to 12/31/2017

* Warrant Date 01/01/2017

Bill No. Sequence No.

000204 207

Page No.

1 of 1

MAKE CHECKS PAYABLE TO:

Freedom Tax Collector 1188 Eagle Street POB 89 Sandusky, NY 14133

716-492-0961 ext 1

TO PAY IN PERSON

1188 Eagle St Mon 9:00AM-1PM Wed noon-3PM (Jan only) Thurs 12-3PM (Jan only) & 6-8 Fri 9:00AM-1PM

Sat 9:00AM - Noon

Carroll Bogusia 195 Holly St Buffalo, NY 14206

SWIS S/B/L ADDRESS & LEGAL DESCRIPTION & CK DIGIT

22.002-3-4.15 044200

Address: 1537 Maple Grove Rd

Town of: Freedom

School: Yorkshire/pioneer

NYS Tax & Finance School District Code:

12,700

100.00

12,700

312 - Vac w/imprv Roll Sect. 1 **Parcel Dimensions:**

Account No.

73.60 X 316.50

Bank Code

Estimated State Aid:

CNTY 21,300,484

TOWN 92,000

PROPERTY TAXPAYER'S BILL OF RIGHTS

The Total Assessed Value of this property is:

For more information, call your assessor at 716/492-0961

The Uniform Percentage of Value used to establish assessments in your municipality was:

The assessor estimates the Full Market Value of this property as of July 1, 2015 was: If you feel your assessment is too high, you have the right to seek a reduction in the future. For further information,

please talk to your assessor or go to www.cattco.org/real_property. Please note that the period for filing complaints on the above assessment has passed.

Value Tax Purpose Full Value Estimate Value Exemption Exemption Tax Purpose Full Value Estimate

PROPERTY TAXI Taxing Purpose	E <u>S</u>	Total Tax Levy	% Change From <u>Prior Year</u>	Taxable Assessed Value or Units	Rates per \$1000 or per Unit	Tax Amount	
County Tax - 2017		54,596,538	2.2	12,700.00	12.854959	163.26	
Town Tax - 2017		486,474	0.5	12,700.00	4.152014	52.73	
Famersville Fire	TOTAL	18,920	-6.8	12,700.00	.922197	11.71	
If 65 or over, and this is your primary residence, you may be							
eligible for a Sr. Citizen exemption. You must apply by 3/1							

Property description(s): 01/02 06 04

Penalty/Interest	<u>Amount</u>	Total Due
0.00	227.70	227.70
2.28	227.70	229.98
4.55	227.70	232.25
	0.00 2.28	0.00 227.70 2.28 227.70

TOTAL TAXES DUE

\$227.70

Apply For Third Party Notification By: 12/15/2017

CHECK BOX [] AND RETURN ENTIRE BILL FOR RECEIPT

Bill No. 000204 2017 TOWN & COUNTY TAXES 044200 22.002-3-4.15 RECEIVER'S STUB Freedom Town of: Pay By: 01/31/2017 **Bank Code** 0.00 227.70 227.70 School: Yorkshire/pioneer 02/28/2017 2.28 227.70 229.98 Property Address: 1537 Maple Grove Rd TOTAL TAXES DUE 03/31/2017 4.55 227.70 232.25 \$227.70

Carroll Bogusia 195 Holly St Buffalo, NY 14206



* For Fiscal Year 01/01/2017 to 12/31/2017

* Warrant Date 01/01/2017

Bill No. Sequence No.

Page No.

000205 208

1 of 1

MAKE CHECKS PAYABLE TO:

Freedom Tax Collector 1188 Eagle Street POB 89 Sandusky, NY 14133

716-492-0961 ext 1

TO PAY IN PERSON

1188 Eagle St Mon 9:00AM-1PM Wed noon-3PM (Jan only) Thurs 12-3PM (Jan only) & 6-8

Fri 9:00AM-1PM Sat 9:00AM - Noon

Caserta Joseph N 180 Crestwood Buffalo, NY 14216

SWIS S/B/L ADDRESS & LEGAL DESCRIPTION & CK DIGIT

6.004-1-16 044200

Address: 11755 Scotch/Blooming Hill Rd

Town of: Freedom

School: Yorkshire/pioneer

NYS Tax & Finance School District Code:

66,900

100.00

66,900

260 - Seasonal res Roll Sect. 1

Parcel Dimensions: 0132

152.00 X 304.00

Account No.

Bank Code

Estimated State Aid:

CNTY 21,300,484

TOWN 92,000

PROPERTY TAXPAYER'S BILL OF RIGHTS

The Total Assessed Value of this property is:

The Uniform Percentage of Value used to establish assessments in your municipality was:

The assessor estimates the Full Market Value of this property as of July 1, 2015 was:

If you feel your assessment is too high, you have the right to seek a reduction in the future. For further information, please talk to your assessor or go to www.cattco.org/real_property. Please note that the period for filing complaints

on the above assessment has passed.

Value Tax Purpose Full Value Estimate Value Exemption Exemption Tax Purpose Full Value Estimate

PROPERTY TAXE Taxing Purpose	<u>ES</u>	Total Tax Levy	% Change From <u>Prior Year</u>	Taxable Assessed Value or Units	Rates per \$1000 or per Unit	Tax Amount
County Tax - 2017		54,596,538	2.2	66,900.00	12.854959	860.00
Town Tax - 2017		486,474	0.5	66,900.00	4.152014	277.77
Arcade Fire	TOTAL	45,669	-13.8	66,900.00	.542396	36.29
If 65 or over, and this is your primary residence, you may be						
eligible for a Sr. Citizen exemption. You must apply by 3/1.						
For more informatio	For more information, call your assessor at 716/492-0961					

Property description(s): 07 06 03 Blooming Hill Sd Lot 11

PENALTY SCHEDULE	Penalty/Interest	Amount	Total Due
Due By: 01/31/2017	0.00	1,174.06	1,174.06
02/28/2017	11.74	1,174.06	1,185.80
03/31/2017	23.48	1,174.06	1,197.54

TOTAL TAXES DUE

\$1,174.06

Apply For Third Party Notification By: 12/15/2017

CHECK BOX [] AND RETURN ENTIRE BILL FOR RECEIPT

Bill No. 000205 2017 TOWN & COUNTY TAXES 044200 RECEIVER'S STUB 6.004-1-16 Freedom Town of: Pay By: 01/31/2017 **Bank Code** 0.00 1.174.06 1.174.06 School: Yorkshire/pioneer 02/28/2017 11.74 1,174.06 1,185.80 Property Address: 11755 Scotch/Blooming Hill Rd TOTAL TAXES DUE 03/31/2017 1,174.06 1,197.54 23.48 \$1,174.06

Caserta Joseph N 180 Crestwood Buffalo, NY 14216



* For Fiscal Year 01/01/2017 to 12/31/2017

* Warrant Date 01/01/2017

Bill No. Sequence No.

000206

Page No.

209 1 of 1

MAKE CHECKS PAYABLE TO:

Freedom Tax Collector 1188 Eagle Street POB 89 Sandusky, NY 14133

716-492-0961 ext 1

TO PAY IN PERSON

1188 Eagle St Mon 9:00AM-1PM Wed noon-3PM (Jan only) Thurs 12-3PM (Jan only) & 6-8 Fri 9:00AM-1PM

Sat 9:00AM - Noon

Casev Jeremiah F Casey Barbara E 11779 North Rd Freedom, NY 14065

SWIS S/B/L ADDRESS & LEGAL DESCRIPTION & CK DIGIT

6.004-1-43.6 044200 Address: 11779 North Rd Town of: Freedom

Yorkshire/pioneer School:

NYS Tax & Finance School District Code:

109,200

100.00

109,200

210 - 1 Family Res Roll Sect. 1

Parcel Acreage: 8.00 Account No.

Bank Code

Estimated State Aid:

CNTY 21,300,484

TOWN 92,000

PROPERTY TAXPAYER'S BILL OF RIGHTS

The Total Assessed Value of this property is:

For more information, call your assessor at 716/492-0961

The Uniform Percentage of Value used to establish assessments in your municipality was: The assessor estimates the Full Market Value of this property as of July 1, 2015 was:

If you feel your assessment is too high, you have the right to seek a reduction in the future. For further information, please talk to your assessor or go to www.cattco.org/real_property. Please note that the period for filing complaints on the above assessment has passed.

Value Tax Purpose Full Value Estimate Exemption Exemption Value Tax Purpose Full Value Estimate 40,000 CO/TOWN/SCH Vetdis Cts 40,000 Vetcom Cts 20,000 CO/TOWN/SCH 20,000

PROPERTY TAX	<u>ES</u>		% Change From	Taxable Assessed Value or Units	Rates per \$1000	
Taxing Purpose		Total Tax Levy	Prior Year		or per Unit	Tax Amount
County Tax - 2017		54,596,538	2.2	49,200.00	12.854959	632.46
Town Tax - 2017		486,474	0.5	49,200.00	4.152014	204.28
Arcade Fire	TOTAL	45,669	-13.8	109,200.00	.542396	59.23
If 65 or over, and this is your primary residence, you may be						
eligible for a Sr. Cit	tizen exemption.	You must apply by 3/1.				

Property description(s): 16 06 03

Total Due	T
895.97	T
904.93	
913.89	
	904.93

TOTAL TAXES DUE

\$895.97

Apply For Third Party Notification By: 12/15/2017

CHECK BOX [] AND RETURN ENTIRE BILL FOR RECEIPT

Bill No. 000206 2017 TOWN & COUNTY TAXES 044200 6.004-1-43.6 RECEIVER'S STUB Town of: Freedom Pay By: 01/31/2017 **Bank Code** 0.00 895.97 895.97 School: Yorkshire/pioneer 02/28/2017 8.96 895.97 904.93 Property Address: 11779 North Rd TOTAL TAXES DUE 03/31/2017 17.92 895.97 913.89 \$895.97

Casey Jeremiah F Casey Barbara E 11779 North Rd Freedom, NY 14065



* For Fiscal Year 01/01/2017 to 12/31/2017

* Warrant Date 01/01/2017

Bill No. Sequence No.

000207

Page No.

210 1 of 1

MAKE CHECKS PAYABLE TO:

Freedom Tax Collector 1188 Eagle Street POB 89 Sandusky, NY 14133

716-492-0961 ext 1

TO PAY IN PERSON

1188 Eagle St Mon 9:00AM-1PM Wed noon-3PM (Jan only) Thurs 12-3PM (Jan only) & 6-8 Fri 9:00AM-1PM

Sat 9:00AM - Noon

Casillo Jeffrey M Casillo Lynn M 797 W Hughes Rd Arcade, NY 14009

SWIS S/B/L ADDRESS & LEGAL DESCRIPTION & CK DIGIT

6.004-1-46.2 044200 Address: 797 Hughes Rd Town of: Freedom

School: Yorkshire/pioneer

NYS Tax & Finance School District Code:

210 - 1 Family Res Roll Sect. 1 Parcel Acreage: 3.64

89,500

100.00

89,500

Account No. 0748 **Bank Code** 017

Estimated State Aid:

CNTY 21,300,484

TOWN 92,000

PROPERTY TAXPAYER'S BILL OF RIGHTS

The Total Assessed Value of this property is:

The Uniform Percentage of Value used to establish assessments in your municipality was: The assessor estimates the Full Market Value of this property as of July 1, 2015 was:

If you feel your assessment is too high, you have the right to seek a reduction in the future. For further information, please talk to your assessor or go to www.cattco.org/real_property. Please note that the period for filing complaints on the above assessment has passed.

For more information, call your assessor at 716/492-0961

Value Tax Purpose Full Value Estimate Value Exemption Exemption Tax Purpose Full Value Estimate

PROPERTY TAXES Taxing Purpose		Total Tax Levy	% Change From <u>Prior Year</u>	Taxable Assessed Value or Units	Rates per \$1000 or per Unit	Tax Amount
County Tax - 2017		54,596,538	2.2	89,500.00	12.854959	1,150.52
Town Tax - 2017		486,474	0.5	89,500.00	4.152014	371.61
Arcade Fire	TOTAL	45,669	-13.8	89,500.00	.542396	48.54
If 65 or over, and this is your primary residence, you may be						
eligible for a Sr. Citizen exemption. You must apply by 3/1.						

Property description(s): 22 06 03

HEDULE PE	naity/interest	Amount	<u> 1 otal Due</u>
1/2017	0.00	1,570.67	1,570.67
8/2017	15.71	1,570.67	1,586.38
1/2017	31.41	1,570.67	1,602.08
	1/2017 8/2017 1/2017	1/2017 0.00 8/2017 15.71	1/2017 0.00 1,570.67 8/2017 15.71 1,570.67

TOTAL TAXES DUE

\$1,570.67

Apply For Third Party Notification By: 12/15/2017

CHECK BOX [] AND RETURN ENTIRE BILL FOR RECEIPT

Bill No. 000207 2017 TOWN & COUNTY TAXES 044200 6.004-1-46.2 RECEIVER'S STUB Town of: Freedom Pay By: 01/31/2017 Bank Code 017 0.00 1.570.67 1,570.67 School: Yorkshire/pioneer 02/28/2017 15.71 1,570.67 1,586.38 Property Address: 797 Hughes Rd TOTAL TAXES DUE 03/31/2017 31.41 1,570.67 1,602.08 \$1,570.67

Casillo Jeffrey M Casillo Lynn M 797 W Hughes Rd Arcade, NY 14009



* For Fiscal Year 01/01/2017 to 12/31/2017

* Warrant Date 01/01/2017

Bill No. Sequence No.

000208 211

Page No. 1 of 1

MAKE CHECKS PAYABLE TO:

Freedom Tax Collector

Sandusky, NY 14133

716-492-0961 ext 1

1188 Eagle Street POB 89

TO PAY IN PERSON 1188 Eagle St Mon 9:00AM-1PM

Wed noon-3PM (Jan only) Thurs 12-3PM (Jan only) & 6-8

Fri 9:00AM-1PM

Sat 9:00AM - Noon

Casillo Jeffrey M Casillo Lynn M 797 W Hughes Rd Arcade, NY 14009 SWIS S/B/L ADDRESS & LEGAL DESCRIPTION & CK DIGIT

6.004-1-46.5 044200 Address: Hughes Rd Town of: Freedom

School: Yorkshire/pioneer

NYS Tax & Finance School District Code:

314 - Rural vac<10 Roll Sect. 1

7.12

Parcel Acreage: Account No.

Bank Code

CNTY 21,300,484 **Estimated State Aid:** 17,800

100.00

17,800

TOWN 92,000

PROPERTY TAXPAYER'S BILL OF RIGHTS

The Total Assessed Value of this property is:

The Uniform Percentage of Value used to establish assessments in your municipality was:

The assessor estimates the Full Market Value of this property as of July 1, 2015 was:

If you feel your assessment is too high, you have the right to seek a reduction in the future. For further information, please talk to your assessor or go to www.cattco.org/real_property. Please note that the period for filing complaints on the above assessment has passed.

For more information, call your assessor at 716/492-0961

Value Tax Purpose Full Value Estimate Value Exemption Exemption Tax Purpose Full Value Estimate

PROPERTY TAXES <u>Taxing Purpose</u>		Total Tax Levy	% Change From <u>Prior Year</u>	Taxable Assessed Value or Units	Rates per \$1000 or per Unit	Tax Amount
County Tax - 2017		54,596,538	2.2	17,800.00	12.854959	228.82
Town Tax - 2017		486,474	0.5	17,800.00	4.152014	73.91
Arcade Fire	TOTAL	45,669	-13.8	17,800.00	.542396	9.65
If 65 or over, and this	is your prima	ry residence, you may be				
eligible for a Sr. Citizen exemption. You must apply by 3/1.						

Property description(s): 22 06 03

Penalty/Interest	<u>Amount</u>	Total Due
0.00	312.38	312.38
3.12	312.38	315.50
6.25	312.38	318.63
	0.00 3.12	0.00 312.38 3.12 312.38

TOTAL TAXES DUE

\$312.38

Apply For Third Party Notification By: 12/15/2017

CHECK BOX [] AND RETURN ENTIRE BILL FOR RECEIPT

Bill No. 000208 2017 TOWN & COUNTY TAXES 044200 6.004-1-46.5 RECEIVER'S STUB Town of: Freedom Pay By: 01/31/2017 **Bank Code** 0.00 312.38 312.38 School: Yorkshire/pioneer 02/28/2017 3.12 312.38 315.50 Property Address: TOTAL TAXES DUE Hughes Rd 03/31/2017 312.38 318.63 6.25 \$312.38

Casillo Jeffrey M Casillo Lynn M 797 W Hughes Rd Arcade, NY 14009



* For Fiscal Year 01/01/2017 to 12/31/2017

* Warrant Date 01/01/2017

Bill No. Sequence No.

000209 213

Page No.

1 of 1

MAKE CHECKS PAYABLE TO:

Freedom Tax Collector 1188 Eagle Street POB 89 Sandusky, NY 14133

716-492-0961 ext 1

TO PAY IN PERSON

1188 Eagle St Mon 9:00AM-1PM Wed noon-3PM (Jan only) Thurs 12-3PM (Jan only) & 6-8

Fri 9:00AM-1PM Sat 9:00AM - Noon

Cass Daniel & Peggy

PO Box 164 Sandusky, NY 14133 SWIS S/B/L ADDRESS & LEGAL DESCRIPTION & CK DIGIT

14.005-1-43 044200 Address: 1370 Eagle St Town of: Freedom

School: Yorkshire/pioneer

NYS Tax & Finance School District Code:

69,000

100.00

69,000

210 - 1 Family Res Roll Sect. 1 **Parcel Dimensions:** 140.00 X 179.00

Account No.

Bank Code

Estimated State Aid:

CNTY 21,300,484

TOWN 92,000

PROPERTY TAXPAYER'S BILL OF RIGHTS

The Total Assessed Value of this property is:

The Uniform Percentage of Value used to establish assessments in your municipality was: The assessor estimates the Full Market Value of this property as of July 1, 2015 was:

If you feel your assessment is too high, you have the right to seek a reduction in the future. For further information, please talk to your assessor or go to www.cattco.org/real_property. Please note that the period for filing complaints

on the above assessment has passed.

Value Tax Purpose Full Value Estimate Value Exemption Exemption Tax Purpose Full Value Estimate

PROPERTY TAXI Taxing Purpose	<u>ES</u>	Total Tax Levy	% Change From <u>Prior Year</u>	Taxable Assessed Value or Units	Rates per \$1000 or per Unit	Tax Amount
County Tax - 2017		54,596,538	2.2	69,000.00	12.854959	886.99
Town Tax - 2017		486,474	0.5	69,000.00	4.152014	286.49
Arcade Fire	TOTAL	45,669	-13.8	69,000.00	.542396	37.43
Light	TOTAL	2,500	0.0	69,000.00	.249813	17.24
If 65 or over, and this is your primary residence, you may be						
eligible for a Sr. Cit	izen exemption.	You must apply by 3/1.				

Property description(s): 38 06 03 L/p 962-726

For more information, call your assessor at 716/492-0961

PENALTY SCHEDULE	Penalty/Interest	<u>Amount</u>	Total Due
Due By: 01/31/2017	0.00	1,228.15	1,228.15
02/28/2017	12.28	1,228.15	1,240.43
03/31/2017	24.56	1,228.15	1,252.71

TOTAL TAXES DUE

\$1,228.15

Apply For Third Party Notification By: 12/15/2017

CHECK BOX [] AND RETURN ENTIRE BILL FOR RECEIPT

Bill No. 000209 2017 TOWN & COUNTY TAXES 044200 RECEIVER'S STUB 14.005-1-43 Freedom Town of: Pay By: 01/31/2017 **Bank Code** 0.00 1.228.15 1,228,15 School: Yorkshire/pioneer 02/28/2017 12.28 1,228.15 1,240.43 Property Address: 1370 Eagle St TOTAL TAXES DUE 03/31/2017 24.56 1,228.15 1,252.71 \$1,228.15

Cass Daniel & Peggy PO Box 164

Sandusky, NY 14133



* For Fiscal Year 01/01/2017 to 12/31/2017

* Warrant Date 01/01/2017

Bill No. Sequence No.

1.50

000210

Page No.

214 1 of 1

MAKE CHECKS PAYABLE TO:

Freedom Tax Collector 1188 Eagle Street POB 89 Sandusky, NY 14133

716-492-0961 ext 1

TO PAY IN PERSON

1188 Eagle St Mon 9:00AM-1PM Wed noon-3PM (Jan only) Thurs 12-3PM (Jan only) & 6-8

Fri 9:00AM-1PM Sat 9:00AM - Noon

Cavanaugh Martha E PO Box 848936

Pembroke Pines, FL 33084

SWIS S/B/L ADDRESS & LEGAL DESCRIPTION & CK DIGIT

044200 14.001-3-31.3

Address: 11272 Maple Grove Rd

Town of: Freedom

School: Yorkshire/pioneer

NYS Tax & Finance School District Code:

210 - 1 Family Res Roll Sect. 1

Parcel Acreage:

Account No.

Bank Code

CNTY 21,300,484 **Estimated State Aid:**

104,000

100.00

104,000

TOWN 92,000

PROPERTY TAXPAYER'S BILL OF RIGHTS

The Total Assessed Value of this property is:

The Uniform Percentage of Value used to establish assessments in your municipality was:

The assessor estimates the Full Market Value of this property as of July 1, 2015 was:

If you feel your assessment is too high, you have the right to seek a reduction in the future. For further information, please talk to your assessor or go to www.cattco.org/real_property. Please note that the period for filing complaints on the above assessment has passed.

Exemption	Value Tax Purpose	Full Value Estimate	Exemption	<u>Value</u> <u>Tax Purpose</u>	Full Value Estimate
------------------	-------------------	---------------------	------------------	---------------------------------	---------------------

PROPERTY TAX	ES		% Change From	Taxable Assessed Value or Units	Rates per \$1000	
Taxing Purpose		Total Tax Levy	Prior Year		<u>or per Unit</u>	Tax Amount
County Tax - 2017		54,596,538	2.2	104,000.00	12.854959	1,336.92
Town Tax - 2017		486,474	0.5	104,000.00	4.152014	431.81
School Relevy						1,545.78
Arcade Fire	TOTAL	45,669	-13.8	104,000.00	.542396	56.41
If 65 or over, and this is your primary residence, you may be						
eligible for a Sr. Citizen exemption. You must apply by 3/1.						
For more information	on, call your asso	essor at 716/492-0961				

Property description(s): 37 06 03

Penalty/Interest	Amount	Total Due	
0.00	3,370.92	3,370.92	
33.71	3,370.92	3,404.63	
67.42	3,370.92	3,438.34	
	0.00 33.71	0.00 3,370.92 33.71 3,370.92	

TOTAL TAXES DUE

\$3,370.92

Apply For Third Party Notification By: 12/15/2017

Yorkshire/pioneer

11272 Maple Grove Rd

CHECK BOX [] AND RETURN ENTIRE BILL FOR RECEIPT

2017 TOWN & COUNTY TAXES RECEIVER'S STUB Freedom

Pay By: 01/31/2017 02/28/2017

03/31/2017

0.00 3,370.92 33.71 3,370.92 67.42 3,370.92

3,404.63 3,438.34 Bill No. 000210 044200 14.001-3-31.3

3,370.92 Bank Code

TOTAL TAXES DUE

\$3,370.92

Cavanaugh Martha E PO Box 848936 Pembroke Pines, FL 33084

Town of:

School:

Property Address:



* For Fiscal Year 01/01/2017 to 12/31/2017

* Warrant Date 01/01/2017

Bill No. Sequence No. Page No.

000211 215

1 of 1

MAKE CHECKS PAYABLE TO:

Freedom Tax Collector 1188 Eagle Street POB 89 Sandusky, NY 14133

716-492-0961 ext 1

TO PAY IN PERSON

1188 Eagle St Mon 9:00AM-1PM Wed noon-3PM (Jan only) Thurs 12-3PM (Jan only) & 6-8 Fri 9:00AM-1PM

Sat 9:00AM - Noon

Celotto Michael 1139 Eagle St Arcade, NY 14009 SWIS S/B/L ADDRESS & LEGAL DESCRIPTION & CK DIGIT

14.001-2-14.2 044200 Address: 1139 Eagle St Town of: Freedom

School: Yorkshire/pioneer

NYS Tax & Finance School District Code: 210 - 1 Family Res Roll Sect. 1

Parcel Dimensions: 250.00 X 0.00

145,500

Account No.

Bank Code

Estimated State Aid:

CNTY 21,300,484

TOWN 92,000

PROPERTY TAXPAYER'S BILL OF RIGHTS

The Total Assessed Value of this property is:

The Uniform Percentage of Value used to establish assessments in your municipality was: 100.00 The assessor estimates the Full Market Value of this property as of July 1, 2015 was: 145,500

If you feel your assessment is too high, you have the right to seek a reduction in the future. For further information, please talk to your assessor or go to www.cattco.org/real_property. Please note that the period for filing complaints on the above assessment has passed.

For more information, call your assessor at 716/492-0961

Value Tax Purpose Full Value Estimate Value Exemption Exemption Tax Purpose Full Value Estimate

PROPERTY TAXE Taxing Purpose	E <u>S</u>	Total Tax Levy	% Change From <u>Prior Year</u>	Taxable Assessed Value or Units	Rates per \$1000 or per Unit	Tax Amount		
County Tax - 2017		54,596,538	2.2	145,500.00	12.854959	1,870.40		
Town Tax - 2017		486,474	0.5	145,500.00	4.152014	604.12		
School Relevy						1,724.34		
Arcade Fire	TOTAL	45,669	-13.8	145,500.00	.542396	78.92		
If 65 or over, and this is your primary residence, you may be								
eligible for a Sr. Citi	eligible for a Sr. Citizen exemption. You must apply by 3/1.							

Property description(s): 38 06 03

Penalty/Interest	<u>Amount</u>	Total Due
0.00	4,277.78	4,277.78
42.78	4,277.78	4,320.56
85.56	4,277.78	4,363.34
	0.00 42.78	0.00 4,277.78 42.78 4,277.78

TOTAL TAXES DUE

\$4,277.78

000211

Apply For Third Party Notification By: 12/15/2017

Freedom

Yorkshire/pioneer

1139 Eagle St

CHECK BOX [] AND RETURN ENTIRE BILL FOR RECEIPT

2017 TOWN & COUNTY TAXES RECEIVER'S STUB

Pay By: 01/31/2017 0.00 4.277.78 4,277,78 02/28/2017 42.78 4,277.78 4,320.56 03/31/2017 85.56 4,277.78 4,363.34

TOTAL TAXES DUE \$4,277.78

044200 14.001-2-14.2

Bill No.

Bank Code

Celotto Michael 1139 Eagle St Arcade, NY 14009

Property Address:

Town of:

School:



* For Fiscal Year 01/01/2017 to 12/31/2017

* Warrant Date 01/01/2017

Bill No. Sequence No.

000212 216

Page No.

1 of 1

MAKE CHECKS PAYABLE TO:

Freedom Tax Collector 1188 Eagle Street POB 89 Sandusky, NY 14133

716-492-0961 ext 1

TO PAY IN PERSON

1188 Eagle St Mon 9:00AM-1PM Wed noon-3PM (Jan only) Thurs 12-3PM (Jan only) & 6-8 Fri 9:00AM-1PM

Sat 9:00AM - Noon

SWIS S/B/L ADDRESS & LEGAL DESCRIPTION & CK DIGIT

14.005-2-27 044200 Address: 1419 Eagle St Town of: Freedom

School: Yorkshire/pioneer

NYS Tax & Finance School District Code:

92,800

100.00

92,800

210 - 1 Family Res Roll Sect. 1 **Parcel Dimensions:** 156.00 X 142.00

Account No.

Bank Code

Estimated State Aid:

CNTY 21,300,484

TOWN 92,000

PROPERTY TAXPAYER'S BILL OF RIGHTS

Chamberlain Garv

Chamberlain Jacklyn 1419 Eagle St

Sandusky, NY 14133

The Total Assessed Value of this property is:

PO Box 66

The Uniform Percentage of Value used to establish assessments in your municipality was: The assessor estimates the Full Market Value of this property as of July 1, 2015 was:

If you feel your assessment is too high, you have the right to seek a reduction in the future. For further information, please talk to your assessor or go to www.cattco.org/real_property. Please note that the period for filing complaints on the above assessment has passed.

For more information, call your assessor at 716/492-0961

Value Tax Purpose Full Value Estimate Value Exemption Exemption Tax Purpose Full Value Estimate

PROPERTY TAXI	<u>ES</u>		% Change From	Taxable Assessed Value or Units	Rates per \$1000	
Taxing Purpose		Total Tax Levy	Prior Year		or per Unit	Tax Amount
County Tax - 2017		54,596,538	2.2	92,800.00	12.854959	1,192.94
Town Tax - 2017		486,474	0.5	92,800.00	4.152014	385.31
Arcade Fire	TOTAL	45,669	-13.8	92,800.00	.542396	50.33
Light	TOTAL	2,500	0.0	92,800.00	.249813	23.18
If 65 or over, and this is your primary residence, you may be						
eligible for a Sr. Citizen exemption. You must apply by 3/1.						

Property description(s): 38 06 03

PENALTY SCHEDULE	Penaity/Interest	<u>Amount</u>	Total Due
Due By: 01/31/2017	0.00	1,651.76	1,651.76
02/28/2017	16.52	1,651.76	1,668.28
03/31/2017	33.04	1,651.76	1,684.80

TOTAL TAXES DUE

\$1,651.76

Apply For Third Party Notification By: 12/15/2017

CHECK BOX [] AND RETURN ENTIRE BILL FOR RECEIPT

Bill No. 000212 2017 TOWN & COUNTY TAXES 044200 RECEIVER'S STUB 14.005-2-27 Freedom Town of: Pay By: 01/31/2017 **Bank Code** 0.00 1.651.76 1.651.76 School: Yorkshire/pioneer 02/28/2017 16.52 1,651.76 1,668.28 Property Address: TOTAL TAXES DUE 1419 Eagle St 03/31/2017 33.04 1,651.76 1,684.80 \$1,651.76

Chamberlain Gary Chamberlain Jacklyn 1419 Eagle St PO Box 66 Sandusky, NY 14133



* For Fiscal Year 01/01/2017 to 12/31/2017

* Warrant Date 01/01/2017

Bill No. Sequence No.

000213 217

Page No.

1 of 1

MAKE CHECKS PAYABLE TO:

Freedom Tax Collector 1188 Eagle Street POB 89 Sandusky, NY 14133

716-492-0961 ext 1

TO PAY IN PERSON

1188 Eagle St Mon 9:00AM-1PM Wed noon-3PM (Jan only) Thurs 12-3PM (Jan only) & 6-8 Fri 9:00AM-1PM

Sat 9:00AM - Noon

Chanthanousone Bounkeuth Chanthanousone Viengkham 11848 Brown School House Rd Freedom, NY 14065

SWIS S/B/L ADDRESS & LEGAL DESCRIPTION & CK DIGIT

044200 6.003-1-33

11848 Brown School House Rd Address:

Town of: Freedom

Yorkshire/pioneer School:

NYS Tax & Finance School District Code:

210 - 1 Family Res Roll Sect. 1

Parcel Acreage: 6.41 Account No. 0146 **Bank Code** 017

CNTY 21,300,484 **Estimated State Aid:**

TOWN 92,000

PROPERTY TAXPAYER'S BILL OF RIGHTS The Total Assessed Value of this property is:

For more information, call your assessor at 716/492-0961

183,000 The Uniform Percentage of Value used to establish assessments in your municipality was: 100.00 The assessor estimates the Full Market Value of this property as of July 1, 2015 was: 183,000

If you feel your assessment is too high, you have the right to seek a reduction in the future. For further information, please talk to your assessor or go to www.cattco.org/real_property. Please note that the period for filing complaints on the above assessment has passed.

Value Tax Purpose Full Value Estimate Value Tax Purpose Full Value Estimate Exemption Exemption

PROPERTY TAX Taxing Purpose		Total Tax Levy	% Change From <u>Prior Year</u>	Taxable Assessed Value or Units	Rates per \$1000 or per Unit	Tax Amount
County Tax - 2017	7	54,596,538	2.2	183,000.00	12.854959	2,352.46
Town Tax - 2017		486,474	0.5	183,000.00	4.152014	759.82
Arcade Fire	TOTAL	45,669	-13.8	183,000.00	.542396	99.26
If 65 or over, and this is your primary residence, you may be						
eligible for a Sr. C	itizen exemption	You must apply by 3/1				

Property description(s): 08 06 04

PENALTY SCHEDULE	renaity/interest	Amount	1 otai Due
Due By: 01/31/2017	0.00	3,211.54	3,211.54
02/28/2017	32.12	3,211.54	3,243.66
03/31/2017	64.23	3,211.54	3,275.77

TOTAL TAXES DUE

\$3,211.54

Apply For Third Party Notification By: 12/15/2017

CHECK BOX [] AND RETURN ENTIRE BILL FOR RECEIPT

		2017 TOWN & (COUNTY TA	AXES		Bill No.	000213
Town of:	Freedom	RECEIVER'S	S STUB			044200	6.003-1-33
School:	Yorkshire/pioneer	Pay By: 01/31/2017	0.00	3,211.54	3,211.54	Bank Code	017
Property Address:	11848 Brown School House Rd	02/28/2017	32.12	3,211.54	3,243.66	TOTAL T	AXES DUE
1 7		03/31/2017	64.23	3,211.54	3,275.77		\$3,211.54

Chanthanousone Bounkeuth Chanthanousone Viengkham 11848 Brown School House Rd Freedom, NY 14065



* For Fiscal Year 01/01/2017 to 12/31/2017

* Warrant Date 01/01/2017

Bill No. Sequence No.

000214 218

Page No. 1 of 1

MAKE CHECKS PAYABLE TO:

Freedom Tax Collector 1188 Eagle Street POB 89 Sandusky, NY 14133

716-492-0961 ext 1

TO PAY IN PERSON

1188 Eagle St Mon 9:00AM-1PM Wed noon-3PM (Jan only) Thurs 12-3PM (Jan only) & 6-8

Fri 9:00AM-1PM Sat 9:00AM - Noon

Chase Charles R Chase Charles R III 55 Timber Brook Ln Penfield, NY 14526

SWIS S/B/L ADDRESS & LEGAL DESCRIPTION & CK DIGIT

6.004-1-15 044200

Address: 11767 Scotch/Blooming Hill Rd

Town of: Freedom

School: Yorkshire/pioneer

NYS Tax & Finance School District Code:

36,000

100.00

36,000

260 - Seasonal res Roll Sect. 1

1.11

Parcel Acreage:

Account No.

Bank Code

Estimated State Aid:

CNTY 21,300,484

TOWN 92,000

PROPERTY TAXPAYER'S BILL OF RIGHTS

The Total Assessed Value of this property is:

The Uniform Percentage of Value used to establish assessments in your municipality was: The assessor estimates the Full Market Value of this property as of July 1, 2015 was:

If you feel your assessment is too high, you have the right to seek a reduction in the future. For further information, please talk to your assessor or go to www.cattco.org/real_property. Please note that the period for filing complaints on the above assessment has passed.

Value Tax Purpose Full Value Estimate Value Exemption Exemption Tax Purpose Full Value Estimate

PROPERTY TAXE	E <u>S</u>		% Change From	Taxable Assessed Value or Units	Rates per \$1000		
Taxing Purpose		Total Tax Levy	Prior Year		or per Unit	Tax Amount	
County Tax - 2017		54,596,538	2.2	36,000.00	12.854959	462.78	
Town Tax - 2017		486,474	0.5	36,000.00	4.152014	149.47	
Arcade Fire	TOTAL	45,669	-13.8	36,000.00	.542396	19.53	
If 65 or over, and this is your primary residence, you may be							
eligible for a Sr. Citizen exemption. You must apply by 3/1.							
For more information	For more information, call your assessor at 716/492-0961						

Property description(s): 07 06 03 Blooming Hill Sub Div

PENALTY SCHEDULE	Penaity/Interest	<u>Amount</u>	Total Due
Due By: 01/31/2017	0.00	631.78	631.78
02/28/2017	6.32	631.78	638.10
03/31/2017	12.64	631.78	644.42

TOTAL TAXES DUE

\$631.78

Apply For Third Party Notification By: 12/15/2017

CHECK BOX [] AND RETURN ENTIRE BILL FOR RECEIPT

Bill No. 000214 2017 TOWN & COUNTY TAXES RECEIVER'S STUB 044200 6.004-1-15 Town of: Freedom Pay By: 01/31/2017 **Bank Code** 0.00 631.78 631.78 School: Yorkshire/pioneer 02/28/2017 6.32 631.78 638.10 Property Address: 11767 Scotch/Blooming Hill Rd TOTAL TAXES DUE 03/31/2017 644.42 12.64 631.78 \$631.78

Chase Charles R Chase Charles R III 55 Timber Brook Ln Penfield, NY 14526



* For Fiscal Year 01/01/2017 to 12/31/2017

* Warrant Date 01/01/2017

Bill No. Sequence No.

Page No.

000215

219 1 of 1

SWIS S/B/L ADDRESS & LEGAL DESCRIPTION & CK DIGIT

MAKE CHECKS PAYABLE TO:

Freedom Tax Collector 1188 Eagle Street POB 89 Sandusky, NY 14133

716-492-0961 ext 1

TO PAY IN PERSON

1188 Eagle St Mon 9:00AM-1PM Wed noon-3PM (Jan only) Thurs 12-3PM (Jan only) & 6-8 Fri 9:00AM-1PM

Sat 9:00AM - Noon

Chassin John N 11381 Nys Rte 98 Freedom, NY 14065

14.005-2-13 044200

Address: 11381 Rte 98 Town of: Freedom

School: Yorkshire/pioneer NYS Tax & Finance School District Code:

210 - 1 Family Res Roll Sect. 1 175.55 X 179.80

Parcel Dimensions:

94,800

100.00

94,800

Account No. 0213

Bank Code

Estimated State Aid:

CNTY 21,300,484

TOWN 92,000

PROPERTY TAXPAYER'S BILL OF RIGHTS

The Total Assessed Value of this property is:

The Uniform Percentage of Value used to establish assessments in your municipality was: The assessor estimates the Full Market Value of this property as of July 1, 2015 was:

If you feel your assessment is too high, you have the right to seek a reduction in the future. For further information, please talk to your assessor or go to www.cattco.org/real_property. Please note that the period for filing complaints

on the above assessment has passed.

For more information, call your assessor at 716/492-0961

Value Tax Purpose Full Value Estimate Value Exemption Exemption Tax Purpose Full Value Estimate

PROPERTY TAX	ES		% Change From	Taxable Assessed Value or Units	Rates per \$1000	
Taxing Purpose		Total Tax Levy	Prior Year	Tunusci i zisesseu Vuitue or einius	or per Unit	Tax Amount
County Tax - 2017		54,596,538	2.2	94,800.00	12.854959	1,218.65
Town Tax - 2017		486,474	0.5	94,800.00	4.152014	393.61
Arcade Fire	TOTAL	45,669	-13.8	94,800.00	.542396	51.42
Light	TOTAL	2,500	0.0	94,800.00	.249813	23.68
If 65 or over, and this is your primary residence, you may be						
eligible for a Sr. Citizen exemption. You must apply by 3/1.						

Property description(s): 38 06 03

PENALTY SCHEDULE	Penaity/Interest	<u>Amount</u>	Total Due
Due By: 01/31/2017	0.00	1,687.36	1,687.36
02/28/2017	16.87	1,687.36	1,704.23
03/31/2017	33.75	1,687.36	1,721.11

TOTAL TAXES DUE

\$1,687.36

Apply For Third Party Notification By: 12/15/2017



CHECK BOX [] AND RETURN ENTIRE BILL FOR RECEIPT

Bill No. 000215 2017 TOWN & COUNTY TAXES 044200 RECEIVER'S STUB 14.005-2-13 Town of: Freedom Pay By: 01/31/2017 **Bank Code** 0.00 1.687.36 1.687.36 School: Yorkshire/pioneer 02/28/2017 16.87 1,687.36 1,704.23 Property Address: 11381 Rte 98 TOTAL TAXES DUE 03/31/2017 1,687.36 1,721.11 33.75 \$1,687.36

Chassin John N 11381 Nys Rte 98 Freedom, NY 14065



* For Fiscal Year 01/01/2017 to 12/31/2017

* Warrant Date 01/01/2017

Bill No. Sequence No. Page No.

10.26

000216 220

1 of 1

MAKE CHECKS PAYABLE TO:

Sandusky, NY 14133

716-492-0961 ext 1

Freedom Tax Collector 1188 Eagle Street POB 89 TO PAY IN PERSON

1188 Eagle St Mon 9:00AM-1PM Wed noon-3PM (Jan only) Thurs 12-3PM (Jan only) & 6-8

Fri 9:00AM-1PM Sat 9:00AM - Noon

Cheney Developement LLC

10968 Rte. 98 Freedom, NY 14625 SWIS S/B/L ADDRESS & LEGAL DESCRIPTION & CK DIGIT

13.002-1-18.1 044200 Address: 1771 Cheney Rd

Town of: Freedom

School: Yorkshire/pioneer

NYS Tax & Finance School District Code:

130,000

100.00

130,000

240 - Rural res Roll Sect. 1

Parcel Acreage: Account No.

Bank Code

Estimated State Aid:

CNTY 21,300,484

TOWN 92,000

PROPERTY TAXPAYER'S BILL OF RIGHTS

The Total Assessed Value of this property is:

The Uniform Percentage of Value used to establish assessments in your municipality was: The assessor estimates the Full Market Value of this property as of July 1, 2015 was:

If you feel your assessment is too high, you have the right to seek a reduction in the future. For further information, please talk to your assessor or go to www.cattco.org/real_property. Please note that the period for filing complaints

on the above assessment has passed.

For more information, call your assessor at 716/492-0961

Value Tax Purpose Full Value Estimate Value Exemption Exemption Tax Purpose Full Value Estimate

PROPERTY TAXE	<u>S</u>		% Change From	Taxable Assessed Value or Units	Rates per \$1000	
Taxing Purpose		Total Tax Levy	Prior Year		or per Unit	Tax Amount
County Tax - 2017		54,596,538	2.2	130,000.00	12.854959	1,671.14
Town Tax - 2017		486,474	0.5	130,000.00	4.152014	539.76
Arcade Fire	TOTAL	45,669	-13.8	130,000.00	.542396	70.51
If 65 or over, and this is your primary residence, you may be						
eligible for a Sr. Citizen exemption. You must apply by 3/1.						

Property description(s): 14 06 04

PENALT	Y SCHEDULE	Penalty/Interest	<u>Amount</u>	Total Due
Due By:	01/31/2017	0.00	2,281.41	2,281.41
	02/28/2017	22.81	2,281.41	2,304.22
	03/31/2017	45.63	2,281.41	2,327.04
			, -	,

TOTAL TAXES DUE

\$2,281.41

Apply For Third Party Notification By: 12/15/2017

CHECK BOX [] AND RETURN ENTIRE BILL FOR RECEIPT

Bill No. 000216 2017 TOWN & COUNTY TAXES 044200 13.002-1-18.1 RECEIVER'S STUB Town of: Freedom Pay By: 01/31/2017 **Bank Code** 0.00 2,281,41 2,281,41 School: Yorkshire/pioneer 02/28/2017 22.81 2,281.41 2,304.22 Property Address: TOTAL TAXES DUE 1771 Cheney Rd 03/31/2017 45.63 2,281.41 2,327.04 \$2,281.41

Cheney Developement LLC 10968 Rte. 98

Freedom, NY 14625



* For Fiscal Year 01/01/2017 to 12/31/2017

* Warrant Date 01/01/2017

Bill No. Sequence No.

000217 221

Page No.

221 1 of 1

MAKE CHECKS PAYABLE TO:

Freedom Tax Collector 1188 Eagle Street POB 89 Sandusky, NY 14133

716-492-0961 ext 1

TO PAY IN PERSON

1188 Eagle St Mon 9:00AM-1PM Wed noon-3PM (Jan only) Thurs 12-3PM (Jan only) & 6-8 Fri 9:00AM-1PM

Sat 9:00AM - Noon

Cheney Development LLC 10968 Rte. 98 Freedom, NY 14625

SWIS S/B/L ADDRESS & LEGAL DESCRIPTION & CK DIGIT

044200 14.002-3-19 Address: 10968 Rte 98 **Town of:** Freedom

School: Yorkshire/pioneer

NYS Tax & Finance School District Code:

148,800

271 - Mfg housings Roll Sect. 1

1.47

Parcel Acreage:

Account No. 0725

Bank Code

Estimated State Aid:

CNTY 21,300,484

TOWN 92,000

PROPERTY TAXPAYER'S BILL OF RIGHTS

The Total Assessed Value of this property is:

The **Uniform Percentage of Value** used to establish assessments in your municipality was: 100.00

The assessor estimates the **Full Market Value** of this property **as of July 1, 2015 was:** 148,800

If you feel your assessment is too high, you have the right to seek a reduction in the future. For further information, please talk to your assessor or go to www.cattco.org/real_property. Please note that the period for filing complaints

on the above assessment has passed.

For more information, call your assessor at 716/492-0961

Exemption Value Tax Purpose Full Value Estimate **Exemption** Value Tax Purpose Full Value Estimate

PROPERTY TAX Taxing Purpose		Total Tax Levy	% Change From <u>Prior Year</u>	Taxable Assessed Value or Units	Rates per \$1000 or per Unit	Tax Amount
County Tax - 2017	7	54,596,538	2.2	148,800.00	12.854959	1,912.82
Town Tax - 2017		486,474	0.5	148,800.00	4.152014	617.82
Arcade Fire	TOTAL	45,669	-13.8	148,800.00	.542396	80.71
If 65 or over, and this is your primary residence, you may be						
eligible for a Sr. C	itizen exemption	You must apply by 3/1				

Property description(s): 21 06 03 Ff 248.00 Moore Rd Ff 225.00 Nys Rte 98

PENALTY SCHEDULE	Penalty/Interest	<u>Amount</u>	Total Due	TOTAL TAYER DIE
Due By: 01/31/2017	0.00	2,611.35	2,611.35	TOTAL TAXES DUE
02/28/2017	26.11	2,611.35	2,637.46	
03/31/2017	52.23	2,611.35	2,663.58	

\$2,611.35

Apply For Third Party Notification By: 12/15/2017

Taxes paid by _____CA CH

CHECK BOX [] AND RETURN ENTIRE BILL FOR RECEIPT

Bill No. 000217 2017 TOWN & COUNTY TAXES 044200 RECEIVER'S STUB 14.002-3-19 Town of: Freedom Pay By: 01/31/2017 **Bank Code** 0.00 2.611.35 2,611.35 School: Yorkshire/pioneer 02/28/2017 26.11 2,611.35 2,637.46 Property Address: 10968 Rte 98 TOTAL TAXES DUE 03/31/2017 52.23 2,611.35 2,663.58 \$2,611.35

Cheney Development LLC 10968 Rte. 98

Freedom, NY 14625

* For Fiscal Year 01/01/2017 to 12/31/2017

* Warrant Date 01/01/2017

Bill No. Sequence No.

000218 222

Page No.

1 of 1

MAKE CHECKS PAYABLE TO:

Freedom Tax Collector 1188 Eagle Street POB 89 Sandusky, NY 14133

716-492-0961 ext 1

TO PAY IN PERSON

Sat 9:00AM - Noon

1188 Eagle St Mon 9:00AM-1PM Wed noon-3PM (Jan only) Thurs 12-3PM (Jan only) & 6-8 Fri 9:00AM-1PM

Chmiel Robert A Chmiel Lorrie C 152 Hagerdon Rd Freedom, NY 14065

SWIS S/B/L ADDRESS & LEGAL DESCRIPTION & CK DIGIT

6.004-1-37.11 044200 Address: 152 Hagerdon Rd

Town of: Freedom

School: Yorkshire/pioneer

NYS Tax & Finance School District Code:

118,300

210 - 1 Family Res Roll Sect. 1 Parcel Acreage: 5.70

Account No. 1363 **Bank Code** 017

Estimated State Aid:

CNTY 21,300,484

TOWN 92,000

PROPERTY TAXPAYER'S BILL OF RIGHTS

The Total Assessed Value of this property is:

The Uniform Percentage of Value used to establish assessments in your municipality was: 100.00 The assessor estimates the Full Market Value of this property as of July 1, 2015 was: 118,300

If you feel your assessment is too high, you have the right to seek a reduction in the future. For further information, please talk to your assessor or go to www.cattco.org/real_property. Please note that the period for filing complaints on the above assessment has passed.

For more information, call your assessor at 716/492-0961

Value Tax Purpose Full Value Estimate Value Exemption Exemption Tax Purpose Full Value Estimate

PROPERTY TAX	<u>ES</u>		% Change From	Taxable Assessed Value or Units	Rates per \$1000	
Taxing Purpose		Total Tax Levy	Prior Year		or per Unit	Tax Amount
County Tax - 2017		54,596,538	2.2	118,300.00	12.854959	1,520.74
Town Tax - 2017		486,474	0.5	118,300.00	4.152014	491.18
Arcade Fire	TOTAL	45,669	-13.8	118,300.00	.542396	64.17
If 65 or over, and this is your primary residence, you may be						
eligible for a Sr. Cit	izen exemption	You must apply by 3/1.				

Property description(s): 06 06 03

PENALTY SCHEDULE	Penaity/Interest	<u>Amount</u>	Total Due
Due By: 01/31/2017	0.00	2,076.09	2,076.09
02/28/2017	20.76	2,076.09	2,096.85
03/31/2017	41.52	2,076.09	2,117.61

TOTAL TAXES DUE

\$2,076.09

Apply For Third Party Notification By: 12/15/2017

CHECK BOX [] AND RETURN ENTIRE BILL FOR RECEIPT

Bill No. 000218 2017 TOWN & COUNTY TAXES 044200 6.004-1-37.11 RECEIVER'S STUB Town of: Freedom Pay By: 01/31/2017 Bank Code 017 0.00 2,076.09 2.076.09 School: Yorkshire/pioneer 02/28/2017 20.76 2,076.09 2,096.85 Property Address: TOTAL TAXES DUE 152 Hagerdon Rd 03/31/2017 41.52 2,076.09 2,117.61 \$2,076.09

Chmiel Robert A Chmiel Lorrie C 152 Hagerdon Rd Freedom, NY 14065



* For Fiscal Year 01/01/2017 to 12/31/2017

* Warrant Date 01/01/2017

Bill No. Sequence No.

000219 223

Page No. 1 of 1

MAKE CHECKS PAYABLE TO:

Freedom Tax Collector 1188 Eagle Street POB 89 Sandusky, NY 14133

716-492-0961 ext 1

TO PAY IN PERSON

1188 Eagle St Mon 9:00AM-1PM Wed noon-3PM (Jan only) Thurs 12-3PM (Jan only) & 6-8 Fri 9:00AM-1PM

Sat 9:00AM - Noon

Chmiel Robert A Chmiel Lorrie C 152 Hagerdon Rd Freedom, NY 14065

SWIS S/B/L ADDRESS & LEGAL DESCRIPTION & CK DIGIT

6.004-1-37.16 044200 Address: Hagerdon Rd Town of: Freedom

School: Yorkshire/pioneer

NYS Tax & Finance School District Code:

16,000

100.00

16,000

314 - Rural vac<10 Roll Sect. 1

5.70

Parcel Acreage: Account No.

Bank Code

Estimated State Aid:

CNTY 21,300,484

TOWN 92,000

PROPERTY TAXPAYER'S BILL OF RIGHTS

The Total Assessed Value of this property is:

For more information, call your assessor at 716/492-0961

The Uniform Percentage of Value used to establish assessments in your municipality was: The assessor estimates the Full Market Value of this property as of July 1, 2015 was:

If you feel your assessment is too high, you have the right to seek a reduction in the future. For further information, please talk to your assessor or go to www.cattco.org/real_property. Please note that the period for filing complaints on the above assessment has passed.

Value Tax Purpose Full Value Estimate Value Exemption Exemption Tax Purpose Full Value Estimate

PROPERTY TAX Taxing Purpose	KES	Total Tax Levy	% Change From <u>Prior Year</u>	Taxable Assessed Value or Units	Rates per \$1000 or per Unit	Tax Amount	
County Tax - 2017	,	54,596,538	2.2	16,000.00	12.854959	205.68	
Town Tax - 2017		486,474	0.5	16,000.00	4.152014	66.43	
Arcade Fire	TOTAL	45,669	-13.8	16,000.00	.542396	8.68	
If 65 or over, and t	If 65 or over, and this is your primary residence, you may be						
eligible for a Sr. C	itizen exemption	You must apply by 3/1.					

Property description(s): 6 6 3

Penaity/Interest	Amount	<u> 1 otai Due</u>
0.00	280.79	280.79
2.81	280.79	283.60
5.62	280.79	286.41
	0.00 2.81	0.00 280.79 2.81 280.79

TOTAL TAXES DUE

\$280.79

Apply For Third Party Notification By: 12/15/2017

CHECK BOX [] AND RETURN ENTIRE BILL FOR RECEIPT

Bill No. 000219 2017 TOWN & COUNTY TAXES 044200 6.004-1-37.16 RECEIVER'S STUB Town of: Freedom Pay By: 01/31/2017 **Bank Code** 0.00 280.79 280.79 School: Yorkshire/pioneer 02/28/2017 2.81 280.79 283.60 Property Address: TOTAL TAXES DUE Hagerdon Rd 03/31/2017 280.79 286.41 5.62 \$280.79

Chmiel Robert A Chmiel Lorrie C 152 Hagerdon Rd Freedom, NY 14065



* For Fiscal Year 01/01/2017 to 12/31/2017

* Warrant Date 01/01/2017

Bill No. Sequence No.

000220 224

Page No.

1 of 1

MAKE CHECKS PAYABLE TO:

Freedom Tax Collector 1188 Eagle Street POB 89 Sandusky, NY 14133

716-492-0961 ext 1

TO PAY IN PERSON

1188 Eagle St Mon 9:00AM-1PM Wed noon-3PM (Jan only) Thurs 12-3PM (Jan only) & 6-8

Fri 9:00AM-1PM Sat 9:00AM - Noon

CHURCHILL MARK T.

11669 Rte 98 Freedom, NY 14065 SWIS S/B/L ADDRESS & LEGAL DESCRIPTION & CK DIGIT

6.003-2-9.3 044200 Address: 11669 Rte 98 Town of: Freedom

School: Yorkshire/pioneer

NYS Tax & Finance School District Code:

65,800

100.00

65,800

270 - Mfg housing Roll Sect. 1

Parcel Acreage:

Account No.

Bank Code

CNTY 21,300,484 **Estimated State Aid:**

24.35

TOWN 92,000

PROPERTY TAXPAYER'S BILL OF RIGHTS

The Total Assessed Value of this property is:

The Uniform Percentage of Value used to establish assessments in your municipality was: The assessor estimates the Full Market Value of this property as of July 1, 2015 was:

If you feel your assessment is too high, you have the right to seek a reduction in the future. For further information, please talk to your assessor or go to www.cattco.org/real_property. Please note that the period for filing complaints on the above assessment has passed.

Value Tax Purpose Exemption

For more information, call your assessor at 716/492-0961

Exemption	Value	Tax Purpose	Full Value Estimate	Exemption	Value	Tax Purpose	Full Value Estimate

PROPERTY TAXE Taxing Purpose	<u>S</u>	Total Tax Levy	% Change From <u>Prior Year</u>	Taxable Assessed Value or Units	Rates per \$1000 or per Unit	Tax Amount	
County Tax - 2017		54,596,538	2.2	65,800.00	12.854959	845.86	
Town Tax - 2017		486,474	0.5	65,800.00	4.152014	273.20	
School Relevy						978.00	
Arcade Fire	TOTAL	45,669	-13.8	65,800.00	.542396	35.69	
Light	TOTAL	2,500	0.0	65,800.00	.249813	16.44	
If 65 or over, and this is your primary residence, you may be							
eligible for a Sr. Citizen exemption. You must apply by 3/1.							

Property description(s): 07 06 04

PENALTY SCHEDULE	Penalty/Interest	<u>Amount</u>	Total Due
Due By: 01/31/2017	0.00	2,149.19	2,149.19
02/28/2017	21.49	2,149.19	2,170.68
03/31/2017	42.98	2,149.19	2,192.17

TOTAL TAXES DUE

\$2,149.19

Apply For Third Party Notification By: 12/15/2017

CHECK BOX [] AND RETURN ENTIRE BILL FOR RECEIPT

Bill No. 000220 2017 TOWN & COUNTY TAXES 044200 RECEIVER'S STUB 6.003-2-9.3 Town of: Freedom Pay By: 01/31/2017 **Bank Code** 0.00 2,149,19 2.149.19 School: Yorkshire/pioneer 02/28/2017 21.49 2,149.19 2,170.68 Property Address: 11669 Rte 98 TOTAL TAXES DUE 03/31/2017 42.98 2,149.19 2,192.17 \$2,149.19

CHURCHILL MARK T. 11669 Rte 98

Freedom, NY 14065



* For Fiscal Year 01/01/2017 to 12/31/2017

* Warrant Date 01/01/2017

Bill No. Sequence No.

000221 225

Page No. 1 of 1

MAKE CHECKS PAYABLE TO:

Freedom Tax Collector 1188 Eagle Street POB 89 Sandusky, NY 14133

716-492-0961 ext 1

TO PAY IN PERSON

1188 Eagle St Mon 9:00AM-1PM Wed noon-3PM (Jan only) Thurs 12-3PM (Jan only) & 6-8

Fri 9:00AM-1PM Sat 9:00AM - Noon

CHURCHILL MARK T.

11669 Rte 98 Freedom, NY 14065 SWIS S/B/L ADDRESS & LEGAL DESCRIPTION & CK DIGIT

6.003-2-9.4 044200 Address: 11663 Rte 98 Town of: Freedom

Yorkshire/pioneer School:

NYS Tax & Finance School District Code:

11.600

100.00

11.600

312 - Vac w/imprv Roll Sect. 1 **Parcel Dimensions:** 114.10 X 204.40

Account No.

Bank Code

Estimated State Aid:

CNTY 21,300,484

TOWN 92,000

PROPERTY TAXPAYER'S BILL OF RIGHTS

The Total Assessed Value of this property is:

The Uniform Percentage of Value used to establish assessments in your municipality was: The assessor estimates the Full Market Value of this property as of July 1, 2015 was:

If you feel your assessment is too high, you have the right to seek a reduction in the future. For further information, please talk to your assessor or go to www.cattco.org/real_property. Please note that the period for filing complaints

on the above assessment has passed.

For more information, call your assessor at 716/492-0961

Exemption	Value	Tax Purpose	Full Value Estimate	Exemption	Value	Tax Purpose	Full Value Estimate
Exchiption	v aruc	Tux Turpose	I dii value Estillate	Excliption	v aruc	Tax Turpose	Tull value Estillate

PROPERTY TAXE	<u>S</u>		% Change From	Taxable Assessed Value or Units	Rates per \$1000			
Taxing Purpose		Total Tax Levy	Prior Year		or per Unit	Tax Amount		
County Tax - 2017		54,596,538	2.2	11,600.00	12.854959	149.12		
Town Tax - 2017		486,474	0.5	11,600.00	4.152014	48.16		
School Relevy						172.41		
Arcade Fire	TOTAL	45,669	-13.8	11,600.00	.542396	6.29		
Light	TOTAL	2,500	0.0	11,600.00	.249813	2.90		
If 65 or over, and this is your primary residence, you may be								
eligible for a Sr. Citiz	eligible for a Sr. Citizen exemption. You must apply by 3/1.							

Property description(s): 07 06 04

PENALTY SCHEDULE	Penaity/Interest	<u>Amount</u>	Total Due
Due By: 01/31/2017	0.00	378.88	378.88
02/28/2017	3.79	378.88	382.67
03/31/2017	7.58	378.88	386.46

TOTAL TAXES DUE

\$378.88

Apply For Third Party Notification By: 12/15/2017

CHECK BOX [] AND RETURN ENTIRE BILL FOR RECEIPT

Bill No. 000221 2017 TOWN & COUNTY TAXES 044200 RECEIVER'S STUB 6.003-2-9.4 Freedom Town of: Pay By: 01/31/2017 **Bank Code** 0.00 378.88 378.88 School: Yorkshire/pioneer 02/28/2017 3.79 378.88 382.67 Property Address: 11663 Rte 98 TOTAL TAXES DUE 03/31/2017 7.58 378.88 386.46 \$378.88

CHURCHILL MARK T. 11669 Rte 98

Freedom, NY 14065



* For Fiscal Year 01/01/2017 to 12/31/2017

* Warrant Date 01/01/2017

Bill No. Sequence No.

000222 226

Page No. 1 of 1

MAKE CHECKS PAYABLE TO:

Freedom Tax Collector 1188 Eagle Street POB 89 Sandusky, NY 14133

716-492-0961 ext 1

TO PAY IN PERSON

Sat 9:00AM - Noon

1188 Eagle St Mon 9:00AM-1PM Wed noon-3PM (Jan only) Thurs 12-3PM (Jan only) & 6-8 Fri 9:00AM-1PM

Cielencki Kevin 116 Cunard Rd Buffalo, NY 14216

SWIS S/B/L ADDRESS & LEGAL DESCRIPTION & CK DIGIT

044200 14.004-1-18.1

Address: East County Line Rd

Town of: Freedom **School:** Cuba-Rush Cent

NYS Tax & Finance School District Code:

21.300

100.00

21.300

322 - Rural vac>10 **Roll Sect.** 1

19.78

Parcel Acreage:

Account No. 0513

Estimated State Aid:

Bank Code

CNTY 21,300,484

TOWN 92,000

PROPERTY TAXPAYER'S BILL OF RIGHTS

The Total Assessed Value of this property is:

The **Uniform Percentage of Value** used to establish assessments in your municipality was: The assessor estimates the **Full Market Value** of this property **as of July 1, 2015 was:**

If you feel your assessment is too high, you have the right to seek a reduction in the future. For further information, please talk to your assessor or go to www.cattco.org/real_property. Please note that the period for filing complaints on the above assessment has passed.

Exemption Value Tax Purpose Full Value Estimate Exemption Value Tax Purpose Full Value Estimate

PROPERTY TAXI	E <u>S</u>		% Change From	Taxable Assessed Value or Units	Rates per \$1000			
Taxing Purpose		Total Tax Levy	Prior Year	Tunusci i zisesseu Vuitue or einius	or per Unit	Tax Amount		
County Tax - 2017		54,596,538	2.2	21,300.00	12.854959	273.81		
Town Tax - 2017		486,474	0.5	21,300.00	4.152014	88.44		
Arcade Fire	TOTAL	45,669	-13.8	21,300.00	.542396	11.55		
If 65 or over, and th	If 65 or over, and this is your primary residence, you may be							
eligible for a Sr. Citizen exemption. You must apply by 3/1.								
For more information	on, call your asso	essor at 716/492-0961						

Property description(s): 03 06 03 Ff 390.00

Penalty/Interest	<u>Amount</u>	Total Due
0.00	373.80	373.80
3.74	373.80	377.54
7.48	373.80	381.28
	0.00 3.74	0.00 373.80 3.74 373.80

TOTAL TAXES DUE

\$373.80

Apply For Third Party Notification By: 12/15/2017

Taxes paid by _____CA CF

CHECK BOX [] AND RETURN ENTIRE BILL FOR RECEIPT

Bill No. 000222 2017 TOWN & COUNTY TAXES 044200 14.004-1-18.1 RECEIVER'S STUB Freedom Town of: Pay By: 01/31/2017 **Bank Code** 0.00 373.80 373.80 School: Cuba-Rush Cent 02/28/2017 3.74 373.80 377.54 Property Address: TOTAL TAXES DUE East County Line Rd 03/31/2017 7.48 373.80 381.28 \$373.80

Cielencki Kevin 116 Cunard Rd Buffalo, NY 14216



* For Fiscal Year 01/01/2017 to 12/31/2017

* Warrant Date 01/01/2017

Bill No. Sequence No.

000223 227

Page No. 1 of 1

MAKE CHECKS PAYABLE TO:

Freedom Tax Collector 1188 Eagle Street POB 89 Sandusky, NY 14133

716-492-0961 ext 1

TO PAY IN PERSON

Sat 9:00AM - Noon

1188 Eagle St Mon 9:00AM-1PM Wed noon-3PM (Jan only) Thurs 12-3PM (Jan only) & 6-8 Fri 9:00AM-1PM

Cielencki Kevin 116 Cunard Rd Buffalo, NY 14216 SWIS S/B/L ADDRESS & LEGAL DESCRIPTION & CK DIGIT

14.004-1-18.16 044200

Address: East County Line Rd

Town of: Freedom

School: Yorkshire/pioneer

NYS Tax & Finance School District Code:

312 - Vac w/imprv Roll Sect. 1

Parcel Acreage: Account No.

37.40

Bank Code

Estimated State Aid:

CNTY 21,300,484

TOWN 92,000

PROPERTY TAXPAYER'S BILL OF RIGHTS

The Total Assessed Value of this property is:

The Uniform Percentage of Value used to establish assessments in your municipality was:

The assessor estimates the Full Market Value of this property as of July 1, 2015 was:

If you feel your assessment is too high, you have the right to seek a reduction in the future. For further information, please talk to your assessor or go to www.cattco.org/real_property. Please note that the period for filing complaints

on the above assessment has passed.

For more information, call your assessor at 716/492-0961

Value Tax Purpose Full Value Estimate Exemption

Exemption

Value Tax Purpose

44,700

100.00

44,700

Full Value Estimate

PROPERTY TAX Taxing Purpose	<u>ES</u>	Total Tax Levy	% Change From <u>Prior Year</u>	Taxable Assessed Value or Units	Rates per \$1000 or per Unit	Tax Amount
County Tax - 2017		54,596,538	2.2	44,700.00	12.854959	574.62
Town Tax - 2017		486,474	0.5	44,700.00	4.152014	185.60
Arcade Fire	TOTAL	45,669	-13.8	44,700.00	.542396	24.25
If 65 or over, and this is your primary residence, you may be eligible for a Sr. Citizen exemption. You must apply by 3/1.						

PENALTY SCHEDULE	Penalty/Interest	Amount	Total Due	
Due By: 01/31/2017	0.00	784.47	784.47	
02/28/2017	7.84	784.47	792.31	
03/31/2017	15.69	784.47	800.16	

TOTAL TAXES DUE

\$784.47

Freedom

Yorkshire/pioneer

East County Line Rd

CHECK BOX [] AND RETURN ENTIRE BILL FOR RECEIPT

2017 TOWN & COUNTY TAXES

RECEIVER'S STUB Pay By: 01/31/2017

02/28/2017

03/31/2017

0.00 784.47 7.84 784.47 15.69 784.47

784.47 792.31 800.16

Bill No. 000223 044200 14.004-1-18.16

Bank Code

TOTAL TAXES DUE \$784.47

Cielencki Kevin 116 Cunard Rd Buffalo, NY 14216

Town of:

School:

Property Address:



Apply For Third Party Notification By: 12/15/2017

* For Fiscal Year 01/01/2017 to 12/31/2017

* Warrant Date 01/01/2017

Bill No. Sequence No. Page No.

000224 228

1 of 1

MAKE CHECKS PAYABLE TO:

Freedom Tax Collector 1188 Eagle Street POB 89 Sandusky, NY 14133

716-492-0961 ext 1

TO PAY IN PERSON

1188 Eagle St Mon 9:00AM-1PM Wed noon-3PM (Jan only) Thurs 12-3PM (Jan only) & 6-8

Fri 9:00AM-1PM Sat 9:00AM - Noon

Cielencki Kevin J 116 Cunard Rd Buffalo, NY 14216 SWIS S/B/L ADDRESS & LEGAL DESCRIPTION & CK DIGIT

044200 23.002-1-17 Address: Town Line Rd Town of: Freedom Cuba-Rush Cent School:

NYS Tax & Finance School District Code:

41,500

100.00

41,500

322 - Rural vac>10 Roll Sect. 1

52.08

Parcel Acreage: Account No.

Bank Code

Estimated State Aid:

CNTY 21,300,484

TOWN 92,000

PROPERTY TAXPAYER'S BILL OF RIGHTS

The Total Assessed Value of this property is:

The Uniform Percentage of Value used to establish assessments in your municipality was:

The assessor estimates the Full Market Value of this property as of July 1, 2015 was:

If you feel your assessment is too high, you have the right to seek a reduction in the future. For further information, please talk to your assessor or go to www.cattco.org/real_property. Please note that the period for filing complaints on the above assessment has passed.

Value Tax Purpose Full Value Estimate Value Exemption Exemption Tax Purpose Full Value Estimate

PROPERTY TAXES		% Change From	Taxable Assessed Value or Units	Rates per \$1000		
Taxing Purpose	Total Tax Levy	Prior Year		or per Unit	Tax Amount	
County Tax - 2017	54,596,538	2.2	41,500.00	12.854959	533.48	
Town Tax - 2017	486,474	0.5	41,500.00	4.152014	172.31	
Arcade Fire TOTAL	45,669	-13.8	41,500.00	.542396	22.51	
If 65 or over, and this is your primary residence, you may be						
eligible for a Sr. Citizen exemption. You must apply by 3/1.						
For more information, call your as	ssessor at 716/492-0961					

PENALTY SCHEDULE	Penalty/Interest	Amount	Total Due	TOTAL TAVES DIE	\$728.30
Due By: 01/31/2017	0.00	728.30	728.30	TOTAL TAXES DUE	\$720.30
02/28/2017	7.28	728.30	735.58		
03/31/2017	14 57	728 30	742 87		

Apply For Third Party Notification By: 12/15/2017

CHECK BOX [] AND RETURN ENTIRE BILL FOR RECEIPT

Bill No. 000224 2017 TOWN & COUNTY TAXES 044200 RECEIVER'S STUB 23.002-1-17 Freedom Town of: Pay By: 01/31/2017 **Bank Code** 0.00 728.30 728.30 School: Cuba-Rush Cent 02/28/2017 7.28 728.30 735.58 Property Address: Town Line Rd TOTAL TAXES DUE 03/31/2017 14.57 728.30 742.87 \$728.30

Cielencki Kevin J 116 Cunard Rd Buffalo, NY 14216



* For Fiscal Year 01/01/2017 to 12/31/2017

* Warrant Date 01/01/2017

Bill No. Sequence No.

000225 229

Page No. 1 of

229 1 of 1

MAKE CHECKS PAYABLE TO:

Freedom Tax Collector 1188 Eagle Street POB 89 Sandusky, NY 14133

716-492-0961 ext 1

TO PAY IN PERSON

1188 Eagle St Mon 9:00AM-1PM Wed noon-3PM (Jan only) Thurs 12-3PM (Jan only) & 6-8 Fri 9:00AM-1PM

Fri 9:00AM-1PM Sat 9:00AM - Noon

Ciesielski Robert M Ciesielski Jane 53 Chatham Ave Apt 1 Buffalo, NY 14216

SWIS S/B/L ADDRESS & LEGAL DESCRIPTION & CK DIGIT

044200 6.004-1-31

Address: Scotch/Blooming Hill Rd

Town of: Freedom

School: Yorkshire/pioneer

NYS Tax & Finance School District Code:

2,000

2,000

100.00

314 - Rural vac<10 **Roll Sect.** 1 **Parcel Dimensions:** 195.00 X 225.00

Account No. 0255

Bank Code

Estimated State Aid:

CNTY 21,300,484

TOWN 92,000

PROPERTY TAXPAYER'S BILL OF RIGHTS

The Total Assessed Value of this property is:

The Uniform Percentage of Value used to establish assessments in your municipality was:

The assessor estimates the Full Market Value of this property as of July 1, 2015 was:

If you feel your assessment is too high, you have the right to seek a reduction in the future. For further information, please talk to your assessor or go to www.cattco.org/real_property. Please note that the period for filing complaints on the above assessment has passed.

Exemption Value Tax Purpose Full Value Estimate Exemption Value Tax Purpose Full Value Estimate

PROPERTY TAXI	E <u>S</u>		% Change From	Taxable Assessed Value or Units	Rates per \$1000			
Taxing Purpose		Total Tax Levy	Prior Year	Tunuse Tassessed Value of Chills	or per Unit	Tax Amount		
County Tax - 2017		54,596,538	2.2	2,000.00	12.854959	25.71		
Town Tax - 2017		486,474	0.5	2,000.00	4.152014	8.30		
Arcade Fire	TOTAL	45,669	-13.8	2,000.00	.542396	1.08		
If 65 or over, and th	If 65 or over, and this is your primary residence, you may be							
eligible for a Sr. Citizen exemption. You must apply by 3/1.								
For more information	on, call your asso	essor at 716/492-0961						

Property description(s): 07 06 03 Blooming Hill Sd Lot 7

PENALT	Y SCHEDULE	Penalty/Interest	Amount	Total Due
Due By:	01/31/2017	0.00	35.09	35.09
	02/28/2017	0.35	35.09	35.44
	03/31/2017	0.70	35.09	35.79

TOTAL TAXES DUE

\$35.09

Apply For Third Party Notification By: 12/15/2017

Taxes paid by _____CA CH

CHECK BOX [] AND RETURN ENTIRE BILL FOR RECEIPT

Bill No. 000225 2017 TOWN & COUNTY TAXES RECEIVER'S STUB 044200 6.004-1-31 Freedom Town of: Pay By: 01/31/2017 **Bank Code** 0.00 35.09 35.09 School: Yorkshire/pioneer 02/28/2017 0.35 35.09 35.44 Property Address: Scotch/Blooming Hill Rd TOTAL TAXES DUE 03/31/2017 0.70 35.09 35.79 \$35.09

Ciesielski Robert M Ciesielski Jane 53 Chatham Ave Apt 1 Buffalo, NY 14216



* For Fiscal Year 01/01/2017 to 12/31/2017

* Warrant Date 01/01/2017

Bill No. Sequence No.

000226 230

Page No.

230 1 of 1

MAKE CHECKS PAYABLE TO:

Freedom Tax Collector 1188 Eagle Street POB 89 Sandusky, NY 14133

716-492-0961 ext 1

TO PAY IN PERSON

Sat 9:00AM - Noon

1188 Eagle St Mon 9:00AM-1PM Wed noon-3PM (Jan only) Thurs 12-3PM (Jan only) & 6-8 Fri 9:00AM-1PM

Ciraola Danielle Ciraolo Joseph 62 Freedom Rd Freedom, NY 14065

SWIS S/B/L ADDRESS & LEGAL DESCRIPTION & CK DIGIT

044200 14.002-2-7.6 Address: 62 Freedom Rd **Town of:** Freedom

School: Yorkshire/pioneer

NYS Tax & Finance School District Code:

270 - Mfg housing Roll Sect. 1
Parcel Acreage: 5.00

Parcel Acreage: Account No. 1364

Bank Code

Estimated State Aid:

CNTY 21,300,484

TOWN 92,000

PROPERTY TAXPAYER'S BILL OF RIGHTS
The Total Assessed Value of this property is:

For more information, call your assessor at 716/492-0961

The Total Assessed Value of this property is:

25,500
The Uniform Percentage of Value used to establish assessments in your municipality was:

100.00
The assessor estimates the Full Market Value of this property as of July 1, 2015 was:

25,500

If you feel your assessment is too high, you have the right to seek a reduction in the future. For further information, please talk to your assessor or go to www.cattco.org/real_property. Please note that the period for filing complaints on the above assessment has passed.

<u>Exemption</u> <u>Value</u> <u>Tax Purpose</u> <u>Full Value Estimate</u> <u>Exemption</u> <u>Value</u> <u>Tax Purpose</u> <u>Full Value Estimate</u>

PROPERTY TAX	<u>ES</u>		% Change From	Taxable Assessed Value or Units	Rates per \$1000	
Taxing Purpose		Total Tax Levy	Prior Year		or per Unit	Tax Amount
County Tax - 2017		54,596,538	2.2	25,500.00	12.854959	327.80
Town Tax - 2017		486,474	0.5	25,500.00	4.152014	105.88
School Relevy						379.02
Arcade Fire	TOTAL	45,669	-13.8	25,500.00	.542396	13.83
If 65 or over, and this is your primary residence, you may be						
eligible for a Sr. Ci	tizen exemption.	You must apply by 3/1.				

Property description(s): 05 06 03

PENALTY SCHEDULE	renaity/interest	Amount	Total Due
Due By: 01/31/2017	0.00	826.53	826.53
02/28/2017	8.27	826.53	834.80
03/31/2017	16.53	826.53	843.06

TOTAL TAXES DUE

\$826.53

Apply For Third Party Notification By: 12/15/2017

Taxes paid by _____CA CH

CHECK BOX [] AND RETURN ENTIRE BILL FOR RECEIPT

Bill No. 2017 TOWN & COUNTY TAXES 000226 044200 14.002-2-7.6 RECEIVER'S STUB Town of: Freedom Pay By: 01/31/2017 **Bank Code** 0.00 826.53 826.53 School: Yorkshire/pioneer 02/28/2017 8.27 826.53 834.80 Property Address: 62 Freedom Rd TOTAL TAXES DUE 03/31/2017 826.53 843.06 16.53 \$826.53

Ciraola Danielle Ciraolo Joseph 62 Freedom Rd Freedom, NY 14065



* For Fiscal Year 01/01/2017 to 12/31/2017

* Warrant Date 01/01/2017

Bill No. Sequence No.

000227 231 1 of 1

Page No.

MAKE CHECKS PAYABLE TO:

Freedom Tax Collector 1188 Eagle Street POB 89 Sandusky, NY 14133

716-492-0961 ext 1

TO PAY IN PERSON
1188 Eagle St Mon 9:00AM-1PM

Wed noon-3PM (Jan only) Thurs 12-3PM (Jan only) & 6-8

Fri 9:00AM-1PM Sat 9:00AM - Noon

Ciszak Patricia Ann 1861 Cheeseman Hill Rd Delevan, NY 14042

SWIS S/B/L ADDRESS & LEGAL DESCRIPTION & CK DIGIT

044200 22.002-3-3.2

Address: 1861 Cheeseman Hill Rd

Town of: Freedom

School: Yorkshire/pioneer

NYS Tax & Finance School District Code:

50,000

100.00

50,000

210 - 1 Family Res **Roll Sect.** 1 **Parcel Dimensions:** 121.00 X 372.00

Account No. 1465

Estimated State Aid:

Bank Code

CNTY 21,300,484

TOWN 92,000

PROPERTY TAXPAYER'S BILL OF RIGHTS

The Total Assessed Value of this property is:

For more information, call your assessor at 716/492-0961

The Uniform Percentage of Value used to establish assessments in your municipality was:

The assessor estimates the Full Market Value of this property as of July 1, 2015 was:

If you feel your assessment is too high, you have the right to seek a reduction in the future. For further information, please talk to your assessor or go to www.cattco.org/real_property. Please note that the period for filing complaints on the above assessment has passed.

Exemption Value Tax Purpose Full Value Estimate **Exemption** Value Tax Purpose Full Value Estimate

PROPERTY TAXE	E <u>S</u>		% Change From	Taxable Assessed Value or Units	Rates per \$1000		
Taxing Purpose		Total Tax Levy	Prior Year	Tunuse Tablessed Value of Chills	or per Unit	Tax Amount	
County Tax - 2017		54,596,538	2.2	50,000.00	12.854959	642.75	
Town Tax - 2017		486,474	0.5	50,000.00	4.152014	207.60	
Delevan Fire	TOTAL	10,000	0.0	50,000.00	.422232	21.11	
If 65 or over, and this is your primary residence, you may be							
eligible for a Sr. Citizen exemption. You must apply by 3/1.							

Property description(s): 10 06 04

PENALTY SCH	IEDULE <u>Penai</u>	ty/interest	<u>Amount</u>	Total Due
Due By: 01/31/2	2017	0.00	871.46	871.46
02/28/2	2017	8.71	871.46	880.17
03/31/2	2017	17.43	871.46	888.89

TOTAL TAXES DUE

\$871.46

Apply For Third Party Notification By: 12/15/2017

Taxes paid by _____CA CH

CHECK BOX [] AND RETURN ENTIRE BILL FOR RECEIPT

Bill No. 000227 2017 TOWN & COUNTY TAXES 044200 22.002-3-3.2 RECEIVER'S STUB Town of: Freedom Pay By: 01/31/2017 **Bank Code** 0.00 871.46 871.46 School: Yorkshire/pioneer 02/28/2017 8.71 871.46 880.17 Property Address: TOTAL TAXES DUE 1861 Cheeseman Hill Rd 03/31/2017 871.46 888.89 17.43 \$871.46

Ciszak Patricia Ann 1861 Cheeseman Hill Rd Delevan, NY 14042



* For Fiscal Year 01/01/2017 to 12/31/2017

* Warrant Date 01/01/2017

Bill No. Sequence No.

000228

232

Page No. 1 of 1

MAKE CHECKS PAYABLE TO:

Freedom Tax Collector 1188 Eagle Street POB 89 Sandusky, NY 14133

716-492-0961 ext 1

TO PAY IN PERSON

1188 Eagle St Mon 9:00AM-1PM Wed noon-3PM (Jan only) Thurs 12-3PM (Jan only) & 6-8 Fri 9:00AM-1PM

Sat 9:00AM - Noon

Ciszek James Ciszek Ramona 643 Plymouth St Buffalo, NY 14213

SWIS S/B/L ADDRESS & LEGAL DESCRIPTION & CK DIGIT

6.004-1-32 044200

Address: Scotch/Blooming Hill Rd

Town of: Freedom

School: Yorkshire/pioneer

NYS Tax & Finance School District Code:

260 - Seasonal res Roll Sect. 1 Parcel Acreage: 1.00

Account No. 0212

Bank Code

CNTY 21,300,484 **Estimated State Aid:** 55,700

100.00

55,700

TOWN 92,000

PROPERTY TAXPAYER'S BILL OF RIGHTS

The Total Assessed Value of this property is:

The Uniform Percentage of Value used to establish assessments in your municipality was:

The assessor estimates the Full Market Value of this property as of July 1, 2015 was:

If you feel your assessment is too high, you have the right to seek a reduction in the future. For further information, please talk to your assessor or go to www.cattco.org/real_property. Please note that the period for filing complaints on the above assessment has passed.

Value Tax Purpose Full Value Estimate Value Exemption Exemption Tax Purpose Full Value Estimate

PROPERTY TAXE	E <u>S</u>		% Change From	Taxable Assessed Value or Units	Rates per \$1000	
Taxing Purpose		Total Tax Levy	Prior Year		or per Unit	Tax Amount
County Tax - 2017		54,596,538	2.2	55,700.00	12.854959	716.02
Town Tax - 2017		486,474	0.5	55,700.00	4.152014	231.27
Arcade Fire	TOTAL	45,669	-13.8	55,700.00	.542396	30.21
If 65 or over, and this is your primary residence, you may be						
eligible for a Sr. Citi	izen exemption.	You must apply by 3/1.				

Property description(s): 07 06 03 Blooming Hill Sd Lot-6

For more information, call your assessor at 716/492-0961

PENALTY SCHEDULE	renaity/interest	Amount	Total Due
Due By: 01/31/2017	0.00	977.50	977.50
02/28/2017	9.78	977.50	987.28
03/31/2017	19.55	977.50	997.05

TOTAL TAXES DUE

\$977.50

Apply For Third Party Notification By: 12/15/2017

CHECK BOX [] AND RETURN ENTIRE BILL FOR RECEIPT

Bill No. 000228 2017 TOWN & COUNTY TAXES RECEIVER'S STUB 044200 6.004-1-32 Freedom Town of: Pay By: 01/31/2017 **Bank Code** 0.00 977.50 977.50 School: Yorkshire/pioneer 02/28/2017 9.78 977.50 987.28 Property Address: Scotch/Blooming Hill Rd TOTAL TAXES DUE 03/31/2017 19.55 977.50 997.05 \$977.50

Ciszek James Ciszek Ramona 643 Plymouth St Buffalo, NY 14213



* For Fiscal Year 01/01/2017 to 12/31/2017

* Warrant Date 01/01/2017

Bill No. Sequence No.

000229 234

Page No. 1 of 1

MAKE CHECKS PAYABLE TO:

Freedom Tax Collector 1188 Eagle Street POB 89 Sandusky, NY 14133

TO PAY IN PERSON

1188 Eagle St Mon 9:00AM-1PM Wed noon-3PM (Jan only) Thurs 12-3PM (Jan only) & 6-8 Fri 9:00AM-1PM

716-492-0961 ext 1

Sat 9:00AM - Noon

CITIFINANCIAL COMPANY

1809 Central Park Yonkers, NY 10701

SWIS S/B/L ADDRESS & LEGAL DESCRIPTION & CK DIGIT

14.003-1-3.13 044200

Address: 10923 Maple Grove Rd

Town of: Freedom

School: Yorkshire/pioneer

NYS Tax & Finance School District Code:

115,100

100.00

115,100

210 - 1 Family Res Roll Sect. 1

Parcel Acreage: 2.65 Account No.

Bank Code

CNTY 21,300,484

TOWN 92,000

Estimated State Aid:

PROPERTY TAXPAYER'S BILL OF RIGHTS

The Total Assessed Value of this property is:

The Uniform Percentage of Value used to establish assessments in your municipality was:

The assessor estimates the Full Market Value of this property as of July 1, 2015 was:

If you feel your assessment is too high, you have the right to seek a reduction in the future. For further information, please talk to your assessor or go to www.cattco.org/real_property. Please note that the period for filing complaints on the above assessment has passed.

Value Tax Purpose Full Value Estimate Value Exemption Exemption Tax Purpose Full Value Estimate

PROPERTY TAXE	E <u>S</u>		% Change From	Taxable Assessed Value or Units	Rates per \$1000		
Taxing Purpose		Total Tax Levy	Prior Year		or per Unit	Tax Amount	
County Tax - 2017		54,596,538	2.2	115,100.00	12.854959	1,479.61	
Town Tax - 2017		486,474	0.5	115,100.00	4.152014	477.90	
Arcade Fire	TOTAL	45,669	-13.8	115,100.00	.542396	62.43	
If 65 or over, and thi	If 65 or over, and this is your primary residence, you may be						
eligible for a Sr. Citizen exemption. You must apply by 3/1.							
For more information	n, call your asse	ssor at 716/492-0961					

PENALTY SCHEDULE	Penalty/Interest	<u>Amount</u>	Total Due
Due By: 01/31/2017	0.00	2,019.94	2,019.94
02/28/2017	20.20	2,019.94	2,040.14
03/31/2017	40.40	2,019.94	2,060.34

TOTAL TAXES DUE

\$2,019.94

CHECK BOX [] AND RETURN ENTIRE BILL FOR RECEIPT

2017 TOWN & COUNTY TAXES

RECEIVER'S STUB Pay By: 01/31/2017

02/28/2017

03/31/2017

0.00 2.019.94 20.20 2,019.94 2,019.94 40.40

2.019.94 2,040.14

2,060.34

000229 044200 14.003-1-3.13

Bank Code

Bill No.

TOTAL TAXES DUE

\$2,019.94

CITIFINANCIAL COMPANY

Freedom

Yorkshire/pioneer

10923 Maple Grove Rd

1809 Central Park Yonkers, NY 10701

Town of:

School:

Property Address:



Apply For Third Party Notification By: 12/15/2017

* For Fiscal Year 01/01/2017 to 12/31/2017

* Warrant Date 01/01/2017

Bill No. Sequence No.

Page No.

000230 235

235 1 of 1

MAKE CHECKS PAYABLE TO:

Freedom Tax Collector 1188 Eagle Street POB 89 Sandusky, NY 14133

716-492-0961 ext 1

TO PAY IN PERSON

Sat 9:00AM - Noon

1188 Eagle St Mon 9:00AM-1PM Wed noon-3PM (Jan only) Thurs 12-3PM (Jan only) & 6-8 Fri 9:00AM-1PM

SWIS S/B/L ADDRESS & LEGAL DESCRIPTION & CK DIGIT

044200 6.004-1-4.22 Address: 445 Bray Rd Freedom

School: Yorkshire/pioneer

NYS Tax & Finance School District Code:

210 - 1 Family Res Roll Sect. 1
Parcel Acreage: 1.95

Parcel Acreage: Account No. 1260

Bank Code

Estimated State Aid: CNTY 21,300,484

101.800

100.00

101,800

TOWN 92,000

PROPERTY TAXPAYER'S BILL OF RIGHTS

Clark Brian T

Clark Sheryl L 445 Bray Rd

Arcade, NY 14009

The Total Assessed Value of this property is:

For more information, call your assessor at 716/492-0961

The **Uniform Percentage of Value** used to establish assessments in your municipality was: The assessor estimates the **Full Market Value** of this property **as of July 1, 2015 was:**

If you feel your assessment is too high, you have the right to seek a reduction in the future. For further information, please talk to your assessor or go to www.cattco.org/real_property. Please note that the period for filing complaints on the above assessment has passed.

Exemption Value Tax Purpose Full Value Estimate Exemption Value Tax Purpose Full Value Estimate

PROPERTY TAX Taxing Purpose	<u>ES</u>	Total Tax Levy	% Change From <u>Prior Year</u>	Taxable Assessed Value or Units	Rates per \$1000 or per Unit	Tax Amount			
County Tax - 2017		54,596,538	2.2	101,800.00	12.854959	1,308.63			
Town Tax - 2017		486,474	0.5	101,800.00	4.152014	422.68			
School Relevy						1,074.82			
Arcade Fire	TOTAL	45,669	-13.8	101,800.00	.542396	55.22			
If 65 or over, and this is your primary residence, you may be									
eligible for a Sr. Ci	eligible for a Sr. Citizen exemption. You must apply by 3/1.								

Property description(s): 16 06 03

PENALTY SCHEDULE	Penaity/Interest	<u>Amount</u>	Total Due
Due By: 01/31/2017	0.00	2,861.35	2,861.35
02/28/2017	28.61	2,861.35	2,889.96
03/31/2017	57.23	2,861.35	2,918.58

TOTAL TAXES DUE

\$2,861.35

Apply For Third Party Notification By: 12/15/2017

Taxes paid by _____CA CH

CHECK BOX [] AND RETURN ENTIRE BILL FOR RECEIPT

Bill No. 000230 2017 TOWN & COUNTY TAXES 044200 6.004-1-4.22 RECEIVER'S STUB Freedom Town of: Pay By: 01/31/2017 **Bank Code** 0.00 2.861.35 2.861.35 School: Yorkshire/pioneer 02/28/2017 28.61 2,861.35 2,889.96 Property Address: TOTAL TAXES DUE 445 Bray Rd 03/31/2017 57.23 2,861.35 2,918.58 \$2,861.35

Clark Brian T Clark Sheryl L 445 Bray Rd Arcade, NY 14009



* For Fiscal Year 01/01/2017 to 12/31/2017

* Warrant Date 01/01/2017

Bill No. Sequence No.

000231 236

Page No.

1 of 1

MAKE CHECKS PAYABLE TO:

716-492-0961 ext 1

Sandusky, NY 14133

Freedom Tax Collector

1188 Eagle Street POB 89

TO PAY IN PERSON

1188 Eagle St Mon 9:00AM-1PM Wed noon-3PM (Jan only) Thurs 12-3PM (Jan only) & 6-8 Fri 9:00AM-1PM

Clark James 11437 Nys Rte 98 Freedom, NY 14065

SWIS S/B/L ADDRESS & LEGAL DESCRIPTION & CK DIGIT

14.001-1-14 044200 Address: 11437 Rte 98 Town of: Freedom

School: Yorkshire/pioneer

NYS Tax & Finance School District Code:

143,100

100.00

143,100

240 - Rural res Roll Sect. 1

Parcel Acreage: 40.63 Account No. 0439 **Bank Code** 017

Estimated State Aid:

CNTY 21,300,484

TOWN 92,000

PROPERTY TAXPAYER'S BILL OF RIGHTS

For more information, call your assessor at 716/492-0961

The Total Assessed Value of this property is: The Uniform Percentage of Value used to establish assessments in your municipality was: The assessor estimates the Full Market Value of this property as of July 1, 2015 was:

Sat 9:00AM - Noon

If you feel your assessment is too high, you have the right to seek a reduction in the future. For further information, please talk to your assessor or go to www.cattco.org/real_property. Please note that the period for filing complaints on the above assessment has passed.

Value Tax Purpose Full Value Estimate Value Exemption Exemption Tax Purpose Full Value Estimate

PROPERTY TAX	KES		% Change From	Taxable Assessed Value or Units	Rates per \$1000				
Taxing Purpose		Total Tax Levy	Prior Year		or per Unit	Tax Amount			
County Tax - 2017		54,596,538	2.2	143,100.00	12.854959	1,839.54			
Town Tax - 2017		486,474	0.5	143,100.00	4.152014	594.15			
Arcade Fire	TOTAL	45,669	-13.8	143,100.00	.542396	77.62			
Light	TOTAL	2,500	0.0	143,100.00	.249813	35.75			
If 65 or over, and this is your primary residence, you may be									
eligible for a Sr. Ci	eligible for a Sr. Citizen exemption. You must apply by 3/1.								

Property description(s): 06/38 06 03

PENALTY SCHEDULE	Penalty/Interest	Amount	Total Due	TOTAL TAVECDUE
Due By: 01/31/2017	0.00	2,547.06	2,547.06	TOTAL TAXES DUE
02/28/2017	25.47	2,547.06	2,572.53	
03/31/2017	50.94	2,547.06	2,598.00	

\$2,547.06

Apply For Third Party Notification By: 12/15/2017

CHECK BOX [] AND RETURN ENTIRE BILL FOR RECEIPT

Bill No. 000231 2017 TOWN & COUNTY TAXES 044200 14.001-1-14 RECEIVER'S STUB Town of: Freedom Pay By: 01/31/2017 Bank Code 017 0.00 2,547.06 2,547.06 School: Yorkshire/pioneer 02/28/2017 25.47 2,547.06 2,572.53 Property Address: 11437 Rte 98 TOTAL TAXES DUE 03/31/2017 50.94 2,547.06 2,598.00 \$2,547.06

Clark James 11437 Nys Rte 98 Freedom, NY 14065



* For Fiscal Year 01/01/2017 to 12/31/2017

* Warrant Date 01/01/2017

Bill No. Sequence No.

9.10

000232 237

Page No. 237

MAKE CHECKS PAYABLE TO:

Freedom Tax Collector 1188 Eagle Street POB 89 Sandusky, NY 14133

716-492-0961 ext 1

TO PAY IN PERSON

Sat 9:00AM - Noon

1188 Eagle St Mon 9:00AM-1PM Wed noon-3PM (Jan only) Thurs 12-3PM (Jan only) & 6-8 Fri 9:00AM-1PM

Clark Ryan M Clark Megan A. 2908 S Willow Brk Plant City, FL 33566

SWIS S/B/L ADDRESS & LEGAL DESCRIPTION & CK DIGIT

044200 13.004-1-6.1

Address: 1850 Edmunds Rd

Town of: Freedom

School: Yorkshire/pioneer

NYS Tax & Finance School District Code:

30,600

270 - Mfg housing Roll Sect. 1

Parcel Acreage:

Account No. 0378

Bank Code

Estimated State Aid:

CNTY 21,300,484

TOWN 92,000

PROPERTY TAXPAYER'S BILL OF RIGHTS

The Total Assessed Value of this property is:

The **Uniform Percentage of Value** used to establish assessments in your municipality was: 100.00

The assessor estimates the **Full Market Value** of this property **as of July 1, 2015 was:** 30,600

If you feel your assessment is too high, you have the right to seek a reduction in the future. For further information, please talk to your assessor or go to www.cattco.org/real_property. Please note that the period for filing complaints

on the above assessment has passed.

Exemption	Value	Tax Purpose	Full Value Estimate	Exemption	Value	Tax Purpose	Full Value Estimate
------------------	-------	-------------	---------------------	------------------	-------	-------------	---------------------

PROPERTY TAXE	<u>S</u>		% Change From	Taxable Assessed Value or Units	Rates per \$1000	
Taxing Purpose		Total Tax Levy	Prior Year		or per Unit	Tax Amount
County Tax - 2017		54,596,538	2.2	30,600.00	12.854959	393.36
Town Tax - 2017		486,474	0.5	30,600.00	4.152014	127.05
School Relevy						454.81
Arcade Fire	TOTAL	45,669	-13.8	30,600.00	.542396	16.60
If 65 or over, and this is your primary residence, you may be						
eligible for a Sr. Citiz	zen exemption.	You must apply by 3/1.				
For more information	, call your asses	ssor at 716/492-0961				

Property description(s): 12/13 06 04

Penaity/Interest	<u>Amount</u>	<u> 1 otai Due</u>
0.00	991.82	991.82
9.92	991.82	1,001.74
19.84	991.82	1,011.66
	9.92	0.00 991.82 9.92 991.82

TOTAL TAXES DUE

\$991.82

Apply For Third Party Notification By: 12/15/2017

Taxes paid by _____CA CH

CHECK BOX [] AND RETURN ENTIRE BILL FOR RECEIPT

Bill No. 000232 2017 TOWN & COUNTY TAXES 044200 13.004-1-6.1 RECEIVER'S STUB Town of: Freedom 991.82 Bank Code Pay By: 01/31/2017 0.00 991.82 School: Yorkshire/pioneer 02/28/2017 9.92 991.82 1,001.74 Property Address: 1850 Edmunds Rd TOTAL TAXES DUE 991.82 03/31/2017 19.84 1,011.66 \$991.82

Clark Ryan M Clark Megan A. 2908 S Willow Brk Plant City, FL 33566



* For Fiscal Year 01/01/2017 to 12/31/2017

* Warrant Date 01/01/2017

Bill No. Sequence No.

000233

Page No.

238 1 of 1

MAKE CHECKS PAYABLE TO:

Freedom Tax Collector 1188 Eagle Street POB 89 Sandusky, NY 14133

716-492-0961 ext 1

TO PAY IN PERSON 1188 Eagle St Mon 9:00AM-1PM Wed noon-3PM (Jan only) Thurs 12-3PM (Jan only) & 6-8

Fri 9:00AM-1PM Sat 9:00AM - Noon

Clement Guy 50 Mapleview Dr

Cheektowaga, NY 14225

SWIS S/B/L ADDRESS & LEGAL DESCRIPTION & CK DIGIT

23.002-1-1.1 044200

Address: 10379 Osmun Rd

Town of: Freedom

School: Yorkshire/pioneer

NYS Tax & Finance School District Code:

240 - Rural res Roll Sect. 1

Parcel Acreage: 60.50

Account No. 0312

Bank Code

CNTY 21,300,484 **Estimated State Aid:** 190,800

100.00

190,800

TOWN 92,000

PROPERTY TAXPAYER'S BILL OF RIGHTS

The Total Assessed Value of this property is:

The Uniform Percentage of Value used to establish assessments in your municipality was:

The assessor estimates the Full Market Value of this property as of July 1, 2015 was:

If you feel your assessment is too high, you have the right to seek a reduction in the future. For further information, please talk to your assessor or go to www.cattco.org/real_property. Please note that the period for filing complaints on the above assessment has passed.

Value Tax Purpose Full Value Estimate Value Exemption Exemption Tax Purpose Full Value Estimate

PROPERTY TAXES	<u>s</u>		% Change From	Taxable Assessed Value or Units	Rates per \$1000	
Taxing Purpose		Total Tax Levy	Prior Year		or per Unit	Tax Amount
County Tax - 2017		54,596,538	2.2	190,800.00	12.854959	2,452.73
Town Tax - 2017		486,474	0.5	190,800.00	4.152014	792.20
Famersville Fire	TOTAL	18,920	-6.8	190,800.00	.922197	175.96
If 65 or over, and this is your primary residence, you may be						
eligible for a Sr. Citizen exemption. You must apply by 3/1.						
For more information	, call your ass	sessor at 716/492-0961				

Property description(s): 18 06 03

Penaity/Interest	Amount	<u> 1 otal Due</u>
0.00	3,420.89	3,420.89
34.21	3,420.89	3,455.10
68.42	3,420.89	3,489.31
	0.00 34.21	0.00 3,420.89 34.21 3,420.89

TOTAL TAXES DUE

68.42

\$3,420.89

000233

\$3,420.89

Apply For Third Party Notification By: 12/15/2017

3,489.31

CHECK BOX [] AND RETURN ENTIRE BILL FOR RECEIPT

Bill No. 2017 TOWN & COUNTY TAXES 044200 23.002-1-1.1 RECEIVER'S STUB Town of: Freedom **Bank Code** Pay By: 01/31/2017 0.00 3,420.89 3,420.89 School: Yorkshire/pioneer 02/28/2017 34.21 3,420.89 3,455.10 Property Address: 10379 Osmun Rd TOTAL TAXES DUE

03/31/2017

Clement Guy 50 Mapleview Dr Cheektowaga, NY 14225



3,420.89

* For Fiscal Year 01/01/2017 to 12/31/2017

* Warrant Date 01/01/2017

Bill No. Sequence No.

000234 239

Page No. 1 of 1

MAKE CHECKS PAYABLE TO:

Freedom Tax Collector 1188 Eagle Street POB 89 Sandusky, NY 14133

716-492-0961 ext 1

TO PAY IN PERSON

1188 Eagle St Mon 9:00AM-1PM Wed noon-3PM (Jan only) Thurs 12-3PM (Jan only) & 6-8

Fri 9:00AM-1PM Sat 9:00AM - Noon

Cleveland Daniel J Cleveland Lisa A 1297 Peggy Ln Manning, SC 29102

SWIS S/B/L ADDRESS & LEGAL DESCRIPTION & CK DIGIT

5.004-1-27.2 044200

11580 Brown School House Rd Address:

Town of: Freedom

School: Yorkshire/pioneer

NYS Tax & Finance School District Code:

33,000

100.00

270 - Mfg housing Roll Sect. 1 **Parcel Dimensions:** 70.00 X 220.00

Account No.

Estimated State Aid:

Bank Code

CNTY 21,300,484

TOWN 92,000

PROPERTY TAXPAYER'S BILL OF RIGHTS

The Total Assessed Value of this property is:

The Uniform Percentage of Value used to establish assessments in your municipality was:

The assessor estimates the Full Market Value of this property as of July 1, 2015 was:

33,000 If you feel your assessment is too high, you have the right to seek a reduction in the future. For further information, please talk to your assessor or go to www.cattco.org/real_property. Please note that the period for filing complaints

on the above assessment has passed.

Value Tax Purpose Full Value Estimate Value Exemption Exemption Tax Purpose Full Value Estimate

PROPERTY TAXE Taxing Purpose	<u>ES</u>	Total Tax Levy	% Change From <u>Prior Year</u>	Taxable Assessed Value or Units	Rates per \$1000 or per Unit	Tax Amount
County Tax - 2017		54,596,538	2.2	33,000.00	12.854959	424.21
Town Tax - 2017		486,474	0.5	33,000.00	4.152014	137.02
Arcade Fire	TOTAL	45,669	-13.8	33,000.00	.542396	17.90
If 65 or over, and this is your primary residence, you may be						
eligible for a Sr. Citizen exemption. You must apply by 3/1.						
For more informatio	n, call your asse	essor at 716/492-0961				

Property description(s): 15 06 04

PENALTY SCHEDULE	Penalty/Interest	Amount	Total Due	
Due By: 01/31/2017	0.00	579.13	579.13	
02/28/2017	5.79	579.13	584.92	
03/31/2017	11.58	579.13	590.71	

TOTAL TAXES DUE

\$579.13

Apply For Third Party Notification By: 12/15/2017

CHECK BOX [] AND RETURN ENTIRE BILL FOR RECEIPT

Bill No. 000234 2017 TOWN & COUNTY TAXES 044200 5.004-1-27.2 RECEIVER'S STUB Freedom Town of: Pay By: 01/31/2017 **Bank Code** 0.00 579.13 579.13 School: Yorkshire/pioneer 02/28/2017 5.79 579.13 584.92 Property Address: 11580 Brown School House Rd TOTAL TAXES DUE 03/31/2017 11.58 579.13 590.71 \$579.13

Cleveland Daniel J Cleveland Lisa A 1297 Peggy Ln Manning, SC 29102



* For Fiscal Year 01/01/2017 to 12/31/2017

* Warrant Date 01/01/2017

Bill No. Sequence No. Page No.

2.75

000235 240

1 of 1

MAKE CHECKS PAYABLE TO:

Freedom Tax Collector 1188 Eagle Street POB 89 Sandusky, NY 14133

716-492-0961 ext 1

TO PAY IN PERSON

Sat 9:00AM - Noon

1188 Eagle St Mon 9:00AM-1PM Wed noon-3PM (Jan only) Thurs 12-3PM (Jan only) & 6-8 Fri 9:00AM-1PM

Cleveland Leigh Jr

Cleveland Linda 11586 Brown School House Freedom, NY 14065

SWIS S/B/L ADDRESS & LEGAL DESCRIPTION & CK DIGIT

5.004-1-27.1 044200

Address: 11586 Brown School House Rd

Town of: Freedom

School: Yorkshire/pioneer

NYS Tax & Finance School District Code:

95,900

100.00

95,900

210 - 1 Family Res Roll Sect. 1

Parcel Acreage:

Account No.

Estimated State Aid:

Bank Code

CNTY 21,300,484

TOWN 92,000

PROPERTY TAXPAYER'S BILL OF RIGHTS

The Total Assessed Value of this property is:

The Uniform Percentage of Value used to establish assessments in your municipality was:

The assessor estimates the Full Market Value of this property as of July 1, 2015 was:

If you feel your assessment is too high, you have the right to seek a reduction in the future. For further information, please talk to your assessor or go to www.cattco.org/real_property. Please note that the period for filing complaints

on the above assessment has passed.

Value Tax Purpose Full Value Estimate Value Exemption Exemption Tax Purpose Full Value Estimate

PROPERTY TAXE	<u> </u>		% Change From	Taxable Assessed Value or Units	Rates per \$1000	
Taxing Purpose		Total Tax Levy	Prior Year		or per Unit	Tax Amount
County Tax - 2017		54,596,538	2.2	95,900.00	12.854959	1,232.79
Town Tax - 2017		486,474	0.5	95,900.00	4.152014	398.18
Arcade Fire	TOTAL	45,669	-13.8	95,900.00	.542396	52.02
If 65 or over, and this is your primary residence, you may be						
eligible for a Sr. Citizen exemption. You must apply by 3/1.						
For more information	n, call your asse	essor at 716/492-0961				

Property description(s): 15 06 04

PENALTY SCHEDULE	Penaity/Interest	<u>Amount</u>	Total Due
Due By: 01/31/2017	0.00	1,682.99	1,682.99
02/28/2017	16.83	1,682.99	1,699.82
03/31/2017	33.66	1,682.99	1,716.65

TOTAL TAXES DUE

\$1,682.99

Apply For Third Party Notification By: 12/15/2017

CHECK BOX [] AND RETURN ENTIRE BILL FOR RECEIPT

Bill No. 000235 2017 TOWN & COUNTY TAXES 044200 5.004-1-27.1 RECEIVER'S STUB Town of: Freedom Pay By: 01/31/2017 **Bank Code** 0.00 1,682,99 1.682.99 School: Yorkshire/pioneer 02/28/2017 16.83 1,682.99 1,699.82 Property Address: 11586 Brown School House Rd TOTAL TAXES DUE 03/31/2017 1,682.99 1,716.65 33.66 \$1,682.99

Cleveland Leigh Jr Cleveland Linda 11586 Brown School House Freedom, NY 14065



* For Fiscal Year 01/01/2017 to 12/31/2017

* Warrant Date 01/01/2017

Bill No. Sequence No.

000236 241

Page No.

1 of 1

MAKE CHECKS PAYABLE TO:

Freedom Tax Collector 1188 Eagle Street POB 89 Sandusky, NY 14133

716-492-0961 ext 1

TO PAY IN PERSON

1188 Eagle St Mon 9:00AM-1PM Wed noon-3PM (Jan only) Thurs 12-3PM (Jan only) & 6-8

Fri 9:00AM-1PM Sat 9:00AM - Noon

Cleveland Paul A 9412 Peavy Rd Fillmore, NY 14735 SWIS S/B/L ADDRESS & LEGAL DESCRIPTION & CK DIGIT

22.002-2-19 044200 Address: 10324 Co Rd 73

Town of: Freedom School: Yorkshire/pioneer

NYS Tax & Finance School District Code:

15.900

100.00

312 - Vac w/imprv Roll Sect. 1

Parcel Acreage: 1.81 Account No.

Bank Code

Estimated State Aid:

CNTY 21,300,484

TOWN 92,000

PROPERTY TAXPAYER'S BILL OF RIGHTS

The Total Assessed Value of this property is:

The Uniform Percentage of Value used to establish assessments in your municipality was: The assessor estimates the Full Market Value of this property as of July 1, 2015 was:

15.900 If you feel your assessment is too high, you have the right to seek a reduction in the future. For further information, please talk to your assessor or go to www.cattco.org/real_property. Please note that the period for filing complaints

on the above assessment has passed.

For more information, call your assessor at 716/492-0961

Value Tax Purpose Full Value Estimate Value Exemption Exemption Tax Purpose Full Value Estimate

PROPERTY TAXES Taxing Purpose	<u> </u>	Total Tax Levy	% Change From Prior Year	Taxable Assessed Value or Units	Rates per \$1000 or per Unit	Tax Amount
Taxing Turposc		Total Tax Levy	THOI Icai		or per cint	Tax Amount
County Tax - 2017		54,596,538	2.2	15,900.00	12.854959	204.39
Town Tax - 2017		486,474	0.5	15,900.00	4.152014	66.02
Delevan Fire	TOTAL	10,000	0.0	15,900.00	.422232	6.71
If 65 or over, and this is your primary residence, you may be						
eligible for a Sr. Citizen exemption. You must apply by 3/1.						

Property description(s): 18 06 04

renaity/interest	Amount	1 otai Due
0.00	277.12	277.12
2.77	277.12	279.89
5.54	277.12	282.66
	0.00 2.77	0.00 277.12 2.77 277.12

TOTAL TAXES DUE

\$277.12

Apply For Third Party Notification By: 12/15/2017

CHECK BOX [] AND RETURN ENTIRE BILL FOR RECEIPT

Bill No. 2017 TOWN & COUNTY TAXES 000236 044200 22.002-2-19 RECEIVER'S STUB Town of: Freedom 277.12 Bank Code Pay By: 01/31/2017 0.00 277.12 School: Yorkshire/pioneer 02/28/2017 2.77 277.12 279.89 Property Address: 10324 Co Rd 73 TOTAL TAXES DUE 03/31/2017 5.54 277.12 282.66 \$277.12

Cleveland Paul A 9412 Peavy Rd Fillmore, NY 14735



* For Fiscal Year 01/01/2017 to 12/31/2017

* Warrant Date 01/01/2017

Bill No. Sequence No. Page No. 000237

242 1 of 1

SWIS S/B/L ADDRESS & LEGAL DESCRIPTION & CK DIGIT

MAKE CHECKS PAYABLE TO:

Freedom Tax Collector 1188 Eagle Street POB 89 Sandusky, NY 14133

716-492-0961 ext 1

TO PAY IN PERSON

1188 Eagle St Mon 9:00AM-1PM
Wed noon-3PM (Jan only)

Thurs 12-3PM (Jan only) & 6-8

Fri 9:00AM-1PM Sat 9:00AM - Noon

Clinch Donna M 11684 Rte. 98 Freedom, NY 14065 044200 6.003-2-21

Address: 11684 Rte 98
Town of: Freedom

School: Yorkshire/pioneer

NYS Tax & Finance School District Code:

210 - 1 Family Res **Roll Sect.** 1 **Parcel Dimensions:** 100.00 X 220.00

Account No. 0837

Bank Code

Estimated State Aid:

CNTY 21,300,484

TOWN 92,000

PROPERTY TAXPAYER'S BILL OF RIGHTS

The Total Assessed Value of this property is:

For more information, call your assessor at 716/492-0961

The **Uniform Percentage of Value** used to establish assessments in your municipality was:

The assessor estimates the Full Market Value of this property as of July 1, 2015 was:

If you feel your assessment is too high, you have the right to seek a reduction in the future. For further information, please talk to your assessor or go to www.cattco.org/real_property. Please note that the period for filing complaints on the above assessment has passed.

Exemption Value Tax Purpose Full Value Estimate

<u>Exemption</u> <u>Value</u> <u>Tax Purpose</u> <u>Full Value Estimate</u>

61.900

100.00

61.900

PROPERTY TAX Taxing Purpose	<u>ES</u>	Total Tax Levy	% Change From <u>Prior Year</u>	Taxable Assessed Value or Units	Rates per \$1000 or per Unit	Tax Amount	
County Tax - 2017		54,596,538	2.2	61,900.00	12.854959	795.72	
Town Tax - 2017		486,474	0.5	61,900.00	4.152014	257.01	
Arcade Fire	TOTAL	45,669	-13.8	61,900.00	.542396	33.57	
Light	TOTAL	2,500	0.0	61,900.00	.249813	15.46	
If 65 or over, and this is your primary residence, you may be							
eligible for a Sr. Ci	eligible for a Sr. Citizen exemption. You must apply by 3/1.						

Property description(s): 07 06 04

PENALTY SCHEDULE	Penaity/Interest	<u>Amount</u>	Total Due
Due By: 01/31/2017	0.00	1,101.76	1,101.76
02/28/2017	11.02	1,101.76	1,112.78
03/31/2017	22.04	1,101.76	1,123.80

TOTAL TAXES DUE

\$1,101.76

\$1,101.76

Apply For Third Party Notification By: 12/15/2017

Taxes paid by _____CA CH

CHECK BOX [] AND RETURN ENTIRE BILL FOR RECEIPT

Bill No. 000237 2017 TOWN & COUNTY TAXES 044200 RECEIVER'S STUB 6.003-2-21 Town of: Freedom Pay By: 01/31/2017 **Bank Code** 0.00 1.101.76 1.101.76 School: Yorkshire/pioneer 02/28/2017 11.02 1,101.76 1,112.78 Property Address: 11684 Rte 98 TOTAL TAXES DUE 03/31/2017 22.04 1,101.76 1,123.80

Clinch Donna M 11684 Rte. 98 Freedom, NY 14065



* For Fiscal Year 01/01/2017 to 12/31/2017

* Warrant Date 01/01/2017

Bill No. Sequence No.

000238 243

Page No.

243 1 of 1

MAKE CHECKS PAYABLE TO:

Freedom Tax Collector 1188 Eagle Street POB 89 Sandusky, NY 14133

716-492-0961 ext 1

TO PAY IN PERSON

1188 Eagle St Mon 9:00AM-1PM Wed noon-3PM (Jan only) Thurs 12-3PM (Jan only) & 6-8 Fri 9:00AM-1PM

Sat 9:00AM - Noon

Close Daniel W Close Martha 375 Bray Rd Arcade, NY 14009 SWIS S/B/L ADDRESS & LEGAL DESCRIPTION & CK DIGIT

044200 6.004-1-4.28 Address: 375 Bray Rd Freedom

School: Yorkshire/pioneer

NYS Tax & Finance School District Code:

117,000

100.00

210 - 1 Family Res Roll Sect. 1
Parcel Acreage: 2.65

Account No. 1312

Bank Code

Estimated State Aid:

CNTY 21,300,484

TOWN 92,000

PROPERTY TAXPAYER'S BILL OF RIGHTS

The Total Assessed Value of this property is:

The **Uniform Percentage of Value** used to establish assessments in your municipality was:

The assessor estimates the **Full Market Value** of this property **as of July 1, 2015 was:**

The assessor estimates the **Full Market Value** of this property **as of July 1, 2015 was:** 117,000

If you feel your assessment is too high, you have the right to seek a reduction in the future. For further information, please talk to your assessor or go to www.cattco.org/real_property. Please note that the period for filing complaints

on the above assessment has passed.

For more information, call your assessor at 716/492-0961

<u>Exemption</u> <u>Value Tax Purpose</u> <u>Full Value Estimate</u> <u>Exemption</u> <u>Value Tax Purpose</u> <u>Full Value Estimate</u>

PROPERTY TAXES <u>Taxing Purpose</u>	Total Tax Levy	% Change From <u>Prior Year</u>	Taxable Assessed Value or Units	Rates per \$1000 or per Unit	Tax Amount
County Tax - 2017	54,596,538	2.2	117,000.00	12.854959	1,504.03
Town Tax - 2017	486,474	0.5	117,000.00	4.152014	485.79
School Relevy					1,300.73
Arcade Fire TOTAL	L 45,669	-13.8	117,000.00	.542396	63.46
If 65 or over, and this is your primary residence, you may be					
eligible for a Sr. Citizen exemp	otion. You must apply by 3/1.				

Property description(s): 16 06 03

PENALTY SCHEDULE	renaity/interest	Amount	1 otal Due
Due By: 01/31/2017	0.00	3,354.01	3,354.01
02/28/2017	33.54	3,354.01	3,387.55
03/31/2017	67.08	3,354.01	3,421.09

TOTAL TAXES DUE

\$3,354.01

Apply For Third Party Notification By: 12/15/2017

Taxes paid by _____CA CI

CHECK BOX [] AND RETURN ENTIRE BILL FOR RECEIPT

Bill No. 000238 2017 TOWN & COUNTY TAXES 044200 6.004-1-4.28 RECEIVER'S STUB Freedom Town of: Pay By: 01/31/2017 **Bank Code** 0.00 3.354.01 3.354.01 School: Yorkshire/pioneer 02/28/2017 33.54 3,354.01 3,387.55 Property Address: TOTAL TAXES DUE 375 Bray Rd 03/31/2017 67.08 3,354.01 3,421.09 \$3,354.01

Close Daniel W Close Martha 375 Bray Rd Arcade, NY 14009



* For Fiscal Year 01/01/2017 to 12/31/2017

* Warrant Date 01/01/2017

Bill No. Sequence No.

000239 244

244 1 of 1

Page No. 1 of 1

MAKE CHECKS PAYABLE TO:

Freedom Tax Collector 1188 Eagle Street POB 89 Sandusky, NY 14133

716-492-0961 ext 1

TO PAY IN PERSON

Sat 9:00AM - Noon

1188 Eagle St Mon 9:00AM-1PM Wed noon-3PM (Jan only) Thurs 12-3PM (Jan only) & 6-8 Fri 9:00AM-1PM

Close Richard A Jr 1432 Jones Rd Sandusky, NY 14133

SWIS S/B/L ADDRESS & LEGAL DESCRIPTION & CK DIGIT

044200 6.003-3-6 Address: 1400 Jones Rd **Town of:** Freedom

School: Yorkshire/pioneer

NYS Tax & Finance School District Code:

69,500

100.00

69,500

210 - 1 Family Res Roll Sect. 1
Parcel Acreage: 3.13

Parcel Acreage: Account No. 0658

Bank Code

Estimated State Aid: CNTY 21,300,484

TOWN 92,000

PROPERTY TAXPAYER'S BILL OF RIGHTS

The Total Assessed Value of this property is:

The **Uniform Percentage of Value** used to establish assessments in your municipality was: The assessor estimates the **Full Market Value** of this property **as of July 1, 2015 was:**

If you feel your assessment is too high, you have the right to seek a reduction in the future. For further information, please talk to your assessor or go to www.cattco.org/real_property. Please note that the period for filing complaints

on the above assessment has passed.

For more information, call your assessor at 716/492-0961

Exemption Value Tax Purpose Full Value Estimate Exemption Value Tax Purpose Full Value Estimate

PROPERTY TAXES	<u>S</u>		% Change From	Taxable Assessed Value or Units	Rates per \$1000		
Taxing Purpose		Total Tax Levy	Prior Year	Tulium 1 1 1 1 1 1 1 1 1 1 1 1 1 1 1 1 1 1 1	or per Unit	Tax Amount	
County Tax - 2017		54,596,538	2.2	69,500.00	12.854959	893.42	
Town Tax - 2017		486,474	0.5	69,500.00	4.152014	288.56	
Arcade Fire	TOTAL	45,669	-13.8	69,500.00	.542396	37.70	
If 65 or over, and this is your primary residence, you may be							
eligible for a Sr. Citiz	eligible for a Sr. Citizen exemption. You must apply by 3/1.						

Property description(s): 39 06 03

PENALTY SCHEDULE	Penaity/Interest	<u>Amount</u>	Total Due
Due By: 01/31/2017	0.00	1,219.68	1,219.68
02/28/2017	12.20	1,219.68	1,231.88
03/31/2017	24.39	1,219.68	1,244.07

TOTAL TAXES DUE

\$1,219.68

Apply For Third Party Notification By: 12/15/2017

Taxes paid by _____CA CF

CHECK BOX [] AND RETURN ENTIRE BILL FOR RECEIPT

Bill No. 000239 2017 TOWN & COUNTY TAXES RECEIVER'S STUB 044200 6.003-3-6 Town of: Freedom Pay By: 01/31/2017 **Bank Code** 0.00 1,219.68 1,219.68 School: Yorkshire/pioneer 02/28/2017 12.20 1,219.68 1,231.88 Property Address: 1400 Jones Rd TOTAL TAXES DUE 03/31/2017 24.39 1,219.68 1,244.07 \$1,219.68

Close Richard A Jr 1432 Jones Rd Sandusky, NY 14133



* For Fiscal Year 01/01/2017 to 12/31/2017

* Warrant Date 01/01/2017

Bill No. Sequence No.

000240

Page No.

245 1 of 1

MAKE CHECKS PAYABLE TO:

Freedom Tax Collector 1188 Eagle Street POB 89 Sandusky, NY 14133

716-492-0961 ext 1

TO PAY IN PERSON

1188 Eagle St Mon 9:00AM-1PM Wed noon-3PM (Jan only) Thurs 12-3PM (Jan only) & 6-8

Fri 9:00AM-1PM Sat 9:00AM - Noon

Close Richard Jr 1432 Jones Rd Sandusky, NY 14133 SWIS S/B/L ADDRESS & LEGAL DESCRIPTION & CK DIGIT

6.003-3-4.7 044200 Address: Jones Rd Town of: Freedom

Yorkshire/pioneer School:

NYS Tax & Finance School District Code:

28,500

100.00

322 - Rural vac>10 Roll Sect. 1 30.00

Parcel Acreage: Account No. 0880

Bank Code

Estimated State Aid:

CNTY 21,300,484

TOWN 92,000

PROPERTY TAXPAYER'S BILL OF RIGHTS

The Total Assessed Value of this property is:

The Uniform Percentage of Value used to establish assessments in your municipality was: The assessor estimates the Full Market Value of this property as of July 1, 2015 was:

28,500 If you feel your assessment is too high, you have the right to seek a reduction in the future. For further information, please talk to your assessor or go to www.cattco.org/real_property. Please note that the period for filing complaints

on the above assessment has passed.

Value Tax Purpose Full Value Estimate Value Exemption Exemption Tax Purpose Full Value Estimate

PROPERTY TAXES		% Change From	Taxable Assessed Value or Units	Rates per \$1000	
Taxing Purpose	Total Tax Levy	Prior Year		or per Unit	Tax Amount
County Tax - 2017	54,596,538	2.2	28,500.00	12.854959	366.37
Town Tax - 2017	486,474	0.5	28,500.00	4.152014	118.33
Arcade Fire TO	TAL 45,669	-13.8	28,500.00	.542396	15.46
If 65 or over, and this is your primary residence, you may be					
eligible for a Sr. Citizen ex	temption. You must apply by 3/1.				
For more information, call	vour assessor at 716/492-0961				

Property description(s): 39 06 03

renaity/interest	Amount	1 otai Due
0.00	500.16	500.16
5.00	500.16	505.16
10.00	500.16	510.16
	0.00 5.00	0.00 500.16 5.00 500.16

TOTAL TAXES DUE

\$500.16

Apply For Third Party Notification By: 12/15/2017

CHECK BOX [] AND RETURN ENTIRE BILL FOR RECEIPT

Bill No. 000240 2017 TOWN & COUNTY TAXES 044200 RECEIVER'S STUB 6.003-3-4.7 Town of: Freedom Pay By: 01/31/2017 **Bank Code** 0.00 500.16 500.16 School: Yorkshire/pioneer 02/28/2017 5.00 500.16 505.16 Property Address: TOTAL TAXES DUE Jones Rd 03/31/2017 10.00 500.16 510.16 \$500.16

Close Richard Jr 1432 Jones Rd Sandusky, NY 14133



* For Fiscal Year 01/01/2017 to 12/31/2017

* Warrant Date 01/01/2017

Bill No. Sequence No.

000241 246

Page No. 1 of 1

MAKE CHECKS PAYABLE TO:

Freedom Tax Collector 1188 Eagle Street POB 89 Sandusky, NY 14133

716-492-0961 ext 1

TO PAY IN PERSON

1188 Eagle St Mon 9:00AM-1PM Wed noon-3PM (Jan only) Thurs 12-3PM (Jan only) & 6-8 Fri 9:00AM-1PM

Sat 9:00AM - Noon

Comisarek Donald K Comisarek Joanne 12820 Vaughn St Springville, NY 14141

SWIS S/B/L ADDRESS & LEGAL DESCRIPTION & CK DIGIT

14.001-3-5.1 044200 Address: 11226 Rte 98 Town of: Freedom

School: Yorkshire/pioneer

NYS Tax & Finance School District Code:

68,500

100.00

68,500

312 - Vac w/imprv Roll Sect. 1

Parcel Acreage: Account No. 0562

Estimated State Aid:

Bank Code

TOWN 92,000

CNTY 21,300,484

22.30

PROPERTY TAXPAYER'S BILL OF RIGHTS

The Total Assessed Value of this property is:

For more information, call your assessor at 716/492-0961

The Uniform Percentage of Value used to establish assessments in your municipality was: The assessor estimates the Full Market Value of this property as of July 1, 2015 was:

If you feel your assessment is too high, you have the right to seek a reduction in the future. For further information, please talk to your assessor or go to www.cattco.org/real_property. Please note that the period for filing complaints on the above assessment has passed.

Value Tax Purpose Full Value Estimate Value Exemption Exemption Tax Purpose Full Value Estimate

PROPERTY TAXE	<u>S</u>		% Change From	Taxable Assessed Value or Units	Rates per \$1000	
Taxing Purpose		Total Tax Levy	Prior Year		or per Unit	Tax Amount
County Tax - 2017		54,596,538	2.2	68,500.00	12.854959	880.56
Town Tax - 2017		486,474	0.5	68,500.00	4.152014	284.41
Arcade Fire	TOTAL	45,669	-13.8	68,500.00	.542396	37.15
If 65 or over, and this is your primary residence, you may be						
eligible for a Sr. Citiz	zen exemption.	You must apply by 3/1.				

Property description(s): 29/37 06 03

Ff 500

PENALTY SCHEDULE	Penalty/Interest	<u>Amount</u>	Total Due	
Due By: 01/31/2017	0.00	1,202.12	1,202.12	
02/28/2017	12.02	1,202.12	1,214.14	
03/31/2017	24.04	1,202.12	1,226.16	

TOTAL TAXES DUE

\$1,202.12

Apply For Third Party Notification By: 12/15/2017

11226 Rte 98

CHECK BOX [] AND RETURN ENTIRE BILL FOR RECEIPT

2017 TOWN & COUNTY TAXES RECEIVER'S STUB Town of: Freedom Pay By: 01/31/2017 School: Yorkshire/pioneer

0.00 1,202,12 1,202,12 02/28/2017 12.02 1,202.12

Bank Code 1,214.14 03/31/2017 24.04 1,202.12 1,226.16

TOTAL TAXES DUE \$1,202.12

044200 14.001-3-5.1

000241

Bill No.

Comisarek Donald K Comisarek Joanne 12820 Vaughn St Springville, NY 14141

Property Address:



* For Fiscal Year 01/01/2017 to 12/31/2017

* Warrant Date 01/01/2017

Bill No. Sequence No. Page No.

000242 247

1 of 1

Roll Sect. 1

MAKE CHECKS PAYABLE TO:

Freedom Tax Collector 1188 Eagle Street POB 89 Sandusky, NY 14133

716-492-0961 ext 1

TO PAY IN PERSON

1188 Eagle St Mon 9:00AM-1PM Wed noon-3PM (Jan only) Thurs 12-3PM (Jan only) & 6-8

Fri 9:00AM-1PM Sat 9:00AM - Noon

Comisarek Keith E Comisarek Mandy J 11125 Nys Rte 98 Freedom, NY 14065

SWIS S/B/L ADDRESS & LEGAL DESCRIPTION & CK DIGIT

14.001-3-12 044200 Address: 11125 Rte 98 Town of: Freedom

210 - 1 Family Res

School: Yorkshire/pioneer

NYS Tax & Finance School District Code:

142,600

Parcel Acreage: 3.40 Account No. 0421 **Bank Code** 017

Estimated State Aid:

CNTY 21,300,484

TOWN 92,000

PROPERTY TAXPAYER'S BILL OF RIGHTS

The Total Assessed Value of this property is:

For more information, call your assessor at 716/492-0961

The Uniform Percentage of Value used to establish assessments in your municipality was: 100.00 The assessor estimates the Full Market Value of this property as of July 1, 2015 was: 142,600

If you feel your assessment is too high, you have the right to seek a reduction in the future. For further information, please talk to your assessor or go to www.cattco.org/real_property. Please note that the period for filing complaints on the above assessment has passed.

Value Tax Purpose Full Value Estimate Value Exemption Exemption Tax Purpose Full Value Estimate

PROPERTY TAX Taxing Purpose	<u>ES</u>	<u>Total Tax Levy</u>	% Change From <u>Prior Year</u>	Taxable Assessed Value or Units	Rates per \$1000 or per Unit	Tax Amount
County Tax - 2017		54,596,538	2.2	142,600.00	12.854959	1,833.12
Town Tax - 2017		486,474	0.5	142,600.00	4.152014	592.08
Arcade Fire	TOTAL	45,669	-13.8	142,600.00	.542396	77.35
If 65 or over, and this is your primary residence, you may be						
eligible for a Sr. Citizen exemption. You must apply by 3/1.						

Property description(s): 29 06 03

PENALTY SCHEDULE	Penalty/Interest	<u>Amount</u>	Total Due
Due By: 01/31/2017	0.00	2,502.55	2,502.55
02/28/2017	25.03	2,502.55	2,527.58
03/31/2017	50.05	2,502.55	2,552.60

TOTAL TAXES DUE

\$2,502.55

Apply For Third Party Notification By: 12/15/2017

CHECK BOX [] AND RETURN ENTIRE BILL FOR RECEIPT

Bill No. 000242 2017 TOWN & COUNTY TAXES 044200 14.001-3-12 RECEIVER'S STUB Town of: Freedom Pay By: 01/31/2017 Bank Code 017 0.00 2.502.55 2,502.55 School: Yorkshire/pioneer 02/28/2017 25.03 2,502.55 2,527.58 Property Address: TOTAL TAXES DUE 11125 Rte 98 03/31/2017 50.05 2,552.60 2,502.55 \$2,502.55

Comisarek Keith E Comisarek Mandy J 11125 Nys Rte 98 Freedom, NY 14065



* For Fiscal Year 01/01/2017 to 12/31/2017

* Warrant Date 01/01/2017

Bill No. Sequence No. Page No.

000243

248 1 of 1

MAKE CHECKS PAYABLE TO:

Freedom Tax Collector 1188 Eagle Street POB 89 Sandusky, NY 14133

716-492-0961 ext 1

TO PAY IN PERSON

Sat 9:00AM - Noon

1188 Eagle St Mon 9:00AM-1PM Wed noon-3PM (Jan only) Thurs 12-3PM (Jan only) & 6-8 Fri 9:00AM-1PM

Connelly Lawrence T 227 North Ave

West Seneca, NY 14224

SWIS S/B/L ADDRESS & LEGAL DESCRIPTION & CK DIGIT

23.001-1-19.4 044200 Address: Sandbank Rd Town of: Freedom

Yorkshire/pioneer School:

NYS Tax & Finance School District Code:

11.700

100.00

11.700

314 - Rural vac<10 Roll Sect. 1

3.20

Account No. 1066

Bank Code

Parcel Acreage:

Estimated State Aid:

CNTY 21,300,484

TOWN 92,000

PROPERTY TAXPAYER'S BILL OF RIGHTS

The Total Assessed Value of this property is:

The Uniform Percentage of Value used to establish assessments in your municipality was: The assessor estimates the Full Market Value of this property as of July 1, 2015 was:

If you feel your assessment is too high, you have the right to seek a reduction in the future. For further information, please talk to your assessor or go to www.cattco.org/real_property. Please note that the period for filing complaints on the above assessment has passed.

For more information, call your assessor at 716/492-0961

Value Tax Purpose Full Value Estimate Value Exemption Exemption Tax Purpose Full Value Estimate

PROPERTY TAXE Taxing Purpose	E <u>S</u>	Total Tax Levy	% Change From <u>Prior Year</u>	Taxable Assessed Value or Units	Rates per \$1000 or per Unit	Tax Amount
County Tax - 2017		54,596,538	2.2	11,700.00	12.854959	150.40
Town Tax - 2017		486,474	0.5	11,700.00	4.152014	48.58
Famersville Fire	TOTAL	18,920	-6.8	11,700.00	.922197	10.79
If 65 or over, and this is your primary residence, you may be						
eligible for a Sr. Citi	zen exemption	You must apply by 3/1.				

Property description(s): 34 06 03

Penaity/Interest	Amount	<u> 1 otal Due</u>
0.00	209.77	209.77
2.10	209.77	211.87
4.20	209.77	213.97
	0.00 2.10	0.00 209.77 2.10 209.77

TOTAL TAXES DUE

\$209.77

Apply For Third Party Notification By: 12/15/2017

CHECK BOX [] AND RETURN ENTIRE BILL FOR RECEIPT

Bill No. 2017 TOWN & COUNTY TAXES 000243 044200 23.001-1-19.4 RECEIVER'S STUB Freedom Town of: Pay By: 01/31/2017 **Bank Code** 0.00 209.77 209.77 School: Yorkshire/pioneer 02/28/2017 2.10 209.77 211.87 Property Address: Sandbank Rd TOTAL TAXES DUE 03/31/2017 209.77 213.97 4.20 \$209.77

Connelly Lawrence T 227 North Ave West Seneca, NY 14224



* For Fiscal Year 01/01/2017 to 12/31/2017

* Warrant Date 01/01/2017

Bill No. Sequence No.

000244

249

Page No. 1 of 1

MAKE CHECKS PAYABLE TO:

Freedom Tax Collector 1188 Eagle Street POB 89 Sandusky, NY 14133

716-492-0961 ext 1

Exemption

TO PAY IN PERSON

1188 Eagle St Mon 9:00AM-1PM Wed noon-3PM (Jan only) Thurs 12-3PM (Jan only) & 6-8

Fri 9:00AM-1PM Sat 9:00AM - Noon Town of: School:

044200

Address:

11763 Rte 98 Freedom

6.003-1-26.2

SWIS S/B/L ADDRESS & LEGAL DESCRIPTION & CK DIGIT

Yorkshire/pioneer

NYS Tax & Finance School District Code: 210 - 1 Family Res

Roll Sect. 1

Parcel Acreage:

3.25

Account No.

Bank Code

Estimated State Aid:

Value

CNTY 21,300,484 TOWN 92,000

PROPERTY TAXPAYER'S BILL OF RIGHTS

The Total Assessed Value of this property is:

The Uniform Percentage of Value used to establish assessments in your municipality was:

Conner Rickev L L/U

Freedom, NY 14065

Conner Carol Ann L/U 11763 Rte 98

The assessor estimates the Full Market Value of this property as of July 1, 2015 was:

If you feel your assessment is too high, you have the right to seek a reduction in the future. For further information, please talk to your assessor or go to www.cattco.org/real_property. Please note that the period for filing complaints

Full Value Estimate

on the above assessment has passed. Value Tax Purpose

eligible for a Sr. Citizen exemption. You must apply by 3/1. For more information, call your assessor at 716/492-0961

Exemption

Tax Purpose

120,000

100.00

120,000

Full Value Estimate

PROPERTY TAXE Taxing Purpose	<u>S</u>	Total Tax Levy	% Change From <u>Prior Year</u>	Taxable Assessed Value or Units	Rates per \$1000 or per Unit	Tax Amount
County Tax - 2017		54,596,538	2.2	120,000.00	12.854959	1,542.60
Town Tax - 2017		486,474	0.5	120,000.00	4.152014	498.24
Arcade Fire	TOTAL	45,669	-13.8	120,000.00	.542396	65.09
If 65 or over, and this is your primary residence, you may be						

Property description(s): 07 06 04

PENALTY SCHEDUL	E <u>Penaity/Interest</u>	<u>Amount</u>	Total Due
Due By: 01/31/2017	0.00	2,105.93	2,105.93
02/28/2017	21.06	2,105.93	2,126.99
03/31/2017	42.12	2,105.93	2,148.05

TOTAL TAXES DUE

\$2,105.93

Apply For Third Party Notification By: 12/15/2017

CHECK BOX [] AND RETURN ENTIRE BILL FOR RECEIPT

2017 TOWN & COUNTY TAXES RECEIVER'S STUB

Pay By: 01/31/2017

02/28/2017

03/31/2017

0.00 2.105.93 21.06 2,105.93 42.12 2,105.93 2.105.93 2,126.99

2,148.05

Bill No. 000244 044200 6.003-1-26.2

Bank Code

TOTAL TAXES DUE

\$2,105.93

Conner Rickey L L/U Conner Carol Ann L/U 11763 Rte 98 Freedom, NY 14065

Freedom

Yorkshire/pioneer

11763 Rte 98

Town of:

School:

Property Address:



* For Fiscal Year 01/01/2017 to 12/31/2017

* Warrant Date 01/01/2017

Bill No. Sequence No.

000245 250

Page No.

1 of 1

MAKE CHECKS PAYABLE TO:

Freedom Tax Collector 1188 Eagle Street POB 89 Sandusky, NY 14133

716-492-0961 ext 1

TO PAY IN PERSON

1188 Eagle St Mon 9:00AM-1PM Wed noon-3PM (Jan only) Thurs 12-3PM (Jan only) & 6-8 Fri 9:00AM-1PM

Sat 9:00AM - Noon

Conrad Carol 1585 Cheney Rd Freedom, NY 14065

SWIS S/B/L ADDRESS & LEGAL DESCRIPTION & CK DIGIT

14.001-1-9.1 044200 Address: 1585 Cheney Rd Town of: Freedom

School: Yorkshire/pioneer

NYS Tax & Finance School District Code:

137.800

210 - 1 Family Res Roll Sect. 1

3.50

Parcel Acreage: Account No.

Bank Code

Estimated State Aid:

CNTY 21,300,484

TOWN 92,000

PROPERTY TAXPAYER'S BILL OF RIGHTS

The Total Assessed Value of this property is:

The Uniform Percentage of Value used to establish assessments in your municipality was: 100.00 The assessor estimates the Full Market Value of this property as of July 1, 2015 was: 137.800

If you feel your assessment is too high, you have the right to seek a reduction in the future. For further information, please talk to your assessor or go to www.cattco.org/real_property. Please note that the period for filing complaints on the above assessment has passed.

For more information, call your assessor at 716/492-0961

Value Tax Purpose Full Value Estimate Value Exemption Exemption Tax Purpose Full Value Estimate

PROPERTY TAX Taxing Purpose	<u>ES</u>	Total Tax Levy	% Change From <u>Prior Year</u>	Taxable Assessed Value or Units	Rates per \$1000 or per Unit	Tax Amount
County Tax - 2017		54,596,538	2.2	137,800.00	12.854959	1,771.41
Town Tax - 2017		486,474	0.5	137,800.00	4.152014	572.15
Arcade Fire	TOTAL	45,669	-13.8	137,800.00	.542396	74.74
If 65 or over, and this is your primary residence, you may be						
eligible for a Sr. Citizen exemption. You must apply by 3/1.						

Property description(s): 06 06 04

Freedom

Yorkshire/pioneer

1585 Cheney Rd

Ff 578.50

PENALTY SCHEDULE	Penalty/Interest	Amount	Total Due	
Due By: 01/31/2017	0.00	2,418.30	2,418.30	
02/28/2017	24.18	2,418.30	2,442.48	
03/31/2017	48.37	2,418.30	2,466.67	

TOTAL TAXES DUE

\$2,418.30

Apply For Third Party Notification By: 12/15/2017

CHECK BOX [] AND RETURN ENTIRE BILL FOR RECEIPT

2017 TOWN & COUNTY TAXES RECEIVER'S STUB

2,418.30 2,442.48

000245 044200 14.001-1-9.1

Bank Code

Bill No.

Pay By: 01/31/2017 0.00 2,418.30 02/28/2017 24.18 2,418.30 TOTAL TAXES DUE 03/31/2017 48.37 2,418.30 2,466.67

\$2,418.30

Conrad Carol 1585 Cheney Rd Freedom, NY 14065

Town of:

School:

Property Address:



* For Fiscal Year 01/01/2017 to 12/31/2017

* Warrant Date 01/01/2017

Bill No. Sequence No.

000246 251

Page No.

1 of 1

MAKE CHECKS PAYABLE TO:

Freedom Tax Collector 1188 Eagle Street POB 89 Sandusky, NY 14133

716-492-0961 ext 1

TO PAY IN PERSON

1188 Eagle St Mon 9:00AM-1PM Wed noon-3PM (Jan only) Thurs 12-3PM (Jan only) & 6-8

Fri 9:00AM-1PM Sat 9:00AM - Noon

Conrad Mathew S Conrad Tabitha L 2220 Cheeseman hill Rd Delevan, NY 14042

SWIS S/B/L ADDRESS & LEGAL DESCRIPTION & CK DIGIT

22.002-2-2.5 044200

Address: 2220 Cheeseman Hill Rd

Town of: Freedom

School: Yorkshire/pioneer

NYS Tax & Finance School District Code:

130.500

240 - Rural res Roll Sect. 1

22.80

Parcel Acreage:

Account No. 1520

Bank Code

Estimated State Aid:

CNTY 21,300,484

TOWN 92,000

PROPERTY TAXPAYER'S BILL OF RIGHTS

The Total Assessed Value of this property is:

The Uniform Percentage of Value used to establish assessments in your municipality was: 100.00 The assessor estimates the Full Market Value of this property as of July 1, 2015 was: 130.500

If you feel your assessment is too high, you have the right to seek a reduction in the future. For further information, please talk to your assessor or go to www.cattco.org/real_property. Please note that the period for filing complaints on the above assessment has passed.

Value Tax Purpose Full Value Estimate Value Exemption Exemption Tax Purpose Full Value Estimate Ag Dist 13,100 CO/TOWN/SCH 13,100

PROPERTY TAX Taxing Purpose	ŒS	Total Tax Levy	% Change From <u>Prior Year</u>	Taxable Assessed Value or Units	Rates per \$1000 or per Unit	Tax Amount
County Tax - 2017		54,596,538	2.2	117,400.00	12.854959	1,509.17
Town Tax - 2017		486,474	0.5	117,400.00	4.152014	487.45
Delevan Fire	TOTAL	10,000	0.0	130,500.00	.422232	55.10
If 65 or over, and this is your primary residence, you may be						
eligible for a Sr. Ci	itizen exemption	You must apply by 3/1				

MAY BE SUBJECT TO PAYMENT UNDER AG DIST LAW UNTIL 2020

For more information, call your assessor at 716/492-0961

Property description(s): 18 06 04

PENALTY SCHEDULE	Penalty/Interest	Amount	Total Due	T 4
Due By: 01/31/2017	0.00	2,051.72	2,051.72	T
02/28/2017	20.52	2,051.72	2,072.24	
03/31/2017	41.03	2,051.72	2,092.75	

OTAL TAXES DUE

\$2,051.72

Apply For Third Party Notification By: 12/15/2017

CHECK BOX [] AND RETURN ENTIRE BILL FOR RECEIPT

Bill No. 000246 2017 TOWN & COUNTY TAXES 044200 22.002-2-2.5 RECEIVER'S STUB Town of: Freedom Pay By: 01/31/2017 **Bank Code** 0.00 2.051.72 2.051.72 School: Yorkshire/pioneer 02/28/2017 20.52 2,051.72 2,072.24 Property Address: 2220 Cheeseman Hill Rd TOTAL TAXES DUE 03/31/2017 41.03 2,051.72 2,092.75 \$2,051.72

Conrad Mathew S Conrad Tabitha L 2220 Cheeseman hill Rd Delevan, NY 14042



* For Fiscal Year 01/01/2017 to 12/31/2017

* Warrant Date 01/01/2017

Bill No. Sequence No.

000247 252

Page No. 1 of 1

MAKE CHECKS PAYABLE TO:

Freedom Tax Collector 1188 Eagle Street POB 89

Sandusky, NY 14133

716-492-0961 ext 1

TO PAY IN PERSON

1188 Eagle St Mon 9:00AM-1PM Wed noon-3PM (Jan only) Thurs 12-3PM (Jan only) & 6-8

Fri 9:00AM-1PM Sat 9:00AM - Noon

Cook Howard Cook Christine 10561 Maple Grove Rd Delevan, NY 14042

SWIS S/B/L ADDRESS & LEGAL DESCRIPTION & CK DIGIT

14.003-1-32 044200

Address: 10561 Maple Grove Rd

Town of: Freedom

School: Yorkshire/pioneer

NYS Tax & Finance School District Code:

336,400

100.00

336,400

112 - Dairy farm Roll Sect. 1

Parcel Acreage: 146.82

Account No. 0138

Bank Code

Estimated State Aid:

CNTY 21,300,484

TOWN 92,000

PROPERTY TAXPAYER'S BILL OF RIGHTS

The Total Assessed Value of this property is:

The Uniform Percentage of Value used to establish assessments in your municipality was: The assessor estimates the Full Market Value of this property as of July 1, 2015 was:

If you feel your assessment is too high, you have the right to seek a reduction in the future. For further information, please talk to your assessor or go to www.cattco.org/real_property. Please note that the period for filing complaints

on the above assessment has passed.

	<u>+</u>					
Exemption	<u>Value</u> <u>Tax Purpose</u>	Full Value Estimate	<u>Exemption</u>	Value	Tax Purpose	Full Value Estimate
Aged C/t/s	168,200 COUNTY	168,200	Aged C/t/s	168,200) TOWN	168,200

PROPERTY TAXE Taxing Purpose	<u>S</u>	Total Tax Levy	% Change From <u>Prior Year</u>	Taxable Assessed Value or Units	Rates per \$1000 or per Unit	Tax Amount
County Tax - 2017		54,596,538	2.2	168,200.00	12.854959	2,162.20
Town Tax - 2017		486,474	0.5	168,200.00	4.152014	698.37
Arcade Fire	TOTAL	45,669	-13.8	336,400.00	.542396	182.46
If 65 or over, and this is your primary residence, you may be						
eligible for a Sr. Citizen exemption. You must apply by 3/1.						
For more information, call your assessor at 716/492-0961						

Property description(s): 03 06 04 Dblwide Home P

Freedom

Yorkshire/pioneer

10561 Maple Grove Rd

Penalty/Interest	Amount	Total Due	
0.00	3,043.03	3,043.03	
30.43	3,043.03	3,073.46	
60.86	3,043.03	3,103.89	
	0.00 30.43	0.00 3,043.03 30.43 3,043.03	

TOTAL TAXES DUE

\$3,043.03

Apply For Third Party Notification By: 12/15/2017

CHECK BOX [] AND RETURN ENTIRE BILL FOR RECEIPT

2017 TOWN & COUNTY TAXES RECEIVER'S STUB

02/28/2017

03/31/2017

Pay By: 01/31/2017 0.00

3.043.03 3,043.03 3,043.03

30.43

60.86

3.043.03 3,073.46

3,103.89

Bill No. 000247 044200 14.003-1-32

Bank Code

TOTAL TAXES DUE

\$3,043.03

Cook Howard Cook Christine 10561 Maple Grove Rd Delevan, NY 14042

Town of:

School:

Property Address:



* For Fiscal Year 01/01/2017 to 12/31/2017

* Warrant Date 01/01/2017

Bill No. Sequence No.

000248 253

1 of 1

Page No.

MAKE CHECKS PAYABLE TO:

Freedom Tax Collector 1188 Eagle Street POB 89 Sandusky, NY 14133

716-492-0961 ext 1

TO PAY IN PERSON

Sat 9:00AM - Noon

1188 Eagle St Mon 9:00AM-1PM Wed noon-3PM (Jan only) Thurs 12-3PM (Jan only) & 6-8 Fri 9:00AM-1PM

Cook Ronald H 77 Montbleu Dr Getzville, NY 14068

SWIS S/B/L ADDRESS & LEGAL DESCRIPTION & CK DIGIT

23.002-1-5.2 044200 Address: B&S Rd Town of: Freedom Cuba-Rush Cent School:

NYS Tax & Finance School District Code:

322 - Rural vac>10 Roll Sect. 1 Parcel Acreage: 43.70

Account No. 1506

Bank Code

CNTY 21,300,484 **Estimated State Aid:**

36,700

100.00

36,700

TOWN 92,000

PROPERTY TAXPAYER'S BILL OF RIGHTS

The Total Assessed Value of this property is:

The Uniform Percentage of Value used to establish assessments in your municipality was: The assessor estimates the Full Market Value of this property as of July 1, 2015 was:

If you feel your assessment is too high, you have the right to seek a reduction in the future. For further information, please talk to your assessor or go to www.cattco.org/real_property. Please note that the period for filing complaints on the above assessment has passed.

Value Tax Purpose Full Value Estimate Value Exemption Exemption Tax Purpose Full Value Estimate

PROPERTY TAXE	<u>S</u>		% Change From	Taxable Assessed Value or Units	Rates per \$1000	
Taxing Purpose		Total Tax Levy	Prior Year	Tunusci i zisesseu Vuitue or einius	or per Unit	Tax Amount
County Tax - 2017		54,596,538	2.2	36,700.00	12.854959	471.78
Town Tax - 2017		486,474	0.5	36,700.00	4.152014	152.38
Famersville Fire	TOTAL	18,920	-6.8	36,700.00	.922197	33.84
If 65 or over, and this is your primary residence, you may be						
eligible for a Sr. Citizen exemption. You must apply by 3/1.						
For more information, call your assessor at 716/492-0961						

PENALTY SCHEDULE	Penalty/Interest	<u>Amount</u>	Total Due	TOTAL TAXES DUE
Due By: 01/31/2017	0.00	658.00	658.00	TOTAL TAXES DUE
02/28/2017	6.58	658.00	664.58	
03/31/2017	13.16	658.00	671.16	

\$658.00

Apply For Third Party Notification By: 12/15/2017

CHECK BOX [] AND RETURN ENTIRE BILL FOR RECEIPT

Bill No. 000248 2017 TOWN & COUNTY TAXES 044200 23.002-1-5.2 RECEIVER'S STUB Freedom Town of: Pay By: 01/31/2017 **Bank Code** 0.00 658.00 658.00 School: Cuba-Rush Cent 02/28/2017 6.58 658.00 664.58 Property Address: B&S Rd TOTAL TAXES DUE 03/31/2017 658.00 671.16 13.16 \$658.00

Cook Ronald H 77 Montbleu Dr Getzville, NY 14068



* For Fiscal Year 01/01/2017 to 12/31/2017

MAKE CHECKS PAYABLE TO:

* Warrant Date 01/01/2017

Bill No. Sequence No. Page No.

1.65

000249

254 1 of 1

SWIS S/B/L ADDRESS & LEGAL DESCRIPTION & CK DIGIT TO PAY IN PERSON

Freedom Tax Collector 1188 Eagle Street POB 89

716-492-0961 ext 1

1188 Eagle St Mon 9:00AM-1PM Wed noon-3PM (Jan only) Sandusky, NY 14133 Thurs 12-3PM (Jan only) & 6-8 Fri 9:00AM-1PM

Cook Susan

2451 California Hill Rd Delevan, NY 14042-9646

13.002-1-24.13 044200

Address: 2451 California Hill Rd

Town of: Freedom

School: Yorkshire/pioneer

NYS Tax & Finance School District Code:

210 - 1 Family Res Roll Sect. 1

Parcel Acreage:

Account No.

Bank Code

CNTY 21,300,484 **Estimated State Aid:** 66,000

TOWN 92,000

PROPERTY TAXPAYER'S BILL OF RIGHTS

The Total Assessed Value of this property is:

The Uniform Percentage of Value used to establish assessments in your municipality was: 100.00 The assessor estimates the Full Market Value of this property as of July 1, 2015 was: 66,000

Sat 9:00AM - Noon

If you feel your assessment is too high, you have the right to seek a reduction in the future. For further information, please talk to your assessor or go to www.cattco.org/real_property. Please note that the period for filing complaints on the above assessment has passed.

For more information, call your assessor at 716/492-0961

Value Tax Purpose Full Value Estimate Value Exemption Exemption Tax Purpose Full Value Estimate

PROPERTY TAXES Taxing Purpose	<u>S</u>	Total Tax Levy	% Change From Prior Year	Taxable Assessed Value or Units	Rates per \$1000 or per Unit	Tor Amount
raxing rurpose		Total Tax Levy	rrior rear		or per Unit	Tax Amount
County Tax - 2017		54,596,538	2.2	66,000.00	12.854959	848.43
Town Tax - 2017		486,474	0.5	66,000.00	4.152014	274.03
Delevan Fire	TOTAL	10,000	0.0	66,000.00	.422232	27.87
If 65 or over, and this is your primary residence, you may be						
eligible for a Sr. Citizen exemption. You must apply by 3/1.						

Property description(s): 29 06 04

PENALT	Y SCHEDULE	Penaity/Interest	<u>Amount</u>	Total Due
Due By:	01/31/2017	0.00	1,150.33	1,150.33
	02/28/2017	11.50	1,150.33	1,161.83
	03/31/2017	23.01	1,150.33	1,173.34

TOTAL TAXES DUE

\$1,150.33

Apply For Third Party Notification By: 12/15/2017

CHECK BOX [] AND RETURN ENTIRE BILL FOR RECEIPT

Bill No. 000249 2017 TOWN & COUNTY TAXES 044200 13.002-1-24.13 RECEIVER'S STUB Town of: Freedom Pay By: 01/31/2017 **Bank Code** 0.00 1.150.33 1.150.33 School: Yorkshire/pioneer 02/28/2017 11.50 1,150.33 1,161.83 Property Address: 2451 California Hill Rd TOTAL TAXES DUE 03/31/2017 1,150.33 1,173.34 23.01 \$1,150.33

Cook Susan

2451 California Hill Rd Delevan, NY 14042-9646



* For Fiscal Year 01/01/2017 to 12/31/2017

* Warrant Date 01/01/2017

Bill No. Sequence No.

000250 255

Page No.

1 of 1

MAKE CHECKS PAYABLE TO:

Freedom Tax Collector 1188 Eagle Street POB 89 Sandusky, NY 14133

716-492-0961 ext 1

TO PAY IN PERSON

1188 Eagle St Mon 9:00AM-1PM Wed noon-3PM (Jan only) Thurs 12-3PM (Jan only) & 6-8 Fri 9:00AM-1PM

Sat 9:00AM - Noon

Cooney Peter B 10987 Galen Hill Rd Freedom, NY 14065

SWIS S/B/L ADDRESS & LEGAL DESCRIPTION & CK DIGIT

14.003-1-7 044200

Address: 10997 Galen Hill Rd

Town of: Freedom

School: Yorkshire/pioneer

NYS Tax & Finance School District Code:

231.000

100.00

231.000

280 - Res Multiple Roll Sect. 1

Parcel Acreage: 151.86 Account No. 0139

Estimated State Aid:

Bank Code

CNTY 21,300,484

TOWN 92,000

PROPERTY TAXPAYER'S BILL OF RIGHTS

The Total Assessed Value of this property is:

The Uniform Percentage of Value used to establish assessments in your municipality was:

The assessor estimates the Full Market Value of this property as of July 1, 2015 was:

If you feel your assessment is too high, you have the right to seek a reduction in the future. For further information, please talk to your assessor or go to www.cattco.org/real_property. Please note that the period for filing complaints

on the above assessment has passed.

Value Tax Purpose Full Value Estimate Value Exemption Exemption Tax Purpose Full Value Estimate

PROPERTY TAXES Taxing Purpose	<u>s</u>	Total Tax Levy	% Change From Prior Year	Taxable Assessed Value or Units	Rates per \$1000 or per Unit	Tax Amount
1 axing 1 ut post		Total Tax Levy	11101 1 Ca1		or per cint	1 ax Amount
County Tax - 2017		54,596,538	2.2	231,000.00	12.854959	2,969.50
Town Tax - 2017		486,474	0.5	231,000.00	4.152014	959.12
Famersville Fire	TOTAL	18,920	-6.8	231,000.00	.922197	213.03
If 65 or over, and this is your primary residence, you may be						
eligible for a Sr. Citizen exemption. You must apply by 3/1.						
For more information, call your assessor at 716/492-0961						

Property description(s): 28 06 03

Penaity/Interest	Amount	<u> 1 otai Due</u>
0.00	4,141.65	4,141.65
41.42	4,141.65	4,183.07
82.83	4,141.65	4,224.48
	0.00 41.42	0.00 4,141.65 41.42 4,141.65

TOTAL TAXES DUE

\$4,141.65

Apply For Third Party Notification By: 12/15/2017

10997 Galen Hill Rd

CHECK BOX [] AND RETURN ENTIRE BILL FOR RECEIPT

2017 TOWN & COUNTY TAXES RECEIVER'S STUB Town of: Freedom School: Yorkshire/pioneer

Pay By: 01/31/2017 02/28/2017 03/31/2017

0.00 4.141.65 41.42 4,141.65 82.83 4,141.65 4.141.65 4,183.07 4,224.48

Bill No. 000250 044200 14.003-1-7

Bank Code

TOTAL TAXES DUE \$4,141.65

Cooney Peter B 10987 Galen Hill Rd Freedom, NY 14065

Property Address:



* For Fiscal Year 01/01/2017 to 12/31/2017

* Warrant Date 01/01/2017

Bill No. Sequence No.

000251 256

Page No. 1 of 1

MAKE CHECKS PAYABLE TO:

Freedom Tax Collector 1188 Eagle Street POB 89 Sandusky, NY 14133

716-492-0961 ext 1

TO PAY IN PERSON

Sat 9:00AM - Noon

1188 Eagle St Mon 9:00AM-1PM Wed noon-3PM (Jan only) Thurs 12-3PM (Jan only) & 6-8 Fri 9:00AM-1PM

Corwin Matthew Corwin Charlene 931 Eagle St Arcade, NY 14009

SWIS S/B/L ADDRESS & LEGAL DESCRIPTION & CK DIGIT

6.003-5-7.5 044200 Address: 931 Eagle St Town of: Freedom

School: Yorkshire/pioneer

NYS Tax & Finance School District Code:

240 - Rural res Roll Sect. 1 Parcel Acreage: 26.65

148,600

100.00

148,600

Account No. 1554

Bank Code

Estimated State Aid:

CNTY 21,300,484

TOWN 92,000

PROPERTY TAXPAYER'S BILL OF RIGHTS

The Total Assessed Value of this property is:

The Uniform Percentage of Value used to establish assessments in your municipality was: The assessor estimates the Full Market Value of this property as of July 1, 2015 was:

If you feel your assessment is too high, you have the right to seek a reduction in the future. For further information, please talk to your assessor or go to www.cattco.org/real_property. Please note that the period for filing complaints on the above assessment has passed.

Value Tax Purpose Full Value Estimate Value Exemption Exemption Tax Purpose Full Value Estimate

PROPERTY TAXE	<u>ES</u>		% Change From	Taxable Assessed Value or Units	Rates per \$1000	
Taxing Purpose		Total Tax Levy	Prior Year		or per Unit	Tax Amount
County Tax - 2017		54,596,538	2.2	148,600.00	12.854959	1,910.25
Town Tax - 2017		486,474	0.5	148,600.00	4.152014	616.99
School Relevy						1,257.56
Arcade Fire	TOTAL	45,669	-13.8	148,600.00	.542396	80.60
If 65 or over, and this is your primary residence, you may be						
eligible for a Sr. Citizen exemption. You must apply by 3/1.						
For more information, call your assessor at 716/492-0961						

Property description(s): 31 06 03

Penalty/Interest	Amount	<u> 1 otal Due</u>	
0.00	3,865.40	3,865.40	
38.65	3,865.40	3,904.05	
77.31	3,865.40	3,942.71	
	0.00 38.65	0.00 3,865.40 38.65 3,865.40	

TOTAL TAXES DUE

\$3,865.40

Apply For Third Party Notification By: 12/15/2017

931 Eagle St

CHECK BOX [] AND RETURN ENTIRE BILL FOR RECEIPT

2017 TOWN & COUNTY TAXES RECEIVER'S STUB Town of: Freedom 0.00 School: Yorkshire/pioneer

Pay By: 01/31/2017 02/28/2017 03/31/2017

3.865.40 38.65 3,865.40 77.31 3,865.40 3.865.40 3,904.05 3,942.71

Bill No. 000251 044200 6.003-5-7.5

Bank Code

TOTAL TAXES DUE

\$3,865.40

Corwin Matthew Corwin Charlene 931 Eagle St Arcade, NY 14009

Property Address:



* For Fiscal Year 01/01/2017 to 12/31/2017

* Warrant Date 01/01/2017

Bill No. Sequence No.

000252 257

Page No. 1 of 1

MAKE CHECKS PAYABLE TO:

Freedom Tax Collector 1188 Eagle Street POB 89 Sandusky, NY 14133

716-492-0961 ext 1

TO PAY IN PERSON

1188 Eagle St Mon 9:00AM-1PM Wed noon-3PM (Jan only) Thurs 12-3PM (Jan only) & 6-8

Fri 9:00AM-1PM Sat 9:00AM - Noon

Cottrill William P., as Trus The Crystal Lake Trust 216 Noth St

Daytona, FL 32114

SWIS S/B/L ADDRESS & LEGAL DESCRIPTION & CK DIGIT

14.019-1-6 044200

Address: 10652 Crystal Lake Rd

Town of: Freedom

School: Yorkshire/pioneer

NYS Tax & Finance School District Code:

65,000

100.00

65,000

260 - Seasonal res Roll Sect. 1 **Parcel Dimensions:**

Account No. 0221

116.00 X 185.00

Bank Code

Estimated State Aid:

CNTY 21,300,484

TOWN 92,000

PROPERTY TAXPAYER'S BILL OF RIGHTS

The Total Assessed Value of this property is:

The Uniform Percentage of Value used to establish assessments in your municipality was: The assessor estimates the Full Market Value of this property as of July 1, 2015 was:

If you feel your assessment is too high, you have the right to seek a reduction in the future. For further information, please talk to your assessor or go to www.cattco.org/real_property. Please note that the period for filing complaints

on the above assessment has passed.

Exemption	Value	Tax Purpose	Full Value Estimate	Exemption	Value	Tax Purpose	Full Value Estimate
Exchiption	V arac	Tax Turpose	I dil Valde Estillate	Excliption	v aruc	Tax Turpose	Tull value Estillate

PROPERTY TAXES	<u>S</u>		% Change From	Taxable Assessed Value or Units	Rates per \$1000	
Taxing Purpose		Total Tax Levy	Prior Year		or per Unit	Tax Amount
County Tax - 2017		54,596,538	2.2	65,000.00	12.854959	835.57
Town Tax - 2017		486,474	0.5	65,000.00	4.152014	269.88
Famersville Fire	TOTAL	18,920	-6.8	65,000.00	.922197	59.94
If 65 or over, and this is your primary residence, you may be						
eligible for a Sr. Citizen exemption. You must apply by 3/1.						
For more information, call your assessor at 716/492-0961						

Property description(s): 18 06 03

PENALTY SCHEDULE	renaity/interest	Amount	1 otal Due
Due By: 01/31/2017	0.00	1,165.39	1,165.39
02/28/2017	11.65	1,165.39	1,177.04
03/31/2017	23.31	1,165.39	1,188.70

TOTAL TAXES DUE

\$1,165.39

Apply For Third Party Notification By: 12/15/2017

CHECK BOX [] AND RETURN ENTIRE BILL FOR RECEIPT

Bill No. 000252 2017 TOWN & COUNTY TAXES RECEIVER'S STUB 044200 14.019-1-6 Town of: Freedom Pay By: 01/31/2017 **Bank Code** 0.00 1.165.39 1.165.39 School: Yorkshire/pioneer 02/28/2017 11.65 1,165.39 1,177.04 Property Address: TOTAL TAXES DUE 10652 Crystal Lake Rd 03/31/2017 1,165.39 1,188.70 23.31 \$1,165.39

Cottrill William P., as Trus The Crystal Lake Trust 216 Noth St Daytona, FL 32114



* For Fiscal Year 01/01/2017 to 12/31/2017

* Warrant Date 01/01/2017

Bill No. Sequence No.

000253 258

Page No.

1 of 1

MAKE CHECKS PAYABLE TO:

Freedom Tax Collector 1188 Eagle Street POB 89 Sandusky, NY 14133

716-492-0961 ext 1

TO PAY IN PERSON

1188 Eagle St Mon 9:00AM-1PM Wed noon-3PM (Jan only) Thurs 12-3PM (Jan only) & 6-8

Fri 9:00AM-1PM Sat 9:00AM - Noon

303 Court Street

Little Valley, NY 14755

COUNTY OF CATTARAUGUS

SWIS S/B/L ADDRESS & LEGAL DESCRIPTION & CK DIGIT

14.004-1-14.2 044200

Address: 10837 E Counyt Line/Tower Rd

Town of: Freedom

School: Yorkshire/pioneer

NYS Tax & Finance School District Code:

95,800

100.00

95,800

210 - 1 Family Res Roll Sect. 1

Parcel Acreage: 4.95

Account No.

Bank Code

CNTY 21,300,484 **Estimated State Aid:**

TOWN 92,000

PROPERTY TAXPAYER'S BILL OF RIGHTS

The Total Assessed Value of this property is:

The Uniform Percentage of Value used to establish assessments in your municipality was: The assessor estimates the Full Market Value of this property as of July 1, 2015 was:

If you feel your assessment is too high, you have the right to seek a reduction in the future. For further information,

please talk to your assessor or go to www.cattco.org/real_property. Please note that the period for filing complaints on the above assessment has passed.

Value Tax Purpose Full Value Estimate Value Exemption Exemption Tax Purpose Full Value Estimate

PROPERTY TAXE Taxing Purpose	<u>ES</u>	Total Tax Levy	% Change From <u>Prior Year</u>	Taxable Assessed Value or Units	Rates per \$1000 or per Unit	Tax Amount
County Tax - 2017		54,596,538	2.2	95,800.00	12.854959	1,231.51
Town Tax - 2017		486,474	0.5	95,800.00	4.152014	397.76
School Relevy						1,423.89
Arcade Fire	TOTAL	45,669	-13.8	95,800.00	.542396	51.96
If 65 or over, and thi	is is your prima	ry residence, you may be				

eligible for a Sr. Citizen exemption. You must apply by 3/1. For more information, call your assessor at 716/492-0961 Taxes from one or more prior levies remain due and owing. For payment information contact the County Treasurers

Office at 716/701-3296 or 716/938-2290.

CONTINUED FAILURE TO PAY ALL OF THE TAXES LEVIED AGAINST THE

PROPERTY WILL RESULT IN THE LOSS OF YOUR PROPERTY.

Property description(s): 04 06 03

PENALTY SCHEDULE	Penalty/Interest	<u>Amount</u>	Total Due	TOTAL T
Due By: 01/31/2017	0.00	3,105.12	3,105.12	TOTAL TA
02/28/2017	31.05	3,105.12	3,136.17	
03/31/2017	62.10	3,105.12	3,167.22	

AXES DUE

\$3,105.12

Apply For Third Party Notification By: 12/15/2017

CHECK BOX [] AND RETURN ENTIRE BILL FOR RECEIPT

2017 TOWN & COUNTY TAXES RECEIVER'S STUB Freedom

Yorkshire/pioneer

10837 E Counyt Line/Tower Rd

Pay By: 01/31/2017

0.00 02/28/2017 31.05 03/31/2017 62.10

3.105.12 3,105.12 3,136.17 3,105.12 3,167.22 Bill No. 000253 044200 14.004-1-14.2

3,105.12 Bank Code

TOTAL TAXES DUE \$3,105.12

** Prior Taxes Due **

COUNTY OF CATTARAUGUS

303 Court Street Little Valley, NY 14755

Town of:

School:

Property Address:



* For Fiscal Year 01/01/2017 to 12/31/2017

* Warrant Date 01/01/2017

Bill No. Sequence No.

Page No.

000254 259

1 of 1

MAKE CHECKS PAYABLE TO:

Freedom Tax Collector 1188 Eagle Street POB 89 Sandusky, NY 14133

716-492-0961 ext 1

TO PAY IN PERSON

Sat 9:00AM - Noon

1188 Eagle St Mon 9:00AM-1PM Wed noon-3PM (Jan only) Thurs 12-3PM (Jan only) & 6-8 Fri 9:00AM-1PM

Covert Willard Covert Patricia 5592 Minor Rd Warsaw, NY 14569

SWIS S/B/L ADDRESS & LEGAL DESCRIPTION & CK DIGIT

6.003-1-31 044200 Address: 11779 Rte 98 Town of: Freedom

School: Yorkshire/pioneer

NYS Tax & Finance School District Code: Roll Sect. 1

240 - Rural res Parcel Acreage: 16.55

113,400

100.00

113,400

Account No. 0142

Bank Code

CNTY 21,300,484 **Estimated State Aid:**

TOWN 92,000

PROPERTY TAXPAYER'S BILL OF RIGHTS

The Total Assessed Value of this property is:

The Uniform Percentage of Value used to establish assessments in your municipality was: The assessor estimates the Full Market Value of this property as of July 1, 2015 was:

If you feel your assessment is too high, you have the right to seek a reduction in the future. For further information, please talk to your assessor or go to www.cattco.org/real_property. Please note that the period for filing complaints

on the above assessment has passed.

Exemption	Value Tax Purpose	Full Value Estimate	Exemption	<u>Value</u> <u>Tax Purpose</u>	Full Value Estimate
------------------	-------------------	---------------------	------------------	---------------------------------	---------------------

PROPERTY TAXES		% Change From	Taxable Assessed Value or Units	Rates per \$1000	
Taxing Purpose	Total Tax Levy	Prior Year		or per Unit	Tax Amount
County Tax - 2017	54,596,538	2.2	113,400.00	12.854959	1,457.75
Town Tax - 2017	486,474	0.5	113,400.00	4.152014	470.84
Arcade Fire To	OTAL 45,669	-13.8	113,400.00	.542396	61.51
If 65 or over, and this is your primary residence, you may be					
eligible for a Sr. Citizen exemption. You must apply by 3/1.					
For more information, cal	ll your assessor at 716/492-0961				

Property description(s): 07 06 04

CHEDULE I	enaity/interest	Amount	Total Due
31/2017	0.00	1,990.10	1,990.10
28/2017	19.90	1,990.10	2,010.00
31/2017	39.80	1,990.10	2,029.90
	31/2017 28/2017	31/2017 0.00 28/2017 19.90	31/2017 0.00 1,990.10 28/2017 19.90 1,990.10

TOTAL TAXES DUE

\$1,990.10

Apply For Third Party Notification By: 12/15/2017

CHECK BOX [] AND RETURN ENTIRE BILL FOR RECEIPT

Bill No. 000254 2017 TOWN & COUNTY TAXES RECEIVER'S STUB 044200 6.003-1-31 Town of: Freedom Pay By: 01/31/2017 **Bank Code** 0.00 1,990.10 1,990.10 School: Yorkshire/pioneer 02/28/2017 19.90 1,990.10 2,010.00 Property Address: 11779 Rte 98 TOTAL TAXES DUE 03/31/2017 39.80 1,990.10 2,029.90 \$1,990.10

Covert Willard Covert Patricia 5592 Minor Rd Warsaw, NY 14569



* For Fiscal Year 01/01/2017 to 12/31/2017

* Warrant Date 01/01/2017

Bill No. Sequence No.

000255 260

Page No. 1 of 1

MAKE CHECKS PAYABLE TO:

Freedom Tax Collector 1188 Eagle Street POB 89 Sandusky, NY 14133

716-492-0961 ext 1

TO PAY IN PERSON

1188 Eagle St Mon 9:00AM-1PM Wed noon-3PM (Jan only) Thurs 12-3PM (Jan only) & 6-8

Fri 9:00AM-1PM Sat 9:00AM - Noon

Crabb Oil And Propane Inc. 2440 Sheridan Dr Ste 301

2440 Sheridan Dr Ŝte 301 Tonawanda, NY 14151-0268 SWIS S/B/L ADDRESS & LEGAL DESCRIPTION & CK DIGIT

044200 5.004-1-15.7 Address: 11951 Rte 98 **Town of:** Freedom

School: Yorkshire/pioneer

NYS Tax & Finance School District Code:

147,200

100.00

441 - Fuel Store&D Roll Sect. 1
Parcel Acreage: 2.67

Parcel Acreage: Account No. 1164

Bank Code

Estimated State Aid:

CNTY 21,300,484

TOWN 92,000

PROPERTY TAXPAYER'S BILL OF RIGHTS

The Total Assessed Value of this property is:

The **Uniform Percentage of Value** used to establish assessments in your municipality was: The assessor estimates the **Full Market Value** of this property **as of July 1, 2015 was:**

The assessor estimates the **Full Market Value** of this property **as of July 1, 2015 was:** 147,200

If you feel your assessment is too high, you have the right to seek a reduction in the future. For further information, please talk to your assessor or go to www.cattco.org/real_property. Please note that the period for filing complaints

on the above assessment has passed.

For more information, call your assessor at 716/492-0961

Exemption Value Tax Purpose Full Value Estimate **Exemption** Value Tax Purpose Full Value Estimate

PROPERTY TAXES <u>Taxing Purpose</u>		Total Tax Levy	% Change From <u>Prior Year</u>	Taxable Assessed Value or Units	Rates per \$1000 or per Unit	Tax Amount
County Tax - 2017		54,596,538	2.2	147,200.00	12.854959	1,892.25
Town Tax - 2017		486,474	0.5	147,200.00	4.152014	611.18
Arcade Fire	TOTAL	45,669	-13.8	147,200.00	.542396	79.84
If 65 or over, and this is your primary residence, you may be						
eligible for a Sr. Citizen exemption. You must apply by 3/1.						

Property description(s): 08/16 06 04

Penaity/Interest	Amount	<u> 1 otal Due</u>
0.00	2,583.27	2,583.27
25.83	2,583.27	2,609.10
51.67	2,583.27	2,634.94
	0.00 25.83	0.00 2,583.27 25.83 2,583.27

TOTAL TAXES DUE

\$2,583.27

Apply For Third Party Notification By: 12/15/2017

Taxes paid by _____CA CH

CHECK BOX [] AND RETURN ENTIRE BILL FOR RECEIPT

Bill No. 2017 TOWN & COUNTY TAXES 000255 044200 5.004-1-15.7 RECEIVER'S STUB Town of: Freedom Pay By: 01/31/2017 **Bank Code** 0.00 2.583.27 2,583,27 School: Yorkshire/pioneer 02/28/2017 25.83 2,583.27 2,609.10 Property Address: 11951 Rte 98 TOTAL TAXES DUE 03/31/2017 51.67 2,634.94 2.583.27 \$2,583.27

Crabb Oil And Propane Inc. 2440 Sheridan Dr Ste 301 Tonawanda, NY 14151-0268



* For Fiscal Year 01/01/2017 to 12/31/2017

* Warrant Date 01/01/2017

Bill No. Sequence No. Page No.

000256 261

1 of 1

MAKE CHECKS PAYABLE TO:

Freedom Tax Collector 1188 Eagle Street POB 89 Sandusky, NY 14133

716-492-0961 ext 1

TO PAY IN PERSON

Sat 9:00AM - Noon

1188 Eagle St Mon 9:00AM-1PM Wed noon-3PM (Jan only) Thurs 12-3PM (Jan only) & 6-8 Fri 9:00AM-1PM

Crane Frederick Jr Crane Tracy 11332 Route 98 Freedom, NY 14065

SWIS S/B/L ADDRESS & LEGAL DESCRIPTION & CK DIGIT

14.001-3-1.3 044200 Address: 11332 Rte 98 Town of: Freedom

Yorkshire/pioneer School:

NYS Tax & Finance School District Code:

82,000

210 - 1 Family Res Roll Sect. 1 1.65

Parcel Acreage: Account No.

Bank Code

Estimated State Aid:

CNTY 21,300,484

TOWN 92,000

PROPERTY TAXPAYER'S BILL OF RIGHTS

The Total Assessed Value of this property is:

The Uniform Percentage of Value used to establish assessments in your municipality was: 100.00 The assessor estimates the Full Market Value of this property as of July 1, 2015 was: 82,000

If you feel your assessment is too high, you have the right to seek a reduction in the future. For further information, please talk to your assessor or go to www.cattco.org/real_property. Please note that the period for filing complaints on the above assessment has passed.

Value Tax Purpose Full Value Estimate Value Exemption Exemption Tax Purpose Full Value Estimate

PROPERTY TAXE	E <u>S</u>		% Change From	Taxable Assessed Value or Units	Rates per \$1000		
Taxing Purpose		Total Tax Levy	Prior Year	Tunuse Tablessed Value of Chills	or per Unit	Tax Amount	
County Tax - 2017		54,596,538	2.2	82,000.00	12.854959	1,054.11	
Town Tax - 2017		486,474	0.5	82,000.00	4.152014	340.47	
Arcade Fire	TOTAL	45,669	-13.8	82,000.00	.542396	44.48	
If 65 or over, and the	If 65 or over, and this is your primary residence, you may be						
eligible for a Sr. Citizen exemption. You must apply by 3/1.							
For more informatio	For more information, call your assessor at 716/492-0961						

Property description(s): 37 06 03

PENALTY S	CHEDULE	Penalty/Interest	<u>Amount</u>	Total Due
Due By: 01/3	31/2017	0.00	1,439.06	1,439.06
02/2	28/2017	14.39	1,439.06	1,453.45
03/3	31/2017	28.78	1,439.06	1,467.84

TOTAL TAXES DUE

\$1,439.06

Apply For Third Party Notification By: 12/15/2017

CHECK BOX [] AND RETURN ENTIRE BILL FOR RECEIPT

Bill No. 000256 2017 TOWN & COUNTY TAXES 044200 14.001-3-1.3 RECEIVER'S STUB Town of: Freedom Pay By: 01/31/2017 **Bank Code** 0.00 1,439.06 1,439.06 School: Yorkshire/pioneer 02/28/2017 14.39 1,439.06 1,453.45 Property Address: 11332 Rte 98 TOTAL TAXES DUE 03/31/2017 28.78 1,439.06 1,467.84 \$1,439.06

Crane Frederick Jr Crane Tracy 11332 Route 98 Freedom, NY 14065



* For Fiscal Year 01/01/2017 to 12/31/2017

* Warrant Date 01/01/2017

Bill No. Sequence No.

Page No.

000257

262 1 of 1

MAKE CHECKS PAYABLE TO:

Freedom Tax Collector 1188 Eagle Street POB 89 Sandusky, NY 14133

TO PAY IN PERSON 1188 Eagle St Mon 9:00AM-1PM Wed noon-3PM (Jan only)

Thurs 12-3PM (Jan only) & 6-8

Fri 9:00AM-1PM Sat 9:00AM - Noon

716-492-0961 ext 1

Crown Castle USA Inc Powell Kevin Property Tax Dept 4017 Washington Rd PO Box 353 McMurray, PA 15317

5.004-1-29./3 044200 Address: Bixby Hill Rd Town of: Freedom

School: Yorkshire/pioneer

NYS Tax & Finance School District Code: 836 - Telecom. eq. Roll Sect. 1

250,000

100.00

250,000

SWIS S/B/L ADDRESS & LEGAL DESCRIPTION & CK DIGIT

Parcel Acreage: 5.00

Account No.

Bank Code

Estimated State Aid:

CNTY 21,300,484

TOWN 92,000

PROPERTY TAXPAYER'S BILL OF RIGHTS

The Total Assessed Value of this property is:

The Uniform Percentage of Value used to establish assessments in your municipality was: The assessor estimates the Full Market Value of this property as of July 1, 2015 was:

If you feel your assessment is too high, you have the right to seek a reduction in the future. For further information, please talk to your assessor or go to www.cattco.org/real_property. Please note that the period for filing complaints

on the above assessment has passed.

For more information, call your assessor at 716/492-0961

Value Tax Purpose Full Value Estimate Value Exemption Exemption Tax Purpose Full Value Estimate

PROPERTY TAXE	<u>S</u>		% Change From	Taxable Assessed Value or Units	Rates per \$1000		
Taxing Purpose		Total Tax Levy	Prior Year	Tunus Tabbesseu Vuide 62 Cinus	or per Unit	Tax Amount	
County Tax - 2017		54,596,538	2.2	250,000.00	12.854959	3,213.74	
Town Tax - 2017		486,474	0.5	250,000.00	4.152014	1,038.00	
Delevan Fire	TOTAL	10,000	0.0	250,000.00	.422232	105.56	
If 65 or over, and this is your primary residence, you may be							
eligible for a Sr. Citi	eligible for a Sr. Citizen exemption. You must apply by 3/1.						

PENALTY SCHEDULE		Penalty/Interest	Amount	Total Due
Due By:	01/31/2017	0.00	4,357.30	4,357.30
	02/28/2017	43.57	4,357.30	4,400.87
	03/31/2017	87.15	4,357.30	4,444.45

TOTAL TAXES DUE

\$4,357.30

Apply For Third Party Notification By: 12/15/2017

CHECK BOX [] AND RETURN ENTIRE BILL FOR RECEIPT

2017 TOWN & COUNTY TAXES RECEIVER'S STUB

03/31/2017

Pay By: 01/31/2017 0.00 4.357.30 02/28/2017 43.57 4,357.30

87.15

4.357.30 4,400.87 4,444.45

Bill No. 000257 044200 5.004-1-29./3

Bank Code

TOTAL TAXES DUE

\$4,357.30

Crown Castle USA Inc Powell Kevin Property Tax Dept 4017 Washington Rd PO Box 353 McMurray, PA 15317

Town of:

School:

Property Address:

Freedom

Yorkshire/pioneer

Bixby Hill Rd



4,357.30

* For Fiscal Year 01/01/2017 to 12/31/2017

* Warrant Date 01/01/2017

Bill No. Sequence No.

000258

263

Page No. 1 of 1

MAKE CHECKS PAYABLE TO:

Freedom Tax Collector 1188 Eagle Street POB 89 Sandusky, NY 14133

716-492-0961 ext 1

TO PAY IN PERSON

1188 Eagle St Mon 9:00AM-1PM Wed noon-3PM (Jan only) Thurs 12-3PM (Jan only) & 6-8

Fri 9:00AM-1PM Sat 9:00AM - Noon

Crystal Lake Trust William Cottrill P 216 North St

Daytona Beach, FL 32114

SWIS S/B/L ADDRESS & LEGAL DESCRIPTION & CK DIGIT

044200 14.004-1-30 Address: 10633 Rte 98 Town of: Freedom

Yorkshire/pioneer School:

NYS Tax & Finance School District Code: 270 - Mfg housing Roll Sect. 1

18,700

100.00

18,700

Parcel Dimensions: 59.70 X 240.00

Account No.

Bank Code

Estimated State Aid:

CNTY 21,300,484

TOWN 92,000

PROPERTY TAXPAYER'S BILL OF RIGHTS

The Total Assessed Value of this property is:

The Uniform Percentage of Value used to establish assessments in your municipality was:

The assessor estimates the Full Market Value of this property as of July 1, 2015 was:

If you feel your assessment is too high, you have the right to seek a reduction in the future. For further information, please talk to your assessor or go to www.cattco.org/real_property. Please note that the period for filing complaints on the above assessment has passed.

Value Tax Purpose Full Value Estimate Value Exemption Exemption Tax Purpose Full Value Estimate

PROPERTY TAXES		% Change From	Taxable Assessed Value or Units	Rates per \$1000		
Taxing Purpose	Total Tax Levy	Prior Year		or per Unit	Tax Amount	
County Tax - 2017	54,596,538	2.2	18,700.00	12.854959	240.39	
Town Tax - 2017	486,474	0.5	18,700.00	4.152014	77.64	
Famersville Fire TOTAL	18,920	-6.8	18,700.00	.922197	17.25	
If 65 or over, and this is your primary residence, you may be						
eligible for a Sr. Citizen exemption. You must apply by 3/1.						
For more information, call your assessor at 716/492-0961						

Property description(s): 19 06 03

Penalty/Interest	<u>Amount</u>	Total Due
0.00	335.28	335.28
3.35	335.28	338.63
6.71	335.28	341.99
	0.00 3.35	0.00 335.28 3.35 335.28

TOTAL TAXES DUE

\$335.28

Apply For Third Party Notification By: 12/15/2017

CHECK BOX [] AND RETURN ENTIRE BILL FOR RECEIPT

Bill No. 2017 TOWN & COUNTY TAXES 000258 044200 RECEIVER'S STUB 14.004-1-30 Town of: Freedom Pay By: 01/31/2017 **Bank Code** 0.00 335.28 335.28 School: Yorkshire/pioneer 02/28/2017 3.35 335.28 338.63 Property Address: 10633 Rte 98 TOTAL TAXES DUE 03/31/2017 6.71 335.28 341.99 \$335.28

Crystal Lake Trust William Cottrill P 216 North St Daytona Beach, FL 32114



* For Fiscal Year 01/01/2017 to 12/31/2017

* Warrant Date 01/01/2017

Bill No. Sequence No.

000259

Page No.

264 1 of 1

MAKE CHECKS PAYABLE TO:

Freedom Tax Collector 1188 Eagle Street POB 89 Sandusky, NY 14133

716-492-0961 ext 1

TO PAY IN PERSON 1188 Eagle St Mon 9:00AM-1PM Wed noon-3PM (Jan only) Thurs 12-3PM (Jan only) & 6-8

Fri 9:00AM-1PM Sat 9:00AM - Noon

Crystal Lake Trust Cottrill William P 216 North St

Daytona Beach, FL 32114

SWIS S/B/L ADDRESS & LEGAL DESCRIPTION & CK DIGIT

14.019-1-5 044200

Address: 10658 Crystal Lake Rd

Town of: Freedom

School: Yorkshire/pioneer

NYS Tax & Finance School District Code:

45,800

260 - Seasonal res Roll Sect. 1

Parcel Dimensions: 50.00 X 221.00

Account No.

Bank Code

Estimated State Aid:

CNTY 21,300,484

TOWN 92,000

PROPERTY TAXPAYER'S BILL OF RIGHTS The Total Assessed Value of this property is:

The Uniform Percentage of Value used to establish assessments in your municipality was:

100.00 The assessor estimates the Full Market Value of this property as of July 1, 2015 was: 45,800

If you feel your assessment is too high, you have the right to seek a reduction in the future. For further information, please talk to your assessor or go to www.cattco.org/real_property. Please note that the period for filing complaints on the above assessment has passed.

For more information, call your assessor at 716/492-0961

Value Tax Purpose Full Value Estimate Value Exemption Exemption Tax Purpose Full Value Estimate

PROPERTY TAXES	<u>S</u>		% Change From	Taxable Assessed Value or Units	Rates per \$1000	
Taxing Purpose		Total Tax Levy	Prior Year	Tunuse Tablessed Value of Chills	or per Unit	Tax Amount
County Tax - 2017		54,596,538	2.2	45,800.00	12.854959	588.76
Town Tax - 2017		486,474	0.5	45,800.00	4.152014	190.16
Famersville Fire	TOTAL	18,920	-6.8	45,800.00	.922197	42.24
If 65 or over, and this is your primary residence, you may be						
eligible for a Sr. Citizen exemption. You must apply by 3/1.						

Property description(s): 19 06 03

PENALTY SCHEDU	LE <u>Penaity/Interest</u>	<u>Amount</u>	Total Due
Due By: 01/31/2017	0.00	821.16	821.16
02/28/2017	8.21	821.16	829.37
03/31/2017	16.42	821.16	837.58

TOTAL TAXES DUE

\$821.16

Apply For Third Party Notification By: 12/15/2017

CHECK BOX [] AND RETURN ENTIRE BILL FOR RECEIPT

Bill No. 000259 2017 TOWN & COUNTY TAXES 044200 RECEIVER'S STUB 14.019-1-5 Town of: Freedom Pay By: 01/31/2017 **Bank Code** 0.00 821.16 821.16 School: Yorkshire/pioneer 02/28/2017 8.21 821.16 829.37 Property Address: TOTAL TAXES DUE 10658 Crystal Lake Rd 03/31/2017 16.42 821.16 837.58 \$821.16

Crystal Lake Trust Cottrill William P 216 North St Daytona Beach, FL 32114



* For Fiscal Year 01/01/2017 to 12/31/2017

* Warrant Date 01/01/2017

Bill No. Sequence No. Page No.

000260 265

1 of 1

MAKE CHECKS PAYABLE TO:

Freedom Tax Collector 1188 Eagle Street POB 89 Sandusky, NY 14133

716-492-0961 ext 1

TO PAY IN PERSON

1188 Eagle St Mon 9:00AM-1PM Wed noon-3PM (Jan only) Thurs 12-3PM (Jan only) & 6-8

Fri 9:00AM-1PM Sat 9:00AM - Noon

Cummings Patrick M Cummings Gail M 10546 Delevan-Elton Rd Delevan, NY 14042

SWIS S/B/L ADDRESS & LEGAL DESCRIPTION & CK DIGIT

13.004-1-20.1 044200

Address: 10546 Delevan-Elton Rd

Town of: Freedom

School: Yorkshire/pioneer

NYS Tax & Finance School District Code:

110,300

100.00

110,300

210 - 1 Family Res Roll Sect. 1

Parcel Acreage:

2.89

Account No.

Estimated State Aid:

Bank Code

CNTY 21,300,484

TOWN 92,000

PROPERTY TAXPAYER'S BILL OF RIGHTS

The Total Assessed Value of this property is:

The Uniform Percentage of Value used to establish assessments in your municipality was:

The assessor estimates the Full Market Value of this property as of July 1, 2015 was:

If you feel your assessment is too high, you have the right to seek a reduction in the future. For further information, please talk to your assessor or go to www.cattco.org/real_property. Please note that the period for filing complaints on the above assessment has passed.

Value Tax Purpose Full Value Estimate Value Exemption Exemption Tax Purpose Full Value Estimate

PROPERTY TAXE	<u>S</u>		% Change From	Taxable Assessed Value or Units	Rates per \$1000			
Taxing Purpose		Total Tax Levy	Prior Year		or per Unit	Tax Amount		
County Tax - 2017		54,596,538	2.2	110,300.00	12.854959	1,417.90		
Town Tax - 2017		486,474	0.5	110,300.00	4.152014	457.97		
Delevan Fire	TOTAL	10,000	0.0	110,300.00	.422232	46.57		
If 65 or over, and this is your primary residence, you may be								
eligible for a Sr. Citizen exemption. You must apply by 3/1.								
For more information	For more information, call your assessor at 716/492-0961							

Property description(s): 27 06 04 Mobil Home PENALTY SCHEDULE Penalty/Interest

Freedom

Yorkshire/pioneer

10546 Delevan-Elton Rd

Amount **Total Due** Due By: 01/31/2017 0.00 1,922.44 1,922,44 02/28/2017 19.22 1,922.44 1,941.66 03/31/2017 38.45 1,922.44 1,960.89

TOTAL TAXES DUE

\$1,922.44

Apply For Third Party Notification By: 12/15/2017

CHECK BOX [] AND RETURN ENTIRE BILL FOR RECEIPT

2017 TOWN & COUNTY TAXES RECEIVER'S STUB

03/31/2017

Pay By: 01/31/2017 0.00 02/28/2017

1,922,44 1.922.44 19.22 1,922.44 1,941.66 38.45 1,922.44 1,960.89

Bill No. 000260 044200 13.004-1-20.1

Bank Code

TOTAL TAXES DUE

\$1,922.44

Cummings Patrick M Cummings Gail M 10546 Delevan-Elton Rd Delevan, NY 14042

Town of:

School:

Property Address:



* For Fiscal Year 01/01/2017 to 12/31/2017

* Warrant Date 01/01/2017

Bill No. Sequence No.

000261

Page No.

266 1 of 1

MAKE CHECKS PAYABLE TO:

Freedom Tax Collector 1188 Eagle Street POB 89 Sandusky, NY 14133

716-492-0961 ext 1

TO PAY IN PERSON

1188 Eagle St Mon 9:00AM-1PM Wed noon-3PM (Jan only) Thurs 12-3PM (Jan only) & 6-8

Fri 9:00AM-1PM Sat 9:00AM - Noon

Curtis Derrick D. Curtis Heather L. 11980 North Rd PO Box 83 Freedom, NY 14065 SWIS S/B/L ADDRESS & LEGAL DESCRIPTION & CK DIGIT

6.004-1-4.7 044200 Address: 11980 North Rd Town of: Freedom

Yorkshire/pioneer School:

NYS Tax & Finance School District Code:

44,400

100.00

44,400

270 - Mfg housing Roll Sect. 1 Parcel Acreage: 2.45

Account No.

Bank Code

Estimated State Aid:

CNTY 21,300,484

TOWN 92,000

PROPERTY TAXPAYER'S BILL OF RIGHTS

The Total Assessed Value of this property is:

The Uniform Percentage of Value used to establish assessments in your municipality was: The assessor estimates the Full Market Value of this property as of July 1, 2015 was:

If you feel your assessment is too high, you have the right to seek a reduction in the future. For further information, please talk to your assessor or go to www.cattco.org/real_property. Please note that the period for filing complaints on the above assessment has passed.

Value Tax Purpose Full Value Estimate Value Exemption Exemption Tax Purpose Full Value Estimate

PROPERTY TAX Taxing Purpose	<u>ES</u>	Total Tax Levy	% Change From <u>Prior Year</u>	Taxable Assessed Value or Units	Rates per \$1000 or per Unit	Tax Amount	
County Tax - 2017		54,596,538	2.2	44,400.00	12.854959	570.76	
Town Tax - 2017		486,474	0.5	44,400.00	4.152014	184.35	
Arcade Fire	TOTAL	45,669	-13.8	44,400.00	.542396	24.08	
If 65 or over, and the	If 65 or over, and this is your primary residence, you may be						
eligible for a Sr. Citizen exemption. You must apply by 3/1.							
For more information, call your assessor at 716/492-0961							

Property description(s): 16 06 03 Ff 472.00

PENALTY SCHEDULE	Penalty/Interest	Amount	Total Due
Due By: 01/31/2017	0.00	779.19	779.19
02/28/2017	7.79	779.19	786.98
03/31/2017	15.58	779.19	794.77

TOTAL TAXES DUE

\$779.19

Apply For Third Party Notification By: 12/15/2017

CHECK BOX [] AND RETURN ENTIRE BILL FOR RECEIPT

Bill No. 000261 2017 TOWN & COUNTY TAXES 044200 RECEIVER'S STUB 6.004-1-4.7 Town of: Freedom Pay By: 01/31/2017 **Bank Code** 0.00 779.19 779.19 School: Yorkshire/pioneer 02/28/2017 7.79 779.19 786.98 Property Address: 11980 North Rd TOTAL TAXES DUE 03/31/2017 15.58 779.19 794.77 \$779.19

Curtis Derrick D. Curtis Heather L. 11980 North Rd PO Box 83 Freedom, NY 14065



* For Fiscal Year 01/01/2017 to 12/31/2017

* Warrant Date 01/01/2017

Bill No. Sequence No. Page No.

000262

267 1 of 1

MAKE CHECKS PAYABLE TO:

Freedom Tax Collector 1188 Eagle Street POB 89 Sandusky, NY 14133

716-492-0961 ext 1

TO PAY IN PERSON

1188 Eagle St Mon 9:00AM-1PM Wed noon-3PM (Jan only) Thurs 12-3PM (Jan only) & 6-8

Fri 9:00AM-1PM Sat 9:00AM - Noon

Cutler Joshua 1349 Cross Rd Freedom, NY 14065 SWIS S/B/L ADDRESS & LEGAL DESCRIPTION & CK DIGIT

23.001-1-4.7 044200 Address: 1349 Cross Rd Town of: Freedom

Yorkshire/pioneer School:

NYS Tax & Finance School District Code:

61,400

100.00

61,400

210 - 1 Family Res Roll Sect. 1 Parcel Acreage: 1.90

Account No.

Bank Code

Estimated State Aid:

CNTY 21,300,484

TOWN 92,000

PROPERTY TAXPAYER'S BILL OF RIGHTS

The Total Assessed Value of this property is:

The Uniform Percentage of Value used to establish assessments in your municipality was: The assessor estimates the Full Market Value of this property as of July 1, 2015 was:

If you feel your assessment is too high, you have the right to seek a reduction in the future. For further information, please talk to your assessor or go to www.cattco.org/real_property. Please note that the period for filing complaints

on the above assessment has passed.

Value Tax Purpose Full Value Estimate Value Exemption Exemption Tax Purpose Full Value Estimate

PROPERTY TAXES	<u>S</u>		% Change From	Taxable Assessed Value or Units	Rates per \$1000		
Taxing Purpose		Total Tax Levy	Prior Year		or per Unit	Tax Amount	
County Tax - 2017		54,596,538	2.2	61,400.00	12.854959	789.29	
Town Tax - 2017		486,474	0.5	61,400.00	4.152014	254.93	
Famersville Fire	TOTAL	18,920	-6.8	61,400.00	.922197	56.62	
If 65 or over, and this is your primary residence, you may be							
eligible for a Sr. Citizen exemption. You must apply by 3/1.							
For more information, call your assessor at 716/492-0961							

Property description(s): 34 06 03

Ff 195.30

PENALTY SCHEDULE Penalty/Interest Amount **Total Due** Due By: 01/31/2017 0.00 1.100.84 1.100.84 02/28/2017 1,100.84 1,111.85 11.01 03/31/2017 22.02 1,100.84 1,122.86

TOTAL TAXES DUE

\$1,100.84

000262

Apply For Third Party Notification By: 12/15/2017

Freedom

Yorkshire/pioneer

1349 Cross Rd

CHECK BOX [] AND RETURN ENTIRE BILL FOR RECEIPT

2017 TOWN & COUNTY TAXES RECEIVER'S STUB

Bill No. 044200 23.001-1-4.7

Pay By: 01/31/2017 0.00 1.100.84 1.100.84 02/28/2017 1,111.85

Bank Code TOTAL TAXES DUE

11.01 1,100.84 1,100.84 03/31/2017 22.02 1,122.86 \$1,100.84

Cutler Joshua 1349 Cross Rd Freedom, NY 14065

Town of:

School:

Property Address:



* For Fiscal Year 01/01/2017 to 12/31/2017

MAKE CHECKS PAYABLE TO:

* Warrant Date 01/01/2017

Bill No. Sequence No.

Page No.

000263

268 1 of 1

SWIS S/B/L ADDRESS & LEGAL DESCRIPTION & CK DIGIT TO PAY IN PERSON

Freedom Tax Collector 1188 Eagle Street POB 89 Sandusky, NY 14133

716-492-0961 ext 1

1188 Eagle St Mon 9:00AM-1PM Wed noon-3PM (Jan only) Thurs 12-3PM (Jan only) & 6-8

Fri 9:00AM-1PM Sat 9:00AM - Noon

Czarniak Henry L 10704 Sandbank Rd Freedom, NY 14065

044200 14.003-1-10 Address: 10704 Sandbank Rd

Town of: Freedom

School: Yorkshire/pioneer

NYS Tax & Finance School District Code:

35,300

100.00

270 - Mfg housing

Roll Sect. 1 5.72

Parcel Acreage: Account No.

Bank Code

Estimated State Aid:

CNTY 21,300,484

TOWN 92,000

PROPERTY TAXPAYER'S BILL OF RIGHTS

The Total Assessed Value of this property is:

The Uniform Percentage of Value used to establish assessments in your municipality was:

The assessor estimates the Full Market Value of this property as of July 1, 2015 was:

35,300 If you feel your assessment is too high, you have the right to seek a reduction in the future. For further information, please talk to your assessor or go to www.cattco.org/real_property. Please note that the period for filing complaints

on the above assessment has passed. Value Tax Purpose Full Value Estimate Value Exemption Exemption Tax Purpose Full Value Estimate

PROPERTY TAXES		% Change From	Taxable Assessed Value or Units	Rates per \$1000		
Taxing Purpose	Total Tax Levy	Prior Year		or per Unit	Tax Amount	
County Tax - 2017	54,596,538	2.2	35,300.00	12.854959	453.78	
Town Tax - 2017	486,474	0.5	35,300.00	4.152014	146.57	
Famersville Fire TOTAL	18,920	-6.8	35,300.00	.922197	32.55	
If 65 or over, and this is your primary residence, you may be						
eligible for a Sr. Citizen exemption. You must apply by 3/1.						
For more information, call your assessor at 716/402-0961						

Property description(s): 35 06 03

PENALTY SCHEDULE	Penaity/Interest	<u>Amount</u>	Total Due	
Due By: 01/31/2017	0.00	632.90	632.90	
02/28/2017	6.33	632.90	639.23	
03/31/2017	12.66	632.90	645.56	

TOTAL TAXES DUE

\$632.90

Apply For Third Party Notification By: 12/15/2017

CHECK BOX [] AND RETURN ENTIRE BILL FOR RECEIPT

Bill No. 2017 TOWN & COUNTY TAXES 000263 044200 RECEIVER'S STUB 14.003-1-10 Town of: Freedom Pay By: 01/31/2017 **Bank Code** 0.00 632.90 632.90 School: Yorkshire/pioneer 02/28/2017 6.33 632.90 639.23 Property Address: 10704 Sandbank Rd TOTAL TAXES DUE 03/31/2017 632.90 645.56 12.66 \$632.90

Czarniak Henry L 10704 Sandbank Rd Freedom, NY 14065



* For Fiscal Year 01/01/2017 to 12/31/2017

* Warrant Date 01/01/2017

Bill No. Sequence No.

Page No.

000264 269

269 1 of 1

MAKE CHECKS PAYABLE TO:

Freedom Tax Collector 1188 Eagle Street POB 89 Sandusky, NY 14133

716-492-0961 ext 1

TO PAY IN PERSON

1188 Eagle St Mon 9:00AM-1PM Wed noon-3PM (Jan only) Thurs 12-3PM (Jan only) & 6-8 Fri 9:00AM-1PM

Fri 9:00AM-1PM Sat 9:00AM - Noon

D & H Excavating Inc 11939 Rte. 98 Rte Arcade, NY 14009

SWIS S/B/L ADDRESS & LEGAL DESCRIPTION & CK DIGIT

044200 14.001-3-10.1 Address: 11124 Rte 98 **Town of:** Freedom

School: Yorkshire/pioneer

NYS Tax & Finance School District Code:

39,100

322 - Rural vac>10 **Roll Sect.** 1

35.40

Parcel Acreage:

Account No. 0528

Bank Code

Estimated State Aid:

CNTY 21,300,484

TOWN 92,000

PROPERTY TAXPAYER'S BILL OF RIGHTS

The Total Assessed Value of this property is:

The **Uniform Percentage of Value** used to establish assessments in your municipality was: 100.00

The assessor estimates the **Full Market Value** of this property **as of July 1, 2015 was:** 39,100

If you feel your assessment is too high, you have the right to seek a reduction in the future. For further information, please talk to your assessor or go to www.cattco.org/real_property. Please note that the period for filing complaints on the above assessment has passed.

on the above assessment has passed.

Exemption	Value	Tax Purpose	Full Value Estimate	Exemption	Value	Tax Purpose	Full Value Estimate
------------------	-------	-------------	---------------------	------------------	-------	-------------	---------------------

PROPERTY TAXES		% Change From	Taxable Assessed Value or Units	Rates per \$1000		
Taxing Purpose	Total Tax Levy	Prior Year		or per Unit	Tax Amount	
County Tax - 2017	54,596,538	2.2	39,100.00	12.854959	502.63	
Town Tax - 2017	486,474	0.5	39,100.00	4.152014	162.34	
Arcade Fire TOTAL	45,669	-13.8	39,100.00	.542396	21.21	
If 65 or over, and this is your primary residence, you may be						
eligible for a Sr. Citizen exemption. You must apply by 3/1.						
For more information, call your a	ssessor at 716/492-0961					

Property description(s): 29/30 06 03

PENALTY SCHEDULE	Penaity/Interest	<u>Amount</u>	Total Due
Due By: 01/31/2017	0.00	686.18	686.18
02/28/2017	6.86	686.18	693.04
03/31/2017	13.72	686.18	699.90

TOTAL TAXES DUE

\$686.18

Apply For Third Party Notification By: 12/15/2017

Taxes paid by _____CA CH

CHECK BOX [] AND RETURN ENTIRE BILL FOR RECEIPT

Bill No. 000264 2017 TOWN & COUNTY TAXES 044200 14.001-3-10.1 RECEIVER'S STUB Town of: Freedom Pay By: 01/31/2017 **Bank Code** 0.00 686.18 686.18 School: Yorkshire/pioneer 02/28/2017 6.86 686.18 693.04 Property Address: 11124 Rte 98 TOTAL TAXES DUE 03/31/2017 13.72 686.18 699.90 \$686.18

D & H Excavating Inc 11939 Rte. 98 Rte Arcade, NY 14009



* For Fiscal Year 01/01/2017 to 12/31/2017

* Warrant Date 01/01/2017

Bill No. Sequence No. Page No.

000265 270

1 of 1

MAKE CHECKS PAYABLE TO:

Freedom Tax Collector 1188 Eagle Street POB 89 Sandusky, NY 14133

716-492-0961 ext 1

TO PAY IN PERSON

1188 Eagle St Mon 9:00AM-1PM Wed noon-3PM (Jan only) Thurs 12-3PM (Jan only) & 6-8 Fri 9:00AM-1PM

Sat 9:00AM - Noon

D & H Materials, Inc 11939 Rte 98 Arcade, NY 14009

SWIS S/B/L ADDRESS & LEGAL DESCRIPTION & CK DIGIT

14.001-2-1.6 044200

Address: Mutton Hollow Rd

Town of: Freedom

School: Yorkshire/pioneer

NYS Tax & Finance School District Code:

90,800

100.00

90,800

322 - Rural vac>10 Roll Sect. 1

45.85

Parcel Acreage:

Account No. 1575

Bank Code

Estimated State Aid:

CNTY 21,300,484

TOWN 92,000

PROPERTY TAXPAYER'S BILL OF RIGHTS

The Total Assessed Value of this property is:

The Uniform Percentage of Value used to establish assessments in your municipality was: The assessor estimates the Full Market Value of this property as of July 1, 2015 was:

If you feel your assessment is too high, you have the right to seek a reduction in the future. For further information, please talk to your assessor or go to www.cattco.org/real_property. Please note that the period for filing complaints

on the above assessment has passed.

Exemption	<u>Value</u>	Tax Purpose	Full Value Estimate	<u>Exemption</u>	<u>Value</u>	Tax Purpose	Full Value Estimate

PROPERTY TAXES		% Change From	Taxable Assessed Value or Units	Rates per \$1000		
Taxing Purpose	Total Tax Levy	Prior Year		or per Unit	Tax Amount	
County Tax - 2017	54,596,538	2.2	90,800.00	12.854959	1,167.23	
Town Tax - 2017	486,474	0.5	90,800.00	4.152014	377.00	
Arcade Fire TOTAL	45,669	-13.8	90,800.00	.542396	49.25	
If 65 or over, and this is your primary residence, you may be						
eligible for a Sr. Citizen exemption. You must apply by 3/1.						
For more information, call your assessor at 716/492-0961						

Property description(s): 38 06 03

PENALTY SCHEDULE	Penaity/Interest	<u>Amount</u>	Total Due
Due By: 01/31/2017	0.00	1,593.48	1,593.48
02/28/2017	15.93	1,593.48	1,609.41
03/31/2017	31.87	1,593.48	1,625.35

TOTAL TAXES DUE

\$1,593.48

Apply For Third Party Notification By: 12/15/2017

CHECK BOX [] AND RETURN ENTIRE BILL FOR RECEIPT

Bill No. 000265 2017 TOWN & COUNTY TAXES 044200 14.001-2-1.6 RECEIVER'S STUB Freedom Town of: Pay By: 01/31/2017 **Bank Code** 0.00 1.593.48 1,593.48 School: Yorkshire/pioneer 02/28/2017 15.93 1,593.48 1,609.41 Property Address: Mutton Hollow Rd TOTAL TAXES DUE 03/31/2017 31.87 1,593.48 1,625.35 \$1,593.48

D & H Materials, Inc 11939 Rte 98 Arcade, NY 14009



* For Fiscal Year 01/01/2017 to 12/31/2017

* Warrant Date 01/01/2017

Bill No. Sequence No.

9.60

000266

Page No.

271

1 of 1

MAKE CHECKS PAYABLE TO:

Freedom Tax Collector 1188 Eagle Street POB 89 Sandusky, NY 14133

716-492-0961 ext 1

TO PAY IN PERSON

1188 Eagle St Mon 9:00AM-1PM Wed noon-3PM (Jan only) Thurs 12-3PM (Jan only) & 6-8

Fri 9:00AM-1PM Sat 9:00AM - Noon

D. Robert McKerrow Family Trus

7 Dow Rd

Freedom, NY 14065

SWIS S/B/L ADDRESS & LEGAL DESCRIPTION & CK DIGIT

044200 14.002-2-3.1 Address: Scotch Rd Town of: Freedom

Yorkshire/pioneer School:

NYS Tax & Finance School District Code:

322 - Rural vac>10 Roll Sect. 1

Parcel Acreage:

Account No.

Bank Code

CNTY 21,300,484 **Estimated State Aid:**

20,800

100.00

20,800

TOWN 92,000

PROPERTY TAXPAYER'S BILL OF RIGHTS

The Total Assessed Value of this property is:

The Uniform Percentage of Value used to establish assessments in your municipality was:

The assessor estimates the Full Market Value of this property as of July 1, 2015 was:

If you feel your assessment is too high, you have the right to seek a reduction in the future. For further information, please talk to your assessor or go to www.cattco.org/real_property. Please note that the period for filing complaints on the above assessment has passed.

Value Tax Purpose Full Value Estimate Value Exemption Exemption Tax Purpose Full Value Estimate

PROPERTY TAXE	<u>S</u>		% Change From	Taxable Assessed Value or Units	Rates per \$1000	
Taxing Purpose		Total Tax Levy	Prior Year		or per Unit	Tax Amount
County Tax - 2017		54,596,538	2.2	20,800.00	12.854959	267.38
Town Tax - 2017		486,474	0.5	20,800.00	4.152014	86.36
Arcade Fire	TOTAL	45,669	-13.8	20,800.00	.542396	11.28
If 65 or over, and this is your primary residence, you may be						
eligible for a Sr. Citizen exemption. You must apply by 3/1.						
For more information, call your assessor at 716/492-0961						

Property description(s): 06 06 03

Ff 370.00

PENALTY SCHEDULE	Penalty/Interest	Amount	Total Due	
Due By: 01/31/2017	0.00	365.02	365.02	
02/28/2017	3.65	365.02	368.67	
03/31/2017	7.30	365.02	372.32	

TOTAL TAXES DUE

\$365.02

Apply For Third Party Notification By: 12/15/2017

CHECK BOX [] AND RETURN ENTIRE BILL FOR RECEIPT

Bill No. 000266 2017 TOWN & COUNTY TAXES 044200 14.002-2-3.1 RECEIVER'S STUB Freedom Town of: 365.02 Bank Code Pay By: 01/31/2017 0.00 365.02 School: Yorkshire/pioneer 02/28/2017 3.65 365.02 368.67 Property Address: TOTAL TAXES DUE Scotch Rd 03/31/2017 7.30 365.02 372.32 \$365.02

D. Robert McKerrow Family Trus 7 Dow Rd Freedom, NY 14065

* For Fiscal Year 01/01/2017 to 12/31/2017

* Warrant Date 01/01/2017

Bill No. Sequence No.

000267 272

Page No.

1 of 1

MAKE CHECKS PAYABLE TO:

Freedom Tax Collector 1188 Eagle Street POB 89 Sandusky, NY 14133

716-492-0961 ext 1

TO PAY IN PERSON

1188 Eagle St Mon 9:00AM-1PM Wed noon-3PM (Jan only) Thurs 12-3PM (Jan only) & 6-8

Fri 9:00AM-1PM Sat 9:00AM - Noon

D. Robert McKerrow Family Trus

7 Dow Rd

Freedom, NY 14065

SWIS S/B/L ADDRESS & LEGAL DESCRIPTION & CK DIGIT

044200 14.002-2-3.4 Address: Scotch Rd Town of: Freedom

Yorkshire/pioneer School:

NYS Tax & Finance School District Code:

314 - Rural vac<10 Roll Sect. 1 Parcel Acreage: 5.00

Account No.

Bank Code

CNTY 21,300,484 **Estimated State Aid:** 14.800

100.00

14.800

TOWN 92,000

PROPERTY TAXPAYER'S BILL OF RIGHTS

The Total Assessed Value of this property is:

The Uniform Percentage of Value used to establish assessments in your municipality was: The assessor estimates the Full Market Value of this property as of July 1, 2015 was:

If you feel your assessment is too high, you have the right to seek a reduction in the future. For further information, please talk to your assessor or go to www.cattco.org/real_property. Please note that the period for filing complaints

on the above assessment has passed.

Value Tax Purpose Full Value Estimate Value Exemption Exemption Tax Purpose Full Value Estimate

PROPERTY TAXES		% Change From	Taxable Assessed Value or Units	Rates per \$1000		
Taxing Purpose	Total Tax Levy	Prior Year		or per Unit	Tax Amount	
County Tax - 2017	54,596,538	2.2	14,800.00	12.854959	190.25	
Town Tax - 2017	486,474	0.5	14,800.00	4.152014	61.45	
Arcade Fire TO	OTAL 45,669	-13.8	14,800.00	.542396	8.03	
If 65 or over, and this is your primary residence, you may be						
eligible for a Sr. Citizen exemption. You must apply by 3/1.						
For more information, call your assessor at 716/492-0961						

Property description(s): 06 06 03

Penalty/Interest	<u>Amount</u>	Total Due
0.00	259.73	259.73
2.60	259.73	262.33
5.19	259.73	264.92
	2.60	0.00 259.73 2.60 259.73

TOTAL TAXES DUE

\$259.73

Apply For Third Party Notification By: 12/15/2017

CHECK BOX [] AND RETURN ENTIRE BILL FOR RECEIPT

Bill No. 000267 2017 TOWN & COUNTY TAXES 044200 14.002-2-3.4 RECEIVER'S STUB Town of: Freedom Pay By: 01/31/2017 **Bank Code** 0.00 259.73 259.73 School: Yorkshire/pioneer 02/28/2017 2.60 259.73 262.33 Property Address: TOTAL TAXES DUE Scotch Rd 03/31/2017 259.73 264.92 5.19 \$259.73

D. Robert McKerrow Family Trus 7 Dow Rd

Freedom, NY 14065



* For Fiscal Year 01/01/2017 to 12/31/2017

* Warrant Date 01/01/2017

Bill No. Sequence No.

000268

Page No.

273

1 of 1

MAKE CHECKS PAYABLE TO:

Freedom Tax Collector 1188 Eagle Street POB 89 Sandusky, NY 14133

716-492-0961 ext 1

TO PAY IN PERSON

Sat 9:00AM - Noon

1188 Eagle St Mon 9:00AM-1PM Wed noon-3PM (Jan only) Thurs 12-3PM (Jan only) & 6-8 Fri 9:00AM-1PM

Dabolt Donald A Dabolt Jane M 381 Freedom Rd Freedom, NY 14065

SWIS S/B/L ADDRESS & LEGAL DESCRIPTION & CK DIGIT

14.002-2-33.2 044200 Address: 381 Freedom Rd Town of: Freedom

Yorkshire/pioneer School:

NYS Tax & Finance School District Code:

103,100

100.00

103,100

210 - 1 Family Res Roll Sect. 1

Parcel Acreage: 1.10 Account No.

Bank Code

Estimated State Aid:

CNTY 21,300,484

TOWN 92,000

PROPERTY TAXPAYER'S BILL OF RIGHTS

The Total Assessed Value of this property is:

The Uniform Percentage of Value used to establish assessments in your municipality was: The assessor estimates the Full Market Value of this property as of July 1, 2015 was:

If you feel your assessment is too high, you have the right to seek a reduction in the future. For further information, please talk to your assessor or go to www.cattco.org/real_property. Please note that the period for filing complaints on the above assessment has passed.

Value Tax Purpose Full Value Estimate Value Exemption Exemption Tax Purpose Full Value Estimate

PROPERTY TAX	<u>ES</u>		% Change From	Taxable Assessed Value or Units	Rates per \$1000	
Taxing Purpose		Total Tax Levy	Prior Year		or per Unit	Tax Amount
County Tax - 2017		54,596,538	2.2	103,100.00	12.854959	1,325.35
Town Tax - 2017		486,474	0.5	103,100.00	4.152014	428.07
Arcade Fire	TOTAL	45,669	-13.8	103,100.00	.542396	55.92
If 65 or over, and this is your primary residence, you may be						
eligible for a Sr. Citizen exemption. You must apply by 3/1.						
For more information, call your assessor at 716/492-0961						

Property description(s): 13 06 03

PENALTY S	CHEDULE	Penalty/Interest	<u>Amount</u>	Total Due
Due By: 01/3	31/2017	0.00	1,809.34	1,809.34
02/2	28/2017	18.09	1,809.34	1,827.43
03/3	31/2017	36.19	1,809.34	1,845.53

TOTAL TAXES DUE

\$1,809.34

Apply For Third Party Notification By: 12/15/2017

CHECK BOX [] AND RETURN ENTIRE BILL FOR RECEIPT

Bill No. 000268 2017 TOWN & COUNTY TAXES 044200 14.002-2-33.2 RECEIVER'S STUB Town of: Freedom Pay By: 01/31/2017 **Bank Code** 0.00 1.809.34 1.809.34 School: Yorkshire/pioneer 02/28/2017 18.09 1,809.34 1,827.43 Property Address: 381 Freedom Rd TOTAL TAXES DUE 03/31/2017 1,809.34 1,845.53 36.19 \$1,809.34

Dabolt Donald A Dabolt Jane M 381 Freedom Rd Freedom, NY 14065



* For Fiscal Year 01/01/2017 to 12/31/2017

* Warrant Date 01/01/2017

Bill No. Sequence No.

000269 274

Page No.

274 1 of 1

MAKE CHECKS PAYABLE TO:

Freedom Tax Collector 1188 Eagle Street POB 89 Sandusky, NY 14133

716-492-0961 ext 1

TO PAY IN PERSON

1188 Eagle St Mon 9:00AM-1PM Wed noon-3PM (Jan only) Thurs 12-3PM (Jan only) & 6-8 Fri 9:00AM-1PM

Fri 9:00AM-1PM Sat 9:00AM - Noon

Darling Seth P Darling Keelan L 1755 Clearmeadow Dr Freedom, NY 14065

SWIS S/B/L ADDRESS & LEGAL DESCRIPTION & CK DIGIT

044200 5.004-1-15.18

Address: 1755 Clear Meadow Dr

Town of: Freedom

School: Yorkshire/pioneer

NYS Tax & Finance School District Code:

151,700

100.00

151,700

210 - 1 Family Res Roll Sect. 1

Parcel Acreage: 5.01

Account No. 1231

Bank Code

Estimated State Aid:

CNTY 21,300,484

TOWN 92,000

PROPERTY TAXPAYER'S BILL OF RIGHTS

The Total Assessed Value of this property is:

For more information, call your assessor at 716/492-0961

The **Uniform Percentage of Value** used to establish assessments in your municipality was: The assessor estimates the **Full Market Value** of this property **as of July 1, 2015 was:**

If you feel your assessment is too high, you have the right to seek a reduction in the future. For further information, please talk to your assessor or go to www.cattco.org/real_property. Please note that the period for filing complaints on the above assessment has passed.

Exemption Value Tax Purpose Full Value Estimate Exemption Value Tax Purpose Full Value Estimate

PROPERTY TAX Taxing Purpose	ES	Total Tax Levy	% Change From <u>Prior Year</u>	Taxable Assessed Value or Units	Rates per \$1000 or per Unit	Tax Amount	
County Tax - 2017		54,596,538	2.2	151,700.00	12.854959	1,950.10	
Town Tax - 2017		486,474	0.5	151,700.00	4.152014	629.86	
Arcade Fire	TOTAL	45,669	-13.8	151,700.00	.542396	82.28	
If 65 or over, and this is your primary residence, you may be							
eligible for a Sr. Cit	eligible for a Sr. Citizen exemption. You must apply by 3/1.						

Property description(s): 15 06 04

Penaity/Interest	Amount	<u> 1 otai Due</u>
0.00	2,662.24	2,662.24
26.62	2,662.24	2,688.86
53.24	2,662.24	2,715.48
	26.62	0.00 2,662.24 26.62 2,662.24

TOTAL TAXES DUE

53.24

\$2,662.24

\$2,662.24

Apply For Third Party Notification By: 12/15/2017

Taxes paid by _____CA CH

2,715.48

CHECK BOX [] AND RETURN ENTIRE BILL FOR RECEIPT

Bill No. 000269 2017 TOWN & COUNTY TAXES 044200 5.004-1-15.18 RECEIVER'S STUB Town of: Freedom Pay By: 01/31/2017 **Bank Code** 0.00 2,662,24 2,662,24 School: Yorkshire/pioneer 02/28/2017 26.62 2,662.24 2,688.86 Property Address: 1755 Clear Meadow Dr TOTAL TAXES DUE

03/31/2017

Darling Seth P Darling Keelan L 1755 Clearmeadow Dr Freedom, NY 14065



2,662.24

* For Fiscal Year 01/01/2017 to 12/31/2017

* Warrant Date 01/01/2017

Bill No. Sequence No. Page No.

000270 275

1 of 1

MAKE CHECKS PAYABLE TO:

Freedom Tax Collector 1188 Eagle Street POB 89 Sandusky, NY 14133

716-492-0961 ext 1

TO PAY IN PERSON

Sat 9:00AM - Noon

1188 Eagle St Mon 9:00AM-1PM Wed noon-3PM (Jan only) Thurs 12-3PM (Jan only) & 6-8 Fri 9:00AM-1PM

Darling Seth P Darling Keelan L 1755 Člearmeadow Dr Freedom, NY 14065

SWIS S/B/L ADDRESS & LEGAL DESCRIPTION & CK DIGIT

5.004-1-15.30 044200 Address: Clear Meadow Dr Town of: Freedom

Yorkshire/pioneer School:

NYS Tax & Finance School District Code:

314 - Rural vac<10 Roll Sect. 1 Parcel Acreage: 5.10

Account No.

Bank Code

Estimated State Aid:

CNTY 21,300,484

TOWN 92,000

PROPERTY TAXPAYER'S BILL OF RIGHTS The Total Assessed Value of this property is:

15.000 The Uniform Percentage of Value used to establish assessments in your municipality was: 100.00 The assessor estimates the Full Market Value of this property as of July 1, 2015 was: 15.000

If you feel your assessment is too high, you have the right to seek a reduction in the future. For further information, please talk to your assessor or go to www.cattco.org/real_property. Please note that the period for filing complaints on the above assessment has passed.

Value Tax Purpose Full Value Estimate Value Exemption Exemption Tax Purpose Full Value Estimate

PROPERTY TAXE	<u>S</u>		% Change From	Taxable Assessed Value or Units	Rates per \$1000	
Taxing Purpose		Total Tax Levy	Prior Year		or per Unit	Tax Amount
County Tax - 2017		54,596,538	2.2	15,000.00	12.854959	192.82
Town Tax - 2017		486,474	0.5	15,000.00	4.152014	62.28
Arcade Fire	TOTAL	45,669	-13.8	15,000.00	.542396	8.14
If 65 or over, and this is your primary residence, you may be						
eligible for a Sr. Citizen exemption. You must apply by 3/1.						
For more information, call your assessor at 716/492-0961						

Property description(s): 15 6 4

Penaity/Interest	<u>Amount</u>	<u> 1 otai Due</u>
0.00	263.24	263.24
2.63	263.24	265.87
5.26	263.24	268.50
	0.00 2.63	0.00 263.24 2.63 263.24

TOTAL TAXES DUE

\$263.24

Apply For Third Party Notification By: 12/15/2017

CHECK BOX [] AND RETURN ENTIRE BILL FOR RECEIPT

Bill No. 000270 2017 TOWN & COUNTY TAXES 044200 5.004-1-15.30 RECEIVER'S STUB Town of: Freedom Pay By: 01/31/2017 **Bank Code** 0.00 263.24 263.24 School: Yorkshire/pioneer 02/28/2017 2.63 263.24 265.87 Property Address: TOTAL TAXES DUE Clear Meadow Dr 03/31/2017 263.24 268.50 5.26 \$263.24

Darling Seth P Darling Keelan L 1755 Clearmeadow Dr Freedom, NY 14065



* For Fiscal Year 01/01/2017 to 12/31/2017

* Warrant Date 01/01/2017

Bill No. Sequence No.

000271

Page No.

276 1 of 1

MAKE CHECKS PAYABLE TO:

Freedom Tax Collector 1188 Eagle Street POB 89 Sandusky, NY 14133

716-492-0961 ext 1

TO PAY IN PERSON

1188 Eagle St Mon 9:00AM-1PM Wed noon-3PM (Jan only) Thurs 12-3PM (Jan only) & 6-8 Fri 9:00AM-1PM

Sat 9:00AM - Noon

Darling Timothy Darling Constance 1706 Green Rd Freedom, NY 14065

SWIS S/B/L ADDRESS & LEGAL DESCRIPTION & CK DIGIT

6.003-2-44 044200 Address: 1706 Green Rd Town of: Freedom

School: Yorkshire/pioneer

NYS Tax & Finance School District Code: Roll Sect. 1

240 - Rural res Parcel Acreage: 19.80

Account No. 0274

Bank Code

CNTY 21,300,484 **Estimated State Aid:**

TOWN 92,000

The Total Assessed Value of this property is: 144,200 The Uniform Percentage of Value used to establish assessments in your municipality was: 100.00 The assessor estimates the Full Market Value of this property as of July 1, 2015 was: 144,200

If you feel your assessment is too high, you have the right to seek a reduction in the future. For further information, please talk to your assessor or go to www.cattco.org/real_property. Please note that the period for filing complaints on the above assessment has passed.

PROPERTY TAXPAYER'S BILL OF RIGHTS

Value Tax Purpose Full Value Estimate Value Exemption Exemption Tax Purpose Full Value Estimate

PROPERTY TAXE	E <u>S</u>		% Change From	Taxable Assessed Value or Units	Rates per \$1000	
Taxing Purpose		Total Tax Levy	Prior Year		or per Unit	Tax Amount
County Tax - 2017		54,596,538	2.2	144,200.00	12.854959	1,853.69
Town Tax - 2017		486,474	0.5	144,200.00	4.152014	598.72
Arcade Fire	TOTAL	45,669	-13.8	144,200.00	.542396	78.21
If 65 or over, and thi	s is your prima	ry residence, you may be				
eligible for a Sr. Citizen exemption. You must apply by 3/1.						
For more information	n, call your asse	essor at 716/492-0961				

Property description(s): 07 06 04

PENALTY SCHEDULE	Penaity/Interest	<u>Amount</u>	Total Due
Due By: 01/31/2017	0.00	2,530.62	2,530.62
02/28/2017	25.31	2,530.62	2,555.93
03/31/2017	50.61	2,530.62	2,581.23

TOTAL TAXES DUE

\$2,530.62

Apply For Third Party Notification By: 12/15/2017

CHECK BOX [] AND RETURN ENTIRE BILL FOR RECEIPT

Bill No. 000271 2017 TOWN & COUNTY TAXES 044200 RECEIVER'S STUB 6.003-2-44 Town of: Freedom Pay By: 01/31/2017 **Bank Code** 0.00 2,530,62 2,530.62 School: Yorkshire/pioneer 02/28/2017 25.31 2,530.62 2,555.93 Property Address: 1706 Green Rd TOTAL TAXES DUE 03/31/2017 50.61 2,530.62 2,581.23 \$2,530.62

Darling Timothy Darling Constance 1706 Green Rd Freedom, NY 14065



* For Fiscal Year 01/01/2017 to 12/31/2017

* Warrant Date 01/01/2017

Bill No. Sequence No.

000272

Page No.

277 1 of 1

MAKE CHECKS PAYABLE TO:

Freedom Tax Collector 1188 Eagle Street POB 89 Sandusky, NY 14133

716-492-0961 ext 1

TO PAY IN PERSON

1188 Eagle St Mon 9:00AM-1PM Wed noon-3PM (Jan only) Thurs 12-3PM (Jan only) & 6-8 Fri 9:00AM-1PM

Sat 9:00AM - Noon

Darnley David J 74 Barone Cir Cheektawaga, NY 14225

SWIS S/B/L ADDRESS & LEGAL DESCRIPTION & CK DIGIT

044200 14.003-1-3.9

Address: 10957 Maple Grove Rd

Town of: Freedom

School: Yorkshire/pioneer

NYS Tax & Finance School District Code:

62,100

100.00

62,100

210 - 1 Family Res Roll Sect. 1 **Parcel Dimensions:** 145.00 X 232.00

Account No.

Bank Code

Estimated State Aid:

CNTY 21,300,484

TOWN 92,000

PROPERTY TAXPAYER'S BILL OF RIGHTS

The Total Assessed Value of this property is:

The Uniform Percentage of Value used to establish assessments in your municipality was: The assessor estimates the Full Market Value of this property as of July 1, 2015 was:

If you feel your assessment is too high, you have the right to seek a reduction in the future. For further information, please talk to your assessor or go to www.cattco.org/real_property. Please note that the period for filing complaints on the above assessment has passed.

Value Tax Purpose Full Value Estimate Value Exemption Exemption Tax Purpose Full Value Estimate

PROPERTY TAXES		% Change From	Taxable Assessed Value or Units	Rates per \$1000		
Taxing Purpose	Total Tax Levy	Prior Year		or per Unit	Tax Amount	
County Tax - 2017	54,596,538	2.2	62,100.00	12.854959	798.29	
Town Tax - 2017	486,474	0.5	62,100.00	4.152014	257.84	
Arcade Fire TOTAL	45,669	-13.8	62,100.00	.542396	33.68	
If 65 or over, and this is your primary residence, you may be						
eligible for a Sr. Citizen exemption. You must apply by 3/1.						
For more information, call your	assessor at 716/492-0961					

Property description(s): 36 06 04

Ff 263.50

PENALTY SCHEDULE	Penalty/Interest	Amount	Total Due
Due By: 01/31/2017	0.00	1,089.81	1,089.81
02/28/2017	10.90	1,089.81	1,100.71
03/31/2017	21.80	1,089.81	1,111.61

TOTAL TAXES DUE

\$1,089.81

Apply For Third Party Notification By: 12/15/2017

Yorkshire/pioneer

10957 Maple Grove Rd

CHECK BOX [] AND RETURN ENTIRE BILL FOR RECEIPT

2017 TOWN & COUNTY TAXES RECEIVER'S STUB Freedom

Pay By: 01/31/2017 0.00

02/28/2017

03/31/2017

1.089.81 1.089.81 10.90 1,089.81 1,100.71 21.80 1,089.81 1,111.61

Bill No. 000272 044200 14.003-1-3.9

Bank Code

TOTAL TAXES DUE

\$1,089.81

Darnley David J 74 Barone Cir Cheektawaga, NY 14225

Town of:

School:

Property Address:



* For Fiscal Year 01/01/2017 to 12/31/2017

* Warrant Date 01/01/2017

Bill No. Sequence No.

000273

Page No.

278

1 of 1

MAKE CHECKS PAYABLE TO:

Freedom Tax Collector 1188 Eagle Street POB 89 Sandusky, NY 14133

716-492-0961 ext 1

TO PAY IN PERSON

1188 Eagle St Mon 9:00AM-1PM Wed noon-3PM (Jan only) Thurs 12-3PM (Jan only) & 6-8 Fri 9:00AM-1PM

Sat 9:00AM - Noon

Davidson George H Davidson Susan K 11566 Rte. 98 Freedom, NY 14065

SWIS S/B/L ADDRESS & LEGAL DESCRIPTION & CK DIGIT

14.005-1-23 044200 Address: 11566 Rte 98 Town of: Freedom

School: Yorkshire/pioneer

NYS Tax & Finance School District Code:

146,200

100.00

146,200

280 - Res Multiple Roll Sect. 1 Parcel Acreage: 1.30

Account No.

Bank Code

Estimated State Aid:

CNTY 21,300,484

TOWN 92,000

PROPERTY TAXPAYER'S BILL OF RIGHTS

The Total Assessed Value of this property is:

The Uniform Percentage of Value used to establish assessments in your municipality was: The assessor estimates the Full Market Value of this property as of July 1, 2015 was:

If you feel your assessment is too high, you have the right to seek a reduction in the future. For further information, please talk to your assessor or go to www.cattco.org/real_property. Please note that the period for filing complaints

on the above assessment has passed.

For more information, call your assessor at 716/492-0961

Exemption	Value Tax Purpose	Full Value Estimate	<u>Exemption</u>	<u>Value</u> <u>Tax Purpose</u>	Full Value Estimate
Aged C/t	43,860 COUNTY	43,860	Aged C/t	43,860 TOWN	43,860

PROPERTY TAX	KES		% Change From	Taxable Assessed Value or Units	Rates per \$1000		
Taxing Purpose		Total Tax Levy	Prior Year		or per Unit	Tax Amount	
County Tax - 2017	7	54,596,538	2.2	102,340.00	12.854959	1,315.58	
Town Tax - 2017		486,474	0.5	102,340.00	4.152014	424.92	
Arcade Fire	TOTAL	45,669	-13.8	146,200.00	.542396	79.30	
Light	TOTAL	2,500	0.0	146,200.00	.249813	36.52	
If 65 or over, and this is your primary residence, you may be							
eligible for a Sr. Citizen exemption. You must apply by 3/1.							

Property description(s): 39 06 03

Penaity/Interest	<u>Amount</u>	<u> 1 otai Due</u>
0.00	1,856.32	1,856.32
18.56	1,856.32	1,874.88
37.13	1,856.32	1,893.45
	0.00 18.56	0.00 1,856.32 18.56 1,856.32

TOTAL TAXES DUE

\$1,856.32

Apply For Third Party Notification By: 12/15/2017

CHECK BOX [] AND RETURN ENTIRE BILL FOR RECEIPT

Bill No. 000273 2017 TOWN & COUNTY TAXES 044200 14.005-1-23 RECEIVER'S STUB Town of: Freedom Pay By: 01/31/2017 **Bank Code** 0.00 1.856.32 1.856.32 School: Yorkshire/pioneer 02/28/2017 18.56 1,856.32 1,874.88 Property Address: TOTAL TAXES DUE 11566 Rte 98 03/31/2017 37.13 1,856.32 1,893.45 \$1,856.32

Davidson George H Davidson Susan K 11566 Rte. 98 Freedom, NY 14065



* For Fiscal Year 01/01/2017 to 12/31/2017

* Warrant Date 01/01/2017

Bill No. Sequence No.

000274 279

Page No.

1 of 1

MAKE CHECKS PAYABLE TO:

Freedom Tax Collector 1188 Eagle Street POB 89 Sandusky, NY 14133

716-492-0961 ext 1

TO PAY IN PERSON

1188 Eagle St Mon 9:00AM-1PM Wed noon-3PM (Jan only) Thurs 12-3PM (Jan only) & 6-8

Fri 9:00AM-1PM Sat 9:00AM - Noon

Davidson Gerald B Davidson Sandra PO Box 23 Freedom, NY 14065 SWIS S/B/L ADDRESS & LEGAL DESCRIPTION & CK DIGIT

6.003-2-35.1 044200 Address: 1520 Green Rd Town of: Freedom

Yorkshire/pioneer School:

NYS Tax & Finance School District Code: 314 - Rural vac<10 Roll Sect. 1

7,700

7,700

100.00

Parcel Dimensions: 194.00 X 139.00

Account No.

Bank Code

Estimated State Aid:

CNTY 21,300,484

TOWN 92,000

PROPERTY TAXPAYER'S BILL OF RIGHTS

The Total Assessed Value of this property is:

The Uniform Percentage of Value used to establish assessments in your municipality was:

The assessor estimates the Full Market Value of this property as of July 1, 2015 was:

If you feel your assessment is too high, you have the right to seek a reduction in the future. For further information, please talk to your assessor or go to www.cattco.org/real_property. Please note that the period for filing complaints

on the above assessment has passed.

For more information, call your assessor at 716/492-0961

Value Tax Purpose Full Value Estimate Value Exemption Exemption Tax Purpose Full Value Estimate

PROPERTY TAX	<u>ES</u>		% Change From	Taxable Assessed Value or Units	Rates per \$1000	
Taxing Purpose		Total Tax Levy	Prior Year		or per Unit	Tax Amount
County Tax - 2017		54,596,538	2.2	7,700.00	12.854959	98.98
Town Tax - 2017		486,474	0.5	7,700.00	4.152014	31.97
Arcade Fire	TOTAL	45,669	-13.8	7,700.00	.542396	4.18
Light	TOTAL	2,500	0.0	7,700.00	.249813	1.92
If 65 or over, and this is your primary residence, you may be						
eligible for a Sr. Citizen exemption. You must apply by 3/1.						

Property description(s): 07 06 04

PENALTY SCHEDULE	Penaity/Interest	<u>Amount</u>	Total Due
Due By: 01/31/2017	0.00	137.05	137.05
02/28/2017	1.37	137.05	138.42
03/31/2017	2.74	137.05	139.79

TOTAL TAXES DUE

\$137.05

Apply For Third Party Notification By: 12/15/2017

CHECK BOX [] AND RETURN ENTIRE BILL FOR RECEIPT

Bill No. 2017 TOWN & COUNTY TAXES 000274 044200 6.003-2-35.1 RECEIVER'S STUB Freedom Town of: Pay By: 01/31/2017 Bank Code 0.00 137.05 137.05 School: Yorkshire/pioneer 02/28/2017 1.37 137.05 138.42 1520 Green Rd Property Address: TOTAL TAXES DUE 03/31/2017 2.74 137.05 139.79 \$137.05

Davidson Gerald B Davidson Sandra PO Box 23 Freedom, NY 14065



* For Fiscal Year 01/01/2017 to 12/31/2017

* Warrant Date 01/01/2017

Bill No. Sequence No.

000275 280

Page No.

1 of 1

MAKE CHECKS PAYABLE TO:

Freedom Tax Collector 1188 Eagle Street POB 89 Sandusky, NY 14133

716-492-0961 ext 1

TO PAY IN PERSON

Sat 9:00AM - Noon

1188 Eagle St Mon 9:00AM-1PM Wed noon-3PM (Jan only) Thurs 12-3PM (Jan only) & 6-8 Fri 9:00AM-1PM

Davidson Gerald B Davidson Sandra PO Box 23 Freedom, NY 14065

SWIS S/B/L ADDRESS & LEGAL DESCRIPTION & CK DIGIT

6.003-2-40.5 044200 Address: 11591 Ritter Ln Town of: Freedom

Yorkshire/pioneer School:

NYS Tax & Finance School District Code:

36,400

100.00

36,400

270 - Mfg housing Roll Sect. 1 Parcel Acreage: 2.55

Account No.

Bank Code

Estimated State Aid:

CNTY 21,300,484

TOWN 92,000

PROPERTY TAXPAYER'S BILL OF RIGHTS

The Total Assessed Value of this property is:

The Uniform Percentage of Value used to establish assessments in your municipality was: The assessor estimates the Full Market Value of this property as of July 1, 2015 was:

If you feel your assessment is too high, you have the right to seek a reduction in the future. For further information, please talk to your assessor or go to www.cattco.org/real_property. Please note that the period for filing complaints on the above assessment has passed.

<u>Exemption</u>	<u>Value</u> <u>Tax Purpose</u>	Full Value Estimate	<u>Exemption</u>	Value	Tax Purpose	Full Value Estimate
Vetwar Cts	5,460 CO/TOWN/SCH	5,460	Vetdis Cts	14,560) CO/TOWN/SCI	H 14,560

PROPERTY TAXI Taxing Purpose	<u>ES</u>	Total Tax Levy	% Change From Prior Year	Taxable Assessed Value or Units	Rates per \$1000 or per Unit	Tax Amount
						
County Tax - 2017		54,596,538	2.2	16,380.00	12.854959	210.56
Town Tax - 2017		486,474	0.5	16,380.00	4.152014	68.01
Arcade Fire	TOTAL	45,669	-13.8	36,400.00	.542396	19.74
If 65 or over, and this is your primary residence, you may be						
eligible for a Sr. Citizen exemption. You must apply by 3/1.						
For more information	n, call your asse	essor at 716/492-0961				

Property description(s): 07 06 09

Penaity/Interest	Amount	<u> 1 otai Due</u>
0.00	298.31	298.31
2.98	298.31	301.29
5.97	298.31	304.28
	0.00 2.98	0.00 298.31 2.98 298.31

TOTAL TAXES DUE

\$298.31

Apply For Third Party Notification By: 12/15/2017

CHECK BOX [] AND RETURN ENTIRE BILL FOR RECEIPT

Bill No. 000275 2017 TOWN & COUNTY TAXES 044200 6.003-2-40.5 RECEIVER'S STUB Town of: Freedom Pay By: 01/31/2017 **Bank Code** 0.00 298.31 298.31 School: Yorkshire/pioneer 02/28/2017 2.98 298.31 301.29 Property Address: 11591 Ritter Ln TOTAL TAXES DUE 5.97 298.31 304.28 03/31/2017 \$298.31

Davidson Gerald B Davidson Sandra PO Box 23 Freedom, NY 14065



* For Fiscal Year 01/01/2017 to 12/31/2017

* Warrant Date 01/01/2017

Bill No. Sequence No.

000276 281

Page No.

1 of 1

MAKE CHECKS PAYABLE TO:

Freedom Tax Collector 1188 Eagle Street POB 89 Sandusky, NY 14133

716-492-0961 ext 1

TO PAY IN PERSON

1188 Eagle St Mon 9:00AM-1PM Wed noon-3PM (Jan only) Thurs 12-3PM (Jan only) & 6-8

Fri 9:00AM-1PM Sat 9:00AM - Noon

Davidson Kenneth R Davidson Linda 9732 Church St

Farmersville Station.NY 14060

SWIS S/B/L ADDRESS & LEGAL DESCRIPTION & CK DIGIT

044200 14.002-1-14.2

Address: Rte 98 Town of: Freedom

Yorkshire/pioneer School:

NYS Tax & Finance School District Code:

7,700

7,700

100.00

314 - Rural vac<10 Roll Sect. 1 **Parcel Dimensions:** 177.00 X 150.00

Account No.

Bank Code

Estimated State Aid:

CNTY 21,300,484

TOWN 92,000

PROPERTY TAXPAYER'S BILL OF RIGHTS

The Total Assessed Value of this property is:

The Uniform Percentage of Value used to establish assessments in your municipality was:

The assessor estimates the Full Market Value of this property as of July 1, 2015 was:

If you feel your assessment is too high, you have the right to seek a reduction in the future. For further information, please talk to your assessor or go to www.cattco.org/real_property. Please note that the period for filing complaints

on the above assessment has passed.

For more information, call your assessor at 716/492-0961

Value Tax Purpose Full Value Estimate Value Exemption Exemption Tax Purpose Full Value Estimate

PROPERTY TAXES Taxing Purpose	Total Tax Levy	% Change From Prior Year	Taxable Assessed Value or Units	Rates per \$1000 or per Unit	Tax Amount
County Toy 2017	54 506 529	2.2	7.700.00	12.854959	98.98
County Tax - 2017	54,596,538	2.2	7,700.00	12.834939	96.96
Town Tax - 2017	486,474	0.5	7,700.00	4.152014	31.97
Arcade Fire TOTAL	45,669	-13.8	7,700.00	.542396	4.18
If 65 or over, and this is your p	rimary residence, you may be				
eligible for a Sr. Citizen exemption. You must apply by 3/1.					

Property description(s): 21 06 03

PENALTY SCHEDULE	Penalty/Interest	Amount	Total Due
Due By: 01/31/2017	0.00	135.13	135.13
02/28/2017	1.35	135.13	136.48
03/31/2017	2.70	135.13	137.83

TOTAL TAXES DUE

\$135.13

Apply For Third Party Notification By: 12/15/2017

CHECK BOX [] AND RETURN ENTIRE BILL FOR RECEIPT

Bill No. 2017 TOWN & COUNTY TAXES 000276 044200 14.002-1-14.2 RECEIVER'S STUB Town of: Freedom Pay By: 01/31/2017 Bank Code 0.00 135.13 135.13 School: Yorkshire/pioneer 02/28/2017 1.35 135.13 136.48 Property Address: TOTAL TAXES DUE Rte 98 03/31/2017 2.70 135.13 137.83 \$135.13

Davidson Kenneth R Davidson Linda 9732 Church St Farmersville Station, NY 14060



* For Fiscal Year 01/01/2017 to 12/31/2017

* Warrant Date 01/01/2017

Bill No. Sequence No.

000277

282

Page No. 1 of 1

MAKE CHECKS PAYABLE TO:

Freedom Tax Collector 1188 Eagle Street POB 89 Sandusky, NY 14133

716-492-0961 ext 1

TO PAY IN PERSON

1188 Eagle St Mon 9:00AM-1PM Wed noon-3PM (Jan only) Thurs 12-3PM (Jan only) & 6-8

Fri 9:00AM-1PM Sat 9:00AM - Noon

Davidson Luann C Fodor Scot PO Box 225 Sandusky, NY 14133

SWIS S/B/L ADDRESS & LEGAL DESCRIPTION & CK DIGIT

6.003-2-40.1 044200 Address: 1592 Green Rd Town of: Freedom

School: Yorkshire/pioneer

NYS Tax & Finance School District Code:

117,100

100.00

117,100

240 - Rural res Roll Sect. 1 Parcel Acreage: 13.20

Account No.

Bank Code

Estimated State Aid:

CNTY 21,300,484

TOWN 92,000

PROPERTY TAXPAYER'S BILL OF RIGHTS

The Total Assessed Value of this property is:

The Uniform Percentage of Value used to establish assessments in your municipality was: The assessor estimates the Full Market Value of this property as of July 1, 2015 was:

If you feel your assessment is too high, you have the right to seek a reduction in the future. For further information, please talk to your assessor or go to www.cattco.org/real_property. Please note that the period for filing complaints

on the above assessment has passed.

For more information, call your assessor at 716/492-0961

Value Tax Purpose Full Value Estimate Value Exemption Exemption Tax Purpose Full Value Estimate

PROPERTY TAX	<u>ES</u>		% Change From	Taxable Assessed Value or Units	Rates per \$1000	
Taxing Purpose		Total Tax Levy	Prior Year		or per Unit	Tax Amount
County Tax - 2017		54,596,538	2.2	117,100.00	12.854959	1,505.32
Town Tax - 2017		486,474	0.5	117,100.00	4.152014	486.20
Arcade Fire	TOTAL	45,669	-13.8	117,100.00	.542396	63.51
If 65 or over, and this is your primary residence, you may be						
eligible for a Sr. Cit	izen exemption	You must apply by 3/1.				

Property description(s): 07 06 04

Penaity/Interest	Amount	Total Due
0.00	2,055.03	2,055.03
20.55	2,055.03	2,075.58
41.10	2,055.03	2,096.13
	0.00 20.55	20.55 2,055.03

TOTAL TAXES DUE

\$2,055.03

Apply For Third Party Notification By: 12/15/2017

CHECK BOX [] AND RETURN ENTIRE BILL FOR RECEIPT

Bill No. 000277 2017 TOWN & COUNTY TAXES 044200 6.003-2-40.1 RECEIVER'S STUB Town of: Freedom **Bank Code** Pay By: 01/31/2017 0.00 2.055.03 2.055.03 School: Yorkshire/pioneer 02/28/2017 20.55 2,055.03 2,075.58 Property Address: 1592 Green Rd TOTAL TAXES DUE 03/31/2017 41.10 2,055.03 2,096.13 \$2,055.03

Davidson Luann C Fodor Scot PO Box 225 Sandusky, NY 14133



* For Fiscal Year 01/01/2017 to 12/31/2017

* Warrant Date 01/01/2017

Bill No. Sequence No.

000278

Page No.

283 1 of 1

MAKE CHECKS PAYABLE TO:

Freedom Tax Collector 1188 Eagle Street POB 89 Sandusky, NY 14133

716-492-0961 ext 1

Vetcom Cts

TO PAY IN PERSON

1188 Eagle St Mon 9:00AM-1PM Wed noon-3PM (Jan only) Thurs 12-3PM (Jan only) & 6-8 Fri 9:00AM-1PM

Sat 9:00AM - Noon

Davidson Matthew B Davidson Dawn M 11621 Ritter LN Freedom, NY 14065

SWIS S/B/L ADDRESS & LEGAL DESCRIPTION & CK DIGIT

6.003-2-40.4 044200 Address: 11621 Ritter Ln Town of: Freedom

Yorkshire/pioneer School:

NYS Tax & Finance School District Code:

82,900

100.00

82,900

210 - 1 Family Res Roll Sect. 1 Parcel Acreage: 1.35

Account No.

Bank Code

Estimated State Aid:

CNTY 21,300,484

TOWN 92,000

PROPERTY TAXPAYER'S BILL OF RIGHTS

The Total Assessed Value of this property is:

For more information, call your assessor at 716/492-0961

The Uniform Percentage of Value used to establish assessments in your municipality was: The assessor estimates the Full Market Value of this property as of July 1, 2015 was:

20,000

If you feel your assessment is too high, you have the right to seek a reduction in the future. For further information, please talk to your assessor or go to www.cattco.org/real_property. Please note that the period for filing complaints

on the above assessment has passed. Value Tax Purpose Full Value Estimate Value Exemption Exemption Tax Purpose Full Value Estimate 20,000 CO/TOWN/SCH

PROPERTY TAX Taxing Purpose	<u>XES</u>	Total Tax Levy	% Change From <u>Prior Year</u>	Taxable Assessed Value or Units	Rates per \$1000 or per Unit	Tax Amount
County Tax - 2017	7	54,596,538	2.2	62,900.00	12.854959	808.58
Town Tax - 2017		486,474	0.5	62,900.00	4.152014	261.16
Arcade Fire	TOTAL	45,669	-13.8	82,900.00	.542396	44.96
If 65 or over, and this is your primary residence, you may be						
eligible for a Sr. C	itizen exemption.	You must apply by 3/1.				

Property description(s): 07 06 04

Penalty/Interest	<u>Amount</u>	<u> 1 otai Due</u>
0.00	1,114.70	1,114.70
11.15	1,114.70	1,125.85
22.29	1,114.70	1,136.99
	0.00 11.15	0.00 1,114.70 11.15 1,114.70

TOTAL TAXES DUE

\$1,114.70

Apply For Third Party Notification By: 12/15/2017

CHECK BOX [] AND RETURN ENTIRE BILL FOR RECEIPT

Bill No. 000278 2017 TOWN & COUNTY TAXES 044200 6.003-2-40.4 RECEIVER'S STUB Town of: Freedom Pay By: 01/31/2017 **Bank Code** 0.00 1.114.70 1.114.70 School: Yorkshire/pioneer 02/28/2017 11.15 1,114.70 1,125.85 Property Address: 11621 Ritter Ln TOTAL TAXES DUE 03/31/2017 22.29 1,114.70 1,136.99 \$1,114.70

Davidson Matthew B Davidson Dawn M 11621 Ritter LN Freedom, NY 14065



* For Fiscal Year 01/01/2017 to 12/31/2017

* Warrant Date 01/01/2017

Bill No. Sequence No.

000279 284

Page No.

1 of 1

TO PAY IN PERSON

MAKE CHECKS PAYABLE TO:

Freedom Tax Collector 1188 Eagle Street POB 89 Sandusky, NY 14133

716-492-0961 ext 1

1188 Eagle St Mon 9:00AM-1PM Wed noon-3PM (Jan only) Thurs 12-3PM (Jan only) & 6-8

Fri 9:00AM-1PM Sat 9:00AM - Noon

Davies Clifford/Marcia C&M Davies Family Trust I

632 Moore Rd Freedom, NY 14065

SWIS S/B/L ADDRESS & LEGAL DESCRIPTION & CK DIGIT

14.002-3-11.1 044200 Address: 632 Moore Rd Town of: Freedom

Yorkshire/pioneer School:

NYS Tax & Finance School District Code:

98,500

210 - 1 Family Res Roll Sect. 1

1.00

Parcel Acreage: Account No.

Bank Code

Estimated State Aid:

CNTY 21,300,484

TOWN 92,000

PROPERTY TAXPAYER'S BILL OF RIGHTS

The Total Assessed Value of this property is:

The Uniform Percentage of Value used to establish assessments in your municipality was: 100.00 The assessor estimates the Full Market Value of this property as of July 1, 2015 was: 98,500

If you feel your assessment is too high, you have the right to seek a reduction in the future. For further information, please talk to your assessor or go to www.cattco.org/real_property. Please note that the period for filing complaints

on the above assessment has passed.

For more information, call your assessor at 716/492-0961

Value Tax Purpose Full Value Estimate Value Exemption Exemption Tax Purpose Full Value Estimate

PROPERTY TAXE Taxing Purpose	<u>S</u>	Total Tax Levy	% Change From <u>Prior Year</u>	Taxable Assessed Value or Units	Rates per \$1000 or per Unit	Tax Amount
County Tax - 2017		54,596,538	2.2	98,500.00	12.854959	1,266.21
Town Tax - 2017		486,474	0.5	98,500.00	4.152014	408.97
Arcade Fire	TOTAL	45,669	-13.8	98,500.00	.542396	53.43
If 65 or over, and this	s is your prima	ry residence, you may be				
eligible for a Sr. Citizen exemption. You must apply by 3/1.						

Property description(s): 21 06 03

PENALTY SCHEDULE	Penalty/Interest	Amount	<u> 1 otal Due</u>
Due By: 01/31/2017	0.00	1,728.61	1,728.61
02/28/2017	17.29	1,728.61	1,745.90
03/31/2017	34.57	1,728.61	1,763.18

TOTAL TAXES DUE

\$1,728.61

Apply For Third Party Notification By: 12/15/2017

CHECK BOX [] AND RETURN ENTIRE BILL FOR RECEIPT

Bill No. 2017 TOWN & COUNTY TAXES 000279 044200 14.002-3-11.1 RECEIVER'S STUB Town of: Freedom Pay By: 01/31/2017 **Bank Code** 0.00 1,728.61 1,728.61 School: Yorkshire/pioneer 02/28/2017 17.29 1,728.61 1,745.90 Property Address: TOTAL TAXES DUE 632 Moore Rd 03/31/2017 34.57 1,728.61 1,763.18 \$1,728.61

Davies Clifford/Marcia C&M Davies Family Trust I 632 Moore Rd Freedom, NY 14065



* For Fiscal Year 01/01/2017 to 12/31/2017

* Warrant Date 01/01/2017

Bill No. Sequence No.

000280

285

Page No. 1 of 1

MAKE CHECKS PAYABLE TO:

Freedom Tax Collector 1188 Eagle Street POB 89 Sandusky, NY 14133

716-492-0961 ext 1

TO PAY IN PERSON

1188 Eagle St Mon 9:00AM-1PM Wed noon-3PM (Jan only) Thurs 12-3PM (Jan only) & 6-8 Fri 9:00AM-1PM

Sat 9:00AM - Noon

Davies Donald Pawela JoAnn 616 Moore Rd Freedom, NY 14065

SWIS S/B/L ADDRESS & LEGAL DESCRIPTION & CK DIGIT

14.002-3-11.2 044200 Address: Moore Rd Town of: Freedom

Yorkshire/pioneer School:

NYS Tax & Finance School District Code:

28,300

100.00

28,300

312 - Vac w/imprv Roll Sect. 1 8.75

Parcel Acreage: Account No.

Estimated State Aid:

Bank Code

CNTY 21,300,484 TOWN 92,000

PROPERTY TAXPAYER'S BILL OF RIGHTS

The Total Assessed Value of this property is:

The Uniform Percentage of Value used to establish assessments in your municipality was:

The assessor estimates the Full Market Value of this property as of July 1, 2015 was:

If you feel your assessment is too high, you have the right to seek a reduction in the future. For further information, please talk to your assessor or go to www.cattco.org/real_property. Please note that the period for filing complaints on the above assessment has passed.

Value Tax Purpose Full Value Estimate Value Exemption Exemption Tax Purpose Full Value Estimate

PROPERTY TAXI	ES		% Change From	Taxable Assessed Value or Units	Rates per \$1000	
Taxing Purpose		Total Tax Levy	Prior Year	Tunuse Tablessed Value of Chills	or per Unit	Tax Amount
County Tax - 2017		54,596,538	2.2	28,300.00	12.854959	363.80
Town Tax - 2017		486,474	0.5	28,300.00	4.152014	117.50
Arcade Fire	TOTAL	45,669	-13.8	28,300.00	.542396	15.35
If 65 or over, and this is your primary residence, you may be						
eligible for a Sr. Citizen exemption. You must apply by 3/1.						
For more information	For more information, call your assessor at 716/492-0961					

Property description(s): 21 06 03

Penalty/Interest	<u>Amount</u>	Total Due
0.00	496.65	496.65
4.97	496.65	501.62
9.93	496.65	506.58
	0.00 4.97	0.00 496.65 4.97 496.65

TOTAL TAXES DUE

\$496.65

000280

\$496.65

044200 14.002-3-11.2

TOTAL TAXES DUE

Apply For Third Party Notification By: 12/15/2017

496.65

501.62

506.58

Bill No.

Bank Code

CHECK BOX [] AND RETURN ENTIRE BILL FOR RECEIPT

Town of: Freedom Pay By: 01/31/2017 School: Yorkshire/pioneer

Property Address: Moore Rd

Davies Donald Pawela JoAnn 616 Moore Rd Freedom, NY 14065 2017 TOWN & COUNTY TAXES RECEIVER'S STUB 0.00 496.65 02/28/2017 4.97 496.65

9.93

03/31/2017



496.65

* For Fiscal Year 01/01/2017 to 12/31/2017

* Warrant Date 01/01/2017

Bill No. Sequence No.

000281

Page No.

286 1 of 1

MAKE CHECKS PAYABLE TO:

Freedom Tax Collector 1188 Eagle Street POB 89 Sandusky, NY 14133

716-492-0961 ext 1

TO PAY IN PERSON

1188 Eagle St Mon 9:00AM-1PM Wed noon-3PM (Jan only) Thurs 12-3PM (Jan only) & 6-8

Fri 9:00AM-1PM Sat 9:00AM - Noon

Davies Donald L Davies Robin D 616 Moore Rd Freedom, NY 14065

SWIS S/B/L ADDRESS & LEGAL DESCRIPTION & CK DIGIT

14.002-3-10.2 044200 Address: 616 Moore Rd Town of: Freedom

Yorkshire/pioneer School:

NYS Tax & Finance School District Code: 210 - 1 Family Res Roll Sect. 1

Parcel Acreage: 5.10

Account No.

Bank Code

Estimated State Aid:

CNTY 21,300,484

TOWN 92,000

PROPERTY TAXPAYER'S BILL OF RIGHTS

The Total Assessed Value of this property is:

123,700 The Uniform Percentage of Value used to establish assessments in your municipality was: 100.00 The assessor estimates the Full Market Value of this property as of July 1, 2015 was: 123,700

If you feel your assessment is too high, you have the right to seek a reduction in the future. For further information, please talk to your assessor or go to www.cattco.org/real_property. Please note that the period for filing complaints on the above assessment has passed.

Value Tax Purpose Full Value Estimate Value Exemption Exemption Tax Purpose Full Value Estimate

PROPERTY TAXES	<u> </u>		% Change From	Taxable Assessed Value or Units	Rates per \$1000	
Taxing Purpose		Total Tax Levy	Prior Year		or per Unit	Tax Amount
County Tax - 2017		54,596,538	2.2	123,700.00	12.854959	1,590.16
Town Tax - 2017		486,474	0.5	123,700.00	4.152014	513.60
Arcade Fire	TOTAL	45,669	-13.8	123,700.00	.542396	67.09
If 65 or over, and this is your primary residence, you may be						
eligible for a Sr. Citizen exemption. You must apply by 3/1.						
For more information,	call your asse	ssor at 716/492-0961				

Property description(s): 21 06 03 Ff 206.00

Penaity/Interest	Amount	<u> 1 otal Due</u>
0.00	2,170.85	2,170.85
21.71	2,170.85	2,192.56
43.42	2,170.85	2,214.27
	0.00 21.71	0.00 2,170.85 21.71 2,170.85

TOTAL TAXES DUE

\$2,170.85

Apply For Third Party Notification By: 12/15/2017

CHECK BOX [] AND RETURN ENTIRE BILL FOR RECEIPT

Bill No. 000281 2017 TOWN & COUNTY TAXES 044200 14.002-3-10.2 RECEIVER'S STUB Town of: Freedom Pay By: 01/31/2017 **Bank Code** 0.00 2.170.85 2.170.85 School: Yorkshire/pioneer 02/28/2017 21.71 2,170.85 2,192.56 Property Address: TOTAL TAXES DUE 616 Moore Rd 03/31/2017 2,170.85 2,214.27 43.42 \$2,170.85

Davies Donald L Davies Robin D 616 Moore Rd Freedom, NY 14065



* For Fiscal Year 01/01/2017 to 12/31/2017

* Warrant Date 01/01/2017

Bill No. Sequence No.

000282

287

Page No. 1 of 1

MAKE CHECKS PAYABLE TO:

Freedom Tax Collector 1188 Eagle Street POB 89 Sandusky, NY 14133

716-492-0961 ext 1

TO PAY IN PERSON

1188 Eagle St Mon 9:00AM-1PM Wed noon-3PM (Jan only) Thurs 12-3PM (Jan only) & 6-8 Fri 9:00AM-1PM

Sat 9:00AM - Noon

Davies Shane 891 Bray Rd Arcade, NY 14009

SWIS S/B/L ADDRESS & LEGAL DESCRIPTION & CK DIGIT

6.003-5-4 044200 Address: 891 Bray Rd Town of: Freedom

School: Yorkshire/pioneer

NYS Tax & Finance School District Code:

210 - 1 Family Res Roll Sect. 1 Parcel Acreage: 3.63

85,000

100.00

85,000

Account No.

Bank Code

CNTY 21,300,484 **Estimated State Aid:**

TOWN 92,000

PROPERTY TAXPAYER'S BILL OF RIGHTS

The Total Assessed Value of this property is:

The Uniform Percentage of Value used to establish assessments in your municipality was: The assessor estimates the Full Market Value of this property as of July 1, 2015 was:

If you feel your assessment is too high, you have the right to seek a reduction in the future. For further information, please talk to your assessor or go to www.cattco.org/real_property. Please note that the period for filing complaints on the above assessment has passed.

Value Tax Purpose Full Value Estimate Value Exemption Exemption Tax Purpose Full Value Estimate

PROPERTY TAXE Taxing Purpose	<u>::S</u>	Total Tax Levy	% Change From <u>Prior Year</u>	Taxable Assessed Value or Units	Rates per \$1000 or per Unit	Tax Amount
County Tax - 2017		54,596,538	2.2	85,000.00	12.854959	1,092.67
Town Tax - 2017		486,474	0.5	85,000.00	4.152014	352.92
School Relevy						1,263.37
Arcade Fire	TOTAL	45,669	-13.8	85,000.00	.542396	46.10
If 65 or over, and thi	s is your primar	ry residence, you may be				

eligible for a Sr. Citizen exemption. You must apply by 3/1. For more information, call your assessor at 716/492-0961 Taxes from one or more prior levies remain due and owing. For payment information contact the County Treasurers Office at 716/701-3296 or 716/938-2290.

CONTINUED FAILURE TO PAY ALL OF THE TAXES LEVIED AGAINST THE

PROPERTY WILL RESULT IN THE LOSS OF YOUR PROPERTY.

Property description(s): 32 06 03

PENALTY SCHEDULE	Penalty/Interest	Amount	Total Due	TOTAL TAVES DIE
Due By: 01/31/2017	0.00	2,755.06	2,755.06	TOTAL TAXES DUE
02/28/2017	27.55	2,755.06	2,782.61	
03/31/2017	55.10	2,755.06	2,810.16	

\$2,755.06

Apply For Third Party Notification By: 12/15/2017

CHECK BOX [] AND RETURN ENTIRE BILL FOR RECEIPT

Bill No. 2017 TOWN & COUNTY TAXES RECEIVER'S STUB 044200 Freedom Town of: Pay By: 01/31/2017 **Bank Code** 0.00 2,755.06 2,755.06 School: Yorkshire/pioneer 02/28/2017 27.55 2,755.06 2,782.61 Property Address: 891 Bray Rd

Davies Shane 891 Brav Rd Arcade, NY 14009 03/31/2017 55.10 2,755.06 2,810.16

TOTAL TAXES DUE \$2,755.06

000282

6.003-5-4

** Prior Taxes Due **



* For Fiscal Year 01/01/2017 to 12/31/2017

MAKE CHECKS PAYABLE TO:

Freedom Tax Collector

Sandusky, NY 14133

716-492-0961 ext 1

1188 Eagle Street POB 89

* Warrant Date 01/01/2017

Bill No. Sequence No.

Page No.

000283

288 1 of 1

SWIS S/B/L ADDRESS & LEGAL DESCRIPTION & CK DIGIT

1188 Eagle St Mon 9:00AM-1PM Wed noon-3PM (Jan only)

Thurs 12-3PM (Jan only) & 6-8

TO PAY IN PERSON

Fri 9:00AM-1PM

Davies Thomas J 11030 Rte 98

Freedom, NY 14065

Sat 9:00AM - Noon

14.002-3-18.1 044200 Address: 11030 Rte 98 Town of: Freedom

Yorkshire/pioneer School:

NYS Tax & Finance School District Code: Roll Sect. 1

210 - 1 Family Res Parcel Acreage: 6.60

113,300

100.00

113,300

Account No.

Estimated State Aid:

Bank Code

CNTY 21,300,484

TOWN 92,000

PROPERTY TAXPAYER'S BILL OF RIGHTS

The Total Assessed Value of this property is:

The Uniform Percentage of Value used to establish assessments in your municipality was: The assessor estimates the Full Market Value of this property as of July 1, 2015 was:

If you feel your assessment is too high, you have the right to seek a reduction in the future. For further information, please talk to your assessor or go to www.cattco.org/real_property. Please note that the period for filing complaints on the above assessment has passed.

Value Tax Purpose Full Value Estimate Value Exemption Exemption Tax Purpose Full Value Estimate

PROPERTY TAXE Taxing Purpose	<u>ES</u>	Total Tax Levy	% Change From <u>Prior Year</u>	Taxable Assessed Value or Units	Rates per \$1000 or per Unit	Tax Amount
County Tax - 2017		54,596,538	2.2	113,300.00	12.854959	1,456.47
Town Tax - 2017		486,474	0.5	113,300.00	4.152014	470.42
Arcade Fire	TOTAL	45,669	-13.8	113,300.00	.542396	61.45
If 65 or over, and this is your primary residence, you may be						
eligible for a Sr. Citizen exemption. You must apply by 3/1.						
For more information, call your assessor at 716/492-0961						

Ff 430.00 Property description(s): 21 06 03

PENALTY SCHEDULE	Penalty/Interest	Amount	Total Due
Due By: 01/31/2017	0.00	1,988.34	1,988.34
02/28/2017	19.88	1,988.34	2,008.22
03/31/2017	39.77	1,988.34	2,028.11

TOTAL TAXES DUE

\$1,988.34

Apply For Third Party Notification By: 12/15/2017

CHECK BOX [] AND RETURN ENTIRE BILL FOR RECEIPT

Bill No. 000283 2017 TOWN & COUNTY TAXES 044200 14.002-3-18.1 RECEIVER'S STUB Town of: Freedom Pay By: 01/31/2017 **Bank Code** 0.00 1,988.34 1.988.34 School: Yorkshire/pioneer 02/28/2017 19.88 1,988.34 2,008.22 Property Address: 11030 Rte 98 TOTAL TAXES DUE 03/31/2017 39.77 1,988.34 2,028.11 \$1,988.34

Davies Thomas J 11030 Rte 98 Freedom, NY 14065



* For Fiscal Year 01/01/2017 to 12/31/2017

* Warrant Date 01/01/2017

Bill No. Sequence No.

000284 289

Page No. 1 of 1

MAKE CHECKS PAYABLE TO:

Freedom Tax Collector 1188 Eagle Street POB 89 Sandusky, NY 14133

716-492-0961 ext 1

TO PAY IN PERSON

1188 Eagle St Mon 9:00AM-1PM Wed noon-3PM (Jan only) Thurs 12-3PM (Jan only) & 6-8

Fri 9:00AM-1PM Sat 9:00AM - Noon

Davis Katherine E 11852 Bixby Hill Rd Arcade, NY 14009

SWIS S/B/L ADDRESS & LEGAL DESCRIPTION & CK DIGIT

5.004-1-10.2 044200 Address: Bixby Hill Rd Town of: Freedom

School: Yorkshire/pioneer

NYS Tax & Finance School District Code:

312 - Vac w/imprv Roll Sect. 1 Parcel Acreage: 2.03

Account No.

Bank Code

CNTY 21,300,484 **Estimated State Aid:**

4,500

4,500

100.00

TOWN 92,000

PROPERTY TAXPAYER'S BILL OF RIGHTS

The Total Assessed Value of this property is:

For more information, call your assessor at 716/492-0961

The Uniform Percentage of Value used to establish assessments in your municipality was:

The assessor estimates the Full Market Value of this property as of July 1, 2015 was:

If you feel your assessment is too high, you have the right to seek a reduction in the future. For further information, please talk to your assessor or go to www.cattco.org/real_property. Please note that the period for filing complaints on the above assessment has passed.

Value Tax Purpose Full Value Estimate Value Exemption Exemption Tax Purpose Full Value Estimate

PROPERTY TAX Taxing Purpose	<u>ŒS</u>	Total Tax Levy	% Change From <u>Prior Year</u>	Taxable Assessed Value or Units	Rates per \$1000 or per Unit	Tax Amount
County Tax - 2017		54,596,538	2.2	4,500.00	12.854959	57.85
Town Tax - 2017		486,474	0.5	4,500.00	4.152014	18.68
Arcade Fire	TOTAL	45,669	-13.8	4,500.00	.542396	2.44
If 65 or over, and t	his is your prima	ry residence, you may be				
eligible for a Sr. Ci	itizen exemption	You must apply by 3/1.				

Property description(s): 24 06 04

Penaity/Interest	Amount	<u> 1 otai Due</u>	
0.00	78.97	78.97	
0.79	78.97	79.76	
1.58	78.97	80.55	
	0.00 0.79	0.00 78.97 0.79 78.97	

TOTAL TAXES DUE

\$78.97

Apply For Third Party Notification By: 12/15/2017

CHECK BOX [] AND RETURN ENTIRE BILL FOR RECEIPT

Bill No. 000284 2017 TOWN & COUNTY TAXES 044200 5.004-1-10.2 RECEIVER'S STUB Freedom Town of: Pay By: 01/31/2017 **Bank Code** 0.00 78.97 78.97 School: Yorkshire/pioneer 02/28/2017 0.79 78.97 79.76 Property Address: Bixby Hill Rd TOTAL TAXES DUE 03/31/2017 1.58 78.97 80.55 \$78.97

Davis Katherine E 11852 Bixby Hill Rd Arcade, NY 14009



* For Fiscal Year 01/01/2017 to 12/31/2017

* Warrant Date 01/01/2017

Bill No. Sequence No.

000285 290

Page No.

1 of 1

MAKE CHECKS PAYABLE TO:

Freedom Tax Collector 1188 Eagle Street POB 89 Sandusky, NY 14133

716-492-0961 ext 1

TO PAY IN PERSON

1188 Eagle St Mon 9:00AM-1PM Wed noon-3PM (Jan only) Thurs 12-3PM (Jan only) & 6-8 Fri 9:00AM-1PM

Sat 9:00AM - Noon

Davis Katherine E 11852 Bixby Hill Rd Arcade, NY 14009

SWIS S/B/L ADDRESS & LEGAL DESCRIPTION & CK DIGIT

5.004-1-10.3 044200

Address: 11852 Bixby Hill Rd

Town of: Freedom

School: Yorkshire/pioneer

NYS Tax & Finance School District Code:

138,600

100.00

138,600

210 - 1 Family Res Roll Sect. 1

Parcel Acreage:

Account No.

Bank Code

CNTY 21,300,484 **Estimated State Aid:**

2.35

TOWN 92,000

PROPERTY TAXPAYER'S BILL OF RIGHTS

The Total Assessed Value of this property is:

The Uniform Percentage of Value used to establish assessments in your municipality was:

The assessor estimates the Full Market Value of this property as of July 1, 2015 was:

If you feel your assessment is too high, you have the right to seek a reduction in the future. For further information, please talk to your assessor or go to www.cattco.org/real_property. Please note that the period for filing complaints on the above assessment has passed.

Exemption	Value	Tax Purpose	Full Value Estimate	Exemption	<u>Value</u>	Tax Purpose	Full Value Estimate

PROPERTY TAXI	E <u>S</u>		% Change From	Taxable Assessed Value or Units	Rates per \$1000	
Taxing Purpose		Total Tax Levy	Prior Year		or per Unit	Tax Amount
County Tax - 2017		54,596,538	2.2	138,600.00	12.854959	1,781.70
Town Tax - 2017		486,474	0.5	138,600.00	4.152014	575.47
Arcade Fire	TOTAL	45,669	-13.8	138,600.00	.542396	75.18
If 65 or over, and this is your primary residence, you may be						
eligible for a Sr. Citizen exemption. You must apply by 3/1.						
For more information, call your assessor at 716/492-0961						

Property description(s): 24 06 04

PENALTY SCHEDULE	renaity/interest	Amount	1 otal Due
Due By: 01/31/2017	0.00	2,432.35	2,432.35
02/28/2017	24.32	2,432.35	2,456.67
03/31/2017	48.65	2,432.35	2,481.00

TOTAL TAXES DUE

\$2,432.35

Apply For Third Party Notification By: 12/15/2017

Yorkshire/pioneer

11852 Bixby Hill Rd

CHECK BOX [] AND RETURN ENTIRE BILL FOR RECEIPT

2017 TOWN & COUNTY TAXES RECEIVER'S STUB Town of: Freedom

Pay By: 01/31/2017 02/28/2017

03/31/2017

0.00 2,432,35 24.32 2,432.35 48.65 2.432.35

2,432,35 2,456.67 2,481.00

Bill No. 000285 044200 5.004-1-10.3

Bank Code

TOTAL TAXES DUE \$2,432.35

Davis Katherine E 11852 Bixby Hill Rd Arcade, NY 14009

School:

Property Address:



* For Fiscal Year 01/01/2017 to 12/31/2017

* Warrant Date 01/01/2017

Bill No. Sequence No.

000286 291

Roll Sect. 1

Page No. 1 of 1

MAKE CHECKS PAYABLE TO:

Freedom Tax Collector 1188 Eagle Street POB 89 Sandusky, NY 14133

716-492-0961 ext 1

TO PAY IN PERSON

Sat 9:00AM - Noon

1188 Eagle St Mon 9:00AM-1PM Wed noon-3PM (Jan only) Thurs 12-3PM (Jan only) & 6-8 Fri 9:00AM-1PM

Davis Rachel L 1175 Cross Rd Freedom, NY 14065 SWIS S/B/L ADDRESS & LEGAL DESCRIPTION & CK DIGIT

23.001-1-4.3 044200 Address: 1175 Cross Rd Town of: Freedom

Yorkshire/pioneer School:

NYS Tax & Finance School District Code:

100,000

210 - 1 Family Res Parcel Acreage: 1.05 Account No. 0954 **Bank Code** 017

Estimated State Aid:

CNTY 21,300,484

TOWN 92,000

PROPERTY TAXPAYER'S BILL OF RIGHTS

The Total Assessed Value of this property is:

The Uniform Percentage of Value used to establish assessments in your municipality was: 100.00 The assessor estimates the Full Market Value of this property as of July 1, 2015 was: 100,000

If you feel your assessment is too high, you have the right to seek a reduction in the future. For further information, please talk to your assessor or go to www.cattco.org/real_property. Please note that the period for filing complaints on the above assessment has passed.

For more information, call your assessor at 716/492-0961

Value Tax Purpose Full Value Estimate Value Exemption Exemption Tax Purpose Full Value Estimate

PROPERTY TAXE Taxing Purpose	<u>ES</u>	Total Tax Levy	% Change From <u>Prior Year</u>	Taxable Assessed Value or Units	Rates per \$1000 or per Unit	Tax Amount
County Tax - 2017		54,596,538	2.2	100,000.00	12.854959	1,285.50
Town Tax - 2017		486,474	0.5	100,000.00	4.152014	415.20
Famersville Fire	TOTAL	18,920	-6.8	100,000.00	.922197	92.22
If 65 or over, and this is your primary residence, you may be						
eligible for a Sr. Citi	izen exemption	You must apply by 3/1				

Property description(s): 34 06 03

PENALTY SCHEDULE	Penaity/Interest	<u>Amount</u>	Total Due
Due By: 01/31/2017	0.00	1,792.92	1,792.92
02/28/2017	17.93	1,792.92	1,810.85
03/31/2017	35.86	1,792.92	1,828.78

TOTAL TAXES DUE

\$1,792.92

Apply For Third Party Notification By: 12/15/2017

CHECK BOX [] AND RETURN ENTIRE BILL FOR RECEIPT

Bill No. 000286 2017 TOWN & COUNTY TAXES 044200 23.001-1-4.3 RECEIVER'S STUB Town of: Freedom Pay By: 01/31/2017 Bank Code 017 0.00 1,792,92 1,792,92 School: Yorkshire/pioneer 02/28/2017 17.93 1,792.92 1,810.85 Property Address: 1175 Cross Rd TOTAL TAXES DUE 1,792.92 03/31/2017 35.86 1,828.78 \$1,792.92

Davis Rachel L 1175 Cross Rd Freedom, NY 14065



* For Fiscal Year 01/01/2017 to 12/31/2017

* Warrant Date 01/01/2017

Bill No. Sequence No.

000287 292

292 1 of 1

Page No.

MAKE CHECKS PAYABLE TO:

Freedom Tax Collector 1188 Eagle Street POB 89 Sandusky, NY 14133

716-492-0961 ext 1

TO PAY IN PERSON

1188 Eagle St Mon 9:00AM-1PM Wed noon-3PM (Jan only) Thurs 12-3PM (Jan only) & 6-8

Fri 9:00AM-1PM Sat 9:00AM - Noon

DeFILIPPO KATHLEEN A.

Brenda Schmidt 1244 Eagle St Arcade, NY 14009 SWIS S/B/L ADDRESS & LEGAL DESCRIPTION & CK DIGIT

044200 14.005-1-61 Address: 1244 Eagle St **Town of:** Freedom

School: Yorkshire/pioneer

NYS Tax & Finance School District Code:

210 - 1 Family Res **Roll Sect.** 1 **Parcel Dimensions:** 120.00 X 230.00

Account No. 0218 Bank Code 017

Estimated State Aid:

CNTY 21,300,484

TOWN 92,000

PROPERTY TAXPAYER'S BILL OF RIGHTS
The Total Assessed Value of this property is:

The Total Assessed Value of this property is:

92,800

The Uniform Percentage of Value used to establish assessments in your municipality was:

100.00

The assessor estimates the Full Market Value of this property as of July 1, 2015 was:

92,800

If you feel your assessment is too high, you have the right to seek a reduction in the future. For further information, please talk to your assessor or go to www.cattco.org/real_property. Please note that the period for filing complaints

on the above assessment has passed.

For more information, call your assessor at 716/492-0961

Exemption Value Tax Purpose Full Value Estimate **Exemption** Value Tax Purpose Full Value Estimate

PROPERTY TAXE Taxing Purpose	<u>S</u>	Total Tax Levy	% Change From <u>Prior Year</u>	Taxable Assessed Value or Units	Rates per \$1000 or per Unit	Tax Amount
County Tax - 2017		54,596,538	2.2	92,800.00	12.854959	1,192.94
Town Tax - 2017		486,474	0.5	92,800.00	4.152014	385.31
Arcade Fire	TOTAL	45,669	-13.8	92,800.00	.542396	50.33
If 65 or over, and this is your primary residence, you may be						
eligible for a Sr. Citizen exemption. You must apply by 3/1.						

Property description(s): 38 06 03

PENALTY SCHEDULE	Penalty/Interest	<u>Amount</u>	Total Due
Due By: 01/31/2017	0.00	1,628.58	1,628.58
02/28/2017	16.29	1,628.58	1,644.87
03/31/2017	32.57	1,628.58	1,661.15

TOTAL TAXES DUE

\$1,628.58

Apply For Third Party Notification By: 12/15/2017

Taxes paid by _____CA CH

CHECK BOX [] AND RETURN ENTIRE BILL FOR RECEIPT

Bill No. 000287 2017 TOWN & COUNTY TAXES 044200 14.005-1-61 RECEIVER'S STUB Freedom Town of: Pay By: 01/31/2017 Bank Code 017 0.00 1.628.58 1.628.58 School: Yorkshire/pioneer 02/28/2017 16.29 1,628.58 1,644.87 Property Address: TOTAL TAXES DUE 1244 Eagle St 1,661.15 03/31/2017 32.57 1,628.58 \$1,628.58

DeFILIPPO KATHLEEN A.

Brenda Schmidt 1244 Eagle St Arcade, NY 14009



* For Fiscal Year 01/01/2017 to 12/31/2017

* Warrant Date 01/01/2017

Bill No. Sequence No.

000288

293 Page No. 1 of 1

MAKE CHECKS PAYABLE TO:

Freedom Tax Collector 1188 Eagle Street POB 89 Sandusky, NY 14133

716-492-0961 ext 1

TO PAY IN PERSON

1188 Eagle St Mon 9:00AM-1PM Wed noon-3PM (Jan only) Thurs 12-3PM (Jan only) & 6-8

Fri 9:00AM-1PM Sat 9:00AM - Noon

Delaney Eugene 11700 Grove St Delevan, NY 14042 SWIS S/B/L ADDRESS & LEGAL DESCRIPTION & CK DIGIT

6.003-2-40.6 044200 Address: 1588 Green Rd Town of: Freedom

Yorkshire/pioneer School:

NYS Tax & Finance School District Code:

95,300

100.00

95,300

210 - 1 Family Res Roll Sect. 1 **Parcel Dimensions:** 200.00 X 193.05

Account No.

Bank Code

Estimated State Aid:

CNTY 21,300,484

TOWN 92,000

PROPERTY TAXPAYER'S BILL OF RIGHTS

The Total Assessed Value of this property is:

The Uniform Percentage of Value used to establish assessments in your municipality was: The assessor estimates the Full Market Value of this property as of July 1, 2015 was:

If you feel your assessment is too high, you have the right to seek a reduction in the future. For further information, please talk to your assessor or go to www.cattco.org/real_property. Please note that the period for filing complaints

on the above assessment has passed.

Value Tax Purpose Full Value Estimate Value Exemption Exemption Tax Purpose Full Value Estimate

PROPERTY TAXE	E <u>S</u>		% Change From	Taxable Assessed Value or Units	Rates per \$1000	
Taxing Purpose		Total Tax Levy	Prior Year	Tunus Tabbesseu Vuide 62 Cinus	or per Unit	Tax Amount
County Tax - 2017		54,596,538	2.2	95,300.00	12.854959	1,225.08
Town Tax - 2017		486,474	0.5	95,300.00	4.152014	395.69
School Relevy						1,416.48
Arcade Fire	TOTAL	45,669	-13.8	95,300.00	.542396	51.69
If 65 or over, and this is your primary residence, you may be						
eligible for a Sr. Citizen exemption. You must apply by 3/1.						
For more information, call your assessor at 716/492-0961						

Property description(s): 07 06 04

Penalty/Interest	<u>Amount</u>	Total Due
0.00	3,088.94	3,088.94
30.89	3,088.94	3,119.83
61.78	3,088.94	3,150.72
	0.00 30.89	0.00 3,088.94 30.89 3,088.94

TOTAL TAXES DUE

\$3,088.94

Apply For Third Party Notification By: 12/15/2017

CHECK BOX [] AND RETURN ENTIRE BILL FOR RECEIPT

Bill No. 000288 2017 TOWN & COUNTY TAXES 044200 6.003-2-40.6 RECEIVER'S STUB Town of: Freedom Pay By: 01/31/2017 **Bank Code** 0.00 3.088.94 3.088.94 School: Yorkshire/pioneer 02/28/2017 30.89 3,088.94 3,119.83 Property Address: 1588 Green Rd TOTAL TAXES DUE 03/31/2017 61.78 3,088.94 3,150.72 \$3,088.94

Delaney Eugene 11700 Grove St Delevan, NY 14042



* For Fiscal Year 01/01/2017 to 12/31/2017

* Warrant Date 01/01/2017

Bill No. Sequence No.

000289 294

Page No. 1 of 1

MAKE CHECKS PAYABLE TO:

Freedom Tax Collector 1188 Eagle Street POB 89 Sandusky, NY 14133

716-492-0961 ext 1

TO PAY IN PERSON

1188 Eagle St Mon 9:00AM-1PM Wed noon-3PM (Jan only) Thurs 12-3PM (Jan only) & 6-8

Fri 9:00AM-1PM Sat 9:00AM - Noon

Demmin Christopher 10549 Marble Springs Rd Delevan, NY 14042

SWIS S/B/L ADDRESS & LEGAL DESCRIPTION & CK DIGIT

22.002-1-5 044200

Address: 10549 Marble Springs Rd

Town of: Freedom

School: Yorkshire/pioneer

NYS Tax & Finance School District Code:

102,100

210 - 1 Family Res Roll Sect. 1

Parcel Acreage: 1.94 Account No. 0316 **Bank Code** 032

Estimated State Aid:

CNTY 21,300,484

TOWN 92,000

PROPERTY TAXPAYER'S BILL OF RIGHTS

The Total Assessed Value of this property is:

The Uniform Percentage of Value used to establish assessments in your municipality was: 100.00 The assessor estimates the Full Market Value of this property as of July 1, 2015 was: 102,100

If you feel your assessment is too high, you have the right to seek a reduction in the future. For further information, please talk to your assessor or go to www.cattco.org/real_property. Please note that the period for filing complaints on the above assessment has passed.

Value Tax Purpose Full Value Estimate Value Exemption Exemption Tax Purpose Full Value Estimate

PROPERTY TAXE	<u>S</u>		% Change From	Taxable Assessed Value or Units	Rates per \$1000	
Taxing Purpose		Total Tax Levy	Prior Year		or per Unit	Tax Amount
County Tax - 2017		54,596,538	2.2	102,100.00	12.854959	1,312.49
Town Tax - 2017		486,474	0.5	102,100.00	4.152014	423.92
Delevan Fire	TOTAL	10,000	0.0	102,100.00	.422232	43.11
If 65 or over, and this is your primary residence, you may be						
eligible for a Sr. Citizen exemption. You must apply by 3/1.						
For more information, call your assessor at 716/492-0961						

Property description(s): 19 06 04

Penalty/Interest	Amount	<u> 1 otal Due</u>
0.00	1,779.52	1,779.52
17.80	1,779.52	1,797.32
35.59	1,779.52	1,815.11
	17.80	0.00 1,779.52 17.80 1,779.52

TOTAL TAXES DUE

\$1,779.52

Apply For Third Party Notification By: 12/15/2017

CHECK BOX [] AND RETURN ENTIRE BILL FOR RECEIPT

Bill No. 000289 2017 TOWN & COUNTY TAXES 044200 RECEIVER'S STUB 22.002-1-5 Freedom Town of: Pay By: 01/31/2017 Bank Code 032 0.00 1,779.52 1,779.52 School: Yorkshire/pioneer 02/28/2017 17.80 1,779.52 1,797.32 Property Address: TOTAL TAXES DUE 10549 Marble Springs Rd 03/31/2017 35.59 1.779.52 1,815.11 \$1,779.52

Demmin Christopher 10549 Marble Springs Rd Delevan, NY 14042



* For Fiscal Year 01/01/2017 to 12/31/2017

* Warrant Date 01/01/2017

Bill No. Sequence No.

000290

Page No.

295

1 of 1

MAKE CHECKS PAYABLE TO:

Freedom Tax Collector 1188 Eagle Street POB 89 Sandusky, NY 14133

1188 Eagle St Mon 9:00AM-1PM Wed noon-3PM (Jan only) Thurs 12-3PM (Jan only) & 6-8 Fri 9:00AM-1PM

TO PAY IN PERSON

Sat 9:00AM - Noon

716-492-0961 ext 1

Deptula Paul T 10309 Marble Spring Rd Delevan, NY 14042

SWIS S/B/L ADDRESS & LEGAL DESCRIPTION & CK DIGIT

22.002-1-10 044200

Address: 10309 Marble Springs Rd

Town of: Freedom

School: Yorkshire/pioneer

NYS Tax & Finance School District Code:

61.900

210 - 1 Family Res

Roll Sect. 1

Parcel Acreage: 1.04 Account No. 0119 **Bank Code** 017

Estimated State Aid:

CNTY 21,300,484

TOWN 92,000

PROPERTY TAXPAYER'S BILL OF RIGHTS

The Total Assessed Value of this property is:

The Uniform Percentage of Value used to establish assessments in your municipality was: 100.00 The assessor estimates the Full Market Value of this property as of July 1, 2015 was: 61.900

If you feel your assessment is too high, you have the right to seek a reduction in the future. For further information, please talk to your assessor or go to www.cattco.org/real_property. Please note that the period for filing complaints on the above assessment has passed.

Exemption	Value	Tax Purpose	Full Value Estimate	Exemption	Value	Tax Purpose	Full Value Estimate
------------------	-------	-------------	---------------------	------------------	-------	-------------	---------------------

PROPERTY TAXES Taxing Purpose	<u>Total Tax Levy</u>	% Change From <u>Prior Year</u>	Taxable Assessed Value or Units	Rates per \$1000 or per Unit	Tax Amount	
County Tax - 2017	54,596,538	2.2	61,900.00	12.854959	795.72	
Town Tax - 2017	486,474	0.5	61,900.00	4.152014	257.01	
Delevan Fire TO	TAL 10,000	0.0	61,900.00	.422232	26.14	
If 65 or over, and this is your primary residence, you may be						
eligible for a Sr. Citizen exemption. You must apply by 3/1.						
For more information, call your assessor at 716/492-0961						

Property description(s): 18 06 04

PENALIY	SCHEDULE	renaity/interest	Amount	Total Due
Due By: 0	1/31/2017	0.00	1,078.87	1,078.87
0	2/28/2017	10.79	1,078.87	1,089.66
0	3/31/2017	21.58	1,078.87	1,100.45

TOTAL TAXES DUE

\$1,078.87

Apply For Third Party Notification By: 12/15/2017

CHECK BOX [] AND RETURN ENTIRE BILL FOR RECEIPT

Bill No. 000290 2017 TOWN & COUNTY TAXES 044200 22.002-1-10 RECEIVER'S STUB Freedom Town of: Pay By: 01/31/2017 Bank Code 017 0.00 1.078.87 1.078.87 School: Yorkshire/pioneer 02/28/2017 10.79 1,078.87 1,089.66 Property Address: TOTAL TAXES DUE 10309 Marble Springs Rd 03/31/2017 21.58 1,078.87 1,100.45 \$1,078.87

Deptula Paul T 10309 Marble Spring Rd Delevan, NY 14042



* For Fiscal Year 01/01/2017 to 12/31/2017

* Warrant Date 01/01/2017

Bill No. Sequence No.

000291 296 1 of 1

Page No.

MAKE CHECKS PAYABLE TO:

Freedom Tax Collector 1188 Eagle Street POB 89 Sandusky, NY 14133

716-492-0961 ext 1

TO PAY IN PERSON

1188 Eagle St Mon 9:00AM-1PM Wed noon-3PM (Jan only) Thurs 12-3PM (Jan only) & 6-8

Fri 9:00AM-1PM Sat 9:00AM - Noon

Derkovitz Norman J Derkovitz Jeffrey N 24 Kennedy St Lancaster, NY 14086

SWIS S/B/L ADDRESS & LEGAL DESCRIPTION & CK DIGIT

23.001-1-19.1 044200 Address: Sandbank Rd Town of: Freedom

Yorkshire/pioneer School:

NYS Tax & Finance School District Code:

47,600

100.00

47,600

322 - Rural vac>10 Roll Sect. 1 Parcel Acreage: 49.55

Account No.

Bank Code

Estimated State Aid:

CNTY 21,300,484

TOWN 92,000

PROPERTY TAXPAYER'S BILL OF RIGHTS

The Total Assessed Value of this property is:

The Uniform Percentage of Value used to establish assessments in your municipality was: The assessor estimates the Full Market Value of this property as of July 1, 2015 was:

If you feel your assessment is too high, you have the right to seek a reduction in the future. For further information, please talk to your assessor or go to www.cattco.org/real_property. Please note that the period for filing complaints on the above assessment has passed.

Value Tax Purpose Full Value Estimate Value Exemption Exemption Tax Purpose Full Value Estimate

PROPERTY TAXES	<u>S</u>		% Change From	Taxable Assessed Value or Units	Rates per \$1000	
Taxing Purpose		Total Tax Levy	Prior Year		or per Unit	Tax Amount
County Tax - 2017		54,596,538	2.2	47,600.00	12.854959	611.90
Town Tax - 2017		486,474	0.5	47,600.00	4.152014	197.64
Famersville Fire	TOTAL	18,920	-6.8	47,600.00	.922197	43.90
If 65 or over, and this is your primary residence, you may be						
eligible for a Sr. Citizen exemption. You must apply by 3/1.						
For more information, call your assessor at 716/492-0961						

Ff 440.30 Property description(s): 34 06 03

PENALTY SCHEDULE	Penalty/Interest	Amount	Total Due	
Due By: 01/31/2017	0.00	853.44	853.44	
02/28/2017	8.53	853.44	861.97	
03/31/2017	17.07	853.44	870.51	

TOTAL TAXES DUE

\$853,44

Apply For Third Party Notification By: 12/15/2017

CHECK BOX [] AND RETURN ENTIRE BILL FOR RECEIPT

Bill No. 000291 2017 TOWN & COUNTY TAXES 044200 23.001-1-19.1 RECEIVER'S STUB Town of: Freedom Pay By: 01/31/2017 **Bank Code** 0.00 853.44 853.44 School: Yorkshire/pioneer 02/28/2017 8.53 853.44 861.97 Property Address: Sandbank Rd TOTAL TAXES DUE 17.07 03/31/2017 853.44 870.51 \$853.44

Derkovitz Norman J Derkovitz Jeffrey N 24 Kennedy St Lancaster, NY 14086



* For Fiscal Year 01/01/2017 to 12/31/2017

* Warrant Date 01/01/2017

Bill No. Sequence No.

000292 297

Page No. 1 of 1

MAKE CHECKS PAYABLE TO:

Freedom Tax Collector 1188 Eagle Street POB 89 Sandusky, NY 14133

716-492-0961 ext 1

TO PAY IN PERSON

Sat 9:00AM - Noon

1188 Eagle St Mon 9:00AM-1PM Wed noon-3PM (Jan only) Thurs 12-3PM (Jan only) & 6-8 Fri 9:00AM-1PM

Diaz Mark Diaz Kathy PO Box 183 Delevan, NY 14042

SWIS S/B/L ADDRESS & LEGAL DESCRIPTION & CK DIGIT

23.001-1-14.2 044200 Address: Sandbank Rd Town of: Freedom Yorkshire/pioneer School:

NYS Tax & Finance School District Code:

322 - Rural vac>10 Roll Sect. 1 Parcel Acreage: 15.60

25,700

100.00

25,700

Account No.

Bank Code

Estimated State Aid:

CNTY 21,300,484

TOWN 92,000

PROPERTY TAXPAYER'S BILL OF RIGHTS

The Total Assessed Value of this property is:

The Uniform Percentage of Value used to establish assessments in your municipality was: The assessor estimates the Full Market Value of this property as of July 1, 2015 was:

If you feel your assessment is too high, you have the right to seek a reduction in the future. For further information, please talk to your assessor or go to www.cattco.org/real_property. Please note that the period for filing complaints on the above assessment has passed.

Value Tax Purpose Full Value Estimate Value Exemption Exemption Tax Purpose Full Value Estimate

PROPERTY TAXES	<u>S</u>		% Change From	Taxable Assessed Value or Units	Rates per \$1000	
Taxing Purpose		Total Tax Levy	Prior Year	Tunuse Tablessed Value of Chills	or per Unit	Tax Amount
County Tax - 2017		54,596,538	2.2	25,700.00	12.854959	330.37
Town Tax - 2017		486,474	0.5	25,700.00	4.152014	106.71
Famersville Fire	TOTAL	18,920	-6.8	25,700.00	.922197	23.70
If 65 or over, and this is your primary residence, you may be						
eligible for a Sr. Citizen exemption. You must apply by 3/1.						
For more information, call your assessor at 716/492-0961						

Property description(s): 33 06 03

Penaity/Interest	<u>Amount</u>	<u> 1 otai Due</u>
0.00	460.78	460.78
4.61	460.78	465.39
9.22	460.78	470.00
	0.00 4.61	0.00 460.78 4.61 460.78

TOTAL TAXES DUE

\$460.78

Apply For Third Party Notification By: 12/15/2017

CHECK BOX [] AND RETURN ENTIRE BILL FOR RECEIPT

Bill No. 000292 2017 TOWN & COUNTY TAXES 044200 23.001-1-14.2 RECEIVER'S STUB Town of: Freedom Pay By: 01/31/2017 **Bank Code** 0.00 460.78 460.78 School: Yorkshire/pioneer 02/28/2017 4.61 460.78 465.39 Property Address: Sandbank Rd TOTAL TAXES DUE 03/31/2017 460.78 470.00 9.22 \$460.78

Diaz Mark Diaz Kathy PO Box 183 Delevan, NY 14042



* For Fiscal Year 01/01/2017 to 12/31/2017

* Warrant Date 01/01/2017

Bill No. Sequence No.

8.13

000293 298

Page No.

1 of 1

MAKE CHECKS PAYABLE TO:

Freedom Tax Collector 1188 Eagle Street POB 89 Sandusky, NY 14133

716-492-0961 ext 1

TO PAY IN PERSON

1188 Eagle St Mon 9:00AM-1PM Wed noon-3PM (Jan only) Thurs 12-3PM (Jan only) & 6-8

Fri 9:00AM-1PM Sat 9:00AM - Noon

Diaz Mark Diaz Kathy PO Box 183 Delevan, NY 14042

SWIS S/B/L ADDRESS & LEGAL DESCRIPTION & CK DIGIT

23.001-1-14.5 044200

Address: Sandbank Rd (Off)

Town of: Freedom

School: Yorkshire/pioneer

NYS Tax & Finance School District Code:

51.600

100.00

51.600

260 - Seasonal res Roll Sect. 1

Parcel Acreage: Account No.

Bank Code

Estimated State Aid:

CNTY 21,300,484

TOWN 92,000

PROPERTY TAXPAYER'S BILL OF RIGHTS

The Total Assessed Value of this property is:

The Uniform Percentage of Value used to establish assessments in your municipality was: The assessor estimates the Full Market Value of this property as of July 1, 2015 was:

If you feel your assessment is too high, you have the right to seek a reduction in the future. For further information, please talk to your assessor or go to www.cattco.org/real_property. Please note that the period for filing complaints on the above assessment has passed.

Value Tax Purpose Full Value Estimate Value Exemption Exemption Tax Purpose Full Value Estimate

PROPERTY TAXES		% Change From	Taxable Assessed Value or Units	Rates per \$1000		
Taxing Purpose	Total Tax Levy	Prior Year		or per Unit	Tax Amount	
County Tax - 2017	54,596,538	2.2	51,600.00	12.854959	663.32	
Town Tax - 2017	486,474	0.5	51,600.00	4.152014	214.24	
Famersville Fire TOTAL	18,920	-6.8	51,600.00	.922197	47.59	
If 65 or over, and this is your primary residence, you may be						
eligible for a Sr. Citizen exemption. You must apply by 3/1.						
For more information, call your assessor at 716/492-0061						

Property description(s): 33 06 03

Penaity/Interest	<u>Amount</u>	<u> 1 otai Due</u>
0.00	925.15	925.15
9.25	925.15	934.40
18.50	925.15	943.65
	0.00 9.25	0.00 925.15 9.25 925.15

TOTAL TAXES DUE

\$925.15

Apply For Third Party Notification By: 12/15/2017

CHECK BOX [] AND RETURN ENTIRE BILL FOR RECEIPT

Bill No. 000293 2017 TOWN & COUNTY TAXES 044200 23.001-1-14.5 RECEIVER'S STUB Town of: Freedom Pay By: 01/31/2017 **Bank Code** 0.00 925.15 925.15 School: Yorkshire/pioneer 02/28/2017 9.25 925.15 934.40 Property Address: TOTAL TAXES DUE Sandbank Rd (Off) 03/31/2017 18.50 925.15 943.65 \$925.15

Diaz Mark Diaz Kathy PO Box 183 Delevan, NY 14042



* For Fiscal Year 01/01/2017 to 12/31/2017

* Warrant Date 01/01/2017

Bill No. Sequence No.

000294 300

Page No.

1 of 1

MAKE CHECKS PAYABLE TO:

Freedom Tax Collector 1188 Eagle Street POB 89 Sandusky, NY 14133

716-492-0961 ext 1

TO PAY IN PERSON

1188 Eagle St Mon 9:00AM-1PM Wed noon-3PM (Jan only) Thurs 12-3PM (Jan only) & 6-8 Fri 9:00AM-1PM

Sat 9:00AM - Noon

DIAZ MARK & KATHY 27 North Main Street Delevan, NY 14042

SWIS S/B/L ADDRESS & LEGAL DESCRIPTION & CK DIGIT

23.001-1-14.7 044200

Address: 10157 Sandbank Rd

Town of: Freedom

Yorkshire/pioneer School:

NYS Tax & Finance School District Code:

56,600

100.00

270 - Mfg housing Roll Sect. 1

Parcel Acreage: Account No.

1.00

Bank Code

Estimated State Aid:

CNTY 21,300,484

TOWN 92,000

PROPERTY TAXPAYER'S BILL OF RIGHTS

The Total Assessed Value of this property is:

The Uniform Percentage of Value used to establish assessments in your municipality was: The assessor estimates the Full Market Value of this property as of July 1, 2015 was:

56,600 If you feel your assessment is too high, you have the right to seek a reduction in the future. For further information, please talk to your assessor or go to www.cattco.org/real_property. Please note that the period for filing complaints

on the above assessment has passed.

For more information, call your assessor at 716/492-0961

Value Tax Purpose Full Value Estimate Value Exemption Exemption Tax Purpose Full Value Estimate

PROPERTY TAXE Taxing Purpose	E <u>S</u>	Total Tax Levy	% Change From <u>Prior Year</u>	Taxable Assessed Value or Units	Rates per \$1000 or per Unit	Tax Amount
County Tax - 2017		54,596,538	2.2	56,600.00	12.854959	727.59
Town Tax - 2017		486,474	0.5	56,600.00	4.152014	235.00
Famersville Fire	TOTAL	18,920	-6.8	56,600.00	.922197	52.20
If 65 or over, and this is your primary residence, you may be						
eligible for a Sr. Citi	zen exemption	You must apply by 3/1.				

Property description(s): 33 06 03

PENALIY	SCHEDULE	renaity/interest	Amount	Total Due
Due By: 01	/31/2017	0.00	1,014.79	1,014.79
02	2/28/2017	10.15	1,014.79	1,024.94
03	3/31/2017	20.30	1,014.79	1,035.09

TOTAL TAXES DUE

\$1,014.79

Apply For Third Party Notification By: 12/15/2017

CHECK BOX [] AND RETURN ENTIRE BILL FOR RECEIPT

Bill No. 000294 2017 TOWN & COUNTY TAXES 044200 23.001-1-14.7 RECEIVER'S STUB Freedom Town of: Pay By: 01/31/2017 **Bank Code** 0.00 1.014.79 1.014.79 School: Yorkshire/pioneer 02/28/2017 10.15 1,014.79 1,024.94 Property Address: TOTAL TAXES DUE 10157 Sandbank Rd 20.30 03/31/2017 1,014.79 1,035.09 \$1,014.79

DIAZ MARK & KATHY 27 North Main Street Delevan, NY 14042



* For Fiscal Year 01/01/2017 to 12/31/2017

* Warrant Date 01/01/2017

Bill No. Sequence No.

000295

301 1 of 1

Page No.

MAKE CHECKS PAYABLE TO:

Freedom Tax Collector 1188 Eagle Street POB 89 Sandusky, NY 14133

716-492-0961 ext 1

TO PAY IN PERSON

1188 Eagle St Mon 9:00AM-1PM Wed noon-3PM (Jan only) Thurs 12-3PM (Jan only) & 6-8

Fri 9:00AM-1PM Sat 9:00AM - Noon

Dick Jack F Dick Ann M 1519 Green Rd Freedom, NY 14065

SWIS S/B/L ADDRESS & LEGAL DESCRIPTION & CK DIGIT

14.001-1-5.1 044200 Address: 1551 Green Rd Town of: Freedom

School: Yorkshire/pioneer

NYS Tax & Finance School District Code:

22,000

100.00

22,000

322 - Rural vac>10 Roll Sect. 1

10.55

Parcel Acreage: Account No.

Bank Code

Estimated State Aid:

CNTY 21,300,484

TOWN 92,000

PROPERTY TAXPAYER'S BILL OF RIGHTS

The Total Assessed Value of this property is:

The Uniform Percentage of Value used to establish assessments in your municipality was: The assessor estimates the Full Market Value of this property as of July 1, 2015 was:

If you feel your assessment is too high, you have the right to seek a reduction in the future. For further information, please talk to your assessor or go to www.cattco.org/real_property. Please note that the period for filing complaints on the above assessment has passed.

For more information, call your assessor at 716/492-0961

Value Tax Purpose Full Value Estimate Value Exemption Exemption Tax Purpose Full Value Estimate

PROPERTY TAXES	<u>!</u>		% Change From	Taxable Assessed Value or Units	Rates per \$1000	
Taxing Purpose		Total Tax Levy	Prior Year		or per Unit	Tax Amount
County Tax - 2017		54,596,538	2.2	22,000.00	12.854959	282.81
Town Tax - 2017		486,474	0.5	22,000.00	4.152014	91.34
Arcade Fire	TOTAL	45,669	-13.8	22,000.00	.542396	11.93
If 65 or over, and this	is your prima	ry residence, you may be				
eligible for a Sr. Citize	en exemption.	You must apply by 3/1.				

Property description(s): 06 06 03

PENALTY SCHEDULE	Penaity/Interest	Amount	<u> 1 otai Due</u>
Due By: 01/31/2017	0.00	386.08	386.08
02/28/2017	3.86	386.08	389.94
03/31/2017	7.72	386.08	393.80

TOTAL TAXES DUE

\$386.08

Apply For Third Party Notification By: 12/15/2017

CHECK BOX [] AND RETURN ENTIRE BILL FOR RECEIPT

Bill No. 000295 2017 TOWN & COUNTY TAXES 044200 14.001-1-5.1 RECEIVER'S STUB Town of: Freedom Pay By: 01/31/2017 **Bank Code** 0.00 386.08 386.08 School: Yorkshire/pioneer 02/28/2017 3.86 386.08 389.94 Property Address: TOTAL TAXES DUE 1551 Green Rd 03/31/2017 7.72 386.08 393.80 \$386.08

Dick Jack F Dick Ann M 1519 Green Rd Freedom, NY 14065



* For Fiscal Year 01/01/2017 to 12/31/2017

* Warrant Date 01/01/2017

Bill No. Sequence No.

Page No.

000296

1 of 1

302

MAKE CHECKS PAYABLE TO:

Freedom Tax Collector 1188 Eagle Street POB 89 Sandusky, NY 14133

716-492-0961 ext 1

TO PAY IN PERSON

1188 Eagle St Mon 9:00AM-1PM Wed noon-3PM (Jan only) Thurs 12-3PM (Jan only) & 6-8 Fri 9:00AM-1PM Sat 9:00AM - Noon

Dick Jack F Dick Ann M 1519 Green Rd Freedom, NY 14065

SWIS S/B/L ADDRESS & LEGAL DESCRIPTION & CK DIGIT

14.005-1-1.1 044200 Address: 1519 Green Rd Town of: Freedom

Yorkshire/pioneer School:

NYS Tax & Finance School District Code:

77,900

100.00

77,900

210 - 1 Family Res Roll Sect. 1 **Parcel Dimensions:** 163.00 X 240.00

Account No.

Bank Code

Estimated State Aid:

CNTY 21,300,484

TOWN 92,000

PROPERTY TAXPAYER'S BILL OF RIGHTS

The Total Assessed Value of this property is:

The Uniform Percentage of Value used to establish assessments in your municipality was: The assessor estimates the Full Market Value of this property as of July 1, 2015 was:

If you feel your assessment is too high, you have the right to seek a reduction in the future. For further information, please talk to your assessor or go to www.cattco.org/real_property. Please note that the period for filing complaints on the above assessment has passed.

For more information, call your assessor at 716/492-0961

Value Tax Purpose Full Value Estimate Value Exemption Exemption Tax Purpose Full Value Estimate

PROPERTY TA Taxing Purpose		Total Tax Levy	% Change From <u>Prior Year</u>	Taxable Assessed Value or Units	Rates per \$1000 or per Unit	Tax Amount
County Tax - 201	7	54,596,538	2.2	77,900.00	12.854959	1,001.40
Town Tax - 2017		486,474	0.5	77,900.00	4.152014	323.44
Arcade Fire	TOTAL	45,669	-13.8	77,900.00	.542396	42.25
Light	TOTAL	2,500	0.0	77,900.00	.249813	19.46
If 65 or over, and	this is your prima	ry residence, you may be				
eligible for a Sr. C	Citizen exemption	You must apply by 3/1.				

Property description(s): 06/39 06 03

Penalty/Interest	<u>Amount</u>	Total Due	
0.00	1,386.55	1,386.55	1
13.87	1,386.55	1,400.42	
27.73	1,386.55	1,414.28	
	0.00 13.87	0.00 1,386.55 13.87 1,386.55	0.00 1,386.55 1,386.55 13.87 1,386.55 1,400.42

TOTAL TAXES DUE

\$1,386.55

Apply For Third Party Notification By: 12/15/2017

CHECK BOX [] AND RETURN ENTIRE BILL FOR RECEIPT

Bill No. 000296 2017 TOWN & COUNTY TAXES 044200 14.005-1-1.1 RECEIVER'S STUB Town of: Freedom Pay By: 01/31/2017 **Bank Code** 0.00 1.386.55 1.386.55 School: Yorkshire/pioneer 02/28/2017 13.87 1,386.55 1,400.42 Property Address: TOTAL TAXES DUE 1519 Green Rd 03/31/2017 27.73 1,386.55 1,414.28 \$1,386.55

Dick Jack F Dick Ann M 1519 Green Rd Freedom, NY 14065



* For Fiscal Year 01/01/2017 to 12/31/2017

* Warrant Date 01/01/2017

Bill No. Sequence No. Page No.

000297 1 of 1

304

MAKE CHECKS PAYABLE TO:

TO PAY IN PERSON

Freedom Tax Collector 1188 Eagle Street POB 89 Sandusky, NY 14133

716-492-0961 ext 1

1188 Eagle St Mon 9:00AM-1PM Wed noon-3PM (Jan only) Thurs 12-3PM (Jan only) & 6-8

Fri 9:00AM-1PM Sat 9:00AM - Noon

DIEHL RONALD 8050 GOODRICH ROAD CLARENCE CENTER, NY 14032 SWIS S/B/L ADDRESS & LEGAL DESCRIPTION & CK DIGIT

13.004-1-7 044200

Address: 1983 Edmunds Rd

Town of: Freedom

School: Yorkshire/pioneer

NYS Tax & Finance School District Code:

158,600

100.00

158,600

240 - Rural res Roll Sect. 1

109.55

Parcel Acreage: Account No. 0541

Bank Code

Estimated State Aid:

CNTY 21,300,484

TOWN 92,000

PROPERTY TAXPAYER'S BILL OF RIGHTS

The Total Assessed Value of this property is:

For more information, call your assessor at 716/492-0961

The Uniform Percentage of Value used to establish assessments in your municipality was:

The assessor estimates the Full Market Value of this property as of July 1, 2015 was:

If you feel your assessment is too high, you have the right to seek a reduction in the future. For further information, please talk to your assessor or go to www.cattco.org/real_property. Please note that the period for filing complaints on the above assessment has passed.

Value Tax Purpose Full Value Estimate Value Exemption Exemption Tax Purpose Full Value Estimate

PROPERTY TAXE Taxing Purpose	<u>S</u>	Total Tax Levy	% Change From <u>Prior Year</u>	Taxable Assessed Value or Units	Rates per \$1000 or per Unit	Tax Amount
County Tax - 2017		54,596,538	2.2	158,600.00	12.854959	2,038.80
Town Tax - 2017		486,474	0.5	158,600.00	4.152014	658.51
Arcade Fire	TOTAL	45,669	-13.8	158,600.00	.542396	86.02
If 65 or over, and this is your primary residence, you may be eligible for a Sr. Citizen exemption. You must apply by 3/1.						

Property description(s): 12 06 04

PENALTY SCHEDULE	renaity/interest	Amount	1 otal Due
Due By: 01/31/2017	0.00	2,783.33	2,783.33
02/28/2017	27.83	2,783.33	2,811.16
03/31/2017	55.67	2,783.33	2,839.00

TOTAL TAXES DUE

\$2,783.33

Apply For Third Party Notification By: 12/15/2017

CHECK BOX [] AND RETURN ENTIRE BILL FOR RECEIPT

Bill No. 000297 2017 TOWN & COUNTY TAXES 044200 RECEIVER'S STUB 13.004-1-7 Town of: Freedom Pay By: 01/31/2017 **Bank Code** 0.00 2,783,33 2,783,33 School: Yorkshire/pioneer 02/28/2017 27.83 2,783.33 2,811.16 Property Address: 1983 Edmunds Rd TOTAL TAXES DUE 2,839.00 03/31/2017 55.67 2,783.33 \$2,783.33

DIEHL RONALD 8050 GOODRICH ROAD CLARENCE CENTER, NY 14032



* For Fiscal Year 01/01/2017 to 12/31/2017

* Warrant Date 01/01/2017

Bill No. Sequence No. Page No.

000298

305 1 of 1

MAKE CHECKS PAYABLE TO:

Freedom Tax Collector 1188 Eagle Street POB 89 Sandusky, NY 14133

716-492-0961 ext 1

TO PAY IN PERSON

Wed noon-3PM (Jan only)

Fri 9:00AM-1PM

Sat 9:00AM - Noon

1188 Eagle St Mon 9:00AM-1PM

Thurs 12-3PM (Jan only) & 6-8

044200

1983 Edmunds Rd

SWIS S/B/L ADDRESS & LEGAL DESCRIPTION & CK DIGIT

Address: Town of:

Freedom

14.003-1-1

School:

Yorkshire/pioneer

NYS Tax & Finance School District Code: 105 - Vac farmland

Roll Sect. 1

Parcel Acreage:

51.69

Account No.

Bank Code

63,100

100.00

63,100

Estimated State Aid:

CNTY 21,300,484

TOWN 92,000

PROPERTY TAXPAYER'S BILL OF RIGHTS

Diehl Ronald

8050 Goodrich Rd

Clarence Center, NY 14032

The Total Assessed Value of this property is:

The Uniform Percentage of Value used to establish assessments in your municipality was:

The assessor estimates the Full Market Value of this property as of July 1, 2015 was:

If you feel your assessment is too high, you have the right to seek a reduction in the future. For further information, please talk to your assessor or go to www.cattco.org/real_property. Please note that the period for filing complaints

on the above assessment has passed.

For more information, call your assessor at 716/492-0961

Value Tax Purpose Full Value Estimate Value Exemption Exemption Tax Purpose Full Value Estimate

PROPERTY TAX Taxing Purpose	KES	Total Tax Levy	% Change From <u>Prior Year</u>	Taxable Assessed Value or Units	Rates per \$1000 or per Unit	Tax Amount
County Tax - 2017	•	54,596,538	2.2	63,100.00	12.854959	811.15
Town Tax - 2017		486,474	0.5	63,100.00	4.152014	261.99
Arcade Fire	TOTAL	45,669	-13.8	63,100.00	.542396	34.23
If 65 or over, and this is your primary residence, you may be						
eligible for a Sr. Ci	itizen exemption	You must apply by 3/1.				

Property description(s): 04 06 03

PENALI	Y SCHEDULE	Penalty/Interest	<u>Amount</u>	Total Due
Due By:	01/31/2017	0.00	1,107.37	1,107.37
	02/28/2017	11.07	1,107.37	1,118.44
	03/31/2017	22.15	1,107.37	1,129.52

TOTAL TAXES DUE

\$1,107.37

Apply For Third Party Notification By: 12/15/2017

CHECK BOX [] AND RETURN ENTIRE BILL FOR RECEIPT

Bill No. 2017 TOWN & COUNTY TAXES 000298 044200 RECEIVER'S STUB 14.003-1-1 Town of: Freedom Pay By: 01/31/2017 **Bank Code** 0.00 1.107.37 1.107.37 School: Yorkshire/pioneer 02/28/2017 11.07 1,107.37 1,118.44 Property Address: 1983 Edmunds Rd TOTAL TAXES DUE 03/31/2017 22.15 1,107.37 1,129.52 \$1,107.37

Diehl Ronald 8050 Goodrich Rd Clarence Center, NY 14032



* For Fiscal Year 01/01/2017 to 12/31/2017

* Warrant Date 01/01/2017

Bill No. Sequence No.

000299 306

Page No. 1 of 1

MAKE CHECKS PAYABLE TO:

Freedom Tax Collector 1188 Eagle Street POB 89 Sandusky, NY 14133

716-492-0961 ext 1

TO PAY IN PERSON

Sat 9:00AM - Noon

1188 Eagle St Mon 9:00AM-1PM Wed noon-3PM (Jan only) Thurs 12-3PM (Jan only) & 6-8 Fri 9:00AM-1PM

DIXON BRIAN 11816 North Rd Freedom, NY 14065

SWIS S/B/L ADDRESS & LEGAL DESCRIPTION & CK DIGIT

6.004-1-7 044200 Address: 11816 North Rd Town of: Freedom

School: Yorkshire/pioneer

NYS Tax & Finance School District Code:

125,000

100.00

125,000

210 - 1 Family Res Roll Sect. 1

Parcel Acreage: Account No. 0122

17.32

Bank Code

Estimated State Aid:

CNTY 21,300,484

TOWN 92,000

PROPERTY TAXPAYER'S BILL OF RIGHTS

The Total Assessed Value of this property is:

The Uniform Percentage of Value used to establish assessments in your municipality was: The assessor estimates the Full Market Value of this property as of July 1, 2015 was:

If you feel your assessment is too high, you have the right to seek a reduction in the future. For further information, please talk to your assessor or go to www.cattco.org/real_property. Please note that the period for filing complaints on the above assessment has passed.

Exemption	<u>Value</u>	Tax Purpose	Full Value Estimate	Exemption	<u>Value</u>	Tax Purpose	Full Value Estimate
------------------	--------------	-------------	---------------------	------------------	--------------	-------------	---------------------

PROPERTY TAXES		% Change From	Taxable Assessed Value or Units	Rates per \$1000		
Taxing Purpose	Total Tax Levy	Prior Year		or per Unit	Tax Amount	
County Tax - 2017	54,596,538	2.2	125,000.00	12.854959	1,606.87	
Town Tax - 2017	486,474	0.5	125,000.00	4.152014	519.00	
Arcade Fire TOTAL	45,669	-13.8	125,000.00	.542396	67.80	
If 65 or over, and this is your primary residence, you may be						
eligible for a Sr. Citizen exemption. You must apply by 3/1.						
For more information, call your as	ssessor at 716/492-0961					

Property description(s): 08/16 06 03

PENALTY SCHEDULE	Penalty/Interest	<u>Amount</u>	Total Due
Due By: 01/31/2017	0.00	2,193.67	2,193.67
02/28/2017	21.94	2,193.67	2,215.61
03/31/2017	43.87	2,193.67	2,237.54

TOTAL TAXES DUE

\$2,193.67

Apply For Third Party Notification By: 12/15/2017

CHECK BOX [] AND RETURN ENTIRE BILL FOR RECEIPT

Bill No. 000299 2017 TOWN & COUNTY TAXES RECEIVER'S STUB 044200 6.004-1-7 Town of: Freedom Pay By: 01/31/2017 **Bank Code** 0.00 2.193.67 2.193.67 School: Yorkshire/pioneer 02/28/2017 21.94 2,193.67 2,215.61 Property Address: 11816 North Rd TOTAL TAXES DUE 03/31/2017 2,193.67 2,237.54 43.87 \$2,193.67

DIXON BRIAN 11816 North Rd Freedom, NY 14065



* For Fiscal Year 01/01/2017 to 12/31/2017

* Warrant Date 01/01/2017

Bill No. Sequence No.

000300 307

Page No.

1 of 1

MAKE CHECKS PAYABLE TO:

Freedom Tax Collector 1188 Eagle Street POB 89 Sandusky, NY 14133

716-492-0961 ext 1

TO PAY IN PERSON

Sat 9:00AM - Noon

1188 Eagle St Mon 9:00AM-1PM Wed noon-3PM (Jan only) Thurs 12-3PM (Jan only) & 6-8 Fri 9:00AM-1PM

Dixon John W Dixon Annmaire 777 Hughes Rd Arcade, NY 14009

SWIS S/B/L ADDRESS & LEGAL DESCRIPTION & CK DIGIT

6.004-1-46.1 044200 Address: 777 Hughes Rd Town of: Freedom

School: Yorkshire/pioneer

NYS Tax & Finance School District Code:

120,400

100.00

120,400

210 - 1 Family Res Roll Sect. 1 Parcel Acreage: 2.40

Account No.

Bank Code

Estimated State Aid:

CNTY 21,300,484

TOWN 92,000

PROPERTY TAXPAYER'S BILL OF RIGHTS

The Total Assessed Value of this property is:

For more information, call your assessor at 716/492-0961

The Uniform Percentage of Value used to establish assessments in your municipality was: The assessor estimates the Full Market Value of this property as of July 1, 2015 was:

If you feel your assessment is too high, you have the right to seek a reduction in the future. For further information, please talk to your assessor or go to www.cattco.org/real_property. Please note that the period for filing complaints on the above assessment has passed.

Value Tax Purpose Full Value Estimate Exemption

Value Exemption Tax Purpose Full Value Estimate

PROPERTY TAX Taxing Purpose	<u>ES</u>	Total Tax Levy	% Change From <u>Prior Year</u>	Taxable Assessed Value or Units	Rates per \$1000 or per Unit	Tax Amount
County Tax - 2017		54,596,538	2.2	120,400.00	12.854959	1,547.74
Town Tax - 2017		486,474	0.5	120,400.00	4.152014	499.90
Arcade Fire	TOTAL	45,669	-13.8	120,400.00	.542396	65.30
If 65 or over, and this is your primary residence, you may be						
eligible for a Sr. Ci	tizen exemption	. You must apply by 3/1.				

Property description(s): 22 06 03

PENALTY SCHEDULE		Penaity/Interest	<u>Amount</u>	Total Due
Due By:	01/31/2017	0.00	2,112.94	2,112.94
	02/28/2017	21.13	2,112.94	2,134.07
	03/31/2017	42.26	2,112.94	2,155.20

TOTAL TAXES DUE

\$2,112.94

Apply For Third Party Notification By: 12/15/2017

CHECK BOX [] AND RETURN ENTIRE BILL FOR RECEIPT

Bill No. 000300 2017 TOWN & COUNTY TAXES 044200 6.004-1-46.1 RECEIVER'S STUB Town of: Freedom Pay By: 01/31/2017 **Bank Code** 0.00 2.112.94 2.112.94 School: Yorkshire/pioneer 02/28/2017 21.13 2,112.94 2,134.07 Property Address: 777 Hughes Rd TOTAL TAXES DUE 03/31/2017 2,112.94 2,155.20 42.26 \$2,112.94

Dixon John W Dixon Annmaire 777 Hughes Rd Arcade, NY 14009



* For Fiscal Year 01/01/2017 to 12/31/2017

* Warrant Date 01/01/2017

Bill No. Sequence No.

Page No.

000301 308

1 of 1

MAKE CHECKS PAYABLE TO:

Freedom Tax Collector 1188 Eagle Street POB 89 Sandusky, NY 14133

716-492-0961 ext 1

TO PAY IN PERSON

1188 Eagle St Mon 9:00AM-1PM Wed noon-3PM (Jan only) Thurs 12-3PM (Jan only) & 6-8

Fri 9:00AM-1PM Sat 9:00AM - Noon

Dixon Richard T Dixon Debra A 2425 California Hill Rd Delevan, NY 14042

SWIS S/B/L ADDRESS & LEGAL DESCRIPTION & CK DIGIT

13.002-1-24.9 044200

Address: 2425 California Hill Rd

Town of: Freedom

School: Yorkshire/pioneer

NYS Tax & Finance School District Code:

210 - 1 Family Res Roll Sect. 1

2.80

Parcel Acreage:

Account No.

Bank Code

CNTY 21,300,484 **Estimated State Aid:**

TOWN 92,000

PROPERTY TAXPAYER'S BILL OF RIGHTS The Total Assessed Value of this property is:

121.500 The Uniform Percentage of Value used to establish assessments in your municipality was: 100.00 The assessor estimates the Full Market Value of this property as of July 1, 2015 was: 121.500

If you feel your assessment is too high, you have the right to seek a reduction in the future. For further information, please talk to your assessor or go to www.cattco.org/real_property. Please note that the period for filing complaints

on the above assessment has passed.

For more information, call your assessor at 716/492-0961

Value Tax Purpose Full Value Estimate Value Exemption Exemption Tax Purpose Full Value Estimate

PROPERTY TAXE	<u>S</u>	T-4-1 T I	% Change From	Taxable Assessed Value or Units	Rates per \$1000	T 4	
Taxing Purpose		Total Tax Levy	<u>Prior Year</u>		<u>or per Unit</u>	Tax Amount	
County Tax - 2017		54,596,538	2.2	121,500.00	12.854959	1,561.88	
Town Tax - 2017		486,474	0.5	121,500.00	4.152014	504.47	
Delevan Fire	TOTAL	10,000	0.0	121,500.00	.422232	51.30	
If 65 or over, and this is your primary residence, you may be							
eligible for a Sr. Citizen exemption. You must apply by 3/1.							

Property description(s): 29 06 04

Penaity/Interest	Amount	<u> 1 otal Due</u>
0.00	2,117.65	2,117.65
21.18	2,117.65	2,138.83
42.35	2,117.65	2,160.00
	0.00 21.18	21.18 2,117.65

TOTAL TAXES DUE

\$2,117.65

Apply For Third Party Notification By: 12/15/2017

CHECK BOX [] AND RETURN ENTIRE BILL FOR RECEIPT

Bill No. 000301 2017 TOWN & COUNTY TAXES 044200 13.002-1-24.9 RECEIVER'S STUB Town of: Freedom Pay By: 01/31/2017 **Bank Code** 0.00 2.117.65 2.117.65 School: Yorkshire/pioneer 02/28/2017 21.18 2,117.65 2,138.83 Property Address: 2425 California Hill Rd TOTAL TAXES DUE 03/31/2017 42.35 2,117.65 2,160.00 \$2,117.65

Dixon Richard T Dixon Debra A 2425 California Hill Rd Delevan, NY 14042



* For Fiscal Year 01/01/2017 to 12/31/2017

* Warrant Date 01/01/2017

Bill No. Sequence No.

000302

Page No.

309 1 of 1

MAKE CHECKS PAYABLE TO:

Freedom Tax Collector 1188 Eagle Street POB 89 Sandusky, NY 14133

716-492-0961 ext 1

TO PAY IN PERSON

1188 Eagle St Mon 9:00AM-1PM Wed noon-3PM (Jan only) Thurs 12-3PM (Jan only) & 6-8 Fri 9:00AM-1PM

Sat 9:00AM - Noon

Dollas Edward J Dollas Rebecca J 5771 Woodside Rd Springville, NY 14141

SWIS S/B/L ADDRESS & LEGAL DESCRIPTION & CK DIGIT

6.003-1-15 044200 Address: 11794 Rte 98 Town of: Freedom

Yorkshire/pioneer School:

NYS Tax & Finance School District Code:

27,200

100.00

27,200

270 - Mfg housing Roll Sect. 1 **Parcel Dimensions:** 100.00 X 271.00

Account No.

Bank Code

Estimated State Aid:

CNTY 21,300,484

TOWN 92,000

PROPERTY TAXPAYER'S BILL OF RIGHTS

The Total Assessed Value of this property is:

The Uniform Percentage of Value used to establish assessments in your municipality was: The assessor estimates the Full Market Value of this property as of July 1, 2015 was:

If you feel your assessment is too high, you have the right to seek a reduction in the future. For further information, please talk to your assessor or go to www.cattco.org/real_property. Please note that the period for filing complaints on the above assessment has passed.

Exemption	Value	Tax Purpose	Full Value Estimate	Exemption	Value	Tax Purpose	Full Value Estimate
Exchiption	v aruc	Tux Turpose	I dii value Estillate	Excliption	v aruc	Tax Turpose	Tull value Estillate

PROPERTY TAXES		% Change From	Taxable Assessed Value or Units	Rates per \$1000			
Taxing Purpose	Total Tax Levy	Prior Year		or per Unit	Tax Amount		
County Tax - 2017	54,596,538	2.2	27,200.00	12.854959	349.65		
Town Tax - 2017	486,474	0.5	27,200.00	4.152014	112.93		
Arcade Fire TOTAL	45,669	-13.8	27,200.00	.542396	14.75		
If 65 or over, and this is your primary residence, you may be							
eligible for a Sr. Citizen exempt	eligible for a Sr. Citizen exemption. You must apply by 3/1.						
For more information, call your	assessor at 716/492-0961						

Property description(s): 07 06 04

PENALTY SCHEDULE	renaity/interest	Amount	Total Due
Due By: 01/31/2017	0.00	477.33	477.33
02/28/2017	4.77	477.33	482.10
03/31/2017	9.55	477.33	486.88

TOTAL TAXES DUE

\$477.33

Apply For Third Party Notification By: 12/15/2017

CHECK BOX [] AND RETURN ENTIRE BILL FOR RECEIPT

Bill No. 2017 TOWN & COUNTY TAXES 000302 044200 RECEIVER'S STUB 6.003-1-15 Town of: Freedom Pay By: 01/31/2017 **Bank Code** 0.00 477.33 477.33 School: Yorkshire/pioneer 02/28/2017 4.77 477.33 482.10 Property Address: 11794 Rte 98 TOTAL TAXES DUE 03/31/2017 9.55 477.33 486.88 \$477.33

Dollas Edward J Dollas Rebecca J 5771 Woodside Rd Springville, NY 14141



* For Fiscal Year 01/01/2017 to 12/31/2017

* Warrant Date 01/01/2017

Bill No. Sequence No.

74.45

000303

310

Page No. 1 of 1

MAKE CHECKS PAYABLE TO:

Freedom Tax Collector 1188 Eagle Street POB 89 Sandusky, NY 14133

716-492-0961 ext 1

TO PAY IN PERSON

1188 Eagle St Mon 9:00AM-1PM Wed noon-3PM (Jan only) Thurs 12-3PM (Jan only) & 6-8

Fri 9:00AM-1PM Sat 9:00AM - Noon

Domblewski Patricia 10317 Sandbank Rd Freedom, NY 14065

SWIS S/B/L ADDRESS & LEGAL DESCRIPTION & CK DIGIT

23.001-1-19.7 044200

Address: 10317 Sandbank Rd

Town of: Freedom

School: Yorkshire/pioneer

NYS Tax & Finance School District Code:

266,300

100.00

266,300

240 - Rural res Roll Sect. 1

Parcel Acreage: Account No. 1460

Bank Code

CNTY 21,300,484 **Estimated State Aid:**

TOWN 92,000

PROPERTY TAXPAYER'S BILL OF RIGHTS

The Total Assessed Value of this property is:

For more information, call your assessor at 716/492-0961

The Uniform Percentage of Value used to establish assessments in your municipality was: The assessor estimates the Full Market Value of this property as of July 1, 2015 was:

If you feel your assessment is too high, you have the right to seek a reduction in the future. For further information,

please talk to your assessor or go to www.cattco.org/real_property. Please note that the period for filing complaints on the above assessment has passed.

Value Tax Purpose Full Value Estimate Value Exemption Exemption Tax Purpose Full Value Estimate

PROPERTY TAXE	<u>S</u>		% Change From	Taxable Assessed Value or Units	Rates per \$1000	
Taxing Purpose		Total Tax Levy	Prior Year	Tunuse Tablessed Value of Chills	or per Unit	Tax Amount
County Tax - 2017		54,596,538	2.2	266,300.00	12.854959	3,423.28
Town Tax - 2017		486,474	0.5	266,300.00	4.152014	1,105.68
Famersville Fire	TOTAL	18,920	-6.8	266,300.00	.922197	245.58
If 65 or over, and this is your primary residence, you may be						
eligible for a Sr. Citiz	zen exemption.	You must apply by 3/1.				

Ff 440.30 Property description(s): 34 06 03

PENALTY SCHEDULE	Penalty/Interest	Amount	Total Due	
Due By: 01/31/2017	0.00	4,774.54	4,774.54	
02/28/2017	47.75	4,774.54	4,822.29	
03/31/2017	95.49	4,774.54	4,870.03	

TOTAL TAXES DUE

\$4,774.54

000303

\$4,774.54

TOTAL TAXES DUE

Apply For Third Party Notification By: 12/15/2017

10317 Sandbank Rd

4,870.03

CHECK BOX [] AND RETURN ENTIRE BILL FOR RECEIPT

Bill No. 2017 TOWN & COUNTY TAXES 044200 23.001-1-19.7 RECEIVER'S STUB Freedom Pay By: 01/31/2017 **Bank Code** 0.00 4,774.54 4,774.54 Yorkshire/pioneer 02/28/2017 47.75 4,774.54 4,822.29

95.49

03/31/2017

Domblewski Patricia 10317 Sandbank Rd Freedom, NY 14065

Town of:

School:

Property Address:



4,774.54

* For Fiscal Year 01/01/2017 to 12/31/2017

* Warrant Date 01/01/2017

Bill No. Sequence No.

10.10

000304 311

Page No.

1 of 1

MAKE CHECKS PAYABLE TO:

Freedom Tax Collector 1188 Eagle Street POB 89 Sandusky, NY 14133

716-492-0961 ext 1

TO PAY IN PERSON

1188 Eagle St Mon 9:00AM-1PM Wed noon-3PM (Jan only) Thurs 12-3PM (Jan only) & 6-8 Fri 9:00AM-1PM

Sat 9:00AM - Noon

Dominesey Lawrence 3008 Route 39 W Arcade, NY 14009

SWIS S/B/L ADDRESS & LEGAL DESCRIPTION & CK DIGIT

23.002-1-11 044200 Address: 10273 Osmun Rd

Town of: Freedom

School: Yorkshire/pioneer

NYS Tax & Finance School District Code:

24,400

100.00

24,400

312 - Vac w/imprv Roll Sect. 1

Parcel Acreage:

Account No.

Bank Code

Estimated State Aid:

CNTY 21,300,484

TOWN 92,000

PROPERTY TAXPAYER'S BILL OF RIGHTS

The Total Assessed Value of this property is:

The Uniform Percentage of Value used to establish assessments in your municipality was: The assessor estimates the Full Market Value of this property as of July 1, 2015 was:

If you feel your assessment is too high, you have the right to seek a reduction in the future. For further information, please talk to your assessor or go to www.cattco.org/real_property. Please note that the period for filing complaints

on the above assessment has passed.

For more information, call your assessor at 716/492-0961

Value Tax Purpose Full Value Estimate Value Exemption Exemption Tax Purpose Full Value Estimate

PROPERTY TAXE	<u>s</u>		% Change From	Taxable Assessed Value or Units	Rates per \$1000			
Taxing Purpose		Total Tax Levy	Prior Year		or per Unit	Tax Amount		
County Tax - 2017		54,596,538	2.2	24,400.00	12.854959	313.66		
Town Tax - 2017		486,474	0.5	24,400.00	4.152014	101.31		
Famersville Fire	TOTAL	18,920	-6.8	24,400.00	.922197	22.50		
If 65 or over, and this	If 65 or over, and this is your primary residence, you may be							
eligible for a Sr. Citiz	eligible for a Sr. Citizen exemption. You must apply by 3/1.							

Property description(s): 18 06 03

PENALTY SCHEDULE	Penalty/Interest	<u>Amount</u>	Total Due
Due By: 01/31/2017	0.00	437.47	437.47
02/28/2017	4.37	437.47	441.84
03/31/2017	8.75	437.47	446.22

TOTAL TAXES DUE

\$437.47

Apply For Third Party Notification By: 12/15/2017

CHECK BOX [] AND RETURN ENTIRE BILL FOR RECEIPT

Bill No. 2017 TOWN & COUNTY TAXES 000304 044200 23.002-1-11 RECEIVER'S STUB Town of: Freedom Pay By: 01/31/2017 **Bank Code** 0.00 437.47 437.47 School: Yorkshire/pioneer 02/28/2017 4.37 437.47 441.84 Property Address: 10273 Osmun Rd TOTAL TAXES DUE 446.22 03/31/2017 8.75 437.47 \$437.47

Dominesey Lawrence 3008 Route 39 W Arcade, NY 14009



* For Fiscal Year 01/01/2017 to 12/31/2017

MAKE CHECKS PAYABLE TO:

* Warrant Date 01/01/2017

Bill No. Sequence No.

Page No.

000305

312 1 of 1

SWIS S/B/L ADDRESS & LEGAL DESCRIPTION & CK DIGIT TO PAY IN PERSON 14.005-2-23

Exemption

Freedom Tax Collector 1188 Eagle Street POB 89 Sandusky, NY 14133

716-492-0961 ext 1

1188 Eagle St Mon 9:00AM-1PM Wed noon-3PM (Jan only) Thurs 12-3PM (Jan only) & 6-8 Fri 9:00AM-1PM

Sat 9:00AM - Noon

Town of: Freedom

044200

Address:

School: Yorkshire/pioneer

NYS Tax & Finance School District Code:

11440 Rte 98

210 - 1 Family Res Roll Sect. 1 **Parcel Dimensions:** 95.50 X 167.00

Account No.

Value

Bank Code

CNTY 21,300,484 **Estimated State Aid:**

Tax Purpose

TOWN 92,000

Full Value Estimate

PROPERTY TAXPAYER'S BILL OF RIGHTS The Total Assessed Value of this property is:

Domon Crystal L

11440 Rte 98 Freedom, NY 14065

53,000 The Uniform Percentage of Value used to establish assessments in your municipality was: 100.00 The assessor estimates the Full Market Value of this property as of July 1, 2015 was: 53,000

Full Value Estimate

If you feel your assessment is too high, you have the right to seek a reduction in the future. For further information, please talk to your assessor or go to www.cattco.org/real_property. Please note that the period for filing complaints on the above assessment has passed.

Value Tax Purpose Exemption

For more information, call your assessor at 716/492-0961

PROPERTY TAXE	E <u>S</u>		% Change From	Taxable Assessed Value or Units	Rates per \$1000			
Taxing Purpose		Total Tax Levy	Prior Year		or per Unit	Tax Amount		
County Tax - 2017		54,596,538	2.2	53,000.00	12.854959	681.31		
Town Tax - 2017		486,474	0.5	53,000.00	4.152014	220.06		
School Relevy						349.48		
Arcade Fire	TOTAL	45,669	-13.8	53,000.00	.542396	28.75		
Light	TOTAL	2,500	0.0	53,000.00	.249813	13.24		
If 65 or over, and thi	If 65 or over, and this is your primary residence, you may be							
eligible for a Sr. Citi	eligible for a Sr. Citizen exemption. You must apply by 3/1.							

Property description(s): 38 06 03

enanty/interest	Amount	Total Due
0.00	1,292.84	1,292.84
12.93	1,292.84	1,305.77
25.86	1,292.84	1,318.70
	0.00 12.93	12.93 1,292.84

TOTAL TAXES DUE

\$1,292.84

Apply For Third Party Notification By: 12/15/2017

CHECK BOX [] AND RETURN ENTIRE BILL FOR RECEIPT

Bill No. 000305 2017 TOWN & COUNTY TAXES 044200 RECEIVER'S STUB 14.005-2-23 Town of: Freedom Pay By: 01/31/2017 **Bank Code** 0.00 1,292,84 1,292,84 School: Yorkshire/pioneer 02/28/2017 12.93 1,292.84 1,305.77 Property Address: 11440 Rte 98 TOTAL TAXES DUE 03/31/2017 25.86 1,292.84 1,318.70 \$1,292.84

Domon Crystal L 11440 Rte 98 Freedom, NY 14065



* For Fiscal Year 01/01/2017 to 12/31/2017

* Warrant Date 01/01/2017

Bill No. Sequence No.

000306

Page No.

313 1 of 1

MAKE CHECKS PAYABLE TO:

Freedom Tax Collector 1188 Eagle Street POB 89 Sandusky, NY 14133

716-492-0961 ext 1

TO PAY IN PERSON

1188 Eagle St Mon 9:00AM-1PM Wed noon-3PM (Jan only) Thurs 12-3PM (Jan only) & 6-8

Fri 9:00AM-1PM Sat 9:00AM - Noon

Donald C. Ring Revocable Trust

3208 Golfview Rd Sebring, FL 33875

SWIS S/B/L ADDRESS & LEGAL DESCRIPTION & CK DIGIT

14.003-1-4 044200

Address: 11016 Maple Grove Rd

Town of: Freedom

School: Yorkshire/pioneer

NYS Tax & Finance School District Code:

240 - Rural res Roll Sect. 1

184.85

Parcel Acreage:

Account No. 0307

Estimated State Aid:

Bank Code

CNTY 21,300,484

TOWN 92,000

PROPERTY TAXPAYER'S BILL OF RIGHTS

The Total Assessed Value of this property is:

356,800 The Uniform Percentage of Value used to establish assessments in your municipality was: 100.00 The assessor estimates the Full Market Value of this property as of July 1, 2015 was: 356,800

If you feel your assessment is too high, you have the right to seek a reduction in the future. For further information, please talk to your assessor or go to www.cattco.org/real_property. Please note that the period for filing complaints

on the above assessment has passed.

Value Tax Purpose Full Value Estimate Value Exemption Exemption Tax Purpose Full Value Estimate Ag Dist 55,120 CO/TOWN/SCH 55,120

PROPERTY TAXE Taxing Purpose	<u>SS</u>	Total Tax Levy	% Change From <u>Prior Year</u>	Taxable Assessed Value or Units	Rates per \$1000 or per Unit	Tax Amount
County Tax - 2017		54,596,538	2.2	301,680.00	12.854959	3,878.08
Town Tax - 2017		486,474	0.5	301,680.00	4.152014	1,252.58
Arcade Fire	TOTAL	45,669	-13.8	356,800.00	.542396	193.53
If 65 or over, and thi	s is your prima	ry residence, you may be				

eligible for a Sr. Citizen exemption. You must apply by 3/1. For more information, call your assessor at 716/492-0961

MAY BE SUBJECT TO PAYMENT UNDER AG DIST LAW UNTIL 2020

Property description(s): 36 06 03

PENALTY SCHEDULE	Penalty/Interest	<u>Amount</u>	Total Due
Due By: 01/31/2017	0.00	5,324.19	5,324.19
02/28/2017	53.24	5,324.19	5,377.43
03/31/2017	106.48	5,324.19	5,430.67

TOTAL TAXES DUE

\$5,324.19

\$5,324.19

Apply For Third Party Notification By: 12/15/2017

CHECK BOX [] AND RETURN ENTIRE BILL FOR RECEIPT

Bill No. 000306 2017 TOWN & COUNTY TAXES 044200 RECEIVER'S STUB 14.003-1-4 Town of: Freedom Pay By: 01/31/2017 **Bank Code** 0.00 5.324.19 5.324.19 School: Yorkshire/pioneer 02/28/2017 53.24 5,324.19 5,377.43 Property Address: TOTAL TAXES DUE 11016 Maple Grove Rd 106.48 5,324.19 5,430.67 03/31/2017

Donald C. Ring Revocable Trust 3208 Golfview Rd

Sebring, FL 33875



* For Fiscal Year 01/01/2017 to 12/31/2017

* Warrant Date 01/01/2017

Bill No. Sequence No.

1.00

000307 314

Page No. 1 of 1

MAKE CHECKS PAYABLE TO:

Freedom Tax Collector 1188 Eagle Street POB 89 Sandusky, NY 14133

716-492-0961 ext 1

TO PAY IN PERSON

Sat 9:00AM - Noon

1188 Eagle St Mon 9:00AM-1PM Wed noon-3PM (Jan only) Thurs 12-3PM (Jan only) & 6-8 Fri 9:00AM-1PM

Donathen James Donathen Mary Ellen 131 Tralee Ter East Amherst, 14051

SWIS S/B/L ADDRESS & LEGAL DESCRIPTION & CK DIGIT

6.004-1-21 044200

Address: Scotch/Blooming Hill Rd

Town of: Freedom

Yorkshire/pioneer School:

NYS Tax & Finance School District Code:

270 - Mfg housing Roll Sect. 1

Parcel Acreage: Account No.

Bank Code

CNTY 21,300,484 **Estimated State Aid:** 11.300

100.00

11.300

TOWN 92,000

PROPERTY TAXPAYER'S BILL OF RIGHTS

The Total Assessed Value of this property is: The Uniform Percentage of Value used to establish assessments in your municipality was:

The assessor estimates the Full Market Value of this property as of July 1, 2015 was:

If you feel your assessment is too high, you have the right to seek a reduction in the future. For further information, please talk to your assessor or go to www.cattco.org/real_property. Please note that the period for filing complaints on the above assessment has passed.

Value Tax Purpose Full Value Estimate Value Exemption Exemption Tax Purpose Full Value Estimate

PROPERTY TAX Taxing Purpose	<u>ŒS</u>	Total Tax Levy	% Change From <u>Prior Year</u>	Taxable Assessed Value or Units	Rates per \$1000 or per Unit	Tax Amount
County Tax - 2017	•	54,596,538	2.2	11,300.00	12.854959	145.26
Town Tax - 2017		486,474	0.5	11,300.00	4.152014	46.92
Arcade Fire	TOTAL	45,669	-13.8	11,300.00	.542396	6.13
If 65 or over, and t	his is your prima	ry residence, you may be				
eligible for a Sr. C	itizen exemption.	You must apply by 3/1.				
For more informati	ion call your acce	escor at 716/492-0961				

Property description(s): 07	06 03 Blooming Hill Sd Lot 17		Ff 196.0
PENALTY SCHEDULE	Penalty/Interest	Amount	Total Due
Due By: 01/31/2017	0.00	198.31	198.31
02/28/2017	1.98	198.31	200.29
03/31/2017	3.97	198.31	202.28

TOTAL TAXES DUE

\$198.31

Apply For Third Party Notification By: 12/15/2017

CHECK BOX [] AND RETURN ENTIRE BILL FOR RECEIPT

Bill No. 000307 2017 TOWN & COUNTY TAXES 044200 RECEIVER'S STUB 6.004-1-21 Freedom Town of: Pay By: 01/31/2017 **Bank Code** 0.00 198.31 198.31 School: Yorkshire/pioneer 02/28/2017 1.98 198.31 200.29 Property Address: Scotch/Blooming Hill Rd TOTAL TAXES DUE 03/31/2017 3.97 198.31 202.28 \$198.31

Donathen James Donathen Mary Ellen 131 Tralee Ter East Amherst, 14051



* For Fiscal Year 01/01/2017 to 12/31/2017

* Warrant Date 01/01/2017

Bill No. Sequence No.

000308 315

Page No.

315 1 of 1

MAKE CHECKS PAYABLE TO:

Freedom Tax Collector 1188 Eagle Street POB 89 Sandusky, NY 14133

716-492-0961 ext 1

TO PAY IN PERSON

1188 Eagle St Mon 9:00AM-1PM Wed noon-3PM (Jan only) Thurs 12-3PM (Jan only) & 6-8 Fri 9:00AM-1PM

Fri 9:00AM-1PM Sat 9:00AM - Noon

Downer Roger P Lora Lee PO Box 344 Delevan, NY 14042

SWIS S/B/L ADDRESS & LEGAL DESCRIPTION & CK DIGIT

044200 13.004-1-14.2

Address: 10774 Marble Springs Rd

Town of: Freedom

School: Yorkshire/pioneer

NYS Tax & Finance School District Code:

161,200

100.00

161,200

240 - Rural res Roll Sect. 1

10.00

Parcel Acreage:

Account No. 0968

Bank Code

Estimated State Aid:

CNTY 21,300,484

TOWN 92,000

PROPERTY TAXPAYER'S BILL OF RIGHTS

The Total Assessed Value of this property is:

The **Uniform Percentage of Value** used to establish assessments in your municipality was:

The assessor estimates the **Full Market Value** of this property **as of July 1, 2015 was:**

If you feel your assessment is too high, you have the right to seek a reduction in the future. For further information, please talk to your assessor or go to www.cattco.org/real_property. Please note that the period for filing complaints on the above assessment has passed.

Exemption Value Tax Purpose Full Value Estimate Exemption Value Tax Purpose Full Value Estimate

PROPERTY TAXE	<u> </u>		% Change From	Taxable Assessed Value or Units	Rates per \$1000	
Taxing Purpose		Total Tax Levy	Prior Year		or per Unit	Tax Amount
County Tax - 2017		54,596,538	2.2	161,200.00	12.854959	2,072.22
Town Tax - 2017		486,474	0.5	161,200.00	4.152014	669.30
Delevan Fire	TOTAL	10,000	0.0	161,200.00	.422232	68.06
If 65 or over, and this is your primary residence, you may be						
eligible for a Sr. Citizen exemption. You must apply by 3/1.						
For more information, call your assessor at 716/492-0961						

Property description(s): 20 06 04

PENALTY SCHEDULE	Penaity/Interest	<u>Amount</u>	Total Due
Due By: 01/31/2017	0.00	2,809.58	2,809.58
02/28/2017	28.10	2,809.58	2,837.68
03/31/2017	56.19	2,809.58	2,865.77

TOTAL TAXES DUE

\$2,809.58

Apply For Third Party Notification By: 12/15/2017

Taxes paid by _____CA CI

CHECK BOX [] AND RETURN ENTIRE BILL FOR RECEIPT

Bill No. 000308 2017 TOWN & COUNTY TAXES 044200 13.004-1-14.2 RECEIVER'S STUB Freedom Town of: Pay By: 01/31/2017 **Bank Code** 0.00 2,809.58 2,809.58 School: Yorkshire/pioneer 02/28/2017 28.10 2,809.58 2,837.68 Property Address: TOTAL TAXES DUE 10774 Marble Springs Rd 03/31/2017 2,809.58 2,865.77 56.19 \$2,809.58

Downer Roger P Lora Lee PO Box 344 Delevan, NY 14042



* For Fiscal Year 01/01/2017 to 12/31/2017

* Warrant Date 01/01/2017

Bill No. Sequence No.

000309 316

Page No. 316

MAKE CHECKS PAYABLE TO:

Freedom Tax Collector 1188 Eagle Street POB 89 Sandusky, NY 14133

716-492-0961 ext 1

TO PAY IN PERSON

Sat 9:00AM - Noon

1188 Eagle St Mon 9:00AM-1PM Wed noon-3PM (Jan only) Thurs 12-3PM (Jan only) & 6-8 Fri 9:00AM-1PM

Doyle James P Doyle Colleen PO Box 81 Sandusky, NY 14133 SWIS S/B/L ADDRESS & LEGAL DESCRIPTION & CK DIGIT

044200 14.005-1-39 Address: 1404 Eagle St **Town of:** Freedom

School: Yorkshire/pioneer

NYS Tax & Finance School District Code: 210 - 1 Family Res Roll Sect. 1

Parcel Dimensions: 1 **Account No.** 0172

137.80 X 260.00

Account No.

Bank Code

Estimated State Aid:

75,400

100.00

75,400

CNTY 21,300,484

TOWN 92,000

PROPERTY TAXPAYER'S BILL OF RIGHTS

The Total Assessed Value of this property is:

The **Uniform Percentage of Value** used to establish assessments in your municipality was: The assessor estimates the **Full Market Value** of this property **as of July 1, 2015 was:**

If you feel your assessment is too high, you have the right to seek a reduction in the future. For further information, please talk to your assessor or go to www.cattco.org/real_property. Please note that the period for filing complaints

on the above assessment has passed.

For more information, call your assessor at 716/492-0961

 Exemption
 Value
 Tax Purpose
 Full Value Estimate
 Exemption
 Value
 Tax Purpose
 Full Value Estimate

 Vetcom Cts
 18,850 CO/TOWN/SCH
 18,850

PROPERTY TAX	ES		% Change From	Taxable Assessed Value or Units	Rates per \$1000		
Taxing Purpose		Total Tax Levy	Prior Year	Tunuse Tablessed Value of Chills	or per Unit	Tax Amount	
County Tax - 2017		54,596,538	2.2	56,550.00	12.854959	726.95	
Town Tax - 2017		486,474	0.5	56,550.00	4.152014	234.80	
Arcade Fire	TOTAL	45,669	-13.8	75,400.00	.542396	40.90	
Light	TOTAL	2,500	0.0	75,400.00	.249813	18.84	
If 65 or over, and th	is is your prima	ry residence, you may be					
eligible for a Sr. Citizen exemption. You must apply by 3/1.							

Property description(s): 38 06 03

PENALTY SCHEDULE	Penaity/Interest	<u>Amount</u>	Total Due
Due By: 01/31/2017	0.00	1,021.49	1,021.49
02/28/2017	10.21	1,021.49	1,031.70
03/31/2017	20.43	1,021.49	1,041.92

TOTAL TAXES DUE

\$1,021.49

Apply For Third Party Notification By: 12/15/2017

Taxes paid by _____CA CH

CHECK BOX [] AND RETURN ENTIRE BILL FOR RECEIPT

Bill No. 000309 2017 TOWN & COUNTY TAXES 044200 RECEIVER'S STUB 14.005-1-39 Freedom Town of: Pay By: 01/31/2017 **Bank Code** 0.00 1.021.49 1.021.49 School: Yorkshire/pioneer 02/28/2017 10.21 1,021.49 1,031.70 Property Address: TOTAL TAXES DUE 1404 Eagle St 03/31/2017 20.43 1,021.49 1,041.92 \$1,021.49

Doyle James P Doyle Colleen PO Box 81 Sandusky, NY 14133



* For Fiscal Year 01/01/2017 to 12/31/2017

* Warrant Date 01/01/2017

Bill No. Sequence No.

000310 317

Page No. 1 of 1

MAKE CHECKS PAYABLE TO:

Freedom Tax Collector 1188 Eagle Street POB 89 Sandusky, NY 14133

716-492-0961 ext 1

TO PAY IN PERSON

1188 Eagle St Mon 9:00AM-1PM Wed noon-3PM (Jan only) Thurs 12-3PM (Jan only) & 6-8 Fri 9:00AM-1PM

Sat 9:00AM - Noon

Dovle James P. Doyle Colleen M. 1404 Eagle St Sandusky, NY 14133

SWIS S/B/L ADDRESS & LEGAL DESCRIPTION & CK DIGIT

6.003-5-7.3 044200 Address: 915 Eagle St Town of: Freedom

School: Yorkshire/pioneer

NYS Tax & Finance School District Code:

21,100

100.00

21,100

314 - Rural vac<10 Roll Sect. 1 Parcel Acreage: 9.80

Account No.

Bank Code

Estimated State Aid:

CNTY 21,300,484

TOWN 92,000

PROPERTY TAXPAYER'S BILL OF RIGHTS

The Total Assessed Value of this property is:

The Uniform Percentage of Value used to establish assessments in your municipality was: The assessor estimates the Full Market Value of this property as of July 1, 2015 was:

If you feel your assessment is too high, you have the right to seek a reduction in the future. For further information, please talk to your assessor or go to www.cattco.org/real_property. Please note that the period for filing complaints

on the above assessment has passed.

For more information, call your assessor at 716/492-0961

Value Tax Purpose Full Value Estimate Value Exemption Exemption Tax Purpose Full Value Estimate

PROPERTY TAXES Taxing Purpose		Total Tax Levy	% Change From <u>Prior Year</u>	Taxable Assessed Value or Units	Rates per \$1000 or per Unit	Tax Amount
County Tax - 2017		54,596,538	2.2	21,100.00	12.854959	271.24
Town Tax - 2017		486,474	0.5	21,100.00	4.152014	87.61
Arcade Fire	TOTAL	45,669	-13.8	21,100.00	.542396	11.44
If 65 or over, and this is your primary residence, you may be						
eligible for a Sr. Citize	n exemption.	You must apply by 3/1.				

Property description(s): 31 06 03

renaity/interest	Amount	Total Due
0.00	370.29	370.29
3.70	370.29	373.99
7.41	370.29	377.70
	0.00 3.70	0.00 370.29 3.70 370.29

TOTAL TAXES DUE

\$370.29

Apply For Third Party Notification By: 12/15/2017

CHECK BOX [] AND RETURN ENTIRE BILL FOR RECEIPT

Bill No. 000310 2017 TOWN & COUNTY TAXES 044200 RECEIVER'S STUB 6.003-5-7.3 Town of: Freedom Pay By: 01/31/2017 **Bank Code** 0.00 370.29 370.29 School: Yorkshire/pioneer 02/28/2017 3.70 370.29 373.99 Property Address: TOTAL TAXES DUE 915 Eagle St 03/31/2017 7.41 370.29 377.70 \$370.29

Doyle James P. Doyle Colleen M. 1404 Eagle St Sandusky, NY 14133



* For Fiscal Year 01/01/2017 to 12/31/2017

* Warrant Date 01/01/2017

Bill No. Sequence No.

000311

Page No.

318 1 of 1

MAKE CHECKS PAYABLE TO:

Freedom Tax Collector 1188 Eagle Street POB 89 Sandusky, NY 14133

716-492-0961 ext 1

TO PAY IN PERSON

1188 Eagle St Mon 9:00AM-1PM Wed noon-3PM (Jan only) Thurs 12-3PM (Jan only) & 6-8

Fri 9:00AM-1PM Sat 9:00AM - Noon

Drake Inc C M 520 W Main St Arcade, NY 14009

SWIS S/B/L ADDRESS & LEGAL DESCRIPTION & CK DIGIT

5.004-1-3 044200

Address: 11993 Bixby Hill Rd

Town of: Freedom

School: Yorkshire/pioneer

NYS Tax & Finance School District Code:

110,000

100.00

312 - Vac w/imprv Roll Sect. 1

Parcel Acreage: Account No.

73.49

Bank Code

Estimated State Aid:

CNTY 21,300,484

TOWN 92,000

PROPERTY TAXPAYER'S BILL OF RIGHTS

The Total Assessed Value of this property is:

The Uniform Percentage of Value used to establish assessments in your municipality was: The assessor estimates the Full Market Value of this property as of July 1, 2015 was:

110,000 If you feel your assessment is too high, you have the right to seek a reduction in the future. For further information, please talk to your assessor or go to www.cattco.org/real_property. Please note that the period for filing complaints

on the above assessment has passed.

Value Tax Purpose Full Value Estimate Value Exemption Exemption Tax Purpose Full Value Estimate Ag Dist 43,410 CO/TOWN/SCH 43,410

PROPERTY TAXE Taxing Purpose	<u>SS</u>	Total Tax Levy	% Change From <u>Prior Year</u>	Taxable Assessed Value or Units	Rates per \$1000 or per Unit	Tax Amount
County Tax - 2017		54,596,538	2.2	66,590.00	12.854959	856.01
Town Tax - 2017		486,474	0.5	66,590.00	4.152014	276.48
Arcade Fire	TOTAL	45,669	-13.8	110,000.00	.542396	59.66
If 65 or over, and thi	s is your prima	ry residence, you may be				

eligible for a Sr. Citizen exemption. You must apply by 3/1. For more information, call your assessor at 716/492-0961

MAY BE SUBJECT TO PAYMENT UNDER AG DIST LAW UNTIL 2020

Property description(s): 32 06 04

$\frac{1}{2.15}$ 7
4.07
5.99
4

TOTAL TAXES DUE

\$1,192.15

\$1,192.15

Apply For Third Party Notification By: 12/15/2017

CHECK BOX [] AND RETURN ENTIRE BILL FOR RECEIPT

Bill No. 000311 2017 TOWN & COUNTY TAXES RECEIVER'S STUB 044200 5.004-1-3 Freedom Town of: Pay By: 01/31/2017 **Bank Code** 0.00 1.192.15 1.192.15 School: Yorkshire/pioneer 02/28/2017 11.92 1,192.15 1,204.07 Property Address: 11993 Bixby Hill Rd TOTAL TAXES DUE 03/31/2017 1,192.15 1,215.99 23.84

Drake Inc C M 520 W Main St Arcade, NY 14009



* For Fiscal Year 01/01/2017 to 12/31/2017

* Warrant Date 01/01/2017

Bill No. Sequence No.

000312 319

Page No. 1 of 1

MAKE CHECKS PAYABLE TO:

Freedom Tax Collector 1188 Eagle Street POB 89 Sandusky, NY 14133

716-492-0961 ext 1

TO PAY IN PERSON

1188 Eagle St Mon 9:00AM-1PM Wed noon-3PM (Jan only) Thurs 12-3PM (Jan only) & 6-8

Fri 9:00AM-1PM Sat 9:00AM - Noon

Drake Milford 520 West Main St Arcade, NY 14009 SWIS S/B/L ADDRESS & LEGAL DESCRIPTION & CK DIGIT

13.002-1-26.1 044200

Address: 11545 Bixby Hill Rd

Town of: Freedom

School: Yorkshire/pioneer

NYS Tax & Finance School District Code:

220,900

100.00

220,900

120 - Field crops Roll Sect. 1

Parcel Acreage: 196.75 Account No.

Bank Code

Estimated State Aid:

CNTY 21,300,484

TOWN 92,000

PROPERTY TAXPAYER'S BILL OF RIGHTS

The Total Assessed Value of this property is:

The Uniform Percentage of Value used to establish assessments in your municipality was:

The assessor estimates the Full Market Value of this property as of July 1, 2015 was:

If you feel your assessment is too high, you have the right to seek a reduction in the future. For further information, please talk to your assessor or go to www.cattco.org/real_property. Please note that the period for filing complaints on the above assessment has passed.

Value Tax Purpose Full Value Estimate Value Exemption Exemption Tax Purpose Full Value Estimate Ag Dist 133,990 CO/TOWN/SCH 133,990

PROPERTY TAX Taxing Purpose	<u>ES</u>	Total Tax Levy	% Change From <u>Prior Year</u>	Taxable Assessed Value or Units	Rates per \$1000 or per Unit	Tax Amount			
County Tax - 2017		54,596,538	2.2	86,910.00	12.854959	1,117.22			
Town Tax - 2017		486,474	0.5	86,910.00	4.152014	360.85			
Delevan Fire	TOTAL	10,000	0.0	220,900.00	.422232	93.27			
If 65 or over, and this is your primary residence, you may be									
eligible for a Sr. Cit	eligible for a Sr. Citizen exemption. You must apply by 3/1.								

MAY BE SUBJECT TO PAYMENT UNDER AG DIST LAW UNTIL 2020

For more information, call your assessor at 716/492-0961

Property description(s): 30 06 03

PENALTY SCHEDULE	Penaity/Interest	<u>Amount</u>	<u> 1 otai Due</u>
Due By: 01/31/2017	0.00	1,571.34	1,571.34
02/28/2017	15.71	1,571.34	1,587.05
03/31/2017	31.43	1,571.34	1,602.77

TOTAL TAXES DUE

31.43

\$1,571.34

\$1,571.34

Apply For Third Party Notification By: 12/15/2017

1,602.77

CHECK BOX [] AND RETURN ENTIRE BILL FOR RECEIPT

Bill No. 000312 2017 TOWN & COUNTY TAXES 044200 13.002-1-26.1 RECEIVER'S STUB Town of: Freedom Pay By: 01/31/2017 **Bank Code** 0.00 1.571.34 1,571.34 School: Yorkshire/pioneer 02/28/2017 15.71 1,571.34 1,587.05 Property Address: 11545 Bixby Hill Rd TOTAL TAXES DUE 1,571.34

03/31/2017

Drake Milford 520 West Main St Arcade, NY 14009



* For Fiscal Year 01/01/2017 to 12/31/2017

* Warrant Date 01/01/2017

Bill No. Sequence No.

000313

Page No.

320 1 of 1

MAKE CHECKS PAYABLE TO:

Freedom Tax Collector 1188 Eagle Street POB 89 Sandusky, NY 14133

716-492-0961 ext 1

TO PAY IN PERSON

1188 Eagle St Mon 9:00AM-1PM Wed noon-3PM (Jan only) Thurs 12-3PM (Jan only) & 6-8

Fri 9:00AM-1PM Sat 9:00AM - Noon

Drake Milford C 520 W Main St Arcade, NY 14009 SWIS S/B/L ADDRESS & LEGAL DESCRIPTION & CK DIGIT

5.004-1-33.1 044200

Address: 1301 Bixby Hill Rd

Town of: Freedom

School: Yorkshire/pioneer

NYS Tax & Finance School District Code:

228,600

100.00

228,600

105 - Vac farmland Roll Sect. 1

Parcel Acreage: 243.45 Account No.

Bank Code

Estimated State Aid:

CNTY 21,300,484

TOWN 92,000

PROPERTY TAXPAYER'S BILL OF RIGHTS

The Total Assessed Value of this property is:

The Uniform Percentage of Value used to establish assessments in your municipality was:

The assessor estimates the Full Market Value of this property as of July 1, 2015 was:

If you feel your assessment is too high, you have the right to seek a reduction in the future. For further information, please talk to your assessor or go to www.cattco.org/real_property. Please note that the period for filing complaints on the above assessment has passed.

Value Tax Purpose Full Value Estimate Value Exemption Exemption Tax Purpose Full Value Estimate Ag Dist 105,170 CO/TOWN/SCH 105,170

PROPERTY TAXI Taxing Purpose	ES	Total Tax Levy	% Change From <u>Prior Year</u>	Taxable Assessed Value or Units	Rates per \$1000 or per Unit	Tax Amount		
County Tax - 2017		54,596,538	2.2	123,430.00	12.854959	1,586.69		
Town Tax - 2017		486,474	0.5	123,430.00	4.152014	512.48		
Delevan Fire	TOTAL	10,000	0.0	228,600.00	.422232	96.52		
If 65 or over, and this is your primary residence, you may be								
eligible for a Sr. Cit	eligible for a Sr. Citizen exemption. You must apply by 3/1.							

MAY BE SUBJECT TO PAYMENT UNDER AG DIST LAW UNTIL 2020

For more information, call your assessor at 716/492-0961

Property description(s): 31 06 04

PENALTY SCHEDULE	Penalty/Interest	Amount	Total Due
Due By: 01/31/2017	0.00	2,195.69	2,195.69
02/28/2017	21.96	2,195.69	2,217.65
03/31/2017	43.91	2,195.69	2,239.60

TOTAL TAXES DUE

\$2,195.69

000313

044200 5.004-1-33.1

Bill No.

Apply For Third Party Notification By: 12/15/2017

Freedom

CHECK BOX [] AND RETURN ENTIRE BILL FOR RECEIPT

2017 TOWN & COUNTY TAXES RECEIVER'S STUB Pay By: 01/31/2017 0.00 2.195.69 2.195.69

Bank Code School: Yorkshire/pioneer 02/28/2017 21.96 2,195.69 2,217.65 Property Address: 1301 Bixby Hill Rd TOTAL TAXES DUE 03/31/2017 43.91 2,195.69 2,239.60 \$2,195.69

Drake Milford C 520 W Main St Arcade, NY 14009

Town of:



* For Fiscal Year 01/01/2017 to 12/31/2017

* Warrant Date 01/01/2017

Bill No. Sequence No.

000314

Page No.

321 1 of 1

MAKE CHECKS PAYABLE TO:

Freedom Tax Collector 1188 Eagle Street POB 89 Sandusky, NY 14133

716-492-0961 ext 1

TO PAY IN PERSON

1188 Eagle St Mon 9:00AM-1PM Wed noon-3PM (Jan only) Thurs 12-3PM (Jan only) & 6-8 Fri 9:00AM-1PM

Sat 9:00AM - Noon

Dreier David A Dreier Susan M 11489 North Rd Freedom, NY 14065

SWIS S/B/L ADDRESS & LEGAL DESCRIPTION & CK DIGIT

14.002-1-2.5 044200 Address: 11489 North Rd Town of: Freedom

School: Yorkshire/pioneer

NYS Tax & Finance School District Code:

81.700

81.700

240 - Rural res Roll Sect. 1 Parcel Acreage: 12.70

Account No. 1068 **Bank Code** 017

Estimated State Aid:

CNTY 21,300,484

TOWN 92,000

PROPERTY TAXPAYER'S BILL OF RIGHTS

For more information, call your assessor at 716/492-0961

The Total Assessed Value of this property is: The Uniform Percentage of Value used to establish assessments in your municipality was: 100.00 The assessor estimates the Full Market Value of this property as of July 1, 2015 was:

If you feel your assessment is too high, you have the right to seek a reduction in the future. For further information, please talk to your assessor or go to www.cattco.org/real_property. Please note that the period for filing complaints on the above assessment has passed.

Value Tax Purpose Full Value Estimate Value Exemption Exemption Tax Purpose Full Value Estimate

PROPERTY TAXI	E <u>S</u>		% Change From	Taxable Assessed Value or Units	Rates per \$1000			
Taxing Purpose		Total Tax Levy	Prior Year		or per Unit	Tax Amount		
County Tax - 2017		54,596,538	2.2	81,700.00	12.854959	1,050.25		
Town Tax - 2017		486,474	0.5	81,700.00	4.152014	339.22		
Arcade Fire	TOTAL	45,669	-13.8	81,700.00	.542396	44.31		
If 65 or over, and this is your primary residence, you may be								
eligible for a Sr. Cit	eligible for a Sr. Citizen exemption. You must apply by 3/1.							

Property description(s): 14 06 03

Penalty/Interest	<u>Amount</u>	<u> 1 otai Due</u>
0.00	1,433.78	1,433.78
14.34	1,433.78	1,448.12
28.68	1,433.78	1,462.46
	0.00 14.34	0.00 1,433.78 14.34 1,433.78

TOTAL TAXES DUE

\$1,433.78

Apply For Third Party Notification By: 12/15/2017

CHECK BOX [] AND RETURN ENTIRE BILL FOR RECEIPT

Bill No. 000314 2017 TOWN & COUNTY TAXES 044200 14.002-1-2.5 RECEIVER'S STUB Town of: Freedom Pay By: 01/31/2017 Bank Code 017 0.00 1.433.78 1,433,78 School: Yorkshire/pioneer 02/28/2017 14.34 1,433.78 1,448.12 Property Address: 11489 North Rd TOTAL TAXES DUE 03/31/2017 28.68 1,433.78 1,462.46 \$1,433.78

Dreier David A Dreier Susan M 11489 North Rd Freedom, NY 14065



* For Fiscal Year 01/01/2017 to 12/31/2017

* Warrant Date 01/01/2017

Bill No. Sequence No.

000315

Page No.

322 1 of 1

MAKE CHECKS PAYABLE TO:

Freedom Tax Collector 1188 Eagle Street POB 89 Sandusky, NY 14133

716-492-0961 ext 1

TO PAY IN PERSON

1188 Eagle St Mon 9:00AM-1PM Wed noon-3PM (Jan only) Thurs 12-3PM (Jan only) & 6-8 Fri 9:00AM-1PM

Sat 9:00AM - Noon

Dryden Christopher Christine Dryden 10900 Witt Řd Freedom, NY 14065

SWIS S/B/L ADDRESS & LEGAL DESCRIPTION & CK DIGIT

14.004-1-9.3 044200 Address: 10900 Witt Rd Town of: Freedom

School: Yorkshire/pioneer

NYS Tax & Finance School District Code:

75.500

240 - Rural res Roll Sect. 1 25.35

Parcel Acreage: Account No. 1201

Estimated State Aid:

Bank Code

CNTY 21,300,484

TOWN 92,000

PROPERTY TAXPAYER'S BILL OF RIGHTS

The Total Assessed Value of this property is:

For more information, call your assessor at 716/492-0961

The Uniform Percentage of Value used to establish assessments in your municipality was: 100.00 The assessor estimates the Full Market Value of this property as of July 1, 2015 was: 75.500

If you feel your assessment is too high, you have the right to seek a reduction in the future. For further information, please talk to your assessor or go to www.cattco.org/real_property. Please note that the period for filing complaints on the above assessment has passed.

Value Tax Purpose Full Value Estimate Value Exemption Exemption Tax Purpose Full Value Estimate

PROPERTY TAXES <u>Taxing Purpose</u>		Total Tax Levy	% Change From <u>Prior Year</u>	Taxable Assessed Value or Units	Rates per \$1000 or per Unit	Tax Amount
County Tax - 2017		54,596,538	2.2	75,500.00	12.854959	970.55
Town Tax - 2017		486,474	0.5	75,500.00	4.152014	313.48
Arcade Fire	TOTAL	45,669	-13.8	75,500.00	.542396	40.95
If 65 or over, and this is your primary residence, you may be						
eligible for a Sr. Citizen exemption. You must apply by 3/1.						

Property description(s): 04 06 03

Penalty/Interest	<u>Amount</u>	Total Due
0.00	1,324.98	1,324.98
13.25	1,324.98	1,338.23
26.50	1,324.98	1,351.48
	0.00 13.25	0.00 1,324.98 13.25 1,324.98

TOTAL TAXES DUE

\$1,324.98

Apply For Third Party Notification By: 12/15/2017

CHECK BOX [] AND RETURN ENTIRE BILL FOR RECEIPT

Bill No. 2017 TOWN & COUNTY TAXES 000315 044200 14.004-1-9.3 RECEIVER'S STUB Town of: Freedom Pay By: 01/31/2017 **Bank Code** 0.00 1.324.98 1.324.98 School: Yorkshire/pioneer 02/28/2017 13.25 1,324.98 1,338.23 Property Address: 10900 Witt Rd TOTAL TAXES DUE 03/31/2017 26.50 1,324.98 1,351.48 \$1,324.98

Dryden Christopher Christine Dryden 10900 Witt Rd Freedom, NY 14065



* For Fiscal Year 01/01/2017 to 12/31/2017

* Warrant Date 01/01/2017

Bill No. Sequence No.

000316 323

Page No.

1 of 1

MAKE CHECKS PAYABLE TO:

Freedom Tax Collector 1188 Eagle Street POB 89 Sandusky, NY 14133

716-492-0961 ext 1

TO PAY IN PERSON

1188 Eagle St Mon 9:00AM-1PM Wed noon-3PM (Jan only) Thurs 12-3PM (Jan only) & 6-8

Fri 9:00AM-1PM Sat 9:00AM - Noon

Drvndas David W Dryndas Wendy M 11345 Hughes Rd Freedom, NY 14065

SWIS S/B/L ADDRESS & LEGAL DESCRIPTION & CK DIGIT

14.002-1-20.1 044200 Address: 11345 Hughes Rd Town of: Freedom

School: Yorkshire/pioneer

NYS Tax & Finance School District Code:

127,100

100.00

127,100

210 - 1 Family Res Roll Sect. 1 Parcel Acreage: 2.45

Account No.

Bank Code

CNTY 21,300,484 **Estimated State Aid:**

TOWN 92,000

PROPERTY TAXPAYER'S BILL OF RIGHTS

The Total Assessed Value of this property is: The Uniform Percentage of Value used to establish assessments in your municipality was:

The assessor estimates the Full Market Value of this property as of July 1, 2015 was:

If you feel your assessment is too high, you have the right to seek a reduction in the future. For further information, please talk to your assessor or go to www.cattco.org/real_property. Please note that the period for filing complaints on the above assessment has passed.

Value Tax Purpose Full Value Estimate Value Exemption Exemption Tax Purpose Full Value Estimate

PROPERTY TAXI	E <u>S</u>		% Change From	Taxable Assessed Value or Units	Rates per \$1000	
Taxing Purpose		Total Tax Levy	Prior Year	Tunuse Tablessed Value of Chills	or per Unit	Tax Amount
County Tax - 2017		54,596,538	2.2	127,100.00	12.854959	1,633.87
Town Tax - 2017		486,474	0.5	127,100.00	4.152014	527.72
Arcade Fire	TOTAL	45,669	-13.8	127,100.00	.542396	68.94
If 65 or over, and this is your primary residence, you may be						
eligible for a Sr. Citizen exemption. You must apply by 3/1.						
For more information	on, call your asso	essor at 716/492-0961				

Property description(s): 22 06 03

PENALTY SC	HEDULE	Penaity/Interest	Amount	Total Due
Due By: 01/31	/2017	0.00	2,230.53	2,230.53
02/28	3/2017	22.31	2,230.53	2,252.84
03/31	/2017	44.61	2,230.53	2,275.14

TOTAL TAXES DUE

\$2,230.53

Apply For Third Party Notification By: 12/15/2017

CHECK BOX [] AND RETURN ENTIRE BILL FOR RECEIPT

Bill No. 000316 2017 TOWN & COUNTY TAXES 044200 14.002-1-20.1 RECEIVER'S STUB Town of: Freedom Pay By: 01/31/2017 **Bank Code** 0.00 2,230.53 2,230.53 School: Yorkshire/pioneer 02/28/2017 22.31 2,230.53 2,252.84 Property Address: 11345 Hughes Rd TOTAL TAXES DUE 03/31/2017 44.61 2,230.53 2,275.14 \$2,230.53

Dryndas David W Dryndas Wendy M 11345 Hughes Rd Freedom, NY 14065



* For Fiscal Year 01/01/2017 to 12/31/2017

* Warrant Date 01/01/2017

Bill No. Sequence No.

000317

324

Page No. 1 of 1

MAKE CHECKS PAYABLE TO:

Freedom Tax Collector 1188 Eagle Street POB 89 Sandusky, NY 14133

716-492-0961 ext 1

TO PAY IN PERSON

Sat 9:00AM - Noon

1188 Eagle St Mon 9:00AM-1PM Wed noon-3PM (Jan only) Thurs 12-3PM (Jan only) & 6-8 Fri 9:00AM-1PM

Dufour Joseph L. Dufour Cindy M. 8707 Dale Rd Gasport, NY 14067

SWIS S/B/L ADDRESS & LEGAL DESCRIPTION & CK DIGIT

6.003-4-35 044200 Address: Sunset Ln Town of: Freedom

Yorkshire/pioneer School:

NYS Tax & Finance School District Code:

314 - Rural vac<10 Roll Sect. 1 Parcel Acreage: 1.69

7,200

100.00

Account No.

Bank Code

Estimated State Aid:

CNTY 21,300,484

TOWN 92,000

PROPERTY TAXPAYER'S BILL OF RIGHTS

The Total Assessed Value of this property is:

The Uniform Percentage of Value used to establish assessments in your municipality was:

The assessor estimates the Full Market Value of this property as of July 1, 2015 was:

7,200 If you feel your assessment is too high, you have the right to seek a reduction in the future. For further information, please talk to your assessor or go to www.cattco.org/real_property. Please note that the period for filing complaints on the above assessment has passed.

Value Tax Purpose Full Value Estimate Value Exemption Exemption Tax Purpose Full Value Estimate

PROPERTY TAXE	<u>ES</u>		% Change From	Taxable Assessed Value or Units	Rates per \$1000	
Taxing Purpose		Total Tax Levy	Prior Year	Tunuse Tassessed Value of Chills	or per Unit	Tax Amount
County Tax - 2017		54,596,538	2.2	7,200.00	12.854959	92.56
Town Tax - 2017		486,474	0.5	7,200.00	4.152014	29.89
Arcade Fire	TOTAL	45,669	-13.8	7,200.00	.542396	3.91
If 65 or over, and this is your primary residence, you may be						
eligible for a Sr. Citi	zen exemption.	You must apply by 3/1.				
For more information	n, call your asse	essor at 716/492-0961				

Property description(s): 31 06 03 Roger Abell Sub Div

PENALTY SCHEDULE	Penalty/Interest	Amount	Total Due	
Due By: 01/31/2017	0.00	126.36	126.36	
02/28/2017	1.26	126.36	127.62	
03/31/2017	2.53	126.36	128.89	

TOTAL TAXES DUE \$126.36

Apply For Third Party Notification By: 12/15/2017

CHECK BOX [] AND RETURN ENTIRE BILL FOR RECEIPT

Bill No. 000317 2017 TOWN & COUNTY TAXES 044200 RECEIVER'S STUB 6.003-4-35 Town of: Freedom Pay By: 01/31/2017 **Bank Code** 0.00 126.36 126.36 School: Yorkshire/pioneer 02/28/2017 1.26 126.36 127.62 Property Address: TOTAL TAXES DUE Sunset Ln 03/31/2017 2.53 126.36 128.89 \$126.36

Dufour Joseph L. Dufour Cindy M. 8707 Dale Rd Gasport, NY 14067



* For Fiscal Year 01/01/2017 to 12/31/2017

* Warrant Date 01/01/2017

Bill No. Sequence No.

1.96

000318 325

Page No.

1 of 1

MAKE CHECKS PAYABLE TO:

Freedom Tax Collector 1188 Eagle Street POB 89 Sandusky, NY 14133

716-492-0961 ext 1

TO PAY IN PERSON

1188 Eagle St Mon 9:00AM-1PM Wed noon-3PM (Jan only) Thurs 12-3PM (Jan only) & 6-8

Fri 9:00AM-1PM Sat 9:00AM - Noon

Dufour Joseph L. Dufour Cindy M. 8707 Dale Rd Gasport, NY 14067 SWIS S/B/L ADDRESS & LEGAL DESCRIPTION & CK DIGIT

6.003-4-36 044200 Address: 11730 Sunset Ln

Town of: Freedom

School: Yorkshire/pioneer

NYS Tax & Finance School District Code:

33,200

100.00

33,200

271 - Mfg housings Roll Sect. 1

Parcel Acreage:

Account No.

Bank Code

CNTY 21,300,484 **Estimated State Aid:**

TOWN 92,000

PROPERTY TAXPAYER'S BILL OF RIGHTS

The Total Assessed Value of this property is:

The Uniform Percentage of Value used to establish assessments in your municipality was: The assessor estimates the Full Market Value of this property as of July 1, 2015 was:

If you feel your assessment is too high, you have the right to seek a reduction in the future. For further information, please talk to your assessor or go to www.cattco.org/real_property. Please note that the period for filing complaints on the above assessment has passed.

Value Tax Purpose Full Value Estimate Value Exemption Exemption Tax Purpose Full Value Estimate

PROPERTY TAXES		% Change From	Taxable Assessed Value or Units	Rates per \$1000	
Taxing Purpose	Total Tax Levy	Prior Year		or per Unit	Tax Amount
County Tax - 2017	54,596,538	2.2	33,200.00	12.854959	426.78
Town Tax - 2017	486,474	0.5	33,200.00	4.152014	137.85
Arcade Fire TOTAL	45,669	-13.8	33,200.00	.542396	18.01
If 65 or over, and this is your primary residence, you may be					
eligible for a Sr. Citizen exempti	on. You must apply by 3/1.				
For more information, call your	assessor at 716/492-0961				

Property description(s): 31 06 03 Roger Abell Sub Div

PENALTY SCHEDULE	Penalty/Interest	Amount	Total Due	
Due By: 01/31/2017	0.00	582.64	582.64	
02/28/2017	5.83	582.64	588.47	
03/31/2017	11.65	582.64	594.29	

TOTAL TAXES DUE \$582.64

Apply For Third Party Notification By: 12/15/2017

CHECK BOX [] AND RETURN ENTIRE BILL FOR RECEIPT

Bill No. 000318 2017 TOWN & COUNTY TAXES 044200 RECEIVER'S STUB 6.003-4-36 Town of: Freedom Pay By: 01/31/2017 **Bank Code** 0.00 582.64 582.64 School: Yorkshire/pioneer 02/28/2017 5.83 582.64 588.47 Property Address: 11730 Sunset Ln TOTAL TAXES DUE 03/31/2017 582.64 594.29 11.65 \$582.64

Dufour Joseph L. Dufour Cindy M. 8707 Dale Rd Gasport, NY 14067



* For Fiscal Year 01/01/2017 to 12/31/2017

* Warrant Date 01/01/2017

Bill No. Sequence No.

000319 326

Page No. 1 of 1

MAKE CHECKS PAYABLE TO:

Freedom Tax Collector 1188 Eagle Street POB 89 Sandusky, NY 14133

716-492-0961 ext 1

TO PAY IN PERSON

Sat 9:00AM - Noon

1188 Eagle St Mon 9:00AM-1PM Wed noon-3PM (Jan only) Thurs 12-3PM (Jan only) & 6-8 Fri 9:00AM-1PM

Dunn Rilev O Dunn Patricia A 23 Windridge Ln Hamburg, NY 14075

SWIS S/B/L ADDRESS & LEGAL DESCRIPTION & CK DIGIT

6.004-1-37.1 044200 Address: Hagerdon Rd Town of: Freedom

School: Yorkshire/pioneer

NYS Tax & Finance School District Code:

12,000

100.00

12,000

314 - Rural vac<10 Roll Sect. 1 Parcel Acreage: 5.75

Account No.

Bank Code

CNTY 21,300,484 **Estimated State Aid:**

TOWN 92,000

PROPERTY TAXPAYER'S BILL OF RIGHTS

The Total Assessed Value of this property is:

The Uniform Percentage of Value used to establish assessments in your municipality was:

The assessor estimates the Full Market Value of this property as of July 1, 2015 was:

If you feel your assessment is too high, you have the right to seek a reduction in the future. For further information, please talk to your assessor or go to www.cattco.org/real_property. Please note that the period for filing complaints on the above assessment has passed.

Value Tax Purpose Full Value Estimate Value Exemption Exemption Tax Purpose Full Value Estimate

PROPERTY TAX	E <u>S</u>		% Change From	Taxable Assessed Value or Units	Rates per \$1000		
Taxing Purpose		Total Tax Levy	<u>Prior Year</u>		or per Unit	Tax Amount	
County Tax - 2017		54,596,538	2.2	12,000.00	12.854959	154.26	
Town Tax - 2017		486,474	0.5	12,000.00	4.152014	49.82	
School Relevy						178.37	
Arcade Fire	TOTAL	45,669	-13.8	12,000.00	.542396	6.51	
If 65 or over, and this is your primary residence, you may be							
eligible for a Sr. Citizen exemption. You must apply by 3/1.							
For more information	For more information, call your assessor at 716/492-0961						

Property description(s): 06 06 03

Penalty/Interest	<u>Amount</u>	Total Due
0.00	388.96	388.96
3.89	388.96	392.85
7.78	388.96	396.74
	0.00 3.89	0.00 388.96 3.89 388.96

TOTAL TAXES DUE

\$388.96

000319

\$388.96

Apply For Third Party Notification By: 12/15/2017

CHECK BOX [] AND RETURN ENTIRE BILL FOR RECEIPT

Bill No. 2017 TOWN & COUNTY TAXES 044200 6.004-1-37.1 RECEIVER'S STUB Town of: Freedom Pay By: 01/31/2017 **Bank Code** 0.00 388.96 388.96 School: Yorkshire/pioneer 02/28/2017 3.89 388.96 392.85 Property Address: TOTAL TAXES DUE Hagerdon Rd 03/31/2017 7.78 388.96 396.74

Dunn Riley O Dunn Patricia A 23 Windridge Ln Hamburg, NY 14075



* For Fiscal Year 01/01/2017 to 12/31/2017

* Warrant Date 01/01/2017

Bill No. Sequence No.

000320

327

Page No. 1 of 1

MAKE CHECKS PAYABLE TO:

Freedom Tax Collector 1188 Eagle Street POB 89 Sandusky, NY 14133

716-492-0961 ext 1

TO PAY IN PERSON

Sat 9:00AM - Noon

1188 Eagle St Mon 9:00AM-1PM Wed noon-3PM (Jan only) Thurs 12-3PM (Jan only) & 6-8 Fri 9:00AM-1PM

Durham Dennis 12 Willowlane Ct Amherst, NY 14228

SWIS S/B/L ADDRESS & LEGAL DESCRIPTION & CK DIGIT

6.004-1-26 044200 Address: Scotch Rd Town of: Freedom

Yorkshire/pioneer School:

NYS Tax & Finance School District Code:

11.900

100.00

11.900

270 - Mfg housing Roll Sect. 1 Parcel Acreage: 1.12

Account No.

Bank Code

Estimated State Aid:

CNTY 21,300,484

TOWN 92,000

PROPERTY TAXPAYER'S BILL OF RIGHTS

The Total Assessed Value of this property is:

The Uniform Percentage of Value used to establish assessments in your municipality was:

The assessor estimates the Full Market Value of this property as of July 1, 2015 was:

If you feel your assessment is too high, you have the right to seek a reduction in the future. For further information, please talk to your assessor or go to www.cattco.org/real_property. Please note that the period for filing complaints on the above assessment has passed.

For more information, call your assessor at 716/492-0961

Value Tax Purpose Full Value Estimate Value Exemption Exemption Tax Purpose Full Value Estimate

PROPERTY TAXES Taxing Purpose	<u>Total Tax Levy</u>	% Change From <u>Prior Year</u>	Taxable Assessed Value or Units	Rates per \$1000 or per Unit	Tax Amount
County Tax - 2017	54,596,538	2.2	11,900.00	12.854959	152.97
Town Tax - 2017	486,474	0.5	11,900.00	4.152014	49.41
Arcade Fire TO	OTAL 45,669	-13.8	11,900.00	.542396	6.45
If 65 or over, and this is your primary residence, you may be					
eligible for a Sr. Citizen exemption. You must apply by 3/1.					

Property description(s): 07 06 03 Blooming Hill Sd Lot 44

PENALTY SCHEDULE	Penalty/Interest	Amount	Total Due
Due By: 01/31/2017	0.00	208.83	208.83
02/28/2017	2.09	208.83	210.92
03/31/2017	4.18	208.83	213.01

TOTAL TAXES DUE

\$208.83

Apply For Third Party Notification By: 12/15/2017

CHECK BOX [] AND RETURN ENTIRE BILL FOR RECEIPT

Bill No. 000320 2017 TOWN & COUNTY TAXES 044200 RECEIVER'S STUB 6.004-1-26 Town of: Freedom Pay By: 01/31/2017 **Bank Code** 0.00 208.83 208.83 School: Yorkshire/pioneer 02/28/2017 2.09 208.83 210.92 Property Address: TOTAL TAXES DUE Scotch Rd 213.01 03/31/2017 4.18 208.83 \$208.83

Durham Dennis 12 Willowlane Ct Amherst, NY 14228



* For Fiscal Year 01/01/2017 to 12/31/2017

* Warrant Date 01/01/2017

Bill No. Sequence No.

000321 328

Page No. 1 of 1

MAKE CHECKS PAYABLE TO:

Freedom Tax Collector 1188 Eagle Street POB 89 Sandusky, NY 14133

716-492-0961 ext 1

TO PAY IN PERSON

Sat 9:00AM - Noon

1188 Eagle St Mon 9:00AM-1PM Wed noon-3PM (Jan only) Thurs 12-3PM (Jan only) & 6-8 Fri 9:00AM-1PM

Durick Joseph Durick Dawn 63 Elm St

Tonawanda, NY 14150

SWIS S/B/L ADDRESS & LEGAL DESCRIPTION & CK DIGIT

044200 6.003-4-9.2 Address: Sunset Ln Town of: Freedom

Yorkshire/pioneer School:

NYS Tax & Finance School District Code: 314 - Rural vac<10 Roll Sect. 1

6,000

6,000

100.00

Parcel Dimensions: 206.00 X 190.00

Account No.

Bank Code

Estimated State Aid:

CNTY 21,300,484

TOWN 92,000

PROPERTY TAXPAYER'S BILL OF RIGHTS

The Total Assessed Value of this property is:

The Uniform Percentage of Value used to establish assessments in your municipality was:

The assessor estimates the Full Market Value of this property as of July 1, 2015 was:

If you feel your assessment is too high, you have the right to seek a reduction in the future. For further information, please talk to your assessor or go to www.cattco.org/real_property. Please note that the period for filing complaints

on the above assessment has passed.

Exemption	Value	Tax Purpose	Full Value Estimate	Exemption	Value	Tax Purpose	Full Value Estimate
Exchiption	v aruc	Tux Turpose	I dii value Estillate	Excliption	v aruc	Tax Turpose	Tull value Estillate

PROPERTY TAXE	E <u>S</u>		% Change From	Taxable Assessed Value or Units	Rates per \$1000	
Taxing Purpose		Total Tax Levy	Prior Year		or per Unit	Tax Amount
County Tax - 2017		54,596,538	2.2	6,000.00	12.854959	77.13
Town Tax - 2017		486,474	0.5	6,000.00	4.152014	24.91
Arcade Fire	TOTAL	45,669	-13.8	6,000.00	.542396	3.25
If 65 or over, and this is your primary residence, you may be						
eligible for a Sr. Citizen exemption. You must apply by 3/1.						
For more information	For more information, call your assessor at 716/492-0961					

Roger Abell Sub Div Property description(s): 32 06 03

PENALTY SCHEDULE	Penaity/Interest	<u>Amount</u>	Total Due
Due By: 01/31/2017	0.00	105.29	105.29
02/28/2017	1.05	105.29	106.34
03/31/2017	2.11	105.29	107.40

TOTAL TAXES DUE

\$105.29

Apply For Third Party Notification By: 12/15/2017

CHECK BOX [] AND RETURN ENTIRE BILL FOR RECEIPT

Bill No. 000321 2017 TOWN & COUNTY TAXES 044200 RECEIVER'S STUB 6.003-4-9.2 Town of: Freedom Pay By: 01/31/2017 **Bank Code** 0.00 105.29 105.29 School: Yorkshire/pioneer 02/28/2017 1.05 105.29 106.34 Property Address: TOTAL TAXES DUE Sunset Ln 03/31/2017 105.29 107.40 2.11 \$105.29

Durick Joseph Durick Dawn 63 Elm St Tonawanda, NY 14150



* For Fiscal Year 01/01/2017 to 12/31/2017

* Warrant Date 01/01/2017

Bill No. Sequence No.

000322 329

Page No. 329

MAKE CHECKS PAYABLE TO:

Freedom Tax Collector 1188 Eagle Street POB 89 Sandusky, NY 14133

716-492-0961 ext 1

TO PAY IN PERSON

Sat 9:00AM - Noon

1188 Eagle St Mon 9:00AM-1PM Wed noon-3PM (Jan only) Thurs 12-3PM (Jan only) & 6-8 Fri 9:00AM-1PM

Eaton Carl D Jr Eaton Deborah 1509 Cheney Rd Sandusky, NY 14133

SWIS S/B/L ADDRESS & LEGAL DESCRIPTION & CK DIGIT

044200 14.005-1-12 Address: 1509 Cheney Rd **Town of:** Freedom

School: Yorkshire/pioneer

NYS Tax & Finance School District Code:

97,100

100.00

97,100

210 - 1 Family Res **Roll Sect.** 1 **Parcel Dimensions:** 182.00 X 140.00

Account No. 0601

Bank Code

Estimated State Aid:

CNTY 21,300,484

TOWN 92,000

PROPERTY TAXPAYER'S BILL OF RIGHTS

The Total Assessed Value of this property is:

The **Uniform Percentage of Value** used to establish assessments in your municipality was:

The assessor estimates the **Full Market Value** of this property **as of July 1, 2015 was:**

If you feel your assessment is too high, you have the right to seek a reduction in the future. For further information, please talk to your assessor or go to www.cattco.org/real_property. Please note that the period for filing complaints on the above assessment has passed.

Exemption Value Tax Purpose Full Value Estimate Exemption Value Tax Purpose Full Value Estimate

PROPERTY TAX Taxing Purpose	<u>XES</u>	Total Tax Levy	% Change From Prior Year	Taxable Assessed Value or Units	Rates per \$1000 or per Unit	Tax Amount
County Tax - 201	7	54,596,538	2.2	97,100.00	12.854959	1,248.22
Town Tax - 2017		486,474	0.5	97,100.00	4.152014	403.16
Arcade Fire	TOTAL	45,669	-13.8	97,100.00	.542396	52.67
Light	TOTAL	2,500	0.0	97,100.00	.249813	24.26
If 65 or over, and	this is your prima	ry residence, you may be				
eligible for a Sr. C	itizen exemption.	You must apply by 3/1.				

Property description(s): 38/06 06 03/04

For more information, call your assessor at 716/492-0961

PENALTY SCHEDULE	renaity/interest	Amount	1 otal Due
Due By: 01/31/2017	0.00	1,728.31	1,728.31
02/28/2017	17.28	1,728.31	1,745.59
03/31/2017	34.57	1,728.31	1,762.88

TOTAL TAXES DUE

\$1,728.31

Apply For Third Party Notification By: 12/15/2017

Taxes paid by _____CA CH

CHECK BOX [] AND RETURN ENTIRE BILL FOR RECEIPT

Bill No. 000322 2017 TOWN & COUNTY TAXES 044200 RECEIVER'S STUB 14.005-1-12 Town of: Freedom Pay By: 01/31/2017 **Bank Code** 0.00 1.728.31 1.728.31 School: Yorkshire/pioneer 02/28/2017 17.28 1,728.31 1,745.59 Property Address: 1509 Cheney Rd TOTAL TAXES DUE 03/31/2017 34.57 1,728.31 1,762.88 \$1,728.31

Eaton Carl D Jr Eaton Deborah 1509 Cheney Rd Sandusky, NY 14133



* For Fiscal Year 01/01/2017 to 12/31/2017

* Warrant Date 01/01/2017

Bill No. Sequence No.

1.70

000323

Page No.

330 1 of 1

MAKE CHECKS PAYABLE TO:

Freedom Tax Collector 1188 Eagle Street POB 89 Sandusky, NY 14133

716-492-0961 ext 1

TO PAY IN PERSON

1188 Eagle St Mon 9:00AM-1PM Wed noon-3PM (Jan only) Thurs 12-3PM (Jan only) & 6-8

Fri 9:00AM-1PM Sat 9:00AM - Noon

Eberl Christina B 80 Woodbridge Ave Buffalo, NY 14214

SWIS S/B/L ADDRESS & LEGAL DESCRIPTION & CK DIGIT

13.004-1-11.2 044200

Address: 10630 Marble Springs Rd

Town of: Freedom

School: Yorkshire/pioneer

NYS Tax & Finance School District Code:

210 - 1 Family Res Roll Sect. 1

Parcel Acreage:

Account No.

Bank Code

CNTY 21,300,484 **Estimated State Aid:**

207,000

100.00

207,000

TOWN 92,000

PROPERTY TAXPAYER'S BILL OF RIGHTS

The Total Assessed Value of this property is:

The Uniform Percentage of Value used to establish assessments in your municipality was: The assessor estimates the Full Market Value of this property as of July 1, 2015 was:

If you feel your assessment is too high, you have the right to seek a reduction in the future. For further information, please talk to your assessor or go to www.cattco.org/real_property. Please note that the period for filing complaints on the above assessment has passed.

For more information, call your assessor at 716/492-0961

Value Tax Purpose Full Value Estimate Value Exemption Exemption Tax Purpose Full Value Estimate

PROPERTY TAXES	<u>S</u>		% Change From	Taxable Assessed Value or Units	Rates per \$1000	
Taxing Purpose		Total Tax Levy	Prior Year	Tulium 12 125505500 Vulue 02 Claus	or per Unit	Tax Amount
County Tax - 2017		54,596,538	2.2	207,000.00	12.854959	2,660.98
Town Tax - 2017		486,474	0.5	207,000.00	4.152014	859.47
Delevan Fire	TOTAL	10,000	0.0	207,000.00	.422232	87.40
If 65 or over, and this is your primary residence, you may be						
eligible for a Sr. Citizen exemption. You must apply by 3/1.						

Property description(s): 19 06 04

PENALT	Y SCHEDULE	Penaity/Interest	<u>Amount</u>	Total Due
Due By:	01/31/2017	0.00	3,607.85	3,607.85
	02/28/2017	36.08	3,607.85	3,643.93
	03/31/2017	72.16	3,607.85	3,680.01

TOTAL TAXES DUE

72.16

\$3,607.85

000323

\$3,607.85

Apply For Third Party Notification By: 12/15/2017

3,680.01

CHECK BOX [] AND RETURN ENTIRE BILL FOR RECEIPT

Bill No. 2017 TOWN & COUNTY TAXES 044200 13.004-1-11.2 RECEIVER'S STUB Town of: Freedom Pay By: 01/31/2017 **Bank Code** 0.00 3.607.85 3,607.85 School: Yorkshire/pioneer 02/28/2017 36.08 3,607.85 3,643.93 Property Address: TOTAL TAXES DUE 10630 Marble Springs Rd

03/31/2017

Eberl Christina B 80 Woodbridge Ave Buffalo, NY 14214



3,607.85

* For Fiscal Year 01/01/2017 to 12/31/2017

* Warrant Date 01/01/2017

Bill No. Sequence No.

000324

Page No.

331 1 of 1

MAKE CHECKS PAYABLE TO:

Freedom Tax Collector 1188 Eagle Street POB 89 Sandusky, NY 14133

TO PAY IN PERSON

Sat 9:00AM - Noon

1188 Eagle St Mon 9:00AM-1PM Wed noon-3PM (Jan only) Thurs 12-3PM (Jan only) & 6-8 Fri 9:00AM-1PM

716-492-0961 ext 1

Eberl George & Christina Shannon James V Mary M 80 Woodbridge Ave Buffalo, NY 14214

SWIS S/B/L ADDRESS & LEGAL DESCRIPTION & CK DIGIT

13.004-1-11.1 044200

Address: Marble Springs Rd

Town of: Freedom

School: Yorkshire/pioneer

NYS Tax & Finance School District Code:

169,600

100.00

169,600

312 - Vac w/imprv Roll Sect. 1

Parcel Acreage: Account No.

165.55

Bank Code

Estimated State Aid:

CNTY 21,300,484

TOWN 92,000

PROPERTY TAXPAYER'S BILL OF RIGHTS

The Total Assessed Value of this property is:

The Uniform Percentage of Value used to establish assessments in your municipality was: The assessor estimates the Full Market Value of this property as of July 1, 2015 was:

If you feel your assessment is too high, you have the right to seek a reduction in the future. For further information, please talk to your assessor or go to www.cattco.org/real_property. Please note that the period for filing complaints

on the above assessment has passed.

For more information, call your assessor at 716/492-0961

Value Tax Purpose Full Value Estimate Value Exemption Exemption Tax Purpose Full Value Estimate Ag Distout 52,000 CO/TOWN/SCH 52,000

PROPERTY TAXI Taxing Purpose	ES	<u>Total Tax Levy</u>	% Change From <u>Prior Year</u>	Taxable Assessed Value or Units	Rates per \$1000 or per Unit	Tax Amount
County Tax - 2017		54,596,538	2.2	117,600.00	12.854959	1,511.74
Town Tax - 2017		486,474	0.5	117,600.00	4.152014	488.28
Delevan Fire	TOTAL	10,000	0.0	169,600.00	.422232	71.61
If 65 or over, and this is your primary residence, you may be						
eligible for a Sr. Citizen exemption. You must apply by 3/1.						

MAY BE SUBJECT TO PAYMENT UNDER AG DIST LAW UNTIL 2023

Property description(s): 19 06 05

Penaity/Interest	Amount	<u> 1 otai Due</u>
0.00	2,071.63	2,071.63
20.72	2,071.63	2,092.35
41.43	2,071.63	2,113.06
	0.00 20.72	0.00 2,071.63 20.72 2,071.63

TOTAL TAXES DUE

\$2,071.63

Apply For Third Party Notification By: 12/15/2017

CHECK BOX [] AND RETURN ENTIRE BILL FOR RECEIPT

Bill No. 000324 2017 TOWN & COUNTY TAXES 044200 13.004-1-11.1 RECEIVER'S STUB Town of: Freedom Pay By: 01/31/2017 **Bank Code** 0.00 2.071.63 2.071.63 School: Yorkshire/pioneer 02/28/2017 20.72 2,071.63 2,092.35 Property Address: TOTAL TAXES DUE Marble Springs Rd 03/31/2017 41.43 2,071.63 2,113.06 \$2,071.63

Eberl George & Christina Shannon James V Mary M 80 Woodbridge Ave Buffalo, NY 14214



* For Fiscal Year 01/01/2017 to 12/31/2017

* Warrant Date 01/01/2017

Bill No. Sequence No.

000325

Page No. 1 of 1

333

MAKE CHECKS PAYABLE TO:

Freedom Tax Collector 1188 Eagle Street POB 89 Sandusky, NY 14133

TO PAY IN PERSON

1188 Eagle St Mon 9:00AM-1PM Wed noon-3PM (Jan only) Thurs 12-3PM (Jan only) & 6-8 Fri 9:00AM-1PM

716-492-0961 ext 1

Sat 9:00AM - Noon

EBERT DANIEL H. & JACOUEL 875 BRAY ROAD ARCADE, NY 14009

SWIS S/B/L ADDRESS & LEGAL DESCRIPTION & CK DIGIT

6.003-5-5.1 044200 Address: 875 Bray Rd Town of: Freedom

School: Yorkshire/pioneer

NYS Tax & Finance School District Code:

351.800

100.00

351.800

280 - Res Multiple Roll Sect. 1

Parcel Acreage:

Account No.

Bank Code

CNTY 21,300,484 **Estimated State Aid:**

49.95

TOWN 92,000

PROPERTY TAXPAYER'S BILL OF RIGHTS

The Total Assessed Value of this property is:

The Uniform Percentage of Value used to establish assessments in your municipality was:

The assessor estimates the Full Market Value of this property as of July 1, 2015 was:

If you feel your assessment is too high, you have the right to seek a reduction in the future. For further information, please talk to your assessor or go to www.cattco.org/real_property. Please note that the period for filing complaints on the above assessment has passed.

Value Tax Purpose Full Value Estimate Value Exemption Exemption Tax Purpose Full Value Estimate

PROPERTY TAXI	E <u>S</u>		% Change From	Taxable Assessed Value or Units	Rates per \$1000		
Taxing Purpose		Total Tax Levy	Prior Year		or per Unit	Tax Amount	
County Tax - 2017		54,596,538	2.2	351,800.00	12.854959	4,522.37	
Town Tax - 2017		486,474	0.5	351,800.00	4.152014	1,460.68	
Arcade Fire	TOTAL	45,669	-13.8	351,800.00	.542396	190.81	
If 65 or over, and th	If 65 or over, and this is your primary residence, you may be						
eligible for a Sr. Citizen exemption. You must apply by 3/1.							
For more information	For more information, call your assessor at 716/492-0961						

Property description(s): 31/32 06 03

PENALTY SCHE	EDULE <u>Penalty/Interc</u>	<u>est Amount</u>	Total Due
Due By: 01/31/20	17 0.00	6,173.86	6,173.86
02/28/20	17 61.74	6,173.86	6,235.60
03/31/20	17 123.48	6,173.86	6,297.34

TOTAL TAXES DUE

\$6,173.86

000325

\$6,173.86

6.003-5-5.1

TOTAL TAXES DUE

Bill No.

044200

Bank Code

Apply For Third Party Notification By: 12/15/2017

CHECK BOX [] AND RETURN ENTIRE BILL FOR RECEIPT

2017 TOWN & COUNTY TAXES RECEIVER'S STUB Freedom Town of: Pay By: 01/31/2017 School: Yorkshire/pioneer Property Address: 875 Bray Rd

0.00 6.173.86 6.173.86 02/28/2017 61.74 6,173.86 6,235.60 03/31/2017 123.48 6,173.86 6,297.34

EBERT DANIEL H. & JACQUEL 875 BRAY ROAD ARCADE, NY 14009

* For Fiscal Year 01/01/2017 to 12/31/2017

* Warrant Date 01/01/2017

Bill No. Sequence No.

000326

334

Page No. 1 of 1

MAKE CHECKS PAYABLE TO:

Freedom Tax Collector 1188 Eagle Street POB 89 Sandusky, NY 14133

716-492-0961 ext 1

TO PAY IN PERSON

1188 Eagle St Mon 9:00AM-1PM Wed noon-3PM (Jan only) Thurs 12-3PM (Jan only) & 6-8

Fri 9:00AM-1PM Sat 9:00AM - Noon

Eckert Tanva L 11524 Route 98 Freedom, NY 14065 SWIS S/B/L ADDRESS & LEGAL DESCRIPTION & CK DIGIT

14.005-1-24 044200 Address: 11524 Rte 98 Town of: Freedom

Yorkshire/pioneer School:

NYS Tax & Finance School District Code:

94,800

100.00

210 - 1 Family Res Roll Sect. 1 **Parcel Dimensions:** 245.00 X 0.00

Account No.

Bank Code

Estimated State Aid:

CNTY 21,300,484

TOWN 92,000

PROPERTY TAXPAYER'S BILL OF RIGHTS

The Total Assessed Value of this property is:

The Uniform Percentage of Value used to establish assessments in your municipality was: The assessor estimates the Full Market Value of this property as of July 1, 2015 was:

94,800 If you feel your assessment is too high, you have the right to seek a reduction in the future. For further information, please talk to your assessor or go to www.cattco.org/real_property. Please note that the period for filing complaints

on the above assessment has passed.

For more information, call your assessor at 716/492-0961

Value Tax Purpose Full Value Estimate Value Exemption Exemption Tax Purpose Full Value Estimate

PROPERTY TAX	<u>ES</u>		% Change From	Taxable Assessed Value or Units	Rates per \$1000	
Taxing Purpose		Total Tax Levy	Prior Year		<u>or per Unit</u>	Tax Amount
County Tax - 2017		54,596,538	2.2	94,800.00	12.854959	1,218.65
Town Tax - 2017		486,474	0.5	94,800.00	4.152014	393.61
Arcade Fire	TOTAL	45,669	-13.8	94,800.00	.542396	51.42
Light	TOTAL	2,500	0.0	94,800.00	.249813	23.68
If 65 or over, and this is your primary residence, you may be						
eligible for a Sr. Citizen exemption. You must apply by 3/1.						

Property description(s): 38 06 03

PENALTY SCHEDULE	Penaity/Interest	<u>Amount</u>	Total Due
Due By: 01/31/2017	0.00	1,687.36	1,687.36
02/28/2017	16.87	1,687.36	1,704.23
03/31/2017	33.75	1,687.36	1,721.11

TOTAL TAXES DUE

\$1,687.36

Apply For Third Party Notification By: 12/15/2017

CHECK BOX [] AND RETURN ENTIRE BILL FOR RECEIPT

2017 TOWN & COUNTY TAXES RECEIVER'S STUB Town of: Freedom Pay By: 01/31/2017 0.00 1.687.36 School: Yorkshire/pioneer Property Address: 11524 Rte 98

1.687.36 02/28/2017 16.87 1,687.36 1,704.23 03/31/2017 1,687.36 1,721.11 33.75

TOTAL TAXES DUE

Bill No.

044200

Bank Code

\$1,687.36

000326

14.005-1-24

Eckert Tanya L 11524 Route 98 Freedom, NY 14065



* For Fiscal Year 01/01/2017 to 12/31/2017

* Warrant Date 01/01/2017

Bill No. Sequence No.

000327

Page No.

335 1 of 1

MAKE CHECKS PAYABLE TO:

Freedom Tax Collector 1188 Eagle Street POB 89 Sandusky, NY 14133

716-492-0961 ext 1

Ag Dist

TO PAY IN PERSON

1188 Eagle St Mon 9:00AM-1PM Wed noon-3PM (Jan only) Thurs 12-3PM (Jan only) & 6-8 Fri 9:00AM-1PM

Sat 9:00AM - Noon

Edelweiss Farms Inc 10826 Osmun Rd Freedom, NY 14065

SWIS S/B/L ADDRESS & LEGAL DESCRIPTION & CK DIGIT

14.002-2-20.3 044200

Address: Witt Rd Town of: Freedom

School: Yorkshire/pioneer

NYS Tax & Finance School District Code:

28,200

100.00

28,200

105 - Vac farmland Roll Sect. 1

Parcel Acreage: 17.80

Account No. 1228

Estimated State Aid:

Bank Code

CNTY 21,300,484

TOWN 92,000

PROPERTY TAXPAYER'S BILL OF RIGHTS

The Total Assessed Value of this property is:

The Uniform Percentage of Value used to establish assessments in your municipality was:

The assessor estimates the Full Market Value of this property as of July 1, 2015 was:

14,467 CO/TOWN/SCH

If you feel your assessment is too high, you have the right to seek a reduction in the future. For further information, please talk to your assessor or go to www.cattco.org/real_property. Please note that the period for filing complaints

14,467

on the above assessment has passed. Value Tax Purpose Full Value Estimate Value Exemption Exemption Tax Purpose Full Value Estimate

PROPERTY TAX Taxing Purpose	KES	Total Tax Levy	% Change From <u>Prior Year</u>	Taxable Assessed Value or Units	Rates per \$1000 or per Unit	Tax Amount	
County Tax - 2017	,	54,596,538	2.2	13,733.00	12.854959	176.54	
Town Tax - 2017		486,474	0.5	13,733.00	4.152014	57.02	
Arcade Fire	TOTAL	45,669	-13.8	28,200.00	.542396	15.30	
If 65 or over, and this is your primary residence, you may be							
eligible for a Sr. Ci	eligible for a Sr. Citizen exemption. You must apply by 3/1.						

MAY BE SUBJECT TO PAYMENT UNDER AG DIST LAW UNTIL 2020

For more information, call your assessor at 716/492-0961

Property description(s): 13 06 03

PENALTY SCHEDULE	Penalty/Interest	<u>Amount</u>	Total Due
Due By: 01/31/2017	0.00	248.86	248.86
02/28/2017	2.49	248.86	251.35
03/31/2017	4.98	248.86	253.84

TOTAL TAXES DUE

\$248.86

Apply For Third Party Notification By: 12/15/2017

CHECK BOX [] AND RETURN ENTIRE BILL FOR RECEIPT

Bill No. 000327 2017 TOWN & COUNTY TAXES 044200 14.002-2-20.3 RECEIVER'S STUB Town of: Freedom Pay By: 01/31/2017 **Bank Code** 0.00 248.86 248.86 School: Yorkshire/pioneer 02/28/2017 2.49 248.86 251.35 Property Address: Witt Rd TOTAL TAXES DUE 03/31/2017 4.98 248.86 253.84 \$248.86

Edelweiss Farms Inc 10826 Osmun Rd Freedom, NY 14065



* For Fiscal Year 01/01/2017 to 12/31/2017

* Warrant Date 01/01/2017

Bill No. Sequence No.

000328 336

Page No. 1 of 1

MAKE CHECKS PAYABLE TO:

Freedom Tax Collector 1188 Eagle Street POB 89 Sandusky, NY 14133

716-492-0961 ext 1

TO PAY IN PERSON

Sat 9:00AM - Noon

1188 Eagle St Mon 9:00AM-1PM Wed noon-3PM (Jan only) Thurs 12-3PM (Jan only) & 6-8 Fri 9:00AM-1PM

Edelweiss Farms Inc 10826 Osmun Rd Freedom, NY 14065

SWIS S/B/L ADDRESS & LEGAL DESCRIPTION & CK DIGIT

14.002-3-6.2 044200 Address: Osmun Rd Town of: Freedom

Yorkshire/pioneer School:

NYS Tax & Finance School District Code:

120 - Field crops Roll Sect. 1 Parcel Acreage: 12.95

22,300

100.00

22,300

Account No.

Bank Code

Estimated State Aid:

CNTY 21,300,484

TOWN 92,000

PROPERTY TAXPAYER'S BILL OF RIGHTS

The Total Assessed Value of this property is:

The Uniform Percentage of Value used to establish assessments in your municipality was: The assessor estimates the Full Market Value of this property as of July 1, 2015 was:

If you feel your assessment is too high, you have the right to seek a reduction in the future. For further information, please talk to your assessor or go to www.cattco.org/real_property. Please note that the period for filing complaints on the above assessment has passed.

For more information, call your assessor at 716/492-0961

Value Tax Purpose Full Value Estimate Value Exemption Exemption Tax Purpose Full Value Estimate Ag Dist 11,143 CO/TOWN/SCH 11,143

PROPERTY TAX	<u>ES</u>		% Change From	Taxable Assessed Value or Units	Rates per \$1000	
Taxing Purpose		Total Tax Levy	Prior Year		or per Unit	Tax Amount
County Tax - 2017		54,596,538	2.2	11,157.00	12.854959	143.42
Town Tax - 2017		486,474	0.5	11,157.00	4.152014	46.32
Arcade Fire	TOTAL	45,669	-13.8	22,300.00	.542396	12.10
If 65 or over, and this is your primary residence, you may be						
eligible for a Sr. Cit	izen exemption	You must apply by 3/1.				

MAY BE SUBJECT TO PAYMENT UNDER AG DIST LAW UNTIL 2020

Property description(s): 13 06 03

PENALTY SCHEDULE		Penaity/Interest	Amount	Total Due
Due By: 01/3	31/2017	0.00	201.84	201.84
02/2	28/2017	2.02	201.84	203.86
03/3	31/2017	4.04	201.84	205.88

TOTAL TAXES DUE

\$201.84

Apply For Third Party Notification By: 12/15/2017

CHECK BOX [] AND RETURN ENTIRE BILL FOR RECEIPT

Bill No. 2017 TOWN & COUNTY TAXES 000328 044200 14.002-3-6.2 RECEIVER'S STUB Town of: Freedom Pay By: 01/31/2017 **Bank Code** 0.00 201.84 201.84 School: Yorkshire/pioneer 02/28/2017 2.02 201.84 203.86 Property Address: TOTAL TAXES DUE Osmun Rd 03/31/2017 4.04 201.84 205.88 \$201.84

Edelweiss Farms Inc 10826 Osmun Rd Freedom, NY 14065



* For Fiscal Year 01/01/2017 to 12/31/2017

* Warrant Date 01/01/2017

Bill No. Sequence No. Page No.

000329

337

1 of 1

MAKE CHECKS PAYABLE TO:

Freedom Tax Collector 1188 Eagle Street POB 89 Sandusky, NY 14133

716-492-0961 ext 1

TO PAY IN PERSON

1188 Eagle St Mon 9:00AM-1PM Wed noon-3PM (Jan only) Thurs 12-3PM (Jan only) & 6-8 Fri 9:00AM-1PM

Sat 9:00AM - Noon

Edelweiss Farms Inc 10826 Osmun Rd Freedom, NY 14065

SWIS S/B/L ADDRESS & LEGAL DESCRIPTION & CK DIGIT

14.004-1-7.1 044200 Address: 10826 Osmun Rd Town of: Freedom

School: Yorkshire/pioneer

NYS Tax & Finance School District Code:

112 - Dairy farm Roll Sect. 1

Parcel Acreage: 196.00

Account No.

Bank Code

CNTY 21,300,484 **Estimated State Aid:** 1,276,900

100.00

1,276,900

TOWN 92,000

PROPERTY TAXPAYER'S BILL OF RIGHTS

The Total Assessed Value of this property is:

The Uniform Percentage of Value used to establish assessments in your municipality was: The assessor estimates the Full Market Value of this property as of July 1, 2015 was:

If you feel your assessment is too high, you have the right to seek a reduction in the future. For further information,

please talk to your assessor or go to www.cattco.org/real_property. Please note that the period for filing complaints on the above assessment has passed.

Exemption	<u>Value Tax Purpose</u> <u>Full Value Estimate</u>	Exemption	<u>Value Tax Purpose</u> <u>Full Value Estimat</u>	e
Ag Bldg	5,100 CO/TOWN/SCH 5,100	Ag Dist	133,208 CO/TOWN/SCH 133,208	
Silo T/c/s	333,400 CO/TOWN/SCH 333,400	Silo T/c/s	33,600 CO/TOWN/SCH 33,600	

PROPERTY TAX Taxing Purpose	ŒS_	Total Tax Levy	% Change From <u>Prior Year</u>	Taxable Assessed Value or Units	Rates per \$1000 or per Unit	Tax Amount		
County Tax - 2017		54,596,538	2.2	771,592.00	12.854959	9,918.78		
Town Tax - 2017		486,474	0.5	771,592.00	4.152014	3,203.66		
Arcade Fire	TOTAL	45,669	-13.8	1276,900.00	.542396	692.59		
If 65 or over, and this is your primary residence, you may be								
eligible for a Sr. Ci	eligible for a Sr. Citizen exemption. You must apply by 3/1							

MAY BE SUBJECT TO PAYMENT UNDER RPTL 483 UNTIL 2027

For more information, call your assessor at 716/492-0961

Property description(s): 12 06 03

I charty/Interest	<u>Amount</u>	Total Due
0.00	13,815.03	13,815.03
138.15	13,815.03	13,953.18
276.30	13,815.03	14,091.33
	138.15	0.00 13,815.03 138.15 13,815.03

TOTAL TAXES DUE

\$13,815.03

Apply For Third Party Notification By: 12/15/2017

CHECK BOX [] AND RETURN ENTIRE BILL FOR RECEIPT

Bill No. 000329 2017 TOWN & COUNTY TAXES 044200 14.004-1-7.1 RECEIVER'S STUB Town of: Freedom Pay By: 01/31/2017 **Bank Code** 0.00 13,815.03 13.815.03 School: Yorkshire/pioneer 02/28/2017 138.15 13,815.03 13,953.18 Property Address: 10826 Osmun Rd TOTAL TAXES DUE 276.30 13,815.03 03/31/2017 14,091.33 \$13,815.03

Edelweiss Farms Inc 10826 Osmun Rd Freedom, NY 14065



* For Fiscal Year 01/01/2017 to 12/31/2017

* Warrant Date 01/01/2017

Bill No. Sequence No.

000330 338

Roll Sect. 1

Page No. 1 of 1

MAKE CHECKS PAYABLE TO:

Freedom Tax Collector 1188 Eagle Street POB 89 Sandusky, NY 14133

716-492-0961 ext 1

TO PAY IN PERSON

Sat 9:00AM - Noon

1188 Eagle St Mon 9:00AM-1PM Wed noon-3PM (Jan only) Thurs 12-3PM (Jan only) & 6-8 Fri 9:00AM-1PM

Edelweiss Farms, Inc. 10826 Osum Rd Freedom, NY 14065

SWIS S/B/L ADDRESS & LEGAL DESCRIPTION & CK DIGIT

14.002-2-33.5 044200 Address: Freedom Rd Town of: Freedom

Yorkshire/pioneer School:

NYS Tax & Finance School District Code:

32,300

100.00

32,300

105 - Vac farmland Parcel Acreage: 21.23

Account No. **Bank Code**

Estimated State Aid:

CNTY 21,300,484

TOWN 92,000

PROPERTY TAXPAYER'S BILL OF RIGHTS

The Total Assessed Value of this property is:

The Uniform Percentage of Value used to establish assessments in your municipality was: The assessor estimates the Full Market Value of this property as of July 1, 2015 was:

If you feel your assessment is too high, you have the right to seek a reduction in the future. For further information, please talk to your assessor or go to www.cattco.org/real_property. Please note that the period for filing complaints on the above assessment has passed.

Value Tax Purpose Full Value Estimate Value Exemption Exemption Tax Purpose Full Value Estimate Ag Dist 7,351 CO/TOWN/SCH 7,351

PROPERTY TAXI Taxing Purpose	E <u>S</u>	Total Tax Levy	% Change From <u>Prior Year</u>	Taxable Assessed Value or Units	Rates per \$1000 or per Unit	Tax Amount
County Tax - 2017		54,596,538	2.2	24,949.00	12.854959	320.72
Town Tax - 2017		486,474	0.5	24,949.00	4.152014	103.59
Arcade Fire	TOTAL	45,669	-13.8	32,300.00	.542396	17.52
If 65 or over, and this is your primary residence, you may be						

eligible for a Sr. Citizen exemption. You must apply by 3/1. For more information, call your assessor at 716/492-0961

MAY BE SUBJECT TO PAYMENT UNDER AG DIST LAW UNTIL 2020

Property description(s): 06/13/14 06 03

Penalty/Interest	<u>Amount</u>	Total Due
0.00	441.83	441.83
4.42	441.83	446.25
8.84	441.83	450.67
	0.00 4.42	0.00 441.83 4.42 441.83

TOTAL TAXES DUE

\$441.83

Apply For Third Party Notification By: 12/15/2017

CHECK BOX [] AND RETURN ENTIRE BILL FOR RECEIPT

Bill No. 000330 2017 TOWN & COUNTY TAXES 044200 14.002-2-33.5 RECEIVER'S STUB Town of: Freedom Pay By: 01/31/2017 **Bank Code** 0.00 441.83 441.83 School: Yorkshire/pioneer 02/28/2017 4.42 441.83 446.25 Property Address: Freedom Rd TOTAL TAXES DUE 03/31/2017 441.83 450.67 8.84 \$441.83

Edelweiss Farms, Inc. 10826 Osum Rd Freedom, NY 14065



* For Fiscal Year 01/01/2017 to 12/31/2017

* Warrant Date 01/01/2017

Bill No. Sequence No.

000331 339

1 of 1

Page No.

MAKE CHECKS PAYABLE TO:

Freedom Tax Collector 1188 Eagle Street POB 89 Sandusky, NY 14133

TO PAY IN PERSON

1188 Eagle St Mon 9:00AM-1PM Wed noon-3PM (Jan only) Thurs 12-3PM (Jan only) & 6-8

Fri 9:00AM-1PM Sat 9:00AM - Noon

716-492-0961 ext 1

Edelweiss Land LLC 250 Baird Rd

Farmersville Station, NY 14060

SWIS S/B/L ADDRESS & LEGAL DESCRIPTION & CK DIGIT

5.004-1-14.1 044200

Address: Brown School House Rd

Town of: Freedom

Yorkshire/pioneer School:

NYS Tax & Finance School District Code:

120 - Field crops Roll Sect. 1

Parcel Acreage: 64.89

Account No.

Bank Code

CNTY 21,300,484 **Estimated State Aid:**

77,900

100.00

77,900

TOWN 92,000

PROPERTY TAXPAYER'S BILL OF RIGHTS

The Total Assessed Value of this property is:

The Uniform Percentage of Value used to establish assessments in your municipality was:

The assessor estimates the Full Market Value of this property as of July 1, 2015 was:

If you feel your assessment is too high, you have the right to seek a reduction in the future. For further information, please talk to your assessor or go to www.cattco.org/real_property. Please note that the period for filing complaints

on the above assessment has passed.

Value Tax Purpose Full Value Estimate Value Exemption Exemption Tax Purpose Full Value Estimate Ag Dist 44,896 CO/TOWN/SCH 44,896

PROPERTY TAX Taxing Purpose	<u>KES</u>	Total Tax Levy	% Change From <u>Prior Year</u>	Taxable Assessed Value or Units	Rates per \$1000 or per Unit	Tax Amount	
County Tax - 2017	,	54,596,538	2.2	33,004.00	12.854959	424.27	
Town Tax - 2017		486,474	0.5	33,004.00	4.152014	137.03	
Arcade Fire	TOTAL	45,669	-13.8	77,900.00	.542396	42.25	
If 65 or over, and this is your primary residence, you may be							

eligible for a Sr. Citizen exemption. You must apply by 3/1. For more information, call your assessor at 716/492-0961

MAY BE SUBJECT TO PAYMENT UNDER AG DIST LAW UNTIL 2020

Property description(s): 16 06 04

Penalty/Interest	<u>Amount</u>	Total Due
0.00	603.55	603.55
6.04	603.55	609.59
12.07	603.55	615.62
	0.00 6.04	0.00 603.55 6.04 603.55

TOTAL TAXES DUE

\$603.55

Apply For Third Party Notification By: 12/15/2017

CHECK BOX [] AND RETURN ENTIRE BILL FOR RECEIPT

2017 TOWN & COUNTY TAXES RECEIVER'S STUB

0.00

Pay By: 01/31/2017 02/28/2017 03/31/2017 603.55 603.55 603.55

6.04

12.07

603.55 609.59 615.62

Bill No. 000331 044200 5.004-1-14.1

Bank Code

TOTAL TAXES DUE

\$603.55

Edelweiss Land LLC 250 Baird Rd

Town of:

School:

Property Address:

Farmersville Station.NY 14060

Freedom

Yorkshire/pioneer

Brown School House Rd



* For Fiscal Year 01/01/2017 to 12/31/2017

* Warrant Date 01/01/2017

Bill No. Sequence No. Page No.

000332

340 1 of 1

MAKE CHECKS PAYABLE TO:

Freedom Tax Collector 1188 Eagle Street POB 89 Sandusky, NY 14133

716-492-0961 ext 1

Ag Dist

TO PAY IN PERSON

1188 Eagle St Mon 9:00AM-1PM Wed noon-3PM (Jan only) Thurs 12-3PM (Jan only) & 6-8 Fri 9:00AM-1PM

Sat 9:00AM - Noon

Edelweiss Land LLC 250 Baird Rd

Farmersville Station, NY 14060

13,589 CO/TOWN/SCH

SWIS S/B/L ADDRESS & LEGAL DESCRIPTION & CK DIGIT

6.003-1-4.2 044200 Address: 11900 Rte 98 Town of: Freedom

School: Yorkshire/pioneer

NYS Tax & Finance School District Code:

120 - Field crops Roll Sect. 1

81.85

Parcel Acreage:

Account No.

Bank Code

CNTY 21,300,484 **Estimated State Aid:** 62,500

100.00

62,500

TOWN 92,000

PROPERTY TAXPAYER'S BILL OF RIGHTS

The Total Assessed Value of this property is:

The Uniform Percentage of Value used to establish assessments in your municipality was:

The assessor estimates the Full Market Value of this property as of July 1, 2015 was:

If you feel your assessment is too high, you have the right to seek a reduction in the future. For further information, please talk to your assessor or go to www.cattco.org/real_property. Please note that the period for filing complaints

13,589

on the above assessment has passed. Value Tax Purpose Full Value Estimate Value Exemption Exemption Tax Purpose Full Value Estimate

PROPERTY TAXE	E <u>S</u>		% Change From	Taxable Assessed Value or Units	Rates per \$1000		
Taxing Purpose		Total Tax Levy	Prior Year		or per Unit	Tax Amount	
County Tax - 2017		54,596,538	2.2	48,911.00	12.854959	628.75	
Town Tax - 2017		486,474	0.5	48,911.00	4.152014	203.08	
Arcade Fire	TOTAL	45,669	-13.8	62,500.00	.542396	33.90	
If 65 or over, and this is your primary residence, you may be							
eligible for a Sr. Citizen exemption. You must apply by 3/1.							

MAY BE SUBJECT TO PAYMENT UNDER AG DIST LAW UNTIL 2020

For more information, call your assessor at 716/492-0961

Property description(s): 08 06 04

PENALTY SCHEDULE	Penaity/Interest	<u>Amount</u>	Total Due
Due By: 01/31/2017	0.00	865.73	865.73
02/28/2017	8.66	865.73	874.39
03/31/2017	17.31	865.73	883.04

TOTAL TAXES DUE

\$865.73

Apply For Third Party Notification By: 12/15/2017

CHECK BOX [] AND RETURN ENTIRE BILL FOR RECEIPT

Bill No. 000332 2017 TOWN & COUNTY TAXES 044200 RECEIVER'S STUB 6.003-1-4.2 Town of: Freedom Pay By: 01/31/2017 **Bank Code** 0.00 865.73 865.73 School: Yorkshire/pioneer 02/28/2017 8.66 865.73 874.39 Property Address: 11900 Rte 98 TOTAL TAXES DUE 03/31/2017 865.73 883.04 17.31 \$865.73

Edelweiss Land LLC 250 Baird Rd



* For Fiscal Year 01/01/2017 to 12/31/2017

* Warrant Date 01/01/2017

Bill No. Sequence No.

000333

341

Page No. 1 of 1

MAKE CHECKS PAYABLE TO:

Freedom Tax Collector 1188 Eagle Street POB 89 Sandusky, NY 14133

716-492-0961 ext 1

TO PAY IN PERSON

1188 Eagle St Mon 9:00AM-1PM Wed noon-3PM (Jan only) Thurs 12-3PM (Jan only) & 6-8

Fri 9:00AM-1PM Sat 9:00AM - Noon

Edelweiss Land LLC

250 Baird Rd Farmersville Station, NY 14060

SWIS S/B/L ADDRESS & LEGAL DESCRIPTION & CK DIGIT

6.003-3-1.6 044200 Address: Bray Rd Town of: Freedom

School: Yorkshire/pioneer

NYS Tax & Finance School District Code:

105 - Vac farmland Roll Sect. 1

Parcel Acreage:

Account No.

Bank Code

Estimated State Aid: TOWN 92,000

82,300

100.00

CNTY 21,300,484

64.20

PROPERTY TAXPAYER'S BILL OF RIGHTS

The Total Assessed Value of this property is:

The Uniform Percentage of Value used to establish assessments in your municipality was: The assessor estimates the Full Market Value of this property as of July 1, 2015 was:

82,300 If you feel your assessment is too high, you have the right to seek a reduction in the future. For further information, please talk to your assessor or go to www.cattco.org/real_property. Please note that the period for filing complaints on the above assessment has passed.

Value Tax Purpose Full Value Estimate Value Exemption Exemption Tax Purpose Full Value Estimate Ag Dist 54,502 CO/TOWN/SCH 54,502

PROPERTY TAXI	ES		% Change From	Taxable Assessed Value or Units	Rates per \$1000		
Taxing Purpose		Total Tax Levy	Prior Year	Tunuse Tablessed Value of Chills	or per Unit	Tax Amount	
County Tax - 2017		54,596,538	2.2	27,798.00	12.854959	357.34	
Town Tax - 2017		486,474	0.5	27,798.00	4.152014	115.42	
Arcade Fire	TOTAL	45,669	-13.8	82,300.00	.542396	44.64	
If 65 or over, and this is your primary residence, you may be							
eligible for a Sr. Citizen exemption. You must apply by 3/1.							
For more information	For more information, call your assessor at 716/492-0961						

MAY BE SUBJECT TO PAYMENT UNDER AG DIST LAW UNTIL 2020

Property description(s): 40 06 03 L/p 944-502

PENALTY SCHEDULE		Penalty/Interest	<u>Amount</u>	Total Due
Due By: (01/31/2017	0.00	517.40	517.40
(02/28/2017	5.17	517.40	522.57
(03/31/2017	10.35	517.40	527.75
(02/28/2017	5.17	517.40	522.

TOTAL TAXES DUE

\$517.40

Apply For Third Party Notification By: 12/15/2017

CHECK BOX [] AND RETURN ENTIRE BILL FOR RECEIPT

Bill No. 2017 TOWN & COUNTY TAXES 000333 044200 RECEIVER'S STUB 6.003-3-1.6 Freedom Town of: Pay By: 01/31/2017 Bank Code 0.00 517.40 517.40 School: Yorkshire/pioneer 02/28/2017 5.17 517.40 522.57 Property Address: TOTAL TAXES DUE Bray Rd 03/31/2017 10.35 517.40 527.75 \$517.40

Edelweiss Land LLC 250 Baird Rd



* For Fiscal Year 01/01/2017 to 12/31/2017

* Warrant Date 01/01/2017

Bill No. Sequence No.

000334 342

1 of 1

Page No.

MAKE CHECKS PAYABLE TO:

Freedom Tax Collector 1188 Eagle Street POB 89 Sandusky, NY 14133

TO PAY IN PERSON

1188 Eagle St Mon 9:00AM-1PM Wed noon-3PM (Jan only) Thurs 12-3PM (Jan only) & 6-8 Fri 9:00AM-1PM

716-492-0961 ext 1

Sat 9:00AM - Noon

Edelweiss Land LLC 250 Baird Rd

Farmersville Station, NY 14060

SWIS S/B/L ADDRESS & LEGAL DESCRIPTION & CK DIGIT

6.003-3-3.1 044200

Address: 11880 Sparks Rd

Town of: Freedom

School: Yorkshire/pioneer

NYS Tax & Finance School District Code:

312 - Vac w/imprv Roll Sect. 1

Parcel Acreage: 144.12

Account No.

Bank Code

CNTY 21,300,484 **Estimated State Aid:**

173,000

100.00

173,000

TOWN 92,000

PROPERTY TAXPAYER'S BILL OF RIGHTS

The Total Assessed Value of this property is:

The Uniform Percentage of Value used to establish assessments in your municipality was:

The assessor estimates the Full Market Value of this property as of July 1, 2015 was: If you feel your assessment is too high, you have the right to seek a reduction in the future. For further information,

please talk to your assessor or go to www.cattco.org/real_property. Please note that the period for filing complaints on the above assessment has passed.

Value Tax Purpose Full Value Estimate Value Exemption Exemption Tax Purpose Full Value Estimate Ag Dist 74,986 CO/TOWN/SCH 74,986

PROPERTY TAXES Taxing Purpose	<u>3</u>	Total Tax Levy	% Change From <u>Prior Year</u>	Taxable Assessed Value or Units	Rates per \$1000 or per Unit	Tax Amount	
County Tax - 2017		54,596,538	2.2	98,014.00	12.854959	1,259.97	
Town Tax - 2017		486,474	0.5	98,014.00	4.152014	406.96	
Arcade Fire	TOTAL	45,669	-13.8	173,000.00	.542396	93.83	
If 65 or over, and this is your primary residence, you may be							
eligible for a Sr. Citizen exemption. You must apply by 3/1.							

MAY BE SUBJECT TO PAYMENT UNDER AG DIST LAW UNTIL 2020

For more information, call your assessor at 716/492-0961

Property description(s): 40 06 03

Penaity/Interest	Amount	<u> 1 otai Due</u>
0.00	1,760.76	1,760.76
17.61	1,760.76	1,778.37
35.22	1,760.76	1,795.98
	0.00 17.61	0.00 1,760.76 17.61 1,760.76

TOTAL TAXES DUE

\$1,760.76

Apply For Third Party Notification By: 12/15/2017

11880 Sparks Rd

CHECK BOX [] AND RETURN ENTIRE BILL FOR RECEIPT

2017 TOWN & COUNTY TAXES RECEIVER'S STUB Freedom Yorkshire/pioneer

Pay By: 01/31/2017 0.00 1.760.76

1,760.76 02/28/2017 17.61 1,760.76 1,778.37 03/31/2017 35.22 1,760.76 1,795.98

Bill No. 000334 044200 6.003-3-3.1 **Bank Code**

TOTAL TAXES DUE

\$1,760.76

Edelweiss Land LLC 250 Baird Rd

Town of:

School:

Property Address:



* For Fiscal Year 01/01/2017 to 12/31/2017

Bill No. Sequence No.

000335 343

1 of 1

Page No.

MAKE CHECKS PAYABLE TO:

* Warrant Date 01/01/2017

Freedom Tax Collector 1188 Eagle Street POB 89 Sandusky, NY 14133

716-492-0961 ext 1

TO PAY IN PERSON

1188 Eagle St Mon 9:00AM-1PM Wed noon-3PM (Jan only) Thurs 12-3PM (Jan only) & 6-8

Fri 9:00AM-1PM Sat 9:00AM - Noon

Edelweiss Land LLC 250 Baird Rd

Farmersville Station, NY 14060

SWIS S/B/L ADDRESS & LEGAL DESCRIPTION & CK DIGIT

6.003-3-4.2 044200

Address: Sparks Rd (Off)

Town of: Freedom

School: Yorkshire/pioneer

NYS Tax & Finance School District Code:

43,600

100.00

43,600

322 - Rural vac>10 Roll Sect. 1

Parcel Acreage:

40.05

Account No.

Bank Code

Estimated State Aid:

CNTY 21,300,484

TOWN 92,000

PROPERTY TAXPAYER'S BILL OF RIGHTS

The Total Assessed Value of this property is:

The Uniform Percentage of Value used to establish assessments in your municipality was:

The assessor estimates the Full Market Value of this property as of July 1, 2015 was:

If you feel your assessment is too high, you have the right to seek a reduction in the future. For further information, please talk to your assessor or go to www.cattco.org/real_property. Please note that the period for filing complaints on the above assessment has passed.

Exemption	Value <u>Tax Purpose</u>	Full Value Estimate	Exemption	Value	Tax Purpose	Full Value Estimate
Ag Dist	24,403 CO/TOWN/SCH	24,403				

PROPERTY TAXE	E <u>S</u>		% Change From	Taxable Assessed Value or Units	Rates per \$1000		
Taxing Purpose		Total Tax Levy	Prior Year	Tunuse Tablessed Value of Chills	or per Unit	Tax Amount	
County Tax - 2017		54,596,538	2.2	19,197.00	12.854959	246.78	
Town Tax - 2017		486,474	0.5	19,197.00	4.152014	79.71	
Arcade Fire	TOTAL	45,669	-13.8	43,600.00	.542396	23.65	
If 65 or over, and this is your primary residence, you may be							
eligible for a Sr. Citizen exemption. You must apply by 3/1.							
For more informatio	For more information, call your assessor at 716/492-0961						

MAY BE SUBJECT TO PAYMENT UNDER AG DIST LAW UNTIL 2020

Property description(s): 39/40 06 03

Penalty/Interest	<u>Amount</u>	Total Due
0.00	350.14	350.14
3.50	350.14	353.64
7.00	350.14	357.14
	0.00 3.50	0.00 350.14 3.50 350.14

TOTAL TAXES DUE

\$350.14

Apply For Third Party Notification By: 12/15/2017

CHECK BOX [] AND RETURN ENTIRE BILL FOR RECEIPT

Bill No. 000335 2017 TOWN & COUNTY TAXES 044200 RECEIVER'S STUB 6.003-3-4.2 Freedom Town of: Pay By: 01/31/2017 **Bank Code** 0.00 350.14 350.14 School: Yorkshire/pioneer 02/28/2017 3.50 350.14 353.64 Property Address: Sparks Rd (Off) TOTAL TAXES DUE 350.14 03/31/2017 7.00 357.14 \$350.14

Edelweiss Land LLC 250 Baird Rd



* For Fiscal Year 01/01/2017 to 12/31/2017

* Warrant Date 01/01/2017

Bill No. Sequence No.

000336

344

Page No. 1 of 1

MAKE CHECKS PAYABLE TO:

Freedom Tax Collector 1188 Eagle Street POB 89 Sandusky, NY 14133

716-492-0961 ext 1

TO PAY IN PERSON

Sat 9:00AM - Noon

1188 Eagle St Mon 9:00AM-1PM Wed noon-3PM (Jan only) Thurs 12-3PM (Jan only) & 6-8 Fri 9:00AM-1PM

Edelweiss Land LLC

250 Baird Rd

Farmersville Station, NY 14060

SWIS S/B/L ADDRESS & LEGAL DESCRIPTION & CK DIGIT

6.003-3-5 044200

Address: 11560 Mutton Hollow Rd

Town of: Freedom

School: Yorkshire/pioneer

NYS Tax & Finance School District Code:

144,300

120 - Field crops Roll Sect. 1

Parcel Acreage: 143.74

Account No.

Estimated State Aid:

Bank Code

CNTY 21,300,484

TOWN 92,000

PROPERTY TAXPAYER'S BILL OF RIGHTS

The Total Assessed Value of this property is:

The Uniform Percentage of Value used to establish assessments in your municipality was:

100.00 The assessor estimates the Full Market Value of this property as of July 1, 2015 was: 144,300

If you feel your assessment is too high, you have the right to seek a reduction in the future. For further information, please talk to your assessor or go to www.cattco.org/real_property. Please note that the period for filing complaints on the above assessment has passed.

Exemption	<u>Value</u> <u>Tax Purpose</u>	Full Value Estimate	<u>Exemption</u>	Value	Tax Purpose	Full Value Estimate
Ag Dist	66,965 CO/TOWN/SCH	66,965				

PROPERTY TAXES <u>Taxing Purpose</u>	Total Tax Levy	% Change From <u>Prior Year</u>	Taxable Assessed Value or Units	Rates per \$1000 or per Unit	Tax Amount	
County Tax - 2017	54,596,538	2.2	77,335.00	12.854959	994.14	
Town Tax - 2017	486,474	0.5	77,335.00	4.152014	321.10	
Arcade Fire TOT	AL 45,669	-13.8	144,300.00	.542396	78.27	
If 65 or over, and this is your primary residence, you may be						
eligible for a Sr. Citizen exemption. You must apply by 3/1.						

MAY BE SUBJECT TO PAYMENT UNDER AG DIST LAW UNTIL 2020

For more information, call your assessor at 716/492-0961

Property description(s): 39 06 03

PENALTY S	CHEDULE	Penaity/Interest	<u>Amount</u>	Total Due
Due By: 01/	31/2017	0.00	1,393.51	1,393.51
02/	28/2017	13.94	1,393.51	1,407.45
03/	31/2017	27.87	1,393.51	1,421.38

TOTAL TAXES DUE

\$1,393.51

\$1,393.51

Apply For Third Party Notification By: 12/15/2017

CHECK BOX [] AND RETURN ENTIRE BILL FOR RECEIPT

Bill No. 000336 2017 TOWN & COUNTY TAXES RECEIVER'S STUB 044200 6.003-3-5 Town of: Freedom Pay By: 01/31/2017 **Bank Code** 0.00 1.393.51 1,393.51 School: Yorkshire/pioneer 02/28/2017 13.94 1,393.51 1,407.45 Property Address: 11560 Mutton Hollow Rd TOTAL TAXES DUE 03/31/2017 27.87 1,393.51 1,421.38

Edelweiss Land LLC 250 Baird Rd



* For Fiscal Year 01/01/2017 to 12/31/2017

* Warrant Date 01/01/2017

Bill No. Sequence No.

000337 345

Page No.

345 1 of 1

MAKE CHECKS PAYABLE TO:

Freedom Tax Collector 1188 Eagle Street POB 89 Sandusky, NY 14133

716-492-0961 ext 1

TO PAY IN PERSON

Sat 9:00AM - Noon

1188 Eagle St Mon 9:00AM-1PM Wed noon-3PM (Jan only) Thurs 12-3PM (Jan only) & 6-8 Fri 9:00AM-1PM

Edelweiss Land LLC 250 Baird Road

Farmersville Station, NY 14060

SWIS S/B/L ADDRESS & LEGAL DESCRIPTION & CK DIGIT

044200 6.003-5-17.2 Address: Eagle St **Town of:** Freedom

School: Yorkshire/pioneer

NYS Tax & Finance School District Code:

120 - Field crops Roll Sect. 1 Parcel Acreage: 118.90

Account No. 0997

Bank Code

Estimated State Aid:

CNTY 21,300,484

TOWN 92,000

PROPERTY TAXPAYER'S BILL OF RIGHTS
The Total Assessed Value of this property is:

The Total Assessed Value of this property is:

139,500
The Uniform Percentage of Value used to establish assessments in your municipality was:

100.00
The assessor estimates the Full Market Value of this property as of July 1, 2015 was:

139,500

If you feel your assessment is too high, you have the right to seek a reduction in the future. For further information, please talk to your assessor or go to www.cattco.org/real_property. Please note that the period for filing complaints

on the above assessment has passed.

 Exemption
 Value
 Tax Purpose
 Full Value Estimate
 Exemption
 Value
 Tax Purpose
 Full Value Estimate

 Ag Dist
 46,277
 CO/TOWN/SCH
 46,277

PROPERTY TAXES Taxing Purpose	<u>S</u>	Total Tax Levy	% Change From <u>Prior Year</u>	Taxable Assessed Value or Units	Rates per \$1000 or per Unit	Tax Amount
County Tax - 2017		54,596,538	2.2	93,223.00	12.854959	1,198.38
Town Tax - 2017		486,474	0.5	93,223.00	4.152014	387.06
Arcade Fire	TOTAL	45,669	-13.8	139,500.00	.542396	75.66
If 65 or over, and this is your primary residence, you may be						

MAY BE SUBJECT TO PAYMENT UNDER AG DIST LAW UNTIL 2020

eligible for a Sr. Citizen exemption. You must apply by 3/1. For more information, call your assessor at 716/492-0961

Property description(s): 31 06 03

PENALTY SCHEDULE	Penalty/Interest	Amount	Total Due	TOTAL TAVECDIE
Due By: 01/31/2017	0.00	1,661.10	1,661.10	TOTAL TAXES DUE
02/28/2017	16.61	1,661.10	1,677.71	
03/31/2017	33.22	1,661.10	1,694.32	

\$1,661.10

Apply For Third Party Notification By: 12/15/2017

Taxes paid by _____CA CH

CHECK BOX [] AND RETURN ENTIRE BILL FOR RECEIPT

Bill No. 000337 2017 TOWN & COUNTY TAXES 044200 6.003-5-17.2 RECEIVER'S STUB Freedom Town of: Pay By: 01/31/2017 **Bank Code** 0.00 1.661.10 1.661.10 School: Yorkshire/pioneer 02/28/2017 16.61 1,661.10 1,677.71 Property Address: TOTAL TAXES DUE Eagle St 03/31/2017 1,661.10 1,694.32 33.22 \$1,661.10

Edelweiss Land LLC 250 Baird Road



* For Fiscal Year 01/01/2017 to 12/31/2017

* Warrant Date 01/01/2017

Bill No. Sequence No.

000338 346

Page No. 1 of 1

MAKE CHECKS PAYABLE TO:

TO PAY IN PERSON

Sat 9:00AM - Noon

Freedom Tax Collector 1188 Eagle Street POB 89 Sandusky, NY 14133

716-492-0961 ext 1

1188 Eagle St Mon 9:00AM-1PM Wed noon-3PM (Jan only) Thurs 12-3PM (Jan only) & 6-8 Fri 9:00AM-1PM

Edelweiss Land LLC

250 Baird Rd Farmersville Station, NY 14060 SWIS S/B/L ADDRESS & LEGAL DESCRIPTION & CK DIGIT

14.001-3-13 044200 Address: 11139 Rte 98 Town of: Freedom

School: Yorkshire/pioneer

NYS Tax & Finance School District Code: 314 - Rural vac<10 Roll Sect. 1

7,900

7,900

100.00

Parcel Dimensions: 268.00 X 140.00

Account No.

Bank Code

Estimated State Aid:

CNTY 21,300,484

TOWN 92,000

PROPERTY TAXPAYER'S BILL OF RIGHTS

The Total Assessed Value of this property is:

For more information, call your assessor at 716/492-0961

The Uniform Percentage of Value used to establish assessments in your municipality was: The assessor estimates the Full Market Value of this property as of July 1, 2015 was:

If you feel your assessment is too high, you have the right to seek a reduction in the future. For further information, please talk to your assessor or go to www.cattco.org/real_property. Please note that the period for filing complaints on the above assessment has passed.

Value Tax Purpose Full Value Estimate Value Exemption Exemption Tax Purpose Full Value Estimate

PROPERTY TAXES			% Change From	Taxable Assessed Value or Units	Rates per \$1000	
Taxing Purpose		Total Tax Levy	Prior Year		or per Unit	Tax Amount
County Tax - 2017		54,596,538	2.2	7,900.00	12.854959	101.55
Town Tax - 2017		486,474	0.5	7,900.00	4.152014	32.80
Arcade Fire	TOTAL	45,669	-13.8	7,900.00	.542396	4.28
If 65 or over, and this is your primary residence, you may be						
eligible for a Sr. Citizen exemption. You must apply by 3/1.						

Property description(s): 29 06 03

PENALTY SCH	EDULE <u>Penaity</u>	<u>/Interest</u>	<u>Amount</u>	Total Due
Due By: 01/31/20)17	0.00	138.63	138.63
02/28/20)17	1.39	138.63	140.02
03/31/20)17	2.77	138.63	141.40

TOTAL TAXES DUE

\$138.63

Apply For Third Party Notification By: 12/15/2017

CHECK BOX [] AND RETURN ENTIRE BILL FOR RECEIPT

Bill No. 2017 TOWN & COUNTY TAXES 000338 044200 14.001-3-13 RECEIVER'S STUB Freedom Town of: Pay By: 01/31/2017 Bank Code 0.00 138.63 138.63 School: Yorkshire/pioneer 02/28/2017 1.39 138.63 140.02 Property Address: 11139 Rte 98 TOTAL TAXES DUE 03/31/2017 2.77 138.63 141.40 \$138.63

Edelweiss Land LLC 250 Baird Rd



* For Fiscal Year 01/01/2017 to 12/31/2017

* Warrant Date 01/01/2017

Bill No. Sequence No.

000339

347 Page No. 1 of 1

Freedom Tax Collector

Sandusky, NY 14133

716-492-0961 ext 1

1188 Eagle Street POB 89

MAKE CHECKS PAYABLE TO:

TO PAY IN PERSON

1188 Eagle St Mon 9:00AM-1PM Wed noon-3PM (Jan only) Thurs 12-3PM (Jan only) & 6-8

Fri 9:00AM-1PM Sat 9:00AM - Noon

Edelweiss Land LLC 250 Baird Rd

Farmersville Station, NY 14060

SWIS S/B/L ADDRESS & LEGAL DESCRIPTION & CK DIGIT

14.001-3-20 044200 Address: Galen Hill Rd Town of: Freedom

School: Yorkshire/pioneer

NYS Tax & Finance School District Code:

45,300

100.00

45,300

105 - Vac farmland Roll Sect. 1 30.00

Parcel Acreage: Account No.

Bank Code

Estimated State Aid:

CNTY 21,300,484

TOWN 92,000

PROPERTY TAXPAYER'S BILL OF RIGHTS

The Total Assessed Value of this property is:

The Uniform Percentage of Value used to establish assessments in your municipality was: The assessor estimates the Full Market Value of this property as of July 1, 2015 was:

If you feel your assessment is too high, you have the right to seek a reduction in the future. For further information, please talk to your assessor or go to www.cattco.org/real_property. Please note that the period for filing complaints on the above assessment has passed.

Value Tax Purpose Full Value Estimate Value Exemption Exemption Tax Purpose Full Value Estimate Ag Dist 18,249 CO/TOWN/SCH 18,249

PROPERTY TAXES	<u>S</u>		% Change From	Taxable Assessed Value or Units	Rates per \$1000	
Taxing Purpose		Total Tax Levy	Prior Year		or per Unit	Tax Amount
County Tax - 2017		54,596,538	2.2	27,051.00	12.854959	347.74
Town Tax - 2017		486,474	0.5	27,051.00	4.152014	112.32
Famersville Fire	TOTAL	18,920	-6.8	45,300.00	.922197	41.78
If 65 or over, and this is your primary residence, you may be						
eligible for a Sr. Citiz	en exemption.	You must apply by 3/1.				

MAY BE SUBJECT TO PAYMENT UNDER AG DIST LAW UNTIL 2020

For more information, call your assessor at 716/492-0961

Property description(s): 29 06 03

Penalty/Interest	<u>Amount</u>	Total Due
0.00	501.84	501.84
5.02	501.84	506.86
10.04	501.84	511.88
	0.00 5.02	0.00 501.84 5.02 501.84

TOTAL TAXES DUE

\$501.84

Apply For Third Party Notification By: 12/15/2017

CHECK BOX [] AND RETURN ENTIRE BILL FOR RECEIPT

Bill No. 000339 2017 TOWN & COUNTY TAXES 044200 14.001-3-20 RECEIVER'S STUB Freedom Town of: Pay By: 01/31/2017 **Bank Code** 0.00 501.84 501.84 School: Yorkshire/pioneer 02/28/2017 5.02 501.84 506.86 Property Address: Galen Hill Rd TOTAL TAXES DUE 03/31/2017 10.04 501.84 511.88 \$501.84

Edelweiss Land LLC 250 Baird Rd



* For Fiscal Year 01/01/2017 to 12/31/2017

* Warrant Date 01/01/2017

Bill No. Sequence No.

000340 348

Page No.

1 of 1

MAKE CHECKS PAYABLE TO:

Freedom Tax Collector 1188 Eagle Street POB 89 Sandusky, NY 14133

716-492-0961 ext 1

TO PAY IN PERSON

1188 Eagle St Mon 9:00AM-1PM Wed noon-3PM (Jan only) Thurs 12-3PM (Jan only) & 6-8

Fri 9:00AM-1PM Sat 9:00AM - Noon

Edelweiss Land LLC

250 Baird Rd

Farmersville Station, NY 14060

SWIS S/B/L ADDRESS & LEGAL DESCRIPTION & CK DIGIT

044200 14.002-1-1

Address: 11417 Hughes Rd

Town of: Freedom

School: Yorkshire/pioneer

NYS Tax & Finance School District Code:

216,800

112 - Dairy farm Roll Sect. 1

192.25

Parcel Acreage:

Account No.

Bank Code

Estimated State Aid:

CNTY 21,300,484

TOWN 92,000

PROPERTY TAXPAYER'S BILL OF RIGHTS

The Total Assessed Value of this property is:

The Uniform Percentage of Value used to establish assessments in your municipality was: The assessor estimates the Full Market Value of this property as of July 1, 2015 was:

100.00 216,800

If you feel your assessment is too high, you have the right to seek a reduction in the future. For further information, please talk to your assessor or go to www.cattco.org/real_property. Please note that the period for filing complaints

on the above assessment has passed.

Exemption	<u>Value Tax Purpose</u> <u>Full Value Estimate</u>	<u>Exemption</u>	Value Tax Purpose	Full Value Estimate
Vet C/t	648 COUNTY/TOWN 648	Ag Dist	63,221 CO/TOWN/SCH	63,221
Aged C/t	76,466 COUNTY 76,466	Aged C/t	76,466 TOWN	76,466

PROPERTY TAXI Taxing Purpose	<u>ES</u>	Total Tax Levy	% Change From <u>Prior Year</u>	Taxable Assessed Value or Units	Rates per \$1000 or per Unit	Tax Amount
County Tax - 2017		54,596,538	2.2	76,465.00	12.854959	982.95
Town Tax - 2017		486,474	0.5	76,465.00	4.152014	317.48
Arcade Fire	TOTAL	45,669	-13.8	216,800.00	.542396	117.59
If 65 or over, and this is your primary residence, you may be						
eligible for a Sr. Citizen exemption. You must apply by 3/1.						

MAY BE SUBJECT TO PAYMENT UNDER AG DIST LAW UNTIL 2020

Property description(s): 22 06 03 Life Use

For more information, call your assessor at 716/492-0961

Penalty/Interest	<u>Amount</u>	<u> 1 otai Due</u>
0.00	1,418.02	1,418.02
14.18	1,418.02	1,432.20
28.36	1,418.02	1,446.38
	0.00 14.18	0.00 1,418.02 14.18 1,418.02

TOTAL TAXES DUE

\$1,418.02

Apply For Third Party Notification By: 12/15/2017

CHECK BOX [] AND RETURN ENTIRE BILL FOR RECEIPT

Bill No. 000340 2017 TOWN & COUNTY TAXES 044200 RECEIVER'S STUB 14.002-1-1 Freedom Town of: Pay By: 01/31/2017 **Bank Code** 0.00 1,418.02 1.418.02 School: Yorkshire/pioneer 02/28/2017 14.18 1,418.02 1,432.20 TOTAL TAXES DUE Property Address: 11417 Hughes Rd 03/31/2017 28.36 1,418.02 1,446.38 \$1,418.02

Edelweiss Land LLC 250 Baird Rd



* For Fiscal Year 01/01/2017 to 12/31/2017

* Warrant Date 01/01/2017

Bill No. Sequence No. Page No.

000341 349

1 of 1

MAKE CHECKS PAYABLE TO:

Freedom Tax Collector 1188 Eagle Street POB 89 Sandusky, NY 14133

TO PAY IN PERSON

Sat 9:00AM - Noon

1188 Eagle St Mon 9:00AM-1PM Wed noon-3PM (Jan only) Thurs 12-3PM (Jan only) & 6-8 Fri 9:00AM-1PM

716-492-0961 ext 1

Edelweiss Land LLC 250 Baird Rd

Farmersville Station, NY 14060

SWIS S/B/L ADDRESS & LEGAL DESCRIPTION & CK DIGIT

14.002-1-7.6 044200 Address: Freedom Rd Town of: Freedom

Yorkshire/pioneer School:

NYS Tax & Finance School District Code:

1.900

1.900

100.00

314 - Rural vac<10 Roll Sect. 1 Parcel Acreage: 4.80

Account No.

Bank Code

Estimated State Aid:

CNTY 21,300,484

TOWN 92,000

PROPERTY TAXPAYER'S BILL OF RIGHTS

The Total Assessed Value of this property is:

The Uniform Percentage of Value used to establish assessments in your municipality was: The assessor estimates the Full Market Value of this property as of July 1, 2015 was:

If you feel your assessment is too high, you have the right to seek a reduction in the future. For further information, please talk to your assessor or go to www.cattco.org/real_property. Please note that the period for filing complaints

on the above assessment has passed.

For more information, call your assessor at 716/492-0961

Value Tax Purpose Full Value Estimate Value Exemption Exemption Tax Purpose Full Value Estimate Ag Dist CO/TOWN/SCH

PROPERTY TAXI Taxing Purpose	<u>ES</u>	Total Tax Levy	% Change From <u>Prior Year</u>	Taxable Assessed Value or Units	Rates per \$1000 or per Unit	Tax Amount		
County Tax - 2017		54,596,538	2.2	1,900.00	12.854959	24.42		
Town Tax - 2017		486,474	0.5	1,900.00	4.152014	7.89		
Arcade Fire	TOTAL	45,669	-13.8	1,900.00	.542396	1.03		
If 65 or over, and this is your primary residence, you may be								
eligible for a Sr. Citi	eligible for a Sr. Citizen exemption. You must apply by 3/1.							

MAY BE SUBJECT TO PAYMENT UNDER AG DIST LAW UNTIL 2020

Property description(s): 13 06 03

PENALTY SCHEDULE	Penaity/Interest	Amount	Total Due	T
Due By: 01/31/2017	0.00	33.34	33.34	TO
02/28/2017	0.33	33.34	33.67	
03/31/2017	0.67	33.34	34.01	

OTAL TAXES DUE

\$33.34

Apply For Third Party Notification By: 12/15/2017

CHECK BOX [] AND RETURN ENTIRE BILL FOR RECEIPT

Bill No. 000341 2017 TOWN & COUNTY TAXES 044200 14.002-1-7.6 RECEIVER'S STUB Town of: Freedom Pay By: 01/31/2017 Bank Code 0.00 33.34 33.34 School: Yorkshire/pioneer 02/28/2017 0.33 33.34 33.67 Property Address: Freedom Rd TOTAL TAXES DUE 03/31/2017 33.34 34.01 0.67 \$33.34

Edelweiss Land LLC 250 Baird Rd



* For Fiscal Year 01/01/2017 to 12/31/2017

* Warrant Date 01/01/2017

Bill No. Sequence No.

000342

Page No.

350 1 of 1

MAKE CHECKS PAYABLE TO:

Freedom Tax Collector 1188 Eagle Street POB 89 Sandusky, NY 14133

716-492-0961 ext 1

TO PAY IN PERSON

1188 Eagle St Mon 9:00AM-1PM Wed noon-3PM (Jan only) Thurs 12-3PM (Jan only) & 6-8 Fri 9:00AM-1PM

Sat 9:00AM - Noon

Edelweiss Land LLC 250 Baird Rd

Farmersville Station, NY 14060

SWIS S/B/L ADDRESS & LEGAL DESCRIPTION & CK DIGIT

14.002-1-11.2 044200 Address: Freedom Rd Town of: Freedom

Yorkshire/pioneer School:

NYS Tax & Finance School District Code:

105 - Vac farmland Roll Sect. 1

Parcel Acreage: 127.25

Account No.

Bank Code

CNTY 21,300,484 **Estimated State Aid:**

159,500

100.00

159,500

TOWN 92,000

PROPERTY TAXPAYER'S BILL OF RIGHTS

The Total Assessed Value of this property is:

The Uniform Percentage of Value used to establish assessments in your municipality was: The assessor estimates the Full Market Value of this property as of July 1, 2015 was:

If you feel your assessment is too high, you have the right to seek a reduction in the future. For further information, please talk to your assessor or go to www.cattco.org/real_property. Please note that the period for filing complaints on the above assessment has passed.

Value Tax Purpose Full Value Estimate Value Exemption Exemption Tax Purpose Full Value Estimate Ag Dist 37,066 CO/TOWN/SCH 37,066

PROPERTY TAXE Taxing Purpose	<u>ES</u>	Total Tax Levy	% Change From <u>Prior Year</u>	Taxable Assessed Value or Units	Rates per \$1000 or per Unit	Tax Amount
County Tax - 2017		54,596,538	2.2	122,434.00	12.854959	1,573.88
Town Tax - 2017		486,474	0.5	122,434.00	4.152014	508.35
Arcade Fire	TOTAL	45,669	-13.8	159,500.00	.542396	86.51
If 65 or over, and this is your primary residence, you may be						

eligible for a Sr. Citizen exemption. You must apply by 3/1. For more information, call your assessor at 716/492-0961

MAY BE SUBJECT TO PAYMENT UNDER AG DIST LAW UNTIL 2020

Property description(s): 21 06 03

PENALTY SCHEDULE	Penalty/Interest	<u>Amount</u>	Total Due	TOTA
Due By: 01/31/2017	0.00	2,168.74	2,168.74	TOTA
02/28/2017	21.69	2,168.74	2,190.43	
03/31/2017	43.37	2,168.74	2,212.11	

AL TAXES DUE

\$2,168.74

Apply For Third Party Notification By: 12/15/2017

CHECK BOX [] AND RETURN ENTIRE BILL FOR RECEIPT

Bill No. 000342 2017 TOWN & COUNTY TAXES 044200 14.002-1-11.2 RECEIVER'S STUB Town of: Freedom Pay By: 01/31/2017 **Bank Code** 0.00 2.168.74 2.168.74 School: Yorkshire/pioneer 02/28/2017 21.69 2,168.74 2,190.43 Property Address: Freedom Rd TOTAL TAXES DUE 03/31/2017 2,168.74 2,212.11 43.37 \$2,168.74

Edelweiss Land LLC 250 Baird Rd



* For Fiscal Year 01/01/2017 to 12/31/2017

* Warrant Date 01/01/2017

Bill No. Sequence No.

000343

Page No.

MAKE CHECKS PAYABLE TO:

Freedom Tax Collector 1188 Eagle Street POB 89 Sandusky, NY 14133

716-492-0961 ext 1

TO PAY IN PERSON

Sat 9:00AM - Noon

1188 Eagle St Mon 9:00AM-1PM Wed noon-3PM (Jan only) Thurs 12-3PM (Jan only) & 6-8 Fri 9:00AM-1PM

Edelweiss Land LLC 250 Baird Rd

Farmersville Station, NY 14060

SWIS S/B/L ADDRESS & LEGAL DESCRIPTION & CK DIGIT

14.002-1-11.3 044200 Address: 740 Freedom Rd Town of: Freedom

Yorkshire/pioneer School:

NYS Tax & Finance School District Code:

22,400

100.00

22,400

105 - Vac farmland Roll Sect. 1

13.00

Parcel Acreage:

Account No.

Bank Code

CNTY 21,300,484 **Estimated State Aid:**

TOWN 92,000

PROPERTY TAXPAYER'S BILL OF RIGHTS

The Total Assessed Value of this property is:

The Uniform Percentage of Value used to establish assessments in your municipality was:

The assessor estimates the Full Market Value of this property as of July 1, 2015 was:

If you feel your assessment is too high, you have the right to seek a reduction in the future. For further information, please talk to your assessor or go to www.cattco.org/real_property. Please note that the period for filing complaints on the above assessment has passed.

For more information, call your assessor at 716/492-0961

Value Tax Purpose Full Value Estimate Value Exemption Exemption Tax Purpose Full Value Estimate Ag Dist 12,186 CO/TOWN/SCH 12,186

PROPERTY TAX Taxing Purpose		Total Tax Levy	% Change From <u>Prior Year</u>	Taxable Assessed Value or Units	Rates per \$1000 or per Unit	Tax Amount
County Tax - 2017	7	54,596,538	2.2	10,214.00	12.854959	131.30
Town Tax - 2017		486,474	0.5	10,214.00	4.152014	42.41
Arcade Fire	TOTAL	45,669	-13.8	22,400.00	.542396	12.15
If 65 or over, and	this is your prima	ry residence, you may be				
eligible for a Sr. C	itizen exemption	. You must apply by 3/1.				

MAY BE SUBJECT TO PAYMENT UNDER AG DIST LAW UNTIL 2020

Property description(s): 21 06 03

Penalty/Interest	<u>Amount</u>	Total Due
0.00	185.86	185.86
1.86	185.86	187.72
3.72	185.86	189.58
	0.00 1.86	0.00 185.86 1.86 185.86

TOTAL TAXES DUE

\$185.86

Apply For Third Party Notification By: 12/15/2017

CHECK BOX [] AND RETURN ENTIRE BILL FOR RECEIPT

Bill No. 2017 TOWN & COUNTY TAXES 000343 044200 14.002-1-11.3 RECEIVER'S STUB Freedom Town of: Pay By: 01/31/2017 Bank Code 0.00 185.86 185.86 School: Yorkshire/pioneer 02/28/2017 1.86 185.86 187.72 Property Address: 740 Freedom Rd TOTAL TAXES DUE 03/31/2017 185.86 189.58 3.72 \$185.86

Edelweiss Land LLC 250 Baird Rd



* For Fiscal Year 01/01/2017 to 12/31/2017

* Warrant Date 01/01/2017

Bill No. Sequence No.

000344

352

Page No. 1 of 1

MAKE CHECKS PAYABLE TO:

Freedom Tax Collector 1188 Eagle Street POB 89 Sandusky, NY 14133

TO PAY IN PERSON

1188 Eagle St Mon 9:00AM-1PM Wed noon-3PM (Jan only) Thurs 12-3PM (Jan only) & 6-8

Fri 9:00AM-1PM

716-492-0961 ext 1 Sat 9:00AM - Noon

> **Edelweiss Land LLC** 250 Baird Rd

Farmersville Station, NY 14060

SWIS S/B/L ADDRESS & LEGAL DESCRIPTION & CK DIGIT

14.002-1-16.1 044200 Address: 11064 Rte 98 Town of: Freedom

School: Yorkshire/pioneer **NYS Tax & Finance School District Code:**

312 - Vac w/imprv Roll Sect. 1

Parcel Acreage: 163.85

Account No.

Bank Code

CNTY 21,300,484 **Estimated State Aid:**

173,900

100.00

173,900

TOWN 92,000

PROPERTY TAXPAYER'S BILL OF RIGHTS

The Total Assessed Value of this property is:

The Uniform Percentage of Value used to establish assessments in your municipality was: The assessor estimates the Full Market Value of this property as of July 1, 2015 was:

If you feel your assessment is too high, you have the right to seek a reduction in the future. For further information, please talk to your assessor or go to www.cattco.org/real_property. Please note that the period for filing complaints

on the above assessment has passed.

Exemption	<u>Value</u> <u>Tax Purpose</u>	Full Value Estimate	<u>Exemption</u>	Value	Tax Purpose	Full Value Estimate
Ag Dist	42,200 CO/TOWN/SCH	I 42,200				

PROPERTY TAXE	<u> S</u>		% Change From	Taxable Assessed Value or Units	Rates per \$1000	
Taxing Purpose		Total Tax Levy	Prior Year		or per Unit	Tax Amount
County Tax - 2017		54,596,538	2.2	131,700.00	12.854959	1,693.00
Town Tax - 2017		486,474	0.5	131,700.00	4.152014	546.82
Arcade Fire	TOTAL	45,669	-13.8	173,900.00	.542396	94.32
If 65 or over, and this is your primary residence, you may be						
eligible for a Sr. Citizen exemption. You must apply by 3/1.						
For more information	n, call your asse	essor at 716/492-0961				

MAY BE SUBJECT TO PAYMENT UNDER AG DIST LAW UNTIL 2020

Property description(s): 21 06 03

Penalty/Interest	<u>Amount</u>	Total Due
0.00	2,334.14	2,334.14
23.34	2,334.14	2,357.48
46.68	2,334.14	2,380.82
	0.00 23.34	0.00 2,334.14 23.34 2,334.14

TOTAL TAXES DUE

\$2,334.14

Apply For Third Party Notification By: 12/15/2017

CHECK BOX [] AND RETURN ENTIRE BILL FOR RECEIPT

Bill No. 000344 2017 TOWN & COUNTY TAXES 044200 14.002-1-16.1 RECEIVER'S STUB Town of: Freedom Pay By: 01/31/2017 **Bank Code** 0.00 2,334,14 2,334.14 School: Yorkshire/pioneer 02/28/2017 23.34 2,334.14 2,357.48 Property Address: 11064 Rte 98 TOTAL TAXES DUE 03/31/2017 46.68 2,334.14 2,380.82 \$2,334.14

Edelweiss Land LLC 250 Baird Rd



* For Fiscal Year 01/01/2017 to 12/31/2017

* Warrant Date 01/01/2017

Bill No. Sequence No.

Page No.

000345

353 1 of 1

MAKE CHECKS PAYABLE TO:

Freedom Tax Collector 1188 Eagle Street POB 89 Sandusky, NY 14133

716-492-0961 ext 1

TO PAY IN PERSON

Sat 9:00AM - Noon

1188 Eagle St Mon 9:00AM-1PM Wed noon-3PM (Jan only) Thurs 12-3PM (Jan only) & 6-8 Fri 9:00AM-1PM

Edelweiss Land LLC

250 Baird Rd

Farmersville Station, NY 14060

SWIS S/B/L ADDRESS & LEGAL DESCRIPTION & CK DIGIT

14.002-1-16.2 044200 Address: 11064 Rte 98 Town of: Freedom

Yorkshire/pioneer School:

NYS Tax & Finance School District Code:

8,000

314 - Rural vac<10 Roll Sect. 1

Parcel Acreage: 1.00 Account No.

Bank Code

CNTY 21,300,484 **Estimated State Aid:**

TOWN 92,000

PROPERTY TAXPAYER'S BILL OF RIGHTS

The Total Assessed Value of this property is:

The Uniform Percentage of Value used to establish assessments in your municipality was: 100.00 The assessor estimates the Full Market Value of this property as of July 1, 2015 was: 8,000

If you feel your assessment is too high, you have the right to seek a reduction in the future. For further information, please talk to your assessor or go to www.cattco.org/real_property. Please note that the period for filing complaints

on the above assessment has passed.

For more information, call your assessor at 716/492-0961

Value Tax Purpose Full Value Estimate Value Exemption Exemption Tax Purpose Full Value Estimate

PROPERTY TAX Taxing Purpose		Total Tax Levy	% Change From <u>Prior Year</u>	Taxable Assessed Value or Units	Rates per \$1000 or per Unit	Tax Amount		
County Tax - 2017	7	54,596,538	2.2	8,000.00	12.854959	102.84		
Town Tax - 2017		486,474	0.5	8,000.00	4.152014	33.22		
Arcade Fire	TOTAL	45,669	-13.8	8,000.00	.542396	4.34		
If 65 or over, and this is your primary residence, you may be								
eligible for a Sr. C	eligible for a Sr. Citizen exemption. You must apply by 3/1							

Property description(s): 21 06 03

Penalty/Interest	<u>Amount</u>	Total Due
0.00	140.40	140.40
1.40	140.40	141.80
2.81	140.40	143.21
	0.00 1.40	0.00 140.40 1.40 140.40

TOTAL TAXES DUE

\$140.40

Apply For Third Party Notification By: 12/15/2017

CHECK BOX [] AND RETURN ENTIRE BILL FOR RECEIPT

Bill No. 000345 2017 TOWN & COUNTY TAXES 044200 14.002-1-16.2 RECEIVER'S STUB Freedom Town of: Pay By: 01/31/2017 **Bank Code** 0.00 140.40 140.40 School: Yorkshire/pioneer 02/28/2017 1.40 140.40 141.80 Property Address: 11064 Rte 98 TOTAL TAXES DUE 140.40 03/31/2017 2.81 143.21 \$140.40

Edelweiss Land LLC 250 Baird Rd



* For Fiscal Year 01/01/2017 to 12/31/2017

* Warrant Date 01/01/2017

Bill No. Sequence No.

000346

Page No.

354 1 of 1

MAKE CHECKS PAYABLE TO:

Freedom Tax Collector 1188 Eagle Street POB 89 Sandusky, NY 14133

716-492-0961 ext 1

TO PAY IN PERSON

1188 Eagle St Mon 9:00AM-1PM Wed noon-3PM (Jan only) Thurs 12-3PM (Jan only) & 6-8

Fri 9:00AM-1PM Sat 9:00AM - Noon

Edelweiss Land LLC

250 Baird Rd

Farmersville Station, NY 14060

SWIS S/B/L ADDRESS & LEGAL DESCRIPTION & CK DIGIT

14.002-1-17 044200 Address: Hughes Rd Town of: Freedom

School: Yorkshire/pioneer

NYS Tax & Finance School District Code:

26,800

100.00

26,800

322 - Rural vac>10 Roll Sect. 1

16.64

Parcel Acreage:

Account No.

Bank Code

Estimated State Aid:

CNTY 21,300,484

TOWN 92,000

PROPERTY TAXPAYER'S BILL OF RIGHTS

The Total Assessed Value of this property is:

The Uniform Percentage of Value used to establish assessments in your municipality was: The assessor estimates the Full Market Value of this property as of July 1, 2015 was:

If you feel your assessment is too high, you have the right to seek a reduction in the future. For further information, please talk to your assessor or go to www.cattco.org/real_property. Please note that the period for filing complaints

on the above assessment has passed.

Value Tax Purpose Full Value Estimate Value Exemption Exemption Tax Purpose Full Value Estimate Ag Dist 12,872 CO/TOWN/SCH 12,872

PROPERTY TAX Taxing Purpose		Total Tax Levy	% Change From <u>Prior Year</u>	Taxable Assessed Value or Units	Rates per \$1000 or per Unit	Tax Amount
County Tax - 2017	7	54,596,538	2.2	13,928.00	12.854959	179.04
Town Tax - 2017		486,474	0.5	13,928.00	4.152014	57.83
Arcade Fire	TOTAL	45,669	-13.8	26,800.00	.542396	14.54
If 65 or over, and this is your primary residence, you may be						
eligible for a Sr. C	itizen exemption	You must apply by 3/1				

MAY BE SUBJECT TO PAYMENT UNDER AG DIST LAW UNTIL 2020

For more information, call your assessor at 716/492-0961

Property description(s): 21 06 03

Penaity/Interest	Amount	<u> 1 otai Due</u>
0.00	251.41	251.41
2.51	251.41	253.92
5.03	251.41	256.44
	0.00 2.51	0.00 251.41 2.51 251.41

TOTAL TAXES DUE

\$251.41

Apply For Third Party Notification By: 12/15/2017

CHECK BOX [] AND RETURN ENTIRE BILL FOR RECEIPT

Bill No. 000346 2017 TOWN & COUNTY TAXES 044200 14.002-1-17 RECEIVER'S STUB Freedom Town of: Pay By: 01/31/2017 **Bank Code** 0.00 251.41 251.41 School: Yorkshire/pioneer 02/28/2017 2.51 251.41 253.92 Property Address: TOTAL TAXES DUE Hughes Rd 251.41 03/31/2017 5.03 256.44 \$251.41

Edelweiss Land LLC 250 Baird Rd



* For Fiscal Year 01/01/2017 to 12/31/2017

* Warrant Date 01/01/2017

Bill No. Sequence No.

000347

Page No.

355 1 of 1

MAKE CHECKS PAYABLE TO:

Freedom Tax Collector 1188 Eagle Street POB 89 Sandusky, NY 14133

716-492-0961 ext 1

TO PAY IN PERSON

1188 Eagle St Mon 9:00AM-1PM Wed noon-3PM (Jan only) Thurs 12-3PM (Jan only) & 6-8

Fri 9:00AM-1PM Sat 9:00AM - Noon

Edelweiss Land LLC 250 Baird Rd

Farmersville Station, NY 14060

SWIS S/B/L ADDRESS & LEGAL DESCRIPTION & CK DIGIT

14.002-2-12.1 044200

Address: Witt Rd Town of: Freedom

School: Yorkshire/pioneer

NYS Tax & Finance School District Code:

39,800

100.00

322 - Rural vac>10 Roll Sect. 1

Parcel Acreage: 27.50

Account No.

Bank Code

CNTY 21,300,484 **Estimated State Aid:**

TOWN 92,000

PROPERTY TAXPAYER'S BILL OF RIGHTS

The Total Assessed Value of this property is:

The Uniform Percentage of Value used to establish assessments in your municipality was: The assessor estimates the Full Market Value of this property as of July 1, 2015 was:

39,800 If you feel your assessment is too high, you have the right to seek a reduction in the future. For further information, please talk to your assessor or go to www.cattco.org/real_property. Please note that the period for filing complaints

on the above assessment has passed.

For more information, call your assessor at 716/492-0961

Value Tax Purpose Full Value Estimate Value Exemption Exemption Tax Purpose Full Value Estimate Ag Dist 20,342 CO/TOWN/SCH 20,342

PROPERTY TAXE	<u>S</u>		% Change From	Taxable Assessed Value or Units	Rates per \$1000		
Taxing Purpose		Total Tax Levy	Prior Year		or per Unit	Tax Amount	
County Tax - 2017		54,596,538	2.2	19,458.00	12.854959	250.13	
Town Tax - 2017		486,474	0.5	19,458.00	4.152014	80.79	
Arcade Fire	TOTAL	45,669	-13.8	39,800.00	.542396	21.59	
If 65 or over, and this is your primary residence, you may be							
eligible for a Sr. Citi	eligible for a Sr. Citizen exemption. You must apply by 3/1.						

MAY BE SUBJECT TO PAYMENT UNDER AG DIST LAW UNTIL 2020

Property description(s): 05 06 03

PENALTY SCHEDULE	renaity/interest	Amount	1 otal Due
Due By: 01/31/2017	0.00	352.51	352.51
02/28/2017	3.53	352.51	356.04
03/31/2017	7.05	352.51	359.56

TOTAL TAXES DUE

\$352.51

Apply For Third Party Notification By: 12/15/2017

CHECK BOX [] AND RETURN ENTIRE BILL FOR RECEIPT

Bill No. 2017 TOWN & COUNTY TAXES 000347 044200 14.002-2-12.1 RECEIVER'S STUB Freedom Town of: Pay By: 01/31/2017 **Bank Code** 0.00 352.51 352.51 School: Yorkshire/pioneer 02/28/2017 3.53 352.51 356.04 Property Address: Witt Rd TOTAL TAXES DUE 03/31/2017 7.05 352.51 359.56 \$352.51

Edelweiss Land LLC 250 Baird Rd



* For Fiscal Year 01/01/2017 to 12/31/2017

* Warrant Date 01/01/2017

Bill No. Sequence No.

000348 356

Page No. 1 of 1

MAKE CHECKS PAYABLE TO:

Freedom Tax Collector 1188 Eagle Street POB 89 Sandusky, NY 14133

TO PAY IN PERSON

1188 Eagle St Mon 9:00AM-1PM Wed noon-3PM (Jan only) Thurs 12-3PM (Jan only) & 6-8

Fri 9:00AM-1PM Sat 9:00AM - Noon

716-492-0961 ext 1

Edelweiss Land LLC 250 Baird Rd

Farmersville Station, NY 14060

SWIS S/B/L ADDRESS & LEGAL DESCRIPTION & CK DIGIT

14.002-2-20.1 044200 Address: Freedom Rd Town of: Freedom

Yorkshire/pioneer School:

NYS Tax & Finance School District Code:

11.100

100.00

11.100

314 - Rural vac<10 Roll Sect. 1 Parcel Acreage: 4.30

Account No.

Bank Code

Estimated State Aid:

CNTY 21,300,484

TOWN 92,000

PROPERTY TAXPAYER'S BILL OF RIGHTS

The Total Assessed Value of this property is:

The Uniform Percentage of Value used to establish assessments in your municipality was: The assessor estimates the Full Market Value of this property as of July 1, 2015 was:

If you feel your assessment is too high, you have the right to seek a reduction in the future. For further information, please talk to your assessor or go to www.cattco.org/real_property. Please note that the period for filing complaints

on the above assessment has passed.

Value Tax Purpose Full Value Estimate Value Exemption Exemption Tax Purpose Full Value Estimate Ag Dist 5,337 CO/TOWN/SCH 5,337

PROPERTY TAXI Taxing Purpose	E <u>S</u>	Total Tax Levy	% Change From <u>Prior Year</u>	Taxable Assessed Value or Units	Rates per \$1000 or per Unit	Tax Amount
County Tax - 2017		54,596,538	2.2	5,763.00	12.854959	74.08
Town Tax - 2017		486,474	0.5	5,763.00	4.152014	23.93
Arcade Fire	TOTAL	45,669	-13.8	11,100.00	.542396	6.02
If 65 or over, and this is your primary residence, you may be						

eligible for a Sr. Citizen exemption. You must apply by 3/1. For more information, call your assessor at 716/492-0961

MAY BE SUBJECT TO PAYMENT UNDER AG DIST LAW UNTIL 2020

Property description(s): 13 06 03

PENALTY SCHEDULE	Penalty/Interest	Amount	Total Due	TOTAL
Due By: 01/31/2017	0.00	104.03	104.03	TOTAL
02/28/2017	1.04	104.03	105.07	
03/31/2017	2.08	104.03	106.11	

L TAXES DUE

2.08

\$104.03

000348

\$104.03

Apply For Third Party Notification By: 12/15/2017

106.11

CHECK BOX [] AND RETURN ENTIRE BILL FOR RECEIPT

Bill No. 2017 TOWN & COUNTY TAXES 044200 14.002-2-20.1 RECEIVER'S STUB Freedom Town of: Pay By: 01/31/2017 Bank Code 0.00 104.03 104.03 School: Yorkshire/pioneer 02/28/2017 1.04 104.03 105.07 Property Address: Freedom Rd TOTAL TAXES DUE

03/31/2017

Edelweiss Land LLC 250 Baird Rd Farmersville Station.NY 14060

104.03

* For Fiscal Year 01/01/2017 to 12/31/2017

* Warrant Date 01/01/2017

Bill No. Sequence No.

000349

357

Page No. 1 of 1

MAKE CHECKS PAYABLE TO:

Freedom Tax Collector 1188 Eagle Street POB 89 Sandusky, NY 14133

716-492-0961 ext 1

TO PAY IN PERSON

1188 Eagle St Mon 9:00AM-1PM Wed noon-3PM (Jan only) Thurs 12-3PM (Jan only) & 6-8

Fri 9:00AM-1PM Sat 9:00AM - Noon

Edelweiss Land LLC

250 Baird Rd

Farmersville Station, NY 14060

SWIS S/B/L ADDRESS & LEGAL DESCRIPTION & CK DIGIT

14.002-3-7.3 044200

Address: 10946 Osmun Rd

Town of: Freedom

School: Yorkshire/pioneer

NYS Tax & Finance School District Code:

107,300

100.00

107,300

210 - 1 Family Res Roll Sect. 1

Parcel Acreage: Account No.

1.00

Bank Code

Estimated State Aid:

CNTY 21,300,484

TOWN 92,000

PROPERTY TAXPAYER'S BILL OF RIGHTS

The Total Assessed Value of this property is:

The Uniform Percentage of Value used to establish assessments in your municipality was:

The assessor estimates the Full Market Value of this property as of July 1, 2015 was:

If you feel your assessment is too high, you have the right to seek a reduction in the future. For further information, please talk to your assessor or go to www.cattco.org/real_property. Please note that the period for filing complaints on the above assessment has passed.

For more information, call your assessor at 716/492-0961

Value Tax Purpose Full Value Estimate Value Exemption Exemption Tax Purpose Full Value Estimate

PROPERTY TAX	<u>ES</u>		% Change From	Taxable Assessed Value or Units	Rates per \$1000	
Taxing Purpose		Total Tax Levy	Prior Year	Tunuse Tablessed Value of Chills	or per Unit	Tax Amount
County Tax - 2017		54,596,538	2.2	107,300.00	12.854959	1,379.34
Town Tax - 2017		486,474	0.5	107,300.00	4.152014	445.51
Arcade Fire	TOTAL	45,669	-13.8	107,300.00	.542396	58.20
If 65 or over, and this is your primary residence, you may be						
eligible for a Sr. Ci	tizen exemption	. You must apply by 3/1.				

Property description(s): 12 06 03

Penaity/Interest	Amount	Total Due
0.00	1,883.05	1,883.05
18.83	1,883.05	1,901.88
37.66	1,883.05	1,920.71
	0.00 18.83	18.83 1,883.05

TOTAL TAXES DUE

\$1,883.05

Apply For Third Party Notification By: 12/15/2017

10946 Osmun Rd

CHECK BOX [] AND RETURN ENTIRE BILL FOR RECEIPT

2017 TOWN & COUNTY TAXES RECEIVER'S STUB Town of: Freedom School: Yorkshire/pioneer

Pay By: 01/31/2017 02/28/2017

03/31/2017

0.00 1.883.05 18.83 1,883.05 37.66 1,883.05 1.883.05 1,901.88 1,920.71

Bill No. 000349 044200 14.002-3-7.3

Bank Code

TOTAL TAXES DUE

\$1,883.05

Edelweiss Land LLC 250 Baird Rd

Property Address:



* For Fiscal Year 01/01/2017 to 12/31/2017

* Warrant Date 01/01/2017

Bill No. Sequence No.

000350

Page No.

358 1 of 1

MAKE CHECKS PAYABLE TO:

Freedom Tax Collector 1188 Eagle Street POB 89 Sandusky, NY 14133

TO PAY IN PERSON

1188 Eagle St Mon 9:00AM-1PM Wed noon-3PM (Jan only) Thurs 12-3PM (Jan only) & 6-8

Fri 9:00AM-1PM Sat 9:00AM - Noon

716-492-0961 ext 1

Edelweiss Land LLC 250 Baird Rd

Farmersville Station, NY 14060

SWIS S/B/L ADDRESS & LEGAL DESCRIPTION & CK DIGIT

14.004-1-10 044200 Address: Baird Rd Town of: Freedom

School: Yorkshire/pioneer

NYS Tax & Finance School District Code:

105 - Vac farmland Roll Sect. 1 Parcel Acreage: 50.26

Account No.

Estimated State Aid:

Bank Code

CNTY 21,300,484

TOWN 92,000

PROPERTY TAXPAYER'S BILL OF RIGHTS

The Total Assessed Value of this property is:

The Uniform Percentage of Value used to establish assessments in your municipality was:

The assessor estimates the Full Market Value of this property as of July 1, 2015 was:

63,100 100.00 63,100

If you feel your assessment is too high, you have the right to seek a reduction in the future. For further information, please talk to your assessor or go to www.cattco.org/real_property. Please note that the period for filing complaints on the above assessment has passed.

Value Tax Purpose Full Value Estimate Value Exemption Exemption Tax Purpose Full Value Estimate Ag Dist 42,776 CO/TOWN/SCH 42,776

PROPERTY TAXI Taxing Purpose	E <u>S</u>	Total Tax Levy	% Change From <u>Prior Year</u>	Taxable Assessed Value or Units	Rates per \$1000 or per Unit	Tax Amount	
County Tax - 2017		54,596,538	2.2	20,324.00	12.854959	261.26	
Town Tax - 2017		486,474	0.5	20,324.00	4.152014	84.39	
Arcade Fire	TOTAL	45,669	-13.8	63,100.00	.542396	34.23	
If 65 or over, and this is your primary residence, you may be							
eligible for a Sr. Cit	eligible for a Sr. Citizen exemption. You must apply by 3/1.						

MAY BE SUBJECT TO PAYMENT UNDER AG DIST LAW UNTIL 2020

For more information, call your assessor at 716/492-0961

Property description(s): 04 06 03

PENALTY SCHEDULE	Penalty/Interest	Amount	Total Due	TOTAL TAVECDIE
Due By: 01/31/2017	0.00	379.88	379.88	TOTAL TAXES DUE
02/28/2017	3.80	379.88	383.68	
03/31/2017	7.60	379.88	387.48	

\$379.88

Apply For Third Party Notification By: 12/15/2017

CHECK BOX [] AND RETURN ENTIRE BILL FOR RECEIPT

Bill No. 000350 2017 TOWN & COUNTY TAXES 044200 RECEIVER'S STUB 14.004-1-10 Freedom Town of: Pay By: 01/31/2017 **Bank Code** 0.00 379.88 379.88 School: Yorkshire/pioneer 02/28/2017 3.80 379.88 383.68 Property Address: Baird Rd TOTAL TAXES DUE 03/31/2017 7.60 379.88 387.48 \$379.88

Edelweiss Land LLC 250 Baird Rd



* For Fiscal Year 01/01/2017 to 12/31/2017

* Warrant Date 01/01/2017

Bill No. Sequence No.

000351 359

Page No.

1 of 1

MAKE CHECKS PAYABLE TO:

Freedom Tax Collector 1188 Eagle Street POB 89 Sandusky, NY 14133

716-492-0961 ext 1

TO PAY IN PERSON

Sat 9:00AM - Noon

1188 Eagle St Mon 9:00AM-1PM Wed noon-3PM (Jan only) Thurs 12-3PM (Jan only) & 6-8 Fri 9:00AM-1PM

Edelweiss Land LLC

250 Baird Rd

Farmersville Station, NY 14060

SWIS S/B/L ADDRESS & LEGAL DESCRIPTION & CK DIGIT

14.004-1-20.2 044200 Baird Rd

Address: Town of: Freedom

Yorkshire/pioneer School:

NYS Tax & Finance School District Code:

312 - Vac w/imprv Roll Sect. 1

Parcel Acreage: Account No. 1316

236.55

Bank Code

CNTY 21,300,484 **Estimated State Aid:**

223,200

100.00

TOWN 92,000

PROPERTY TAXPAYER'S BILL OF RIGHTS

The Total Assessed Value of this property is:

The Uniform Percentage of Value used to establish assessments in your municipality was: The assessor estimates the Full Market Value of this property as of July 1, 2015 was:

223,200 If you feel your assessment is too high, you have the right to seek a reduction in the future. For further information, please talk to your assessor or go to www.cattco.org/real_property. Please note that the period for filing complaints

on the above assessment has passed.

Value Tax Purpose Full Value Estimate Value Exemption Exemption Tax Purpose Full Value Estimate Ag Dist 112,529 CO/TOWN/SCH 112,529

PROPERTY TAX Taxing Purpose	ES	Total Tax Levy	% Change From <u>Prior Year</u>	Taxable Assessed Value or Units	Rates per \$1000 or per Unit	Tax Amount		
County Tax - 2017		54,596,538	2.2	110,671.00	12.854959	1,422.67		
Town Tax - 2017		486,474	0.5	110,671.00	4.152014	459.51		
Arcade Fire	TOTAL	45,669	-13.8	223,200.00	.542396	121.06		
If 65 or over, and this is your primary residence, you may be								
eligible for a Sr. Ci	eligible for a Sr. Citizen exemption. You must apply by 3/1.							

For more information, call your assessor at 716/492-0961

MAY BE SUBJECT TO PAYMENT UNDER AG DIST LAW UNTIL 2020

Property description(s): 11 06 03

PENALTY SCHEDULE	Penalty/Interest	Amount	Total Due	T
Due By: 01/31/2017	0.00	2,003.24	2,003.24	I
02/28/2017	20.03	2,003.24	2,023.27	
03/31/2017	40.06	2,003.24	2,043.30	

TOTAL TAXES DUE

\$2,003.24

Apply For Third Party Notification By: 12/15/2017

Yorkshire/pioneer

Baird Rd

CHECK BOX [] AND RETURN ENTIRE BILL FOR RECEIPT

2017 TOWN & COUNTY TAXES RECEIVER'S STUB Town of: Freedom

Pay By: 01/31/2017 0.00 02/28/2017

03/31/2017

2,003.24 20.03 2,003.24 40.06 2,003.24 2,003,24 2,023.27 2,043.30

Bill No. 000351 044200 14.004-1-20.2

Bank Code

TOTAL TAXES DUE \$2,003.24

Edelweiss Land LLC 250 Baird Rd

School:

Property Address:



* For Fiscal Year 01/01/2017 to 12/31/2017

* Warrant Date 01/01/2017

Bill No. Sequence No. Page No.

000352

360 1 of 1

MAKE CHECKS PAYABLE TO:

Freedom Tax Collector 1188 Eagle Street POB 89 Sandusky, NY 14133

716-492-0961 ext 1

TO PAY IN PERSON

Sat 9:00AM - Noon

1188 Eagle St Mon 9:00AM-1PM Wed noon-3PM (Jan only) Thurs 12-3PM (Jan only) & 6-8 Fri 9:00AM-1PM

Edelweiss Land LLC

250 Baird Rd

Farmersville Station, NY 14060

SWIS S/B/L ADDRESS & LEGAL DESCRIPTION & CK DIGIT

14.004-1-28.1 044200 Address: Osmun Rd Town of: Freedom

Yorkshire/pioneer School:

NYS Tax & Finance School District Code:

25,400

322 - Rural vac>10 Roll Sect. 1

Parcel Acreage: 15.50

Account No.

Estimated State Aid:

Bank Code

CNTY 21,300,484

TOWN 92,000

PROPERTY TAXPAYER'S BILL OF RIGHTS

The Total Assessed Value of this property is:

For more information, call your assessor at 716/492-0961

The Uniform Percentage of Value used to establish assessments in your municipality was: 100.00 The assessor estimates the Full Market Value of this property as of July 1, 2015 was: 25,400

If you feel your assessment is too high, you have the right to seek a reduction in the future. For further information, please talk to your assessor or go to www.cattco.org/real_property. Please note that the period for filing complaints on the above assessment has passed.

Value Tax Purpose Full Value Estimate Value Exemption Exemption Tax Purpose Full Value Estimate

PROPERTY TAXE Taxing Purpose	E <u>S</u>	Total Tax Levy	% Change From <u>Prior Year</u>	Taxable Assessed Value or Units	Rates per \$1000 or per Unit	Tax Amount
County Tax - 2017		54,596,538	2.2	25,400.00	12.854959	326.52
Town Tax - 2017		486,474	0.5	25,400.00	4.152014	105.46
Famersville Fire	TOTAL	18,920	-6.8	25,400.00	.922197	23.42
If 65 or over, and this is your primary residence, you may be						
eligible for a Sr. Citi	zen exemption.	You must apply by 3/1.				

Property description(s): 19 06 03

PENALTY SCHEDULE	Penaity/Interest	<u>Amount</u>	Total Due
Due By: 01/31/2017	0.00	455.40	455.40
02/28/2017	4.55	455.40	459.95
03/31/2017	9.11	455.40	464.51

TOTAL TAXES DUE

\$455,40

Apply For Third Party Notification By: 12/15/2017

CHECK BOX [] AND RETURN ENTIRE BILL FOR RECEIPT

Bill No. 2017 TOWN & COUNTY TAXES 000352 044200 14.004-1-28.1 RECEIVER'S STUB Town of: Freedom Pay By: 01/31/2017 **Bank Code** 0.00 455.40 455.40 School: Yorkshire/pioneer 02/28/2017 4.55 455.40 459.95 Property Address: TOTAL TAXES DUE Osmun Rd 03/31/2017 9.11 455.40 464.51 \$455.40

Edelweiss Land LLC 250 Baird Rd



* For Fiscal Year 01/01/2017 to 12/31/2017

* Warrant Date 01/01/2017

Bill No. Sequence No. Page No.

000353 361

1 of 1

MAKE CHECKS PAYABLE TO:

Freedom Tax Collector 1188 Eagle Street POB 89 Sandusky, NY 14133

TO PAY IN PERSON

1188 Eagle St Mon 9:00AM-1PM Wed noon-3PM (Jan only) Thurs 12-3PM (Jan only) & 6-8

Fri 9:00AM-1PM Sat 9:00AM - Noon

716-492-0961 ext 1

Edelweiss Land LLC 250 Baird Rd

Farmersville Station, NY 14060

SWIS S/B/L ADDRESS & LEGAL DESCRIPTION & CK DIGIT

044200 23.002-1-3.1 Address: Osmun Rd Town of: Freedom

Yorkshire/pioneer School:

NYS Tax & Finance School District Code:

105 - Vac farmland Roll Sect. 1 Parcel Acreage: 176.00

0099 Account No.

Bank Code

Estimated State Aid:

CNTY 21,300,484

TOWN 92,000 167,800

100.00

167,800

The Total Assessed Value of this property is: The Uniform Percentage of Value used to establish assessments in your municipality was: The assessor estimates the Full Market Value of this property as of July 1, 2015 was:

If you feel your assessment is too high, you have the right to seek a reduction in the future. For further information, please talk to your assessor or go to www.cattco.org/real_property. Please note that the period for filing complaints

on the above assessment has passed.

For more information, call your assessor at 716/492-0961

PROPERTY TAXPAYER'S BILL OF RIGHTS

Value Tax Purpose Full Value Estimate Value Tax Purpose Full Value Estimate Exemption Exemption Ag Dist 90,312 CO/TOWN/SCH 90,312

PROPERTY TAXE	<u>S</u>		% Change From	Taxable Assessed Value or Units	Rates per \$1000			
Taxing Purpose		Total Tax Levy	Prior Year	Tunus Tabbesseu Vuide 62 Cinus	or per Unit	Tax Amount		
County Tax - 2017		54,596,538	2.2	77,488.00	12.854959	996.11		
Town Tax - 2017		486,474	0.5	77,488.00	4.152014	321.73		
Famersville Fire	TOTAL	18,920	-6.8	167,800.00	.922197	154.74		
If 65 or over, and this is your primary residence, you may be								
eligible for a Sr. Citiz	eligible for a Sr. Citizen exemption. You must apply by 3/1.							

MAY BE SUBJECT TO PAYMENT UNDER AG DIST LAW UNTIL 2020

Property description(s): 10 06 03

PENALTY SCHEDULE	Penalty/Interest	Amount	Total Due	TOTAL TAVECDIE
Due By: 01/31/2017	0.00	1,472.58	1,472.58	TOTAL TAXES DUE
02/28/2017	14.73	1,472.58	1,487.31	
03/31/2017	29.45	1,472.58	1,502.03	

\$1,472.58

Apply For Third Party Notification By: 12/15/2017

CHECK BOX [] AND RETURN ENTIRE BILL FOR RECEIPT

		2017 TOWN & 0		AXES		Bill No.	000353
Town of:	Freedom	RECEIVER'S	S STUB			044200	23.002-1-3.1
School:	Yorkshire/pioneer	Pay By: 01/31/2017	0.00	1,472.58	1,472.58	Bank Code	.
Property Address:	Osmun Rd	02/28/2017	14.73	1,472.58	1,487.31	TOTAL 7	TAXES DUE
		03/31/2017	29.45	1,472.58	1,502.03		\$1,472.58

Edelweiss Land LLC 250 Baird Rd



* For Fiscal Year 01/01/2017 to 12/31/2017

* Warrant Date 01/01/2017

Bill No. Sequence No.

000354 362 1 of 1

Page No.

MAKE CHECKS PAYABLE TO:

Freedom Tax Collector 1188 Eagle Street POB 89 Sandusky, NY 14133

716-492-0961 ext 1

TO PAY IN PERSON

Sat 9:00AM - Noon

1188 Eagle St Mon 9:00AM-1PM Wed noon-3PM (Jan only) Thurs 12-3PM (Jan only) & 6-8 Fri 9:00AM-1PM

Edelweiss Land LLC

250 Baird Rd Farmersville Station, NY 14060

SWIS S/B/L ADDRESS & LEGAL DESCRIPTION & CK DIGIT

23.002-2-13.3 044200 Address: Gilmor Rd Town of: Freedom

Yorkshire/pioneer School:

NYS Tax & Finance School District Code:

66,500

100.00

66,500

105 - Vac farmland Roll Sect. 1

Account No. 0908

55.25

Bank Code

Parcel Acreage:

CNTY 21,300,484 **Estimated State Aid:**

TOWN 92,000

PROPERTY TAXPAYER'S BILL OF RIGHTS

The Total Assessed Value of this property is:

The Uniform Percentage of Value used to establish assessments in your municipality was: The assessor estimates the Full Market Value of this property as of July 1, 2015 was:

If you feel your assessment is too high, you have the right to seek a reduction in the future. For further information, please talk to your assessor or go to www.cattco.org/real_property. Please note that the period for filing complaints

on the above assessment has passed.

For more information, call your assessor at 716/492-0961

Value Tax Purpose Full Value Estimate Value Exemption Exemption Tax Purpose Full Value Estimate Ag Dist 22,332 CO/TOWN/SCH 22,332

PROPERTY TAXE	<u>S</u>		% Change From	Taxable Assessed Value or Units	Rates per \$1000			
Taxing Purpose		Total Tax Levy	Prior Year		or per Unit	Tax Amount		
County Tax - 2017		54,596,538	2.2	44,168.00	12.854959	567.78		
Town Tax - 2017		486,474	0.5	44,168.00	4.152014	183.39		
Famersville Fire	TOTAL	18,920	-6.8	66,500.00	.922197	61.33		
If 65 or over, and this is your primary residence, you may be								
eligible for a Sr. Citiz	eligible for a Sr. Citizen exemption. You must apply by 3/1.							

MAY BE SUBJECT TO PAYMENT UNDER AG DIST LAW UNTIL 2020

Property description(s): 17 06 03

PENALTY SCHEDULE	Penaity/Interest	<u>Amount</u>	Total Due
Due By: 01/31/2017	0.00	812.50	812.50
02/28/2017	8.13	812.50	820.63
03/31/2017	16.25	812.50	828.75

TOTAL TAXES DUE

\$812.50

Apply For Third Party Notification By: 12/15/2017

CHECK BOX [] AND RETURN ENTIRE BILL FOR RECEIPT

Bill No. 000354 2017 TOWN & COUNTY TAXES 044200 23.002-2-13.3 RECEIVER'S STUB Town of: Freedom Pay By: 01/31/2017 Bank Code 0.00 812.50 812.50 School: Yorkshire/pioneer 02/28/2017 8.13 812.50 820.63 Property Address: TOTAL TAXES DUE Gilmor Rd 03/31/2017 812.50 828.75 16.25 \$812.50

Edelweiss Land LLC 250 Baird Rd



* For Fiscal Year 01/01/2017 to 12/31/2017

* Warrant Date 01/01/2017

Bill No. Sequence No.

000355

Page No.

MAKE CHECKS PAYABLE TO:

Freedom Tax Collector 1188 Eagle Street POB 89 Sandusky, NY 14133

716-492-0961 ext 1

TO PAY IN PERSON

1188 Eagle St Mon 9:00AM-1PM Wed noon-3PM (Jan only) Thurs 12-3PM (Jan only) & 6-8

Fri 9:00AM-1PM Sat 9:00AM - Noon

Edelweiss Land, LLC 250 Baird Rd Freedom, NY 14065

SWIS S/B/L ADDRESS & LEGAL DESCRIPTION & CK DIGIT

6.003-5-17.4 044200 Address: Eagle St Town of: Freedom

School: Yorkshire/pioneer

NYS Tax & Finance School District Code:

314 - Rural vac<10 Roll Sect. 1 Parcel Acreage: 4.13

7,000

100.00

Account No. **Bank Code**

Estimated State Aid:

CNTY 21,300,484

TOWN 92,000

PROPERTY TAXPAYER'S BILL OF RIGHTS

The Total Assessed Value of this property is:

The Uniform Percentage of Value used to establish assessments in your municipality was: The assessor estimates the Full Market Value of this property as of July 1, 2015 was:

7,000 If you feel your assessment is too high, you have the right to seek a reduction in the future. For further information, please talk to your assessor or go to www.cattco.org/real_property. Please note that the period for filing complaints

on the above assessment has passed.

For more information, call your assessor at 716/492-0961

Value Tax Purpose Full Value Estimate Value Exemption Exemption Tax Purpose Full Value Estimate

PROPERTY TAX Taxing Purpose	<u>KES</u>	Total Tax Levy	% Change From <u>Prior Year</u>	Taxable Assessed Value or Units	Rates per \$1000 or per Unit	Tax Amount
County Tax - 2017	,	54,596,538	2.2	7,000.00	12.854959	89.98
Town Tax - 2017		486,474	0.5	7,000.00	4.152014	29.06
Arcade Fire	TOTAL	45,669	-13.8	7,000.00	.542396	3.80
If 65 or over, and this is your primary residence, you may be eligible for a Sr. Citizen exemption. You must apply by 3/1.						

PENALTY SCHEDULE	Penalty/Interest	Amount	Total Due	,
Due By: 01/31/2017	0.00	122.84	122.84	
02/28/2017	1.23	122.84	124.07	
03/31/2017	2.46	122.84	125.30	

TOTAL TAXES DUE

\$122.84

Apply For Third Party Notification By: 12/15/2017

CHECK BOX [] AND RETURN ENTIRE BILL FOR RECEIPT

Bill No. 2017 TOWN & COUNTY TAXES 000355 044200 6.003-5-17.4 RECEIVER'S STUB Freedom Town of: Pay By: 01/31/2017 **Bank Code** 0.00 122.84 122.84 School: Yorkshire/pioneer 02/28/2017 1.23 122.84 124.07 Property Address: TOTAL TAXES DUE Eagle St 03/31/2017 2.46 122.84 125.30 \$122.84

Edelweiss Land, LLC 250 Baird Rd Freedom, NY 14065



* For Fiscal Year 01/01/2017 to 12/31/2017

* Warrant Date 01/01/2017

Bill No. Sequence No.

000356

Page No.

364

1 of 1

MAKE CHECKS PAYABLE TO:

Freedom Tax Collector 1188 Eagle Street POB 89 Sandusky, NY 14133

716-492-0961 ext 1

TO PAY IN PERSON

1188 Eagle St Mon 9:00AM-1PM Wed noon-3PM (Jan only) Thurs 12-3PM (Jan only) & 6-8

Fri 9:00AM-1PM Sat 9:00AM - Noon

Edelweiss Land, LLC 250 Baird Rd

Farmersville Sta., NY 14060

SWIS S/B/L ADDRESS & LEGAL DESCRIPTION & CK DIGIT

14.002-1-10 044200 Address: Freedom Rd Town of: Freedom

Yorkshire/pioneer School:

NYS Tax & Finance School District Code:

120 - Field crops Roll Sect. 1 Parcel Acreage: 118.65

Account No.

Bank Code

Estimated State Aid:

132,400

100.00

132,400

CNTY 21,300,484

TOWN 92,000

PROPERTY TAXPAYER'S BILL OF RIGHTS

The Total Assessed Value of this property is:

The Uniform Percentage of Value used to establish assessments in your municipality was: The assessor estimates the Full Market Value of this property as of July 1, 2015 was:

If you feel your assessment is too high, you have the right to seek a reduction in the future. For further information, please talk to your assessor or go to www.cattco.org/real_property. Please note that the period for filing complaints on the above assessment has passed.

Value Tax Purpose Full Value Estimate Value Exemption Exemption Tax Purpose Full Value Estimate Ag Dist 71,563 CO/TOWN/SCH 71,563

PROPERTY TAXES Taxing Purpose	<u> </u>	Total Tax Levy	% Change From <u>Prior Year</u>	Taxable Assessed Value or Units	Rates per \$1000 or per Unit	Tax Amount	
County Tax - 2017		54,596,538	2.2	60,837.00	12.854959	782.06	
Town Tax - 2017		486,474	0.5	60,837.00	4.152014	252.60	
Arcade Fire	TOTAL	45,669	-13.8	132,400.00	.542396	71.81	
If 65 or over, and this is your primary residence, you may be							
eligible for a Sr. Citizen exemption. You must apply by 3/1.							

MAY BE SUBJECT TO PAYMENT UNDER AG DIST LAW UNTIL 2020

For more information, call your assessor at 716/492-0961

Property description(s): 21 06 03

PENALTY SCHEDULE	Penalty/Interest	Amount	Total Due	TOTAL TAVECDIE
Due By: 01/31/2017	0.00	1,106.47	1,106.47	TOTAL TAXES DUE
02/28/2017	11.06	1,106.47	1,117.53	
03/31/2017	22.13	1,106.47	1,128.60	

\$1,106.47

Apply For Third Party Notification By: 12/15/2017

CHECK BOX [] AND RETURN ENTIRE BILL FOR RECEIPT

Bill No. 000356 2017 TOWN & COUNTY TAXES 044200 RECEIVER'S STUB 14.002-1-10 Freedom Town of: Pay By: 01/31/2017 **Bank Code** 0.00 1.106.47 1.106.47 School: Yorkshire/pioneer 02/28/2017 11.06 1,106.47 1,117.53 Property Address: Freedom Rd TOTAL TAXES DUE 03/31/2017 22.13 1,106.47 1,128.60 \$1,106.47

Edelweiss Land, LLC 250 Baird Rd

Farmersville Sta., NY 14060



* For Fiscal Year 01/01/2017 to 12/31/2017

* Warrant Date 01/01/2017

Bill No. Sequence No. Page No.

000357

366 1 of 1

MAKE CHECKS PAYABLE TO: TO PAY IN PERSON

Freedom Tax Collector 1188 Eagle Street POB 89 Sandusky, NY 14133

716-492-0961 ext 1

1188 Eagle St Mon 9:00AM-1PM Wed noon-3PM (Jan only) Thurs 12-3PM (Jan only) & 6-8

Fri 9:00AM-1PM Sat 9:00AM - Noon

EDELWEISS LAND, LLC 250 BAIRD ROAD

FARMERSVILLE, NY 14060

SWIS S/B/L ADDRESS & LEGAL DESCRIPTION & CK DIGIT

14.002-2-16 044200

Address: Scotch Rd & Dow Rd

Town of: Freedom

School: Yorkshire/pioneer

NYS Tax & Finance School District Code:

322 - Rural vac>10 Roll Sect. 1

13.78

Parcel Acreage:

Account No. 0830

Bank Code

CNTY 21,300,484 **Estimated State Aid:**

23,300

100.00

23,300

TOWN 92,000

PROPERTY TAXPAYER'S BILL OF RIGHTS

The Total Assessed Value of this property is:

The Uniform Percentage of Value used to establish assessments in your municipality was: The assessor estimates the Full Market Value of this property as of July 1, 2015 was:

If you feel your assessment is too high, you have the right to seek a reduction in the future. For further information, please talk to your assessor or go to www.cattco.org/real_property. Please note that the period for filing complaints on the above assessment has passed.

Value Tax Purpose Full Value Estimate Value Exemption Exemption Tax Purpose Full Value Estimate Ag Dist 11,766 CO/TOWN/SCH 11,766

PROPERTY TAXE	E <u>S</u>		% Change From	Taxable Assessed Value or Units	Rates per \$1000		
Taxing Purpose		Total Tax Levy	Prior Year		or per Unit	Tax Amount	
County Tax - 2017		54,596,538	2.2	11,534.00	12.854959	148.27	
Town Tax - 2017		486,474	0.5	11,534.00	4.152014	47.89	
Arcade Fire	TOTAL	45,669	-13.8	23,300.00	.542396	12.64	
If 65 or over, and thi	If 65 or over, and this is your primary residence, you may be						
eligible for a Sr. Citizen exemption. You must apply by 3/1.							
For more information	n call vour asse	essor at 716/492-0961					

MAY BE SUBJECT TO PAYMENT UNDER AG DIST LAW UNTIL 2020

Property description(s): 05 06 03

PENALTY SCHEDULE	Penalty/Interest	Amount	Total Due	TOTAL TAXES DIE
Due By: 01/31/2017	0.00	208.80	208.80	TOTAL TAXES DUE
02/28/2017	2.09	208.80	210.89	
03/31/2017	4.18	208.80	212.98	

\$208.80

Apply For Third Party Notification By: 12/15/2017

CHECK BOX [] AND RETURN ENTIRE BILL FOR RECEIPT

Bill No. 2017 TOWN & COUNTY TAXES 000357 044200 RECEIVER'S STUB 14.002-2-16 Freedom Town of: Pay By: 01/31/2017 Bank Code 0.00 208.80 208.80 School: Yorkshire/pioneer 02/28/2017 2.09 208.80 210.89 Property Address: Scotch Rd & Dow Rd TOTAL TAXES DUE 03/31/2017 4.18 208.80 212.98 \$208.80

EDELWEISS LAND, LLC 250 BAIRD ROAD FARMERSVILLE, NY 14060



* For Fiscal Year 01/01/2017 to 12/31/2017

* Warrant Date 01/01/2017

Bill No. Sequence No.

1.58

000358 368

Page No. 1 of 1

MAKE CHECKS PAYABLE TO:

Freedom Tax Collector 1188 Eagle Street POB 89 Sandusky, NY 14133

TO PAY IN PERSON

1188 Eagle St Mon 9:00AM-1PM Wed noon-3PM (Jan only) Thurs 12-3PM (Jan only) & 6-8 Fri 9:00AM-1PM

716-492-0961 ext 1 Sat 9:00AM - Noon

> EDELWEISS LAND, LLC 250 BAIRD ROAD

FARMERSVILLE, NY 14060

SWIS S/B/L ADDRESS & LEGAL DESCRIPTION & CK DIGIT

14.002-3-9 044200 Address: 507 Freedom Rd

Town of: Freedom

Yorkshire/pioneer School:

NYS Tax & Finance School District Code:

118,000

100.00

118,000

210 - 1 Family Res Roll Sect. 1

Parcel Acreage:

Account No.

Bank Code

Estimated State Aid:

CNTY 21,300,484

TOWN 92,000

PROPERTY TAXPAYER'S BILL OF RIGHTS The Total Assessed Value of this property is:

The Uniform Percentage of Value used to establish assessments in your municipality was:

The assessor estimates the Full Market Value of this property as of July 1, 2015 was:

If you feel your assessment is too high, you have the right to seek a reduction in the future. For further information, please talk to your assessor or go to www.cattco.org/real_property. Please note that the period for filing complaints on the above assessment has passed.

Value Tax Purpose Full Value Estimate Value Exemption Exemption Tax Purpose Full Value Estimate

PROPERTY TAXI Taxing Purpose	<u>ES</u>	Total Tax Levy	% Change From Prior Year	Taxable Assessed Value or Units	Rates per \$1000 or per Unit	Tax Amount
County Tax - 2017		54,596,538	2.2	118,000.00	12.854959	1,516.89
Town Tax - 2017		486,474	0.5	118,000.00	4.152014	489.94
Arcade Fire	TOTAL	45,669	-13.8	118,000.00	.542396	64.00
If 65 or over, and this is your primary residence, you may be						
eligible for a Sr. Citizen exemption. You must apply by 3/1.						
For more information, call your assessor at 716/492-0961						

Property description(s): 21 06 03

ue
).83
1.54
2.25
١.:

TOTAL TAXES DUE

\$2,070.83

Apply For Third Party Notification By: 12/15/2017

507 Freedom Rd

CHECK BOX [] AND RETURN ENTIRE BILL FOR RECEIPT

2017 TOWN & COUNTY TAXES RECEIVER'S STUB Town of: Freedom School: Yorkshire/pioneer

Pay By: 01/31/2017 0.00

02/28/2017

03/31/2017

2,070.83 20.71 2,070.83 2,070.83 41.42

2,070.83 2,091.54

2,112.25

Bill No. 000358 044200 14.002-3-9

Bank Code

TOTAL TAXES DUE

\$2,070.83

EDELWEISS LAND, LLC 250 BAIRD ROAD FARMERSVILLE, NY 14060

Property Address:



* For Fiscal Year 01/01/2017 to 12/31/2017

* Warrant Date 01/01/2017

Bill No. Sequence No.

000359 369

1 of 1

Page No.

MAKE CHECKS PAYABLE TO:

Freedom Tax Collector 1188 Eagle Street POB 89 Sandusky, NY 14133

716-492-0961 ext 1

TO PAY IN PERSON

1188 Eagle St Mon 9:00AM-1PM Wed noon-3PM (Jan only) Thurs 12-3PM (Jan only) & 6-8

Fri 9:00AM-1PM Sat 9:00AM - Noon

Edelweiss Land, LLC 250 Baird Rd

Farmersville Stat., NY 14060

SWIS S/B/L ADDRESS & LEGAL DESCRIPTION & CK DIGIT

14.002-3-10.1 044200 Address: Freedom Rd Town of: Freedom

Yorkshire/pioneer School:

NYS Tax & Finance School District Code:

62,500

120 - Field crops Roll Sect. 1

Parcel Acreage: 46.40

Account No.

Bank Code

Estimated State Aid:

CNTY 21,300,484

TOWN 92,000

PROPERTY TAXPAYER'S BILL OF RIGHTS

The Total Assessed Value of this property is:

The Uniform Percentage of Value used to establish assessments in your municipality was: 100.00 The assessor estimates the Full Market Value of this property as of July 1, 2015 was: 62,500

If you feel your assessment is too high, you have the right to seek a reduction in the future. For further information, please talk to your assessor or go to www.cattco.org/real_property. Please note that the period for filing complaints on the above assessment has passed.

Value Tax Purpose Full Value Estimate Value Exemption Exemption Tax Purpose Full Value Estimate Ag Dist 22,461 CO/TOWN/SCH 22,461

PROPERTY TAXI Taxing Purpose	<u>ES</u>	Total Tax Levy	% Change From <u>Prior Year</u>	Taxable Assessed Value or Units	Rates per \$1000 or per Unit	Tax Amount
County Tax - 2017		54,596,538	2.2	40,039.00	12.854959	514.70
Town Tax - 2017		486,474	0.5	40,039.00	4.152014	166.24
Arcade Fire	TOTAL	45,669	-13.8	62,500.00	.542396	33.90
If 65 or over, and this is your primary residence, you may be						
eligible for a Sr. Citizen exemption. You must apply by 3/1.						

MAY BE SUBJECT TO PAYMENT UNDER AG DIST LAW UNTIL 2020

For more information, call your assessor at 716/492-0961

Property description(s): 21 06 03

Penalty/Interest	<u>Amount</u>	Total Due
0.00	714.84	714.84
7.15	714.84	721.99
14.30	714.84	729.14
	0.00 7.15	7.15 714.84

TOTAL TAXES DUE

\$714.84

Apply For Third Party Notification By: 12/15/2017

CHECK BOX [] AND RETURN ENTIRE BILL FOR RECEIPT

Bill No. 000359 2017 TOWN & COUNTY TAXES 044200 14.002-3-10.1 RECEIVER'S STUB Town of: Freedom Pay By: 01/31/2017 Bank Code 0.00 714.84 714.84 School: Yorkshire/pioneer 02/28/2017 7.15 714.84 721.99 Property Address: Freedom Rd TOTAL TAXES DUE 03/31/2017 14.30 714.84 729.14 \$714.84

Edelweiss Land, LLC 250 Baird Rd

Farmersville Stat., NY 14060



* For Fiscal Year 01/01/2017 to 12/31/2017

* Warrant Date 01/01/2017

Bill No. Sequence No.

000360

370 1 of 1

Page No.

MAKE CHECKS PAYABLE TO:

Freedom Tax Collector 1188 Eagle Street POB 89

716-492-0961 ext 1

Sandusky, NY 14133

TO PAY IN PERSON

1188 Eagle St Mon 9:00AM-1PM Wed noon-3PM (Jan only) Thurs 12-3PM (Jan only) & 6-8

Fri 9:00AM-1PM Sat 9:00AM - Noon

Edmunds Michael Warfield Katie 450 Geer Rd Chaffee, NY 14030 SWIS S/B/L ADDRESS & LEGAL DESCRIPTION & CK DIGIT

13.004-1-1.6 044200

Address: 11021 Marble Springs Rd

Town of: Freedom

School: Yorkshire/pioneer

NYS Tax & Finance School District Code:

22,100

100.00

22,100

322 - Rural vac>10 Roll Sect. 1

Parcel Acreage:

10.65

Account No. **Bank Code**

Estimated State Aid:

CNTY 21,300,484

TOWN 92,000

PROPERTY TAXPAYER'S BILL OF RIGHTS

The Total Assessed Value of this property is:

For more information, call your assessor at 716/492-0961

The Uniform Percentage of Value used to establish assessments in your municipality was: The assessor estimates the Full Market Value of this property as of July 1, 2015 was:

If you feel your assessment is too high, you have the right to seek a reduction in the future. For further information, please talk to your assessor or go to www.cattco.org/real_property. Please note that the period for filing complaints on the above assessment has passed.

Value Tax Purpose Full Value Estimate Value Exemption Exemption Tax Purpose Full Value Estimate

PROPERTY TAXES		% Change From	Taxable Assessed Value or Units	Rates per \$1000	
Taxing Purpose	Total Tax Levy	Prior Year		or per Unit	Tax Amount
County Tax - 2017	54,596,538	2.2	22,100.00	12.854959	284.09
Town Tax - 2017	486,474	0.5	22,100.00	4.152014	91.76
If 65 or over, and this is your p	orimary residence, you may be				
eligible for a Sr. Citizen exemp	ption. You must apply by 3/1.				

PENALTY SCHEDULE	Penalty/Interest	Amount	Total Due	
Due By: 01/31/2017	0.00	375.85	375.85	
02/28/2017	3.76	375.85	379.61	
03/31/2017	7.52	375.85	383.37	

TOTAL TAXES DUE

\$375.85

Apply For Third Party Notification By: 12/15/2017

CHECK BOX [] AND RETURN ENTIRE BILL FOR RECEIPT

Bill No. 000360 2017 TOWN & COUNTY TAXES 044200 13.004-1-1.6 RECEIVER'S STUB Freedom Town of: Pay By: 01/31/2017 **Bank Code** 0.00 375.85 375.85 School: Yorkshire/pioneer 02/28/2017 3.76 375.85 379.61 Property Address: 11021 Marble Springs Rd TOTAL TAXES DUE 03/31/2017 7.52 375.85 383.37 \$375.85

Edmunds Michael Warfield Katie 450 Geer Rd Chaffee, NY 14030



* For Fiscal Year 01/01/2017 to 12/31/2017

* Warrant Date 01/01/2017

Bill No. Sequence No.

000361 371

Roll Sect. 1

52,800

Page No.

1 of 1

MAKE CHECKS PAYABLE TO:

Freedom Tax Collector 1188 Eagle Street POB 89 Sandusky, NY 14133

716-492-0961 ext 1

Ag Bldg

TO PAY IN PERSON 1188 Eagle St Mon 9:00AM-1PM Wed noon-3PM (Jan only) Thurs 12-3PM (Jan only) & 6-8

Fri 9:00AM-1PM

Sat 9:00AM - Noon

School:

044200

Address:

10833 Marble Springs Rd

SWIS S/B/L ADDRESS & LEGAL DESCRIPTION & CK DIGIT

Town of: Freedom

Yorkshire/pioneer

13.004-1-27.1

NYS Tax & Finance School District Code:

113 - Cattle farm Parcel Acreage: 122.10

0201

Account No.

Bank Code

CNTY 21,300,484 **Estimated State Aid:** TOWN 92,000

PROPERTY TAXPAYER'S BILL OF RIGHTS

Edmunds Richard

Edmunds Constance PO Box 295

Delevan, NY 14042-0295

16,800 CO/TOWN/SCH

The Total Assessed Value of this property is:

212,000

100.00

The Uniform Percentage of Value used to establish assessments in your municipality was:

The assessor estimates the Full Market Value of this property as of July 1, 2015 was: 212,000 If you feel your assessment is too high, you have the right to seek a reduction in the future. For further information,

16,800

please talk to your assessor or go to www.cattco.org/real_property. Please note that the period for filing complaints on the above assessment has passed. Value Tax Purpose Full Value Estimate Exemption Exemption Value Tax Purpose Full Value Estimate 52,800 CO/TOWN/SCH

Ag Dist

PROPERTY TAXI	E <u>S</u>		% Change From	Taxable Assessed Value or Units	Rates per \$1000	
Taxing Purpose		Total Tax Levy	Prior Year		or per Unit	Tax Amount
County Tax - 2017		54,596,538	2.2	142,400.00	12.854959	1,830.55
Town Tax - 2017		486,474	0.5	142,400.00	4.152014	591.25
Delevan Fire	TOTAL	10,000	0.0	212,000.00	.422232	89.51
If 65 or over, and this is your primary residence, you may be						
eligible for a Sr. Citizen exemption. You must apply by 3/1.						

MAY BE SUBJECT TO PAYMENT UNDER RPTL 483 UNTIL 2025

For more information, call your assessor at 716/492-0961

Property description(s): 28 06 04

Penaity/Interest	<u>Amount</u>	<u> 1 otal Due</u>
0.00	2,511.31	2,511.31
25.11	2,511.31	2,536.42
50.23	2,511.31	2,561.54
	25.11	0.00 2,511.31 25.11 2,511.31

TOTAL TAXES DUE

\$2,511.31

000361

Apply For Third Party Notification By: 12/15/2017

CHECK BOX [] AND RETURN ENTIRE BILL FOR RECEIPT

Bill No. 2017 TOWN & COUNTY TAXES 044200 13.004-1-27.1 RECEIVER'S STUB Town of: Freedom Pay By: 01/31/2017 **Bank Code** 0.00 2.511.31 2.511.31 School: Yorkshire/pioneer Property Address: 10833 Marble Springs Rd

02/28/2017 25.11 2,511.31 2,536.42 TOTAL TAXES DUE 03/31/2017 50.23 2,561.54 2,511.31 \$2,511.31

Edmunds Richard Edmunds Constance PO Box 295 Delevan, NY 14042-0295



* For Fiscal Year 01/01/2017 to 12/31/2017

MAKE CHECKS PAYABLE TO:

* Warrant Date 01/01/2017

Bill No. Sequence No.

000362 372

Page No. 1 of 1

TO PAY IN PERSON

Sat 9:00AM - Noon

Freedom Tax Collector 1188 Eagle Street POB 89 Sandusky, NY 14133

716-492-0961 ext 1

1188 Eagle St Mon 9:00AM-1PM Wed noon-3PM (Jan only) Thurs 12-3PM (Jan only) & 6-8 Fri 9:00AM-1PM

Yorkshire/pioneer School:

13.004-1-1.5

Co Rd 73

Freedom

SWIS S/B/L ADDRESS & LEGAL DESCRIPTION & CK DIGIT

NYS Tax & Finance School District Code: 322 - Rural vac>10

104,100

100.00

104,100

Roll Sect. 1 Parcel Acreage: 81.05

Account No. **Bank Code**

044200

Address:

Town of:

Estimated State Aid:

CNTY 21,300,484 TOWN 92,000

Edmunds Richard R Edmunds Constance E **PO Box 295**

Delevan, NY 14042

PROPERTY TAXPAYER'S BILL OF RIGHTS

The Total Assessed Value of this property is:

The Uniform Percentage of Value used to establish assessments in your municipality was:

The assessor estimates the Full Market Value of this property as of July 1, 2015 was:

If you feel your assessment is too high, you have the right to seek a reduction in the future. For further information, please talk to your assessor or go to www.cattco.org/real_property. Please note that the period for filing complaints on the above assessment has passed.

Value Tax Purpose Full Value Estimate Value Exemption Exemption Tax Purpose Full Value Estimate Ag Dist 63,910 CO/TOWN/SCH 63,910

PROPERTY TAXI	E <u>S</u>		% Change From	Taxable Assessed Value or Units	Rates per \$1000	
Taxing Purpose		Total Tax Levy	Prior Year		or per Unit	Tax Amount
County Tax - 2017		54,596,538	2.2	40,190.00	12.854959	516.64
Town Tax - 2017		486,474	0.5	40,190.00	4.152014	166.87
Delevan Fire	TOTAL	10,000	0.0	104,100.00	.422232	43.95
If 65 or over, and this is your primary residence, you may be						
eligible for a Sr. Citizen exemption. You must apply by 3/1.						

MAY BE SUBJECT TO PAYMENT UNDER AG DIST LAW UNTIL 2020

For more information, call your assessor at 716/492-0961

Property description(s): 28/29 06 04

PENALTY SCHEDULE	Penalty/Interest	Amount	Total Due	TOTAL TAVECDIE
Due By: 01/31/2017	0.00	727.46	727.46	TOTAL TAXES DUE
02/28/2017	7.27	727.46	734.73	
03/31/2017	14.55	727.46	742.01	

\$727.46

Apply For Third Party Notification By: 12/15/2017

CHECK BOX [] AND RETURN ENTIRE BILL FOR RECEIPT

Bill No. 000362 2017 TOWN & COUNTY TAXES 044200 13.004-1-1.5 RECEIVER'S STUB Freedom Town of: 727.46 Bank Code Pay By: 01/31/2017 0.00 727.46 School: Yorkshire/pioneer 02/28/2017 7.27 727.46 734.73 Property Address: TOTAL TAXES DUE Co Rd 73 03/31/2017 14.55 727.46 742.01 \$727.46

Edmunds Richard R Edmunds Constance E PO Box 295 Delevan, NY 14042



* For Fiscal Year 01/01/2017 to 12/31/2017

* Warrant Date 01/01/2017

Bill No. Sequence No.

000363 373 1 of 1

Page No.

MAKE CHECKS PAYABLE TO:

Freedom Tax Collector 1188 Eagle Street POB 89 Sandusky, NY 14133

TO PAY IN PERSON

1188 Eagle St Mon 9:00AM-1PM Wed noon-3PM (Jan only) Thurs 12-3PM (Jan only) & 6-8 Fri 9:00AM-1PM

716-492-0961 ext 1

Sat 9:00AM - Noon

EDMUNDS RICHARD R. EDMUNDS CONSTANCE E.

PO Box 295

Delevan, NY 14042

SWIS S/B/L ADDRESS & LEGAL DESCRIPTION & CK DIGIT

13.004-1-1.1 044200 Address: 10903 Co Rd 73 Town of: Freedom

School: Yorkshire/pioneer

NYS Tax & Finance School District Code:

88,900

100.00

322 - Rural vac>10 Roll Sect. 1

Parcel Acreage: Account No.

Bank Code

CNTY 21,300,484 **Estimated State Aid:**

89.05

TOWN 92,000

PROPERTY TAXPAYER'S BILL OF RIGHTS

The Total Assessed Value of this property is:

The Uniform Percentage of Value used to establish assessments in your municipality was: The assessor estimates the Full Market Value of this property as of July 1, 2015 was:

88,900 If you feel your assessment is too high, you have the right to seek a reduction in the future. For further information, please talk to your assessor or go to www.cattco.org/real_property. Please note that the period for filing complaints

on the above assessment has passed. Value Tax Purpose Full Value Estimate Value Exemption Exemption Tax Purpose Full Value Estimate Ag Dist 53,990 CO/TOWN/SCH 53,990

PROPERTY TAXE Taxing Purpose	<u>ES</u>	Total Tax Levy	% Change From <u>Prior Year</u>	Taxable Assessed Value or Units	Rates per \$1000 or per Unit	Tax Amount
County Tax - 2017		54,596,538	2.2	34,910.00	12.854959	448.77
Town Tax - 2017		486,474	0.5	34,910.00	4.152014	144.95
Delevan Fire	TOTAL	10,000	0.0	88,900.00	.422232	37.54
If 65 or over, and this is your primary residence, you may be						
eligible for a Sr. Citizen exemption. You must apply by 3/1.						

MAY BE SUBJECT TO PAYMENT UNDER AG DIST LAW UNTIL 2020

For more information, call your assessor at 716/492-0961

Property description(s): 28/29 06 04

renaity/interest	Amount	10tai Due	TO
0.00	631.26	631.26	TO
6.31	631.26	637.57	
12.63	631.26	643.89	
	0.00 6.31	0.00 631.26 6.31 631.26	0.00 631.26 631.26 6.31 631.26 637.57

TAL TAXES DUE

\$631.26

Apply For Third Party Notification By: 12/15/2017

CHECK BOX [] AND RETURN ENTIRE BILL FOR RECEIPT

Bill No. 000363 2017 TOWN & COUNTY TAXES 044200 13.004-1-1.1 RECEIVER'S STUB Town of: Freedom Pay By: 01/31/2017 **Bank Code** 0.00 631.26 631.26 School: Yorkshire/pioneer 02/28/2017 6.31 631.26 637.57 Property Address: 10903 Co Rd 73 TOTAL TAXES DUE 631.26 03/31/2017 643.89 12.63 \$631.26

EDMUNDS RICHARD R. EDMUNDS CONSTANCE E. PO Box 295 Delevan, NY 14042



* For Fiscal Year 01/01/2017 to 12/31/2017

* Warrant Date 01/01/2017

Bill No. Sequence No.

000364 374

Page No. 1 of 1

MAKE CHECKS PAYABLE TO: Freedom Tax Collector

716-492-0961 ext 1

Sandusky, NY 14133

1188 Eagle Street POB 89

TO PAY IN PERSON

1188 Eagle St Mon 9:00AM-1PM Wed noon-3PM (Jan only) Thurs 12-3PM (Jan only) & 6-8

Fri 9:00AM-1PM Sat 9:00AM - Noon

Eiss Michael 123 Maple Dr

Bowmansville, NY 14206

SWIS S/B/L ADDRESS & LEGAL DESCRIPTION & CK DIGIT

6.003-4-18 044200 Address: Sunrise Ln Town of: Freedom

Yorkshire/pioneer School:

NYS Tax & Finance School District Code:

314 - Rural vac<10 Roll Sect. 1 Parcel Acreage: 2.06

7,800

7,800

100.00

Account No.

Bank Code

Estimated State Aid:

CNTY 21,300,484

TOWN 92,000

PROPERTY TAXPAYER'S BILL OF RIGHTS

The Total Assessed Value of this property is:

The Uniform Percentage of Value used to establish assessments in your municipality was: The assessor estimates the Full Market Value of this property as of July 1, 2015 was:

If you feel your assessment is too high, you have the right to seek a reduction in the future. For further information, please talk to your assessor or go to www.cattco.org/real_property. Please note that the period for filing complaints on the above assessment has passed.

Value Tax Purpose Full Value Estimate Value Exemption Exemption Tax Purpose Full Value Estimate

PROPERTY TAXE Taxing Purpose	<u>ES</u>	Total Tax Levy	% Change From <u>Prior Year</u>	Taxable Assessed Value or Units	Rates per \$1000 or per Unit	Tax Amount
County Tax - 2017		54,596,538	2.2	7,800.00	12.854959	100.27
Town Tax - 2017		486,474	0.5	7,800.00	4.152014	32.39
Arcade Fire	TOTAL	45,669	-13.8	7,800.00	.542396	4.23
If 65 or over, and this is your primary residence, you may be						
eligible for a Sr. Citizen exemption. You must apply by 3/1.						
For more information, call your assessor at 716/492-0961						

Roger Abell Sub Div Property description(s): 32 06 03

Penalty/Interest	<u>Amount</u>	Total Due
0.00	136.89	136.89
1.37	136.89	138.26
2.74	136.89	139.63
	0.00 1.37	0.00 136.89 1.37 136.89

TOTAL TAXES DUE

\$136.89

Apply For Third Party Notification By: 12/15/2017

CHECK BOX [] AND RETURN ENTIRE BILL FOR RECEIPT

Bill No. 2017 TOWN & COUNTY TAXES 000364 RECEIVER'S STUB 044200 6.003-4-18 Town of: Freedom Pay By: 01/31/2017 **Bank Code** 0.00 136.89 136.89 School: Yorkshire/pioneer 02/28/2017 1.37 136.89 138.26 Property Address: TOTAL TAXES DUE Sunrise Ln 03/31/2017 2.74 136.89 139.63 \$136.89

Eiss Michael 123 Maple Dr

Bowmansville, NY 14206



* For Fiscal Year 01/01/2017 to 12/31/2017

* Warrant Date 01/01/2017

Bill No. Sequence No.

000365 375

Page No.

1 of 1

MAKE CHECKS PAYABLE TO:

Freedom Tax Collector 1188 Eagle Street POB 89 Sandusky, NY 14133

716-492-0961 ext 1

TO PAY IN PERSON

Sat 9:00AM - Noon

1188 Eagle St Mon 9:00AM-1PM Wed noon-3PM (Jan only) Thurs 12-3PM (Jan only) & 6-8 Fri 9:00AM-1PM

Ekroth Robert C 10219 Pigeon Hill Rd Delevan, NY 14742

SWIS S/B/L ADDRESS & LEGAL DESCRIPTION & CK DIGIT

22.002-1-20.1 044200

Address: 10219 Pigeon Hill Rd

Town of: Freedom

School: Yorkshire/pioneer

NYS Tax & Finance School District Code:

270 - Mfg housing Roll Sect. 1 9.50

Parcel Acreage: Account No.

Bank Code

42,400

100.00

42,400

Estimated State Aid:

CNTY 21,300,484

TOWN 92,000

PROPERTY TAXPAYER'S BILL OF RIGHTS

The Total Assessed Value of this property is:

The Uniform Percentage of Value used to establish assessments in your municipality was:

The assessor estimates the Full Market Value of this property as of July 1, 2015 was:

If you feel your assessment is too high, you have the right to seek a reduction in the future. For further information, please talk to your assessor or go to www.cattco.org/real_property. Please note that the period for filing complaints on the above assessment has passed.

Exemption	<u>Value Tax Purpose</u> <u>Full Value Estimate</u>	<u>Exemption</u>	Value <u>Tax Purpose</u>	Full Value Estimate
Vetcom Cts	10,600 CO/TOWN/SCH 10,600	Vetdis Cts	6,360 CO/TOWN/SCH	6,360
Aged C/t	6,360 COUNTY 6,360	Aged C/t	6,360 TOWN	6,360

PROPERTY TAXE	<u>ES</u>		% Change From	Taxable Assessed Value or Units	Rates per \$1000	
Taxing Purpose		Total Tax Levy	Prior Year	Tunusci i zisesseu Vuitue or einius	or per Unit	Tax Amount
County Tax - 2017		54,596,538	2.2	19,080.00	12.854959	245.27
Town Tax - 2017		486,474	0.5	19,080.00	4.152014	79.22
Delevan Fire	TOTAL	10,000	0.0	42,400.00	.422232	17.90
If 65 or over, and this is your primary residence, you may be						
eligible for a Sr. Citizen exemption. You must apply by 3/1.						
For more information, call your assessor at 716/492-0961						

Property description(s): 18 06 04

Penaity/Interest	<u>Amount</u>	<u> 1 otai Due</u>
0.00	342.39	342.39
3.42	342.39	345.81
6.85	342.39	349.24
	0.00 3.42	0.00 342.39 3.42 342.39

TOTAL TAXES DUE

\$342.39

Apply For Third Party Notification By: 12/15/2017

CHECK BOX [] AND RETURN ENTIRE BILL FOR RECEIPT

Bill No. 000365 2017 TOWN & COUNTY TAXES 044200 22.002-1-20.1 RECEIVER'S STUB Town of: Freedom Pay By: 01/31/2017 **Bank Code** 0.00 342.39 342.39 School: Yorkshire/pioneer 02/28/2017 3.42 342.39 345.81 Property Address: 10219 Pigeon Hill Rd TOTAL TAXES DUE 03/31/2017 342.39 349.24 6.85 \$342.39

Ekroth Robert C 10219 Pigeon Hill Rd Delevan, NY 14742



* For Fiscal Year 01/01/2017 to 12/31/2017

* Warrant Date 01/01/2017

Bill No. Sequence No.

000366 376

Page No.

1 of 1

SWIS S/B/L ADDRESS & LEGAL DESCRIPTION & CK DIGIT

MAKE CHECKS PAYABLE TO:

Freedom Tax Collector 1188 Eagle Street POB 89 Sandusky, NY 14133

716-492-0961 ext 1

TO PAY IN PERSON

1188 Eagle St Mon 9:00AM-1PM Wed noon-3PM (Jan only) Thurs 12-3PM (Jan only) & 6-8

Fri 9:00AM-1PM Sat 9:00AM - Noon

Ellingson Gerald W 7473 Hiram Rd Lot 78 Arcade, NY 14009

13.002-1-5.1 044200

Address: 11363 Brown School House Rd

Town of: Freedom

School: Yorkshire/pioneer

NYS Tax & Finance School District Code:

44,300

100.00

312 - Vac w/imprv Roll Sect. 1

39.35

Parcel Acreage:

Account No.

Estimated State Aid:

Bank Code

CNTY 21,300,484

TOWN 92,000

PROPERTY TAXPAYER'S BILL OF RIGHTS

The Total Assessed Value of this property is:

The Uniform Percentage of Value used to establish assessments in your municipality was: The assessor estimates the Full Market Value of this property as of July 1, 2015 was:

44,300 If you feel your assessment is too high, you have the right to seek a reduction in the future. For further information, please talk to your assessor or go to www.cattco.org/real_property. Please note that the period for filing complaints

on the above assessment has passed.

For more information, call your assessor at 716/492-0961

Value Tax Purpose Full Value Estimate Value Exemption Exemption Tax Purpose Full Value Estimate Ag Distout CO/TOWN/SCH

PROPERTY TAXES		% Change From Taxa	Taxable Assessed Value or Units	Rates per \$1000		
Taxing Purpose		Total Tax Levy	Prior Year		or per Unit	Tax Amount
County Tax - 2017		54,596,538	2.2	44,300.00	12.854959	569.47
Town Tax - 2017		486,474	0.5	44,300.00	4.152014	183.93
Arcade Fire	TOTAL	45,669	-13.8	44,300.00	.542396	24.03
If 65 or over, and this is your primary residence, you may be						
eligible for a Sr. Citizen exemption. You must apply by 3/1.						

MAY BE SUBJECT TO PAYMENT UNDER AG DIST LAW UNTIL 2023

Property description(s): 14 06 04

PENALTY SCHEDULE	renaity/interest	Amount	1 otal Due
Due By: 01/31/2017	0.00	777.43	777.43
02/28/2017	7.77	777.43	785.20
03/31/2017	15.55	777.43	792.98

TOTAL TAXES DUE

\$777.43

Apply For Third Party Notification By: 12/15/2017

CHECK BOX [] AND RETURN ENTIRE BILL FOR RECEIPT

Bill No. 2017 TOWN & COUNTY TAXES 000366 044200 13.002-1-5.1 RECEIVER'S STUB Freedom Town of: Pay By: 01/31/2017 Bank Code 0.00 777.43 777.43 School: Yorkshire/pioneer 02/28/2017 7.77 777.43 785.20 Property Address: 11363 Brown School House Rd TOTAL TAXES DUE 03/31/2017 15.55 792.98 777.43 \$777.43

Ellingson Gerald W 7473 Hiram Rd Lot 78 Arcade, NY 14009



* For Fiscal Year 01/01/2017 to 12/31/2017

* Warrant Date 01/01/2017

Bill No. Sequence No.

1.47

000367 377

Page No.

377 1 of 1

MAKE CHECKS PAYABLE TO:

Freedom Tax Collector 1188 Eagle Street POB 89 Sandusky, NY 14133

716-492-0961 ext 1

TO PAY IN PERSON

1188 Eagle St Mon 9:00AM-1PM Wed noon-3PM (Jan only) Thurs 12-3PM (Jan only) & 6-8 Fei 0:00AM 1PM

Fri 9:00AM-1PM Sat 9:00AM - Noon

Elliot Rosemary W 38 E Chateau Ter Snyder, NY 14226

SWIS S/B/L ADDRESS & LEGAL DESCRIPTION & CK DIGIT

044200 6.004-1-28

Address: 11703 Scotch Rd

Town of: Freedom

School: Yorkshire/pioneer

NYS Tax & Finance School District Code:

260 - Seasonal res Roll Sect. 1

Parcel Acreage: Account No. 0802

Bank Code

Estimated State Aid: CNTY 21,300,484

73,700

100.00

73,700

TOWN 92,000

PROPERTY TAXPAYER'S BILL OF RIGHTS

The Total Assessed Value of this property is:

The Uniform Percentage of Value used to establish assessments in your municipality was:

The assessor estimates the Full Market Value of this property as of July 1, 2015 was:

If you feel your assessment is too high, you have the right to seek a reduction in the future. For further information, please talk to your assessor or go to www.cattco.org/real_property. Please note that the period for filing complaints

on the above assessment has passed.

Exemption	Value	Tax Purpose	Full Value Estimate	Exemption	<u>Value</u>	Tax Purpose	Full Value Estimate

PROPERTY TAXI Taxing Purpose	<u>ES</u>	Total Tax Levy	% Change From Prior Year	Taxable Assessed Value or Units	Rates per \$1000 or per Unit	Tax Amount
Taxing Ful pose		Total Tax Levy	Filor Tear		or per time	1 ax Amount
County Tax - 2017		54,596,538	2.2	73,700.00	12.854959	947.41
Town Tax - 2017		486,474	0.5	73,700.00	4.152014	306.00
Arcade Fire	TOTAL	45,669	-13.8	73,700.00	.542396	39.97
If 65 or over, and this is your primary residence, you may be						
eligible for a Sr. Citi	izen exemption.	You must apply by 3/1.				
For more informatio	n, call your asse	essor at 716/492-0961				

Property description(s): 07 06 03 Blooming Hill Sd Lot 46

PENALTY SCHEDULE	renaity/interest	Amount	<u> 10tai Due</u>
Due By: 01/31/2017	0.00	1,293.38	1,293.38
02/28/2017	12.93	1,293.38	1,306.31
03/31/2017	25.87	1,293.38	1,319.25

TOTAL TAXES DUE

\$1,293.38

Apply For Third Party Notification By: 12/15/2017

Freedom

Yorkshire/pioneer

11703 Scotch Rd

Taxes paid by _____CA CH

1,293,38

1,306.31

1,319.25

CHECK BOX [] AND RETURN ENTIRE BILL FOR RECEIPT

2017 TOWN & COUNTY TAXES RECEIVER'S STUB

RECEIVER'S STUB
Pay By: 01/31/2017 0.00

02/28/2017

03/31/2017

0.001,293.3812.931,293.3825.871,293.38

Bill No. 044200 000367 6.004-1-28

Bank Code

TOTAL TAXES DUE

\$1,293.38

Elliot Rosemary W 38 E Chateau Ter Snyder, NY 14226

Town of:

School:

Property Address:



* For Fiscal Year 01/01/2017 to 12/31/2017

* Warrant Date 01/01/2017

Bill No. Sequence No.

000368

1 of 1

378

Page No.

MAKE CHECKS PAYABLE TO:

Freedom Tax Collector

1188 Eagle Street POB 89 Sandusky, NY 14133

716-492-0961 ext 1

TO PAY IN PERSON

1188 Eagle St Mon 9:00AM-1PM Wed noon-3PM (Jan only) Thurs 12-3PM (Jan only) & 6-8

Fri 9:00AM-1PM Sat 9:00AM - Noon

Ellis Brandon M Ellis Katie J 925 Bray Rd Arcade, NY 14009 SWIS S/B/L ADDRESS & LEGAL DESCRIPTION & CK DIGIT

6.003-5-2.2 044200 Address: 925 Bray Rd Town of: Freedom

School: Yorkshire/pioneer

NYS Tax & Finance School District Code:

144,000

100.00

144,000

240 - Rural res Roll Sect. 1 Parcel Acreage: 14.70

Account No.

Bank Code

Estimated State Aid:

CNTY 21,300,484

TOWN 92,000

PROPERTY TAXPAYER'S BILL OF RIGHTS

The Total Assessed Value of this property is:

The Uniform Percentage of Value used to establish assessments in your municipality was: The assessor estimates the Full Market Value of this property as of July 1, 2015 was:

If you feel your assessment is too high, you have the right to seek a reduction in the future. For further information, please talk to your assessor or go to www.cattco.org/real_property. Please note that the period for filing complaints on the above assessment has passed.

Value Tax Purpose Full Value Estimate Value Exemption Exemption Tax Purpose Full Value Estimate

PROPERTY TAXI	E <u>S</u>		% Change From	Taxable Assessed Value or Units	Rates per \$1000			
Taxing Purpose		Total Tax Levy	Prior Year		or per Unit	Tax Amount		
County Tax - 2017		54,596,538	2.2	144,000.00	12.854959	1,851.11		
Town Tax - 2017		486,474	0.5	144,000.00	4.152014	597.89		
School Relevy						1,702.04		
Arcade Fire	TOTAL	45,669	-13.8	144,000.00	.542396	78.11		
If 65 or over, and this is your primary residence, you may be								
eligible for a Sr. Citi	eligible for a Sr. Citizen exemption. You must apply by 3/1.							
For more informatio	For more information, call your assessor at 716/492-0961							

Property description(s): 31 06 03

Penalty/Interest	<u>Amount</u>	Total Due
0.00	4,229.15	4,229.15
42.29	4,229.15	4,271.44
84.58	4,229.15	4,313.73
	0.00 42.29	0.00 4,229.15 42.29 4,229.15

TOTAL TAXES DUE

\$4,229.15

Apply For Third Party Notification By: 12/15/2017

CHECK BOX [] AND RETURN ENTIRE BILL FOR RECEIPT

Bill No. 000368 2017 TOWN & COUNTY TAXES 044200 RECEIVER'S STUB 6.003-5-2.2 Freedom Town of: Pay By: 01/31/2017 **Bank Code** 0.00 4,229,15 4.229.15 School: Yorkshire/pioneer 02/28/2017 42.29 4,229.15 4,271.44 Property Address: 925 Bray Rd TOTAL TAXES DUE 03/31/2017 84.58 4,229.15 4,313.73 \$4,229.15

Ellis Brandon M Ellis Katie J 925 Bray Rd Arcade, NY 14009



* For Fiscal Year 01/01/2017 to 12/31/2017

* Warrant Date 01/01/2017

Bill No. Sequence No.

000369 379

Page No. 1 of 1

MAKE CHECKS PAYABLE TO:

Freedom Tax Collector 1188 Eagle Street POB 89 Sandusky, NY 14133

716-492-0961 ext 1

TO PAY IN PERSON

Sat 9:00AM - Noon

1188 Eagle St Mon 9:00AM-1PM Wed noon-3PM (Jan only) Thurs 12-3PM (Jan only) & 6-8 Fri 9:00AM-1PM

Ellis Chad PO Box 53

Freedom, NY 14065

SWIS S/B/L ADDRESS & LEGAL DESCRIPTION & CK DIGIT

044200 6.003-3-11.6 Address: Sparks Rd Town of: Freedom

School: Yorkshire/pioneer

NYS Tax & Finance School District Code:

700

700

100.00

314 - Rural vac<10 Roll Sect. 1 Parcel Acreage: 1.70

Account No.

Bank Code

Estimated State Aid:

CNTY 21,300,484

TOWN 92,000

PROPERTY TAXPAYER'S BILL OF RIGHTS

The Total Assessed Value of this property is:

The Uniform Percentage of Value used to establish assessments in your municipality was: The assessor estimates the Full Market Value of this property as of July 1, 2015 was:

If you feel your assessment is too high, you have the right to seek a reduction in the future. For further information, please talk to your assessor or go to www.cattco.org/real_property. Please note that the period for filing complaints

on the above assessment has passed.

Exemption	Value	Tax Purpose	Full Value Estimate	Exemption	Value	Tax Purpose	Full Value Estimate
Exchiption	v aruc	Tux Turpose	I dii value Estillate	Excliption	v aruc	Tax Turpose	Tull value Estillate

PROPERTY TAXE	<u>s</u>		% Change From	Taxable Assessed Value or Units	Rates per \$1000	
Taxing Purpose		Total Tax Levy	Prior Year		or per Unit	Tax Amount
County Tax - 2017		54,596,538	2.2	700.00	12.854959	9.00
Town Tax - 2017		486,474	0.5	700.00	4.152014	2.91
Arcade Fire	TOTAL	45,669	-13.8	700.00	.542396	0.38
If 65 or over, and this	s is your primar	y residence, you may be				
eligible for a Sr. Citiz	zen exemption.	You must apply by 3/1.				
For more information	call your asse	ssor at 716/492-0961				

Ff 405.00 Property description(s): 39 06 03

Penaity/Interest	Amount	<u> 1 otal Due</u>
0.00	12.29	12.29
0.12	12.29	12.41
0.25	12.29	12.54
	0.00 0.12	0.00 12.29 0.12 12.29

TOTAL TAXES DUE

\$12.29

Apply For Third Party Notification By: 12/15/2017

CHECK BOX [] AND RETURN ENTIRE BILL FOR RECEIPT

Bill No. 000369 2017 TOWN & COUNTY TAXES 044200 6.003-3-11.6 RECEIVER'S STUB Freedom Town of: 12.29 Bank Code Pay By: 01/31/2017 0.00 12.29 School: Yorkshire/pioneer 02/28/2017 0.12 12.29 12.41 Property Address: TOTAL TAXES DUE Sparks Rd 03/31/2017 12.29 12.54 0.25 \$12.29

Ellis Chad PO Box 53

Freedom, NY 14065



* For Fiscal Year 01/01/2017 to 12/31/2017

* Warrant Date 01/01/2017

Bill No. Sequence No. Page No.

000370

Roll Sect. 1

380 1 of 1

MAKE CHECKS PAYABLE TO: TO PAY IN PERSON

Freedom Tax Collector 1188 Eagle Street POB 89 Sandusky, NY 14133

716-492-0961 ext 1

1188 Eagle St Mon 9:00AM-1PM Wed noon-3PM (Jan only) Thurs 12-3PM (Jan only) & 6-8 Fri 9:00AM-1PM

Sat 9:00AM - Noon

Address: 11652 Sparks Rd

044200

Town of: Freedom

School: Yorkshire/pioneer

6.003-3-11.8

NYS Tax & Finance School District Code:

SWIS S/B/L ADDRESS & LEGAL DESCRIPTION & CK DIGIT

240 - Rural res Parcel Acreage: 13.45

Account No.

Bank Code

CNTY 21,300,484 TOWN 92,000

Estimated State Aid:

PROPERTY TAXPAYER'S BILL OF RIGHTS

For more information, call your assessor at 716/492-0961

Ellis Chad

Vacinek Jennifer PO Box 53

Freedom, NY 14065

The Total Assessed Value of this property is:

200,100 100.00

The Uniform Percentage of Value used to establish assessments in your municipality was: The assessor estimates the Full Market Value of this property as of July 1, 2015 was: 200,100

If you feel your assessment is too high, you have the right to seek a reduction in the future. For further information, please talk to your assessor or go to www.cattco.org/real_property. Please note that the period for filing complaints on the above assessment has passed.

Value Tax Purpose Full Value Estimate Value Exemption Exemption Tax Purpose Full Value Estimate

PROPERTY TAX Taxing Purpose		Total Tax Levy	% Change From <u>Prior Year</u>	Taxable Assessed Value or Units	Rates per \$1000 or per Unit	<u>Tax Amount</u>
County Tax - 2017	7	54,596,538	2.2	200,100.00	12.854959	2,572.28
Town Tax - 2017		486,474	0.5	200,100.00	4.152014	830.82
Arcade Fire	TOTAL	45,669	-13.8	200,100.00	.542396	108.53
If 65 or over, and	this is your prima	ry residence, you may be				
eligible for a Sr. C	itizen exemption	You must apply by 3/1				

Property description(s): 39 6 3

PENALTY SCHEDULE	Penaity/Interest	<u>Amount</u>	Total Due
Due By: 01/31/2017	0.00	3,511.63	3,511.63
02/28/2017	35.12	3,511.63	3,546.75
03/31/2017	70.23	3,511.63	3,581.86

TOTAL TAXES DUE

\$3,511.63

Apply For Third Party Notification By: 12/15/2017

CHECK BOX [] AND RETURN ENTIRE BILL FOR RECEIPT

Bill No. 000370 2017 TOWN & COUNTY TAXES 044200 6.003-3-11.8 RECEIVER'S STUB Freedom Town of: Pay By: 01/31/2017 **Bank Code** 0.00 3.511.63 3.511.63 School: Yorkshire/pioneer 02/28/2017 35.12 3,511.63 3,546.75 Property Address: TOTAL TAXES DUE 11652 Sparks Rd 03/31/2017 70.23 3,581.86 3.511.63 \$3,511.63

Ellis Chad Vacinek Jennifer PO Box 53 Freedom, NY 14065



* For Fiscal Year 01/01/2017 to 12/31/2017

* Warrant Date 01/01/2017

Bill No. Sequence No.

000371 381

Page No.

1 of 1

MAKE CHECKS PAYABLE TO:

Freedom Tax Collector 1188 Eagle Street POB 89 Sandusky, NY 14133

1188 Eagle St Mon 9:00AM-1PM Wed noon-3PM (Jan only) Thurs 12-3PM (Jan only) & 6-8 Fri 9:00AM-1PM

TO PAY IN PERSON

716-492-0961 ext 1 Sat 9:00AM - Noon

> Ellis Matthew D Ellis Zan P 30 Hardy Crn. Rd Frankilinville, NY 14737

SWIS S/B/L ADDRESS & LEGAL DESCRIPTION & CK DIGIT

23.002-1-12 044200 Address: 10328 Rte 98 Town of: Freedom

Yorkshire/pioneer School:

NYS Tax & Finance School District Code:

210 - 1 Family Res Roll Sect. 1 Parcel Acreage: 1.50

Account No.

Bank Code

Estimated State Aid:

CNTY 21,300,484

TOWN 92,000

PROPERTY TAXPAYER'S BILL OF RIGHTS The Total Assessed Value of this property is:

55,000 The Uniform Percentage of Value used to establish assessments in your municipality was: 100.00 The assessor estimates the Full Market Value of this property as of July 1, 2015 was: 55,000

If you feel your assessment is too high, you have the right to seek a reduction in the future. For further information, please talk to your assessor or go to www.cattco.org/real_property. Please note that the period for filing complaints

on the above assessment has passed.

Value Tax Purpose Full Value Estimate Value Exemption Exemption Tax Purpose Full Value Estimate

PROPERTY TAXE Taxing Purpose	<u>s</u>	Total Tax Levy	% Change From <u>Prior Year</u>	Taxable Assessed Value or Units	Rates per \$1000 or per Unit	Tax Amount
County Tax - 2017		54,596,538	2.2	55,000.00	12.854959	707.02
Town Tax - 2017		486,474	0.5	55,000.00	4.152014	228.36
School Relevy						817.47
Famersville Fire	TOTAL	18,920	-6.8	55,000.00	.922197	50.72
If 65 or over, and this	s is your prima	ry residence, you may be				

eligible for a Sr. Citizen exemption. You must apply by 3/1. For more information, call your assessor at 716/492-0961 Taxes from one or more prior levies remain due and owing. For payment information contact the County Treasurers Office at 716/701-3296 or 716/938-2290.

CONTINUED FAILURE TO PAY ALL OF THE TAXES LEVIED AGAINST THE

PROPERTY WILL RESULT IN THE LOSS OF YOUR PROPERTY.

Property description(s): 18 06 03

PENALTY SCHEDULE	Penalty/Interest	Amount	Total Due
Due By: 01/31/2017	0.00	1,803.57	1,803.57
02/28/2017	18.04	1,803.57	1,821.61
03/31/2017	36.07	1,803.57	1,839.64

TOTAL TAXES DUE

\$1,803.57

000371

23.002-1-12

Apply For Third Party Notification By: 12/15/2017

10328 Rte 98

CHECK BOX [] AND RETURN ENTIRE BILL FOR RECEIPT

2017 TOWN & COUNTY TAXES RECEIVER'S STUB Town of: Freedom Pay By: 01/31/2017 0.00 1.803.57 School: Yorkshire/pioneer

1.803.57 02/28/2017 18.04 1,803.57 1,821.61 1,839.64 03/31/2017 1,803.57 36.07

TOTAL TAXES DUE \$1,803.57 ** Prior Taxes Due **

Bill No.

044200

Bank Code

Ellis Matthew D Ellis Zan P 30 Hardy Crn. Rd Frankilinville, NY 14737

Property Address:



* For Fiscal Year 01/01/2017 to 12/31/2017

* Warrant Date 01/01/2017

Bill No. Sequence No.

000372

Page No.

382 1 of 1

MAKE CHECKS PAYABLE TO:

Freedom Tax Collector 1188 Eagle Street POB 89 Sandusky, NY 14133

716-492-0961 ext 1

TO PAY IN PERSON

1188 Eagle St Mon 9:00AM-1PM Wed noon-3PM (Jan only) Thurs 12-3PM (Jan only) & 6-8

Fri 9:00AM-1PM Sat 9:00AM - Noon

Ellis Robert M 114 Hagerdon Rd Freedom, NY 14065

SWIS S/B/L ADDRESS & LEGAL DESCRIPTION & CK DIGIT

6.004-1-37.4 044200 Address: Hagerdon Rd Town of: Freedom

School: Yorkshire/pioneer

NYS Tax & Finance School District Code:

13.500

100.00

13.500

322 - Rural vac>10 Roll Sect. 1 **Parcel Dimensions:** 395.80 X 0.00

Account No. 1302 **Bank Code** 032

Estimated State Aid:

CNTY 21,300,484

TOWN 92,000

PROPERTY TAXPAYER'S BILL OF RIGHTS

The Total Assessed Value of this property is:

The Uniform Percentage of Value used to establish assessments in your municipality was: The assessor estimates the Full Market Value of this property as of July 1, 2015 was:

If you feel your assessment is too high, you have the right to seek a reduction in the future. For further information, please talk to your assessor or go to www.cattco.org/real_property. Please note that the period for filing complaints on the above assessment has passed.

For more information, call your assessor at 716/492-0961

Value Tax Purpose Full Value Estimate Value Exemption Exemption Tax Purpose Full Value Estimate

PROPERTY TAXES Taxing Purpose		Total Tax Levy	% Change From <u>Prior Year</u>	Taxable Assessed Value or Units	Rates per \$1000 or per Unit	Tax Amount
County Tax - 2017		54,596,538	2.2	13,500.00	12.854959	173.54
Town Tax - 2017		486,474	0.5	13,500.00	4.152014	56.05
Arcade Fire	TOTAL	45,669	-13.8	13,500.00	.542396	7.32
If 65 or over, and this is your primary residence, you may be						
eligible for a Sr. Citizen exemption. You must apply by 3/1.						

Property description(s): 06 06 03

Penaity/Interest	Amount	<u> 1 otai Due</u>
0.00	236.91	236.91
2.37	236.91	239.28
4.74	236.91	241.65
	0.00 2.37	0.00 236.91 2.37 236.91

TOTAL TAXES DUE

\$236.91

Apply For Third Party Notification By: 12/15/2017

CHECK BOX [] AND RETURN ENTIRE BILL FOR RECEIPT

Bill No. 000372 2017 TOWN & COUNTY TAXES 044200 6.004-1-37.4 RECEIVER'S STUB Town of: Freedom Pay By: 01/31/2017 Bank Code 032 0.00 236.91 236.91 School: Yorkshire/pioneer 02/28/2017 2.37 236.91 239.28 Property Address: TOTAL TAXES DUE Hagerdon Rd 03/31/2017 4.74 236.91 241.65 \$236.91

Ellis Robert M 114 Hagerdon Rd Freedom, NY 14065



* For Fiscal Year 01/01/2017 to 12/31/2017

* Warrant Date 01/01/2017

Bill No. Sequence No.

000373 383

Page No. 1 of 1

MAKE CHECKS PAYABLE TO:

Freedom Tax Collector 1188 Eagle Street POB 89 Sandusky, NY 14133

716-492-0961 ext 1

TO PAY IN PERSON

1188 Eagle St Mon 9:00AM-1PM Wed noon-3PM (Jan only) Thurs 12-3PM (Jan only) & 6-8 Fri 9:00AM-1PM

Sat 9:00AM - Noon

Ellis Robert M 114 Hagerdon Rd Freedom, NY 14065

SWIS S/B/L ADDRESS & LEGAL DESCRIPTION & CK DIGIT

6.004-1-37.7 044200 Address: 114 Hagerdon Rd Town of: Freedom

School: Yorkshire/pioneer

NYS Tax & Finance School District Code: 117 - Horse farm Roll Sect. 1

Parcel Dimensions: 600.00 X 0.00

Account No. 1320 **Bank Code** 032

Estimated State Aid:

289,300

100.00

289,300

CNTY 21,300,484

TOWN 92,000

PROPERTY TAXPAYER'S BILL OF RIGHTS

The Total Assessed Value of this property is:

The Uniform Percentage of Value used to establish assessments in your municipality was: The assessor estimates the Full Market Value of this property as of July 1, 2015 was:

If you feel your assessment is too high, you have the right to seek a reduction in the future. For further information, please talk to your assessor or go to www.cattco.org/real_property. Please note that the period for filing complaints on the above assessment has passed.

Value Tax Purpose Full Value Estimate Value Exemption Exemption Tax Purpose Full Value Estimate

PROPERTY TAXE Taxing Purpose	<u>ES</u>	Total Tax Levy	% Change From <u>Prior Year</u>	Taxable Assessed Value or Units	Rates per \$1000 or per Unit	Tax Amount
County Tax - 2017		54,596,538	2.2	289,300.00	12.854959	3,718.94
Town Tax - 2017		486,474	0.5	289,300.00	4.152014	1,201.18
Arcade Fire	TOTAL	45,669	-13.8	289,300.00	.542396	156.92
If 65 or over, and the	If 65 or over, and this is your primary residence, you may be					
eligible for a Sr. Citizen exemption. You must apply by 3/1.						
For more informatio	n, call your asse	essor at 716/492-0961				

Property description(s): 06 06 03

PENALTY SCHEDULE	Penaity/Interest	<u>Amount</u>	<u> 1 otai Due</u>
Due By: 01/31/2017	0.00	5,077.04	5,077.04
02/28/2017	50.77	5,077.04	5,127.81
03/31/2017	101.54	5,077.04	5,178.58

TOTAL TAXES DUE

\$5,077.04

Apply For Third Party Notification By: 12/15/2017

CHECK BOX [] AND RETURN ENTIRE BILL FOR RECEIPT

Bill No. 000373 2017 TOWN & COUNTY TAXES 044200 6.004-1-37.7 RECEIVER'S STUB Town of: Freedom Pay By: 01/31/2017 Bank Code 032 0.00 5,077.04 5,077.04 School: Yorkshire/pioneer 02/28/2017 50.77 5,077.04 5,127.81 Property Address: TOTAL TAXES DUE 114 Hagerdon Rd 5,077.04 03/31/2017 101.54 5,178.58 \$5,077.04

Ellis Robert M 114 Hagerdon Rd Freedom, NY 14065



* For Fiscal Year 01/01/2017 to 12/31/2017

* Warrant Date 01/01/2017

Bill No. Sequence No. Page No.

000374 384

1 of 1

MAKE CHECKS PAYABLE TO:

Freedom Tax Collector 1188 Eagle Street POB 89 Sandusky, NY 14133

716-492-0961 ext 1

TO PAY IN PERSON

1188 Eagle St Mon 9:00AM-1PM Wed noon-3PM (Jan only) Thurs 12-3PM (Jan only) & 6-8 Fri 9:00AM-1PM

Sat 9:00AM - Noon

Ellis Robert M 114 Hagerdon Rd Freedom, NY 14065

SWIS S/B/L ADDRESS & LEGAL DESCRIPTION & CK DIGIT

6.004-1-37.10 044200 Address: Hagerdon Rd Town of: Freedom

School: Yorkshire/pioneer

NYS Tax & Finance School District Code:

500

500

100.00

314 - Rural vac<10 Roll Sect. 1 **Parcel Dimensions:** 121.00 X 100.00

Account No. 1327 **Bank Code** 032

Estimated State Aid:

CNTY 21,300,484

TOWN 92,000

PROPERTY TAXPAYER'S BILL OF RIGHTS

The Total Assessed Value of this property is:

The Uniform Percentage of Value used to establish assessments in your municipality was: The assessor estimates the Full Market Value of this property as of July 1, 2015 was:

If you feel your assessment is too high, you have the right to seek a reduction in the future. For further information, please talk to your assessor or go to www.cattco.org/real_property. Please note that the period for filing complaints on the above assessment has passed.

Value Tax Purpose Full Value Estimate Value Exemption Exemption Tax Purpose Full Value Estimate

PROPERTY TAXI	ES		% Change From	Taxable Assessed Value or Units	Rates per \$1000		
Taxing Purpose		Total Tax Levy	Prior Year	Tunusci i zisesseu Vuitue or einius	or per Unit	Tax Amount	
County Tax - 2017		54,596,538	2.2	500.00	12.854959	6.43	
Town Tax - 2017		486,474	0.5	500.00	4.152014	2.08	
Arcade Fire	TOTAL	45,669	-13.8	500.00	.542396	0.27	
If 65 or over, and th	If 65 or over, and this is your primary residence, you may be						
eligible for a Sr. Citizen exemption. You must apply by 3/1.							
For more information	on, call your asso	essor at 716/492-0961					

Property description(s): 06/07 06 03

PENALTY SCHEDULE	Penalty/Interest	Amount	Total Due	TOTAL
Due By: 01/31/2017	0.00	8.78	8.78	TOTAL
02/28/2017	0.09	8.78	8.87	
03/31/2017	0.18	8.78	8.96	

L TAXES DUE

\$8.78

Apply For Third Party Notification By: 12/15/2017

CHECK BOX [] AND RETURN ENTIRE BILL FOR RECEIPT

Bill No. 000374 2017 TOWN & COUNTY TAXES 044200 6.004-1-37.10 RECEIVER'S STUB Town of: Freedom Pay By: 01/31/2017 Bank Code 032 0.00 8.78 8.78 School: Yorkshire/pioneer 02/28/2017 0.09 8.78 8.87 Property Address: TOTAL TAXES DUE Hagerdon Rd 03/31/2017 0.18 8.78 8.96 \$8.78

Ellis Robert M 114 Hagerdon Rd Freedom, NY 14065



* For Fiscal Year 01/01/2017 to 12/31/2017

MAKE CHECKS PAYABLE TO:

* Warrant Date 01/01/2017

Bill No. Sequence No.

Page No.

000375

385 1 of 1

SWIS S/B/L ADDRESS & LEGAL DESCRIPTION & CK DIGIT TO PAY IN PERSON

Freedom Tax Collector 1188 Eagle Street POB 89 Sandusky, NY 14133

1188 Eagle St Mon 9:00AM-1PM Wed noon-3PM (Jan only) Thurs 12-3PM (Jan only) & 6-8

Town of: Freedom School: Yorkshire/pioneer

044200

Address:

716-492-0961 ext 1

Fri 9:00AM-1PM Sat 9:00AM - Noon

NYS Tax & Finance School District Code:

210 - 1 Family Res

6.003-5-5.2

865 Bray Rd

Roll Sect. 1

Parcel Acreage:

1.40

Account No.

Bank Code

Estimated State Aid:

CNTY 21,300,484 TOWN 92,000

PROPERTY TAXPAYER'S BILL OF RIGHTS

Ellis Roger P

Ellis Deborah L 865 Bray Rd

Arcade, NY 14009

The Total Assessed Value of this property is:

78,300

78,300

100.00

The Uniform Percentage of Value used to establish assessments in your municipality was: The assessor estimates the Full Market Value of this property as of July 1, 2015 was:

If you feel your assessment is too high, you have the right to seek a reduction in the future. For further information, please talk to your assessor or go to www.cattco.org/real_property. Please note that the period for filing complaints on the above assessment has passed.

Value Tax Purpose Full Value Estimate Value Exemption Exemption Tax Purpose Full Value Estimate

PROPERTY TAXI Taxing Purpose	<u>ES</u>	Total Tax Levy	% Change From <u>Prior Year</u>	Taxable Assessed Value or Units	Rates per \$1000 or per Unit	Tax Amount	
County Tax - 2017		54,596,538	2.2	78,300.00	12.854959	1,006.54	
Town Tax - 2017		486,474	0.5	78,300.00	4.152014	325.10	
Arcade Fire	TOTAL	45,669	-13.8	78,300.00	.542396	42.47	
If 65 or over, and the	If 65 or over, and this is your primary residence, you may be						
eligible for a Sr. Citizen exemption. You must apply by 3/1.							
For more informatio	n, call your asse	essor at 716/492-0961					

Property description(s): 32 06 03

PENALIX	SCHEDULE	renaity/interest	<u>Amount</u>	1 otai Due
Due By: (01/31/2017	0.00	1,374.11	1,374.11
(02/28/2017	13.74	1,374.11	1,387.85
(03/31/2017	27.48	1,374.11	1,401.59

TOTAL TAXES DUE

\$1,374.11

Apply For Third Party Notification By: 12/15/2017

CHECK BOX [] AND RETURN ENTIRE BILL FOR RECEIPT

Bill No. 000375 2017 TOWN & COUNTY TAXES 044200 RECEIVER'S STUB 6.003-5-5.2 Freedom Town of: Pay By: 01/31/2017 **Bank Code** 0.00 1.374.11 1.374.11 School: Yorkshire/pioneer 02/28/2017 13.74 1,374.11 1,387.85 Property Address: 865 Bray Rd TOTAL TAXES DUE 03/31/2017 27.48 1,374.11 1,401.59 \$1,374.11

Ellis Roger P Ellis Deborah L 865 Bray Rd Arcade, NY 14009



* For Fiscal Year 01/01/2017 to 12/31/2017

* Warrant Date 01/01/2017

Bill No. Sequence No.

000376 387

Page No. 1 of 1

MAKE CHECKS PAYABLE TO:

Freedom Tax Collector 1188 Eagle Street POB 89 Sandusky, NY 14133

716-492-0961 ext 1

TO PAY IN PERSON

Sat 9:00AM - Noon

1188 Eagle St Mon 9:00AM-1PM Wed noon-3PM (Jan only) Thurs 12-3PM (Jan only) & 6-8 Fri 9:00AM-1PM

Ellis James and Joyce 1381 Blakeley Road East Aurora, NY 14052

SWIS S/B/L ADDRESS & LEGAL DESCRIPTION & CK DIGIT

6.003-1-30 044200 Address: 11821 Rte 98 Town of: Freedom

School: Yorkshire/pioneer

NYS Tax & Finance School District Code:

68,000

100.00

68,000

280 - Res Multiple Roll Sect. 1 **Parcel Dimensions:** 185.00 X 167.00

Account No.

Bank Code

Estimated State Aid:

CNTY 21,300,484

TOWN 92,000

PROPERTY TAXPAYER'S BILL OF RIGHTS

The Total Assessed Value of this property is:

The Uniform Percentage of Value used to establish assessments in your municipality was: The assessor estimates the Full Market Value of this property as of July 1, 2015 was:

If you feel your assessment is too high, you have the right to seek a reduction in the future. For further information, please talk to your assessor or go to www.cattco.org/real_property. Please note that the period for filing complaints

on the above assessment has passed.

For more information, call your assessor at 716/492-0961

Value Tax Purpose Full Value Estimate Value Exemption Exemption Tax Purpose Full Value Estimate

PROPERTY TAX	<u>ES</u>		% Change From	Taxable Assessed Value or Units	Rates per \$1000	
Taxing Purpose		Total Tax Levy	Prior Year		or per Unit	Tax Amount
County Tax - 2017		54,596,538	2.2	68,000.00	12.854959	874.14
Town Tax - 2017		486,474	0.5	68,000.00	4.152014	282.34
Arcade Fire	TOTAL	45,669	-13.8	68,000.00	.542396	36.88
If 65 or over, and this is your primary residence, you may be						
eligible for a Sr. Ci	tizen exemption.	You must apply by 3/1.				

Property description(s): 07		06 04	Trlr-Apt-Barn		
PENALT	Y SCHEDULE	Penalty/Interest	Amount	Total Due	
Due By:	01/31/2017	0.00	1,193.36	1,193.36	
	02/28/2017	11.93	1,193.36	1,205.29	
	03/31/2017	23.87	1,193.36	1,217.23	

TOTAL TAXES DUE

\$1,193.36

Apply For Third Party Notification By: 12/15/2017

CHECK BOX [] AND RETURN ENTIRE BILL FOR RECEIPT

Bill No. 000376 2017 TOWN & COUNTY TAXES 044200 RECEIVER'S STUB 6.003-1-30 Town of: Freedom Pay By: 01/31/2017 **Bank Code** 0.00 1.193.36 1.193.36 School: Yorkshire/pioneer 02/28/2017 11.93 1,193.36 1,205.29 Property Address: 11821 Rte 98 TOTAL TAXES DUE 03/31/2017 1,193.36 1,217.23 23.87 \$1,193.36

Ellis James and Joyce 1381 Blakeley Road East Aurora, NY 14052



* For Fiscal Year 01/01/2017 to 12/31/2017

* Warrant Date 01/01/2017

Bill No. Sequence No.

Page No.

000377

388 1 of 1

MAKE CHECKS PAYABLE TO:

Freedom Tax Collector 1188 Eagle Street POB 89 Sandusky, NY 14133

716-492-0961 ext 1

TO PAY IN PERSON

Sat 9:00AM - Noon

1188 Eagle St Mon 9:00AM-1PM Wed noon-3PM (Jan only) Thurs 12-3PM (Jan only) & 6-8 Fri 9:00AM-1PM

Ellwood Kavlee A 11698 Sparks Rd Freedom, NY 14065

SWIS S/B/L ADDRESS & LEGAL DESCRIPTION & CK DIGIT

6.003-3-11.2 044200 Address: 11698 Sparks Rd Town of: Freedom

School: Yorkshire/pioneer NYS Tax & Finance School District Code:

210 - 1 Family Res Roll Sect. 1

Parcel Acreage: 2.35

103,900

100.00

103,900

Account No.

Bank Code

Estimated State Aid:

CNTY 21,300,484

TOWN 92,000

PROPERTY TAXPAYER'S BILL OF RIGHTS

The Total Assessed Value of this property is:

The Uniform Percentage of Value used to establish assessments in your municipality was: The assessor estimates the Full Market Value of this property as of July 1, 2015 was:

If you feel your assessment is too high, you have the right to seek a reduction in the future. For further information, please talk to your assessor or go to www.cattco.org/real_property. Please note that the period for filing complaints on the above assessment has passed.

Value Tax Purpose Full Value Estimate Value Exemption Exemption Tax Purpose Full Value Estimate

PROPERTY TAX Taxing Purpose	<u>ES</u>	Total Tax Levy	% Change From <u>Prior Year</u>	Taxable Assessed Value or Units	Rates per \$1000 or per Unit	Tax Amount
County Tax - 2017		54,596,538	2.2	103,900.00	12.854959	1,335.63
Town Tax - 2017		486,474	0.5	103,900.00	4.152014	431.39
Arcade Fire	TOTAL	45,669	-13.8	103,900.00	.542396	56.35
If 65 or over, and th	If 65 or over, and this is your primary residence, you may be					
eligible for a Sr. Citizen exemption. You must apply by 3/1.						
For more information	on, call your asse	essor at 716/492-0961				

Property description(s): 39 06 03

PENALIX	SCHEDULE	renaity/interest	Amount	Total Due
Due By: 0	1/31/2017	0.00	1,823.37	1,823.37
0	2/28/2017	18.23	1,823.37	1,841.60
0	03/31/2017	36.47	1,823.37	1,859.84

TOTAL TAXES DUE

\$1,823.37

Apply For Third Party Notification By: 12/15/2017

CHECK BOX [] AND RETURN ENTIRE BILL FOR RECEIPT

Bill No. 000377 2017 TOWN & COUNTY TAXES 044200 6.003-3-11.2 RECEIVER'S STUB Town of: Freedom Pay By: 01/31/2017 **Bank Code** 0.00 1.823.37 1.823.37 School: Yorkshire/pioneer 02/28/2017 18.23 1,823.37 1,841.60 Property Address: 11698 Sparks Rd TOTAL TAXES DUE 03/31/2017 1,823.37 1,859.84 36.47 \$1,823.37

Ellwood Kaylee A 11698 Sparks Rd Freedom, NY 14065



* For Fiscal Year 01/01/2017 to 12/31/2017

* Warrant Date 01/01/2017

Bill No. Sequence No.

000378

Roll Sect. 1

Page No. 1 of 1

389

MAKE CHECKS PAYABLE TO:

Freedom Tax Collector 1188 Eagle Street POB 89 Sandusky, NY 14133

716-492-0961 ext 1

TO PAY IN PERSON

Sat 9:00AM - Noon

1188 Eagle St Mon 9:00AM-1PM Wed noon-3PM (Jan only) Thurs 12-3PM (Jan only) & 6-8 Fri 9:00AM-1PM

Elv Jeffrev S Ely Joanne M 10368 Elton Rd Delevan, NY 14042

SWIS S/B/L ADDRESS & LEGAL DESCRIPTION & CK DIGIT

22.002-1-3.3 044200

Address: 10452 Delevan-Elton Rd

Town of: Freedom

School: Yorkshire/pioneer

NYS Tax & Finance School District Code:

210 - 1 Family Res Parcel Acreage: 1.80

129,500

Account No. **Bank Code** 017

Estimated State Aid:

CNTY 21,300,484

TOWN 92,000

PROPERTY TAXPAYER'S BILL OF RIGHTS

The Total Assessed Value of this property is:

The Uniform Percentage of Value used to establish assessments in your municipality was: 100.00 The assessor estimates the Full Market Value of this property as of July 1, 2015 was: 129,500

If you feel your assessment is too high, you have the right to seek a reduction in the future. For further information, please talk to your assessor or go to www.cattco.org/real_property. Please note that the period for filing complaints

on the above assessment has passed.

For more information, call your assessor at 716/492-0961

Value Tax Purpose Full Value Estimate Value Exemption Exemption Tax Purpose Full Value Estimate

PROPERTY TAXES Taxing Purpose	<u>S</u>	Total Tax Levy	% Change From <u>Prior Year</u>	Taxable Assessed Value or Units	Rates per \$1000 or per Unit	Tax Amount
County Tax - 2017		54,596,538	2.2	129,500.00	12.854959	1,664.72
Town Tax - 2017		486,474	0.5	129,500.00	4.152014	537.69
Delevan Fire	TOTAL	10,000	0.0	129,500.00	.422232	54.68
If 65 or over, and this is your primary residence, you may be eligible for a Sr. Citizen exemption. You must apply by 3/1.						

Property description(s): 26 06 04

PENALT	Y SCHEDULE	Penaity/Interest	<u>Amount</u>	Total Due
Due By:	01/31/2017	0.00	2,257.09	2,257.09
	02/28/2017	22.57	2,257.09	2,279.66
	03/31/2017	45.14	2,257.09	2,302.23

TOTAL TAXES DUE

\$2,257.09

Apply For Third Party Notification By: 12/15/2017

CHECK BOX [] AND RETURN ENTIRE BILL FOR RECEIPT

Bill No. 000378 2017 TOWN & COUNTY TAXES 044200 22.002-1-3.3 RECEIVER'S STUB Town of: Freedom Pay By: 01/31/2017 Bank Code 017 0.00 2,257.09 2,257.09 School: Yorkshire/pioneer 02/28/2017 22.57 2,257.09 2,279.66 Property Address: 10452 Delevan-Elton Rd TOTAL TAXES DUE 2,257.09 03/31/2017 45.14 2,302.23 \$2,257.09

Ely Jeffrey S Ely Joanne M 10368 Elton Rd Delevan, NY 14042



* For Fiscal Year 01/01/2017 to 12/31/2017

* Warrant Date 01/01/2017

Bill No. Sequence No.

000379

Page No.

390 1 of 1

MAKE CHECKS PAYABLE TO:

Freedom Tax Collector 1188 Eagle Street POB 89 Sandusky, NY 14133

716-492-0961 ext 1

Wed noon-3PM (Jan only) Thurs 12-3PM (Jan only) & 6-8

> Fri 9:00AM-1PM Sat 9:00AM - Noon

TO PAY IN PERSON

1188 Eagle St Mon 9:00AM-1PM

School:

Yorkshire/pioneer **NYS Tax & Finance School District Code:** 210 - 1 Family Res Roll Sect. 1

SWIS S/B/L ADDRESS & LEGAL DESCRIPTION & CK DIGIT

2084 Cheeseman Hill Rd

22.002-2-8.4

Freedom

Parcel Dimensions: 248.00 X 150.00

Account No.

Bank Code

044200

Address:

Town of:

CNTY 21,300,484 **Estimated State Aid:**

TOWN 92,000

82,800

100.00

PROPERTY TAXPAYER'S BILL OF RIGHTS

Emerling Mark R

Osborne Jessica L 2084 Cheeseman Hill Rd

Delevan, NY 14042

The Total Assessed Value of this property is:

The Uniform Percentage of Value used to establish assessments in your municipality was: The assessor estimates the Full Market Value of this property as of July 1, 2015 was:

82,800 If you feel your assessment is too high, you have the right to seek a reduction in the future. For further information, please talk to your assessor or go to www.cattco.org/real_property. Please note that the period for filing complaints

on the above assessment has passed.

For more information, call your assessor at 716/492-0961

Value Tax Purpose Full Value Estimate Value Exemption Exemption Tax Purpose Full Value Estimate

PROPERTY TAX Taxing Purpose	<u>ES</u>	Total Tax Levy	% Change From <u>Prior Year</u>	Taxable Assessed Value or Units	Rates per \$1000 or per Unit	Tax Amount		
County Tax - 2017		54,596,538	2.2	82,800.00	12.854959	1,064.39		
Town Tax - 2017		486,474	0.5	82,800.00	4.152014	343.79		
Delevan Fire	TOTAL	10,000	0.0	82,800.00	.422232	34.96		
If 65 or over, and this is your primary residence, you may be								
eligible for a Sr. Cit	eligible for a Sr. Citizen exemption. You must apply by 3/1.							

Property description(s): 10 06 04

PENALTY SCHEDULE	renaity/interest	Amount	10tai Due
Due By: 01/31/2017	0.00	1,443.14	1,443.14
02/28/2017	14.43	1,443.14	1,457.57
03/31/2017	28.86	1,443.14	1,472.00

TOTAL TAXES DUE

\$1,443.14

Apply For Third Party Notification By: 12/15/2017

CHECK BOX [] AND RETURN ENTIRE BILL FOR RECEIPT

Bill No. 000379 2017 TOWN & COUNTY TAXES 044200 22.002-2-8.4 RECEIVER'S STUB Town of: Freedom Pay By: 01/31/2017 **Bank Code** 0.00 1,443.14 1,443.14 School: Yorkshire/pioneer 02/28/2017 14.43 1,443.14 1,457.57 Property Address: 2084 Cheeseman Hill Rd TOTAL TAXES DUE 03/31/2017 28.86 1,443.14 1,472.00 \$1,443.14

Emerling Mark R Osborne Jessica L 2084 Cheeseman Hill Rd Delevan, NY 14042



* For Fiscal Year 01/01/2017 to 12/31/2017

* Warrant Date 01/01/2017

Bill No. Sequence No.

000380 391 1 of 1

Page No.

MAKE CHECKS PAYABLE TO:

Freedom Tax Collector 1188 Eagle Street POB 89 Sandusky, NY 14133

716-492-0961 ext 1

TO PAY IN PERSON

1188 Eagle St Mon 9:00AM-1PM Wed noon-3PM (Jan only) Thurs 12-3PM (Jan only) & 6-8 Fri 9:00AM-1PM

Fri 9:00AM-1PM Sat 9:00AM - Noon

Emerling Robert Emerling Dolleen 10294 Delevan-Elton Rd Delevan, NY 14042

SWIS S/B/L ADDRESS & LEGAL DESCRIPTION & CK DIGIT

 044200
 22.002-1-13.2

 Address:
 Elton Rd

 Town of:
 Freedom

School: Yorkshire/pioneer

NYS Tax & Finance School District Code:

97,900

100.00

97,900

210 - 1 Family Res **Roll Sect.** 1

Parcel Acreage: 2.30 Account No. 1223 Bank Code 017

Estimated State Aid:

CNTY 21,300,484

TOWN 92,000

PROPERTY TAXPAYER'S BILL OF RIGHTS

The Total Assessed Value of this property is:

For more information, call your assessor at 716/492-0961

The **Uniform Percentage of Value** used to establish assessments in your municipality was:

The assessor estimates the **Full Market Value** of this property **as of July 1, 2015 was:**

If you feel your assessment is too high, you have the right to seek a reduction in the future. For further information, please talk to your assessor or go to www.cattco.org/real_property. Please note that the period for filing complaints on the above assessment has passed.

Exemption Value Tax Purpose Full Value Estimate Exemption Value Tax Purpose Full Value Estimate

PROPERTY TAXE	<u>S</u>		% Change From	Taxable Assessed Value or Units	Rates per \$1000			
Taxing Purpose		Total Tax Levy	Prior Year		or per Unit	Tax Amount		
County Tax - 2017		54,596,538	2.2	97,900.00	12.854959	1,258.50		
Town Tax - 2017		486,474	0.5	97,900.00	4.152014	406.48		
Delevan Fire	TOTAL	10,000	0.0	97,900.00	.422232	41.34		
If 65 or over, and this is your primary residence, you may be								
eligible for a Sr. Citiz	eligible for a Sr. Citizen exemption. You must apply by 3/1.							

Property description(s): 18 06 04

Penalty/Interest	<u>Amount</u>	Total Due
0.00	1,706.32	1,706.32
17.06	1,706.32	1,723.38
34.13	1,706.32	1,740.45
	0.00 17.06	0.00 1,706.32 17.06 1,706.32

TOTAL TAXES DUE

\$1,706.32

Apply For Third Party Notification By: 12/15/2017

Taxes paid by _____CA CI

CHECK BOX [] AND RETURN ENTIRE BILL FOR RECEIPT

Bill No. 000380 2017 TOWN & COUNTY TAXES 044200 22.002-1-13.2 RECEIVER'S STUB Town of: Freedom Pay By: 01/31/2017 Bank Code 017 0.00 1,706.32 1,706.32 School: Yorkshire/pioneer 02/28/2017 17.06 1,706.32 1,723.38 Property Address: Elton Rd TOTAL TAXES DUE 03/31/2017 34.13 1,706.32 1,740.45 \$1,706.32

Emerling Robert Emerling Dolleen 10294 Delevan-Elton Rd Delevan, NY 14042



* For Fiscal Year 01/01/2017 to 12/31/2017

* Warrant Date 01/01/2017

Bill No. Sequence No.

Page No.

000381

392 1 of 1

MAKE CHECKS PAYABLE TO:

Freedom Tax Collector 1188 Eagle Street POB 89 Sandusky, NY 14133

716-492-0961 ext 1

TO PAY IN PERSON

1188 Eagle St Mon 9:00AM-1PM Wed noon-3PM (Jan only) Thurs 12-3PM (Jan only) & 6-8

Fri 9:00AM-1PM Sat 9:00AM - Noon

Empfield Brad Empfield Tammy 6 Traceway Rd Lancaster, NY 14086 SWIS S/B/L ADDRESS & LEGAL DESCRIPTION & CK DIGIT

6.003-2-42.1 044200 Address: Green Rd Town of: Freedom

Yorkshire/pioneer School:

NYS Tax & Finance School District Code:

44,200

100.00

44,200

322 - Rural vac>10 Roll Sect. 1 Parcel Acreage: 43.80

Account No. 0263

Bank Code

Estimated State Aid:

CNTY 21,300,484

TOWN 92,000

PROPERTY TAXPAYER'S BILL OF RIGHTS The Total Assessed Value of this property is:

The Uniform Percentage of Value used to establish assessments in your municipality was: The assessor estimates the Full Market Value of this property as of July 1, 2015 was:

If you feel your assessment is too high, you have the right to seek a reduction in the future. For further information, please talk to your assessor or go to www.cattco.org/real_property. Please note that the period for filing complaints

on the above assessment has passed.

Value Tax Purpose Full Value Estimate Value Exemption Exemption Tax Purpose Full Value Estimate

PROPERTY TAXI Taxing Purpose	ES	Total Tax Levy	% Change From <u>Prior Year</u>	Taxable Assessed Value or Units	Rates per \$1000 or per Unit	Tax Amount
County Tax - 2017		54,596,538	2.2	44,200.00	12.854959	568.19
Town Tax - 2017		486,474	0.5	44,200.00	4.152014	183.52
Arcade Fire	TOTAL	45,669	-13.8	44,200.00	.542396	23.97
If 65 or over, and this is your primary residence, you may be						

eligible for a Sr. Citizen exemption. You must apply by 3/1. For more information, call your assessor at 716/492-0961

Property description(s): 07 06 04

PENALTY SCHEDULE	Penalty/Interest	Amount	Total Due
Due By: 01/31/2017	0.00	775.68	775.68
02/28/2017	7.76	775.68	783.44
03/31/2017	15.51	775.68	791.19

TOTAL TAXES DUE

\$775.68

000381

Apply For Third Party Notification By: 12/15/2017

Yorkshire/pioneer

Green Rd

CHECK BOX [] AND RETURN ENTIRE BILL FOR RECEIPT

2017 TOWN & COUNTY TAXES RECEIVER'S STUB Freedom

Pay By: 01/31/2017 0.00 775.68 775.68 02/28/2017 7.76 775.68 783.44 03/31/2017 15.51 775.68 791.19

TOTAL TAXES DUE \$775.68

044200 6.003-2-42.1

Bill No.

Bank Code

Empfield Brad Empfield Tammy 6 Traceway Rd Lancaster, NY 14086

Town of:

School:

Property Address:



* For Fiscal Year 01/01/2017 to 12/31/2017

* Warrant Date 01/01/2017

Bill No. Sequence No.

000382 393

1 of 1

Page No.

MAKE CHECKS PAYABLE TO:

Freedom Tax Collector 1188 Eagle Street POB 89 Sandusky, NY 14133

716-492-0961 ext 1

TO PAY IN PERSON

Sat 9:00AM - Noon

1188 Eagle St Mon 9:00AM-1PM Wed noon-3PM (Jan only) Thurs 12-3PM (Jan only) & 6-8 Fri 9:00AM-1PM

Erick Thomas W 1726 Cheney Rd Freedom, NY 14065

SWIS S/B/L ADDRESS & LEGAL DESCRIPTION & CK DIGIT

044200 13.002-1-27.2 Address: 1726 Cheney Rd Freedom

School: Yorkshire/pioneer

NYS Tax & Finance School District Code:

75,000

100.00

75,000

210 - 1 Family Res Roll Sect. 1
Parcel Acreage: 1.75

Parcel Acreage: 1. Account No. 1071 Bank Code 017

Estimated State Aid:

CNTY 21,300,484

TOWN 92,000

PROPERTY TAXPAYER'S BILL OF RIGHTS

The Total Assessed Value of this property is:

For more information, call your assessor at 716/492-0961

The **Uniform Percentage of Value** used to establish assessments in your municipality was:

The assessor estimates the **Full Market Value** of this property **as of July 1, 2015 was:**

If you feel your assessment is too high, you have the right to seek a reduction in the future. For further information, please talk to your assessor or go to www.cattco.org/real_property. Please note that the period for filing complaints on the above assessment has passed.

Total Due

1,316.20 1,329.36 1,342.52

Exemption Value Tax Purpose Full Value Estimate Exemption Value Tax Purpose Full Value Estimate

PROPERTY TAX	<u>ES</u>		% Change From	Taxable Assessed Value or Units	Rates per \$1000			
Taxing Purpose		Total Tax Levy	Prior Year		or per Unit	Tax Amount		
County Tax - 2017		54,596,538	2.2	75,000.00	12.854959	964.12		
Town Tax - 2017		486,474	0.5	75,000.00	4.152014	311.40		
Arcade Fire	TOTAL	45,669	-13.8	75,000.00	.542396	40.68		
If 65 or over, and this is your primary residence, you may be								
eligible for a Sr. Ci	eligible for a Sr. Citizen exemption. You must apply by 3/1.							

Property description(s): 14		06 04	iarage/small Bldg
PENALT	Y SCHEDULE	Penalty/Interes	st Amount
Due By:	01/31/2017	0.00	1,316.20
	02/28/2017	13.16	1,316.20
	03/31/2017	26.32	1,316.20

TOTAL TAXES DUE

\$1,316.20

Taxes paid by CA CH

CHECK BOX [] AND RETURN ENTIRE BILL FOR RECEIPT

Bill No. 000382 2017 TOWN & COUNTY TAXES 044200 13.002-1-27.2 RECEIVER'S STUB Town of: Freedom Pay By: 01/31/2017 Bank Code 017 0.00 1.316.20 1.316.20 School: Yorkshire/pioneer 02/28/2017 13.16 1,316.20 1,329.36 Property Address: TOTAL TAXES DUE 1726 Cheney Rd 03/31/2017 26.32 1,316.20 1,342.52 \$1,316.20

Erick Thomas W 1726 Cheney Rd Freedom, NY 14065



Apply For Third Party Notification By: 12/15/2017

* For Fiscal Year 01/01/2017 to 12/31/2017

* Warrant Date 01/01/2017

Bill No. Sequence No.

7.75

000383

Page No.

394 1 of 1

MAKE CHECKS PAYABLE TO:

Freedom Tax Collector 1188 Eagle Street POB 89 Sandusky, NY 14133

716-492-0961 ext 1

TO PAY IN PERSON

1188 Eagle St Mon 9:00AM-1PM Wed noon-3PM (Jan only) Thurs 12-3PM (Jan only) & 6-8

Fri 9:00AM-1PM Sat 9:00AM - Noon

Esposito Rodney J Esposito

Joseph 36854 State Rte 12 E Clayton, NY 13624

SWIS S/B/L ADDRESS & LEGAL DESCRIPTION & CK DIGIT

14.001-1-7.1 044200 Address: 1562 Cheney Rd

Town of: Freedom

School: Yorkshire/pioneer

NYS Tax & Finance School District Code:

20,300

100.00

312 - Vac w/imprv Roll Sect. 1

Parcel Acreage: Account No. 0117

Bank Code

Estimated State Aid:

CNTY 21,300,484

TOWN 92,000

PROPERTY TAXPAYER'S BILL OF RIGHTS

The Total Assessed Value of this property is: The Uniform Percentage of Value used to establish assessments in your municipality was:

The assessor estimates the Full Market Value of this property as of July 1, 2015 was: 20,300 If you feel your assessment is too high, you have the right to seek a reduction in the future. For further information, please talk to your assessor or go to www.cattco.org/real_property. Please note that the period for filing complaints

on the above assessment has passed.

For more information, call your assessor at 716/492-0961

Value Tax Purpose Full Value Estimate Value Full Value Estimate Exemption Exemption Tax Purpose

PROPERTY TAX Taxing Purpose	<u>ES</u>	Total Tax Levy	% Change From <u>Prior Year</u>	Taxable Assessed Value or Units	Rates per \$1000 or per Unit	Tax Amount	
County Tax - 2017		54,596,538	2.2	20,300.00	12.854959	260.96	
Town Tax - 2017		486,474	0.5	20,300.00	4.152014	84.29	
Arcade Fire	TOTAL	45,669	-13.8	20,300.00	.542396	11.01	
If 65 or over, and this is your primary residence, you may be							
eligible for a Sr. Citizen exemption. You must apply by 3/1.							

Property description(s): 06 06 03

Penaity/Interest	<u>Amount</u>	1 otai Due	
0.00	356.26	356.26	
3.56	356.26	359.82	
7.13	356.26	363.39	
	0.00 3.56	3.56 356.26	

TOTAL TAXES DUE

\$356.26

Apply For Third Party Notification By: 12/15/2017

CHECK BOX [] AND RETURN ENTIRE BILL FOR RECEIPT

Bill No. 000383 2017 TOWN & COUNTY TAXES 044200 14.001-1-7.1 RECEIVER'S STUB Freedom Town of: Pay By: 01/31/2017 **Bank Code** 0.00 356.26 356.26 School: Yorkshire/pioneer 02/28/2017 3.56 356.26 359.82 Property Address: 1562 Cheney Rd TOTAL TAXES DUE 03/31/2017 7.13 356.26 363.39 \$356.26

Esposito Rodney J Esposito Joseph 36854 State Rte 12 E Clayton, NY 13624



* For Fiscal Year 01/01/2017 to 12/31/2017

* Warrant Date 01/01/2017

Bill No. Sequence No. Page No.

000384 396

1 of 1

MAKE CHECKS PAYABLE TO:

Freedom Tax Collector 1188 Eagle Street POB 89 Sandusky, NY 14133

716-492-0961 ext 1

TO PAY IN PERSON

Sat 9:00AM - Noon

1188 Eagle St Mon 9:00AM-1PM Wed noon-3PM (Jan only) Thurs 12-3PM (Jan only) & 6-8 Fri 9:00AM-1PM

Esposito Rodney J 1384 Eagle St Arcade, NY 14009 SWIS S/B/L ADDRESS & LEGAL DESCRIPTION & CK DIGIT

14.001-1-7.2 044200 Address: Cheney Rd Town of: Freedom

School: Yorkshire/pioneer

NYS Tax & Finance School District Code:

5,000

314 - Rural vac<10 Roll Sect. 1

1.40

Parcel Acreage: Account No.

Bank Code

Estimated State Aid:

CNTY 21,300,484

TOWN 92,000

PROPERTY TAXPAYER'S BILL OF RIGHTS

The Total Assessed Value of this property is:

The Uniform Percentage of Value used to establish assessments in your municipality was: 100.00 The assessor estimates the Full Market Value of this property as of July 1, 2015 was: 5,000

If you feel your assessment is too high, you have the right to seek a reduction in the future. For further information, please talk to your assessor or go to www.cattco.org/real_property. Please note that the period for filing complaints on the above assessment has passed.

Value Tax Purpose Full Value Estimate Value Exemption Exemption Tax Purpose Full Value Estimate

PROPERTY TAX	<u>ES</u>		% Change From	Taxable Assessed Value or Units	Rates per \$1000	
Taxing Purpose		Total Tax Levy	Prior Year	14.40.02 1155.05500 (41.40 01 01.415	or per Unit	Tax Amount
County Tax - 2017		54,596,538	2.2	5,000.00	12.854959	64.27
Town Tax - 2017		486,474	0.5	5,000.00	4.152014	20.76
Arcade Fire	TOTAL	45,669	-13.8	5,000.00	.542396	2.71
If 65 or over, and this is your primary residence, you may be						
eligible for a Sr. Ci	tizen exemption	You must apply by 3/1.				

For more information, call your assessor at 716/492-0961 Taxes from one or more prior levies remain due and owing. For payment information contact the County Treasurers Office at 716/701-3296 or 716/938-2290.

CONTINUED FAILURE TO PAY ALL OF THE TAXES LEVIED AGAINST THE PROPERTY WILL RESULT IN THE LOSS OF YOUR PROPERTY.

Property description(s): 140

Penaity/Interest	Amount	<u> 1 otal Due</u>	,
0.00	87.74	87.74	
0.88	87.74	88.62	
1.75	87.74	89.49	
	0.00 0.88	0.00 87.74 0.88 87.74	0.00 87.74 87.74 0.88 87.74 88.62

TOTAL TAXES DUE

\$87.74

Apply For Third Party Notification By: 12/15/2017

CHECK BOX [] AND RETURN ENTIRE BILL FOR RECEIPT

Bill No. 2017 TOWN & COUNTY TAXES 000384 044200 14.001-1-7.2 RECEIVER'S STUB Town of: Freedom Pay By: 01/31/2017 Bank Code 0.00 87.74 87.74 School: Yorkshire/pioneer 02/28/2017 0.88 87.74 88.62 Property Address: TOTAL TAXES DUE Cheney Rd \$87.74

Esposito Rodney J 1384 Eagle St Arcade, NY 14009 03/31/2017 1.75 87.74 89.49

** Prior Taxes Due **



* For Fiscal Year 01/01/2017 to 12/31/2017

MAKE CHECKS PAYABLE TO:

* Warrant Date 01/01/2017

Bill No. Sequence No.

Page No.

000385

397 1 of 1

SWIS S/B/L ADDRESS & LEGAL DESCRIPTION & CK DIGIT TO PAY IN PERSON 14.019-1-15

Freedom Tax Collector 1188 Eagle Street POB 89 Sandusky, NY 14133

716-492-0961 ext 1

1188 Eagle St Mon 9:00AM-1PM Wed noon-3PM (Jan only) Thurs 12-3PM (Jan only) & 6-8 Fri 9:00AM-1PM

Sat 9:00AM - Noon

Town of: Freedom

044200

Address:

School: Yorkshire/pioneer NYS Tax & Finance School District Code:

> 210 - 1 Family Res Roll Sect. 1 **Parcel Dimensions:** 86.00 X 110.00

10574 Crystal Lake Rd

Account No.

Bank Code

CNTY 21,300,484 **Estimated State Aid:**

58,000

TOWN 92,000

PROPERTY TAXPAYER'S BILL OF RIGHTS

For more information, call your assessor at 716/492-0961

Evans Albert

Evans Karen 7781 Ridge Rd

Gasport, NY 14067

The Total Assessed Value of this property is: The Uniform Percentage of Value used to establish assessments in your municipality was: The assessor estimates the Full Market Value of this property as of July 1, 2015 was:

100.00 58,000

If you feel your assessment is too high, you have the right to seek a reduction in the future. For further information, please talk to your assessor or go to www.cattco.org/real_property. Please note that the period for filing complaints on the above assessment has passed.

Value Tax Purpose Full Value Estimate Value Exemption Exemption Tax Purpose Full Value Estimate

PROPERTY TAXES	PROPERTY TAXES		% Change From Taxable Assessed Value or Units		Rates per \$1000	
Taxing Purpose		Total Tax Levy	Prior Year		or per Unit	Tax Amount
County Tax - 2017		54,596,538	2.2	58,000.00	12.854959	745.59
Town Tax - 2017		486,474	0.5	58,000.00	4.152014	240.82
Famersville Fire	TOTAL	18,920	-6.8	58,000.00	.922197	53.49
If 65 or over, and this is your primary residence, you may be						
eligible for a Sr. Citizen exemption. You must apply by 3/1.						

Property description(s): 19 06 03

Penaity/Interest	Amount	<u> 1 otai Due</u>
0.00	1,039.90	1,039.90
10.40	1,039.90	1,050.30
20.80	1,039.90	1,060.70
	0.00 10.40	0.00 1,039.90 10.40 1,039.90

TOTAL TAXES DUE

\$1,039.90

Apply For Third Party Notification By: 12/15/2017

CHECK BOX [] AND RETURN ENTIRE BILL FOR RECEIPT

Bill No. 000385 2017 TOWN & COUNTY TAXES 044200 RECEIVER'S STUB 14.019-1-15 Freedom Town of: Pay By: 01/31/2017 **Bank Code** 0.00 1.039.90 1.039.90 School: Yorkshire/pioneer 02/28/2017 10.40 1,039.90 1,050.30 Property Address: TOTAL TAXES DUE 10574 Crystal Lake Rd 20.80 03/31/2017 1,039.90 1,060.70 \$1,039.90

Evans Albert Evans Karen 7781 Ridge Rd Gasport, NY 14067



* For Fiscal Year 01/01/2017 to 12/31/2017

* Warrant Date 01/01/2017

Bill No. Sequence No.

Page No.

000386

398 1 of 1

MAKE CHECKS PAYABLE TO:

Freedom Tax Collector 1188 Eagle Street POB 89 Sandusky, NY 14133

716-492-0961 ext 1

TO PAY IN PERSON

1188 Eagle St Mon 9:00AM-1PM Wed noon-3PM (Jan only) Thurs 12-3PM (Jan only) & 6-8

Fri 9:00AM-1PM Sat 9:00AM - Noon

Evrard Richard C Evrard Tina M 294 Ward Rd

North Tonawanda, NY 14120

SWIS S/B/L ADDRESS & LEGAL DESCRIPTION & CK DIGIT

14.004-1-18.7 044200

Address: East County Line Rd

Town of: Freedom Cuba-Rush Cent School:

NYS Tax & Finance School District Code:

73.500

100.00

73.500

260 - Seasonal res Roll Sect. 1

Parcel Acreage: 29.53

Account No. 1385

Estimated State Aid:

Bank Code

CNTY 21,300,484

TOWN 92,000

PROPERTY TAXPAYER'S BILL OF RIGHTS

The Total Assessed Value of this property is:

The Uniform Percentage of Value used to establish assessments in your municipality was: The assessor estimates the Full Market Value of this property as of July 1, 2015 was:

If you feel your assessment is too high, you have the right to seek a reduction in the future. For further information, please talk to your assessor or go to www.cattco.org/real_property. Please note that the period for filing complaints

on the above assessment has passed.

Value Tax Purpose Full Value Estimate Value Exemption Exemption Tax Purpose Full Value Estimate

PROPERTY TAXES		% Change From	Taxable Assessed Value or Units	Rates per \$1000	
Taxing Purpose	Total Tax Levy	Prior Year		or per Unit	Tax Amount
County Tax - 2017	54,596,538	2.2	73,500.00	12.854959	944.84
Town Tax - 2017	486,474	0.5	73,500.00	4.152014	305.17
Arcade Fire TOTAL	45,669	-13.8	73,500.00	.542396	39.87
If 65 or over, and this is your primary residence, you may be					
eligible for a Sr. Citizen exemption	n. You must apply by 3/1.				
For more information, call your ass	sessor at 716/492-0961				

Property of	description(s): 02/0	03 06 03 L/p	704-557	Ff 660.00
PENALT	Y SCHEDULE	Penalty/Interest	Amount	Total Due
Due By:	01/31/2017	0.00	1,289.88	1,289.88
	02/28/2017	12.90	1,289.88	1,302.78
	03/31/2017	25.80	1.289.88	1.315.68

TOTAL TAXES DUE

\$1,289.88

Apply For Third Party Notification By: 12/15/2017

East County Line Rd

CHECK BOX [] AND RETURN ENTIRE BILL FOR RECEIPT

2017 TOWN & COUNTY TAXES RECEIVER'S STUB Freedom Town of: School: Cuba-Rush Cent

Pay By: 01/31/2017 02/28/2017

03/31/2017

0.00 1,289,88 12.90 1,289.88 25.80 1,289.88

Bill No. 1,289.88

1,302.78

1,315.68

000386 044200 14.004-1-18.7

Bank Code

TOTAL TAXES DUE

\$1,289.88

Evrard Richard C Evrard Tina M 294 Ward Rd North Tonawanda, NY 14120

Property Address:



* For Fiscal Year 01/01/2017 to 12/31/2017

* Warrant Date 01/01/2017

Bill No. Sequence No.

000387

399

Page No. 1 of 1

MAKE CHECKS PAYABLE TO:

Freedom Tax Collector 1188 Eagle Street POB 89 Sandusky, NY 14133

716-492-0961 ext 1

TO PAY IN PERSON

1188 Eagle St Mon 9:00AM-1PM Wed noon-3PM (Jan only) Thurs 12-3PM (Jan only) & 6-8 Fri 9:00AM-1PM

Sat 9:00AM - Noon

Ewell Randolph B 362 Taunton Pl Buffalo, NY 14216

SWIS S/B/L ADDRESS & LEGAL DESCRIPTION & CK DIGIT

14.001-2-15 044200 Address: Eagle St (Off) Town of: Freedom

School: Yorkshire/pioneer

NYS Tax & Finance School District Code: 260 - Seasonal res Roll Sect. 1

43,600

100.00

43,600

Parcel Acreage: 1.43

Account No.

Bank Code

Estimated State Aid:

CNTY 21,300,484

TOWN 92,000

PROPERTY TAXPAYER'S BILL OF RIGHTS

The Total Assessed Value of this property is:

The Uniform Percentage of Value used to establish assessments in your municipality was:

The assessor estimates the Full Market Value of this property as of July 1, 2015 was:

If you feel your assessment is too high, you have the right to seek a reduction in the future. For further information, please talk to your assessor or go to www.cattco.org/real_property. Please note that the period for filing complaints on the above assessment has passed.

Value Tax Purpose Full Value Estimate Value Exemption Exemption Tax Purpose Full Value Estimate

PROPERTY TAX	<u>ES</u>		% Change From	Taxable Assessed Value or Units	Rates per \$1000	
Taxing Purpose		Total Tax Levy	<u>Prior Year</u>		<u>or per Unit</u>	Tax Amount
County Tax - 2017		54,596,538	2.2	43,600.00	12.854959	560.48
Town Tax - 2017		486,474	0.5	43,600.00	4.152014	181.03
School Relevy						648.03
Arcade Fire	TOTAL	45,669	-13.8	43,600.00	.542396	23.65
If 65 or over, and this is your primary residence, you may be						
eligible for a Sr. Citizen exemption. You must apply by 3/1.						
For more information	on, call your asse	essor at 716/492-0961				

Property description(s): 38 06 03

Penaity/Interest	<u>Amount</u>	<u> 1 otai Due</u>
0.00	1,413.19	1,413.19
14.13	1,413.19	1,427.32
28.26	1,413.19	1,441.45
	0.00 14.13	0.00 1,413.19 14.13 1,413.19

TOTAL TAXES DUE

\$1,413.19

Apply For Third Party Notification By: 12/15/2017

CHECK BOX [] AND RETURN ENTIRE BILL FOR RECEIPT

Bill No. 2017 TOWN & COUNTY TAXES 000387 044200 RECEIVER'S STUB 14.001-2-15 Town of: Freedom Pay By: 01/31/2017 **Bank Code** 0.00 1,413,19 1,413,19 School: Yorkshire/pioneer 02/28/2017 14.13 1,413.19 1,427.32 Property Address: Eagle St (Off) TOTAL TAXES DUE 03/31/2017 28.26 1,413.19 1,441.45 \$1,413.19

Ewell Randolph B 362 Taunton Pl Buffalo, NY 14216



* For Fiscal Year 01/01/2017 to 12/31/2017

* Warrant Date 01/01/2017

Bill No. Sequence No.

000388

400 1 of 1

Page No.

MAKE CHECKS PAYABLE TO:

Freedom Tax Collector 1188 Eagle Street POB 89 Sandusky, NY 14133

716-492-0961 ext 1

TO PAY IN PERSON

1188 Eagle St Mon 9:00AM-1PM Wed noon-3PM (Jan only) Thurs 12-3PM (Jan only) & 6-8 Fri 9:00AM-1PM

Sat 9:00AM - Noon

Evsaman Douglas D Eysaman Arlene 11279 North Rd Freedom, NY 14065

SWIS S/B/L ADDRESS & LEGAL DESCRIPTION & CK DIGIT

14.002-1-4.2 044200 Address: 11279 North Rd Town of: Freedom

Yorkshire/pioneer School:

NYS Tax & Finance School District Code:

112,900

100.00

112,900

210 - 1 Family Res Roll Sect. 1

Parcel Acreage: 6.10 Account No.

Bank Code

Estimated State Aid:

CNTY 21,300,484

TOWN 92,000

PROPERTY TAXPAYER'S BILL OF RIGHTS

The Total Assessed Value of this property is:

For more information, call your assessor at 716/492-0961

The Uniform Percentage of Value used to establish assessments in your municipality was:

The assessor estimates the Full Market Value of this property as of July 1, 2015 was:

If you feel your assessment is too high, you have the right to seek a reduction in the future. For further information, please talk to your assessor or go to www.cattco.org/real_property. Please note that the period for filing complaints on the above assessment has passed.

Value Tax Purpose Full Value Estimate Exemption Exemption Value Tax Purpose Full Value Estimate 11,290 CO/TOWN/SCH Vetdis Cts 11,290 Vetcom Cts 20,000 CO/TOWN/SCH 20,000

PROPERTY TAX	<u>ES</u>		% Change From	Taxable Assessed Value or Units	Rates per \$1000		
Taxing Purpose		Total Tax Levy	Prior Year		or per Unit	Tax Amount	
County Tax - 2017		54,596,538	2.2	81,610.00	12.854959	1,049.09	
Town Tax - 2017		486,474	0.5	81,610.00	4.152014	338.85	
Arcade Fire	TOTAL	45,669	-13.8	112,900.00	.542396	61.24	
If 65 or over, and this is your primary residence, you may be							
eligible for a Sr. Ci	eligible for a Sr. Citizen exemption. You must apply by 3/1.						

Ff 240.50 Property description(s): 14 06 03

PENALTY SCHEDULE	Penalty/Interest	Amount	Total Due
Due By: 01/31/2017	0.00	1,449.18	1,449.18
02/28/2017	14.49	1,449.18	1,463.67
03/31/2017	28.98	1,449.18	1,478.16

TOTAL TAXES DUE

\$1,449.18

Apply For Third Party Notification By: 12/15/2017

CHECK BOX [] AND RETURN ENTIRE BILL FOR RECEIPT

Bill No. 000388 2017 TOWN & COUNTY TAXES 044200 14.002-1-4.2 RECEIVER'S STUB Town of: Freedom Pay By: 01/31/2017 **Bank Code** 0.00 1,449.18 1,449.18 School: Yorkshire/pioneer 02/28/2017 14.49 1,449.18 1,463.67 Property Address: 11279 North Rd TOTAL TAXES DUE 1,449.18 03/31/2017 28.98 1,478.16 \$1,449.18

Eysaman Douglas D Eysaman Arlene 11279 North Rd Freedom, NY 14065



* For Fiscal Year 01/01/2017 to 12/31/2017

* Warrant Date 01/01/2017

Bill No. Sequence No.

000389 401

Page No.

1 of 1

MAKE CHECKS PAYABLE TO:

Freedom Tax Collector 1188 Eagle Street POB 89 Sandusky, NY 14133

716-492-0961 ext 1

TO PAY IN PERSON

Sat 9:00AM - Noon

1188 Eagle St Mon 9:00AM-1PM Wed noon-3PM (Jan only) Thurs 12-3PM (Jan only) & 6-8 Fri 9:00AM-1PM

Fafara Michael J Fafara Deborah 11821 Bixby Hill Rd Arcade, NY 14009

SWIS S/B/L ADDRESS & LEGAL DESCRIPTION & CK DIGIT

5.004-1-7 044200

Address: 11821 Bixby Hill Rd

Town of: Freedom

School: Yorkshire/pioneer

NYS Tax & Finance School District Code:

223,000

100.00

223,000

210 - 1 Family Res Roll Sect. 1

Parcel Acreage: 7.74 Account No. 0498 **Bank Code** 017

Estimated State Aid:

CNTY 21,300,484

TOWN 92,000

PROPERTY TAXPAYER'S BILL OF RIGHTS

The Total Assessed Value of this property is:

The Uniform Percentage of Value used to establish assessments in your municipality was: The assessor estimates the Full Market Value of this property as of July 1, 2015 was:

If you feel your assessment is too high, you have the right to seek a reduction in the future. For further information, please talk to your assessor or go to www.cattco.org/real_property. Please note that the period for filing complaints on the above assessment has passed.

For more information, call your assessor at 716/492-0961

Value Tax Purpose Full Value Estimate Value Exemption Exemption Tax Purpose Full Value Estimate Cw_15_vet/ 12,000 COUNTY 12,000

PROPERTY TAXES			% Change From Taxable Assessed Value or Units		Rates per \$1000	
Taxing Purpose		Total Tax Levy	Prior Year	Tunusci i zisesseu Vuitue or einius	or per Unit	Tax Amount
County Tax - 2017		54,596,538	2.2	211,000.00	12.854959	2,712.40
Town Tax - 2017		486,474	0.5	223,000.00	4.152014	925.90
Arcade Fire	TOTAL	45,669	-13.8	223,000.00	.542396	120.95
If 65 or over, and this is your primary residence, you may be						
eligible for a Sr. Ci	tizen exemption	. You must apply by 3/1.				

Property description(s): 32 06 04

Penalty/Interest	<u>Amount</u>	Total Due
0.00	3,759.25	3,759.25
37.59	3,759.25	3,796.84
75.19	3,759.25	3,834.44
	0.00 37.59	0.00 3,759.25 37.59 3,759.25

TOTAL TAXES DUE

\$3,759.25

Apply For Third Party Notification By: 12/15/2017

CHECK BOX [] AND RETURN ENTIRE BILL FOR RECEIPT

Bill No. 000389 2017 TOWN & COUNTY TAXES RECEIVER'S STUB 044200 5.004-1-7 Town of: Freedom Pay By: 01/31/2017 Bank Code 017 0.00 3,759.25 3,759,25 School: Yorkshire/pioneer 02/28/2017 37.59 3,759.25 3,796.84 Property Address: 11821 Bixby Hill Rd TOTAL TAXES DUE 03/31/2017 75.19 3,759.25 3,834.44 \$3,759.25

Fafara Michael J Fafara Deborah 11821 Bixby Hill Rd Arcade, NY 14009



* For Fiscal Year 01/01/2017 to 12/31/2017

* Warrant Date 01/01/2017

Bill No. Sequence No.

000390 402

Page No.

1 of 1

MAKE CHECKS PAYABLE TO:

Freedom Tax Collector 1188 Eagle Street POB 89 Sandusky, NY 14133

716-492-0961 ext 1

TO PAY IN PERSON

1188 Eagle St Mon 9:00AM-1PM Wed noon-3PM (Jan only) Thurs 12-3PM (Jan only) & 6-8 Fri 9:00AM-1PM

Sat 9:00AM - Noon

Fahv Alex S 11081 Galen Hill Rd Freedom, NY 14065

SWIS S/B/L ADDRESS & LEGAL DESCRIPTION & CK DIGIT

14.005-2-46 044200 Address: 1538 Pratt Rd Town of: Freedom

Yorkshire/pioneer School:

NYS Tax & Finance School District Code: Roll Sect. 1

123,900

100.00

123,900

210 - 1 Family Res Parcel Acreage: 3.95 0766

Account No.

Bank Code

Estimated State Aid:

CNTY 21,300,484

TOWN 92,000

PROPERTY TAXPAYER'S BILL OF RIGHTS

The Total Assessed Value of this property is:

The Uniform Percentage of Value used to establish assessments in your municipality was: The assessor estimates the Full Market Value of this property as of July 1, 2015 was:

If you feel your assessment is too high, you have the right to seek a reduction in the future. For further information, please talk to your assessor or go to www.cattco.org/real_property. Please note that the period for filing complaints

on the above assessment has passed.

Exemption	Value	Tax Purpose	Full Value Estimate	Exemption	Value	Tax Purpose	Full Value Estimate
------------------	-------	-------------	---------------------	------------------	-------	-------------	---------------------

PROPERTY TAXES Taxing Purpose		Total Tax Levy	% Change From Prior Year	Taxable Assessed Value or Units	Rates per \$1000 or per Unit	Tax Amount	
Turing Turpose		Total Tax Devy	THO TCUL		or per cine	I WA THIIOUILE	
County Tax - 2017		54,596,538	2.2	123,900.00	12.854959	1,592.73	
Town Tax - 2017		486,474	0.5	123,900.00	4.152014	514.43	
Arcade Fire	TOTAL	45,669	-13.8	123,900.00	.542396	67.20	
If 65 or over, and this i	s your primary	y residence, you may be					
eligible for a Sr. Citizen exemption. You must apply by 3/1.							
For more information,	For more information, call your assessor at 716/492-0961						

Property description(s): 38 06 03

PENALTY SCHEDULE	renaity/interest	Amount	1 otal Due
Due By: 01/31/2017	0.00	2,174.36	2,174.36
02/28/2017	21.74	2,174.36	2,196.10
03/31/2017	43.49	2,174.36	2,217.85

TOTAL TAXES DUE

\$2,174.36

Apply For Third Party Notification By: 12/15/2017

CHECK BOX [] AND RETURN ENTIRE BILL FOR RECEIPT

Bill No. 000390 2017 TOWN & COUNTY TAXES 044200 RECEIVER'S STUB 14.005-2-46 Town of: Freedom Pay By: 01/31/2017 **Bank Code** 0.00 2.174.36 2.174.36 School: Yorkshire/pioneer 02/28/2017 21.74 2,174.36 2,196.10 1538 Pratt Rd Property Address: TOTAL TAXES DUE 03/31/2017 2,174.36 2,217.85 43.49 \$2,174.36

Fahy Alex S 11081 Galen Hill Rd Freedom, NY 14065



* For Fiscal Year 01/01/2017 to 12/31/2017

* Warrant Date 01/01/2017

Bill No. Sequence No.

000391 403

Page No. 1 of 1

MAKE CHECKS PAYABLE TO:

Freedom Tax Collector 1188 Eagle Street POB 89 Sandusky, NY 14133

716-492-0961 ext 1

TO PAY IN PERSON

Sat 9:00AM - Noon

1188 Eagle St Mon 9:00AM-1PM Wed noon-3PM (Jan only) Thurs 12-3PM (Jan only) & 6-8 Fri 9:00AM-1PM

Fahy John 1521 Cheney Road Freedom, NY 14065

SWIS S/B/L ADDRESS & LEGAL DESCRIPTION & CK DIGIT

6.003-1-19 044200 Address: 11762 Rte 98 Town of: Freedom

School: Yorkshire/pioneer

NYS Tax & Finance School District Code: 210 - 1 Family Res Roll Sect. 1

Parcel Dimensions: 133.00 X 305.00

76,300

76,300

Account No.

Bank Code

Estimated State Aid:

CNTY 21,300,484

TOWN 92,000

PROPERTY TAXPAYER'S BILL OF RIGHTS

The Total Assessed Value of this property is:

The Uniform Percentage of Value used to establish assessments in your municipality was: 100.00 The assessor estimates the Full Market Value of this property as of July 1, 2015 was:

If you feel your assessment is too high, you have the right to seek a reduction in the future. For further information, please talk to your assessor or go to www.cattco.org/real_property. Please note that the period for filing complaints on the above assessment has passed.

For more information, call your assessor at 716/492-0961

Value Tax Purpose Full Value Estimate Value Exemption Exemption Tax Purpose Full Value Estimate

PROPERTY TAXES <u>Taxing Purpose</u>	<u>To</u> :	tal Tax Levy	% Change From <u>Prior Year</u>	Taxable Assessed Value or Units	Rates per \$1000 or per Unit	Tax Amount
County Tax - 2017		54,596,538	2.2	76,300.00	12.854959	980.83
Town Tax - 2017		486,474	0.5	76,300.00	4.152014	316.80
School Relevy						695.80
Arcade Fire 7	ΓΟΤΑL	45,669	-13.8	76,300.00	.542396	41.38
If 65 or over, and this is your primary residence, you may be						
eligible for a Sr. Citizen	exemption. You r	nust apply by 3/1.				

Property description(s): 07 06 04

renaity/interest	Amount	<u> 1 otai Due</u>
0.00	2,034.81	2,034.81
20.35	2,034.81	2,055.16
40.70	2,034.81	2,075.51
	0.00 20.35	0.00 2,034.81 20.35 2,034.81

TOTAL TAXES DUE

\$2,034.81

Apply For Third Party Notification By: 12/15/2017

CHECK BOX [] AND RETURN ENTIRE BILL FOR RECEIPT

Bill No. 000391 2017 TOWN & COUNTY TAXES RECEIVER'S STUB 044200 6.003-1-19 Town of: Freedom Pay By: 01/31/2017 **Bank Code** 0.00 2.034.81 2.034.81 School: Yorkshire/pioneer 02/28/2017 20.35 2,034.81 2,055.16 Property Address: TOTAL TAXES DUE 11762 Rte 98 03/31/2017 40.70 2,034.81 2,075.51 \$2,034.81

Fahy John 1521 Cheney Road Freedom, NY 14065



* For Fiscal Year 01/01/2017 to 12/31/2017

MAKE CHECKS PAYABLE TO:

* Warrant Date 01/01/2017

Bill No. Sequence No.

Page No.

000392

404 1 of 1

SWIS S/B/L ADDRESS & LEGAL DESCRIPTION & CK DIGIT TO PAY IN PERSON 14.001-1-11.3

Freedom Tax Collector 1188 Eagle Street POB 89 Sandusky, NY 14133

1188 Eagle St Mon 9:00AM-1PM Wed noon-3PM (Jan only) Thurs 12-3PM (Jan only) & 6-8 Fri 9:00AM-1PM

Town of: Freedom School: Yorkshire/pioneer

044200

Address:

716-492-0961 ext 1

Sat 9:00AM - Noon Fahy John R Fahy Molly P

NYS Tax & Finance School District Code:

1521 Cheney Rd

210 - 1 Family Res Parcel Acreage: 8.60 Roll Sect. 1

1119 Account No. **Bank Code** 012

Estimated State Aid:

CNTY 21,300,484 TOWN 92,000

PROPERTY TAXPAYER'S BILL OF RIGHTS

1521 Cheney Rd

Freedom, NY 14065

The Total Assessed Value of this property is:

152,500

The Uniform Percentage of Value used to establish assessments in your municipality was: 100.00

The assessor estimates the Full Market Value of this property as of July 1, 2015 was: 152,500 If you feel your assessment is too high, you have the right to seek a reduction in the future. For further information,

please talk to your assessor or go to www.cattco.org/real_property. Please note that the period for filing complaints on the above assessment has passed.

Value Tax Purpose Full Value Estimate Value Exemption Exemption Tax Purpose Full Value Estimate

PROPERTY TAXES		% Change From	Taxable Assessed Value or Units	Rates per \$1000		
Taxing Purpose	Total Tax Levy	Prior Year		or per Unit	Tax Amount	
County Tax - 2017	54,596,538	2.2	152,500.00	12.854959	1,960.38	
Town Tax - 2017	486,474	0.5	152,500.00	4.152014	633.18	
Arcade Fire TO	OTAL 45,669	-13.8	152,500.00	.542396	82.72	
If 65 or over, and this is yo	our primary residence, you may be					
eligible for a Sr. Citizen exemption. You must apply by 3/1.						
For more information, call your assessor at 716/492-0961						

Property description(s): 06 06 04

PENALTY SCHEDULE	Penaity/Interest	<u>Amount</u>	Total Due
Due By: 01/31/2017	0.00	2,676.28	2,676.28
02/28/2017	26.76	2,676.28	2,703.04
03/31/2017	53.53	2,676.28	2,729.81

TOTAL TAXES DUE

\$2,676.28

Apply For Third Party Notification By: 12/15/2017

CHECK BOX [] AND RETURN ENTIRE BILL FOR RECEIPT

Bill No. 000392 2017 TOWN & COUNTY TAXES 044200 14.001-1-11.3 RECEIVER'S STUB Town of: Freedom Pay By: 01/31/2017 Bank Code 012 0.00 2,676.28 2,676.28 School: Yorkshire/pioneer 02/28/2017 26.76 2,676.28 2,703.04 Property Address: TOTAL TAXES DUE 1521 Cheney Rd 03/31/2017 2,676.28 2,729.81 53.53 \$2,676.28

Fahy John R Fahy Molly P 1521 Cheney Rd Freedom, NY 14065



* For Fiscal Year 01/01/2017 to 12/31/2017

* Warrant Date 01/01/2017

Bill No. Sequence No.

000393

405

Page No. 1 of 1

MAKE CHECKS PAYABLE TO:

Freedom Tax Collector 1188 Eagle Street POB 89 Sandusky, NY 14133

716-492-0961 ext 1

TO PAY IN PERSON

1188 Eagle St Mon 9:00AM-1PM Wed noon-3PM (Jan only) Thurs 12-3PM (Jan only) & 6-8

Fri 9:00AM-1PM Sat 9:00AM - Noon

Fahy John R Fahy Molly P 1521 Cheney Rd Freedom, NY 14065

SWIS S/B/L ADDRESS & LEGAL DESCRIPTION & CK DIGIT

14.005-1-29 044200 Address: 11486 Rte 98 Town of: Freedom

School: Yorkshire/pioneer

NYS Tax & Finance School District Code:

53,000

210 - 1 Family Res Roll Sect. 1 Parcel Acreage: 9.19

Account No.

Bank Code

Estimated State Aid:

CNTY 21,300,484

TOWN 92,000

PROPERTY TAXPAYER'S BILL OF RIGHTS

The Total Assessed Value of this property is:

The Uniform Percentage of Value used to establish assessments in your municipality was: 100.00 The assessor estimates the Full Market Value of this property as of July 1, 2015 was: 53,000

If you feel your assessment is too high, you have the right to seek a reduction in the future. For further information, please talk to your assessor or go to www.cattco.org/real_property. Please note that the period for filing complaints

on the above assessment has passed.

For more information, call your assessor at 716/492-0961

Exemption	<u>Value</u> <u>Tax Purpose</u>	Full Value Estimate	<u>Exemption</u>	Value Tax Purpose	Full Value Estimate
Aged C/t/s	26,500 COUNTY	26,500	Aged C/t/s	26,500 TOWN	26,500

PROPERTY TAX	<u>KES</u>	Total Tax Levy	% Change From Prior Year	Taxable Assessed Value or Units	Rates per \$1000 or per Unit	Tax Amount
Tuxing Turpose		Total Tax Devy	IIIoi Itai		or per eme	1 da / Amount
County Tax - 2017	7	54,596,538	2.2	26,500.00	12.854959	340.66
Town Tax - 2017		486,474	0.5	26,500.00	4.152014	110.03
School Relevy						6.74
Arcade Fire	TOTAL	45,669	-13.8	53,000.00	.542396	28.75
Light	TOTAL	2,500	0.0	53,000.00	.249813	13.24
If 65 or over, and this is your primary residence, you may be						
eligible for a Sr. C	itizen exemption.	You must apply by 3/1.				

Property description(s): 38 06 03

renaity/interest	Amount	Total Due
0.00	499.42	499.42
4.99	499.42	504.41
9.99	499.42	509.41
	0.00 4.99	0.00 499.42 4.99 499.42

TOTAL TAXES DUE

\$499.42

Apply For Third Party Notification By: 12/15/2017

CHECK BOX [] AND RETURN ENTIRE BILL FOR RECEIPT

Bill No. 000393 2017 TOWN & COUNTY TAXES 044200 14.005-1-29 RECEIVER'S STUB Town of: Freedom Pay By: 01/31/2017 499.42 Bank Code 0.00 499.42 School: Yorkshire/pioneer 02/28/2017 4.99 499.42 504.41 Property Address: 11486 Rte 98 TOTAL TAXES DUE 03/31/2017 9.99 499.42 509.41 \$499.42

Fahy John R Fahy Molly P 1521 Cheney Rd Freedom, NY 14065



* For Fiscal Year 01/01/2017 to 12/31/2017

* Warrant Date 01/01/2017

Bill No. Sequence No. Page No.

000394 406

1 of 1

MAKE CHECKS PAYABLE TO:

Freedom Tax Collector 1188 Eagle Street POB 89 Sandusky, NY 14133

716-492-0961 ext 1

TO PAY IN PERSON

1188 Eagle St Mon 9:00AM-1PM Wed noon-3PM (Jan only) Thurs 12-3PM (Jan only) & 6-8 Fri 9:00AM-1PM

Sat 9:00AM - Noon

Falcone Angelo Falcone Rita 6817 Sand Hill Rd Akron, NY 14001

SWIS S/B/L ADDRESS & LEGAL DESCRIPTION & CK DIGIT

044200 6.004-1-14

Address: Scotch/Blooming Hill Rd

Town of: Freedom

Yorkshire/pioneer School:

NYS Tax & Finance School District Code:

10,000

100.00

10,000

312 - Vac w/imprv Roll Sect. 1 **Parcel Dimensions:** 217.90 X 205.00

Account No.

Bank Code

Estimated State Aid:

CNTY 21,300,484

TOWN 92,000

PROPERTY TAXPAYER'S BILL OF RIGHTS

The Total Assessed Value of this property is:

The Uniform Percentage of Value used to establish assessments in your municipality was: The assessor estimates the Full Market Value of this property as of July 1, 2015 was:

If you feel your assessment is too high, you have the right to seek a reduction in the future. For further information, please talk to your assessor or go to www.cattco.org/real_property. Please note that the period for filing complaints

on the above assessment has passed.

Exemption	Value	Tax Purpose	Full Value Estimate	Exemption	Value	Tax Purpose	Full Value Estimate
Exchiption	v aruc	Tux Turpose	I dii value Estillate	Excliption	v aruc	Tax Turpose	Tull value Estillate

PROPERTY TAXE	<u> </u>		% Change From	Taxable Assessed Value or Units	Rates per \$1000	
Taxing Purpose		Total Tax Levy	Prior Year	Tunus Tissessed (und of cinis	or per Unit	Tax Amount
County Tax - 2017		54,596,538	2.2	10,000.00	12.854959	128.55
Town Tax - 2017		486,474	0.5	10,000.00	4.152014	41.52
Arcade Fire	TOTAL	45,669	-13.8	10,000.00	.542396	5.42
If 65 or over, and thi	s is your primar	y residence, you may be				
eligible for a Sr. Citi	zen exemption.	You must apply by 3/1.				
For more information	n call vour asse	ssor at 716/492-0961				

Property description(s): 07 06 03 Blooming Hill Sd Lot 14

PENALTY SCHEDULE	renaity/interest	Amount	Total Due
Due By: 01/31/2017	0.00	175.49	175.49
02/28/2017	1.75	175.49	177.24
03/31/2017	3.51	175.49	179.00

TOTAL TAXES DUE

\$175.49

Apply For Third Party Notification By: 12/15/2017

CHECK BOX [] AND RETURN ENTIRE BILL FOR RECEIPT

		2017 TOWN & 0	COUNTY TA	XES		Bill No.	000394
Town of:	Freedom	RECEIVER'S	S STUB			044200	6.004-1-14
School:	Yorkshire/pioneer	Pay By: 01/31/2017	0.00	175.49	175.49	Bank Code	
Property Address:	Scotch/Blooming Hill Rd	02/28/2017	1.75	175.49	177.24	TOTAL T	AXES DUE
	Scoton Brooming 1111 14	03/31/2017	3.51	175.49	179.00	TOTAL	\$175.40

Falcone Angelo Falcone Rita 6817 Sand Hill Rd Akron, NY 14001



* For Fiscal Year 01/01/2017 to 12/31/2017

* Warrant Date 01/01/2017

Bill No. Sequence No.

000395 407

Page No.

1 of 1

MAKE CHECKS PAYABLE TO:

Freedom Tax Collector 1188 Eagle Street POB 89 Sandusky, NY 14133

716-492-0961 ext 1

TO PAY IN PERSON

1188 Eagle St Mon 9:00AM-1PM Wed noon-3PM (Jan only) Thurs 12-3PM (Jan only) & 6-8 Fri 9:00AM-1PM

Sat 9:00AM - Noon

FARM EAST LLC 890 McLean Rd Cortland, NY 13045

SWIS S/B/L ADDRESS & LEGAL DESCRIPTION & CK DIGIT

14.003-1-21.2 044200

Address: 10766 Maple Grove Rd

Town of: Freedom

School: Yorkshire/pioneer

NYS Tax & Finance School District Code:

28,200

100.00

270 - Mfg housing Roll Sect. 1 **Parcel Dimensions:** 119.70 X 130.80

Account No.

Bank Code

Estimated State Aid:

CNTY 21,300,484

TOWN 92,000

PROPERTY TAXPAYER'S BILL OF RIGHTS

The Total Assessed Value of this property is:

The Uniform Percentage of Value used to establish assessments in your municipality was: The assessor estimates the Full Market Value of this property as of July 1, 2015 was:

28,200 If you feel your assessment is too high, you have the right to seek a reduction in the future. For further information, please talk to your assessor or go to www.cattco.org/real_property. Please note that the period for filing complaints

on the above assessment has passed.

Exemption	<u>Value</u> <u>Tax Purpose</u>	Full Value Estimate	<u>Exemption</u>	<u>Value</u> <u>Tax Purpose</u>	Full Value Estimate
Aged C/t	14,100 COUNTY	14,100	Aged C/t	14,100 TOWN	14,100

PROPERTY TAXES		% Change From Tax	Taxable Assessed Value or Units	Rates per \$1000		
Taxing Purpose		Total Tax Levy	Prior Year	Tunusci i zisesseu Vuitue or einius	or per Unit	Tax Amount
County Tax - 2017		54,596,538	2.2	14,100.00	12.854959	181.25
Town Tax - 2017		486,474	0.5	14,100.00	4.152014	58.54
Arcade Fire	TOTAL	45,669	-13.8	28,200.00	.542396	15.30
If 65 or over, and th	is is your prima	ry residence, you may be				
eligible for a Sr. Cit	izen exemption.	You must apply by 3/1.				
For more information	on, call your asso	essor at 716/492-0961				

Property description(s): 35 06 03

PENALTY SCHEDULE	Penalty/Interest	<u>Amount</u>	Total Due
Due By: 01/31/2017	0.00	255.09	255.09
02/28/2017	2.55	255.09	257.64
03/31/2017	5.10	255.09	260.19

TOTAL TAXES DUE

\$255.09

Apply For Third Party Notification By: 12/15/2017

CHECK BOX [] AND RETURN ENTIRE BILL FOR RECEIPT

Bill No. 000395 2017 TOWN & COUNTY TAXES 044200 14.003-1-21.2 RECEIVER'S STUB Town of: Freedom Pay By: 01/31/2017 **Bank Code** 0.00 255.09 255.09 School: Yorkshire/pioneer 02/28/2017 2.55 255.09 257.64 Property Address: 10766 Maple Grove Rd TOTAL TAXES DUE 03/31/2017 255.09 260.19 5.10 \$255.09

FARM EAST LLC 890 McLean Rd Cortland, NY 13045



* For Fiscal Year 01/01/2017 to 12/31/2017

* Warrant Date 01/01/2017

Bill No. Sequence No.

Page No.

000396

408 1 of 1

MAKE CHECKS PAYABLE TO:

Freedom Tax Collector 1188 Eagle Street POB 89 Sandusky, NY 14133

716-492-0961 ext 1

TO PAY IN PERSON

Sat 9:00AM - Noon

1188 Eagle St Mon 9:00AM-1PM Wed noon-3PM (Jan only) Thurs 12-3PM (Jan only) & 6-8 Fri 9:00AM-1PM

FARM EAST LLC 890 Mc Lean Rd Cortland, NY 13045

SWIS S/B/L ADDRESS & LEGAL DESCRIPTION & CK DIGIT

14.003-1-25 044200 Address: 10590 Blue St Town of: Freedom

Yorkshire/pioneer School:

NYS Tax & Finance School District Code:

80,200

210 - 1 Family Res Roll Sect. 1

10.18

Parcel Acreage: Account No.

Bank Code

Estimated State Aid:

CNTY 21,300,484

TOWN 92,000

PROPERTY TAXPAYER'S BILL OF RIGHTS

The Total Assessed Value of this property is:

The Uniform Percentage of Value used to establish assessments in your municipality was: 100.00 The assessor estimates the Full Market Value of this property as of July 1, 2015 was: 80,200

If you feel your assessment is too high, you have the right to seek a reduction in the future. For further information, please talk to your assessor or go to www.cattco.org/real_property. Please note that the period for filing complaints on the above assessment has passed.

Exemption	<u>Value</u>	Tax Purpose	Full Value Estimate	Exemption	Value	Tax Purpose	Full Value Estimate
------------------	--------------	-------------	---------------------	------------------	-------	-------------	---------------------

PROPERTY TAXES <u>Taxing Purpose</u>	Total Tax Levy	% Change From <u>Prior Year</u>	Taxable Assessed Value or Units	Rates per \$1000 or per Unit	Tax Amount
County Tax - 2017	54,596,538	2.2	80,200.00	12.854959	1,030.97
Town Tax - 2017	486,474	0.5	80,200.00	4.152014	332.99
Famersville Fire TOTAL	18,920	-6.8	80,200.00	.922197	73.96
If 65 or over, and this is your pr	rimary residence, you may be				
eligible for a Sr. Citizen exemption. You must apply by 3/1.					
For more information, call your	assessor at 716/492-0961				

Property description(s): 35 06 03

renaity/interest	Amount	10tai Due	
0.00	1,437.92	1,437.92	
14.38	1,437.92	1,452.30	
28.76	1,437.92	1,466.68	
	0.00 14.38	0.00 1,437.92 14.38 1,437.92	0.00 1,437.92 1,437.92 14.38 1,437.92 1,452.30

TOTAL TAXES DUE

\$1,437.92

Apply For Third Party Notification By: 12/15/2017

CHECK BOX [] AND RETURN ENTIRE BILL FOR RECEIPT

Bill No. 000396 2017 TOWN & COUNTY TAXES 044200 RECEIVER'S STUB 14.003-1-25 Town of: Freedom Pay By: 01/31/2017 **Bank Code** 0.00 1,437.92 1,437.92 School: Yorkshire/pioneer 02/28/2017 14.38 1,437.92 1,452.30 Property Address: 10590 Blue St TOTAL TAXES DUE 03/31/2017 28.76 1,437.92 1,466.68 \$1,437.92

FARM EAST LLC 890 Mc Lean Rd Cortland, NY 13045



* For Fiscal Year 01/01/2017 to 12/31/2017

* Warrant Date 01/01/2017

Bill No. Sequence No.

000397 409

Page No.

1 of 1

MAKE CHECKS PAYABLE TO:

Freedom Tax Collector 1188 Eagle Street POB 89 Sandusky, NY 14133

716-492-0961 ext 1

TO PAY IN PERSON

1188 Eagle St Mon 9:00AM-1PM Wed noon-3PM (Jan only) Thurs 12-3PM (Jan only) & 6-8

Fri 9:00AM-1PM Sat 9:00AM - Noon

Farm East, LLC Gutchess Freedom Inc. 890 McLean Rd Cortland, NY 13045

SWIS S/B/L ADDRESS & LEGAL DESCRIPTION & CK DIGIT

14.003-1-27.9 044200 Address: 1410 Cross Rd Town of: Freedom

Yorkshire/pioneer School:

NYS Tax & Finance School District Code:

210 - 1 Family Res Roll Sect. 1 Parcel Acreage: 4.70

Account No.

Bank Code

Estimated State Aid:

103,700

100.00

103,700

CNTY 21,300,484

TOWN 92,000

PROPERTY TAXPAYER'S BILL OF RIGHTS

The Total Assessed Value of this property is: The Uniform Percentage of Value used to establish assessments in your municipality was:

The assessor estimates the Full Market Value of this property as of July 1, 2015 was:

If you feel your assessment is too high, you have the right to seek a reduction in the future. For further information, please talk to your assessor or go to www.cattco.org/real_property. Please note that the period for filing complaints on the above assessment has passed.

For more information, call your assessor at 716/492-0961

Value Tax Purpose Full Value Estimate Value Exemption Exemption Tax Purpose Full Value Estimate

PROPERTY TAXES	<u>S</u>		% Change From	Taxable Assessed Value or Units	Rates per \$1000	
Taxing Purpose		Total Tax Levy	Prior Year	Tunuse Tablessed Value of Chills	or per Unit	Tax Amount
County Tax - 2017		54,596,538	2.2	103,700.00	12.854959	1,333.06
Town Tax - 2017		486,474	0.5	103,700.00	4.152014	430.56
Famersville Fire	TOTAL	18,920	-6.8	103,700.00	.922197	95.63
If 65 or over, and this is your primary residence, you may be						
eligible for a Sr. Citiz	en exemption.	You must apply by 3/1.				

Property description(s): 35 06 03

Penalty/Interest	Amount	Total Due
0.00	1,859.25	1,859.25
18.59	1,859.25	1,877.84
37.19	1,859.25	1,896.44
	0.00 18.59	0.00 1,859.25 18.59 1,859.25

TOTAL TAXES DUE

\$1,859.25

Apply For Third Party Notification By: 12/15/2017

CHECK BOX [] AND RETURN ENTIRE BILL FOR RECEIPT

Bill No. 000397 2017 TOWN & COUNTY TAXES 044200 14.003-1-27.9 RECEIVER'S STUB Town of: Freedom Pay By: 01/31/2017 **Bank Code** 0.00 1.859.25 1.859.25 School: Yorkshire/pioneer 02/28/2017 18.59 1,859.25 1,877.84 Property Address: 1410 Cross Rd TOTAL TAXES DUE 1,859.25 03/31/2017 37.19 1,896.44 \$1,859.25

Farm East, LLC Gutchess Freedom Inc. 890 McLean Rd Cortland, NY 13045



* For Fiscal Year 01/01/2017 to 12/31/2017

* Warrant Date 01/01/2017

Bill No. Sequence No.

000398 410

Page No. 1 of 1

MAKE CHECKS PAYABLE TO:

Freedom Tax Collector 1188 Eagle Street POB 89 Sandusky, NY 14133

716-492-0961 ext 1

TO PAY IN PERSON

1188 Eagle St Mon 9:00AM-1PM Wed noon-3PM (Jan only) Thurs 12-3PM (Jan only) & 6-8

Fri 9:00AM-1PM Sat 9:00AM - Noon

Farnham Charles M Farnham Judith 499 Adam St Tonawanda, NY 14150 SWIS S/B/L ADDRESS & LEGAL DESCRIPTION & CK DIGIT

6.003-4-13 044200 Address: Beaver Ln Town of: Freedom

Yorkshire/pioneer School:

NYS Tax & Finance School District Code:

260 - Seasonal res Roll Sect. 1 Parcel Acreage: 2.42

Account No.

Bank Code

CNTY 21,300,484 **Estimated State Aid:**

49,500

100.00

49,500

TOWN 92,000

PROPERTY TAXPAYER'S BILL OF RIGHTS

The Total Assessed Value of this property is:

The Uniform Percentage of Value used to establish assessments in your municipality was: The assessor estimates the Full Market Value of this property as of July 1, 2015 was:

If you feel your assessment is too high, you have the right to seek a reduction in the future. For further information, please talk to your assessor or go to www.cattco.org/real_property. Please note that the period for filing complaints on the above assessment has passed.

Value Tax Purpose Full Value Estimate Value Exemption Exemption Tax Purpose Full Value Estimate

PROPERTY TAXE	<u>ES</u>		% Change From	Taxable Assessed Value or Units	Rates per \$1000	
Taxing Purpose		Total Tax Levy	Prior Year		or per Unit	Tax Amount
County Tax - 2017		54,596,538	2.2	49,500.00	12.854959	636.32
Town Tax - 2017		486,474	0.5	49,500.00	4.152014	205.52
Arcade Fire	TOTAL	45,669	-13.8	49,500.00	.542396	26.85
If 65 or over, and this is your primary residence, you may be						
eligible for a Sr. Citizen exemption. You must apply by 3/1.						
For more information	For more information, call your assessor at 716/492-0961					

Property description(s): 32 06 03 Roger Abell Sub Div Lot 8

PENALTY SCHEDULE	Penalty/Interest	Amount	Total Due
Due By: 01/31/2017	0.00	868.69	868.69
02/28/2017	8.69	868.69	877.38
03/31/2017	17.37	868.69	886.06

TOTAL TAXES DUE

\$868.69

Apply For Third Party Notification By: 12/15/2017

CHECK BOX [] AND RETURN ENTIRE BILL FOR RECEIPT

Bill No. 000398 2017 TOWN & COUNTY TAXES RECEIVER'S STUB 044200 6.003-4-13 Town of: Freedom Pay By: 01/31/2017 **Bank Code** 0.00 868.69 868.69 School: Yorkshire/pioneer 02/28/2017 8.69 868.69 877.38 Property Address: TOTAL TAXES DUE Beaver Ln 03/31/2017 17.37 868.69 886.06 \$868.69

Farnham Charles M Farnham Judith 499 Adam St Tonawanda, NY 14150



* For Fiscal Year 01/01/2017 to 12/31/2017

* Warrant Date 01/01/2017

Bill No. Sequence No.

000399 411

Roll Sect. 1

Page No.

1 of 1

MAKE CHECKS PAYABLE TO:

Freedom Tax Collector 1188 Eagle Street POB 89 Sandusky, NY 14133

716-492-0961 ext 1

TO PAY IN PERSON

Sat 9:00AM - Noon

1188 Eagle St Mon 9:00AM-1PM Wed noon-3PM (Jan only) Thurs 12-3PM (Jan only) & 6-8 Fri 9:00AM-1PM

Farnham Charles M Farnham Judith 499 Adam St

Tonawanda, NY 14150

SWIS S/B/L ADDRESS & LEGAL DESCRIPTION & CK DIGIT

6.003-4-14 044200 Address: Beaver Ln Town of: Freedom

Yorkshire/pioneer School:

NYS Tax & Finance School District Code:

9,900

9,900

100.00

314 - Rural vac<10 Parcel Acreage: 2.13

Account No.

Bank Code

Estimated State Aid:

CNTY 21,300,484

TOWN 92,000

PROPERTY TAXPAYER'S BILL OF RIGHTS

The Total Assessed Value of this property is:

The Uniform Percentage of Value used to establish assessments in your municipality was: The assessor estimates the Full Market Value of this property as of July 1, 2015 was:

If you feel your assessment is too high, you have the right to seek a reduction in the future. For further information, please talk to your assessor or go to www.cattco.org/real_property. Please note that the period for filing complaints

on the above assessment has passed.

Value Tax Purpose Full Value Estimate Value Exemption Exemption Tax Purpose Full Value Estimate

PROPERTY TAXE Taxing Purpose	<u>ES</u>	Total Tax Levy	% Change From <u>Prior Year</u>	Taxable Assessed Value or Units	Rates per \$1000 or per Unit	Tax Amount
County Tax - 2017		54,596,538	2.2	9,900.00	12.854959	127.26
Town Tax - 2017		486,474	0.5	9,900.00	4.152014	41.10
Arcade Fire	TOTAL	45,669	-13.8	9,900.00	.542396	5.37
If 65 or over, and this is your primary residence, you may be						
eligible for a Sr. Citizen exemption. You must apply by 3/1.						
For more information	For more information, call your assessor at 716/492-0961					

Property description(s): 32 06 03 Roger Abell Sub Div Lot 9

PENALTY SCHEDULE	Penalty/Interest	Amount	Total Due
Due By: 01/31/2017	0.00	173.73	173.73
02/28/2017	1.74	173.73	175.47
03/31/2017	3.47	173.73	177.20

TOTAL TAXES DUE

\$173.73

Apply For Third Party Notification By: 12/15/2017

CHECK BOX [] AND RETURN ENTIRE BILL FOR RECEIPT

Bill No. 000399 2017 TOWN & COUNTY TAXES 044200 RECEIVER'S STUB 6.003-4-14 Town of: Freedom Pay By: 01/31/2017 **Bank Code** 0.00 173.73 173.73 School: Yorkshire/pioneer 02/28/2017 1.74 173.73 175.47 Property Address: TOTAL TAXES DUE Beaver Ln 03/31/2017 3.47 173.73 177.20 \$173.73

Farnham Charles M Farnham Judith 499 Adam St Tonawanda, NY 14150



* For Fiscal Year 01/01/2017 to 12/31/2017

* Warrant Date 01/01/2017

Bill No. Sequence No.

000400 412

1 of 1

Page No.

MAKE CHECKS PAYABLE TO:

Freedom Tax Collector 1188 Eagle Street POB 89 Sandusky, NY 14133

716-492-0961 ext 1

TO PAY IN PERSON

1188 Eagle St Mon 9:00AM-1PM Wed noon-3PM (Jan only) Thurs 12-3PM (Jan only) & 6-8 Fri 9:00AM-1PM

Sat 9:00AM - Noon

Farrell Thomas J Farrell Diane D 10 Dorita Dr Delevan, NY 14042

SWIS S/B/L ADDRESS & LEGAL DESCRIPTION & CK DIGIT

14.019-1-2 044200

Address: 10668 Crystal Lake Rd

Town of: Freedom

School: Yorkshire/pioneer

NYS Tax & Finance School District Code:

312 - Vac w/imprv Roll Sect. 1 **Parcel Dimensions:** 50.00 X 200.00

Account No.

Bank Code

CNTY 21,300,484 **Estimated State Aid:** 8,200

100.00

8,200

TOWN 92,000

PROPERTY TAXPAYER'S BILL OF RIGHTS

The Total Assessed Value of this property is:

The Uniform Percentage of Value used to establish assessments in your municipality was: The assessor estimates the Full Market Value of this property as of July 1, 2015 was:

If you feel your assessment is too high, you have the right to seek a reduction in the future. For further information, please talk to your assessor or go to www.cattco.org/real_property. Please note that the period for filing complaints on the above assessment has passed.

Value Tax Purpose Full Value Estimate Value Exemption Exemption Tax Purpose Full Value Estimate

PROPERTY TAXES	<u>S</u>		% Change From	Taxable Assessed Value or Units	Rates per \$1000	
Taxing Purpose		Total Tax Levy	<u>Prior Year</u>		<u>or per Unit</u>	Tax Amount
County Tax - 2017		54,596,538	2.2	8,200.00	12.854959	105.41
Town Tax - 2017		486,474	0.5	8,200.00	4.152014	34.05
Famersville Fire	TOTAL	18,920	-6.8	8,200.00	.922197	7.56
If 65 or over, and this is your primary residence, you may be						
eligible for a Sr. Citizen exemption. You must apply by 3/1.						
For more information	, call your ass	sessor at 716/492-0961				

Property description(s): 19 06 03

renaity/interest	Amount	1 otal Due
0.00	147.02	147.02
1.47	147.02	148.49
2.94	147.02	149.96
	0.00 1.47	0.00 147.02 1.47 147.02

TOTAL TAXES DUE

\$147.02

Apply For Third Party Notification By: 12/15/2017

CHECK BOX [] AND RETURN ENTIRE BILL FOR RECEIPT

Bill No. 000400 2017 TOWN & COUNTY TAXES 044200 RECEIVER'S STUB 14.019-1-2 Freedom Town of: Pay By: 01/31/2017 Bank Code 0.00 147.02 147.02 School: Yorkshire/pioneer 02/28/2017 1.47 147.02 148.49 Property Address: 10668 Crystal Lake Rd TOTAL TAXES DUE 149.96 03/31/2017 2.94 147.02 \$147.02

Farrell Thomas J Farrell Diane D 10 Dorita Dr Delevan, NY 14042



* For Fiscal Year 01/01/2017 to 12/31/2017

* Warrant Date 01/01/2017

Bill No. Sequence No.

000401

Page No. 1 of 1

413

MAKE CHECKS PAYABLE TO:

Freedom Tax Collector 1188 Eagle Street POB 89 Sandusky, NY 14133

716-492-0961 ext 1

TO PAY IN PERSON

1188 Eagle St Mon 9:00AM-1PM Wed noon-3PM (Jan only) Thurs 12-3PM (Jan only) & 6-8 Fri 9:00AM-1PM

Sat 9:00AM - Noon

Fassbinder Emilie 191 Royl Ave Buffalo, NY 14207

SWIS S/B/L ADDRESS & LEGAL DESCRIPTION & CK DIGIT

14.005-2-25 044200 Address: 11430 Rte 98 Town of: Freedom

School: Yorkshire/pioneer

NYS Tax & Finance School District Code: 210 - 1 Family Res Roll Sect. 1

61.500

100.00

61.500

Parcel Dimensions: 66.00 X 188.00

Account No.

Bank Code

Estimated State Aid:

CNTY 21,300,484

Full Value Estimate

TOWN 92,000

PROPERTY TAXPAYER'S BILL OF RIGHTS

The Total Assessed Value of this property is:

For more information, call your assessor at 716/492-0961

The Uniform Percentage of Value used to establish assessments in your municipality was: The assessor estimates the Full Market Value of this property as of July 1, 2015 was:

If you feel your assessment is too high, you have the right to seek a reduction in the future. For further information, please talk to your assessor or go to www.cattco.org/real_property. Please note that the period for filing complaints on the above assessment has passed.

Value Tax Purpose Full Value Estimate Value Exemption Exemption Tax Purpose

PROPERTY TA Taxing Purpose		Total Tax Levy	% Change From <u>Prior Year</u>	Taxable Assessed Value or Units	Rates per \$1000 or per Unit	Tax Amount
County Tax - 201	7	54,596,538	2.2	61,500.00	12.854959	790.58
Town Tax - 2017		486,474	0.5	61,500.00	4.152014	255.35
Arcade Fire	TOTAL	45,669	-13.8	61,500.00	.542396	33.36
Light	TOTAL	2,500	0.0	61,500.00	.249813	15.36
If 65 or over, and	this is your prima	ry residence, you may be				
eligible for a Sr. C	Citizen exemption	. You must apply by 3/1.				

Property description(s): 38 06 03

94.65
05.60
16.54

TOTAL TAXES DUE

\$1,094.65

Apply For Third Party Notification By: 12/15/2017

CHECK BOX [] AND RETURN ENTIRE BILL FOR RECEIPT

Bill No. 000401 2017 TOWN & COUNTY TAXES 044200 RECEIVER'S STUB 14.005-2-25 Town of: Freedom Pay By: 01/31/2017 **Bank Code** 0.00 1.094.65 1.094.65 School: Yorkshire/pioneer 02/28/2017 10.95 1,094.65 1,105.60 Property Address: 11430 Rte 98 TOTAL TAXES DUE 03/31/2017 21.89 1,094.65 1,116.54 \$1,094.65

Fassbinder Emilie 191 Rovl Ave Buffalo, NY 14207



* For Fiscal Year 01/01/2017 to 12/31/2017

* Warrant Date 01/01/2017

Bill No. Sequence No.

000402

Page No.

414 1 of 1

MAKE CHECKS PAYABLE TO:

Freedom Tax Collector 1188 Eagle Street POB 89 Sandusky, NY 14133

716-492-0961 ext 1

TO PAY IN PERSON

1188 Eagle St Mon 9:00AM-1PM Wed noon-3PM (Jan only) Thurs 12-3PM (Jan only) & 6-8

Fri 9:00AM-1PM Sat 9:00AM - Noon

Fave-De LLC 6991 McElroy Rd Bliss, NY 14024

SWIS S/B/L ADDRESS & LEGAL DESCRIPTION & CK DIGIT

6.004-1-49.2 044200 Address: 849 Eagle St Town of: Freedom

School: Yorkshire/pioneer

NYS Tax & Finance School District Code:

113 - Cattle farm Roll Sect. 1 156.19

Parcel Acreage: Account No. 0767

Bank Code

Estimated State Aid:

170,100

100.00

170,100

CNTY 21,300,484

TOWN 92,000

PROPERTY TAXPAYER'S BILL OF RIGHTS

The Total Assessed Value of this property is:

The Uniform Percentage of Value used to establish assessments in your municipality was: The assessor estimates the Full Market Value of this property as of July 1, 2015 was:

If you feel your assessment is too high, you have the right to seek a reduction in the future. For further information, please talk to your assessor or go to www.cattco.org/real_property. Please note that the period for filing complaints on the above assessment has passed.

Value Tax Purpose Full Value Estimate Value Exemption Exemption Tax Purpose Full Value Estimate Ag Dist 93,550 CO/TOWN/SCH 93,550

PROPERTY TAXES <u>Taxing Purpose</u>		Total Tax Levy	% Change From <u>Prior Year</u>	Taxable Assessed Value or Units	Rates per \$1000 or per Unit	Tax Amount
County Tax - 2017		54,596,538	2.2	76,550.00	12.854959	984.05
Town Tax - 2017		486,474	0.5	76,550.00	4.152014	317.84
Arcade Fire	TOTAL	45,669	-13.8	170,100.00	.542396	92.26
If 65 or over, and this	is your prima	ry residence, you may be				
eligible for a Sr. Citizen exemption. You must apply by 3/1.						

MAY BE SUBJECT TO PAYMENT UNDER AG DIST LAW UNTIL 2020

For more information, call your assessor at 716/492-0961

Property description(s): 23 06 03

PENALTY SCHEDULE	Penaity/Interest	<u>Amount</u>	Total Due
Due By: 01/31/2017	0.00	1,394.15	1,394.15
02/28/2017	13.94	1,394.15	1,408.09
03/31/2017	27.88	1,394.15	1,422.03

TOTAL TAXES DUE

\$1,394.15

Apply For Third Party Notification By: 12/15/2017

CHECK BOX [] AND RETURN ENTIRE BILL FOR RECEIPT

Bill No. 000402 2017 TOWN & COUNTY TAXES 044200 6.004-1-49.2 RECEIVER'S STUB Freedom Town of: Pay By: 01/31/2017 **Bank Code** 0.00 1.394.15 1,394.15 School: Yorkshire/pioneer 02/28/2017 13.94 1,394.15 1,408.09 Property Address: TOTAL TAXES DUE 849 Eagle St 1,394.15 03/31/2017 27.88 1,422.03 \$1,394.15

Faye-De LLC 6991 McElroy Rd Bliss, NY 14024



* For Fiscal Year 01/01/2017 to 12/31/2017

* Warrant Date 01/01/2017

Bill No. Sequence No. Page No.

000403 415

1 of 1

MAKE CHECKS PAYABLE TO:

Freedom Tax Collector 1188 Eagle Street POB 89 Sandusky, NY 14133

716-492-0961 ext 1

TO PAY IN PERSON

1188 Eagle St Mon 9:00AM-1PM Wed noon-3PM (Jan only) Thurs 12-3PM (Jan only) & 6-8

Fri 9:00AM-1PM Sat 9:00AM - Noon

Fave-De, LLC 6991 McElroy Rd Bliss, NY 14024

SWIS S/B/L ADDRESS & LEGAL DESCRIPTION & CK DIGIT

6.004-1-51.1 044200 Address: 849 Eagle St Town of: Freedom

School: Yorkshire/pioneer

NYS Tax & Finance School District Code:

227,000

100.00

227,000

112 - Dairy farm Roll Sect. 1

Parcel Acreage: 203.85 Account No. 0060

Bank Code

Estimated State Aid:

CNTY 21,300,484

TOWN 92,000

PROPERTY TAXPAYER'S BILL OF RIGHTS

The Total Assessed Value of this property is:

The Uniform Percentage of Value used to establish assessments in your municipality was:

The assessor estimates the Full Market Value of this property as of July 1, 2015 was:

If you feel your assessment is too high, you have the right to seek a reduction in the future. For further information, please talk to your assessor or go to www.cattco.org/real_property. Please note that the period for filing complaints

on the above assessment has passed. Value Tax Purpose Full Value Estimate Value Exemption Exemption Tax Purpose

Full Value Estimate Ag Dist 79,320 CO/TOWN/SCH 79,320

PROPERTY TAXES Taxing Purpose	<u>S</u>	Total Tax Levy	% Change From <u>Prior Year</u>	Taxable Assessed Value or Units	Rates per \$1000 or per Unit	Tax Amount		
County Tax - 2017		54,596,538	2.2	147,680.00	12.854959	1,898.42		
Town Tax - 2017		486,474	0.5	147,680.00	4.152014	613.17		
Arcade Fire	TOTAL	45,669	-13.8	227,000.00	.542396	123.12		
If 65 or over, and this is your primary residence, you may be								
eligible for a Sr. Citiz	eligible for a Sr. Citizen exemption. You must apply by 3/1.							

MAY BE SUBJECT TO PAYMENT UNDER AG DIST LAW UNTIL 2020

For more information, call your assessor at 716/492-0961

Property description(s): 23/24 06 03

renaity/interest	Amount	Total Due
0.00	2,634.71	2,634.71
26.35	2,634.71	2,661.06
52.69	2,634.71	2,687.40
	0.00 26.35	0.00 2,634.71 26.35 2,634.71

TOTAL TAXES DUE

\$2,634.71

Apply For Third Party Notification By: 12/15/2017

CHECK BOX [] AND RETURN ENTIRE BILL FOR RECEIPT

Bill No. 000403 2017 TOWN & COUNTY TAXES 044200 6.004-1-51.1 RECEIVER'S STUB Town of: Freedom Pay By: 01/31/2017 **Bank Code** 0.00 2,634,71 2,634,71 School: Yorkshire/pioneer 02/28/2017 26.35 2,634.71 2,661.06 Property Address: TOTAL TAXES DUE 849 Eagle St 03/31/2017 2,634.71 2,687.40 52.69 \$2,634.71

Faye-De, LLC 6991 McElroy Rd Bliss, NY 14024



* For Fiscal Year 01/01/2017 to 12/31/2017

* Warrant Date 01/01/2017

Bill No. Sequence No.

000404 416

Page No.

1 of 1

MAKE CHECKS PAYABLE TO:

Freedom Tax Collector 1188 Eagle Street POB 89 Sandusky, NY 14133

716-492-0961 ext 1

TO PAY IN PERSON

1188 Eagle St Mon 9:00AM-1PM Wed noon-3PM (Jan only) Thurs 12-3PM (Jan only) & 6-8

Fri 9:00AM-1PM Sat 9:00AM - Noon

Federico Glen P Federico Ellen C PO Box 194 Sandusky, NY 14133 SWIS S/B/L ADDRESS & LEGAL DESCRIPTION & CK DIGIT

14.001-3-10.2 044200 Address: 11181 Fox Dr Town of: Freedom

Yorkshire/pioneer School:

NYS Tax & Finance School District Code:

87,000

100.00

87,000

210 - 1 Family Res Roll Sect. 1 Parcel Acreage: 3.00

Account No.

Bank Code

Estimated State Aid:

CNTY 21,300,484

TOWN 92,000

PROPERTY TAXPAYER'S BILL OF RIGHTS

The Total Assessed Value of this property is:

The Uniform Percentage of Value used to establish assessments in your municipality was: The assessor estimates the Full Market Value of this property as of July 1, 2015 was:

If you feel your assessment is too high, you have the right to seek a reduction in the future. For further information, please talk to your assessor or go to www.cattco.org/real_property. Please note that the period for filing complaints on the above assessment has passed.

For more information, call your assessor at 716/492-0961

Value Tax Purpose Full Value Estimate Value Exemption Exemption Tax Purpose Full Value Estimate

PROPERTY TAXES Taxing Purpose		Total Tax Levy	% Change From <u>Prior Year</u>	Taxable Assessed Value or Units	Rates per \$1000 or per Unit	Tax Amount
County Tax - 2017		54,596,538	2.2	87,000.00	12.854959	1,118.38
Town Tax - 2017		486,474	0.5	87,000.00	4.152014	361.23
Arcade Fire	TOTAL	45,669	-13.8	87,000.00	.542396	47.19
If 65 or over, and this is your primary residence, you may be						
eligible for a Sr. Citizen exemption. You must apply by 3/1.						

Property description(s): 29/30 06 03

PENALTY SCHED	ULE <u>Penalty/Interest</u>	<u>Amount</u>	Total Due
Due By: 01/31/2017	0.00	1,526.80	1,526.80
02/28/2017	15.27	1,526.80	1,542.07
03/31/2017	30.54	1,526.80	1,557.34

TOTAL TAXES DUE

\$1,526.80

Apply For Third Party Notification By: 12/15/2017

CHECK BOX [] AND RETURN ENTIRE BILL FOR RECEIPT

Bill No. 000404 2017 TOWN & COUNTY TAXES 044200 14.001-3-10.2 RECEIVER'S STUB Town of: Freedom Pay By: 01/31/2017 **Bank Code** 0.00 1.526.80 1,526.80 School: Yorkshire/pioneer 02/28/2017 15.27 1,526.80 1,542.07 Property Address: TOTAL TAXES DUE 11181 Fox Dr 03/31/2017 30.54 1,526.80 1,557.34 \$1,526.80

Federico Glen P Federico Ellen C PO Box 194 Sandusky, NY 14133



* For Fiscal Year 01/01/2017 to 12/31/2017

* Warrant Date 01/01/2017

Bill No. Sequence No.

000405

417

Page No. 1 of 1

MAKE CHECKS PAYABLE TO:

Freedom Tax Collector 1188 Eagle Street POB 89 Sandusky, NY 14133

716-492-0961 ext 1

TO PAY IN PERSON

1188 Eagle St Mon 9:00AM-1PM Wed noon-3PM (Jan only) Thurs 12-3PM (Jan only) & 6-8

Fri 9:00AM-1PM Sat 9:00AM - Noon

Fehringer Paul A Fehringer Beverly 11511 Bixby Hill Rd Delevan, NY 14042

SWIS S/B/L ADDRESS & LEGAL DESCRIPTION & CK DIGIT

13.002-1-2.7 044200

Address: 11511 Bixby Hill Rd

Town of: Freedom

School: Yorkshire/pioneer

NYS Tax & Finance School District Code:

132,300

100.00

132,300

240 - Rural res Roll Sect. 1

11.80

Parcel Acreage: Account No.

Estimated State Aid:

Bank Code

CNTY 21,300,484

TOWN 92,000

PROPERTY TAXPAYER'S BILL OF RIGHTS

The Total Assessed Value of this property is:

The Uniform Percentage of Value used to establish assessments in your municipality was:

The assessor estimates the Full Market Value of this property as of July 1, 2015 was:

If you feel your assessment is too high, you have the right to seek a reduction in the future. For further information, please talk to your assessor or go to www.cattco.org/real_property. Please note that the period for filing complaints on the above assessment has passed.

Value Tax Purpose Full Value Estimate Value Exemption Exemption Tax Purpose Full Value Estimate

PROPERTY TAXE	<u>s</u>		% Change From	Taxable Assessed Value or Units	Rates per \$1000		
Taxing Purpose		Total Tax Levy	Prior Year		or per Unit	Tax Amount	
County Tax - 2017		54,596,538	2.2	132,300.00	12.854959	1,700.71	
Town Tax - 2017		486,474	0.5	132,300.00	4.152014	549.31	
Delevan Fire	TOTAL	10,000	0.0	132,300.00	.422232	55.86	
If 65 or over, and this is your primary residence, you may be							
eligible for a Sr. Citizen exemption. You must apply by 3/1.							
For more information	For more information, call your assessor at 716/492-0961						

Property description(s): 30 06 04

PENALTY SCHEDULE	Penalty/Interest	Amount	Total Due	
Due By: 01/31/2017	0.00	2,305.88	2,305.88	
02/28/2017	23.06	2,305.88	2,328.94	
03/31/2017	46.12	2.305.88	2.352.00	

TOTAL TAXES DUE

\$2,305.88

Apply For Third Party Notification By: 12/15/2017

Yorkshire/pioneer

11511 Bixby Hill Rd

CHECK BOX [] AND RETURN ENTIRE BILL FOR RECEIPT

2017 TOWN & COUNTY TAXES RECEIVER'S STUB Freedom Town of:

Pay By: 01/31/2017 02/28/2017

03/31/2017

0.00 2.305.88 23.06 2,305.88 46.12 2,305.88 2,305.88 2,328.94

2,352.00

Bill No. 000405 044200 13.002-1-2.7

Bank Code

TOTAL TAXES DUE

\$2,305.88

Fehringer Paul A Fehringer Beverly 11511 Bixby Hill Rd Delevan, NY 14042

School:

Property Address:



* For Fiscal Year 01/01/2017 to 12/31/2017

* Warrant Date 01/01/2017

Bill No. Sequence No.

11630 Brown School House Rd

3.10

SWIS S/B/L ADDRESS & LEGAL DESCRIPTION & CK DIGIT

Yorkshire/pioneer

NYS Tax & Finance School District Code:

98,300

100.00

98,300

5.004-1-25

Freedom

Page No.

000406 418

1 of 1

Roll Sect. 1

MAKE CHECKS PAYABLE TO:

Freedom Tax Collector 1188 Eagle Street POB 89 Sandusky, NY 14133

716-492-0961 ext 1

TO PAY IN PERSON

1188 Eagle St Mon 9:00AM-1PM Wed noon-3PM (Jan only) Thurs 12-3PM (Jan only) & 6-8

Fri 9:00AM-1PM Sat 9:00AM - Noon

Feldman Norman

11630 Brown School House Freedom, NY 14065

Parcel Acreage: Account No.

Estimated State Aid:

210 - 1 Family Res

Bank Code

044200

Address:

Town of:

School:

CNTY 21,300,484

TOWN 92,000

Feldman Sherrilyn

PROPERTY TAXPAYER'S BILL OF RIGHTS

The Total Assessed Value of this property is:

The Uniform Percentage of Value used to establish assessments in your municipality was:

The assessor estimates the Full Market Value of this property as of July 1, 2015 was:

If you feel your assessment is too high, you have the right to seek a reduction in the future. For further information, please talk to your assessor or go to www.cattco.org/real_property. Please note that the period for filing complaints

on the above assessment has passed.

For more information, call your assessor at 716/492-0961

Value Tax Purpose Full Value Estimate Value Exemption Exemption Tax Purpose Full Value Estimate

PROPERTY TAX Taxing Purpose	<u>ŒS</u>	Total Tax Levy	% Change From <u>Prior Year</u>	Taxable Assessed Value or Units	Rates per \$1000 or per Unit	Tax Amount			
County Tax - 2017		54,596,538	2.2	98,300.00	12.854959	1,263.64			
Town Tax - 2017		486,474	0.5	98,300.00	4.152014	408.14			
Arcade Fire	TOTAL	45,669	-13.8	98,300.00	.542396	53.32			
If 65 or over, and this is your primary residence, you may be									
eligible for a Sr. Ci	eligible for a Sr. Citizen exemption. You must apply by 3/1.								

Property description(s): 15 06 04

Penalty/Interest	<u>Amount</u>	<u> 1 otai Due</u>
0.00	1,725.10	1,725.10
17.25	1,725.10	1,742.35
34.50	1,725.10	1,759.60
	0.00 17.25	0.00 1,725.10 17.25 1,725.10

TOTAL TAXES DUE

\$1,725.10

Apply For Third Party Notification By: 12/15/2017

CHECK BOX [] AND RETURN ENTIRE BILL FOR RECEIPT

Bill No. 000406 2017 TOWN & COUNTY TAXES 044200 RECEIVER'S STUB 5.004-1-25 Town of: Freedom Pay By: 01/31/2017 **Bank Code** 0.00 1,725.10 1,725.10 School: Yorkshire/pioneer 02/28/2017 17.25 1,725.10 1,742.35 Property Address: 11630 Brown School House Rd TOTAL TAXES DUE 03/31/2017 34.50 1.725.10 1,759.60 \$1,725.10

Feldman Norman Feldman Sherrilyn 11630 Brown School House Freedom, NY 14065



* For Fiscal Year 01/01/2017 to 12/31/2017

* Warrant Date 01/01/2017

Bill No. Sequence No.

000407

Page No.

419 1 of 1

MAKE CHECKS PAYABLE TO:

Freedom Tax Collector 1188 Eagle Street POB 89 Sandusky, NY 14133

716-492-0961 ext 1

TO PAY IN PERSON

Sat 9:00AM - Noon

1188 Eagle St Mon 9:00AM-1PM Wed noon-3PM (Jan only) Thurs 12-3PM (Jan only) & 6-8 Fri 9:00AM-1PM

Felschow Mark H Felschow Patty A 11943 North Řd Freedom, NY 14065

SWIS S/B/L ADDRESS & LEGAL DESCRIPTION & CK DIGIT

6.004-1-4.19 044200 Address: 11943 North Rd Town of: Freedom

School: Yorkshire/pioneer

NYS Tax & Finance School District Code:

240 - Rural res Roll Sect. 1 Parcel Acreage: 11.20

Account No. 1255

Bank Code

CNTY 21,300,484 **Estimated State Aid:** 122,000

100.00

122,000

TOWN 92,000

PROPERTY TAXPAYER'S BILL OF RIGHTS

The Total Assessed Value of this property is:

The Uniform Percentage of Value used to establish assessments in your municipality was: The assessor estimates the Full Market Value of this property as of July 1, 2015 was:

If you feel your assessment is too high, you have the right to seek a reduction in the future. For further information, please talk to your assessor or go to www.cattco.org/real_property. Please note that the period for filing complaints on the above assessment has passed.

Value Tax Purpose Full Value Estimate Value Exemption Exemption Tax Purpose Full Value Estimate

PROPERTY TAX	ŒS		% Change From	Taxable Assessed Value or Units	Rates per \$1000				
Taxing Purpose		Total Tax Levy	Prior Year		or per Unit	Tax Amount			
County Tax - 2017		54,596,538	2.2	122,000.00	12.854959	1,568.31			
Town Tax - 2017		486,474	0.5	122,000.00	4.152014	506.55			
Arcade Fire	TOTAL	45,669	-13.8	122,000.00	.542396	66.17			
If 65 or over, and this is your primary residence, you may be									
eligible for a Sr. Ci	itizen exemption	eligible for a Sr. Citizen exemption. You must apply by 3/1.							

Property description(s): 16 06 03 L/p 949-736

For more information, call your assessor at 716/492-0961

PENALTY SCHEDULE	Penalty/Interest	<u>Amount</u>	Total Due
Due By: 01/31/2017	0.00	2,141.03	2,141.03
02/28/2017	21.41	2,141.03	2,162.44
03/31/2017	42.82	2,141.03	2,183.85

TOTAL TAXES DUE

\$2,141.03

Apply For Third Party Notification By: 12/15/2017

CHECK BOX [] AND RETURN ENTIRE BILL FOR RECEIPT

Bill No. 2017 TOWN & COUNTY TAXES 000407 044200 6.004-1-4.19 RECEIVER'S STUB Town of: Freedom Pay By: 01/31/2017 **Bank Code** 0.00 2.141.03 2.141.03 School: Yorkshire/pioneer 02/28/2017 21.41 2,141.03 2,162.44 Property Address: 11943 North Rd TOTAL TAXES DUE 2,183.85 03/31/2017 42.82 2,141.03 \$2,141.03

Felschow Mark H Felschow Patty A 11943 North Rd Freedom, NY 14065



* For Fiscal Year 01/01/2017 to 12/31/2017

* Warrant Date 01/01/2017

Bill No. Sequence No.

000408

Page No.

420 1 of 1

MAKE CHECKS PAYABLE TO:

TO PAY IN PERSON

1188 Eagle St Mon 9:00AM-1PM Wed noon-3PM (Jan only) Thurs 12-3PM (Jan only) & 6-8

Fri 9:00AM-1PM Sat 9:00AM - Noon

716-492-0961 ext 1

Freedom Tax Collector

Sandusky, NY 14133

1188 Eagle Street POB 89

Felser Douglas W Felser Donna M 10602 Osmun Rd

Farmersville Station.NY 14060

SWIS S/B/L ADDRESS & LEGAL DESCRIPTION & CK DIGIT

14.004-1-22 044200

Address: 10602 Osmun Rd

Town of: Freedom

Yorkshire/pioneer School:

NYS Tax & Finance School District Code:

49,800

100.00

49,800

210 - 1 Family Res Roll Sect. 1 Parcel Acreage: 5.50

Account No.

Bank Code

CNTY 21,300,484 **Estimated State Aid:**

TOWN 92,000

PROPERTY TAXPAYER'S BILL OF RIGHTS

The Total Assessed Value of this property is:

The Uniform Percentage of Value used to establish assessments in your municipality was: The assessor estimates the Full Market Value of this property as of July 1, 2015 was:

If you feel your assessment is too high, you have the right to seek a reduction in the future. For further information, please talk to your assessor or go to www.cattco.org/real_property. Please note that the period for filing complaints on the above assessment has passed.

Exemption	<u>Value</u> <u>Tax Purpose</u>	Full Value Estimate	<u>Exemption</u>	Value	Tax Purpose	Full Value Estimate
Vetcom Cts	12,450 CO/TOWN/SCH	I 12,450	Vetdis Cts	19,920	O CO/TOWN/SCH	I 19,920

PROPERTY TAXES Taxing Purpose	<u>s</u>	Total Tax Levy	% Change From <u>Prior Year</u>	Taxable Assessed Value or Units	Rates per \$1000 or per Unit	Tax Amount	
County Tax - 2017		54,596,538	2.2	17,430.00	12.854959	224.06	
Town Tax - 2017		486,474	0.5	17,430.00	4.152014	72.37	
Famersville Fire	TOTAL	18,920	-6.8	49,800.00	.922197	45.93	
If 65 or over, and this is your primary residence, you may be							
eligible for a Sr. Citizen exemption. You must apply by 3/1.							
For more information	, call your ass	essor at 716/492-0961					

Property description(s): 11 06 03

PENALTY SCHEDULE	Penalty/Interest	Amount	Total Due
Due By: 01/31/2017	0.00	342.36	342.36
02/28/2017	3.42	342.36	345.78
03/31/2017	6.85	342.36	349.21

TOTAL TAXES DUE

\$342.36

Apply For Third Party Notification By: 12/15/2017

CHECK BOX [] AND RETURN ENTIRE BILL FOR RECEIPT

Bill No. 000408 2017 TOWN & COUNTY TAXES 044200 14.004-1-22 RECEIVER'S STUB Town of: Freedom Pay By: 01/31/2017 **Bank Code** 0.00 342.36 342.36 School: Yorkshire/pioneer 02/28/2017 3.42 342.36 345.78 Property Address: 10602 Osmun Rd TOTAL TAXES DUE 03/31/2017 342.36 349.21 6.85 \$342.36

Felser Douglas W Felser Donna M 10602 Osmun Rd Farmersville Station, NY 14060



* For Fiscal Year 01/01/2017 to 12/31/2017

* Warrant Date 01/01/2017

Bill No. Sequence No.

000409 421

Page No. 1 of 1

MAKE CHECKS PAYABLE TO:

Freedom Tax Collector 1188 Eagle Street POB 89 Sandusky, NY 14133

716-492-0961 ext 1

TO PAY IN PERSON

Sat 9:00AM - Noon

1188 Eagle St Mon 9:00AM-1PM Wed noon-3PM (Jan only) Thurs 12-3PM (Jan only) & 6-8 Fri 9:00AM-1PM

Feltz Wavne D

11214 Brown School House Freedom, NY 14065

SWIS S/B/L ADDRESS & LEGAL DESCRIPTION & CK DIGIT

13.002-1-21.2 044200

Address: 11214 Brown School House Rd

Town of: Freedom

School: Yorkshire/pioneer

NYS Tax & Finance School District Code:

210 - 1 Family Res Roll Sect. 1

Parcel Acreage: 4.59

Account No.

Bank Code

CNTY 21,300,484 **Estimated State Aid:**

143,400

100.00

143,400

TOWN 92,000

PROPERTY TAXPAYER'S BILL OF RIGHTS

The Total Assessed Value of this property is:

The Uniform Percentage of Value used to establish assessments in your municipality was: The assessor estimates the Full Market Value of this property as of July 1, 2015 was:

If you feel your assessment is too high, you have the right to seek a reduction in the future. For further information, please talk to your assessor or go to www.cattco.org/real_property. Please note that the period for filing complaints on the above assessment has passed.

Value Tax Purpose Full Value Estimate Exemption

Value Exemption Tax Purpose Full Value Estimate

PROPERTY TAXES <u>Taxing Purpose</u>	<u>3</u>	Total Tax Levy	% Change From <u>Prior Year</u>	Taxable Assessed Value or Units	Rates per \$1000 or per Unit	Tax Amount	
County Tax - 2017		54,596,538	2.2	143,400.00	12.854959	1,843.40	
Town Tax - 2017		486,474	0.5	143,400.00	4.152014	595.40	
School Relevy						1,693.13	
Arcade Fire	TOTAL	45,669	-13.8	143,400.00	.542396	77.78	
If 65 or over, and this is your primary residence, you may be							

eligible for a Sr. Citizen exemption. You must apply by 3/1. For more information, call your assessor at 716/492-0961 Taxes from one or more prior levies remain due and owing. For payment information contact the County Treasurers

Office at 716/701-3296 or 716/938-2290.

CONTINUED FAILURE TO PAY ALL OF THE TAXES LEVIED AGAINST THE

PROPERTY WILL RESULT IN THE LOSS OF YOUR PROPERTY.

Property description(s): 13 06 04

Penaity/Interest	Amount	<u> 1 otai Due</u>
0.00	4,209.71	4,209.71
42.10	4,209.71	4,251.81
84.19	4,209.71	4,293.90
	0.00 42.10	42.10 4,209.71

TOTAL TAXES DUE

\$4,209.71

Apply For Third Party Notification By: 12/15/2017

11214 Brown School House Rd

CHECK BOX [] AND RETURN ENTIRE BILL FOR RECEIPT

2017 TOWN & COUNTY TAXES RECEIVER'S STUB

Pay By: 01/31/2017 0.00 4,209,71 4.209.71 02/28/2017 42.10 4,209.71 4,251.81 03/31/2017 84.19 4,209.71 4,293.90

Bill No. 000409 044200 13.002-1-21.2

Bank Code

TOTAL TAXES DUE \$4,209.71

** Prior Taxes Due **

Feltz Wayne D 11214 Brown School House Freedom, NY 14065

Freedom

Yorkshire/pioneer

Town of:

School:

Property Address:



* For Fiscal Year 01/01/2017 to 12/31/2017

* Warrant Date 01/01/2017

Bill No. Sequence No.

000410

422

Page No. 1 of 1

MAKE CHECKS PAYABLE TO:

Freedom Tax Collector 1188 Eagle Street POB 89 Sandusky, NY 14133

716-492-0961 ext 1

TO PAY IN PERSON

Sat 9:00AM - Noon

1188 Eagle St Mon 9:00AM-1PM Wed noon-3PM (Jan only) Thurs 12-3PM (Jan only) & 6-8 Fri 9:00AM-1PM

Feness Angela

11258 Brown Schoolhouse Rd

Freedom, NY 14065

SWIS S/B/L ADDRESS & LEGAL DESCRIPTION & CK DIGIT

13.002-1-20.1 044200

Address: 11258 Brown School House Rd

Town of: Freedom

School: Yorkshire/pioneer

NYS Tax & Finance School District Code:

240 - Rural res Roll Sect. 1

Parcel Acreage: 37.70

126,000

100.00

126,000

Account No. 0248 **Bank Code** 032

Estimated State Aid:

CNTY 21,300,484

TOWN 92,000

PROPERTY TAXPAYER'S BILL OF RIGHTS

The Total Assessed Value of this property is:

The Uniform Percentage of Value used to establish assessments in your municipality was: The assessor estimates the Full Market Value of this property as of July 1, 2015 was:

If you feel your assessment is too high, you have the right to seek a reduction in the future. For further information, please talk to your assessor or go to www.cattco.org/real_property. Please note that the period for filing complaints

on the above assessment has passed.

For more information, call your assessor at 716/492-0961

Value Tax Purpose Full Value Estimate Value Exemption Exemption Tax Purpose Full Value Estimate

PROPERTY TAXES Taxing Purpose	<u>S</u>	Total Tax Levy	% Change From <u>Prior Year</u>	Taxable Assessed Value or Units	Rates per \$1000 or per Unit	Tax Amount	
County Tax - 2017		54,596,538	2.2	126,000.00	12.854959	1,619.72	
Town Tax - 2017		486,474	0.5	126,000.00	4.152014	523.15	
Arcade Fire	TOTAL	45,669	-13.8	126,000.00	.542396	68.34	
If 65 or over, and this is your primary residence, you may be							
eligible for a Sr. Citizen exemption. You must apply by 3/1.							

Property description(s): 13/14 06 04

Ff 1085.00

PENALTY SCHEDULE		Penaity/Interest	Amount	Total Due
Due By:	01/31/2017	0.00	2,211.21	2,211.21
	02/28/2017	22.11	2,211.21	2,233.32
	03/31/2017	44.22	2,211.21	2,255.43

TOTAL TAXES DUE

\$2,211.21

Apply For Third Party Notification By: 12/15/2017

11258 Brown School House Rd

CHECK BOX [] AND RETURN ENTIRE BILL FOR RECEIPT

2017 TOWN & COUNTY TAXES RECEIVER'S STUB

Pay By: 01/31/2017 0.00 2,211,21 2,211,21 02/28/2017 22.11 2,211.21 2,233.32 44.22 2,255.43 03/31/2017 2,211.21

TOTAL TAXES DUE

044200 13.002-1-20.1

Bank Code 032

Bill No.

\$2,211.21

000410

Property Address:

Town of:

School:



Feness Angela 11258 Brown Schoolhouse Rd Freedom, NY 14065

Freedom

Yorkshire/pioneer

* For Fiscal Year 01/01/2017 to 12/31/2017

* Warrant Date 01/01/2017

Bill No. Sequence No.

2.45

Page No.

000411 423

1 of 1

MAKE CHECKS PAYABLE TO: TO PAY IN PERSON

Freedom Tax Collector 1188 Eagle Street POB 89 Sandusky, NY 14133

716-492-0961 ext 1

1188 Eagle St Mon 9:00AM-1PM Wed noon-3PM (Jan only) Thurs 12-3PM (Jan only) & 6-8 Fri 9:00AM-1PM

Sat 9:00AM - Noon

Ferington Keith R 11664 Sparks Rd Arcade, NY 14009 SWIS S/B/L ADDRESS & LEGAL DESCRIPTION & CK DIGIT

6.003-3-11.5 044200 Address: 11664 Sparks Rd

Town of: Freedom

School: Yorkshire/pioneer

NYS Tax & Finance School District Code:

52,900

100.00

52,900

270 - Mfg housing Roll Sect. 1

Parcel Acreage: Account No.

Bank Code

Estimated State Aid:

CNTY 21,300,484

TOWN 92,000

PROPERTY TAXPAYER'S BILL OF RIGHTS

The Total Assessed Value of this property is:

The Uniform Percentage of Value used to establish assessments in your municipality was: The assessor estimates the Full Market Value of this property as of July 1, 2015 was:

If you feel your assessment is too high, you have the right to seek a reduction in the future. For further information, please talk to your assessor or go to www.cattco.org/real_property. Please note that the period for filing complaints

on the above assessment has passed.

Exemption	<u>Value</u> <u>Tax Purpose</u>	Full Value Estimate	<u>Exemption</u>	Value	Tax Purpose	Full Value Estimate
Aged C/t	26,450 COUNTY	26,450	Aged C/t	26,450) TOWN	26,450

PROPERTY TAXES		% Change From	Taxable Assessed Value or Units	Rates per \$1000		
Taxing Purpose	Total Tax Levy	Prior Year		or per Unit	Tax Amount	
County Tax - 2017	54,596,538	2.2	26,450.00	12.854959	340.01	
Town Tax - 2017	486,474	0.5	26,450.00	4.152014	109.82	
School Relevy					10.76	
Arcade Fire TO	TAL 45,669	-13.8	52,900.00	.542396	28.69	
If 65 or over, and this is your primary residence, you may be						
eligible for a Sr. Citizen exemption. You must apply by 3/1.						
For more information, call	your assessor at 716/492-0961					

Ff 175.00 Property description(s): 39 06 03

PENALTY SCHEDULE	Penalty/Interest	Amount	Total Due
Due By: 01/31/2017	0.00	489.28	489.28
02/28/2017	4.89	489.28	494.17
03/31/2017	9.79	489.28	499.07

TOTAL TAXES DUE

\$489.28

Apply For Third Party Notification By: 12/15/2017

CHECK BOX [] AND RETURN ENTIRE BILL FOR RECEIPT

Bill No. 000411 2017 TOWN & COUNTY TAXES 044200 6.003-3-11.5 RECEIVER'S STUB Freedom Town of: Pay By: 01/31/2017 **Bank Code** 0.00 489.28 489.28 School: Yorkshire/pioneer 02/28/2017 4.89 489.28 494.17 Property Address: 11664 Sparks Rd TOTAL TAXES DUE 03/31/2017 9.79 489.28 499.07 \$489.28

Ferington Keith R 11664 Sparks Rd Arcade, NY 14009



* For Fiscal Year 01/01/2017 to 12/31/2017

* Warrant Date 01/01/2017

Bill No. Sequence No.

000412

424

1 of 1

Page No.

MAKE CHECKS PAYABLE TO:

Freedom Tax Collector 1188 Eagle Street POB 89 Sandusky, NY 14133

716-492-0961 ext 1

TO PAY IN PERSON 1188 Eagle St Mon 9:00AM-1PM Wed noon-3PM (Jan only) Thurs 12-3PM (Jan only) & 6-8

Fri 9:00AM-1PM

Sat 9:00AM - Noon

School:

044200

Address:

11189 Rte 98

14.001-3-6

Town of:

Freedom

Yorkshire/pioneer

NYS Tax & Finance School District Code:

51,200

100.00

51,200

SWIS S/B/L ADDRESS & LEGAL DESCRIPTION & CK DIGIT

534 - Social org.

Roll Sect. 1

Parcel Acreage:

Account No.

4.05

Bank Code

Estimated State Aid:

CNTY 21,300,484

TOWN 92,000

PROPERTY TAXPAYER'S BILL OF RIGHTS

FF&S Gun Club

1409 Eagle St

PO Box 145

Attn: Gary Morgan Treas

Sandusky, NY 14133

The Total Assessed Value of this property is:

The Uniform Percentage of Value used to establish assessments in your municipality was:

The assessor estimates the Full Market Value of this property as of July 1, 2015 was:

If you feel your assessment is too high, you have the right to seek a reduction in the future. For further information, please talk to your assessor or go to www.cattco.org/real_property. Please note that the period for filing complaints on the above assessment has passed.

Value Tax Purpose Full Value Estimate Value Exemption Exemption Tax Purpose Full Value Estimate

PROPERTY TAXI Taxing Purpose	<u>ES</u>	Total Tax Levy	% Change From <u>Prior Year</u>	Taxable Assessed Value or Units	Rates per \$1000 or per Unit	Tax Amount		
County Tax - 2017		54,596,538	2.2	51,200.00	12.854959	658.17		
Town Tax - 2017		486,474	0.5	51,200.00	4.152014	212.58		
Arcade Fire	TOTAL	45,669	-13.8	51,200.00	.542396	27.77		
If 65 or over, and th	If 65 or over, and this is your primary residence, you may be							
eligible for a Sr. Cit	izen exemption	. You must apply by 3/1.						

Property description(s): 29 06 03

Freedom

Yorkshire/pioneer

11189 Rte 98

For more information, call your assessor at 716/492-0961

Ff 870.00

PENALTY SCHEDULE Penalty/Interest Amount **Total Due** Due By: 01/31/2017 0.00 898.52 898.52 02/28/2017 8.99 898.52 907.51 03/31/2017 17.97 898.52 916.49

TOTAL TAXES DUE

\$898.52

Apply For Third Party Notification By: 12/15/2017

CHECK BOX [] AND RETURN ENTIRE BILL FOR RECEIPT

2017 TOWN & COUNTY TAXES RECEIVER'S STUB

Pay By: 01/31/2017

02/28/2017

03/31/2017

0.00 898.52 8.99 898.52 17.97 898.52

044200 898.52

907.51

916.49

000412 14.001-3-6

Bank Code

Bill No.

TOTAL TAXES DUE

\$898.52

FF&S Gun Club Attn: Gary Morgan Treas 1409 Eagle St PO Box 145 Sandusky, NY 14133

Town of:

School:

Property Address:



* For Fiscal Year 01/01/2017 to 12/31/2017

* Warrant Date 01/01/2017

Bill No. Sequence No.

000413 425

Page No. 1 of 1

MAKE CHECKS PAYABLE TO:

Freedom Tax Collector 1188 Eagle Street POB 89 Sandusky, NY 14133

TO PAY IN PERSON 1188 Eagle St Mon 9:00AM-1PM Wed noon-3PM (Jan only) Thurs 12-3PM (Jan only) & 6-8

Fri 9:00AM-1PM Sat 9:00AM - Noon

716-492-0961 ext 1

Finch Thomas R 930 Elton Rd

Farmersville Station, NY 14060

SWIS S/B/L ADDRESS & LEGAL DESCRIPTION & CK DIGIT

14.003-1-11.1 044200

Address: 10448 Galen Hill Rd

Town of: Freedom

School: Yorkshire/pioneer

NYS Tax & Finance School District Code:

49,600

100.00

49,600

105 - Vac farmland Roll Sect. 1

70.92

Parcel Acreage:

Account No. 0215

Bank Code

Estimated State Aid:

CNTY 21,300,484

TOWN 92,000

PROPERTY TAXPAYER'S BILL OF RIGHTS

The Total Assessed Value of this property is:

The Uniform Percentage of Value used to establish assessments in your municipality was: The assessor estimates the Full Market Value of this property as of July 1, 2015 was:

If you feel your assessment is too high, you have the right to seek a reduction in the future. For further information, please talk to your assessor or go to www.cattco.org/real_property. Please note that the period for filing complaints

on the above assessment has passed.

For more information, call your assessor at 716/492-0961

Value Tax Purpose Full Value Estimate Value Exemption Exemption Tax Purpose Full Value Estimate Ag Dist 22,150 CO/TOWN/SCH 22,150

PROPERTY TAXE Taxing Purpose	<u>s</u>	Total Tax Levy	% Change From <u>Prior Year</u>	Taxable Assessed Value or Units	Rates per \$1000 or per Unit	Tax Amount		
County Tax - 2017		54,596,538	2.2	27,450.00	12.854959	352.87		
Town Tax - 2017		486,474	0.5	27,450.00	4.152014	113.97		
Famersville Fire	TOTAL	18,920	-6.8	49,600.00	.922197	45.74		
If 65 or over, and this is your primary residence, you may be								
eligible for a Sr. Citiz	eligible for a Sr. Citizen exemption. You must apply by 3/1.							

MAY BE SUBJECT TO PAYMENT UNDER AG DIST LAW UNTIL 2020

Property description(s): 27/35 06 03

PENALTY SCHEDULE	Penalty/Interest	Amount	Total Due	T
Due By: 01/31/2017	0.00	512.58	512.58	TO
02/28/2017	5.13	512.58	517.71	
03/31/2017	10.25	512.58	522.83	

OTAL TAXES DUE

\$512.58

Apply For Third Party Notification By: 12/15/2017

CHECK BOX [] AND RETURN ENTIRE BILL FOR RECEIPT

Bill No. 000413 2017 TOWN & COUNTY TAXES 044200 14.003-1-11.1 RECEIVER'S STUB Town of: Freedom Pay By: 01/31/2017 **Bank Code** 0.00 512.58 512.58 School: Yorkshire/pioneer 02/28/2017 5.13 512.58 517.71 Property Address: 10448 Galen Hill Rd TOTAL TAXES DUE 03/31/2017 10.25 522.83 512.58 \$512.58

Finch Thomas R 930 Elton Rd

Farmersville Station.NY 14060



* For Fiscal Year 01/01/2017 to 12/31/2017

* Warrant Date 01/01/2017

Bill No. Sequence No. Page No.

000414 426

1 of 1

MAKE CHECKS PAYABLE TO:

Freedom Tax Collector 1188 Eagle Street POB 89 Sandusky, NY 14133

716-492-0961 ext 1

Aged C/t

TO PAY IN PERSON

1188 Eagle St Mon 9:00AM-1PM Wed noon-3PM (Jan only) Thurs 12-3PM (Jan only) & 6-8

Fri 9:00AM-1PM Sat 9:00AM - Noon

Finch Thomas R 930 Elton Rd

Farmersville Station, NY 14060

SWIS S/B/L ADDRESS & LEGAL DESCRIPTION & CK DIGIT

23.001-1-11 044200

Address: 10048 Galen Hill Rd

Town of: Freedom Cuba-Rush Cent School:

NYS Tax & Finance School District Code:

112 - Dairy farm Roll Sect. 1

Parcel Acreage: 109.65

Account No. 0214

Bank Code

CNTY 21,300,484 **Estimated State Aid:** 162,100

100.00

162,100

TOWN 92,000

PROPERTY TAXPAYER'S BILL OF RIGHTS

The Total Assessed Value of this property is:

The Uniform Percentage of Value used to establish assessments in your municipality was: The assessor estimates the Full Market Value of this property as of July 1, 2015 was:

If you feel your assessment is too high, you have the right to seek a reduction in the future. For further information, please talk to your assessor or go to www.cattco.org/real_property. Please note that the period for filing complaints on the above assessment has passed.

35,409

Value Tax Purpose Exemption <u>Value</u> <u>Tax Purpose</u> Full Value Estimate Exemption Full Value Estimate Ag Dist 60,931 CO/TOWN/SCH 60,931 Aged C/t 35,409 COUNTY 35,409

PROPERTY TAXE	<u>S</u>		% Change From	Taxable Assessed Value or Units	Rates per \$1000		
Taxing Purpose		Total Tax Levy	Prior Year	Tunus Tassessed Value of Chills	or per Unit	Tax Amount	
County Tax - 2017		54,596,538	2.2	65,760.00	12.854959	845.34	
Town Tax - 2017		486,474	0.5	65,760.00	4.152014	273.04	
Famersville Fire	TOTAL	18,920	-6.8	162,100.00	.922197	149.49	
If 65 or over, and this is your primary residence, you may be							
eligible for a Sr. Citiz	zen exemption	. You must apply by 3/1.					

MAY BE SUBJECT TO PAYMENT UNDER AG DIST LAW UNTIL 2020

For more information, call your assessor at 716/492-0961

35,409 TOWN

Property description(s): 25 06 03

Penalty/Interest	<u>Amount</u>	Total Due
0.00	1,267.87	1,267.87
12.68	1,267.87	1,280.55
25.36	1,267.87	1,293.23
	0.00 12.68	0.00 1,267.87 12.68 1,267.87

TOTAL TAXES DUE

\$1,267.87

Apply For Third Party Notification By: 12/15/2017

CHECK BOX [] AND RETURN ENTIRE BILL FOR RECEIPT

Bill No. 000414 2017 TOWN & COUNTY TAXES 044200 23.001-1-11 RECEIVER'S STUB Freedom Town of: Pay By: 01/31/2017 **Bank Code** 0.00 1.267.87 1,267.87 School: Cuba-Rush Cent 02/28/2017 12.68 1,267.87 1,280.55 Property Address: 10048 Galen Hill Rd TOTAL TAXES DUE 03/31/2017 25.36 1,267.87 1,293.23 \$1,267.87

Finch Thomas R 930 Elton Rd

Farmersville Station.NY 14060



* For Fiscal Year 01/01/2017 to 12/31/2017

* Warrant Date 01/01/2017

Bill No. Sequence No.

1.03

000415 427

Page No. 1 of 1

MAKE CHECKS PAYABLE TO:

Freedom Tax Collector 1188 Eagle Street POB 89 Sandusky, NY 14133

716-492-0961 ext 1

TO PAY IN PERSON

1188 Eagle St Mon 9:00AM-1PM Wed noon-3PM (Jan only) Thurs 12-3PM (Jan only) & 6-8 Fri 9:00AM-1PM Sat 9:00AM - Noon

Fish Larry D Sr Fish Susan M 729 Freedom Rd Freedom, NY 14065

SWIS S/B/L ADDRESS & LEGAL DESCRIPTION & CK DIGIT

14.002-3-15 044200 Address: 729 Freedom Rd Town of: Freedom

Yorkshire/pioneer School:

NYS Tax & Finance School District Code:

210 - 1 Family Res Roll Sect. 1

Parcel Acreage: Account No.

Bank Code

CNTY 21,300,484 **Estimated State Aid:** 98,600

TOWN 92,000

PROPERTY TAXPAYER'S BILL OF RIGHTS

The Total Assessed Value of this property is:

The Uniform Percentage of Value used to establish assessments in your municipality was: 100.00 The assessor estimates the Full Market Value of this property as of July 1, 2015 was: 98,600

If you feel your assessment is too high, you have the right to seek a reduction in the future. For further information, please talk to your assessor or go to www.cattco.org/real_property. Please note that the period for filing complaints

on the above assessment has passed.

For more information, call your assessor at 716/492-0961

Exemption	<u>Value </u>	<u>Exemption</u>	<u>Value Tax Purpose</u> <u>Ful</u>	1 Value Estimate
Vetwar Cts	12,000 CO/TOWN/SCH 12,000	Vetwar Cts	12,000 CO/TOWN/SCH	12,000
Vetdis Cts	40,000 CO/TOWN/SCH 40,000	Aged C/t	17,300 COUNTY	17,300
Aged C/t	17,300 TOWN 17,300			

PROPERTY TAXE	E <u>S</u>		% Change From	Taxable Assessed Value or Units	Rates per \$1000	
Taxing Purpose		Total Tax Levy	Prior Year	Tunus Tabbesseu Vuide 62 Cinus	or per Unit	Tax Amount
County Tax - 2017		54,596,538	2.2	17,300.00	12.854959	222.39
Town Tax - 2017		486,474	0.5	17,300.00	4.152014	71.83
Arcade Fire	TOTAL	45,669	-13.8	98,600.00	.542396	53.48
If 65 or over, and this is your primary residence, you may be						
eligible for a Sr. Citizen exemption. You must apply by 3/1.						

Property description(s): 21 06 03

PENALTY SCHEDULE	renaity/interest	Amount	1 otal Due
Due By: 01/31/2017	0.00	347.70	347.70
02/28/2017	3.48	347.70	351.18
03/31/2017	6.95	347.70	354.65

TOTAL TAXES DUE

\$347.70

Apply For Third Party Notification By: 12/15/2017

CHECK BOX [] AND RETURN ENTIRE BILL FOR RECEIPT

Bill No. 000415 2017 TOWN & COUNTY TAXES 044200 14.002-3-15 RECEIVER'S STUB Town of: Freedom 347.70 Bank Code Pay By: 01/31/2017 0.00 347.70 School: Yorkshire/pioneer 02/28/2017 3.48 347.70 351.18 Property Address: 729 Freedom Rd TOTAL TAXES DUE 03/31/2017 6.95 347.70 354.65 \$347.70

Fish Larry D Sr Fish Susan M 729 Freedom Rd Freedom, NY 14065



* For Fiscal Year 01/01/2017 to 12/31/2017

* Warrant Date 01/01/2017

Bill No. Sequence No.

000416 428

Page No. 1 of 1

MAKE CHECKS PAYABLE TO:

Freedom Tax Collector 1188 Eagle Street POB 89 Sandusky, NY 14133

716-492-0961 ext 1

TO PAY IN PERSON

1188 Eagle St Mon 9:00AM-1PM Wed noon-3PM (Jan only) Thurs 12-3PM (Jan only) & 6-8

Fri 9:00AM-1PM Sat 9:00AM - Noon

Fish Larry Jr

11481 Mutton Hollow Rd Arcade, NY 14009

SWIS S/B/L ADDRESS & LEGAL DESCRIPTION & CK DIGIT

14.005-1-58 044200

Address: 11481 Mutton Hollow Rd

Town of: Freedom

School: Yorkshire/pioneer

NYS Tax & Finance School District Code:

270 - Mfg housing Roll Sect. 1

Parcel Dimensions: 160.60 X 200.00

15,700

100.00

15,700

Account No.

Bank Code

Estimated State Aid:

CNTY 21,300,484

TOWN 92,000

PROPERTY TAXPAYER'S BILL OF RIGHTS

The Total Assessed Value of this property is:

The Uniform Percentage of Value used to establish assessments in your municipality was: The assessor estimates the Full Market Value of this property as of July 1, 2015 was:

If you feel your assessment is too high, you have the right to seek a reduction in the future. For further information, please talk to your assessor or go to www.cattco.org/real_property. Please note that the period for filing complaints on the above assessment has passed.

Value Tax Purpose Full Value Estimate Value Exemption Exemption Tax Purpose Full Value Estimate

PROPERTY TAX Taxing Purpose	<u>KES</u>	Total Tax Levy	% Change From <u>Prior Year</u>	Taxable Assessed Value or Units	Rates per \$1000 or per Unit	Tax Amount	
County Tax - 2017	7	54,596,538	2.2	15,700.00	12.854959	201.82	
Town Tax - 2017		486,474	0.5	15,700.00	4.152014	65.19	
School Relevy						233.35	
Arcade Fire	TOTAL	45,669	-13.8	15,700.00	.542396	8.52	
Light	TOTAL	2,500	0.0	15,700.00	.249813	3.92	
If 65 or over, and this is your primary residence, you may be							
eligible for a Sr. Citizen exemption. You must apply by 3/1.							
For more informat	For more information, call your assessor at 716/492-0961						

Property description(s): 38 06 03

PENALTY SCHEDULE	Penalty/Interest	<u>Amount</u>	Total Due
Due By: 01/31/2017	0.00	512.80	512.80
02/28/2017	5.13	512.80	517.93
03/31/2017	10.26	512.80	523.06

TOTAL TAXES DUE

\$512.80

Apply For Third Party Notification By: 12/15/2017

CHECK BOX [] AND RETURN ENTIRE BILL FOR RECEIPT

Bill No. 000416 2017 TOWN & COUNTY TAXES 044200 RECEIVER'S STUB 14.005-1-58 Freedom Town of: Pay By: 01/31/2017 Bank Code 0.00 512.80 512.80 School: Yorkshire/pioneer 02/28/2017 5.13 512.80 517.93 Property Address: 11481 Mutton Hollow Rd TOTAL TAXES DUE 03/31/2017 10.26 512.80 523.06 \$512.80

Fish Larry Jr

11481 Mutton Hollow Rd Arcade, NY 14009



* For Fiscal Year 01/01/2017 to 12/31/2017

* Warrant Date 01/01/2017

Bill No. Sequence No. Page No. 000417 429

1

429 1 of 1

MAKE CHECKS PAYABLE TO:

Freedom Tax Collector 1188 Eagle Street POB 89 Sandusky, NY 14133

716-492-0961 ext 1

TO PAY IN PERSON

1188 Eagle St Mon 9:00AM-1PM Wed noon-3PM (Jan only) Thurs 12-3PM (Jan only) & 6-8

Fri 9:00AM-1PM Sat 9:00AM - Noon

Fiske Gary P Fiske Cindy L 10674 Osmun Rd

Farmersville Station.NY 14060

SWIS S/B/L ADDRESS & LEGAL DESCRIPTION & CK DIGIT

044200 14.004-1-21.7 Address: 10674 Osmun Rd **Town of:** Freedom

own or.

School: Yorkshire/pioneer

NYS Tax & Finance School District Code:

19,900

100.00

19,900

270 - Mfg housing **Roll Sect.** 1 **Parcel Dimensions:** 165.00 X 240.00

Account No. 1195

Bank Code

Estimated State Aid:

CNTY 21,300,484

TOWN 92,000

PROPERTY TAXPAYER'S BILL OF RIGHTS

The Total Assessed Value of this property is:

The Uniform Percentage of Value used to establish assessments in your municipality was:
The assessor estimates the Full Market Value of this property as of July 1, 2015 was:

If you feel your assessment is too high, you have the right to seek a reduction in the future. For further information, please talk to your assessor or go to www.cattco.org/real_property. Please note that the period for filing complaints on the above assessment has passed.

 Exemption
 Value
 Tax Purpose
 Full Value Estimate
 Exemption
 Value
 Tax Purpose
 Full Value Estimate

 Vetdis Cts
 9,950 CO/TOWN/SCH
 9,950
 Vetcom Cts
 4,975 CO/TOWN/SCH
 4,975

PROPERTY TAXES	<u>S</u>		% Change From	Taxable Assessed Value or Units	Rates per \$1000	
Taxing Purpose		Total Tax Levy	Prior Year		or per Unit	Tax Amount
County Tax - 2017		54,596,538	2.2	4,975.00	12.854959	63.95
Town Tax - 2017		486,474	0.5	4,975.00	4.152014	20.66
Famersville Fire	TOTAL	18,920	-6.8	19,900.00	.922197	18.35
If 65 or over, and this is your primary residence, you may be						
eligible for a Sr. Citizen exemption. You must apply by 3/1.						
For more information	For more information, call your assessor at 716/492-0961					

Property description(s): 11 06 03

PENALTY SCHEDULE	Penalty/Interest	<u>Amount</u>	Total Due
Due By: 01/31/2017	0.00	102.96	102.96
02/28/2017	1.03	102.96	103.99
03/31/2017	2.06	102.96	105.02

TOTAL TAXES DUE

\$102.96

Apply For Third Party Notification By: 12/15/2017

Taxes paid by _____CA CH

CHECK BOX [] AND RETURN ENTIRE BILL FOR RECEIPT

Bill No. 000417 2017 TOWN & COUNTY TAXES 044200 14.004-1-21.7 RECEIVER'S STUB Town of: Freedom Pay By: 01/31/2017 **Bank Code** 0.00 102.96 102.96 School: Yorkshire/pioneer 02/28/2017 1.03 102.96 103.99 Property Address: 10674 Osmun Rd TOTAL TAXES DUE 03/31/2017 2.06 102.96 105.02 \$102.96

Fiske Gary P Fiske Cindy L 10674 Osmun Rd Farmersville Station, NY 14060



* For Fiscal Year 01/01/2017 to 12/31/2017

Bill No. Sequence No.

000418 430

Page No.

1 of 1

* Warrant Date 01/01/2017

MAKE CHECKS PAYABLE TO:

Freedom Tax Collector 1188 Eagle Street POB 89 Sandusky, NY 14133

716-492-0961 ext 1

TO PAY IN PERSON 1188 Eagle St Mon 9:00AM-1PM Wed noon-3PM (Jan only) Thurs 12-3PM (Jan only) & 6-8

Fri 9:00AM-1PM Sat 9:00AM - Noon

Fitch Gary Fitch Diane

1791 Cheeseman Hill Rd Delevan, NY 14042

SWIS S/B/L ADDRESS & LEGAL DESCRIPTION & CK DIGIT

22.002-3-4.3 044200

Address: 1791 Cheeseman Hill Rd

Town of: Freedom

School: Yorkshire/pioneer

NYS Tax & Finance School District Code:

161.900

100.00

161.900

240 - Rural res Roll Sect. 1 6.70

Parcel Acreage: Account No.

Bank Code

Estimated State Aid:

CNTY 21,300,484

TOWN 92,000

PROPERTY TAXPAYER'S BILL OF RIGHTS

The Total Assessed Value of this property is:

The Uniform Percentage of Value used to establish assessments in your municipality was: The assessor estimates the Full Market Value of this property as of July 1, 2015 was:

If you feel your assessment is too high, you have the right to seek a reduction in the future. For further information, please talk to your assessor or go to www.cattco.org/real_property. Please note that the period for filing complaints

on the above assessment has passed.

For more information, call your assessor at 716/492-0961

Value Tax Purpose Full Value Estimate Value Exemption Exemption Tax Purpose Full Value Estimate

PROPERTY TAX <u>Taxing Purpose</u>	<u>ES</u>	Total Tax Levy	% Change From <u>Prior Year</u>	Taxable Assessed Value or Units	Rates per \$1000 or per Unit	Tax Amount
County Tax - 2017		54,596,538	2.2	161,900.00	12.854959	2,081.22
Town Tax - 2017		486,474	0.5	161,900.00	4.152014	672.21
Delevan Fire	TOTAL	10,000	0.0	161,900.00	.422232	68.36
If 65 or over, and this is your primary residence, you may be						
eligible for a Sr. Ci	tizen exemption	You must apply by 3/1.				

Property description(s): 02/10 06 04

Penaity/Interest	Amount	<u> 1 otai Due</u>
0.00	2,821.79	2,821.79
28.22	2,821.79	2,850.01
56.44	2,821.79	2,878.23
	0.00 28.22	0.00 2,821.79 28.22 2,821.79

TOTAL TAXES DUE

\$2,821.79

Apply For Third Party Notification By: 12/15/2017

2.821.79

2,850.01

2,878.23

CHECK BOX [] AND RETURN ENTIRE BILL FOR RECEIPT

2017 TOWN & COUNTY TAXES RECEIVER'S STUB

03/31/2017

Pay By: 01/31/2017 0.00 2.821.79 02/28/2017

28.22 2,821.79 56.44 2,821.79 Bill No. 000418 044200 22.002-3-4.3

Bank Code

TOTAL TAXES DUE

\$2,821.79

Fitch Gary Fitch Diane 1791 Cheeseman Hill Rd Delevan, NY 14042

Freedom

Yorkshire/pioneer

1791 Cheeseman Hill Rd

Town of:

School:

Property Address:



* For Fiscal Year 01/01/2017 to 12/31/2017

* Warrant Date 01/01/2017

Bill No. Sequence No.

000419

Page No. 1 of 1

431

MAKE CHECKS PAYABLE TO:

Freedom Tax Collector 1188 Eagle Street POB 89 Sandusky, NY 14133

716-492-0961 ext 1

TO PAY IN PERSON

Sat 9:00AM - Noon

1188 Eagle St Mon 9:00AM-1PM Wed noon-3PM (Jan only) Thurs 12-3PM (Jan only) & 6-8 Fri 9:00AM-1PM

Fitzpatrick David 864 Hughes Rd Arcade, NY 14009

SWIS S/B/L ADDRESS & LEGAL DESCRIPTION & CK DIGIT

6.003-5-9.2 044200 Address: 864 Hughes Rd Town of: Freedom

School: Yorkshire/pioneer

NYS Tax & Finance School District Code:

72,200

100.00

210 - 1 Family Res Roll Sect. 1 1.25

Parcel Acreage: Account No. 1173 **Bank Code** 017

Estimated State Aid:

CNTY 21,300,484

TOWN 92,000

PROPERTY TAXPAYER'S BILL OF RIGHTS

The Total Assessed Value of this property is:

The Uniform Percentage of Value used to establish assessments in your municipality was: The assessor estimates the Full Market Value of this property as of July 1, 2015 was:

72,200 If you feel your assessment is too high, you have the right to seek a reduction in the future. For further information, please talk to your assessor or go to www.cattco.org/real_property. Please note that the period for filing complaints on the above assessment has passed.

Value Tax Purpose Full Value Estimate Value Exemption Exemption Tax Purpose Full Value Estimate

PROPERTY TAXI Taxing Purpose	<u>ES</u>	Total Tax Levy	% Change From <u>Prior Year</u>	Taxable Assessed Value or Units	Rates per \$1000 or per Unit	Tax Amount
County Tax - 2017		54,596,538	2.2	72,200.00	12.854959	928.13
Town Tax - 2017		486,474	0.5	72,200.00	4.152014	299.78
Arcade Fire	TOTAL	45,669	-13.8	72,200.00	.542396	39.16
If 65 or over, and this is your primary residence, you may be						
eligible for a Sr. Citizen exemption. You must apply by 3/1.						
For more informatio	For more information, call your assessor at 716/492-0961					

Property description(s): 31 06 03

Penaity/Interest	Amount	<u> 1 otai Due</u>
0.00	1,267.07	1,267.07
12.67	1,267.07	1,279.74
25.34	1,267.07	1,292.41
	0.00 12.67	0.00 1,267.07 12.67 1,267.07

TOTAL TAXES DUE

\$1,267.07

Apply For Third Party Notification By: 12/15/2017

CHECK BOX [] AND RETURN ENTIRE BILL FOR RECEIPT

Bill No. 000419 2017 TOWN & COUNTY TAXES 044200 RECEIVER'S STUB 6.003-5-9.2 Town of: Freedom Pay By: 01/31/2017 Bank Code 017 0.00 1.267.07 1.267.07 School: Yorkshire/pioneer 02/28/2017 12.67 1,267.07 1,279.74 Property Address: 864 Hughes Rd TOTAL TAXES DUE 03/31/2017 25.34 1,267.07 1,292.41 \$1,267.07

Fitzpatrick David 864 Hughes Rd Arcade, NY 14009



* For Fiscal Year 01/01/2017 to 12/31/2017

* Warrant Date 01/01/2017

Bill No. Sequence No. Page No. 000420 432

432 1 of 1

MAKE CHECKS PAYABLE TO:

Freedom Tax Collector 1188 Eagle Street POB 89 Sandusky, NY 14133

716-492-0961 ext 1

TO PAY IN PERSON

1188 Eagle St Mon 9:00AM-1PM Wed noon-3PM (Jan only) Thurs 12-3PM (Jan only) & 6-8 Fri 9:00AM-1PM

Sat 9:00AM - IPM

Fitzpatrick Denise M 401 Genesee Rd Arcade, NY 14009 SWIS S/B/L ADDRESS & LEGAL DESCRIPTION & CK DIGIT

044200 14.005-2-11.2 Address: 11389 Rte 98 **Town of:** Freedom

School: Yorkshire/pioneer

NYS Tax & Finance School District Code: 210 - 1 Family Res Roll Sect. 1

68,200

Parcel Dimensions: 27.00 X 185.00

Account No. 1433 Bank Code 017

Estimated State Aid:

CNTY 21,300,484

TOWN 92,000

PROPERTY TAXPAYER'S BILL OF RIGHTS

The Total Assessed Value of this property is:

The **Uniform Percentage of Value** used to establish assessments in your municipality was: 100.00

The assessor estimates the **Full Market Value** of this property **as of July 1, 2015 was:** 68,200

If you feel your assessment is too high, you have the right to seek a reduction in the future. For further information, please talk to your assessor or go to www.cattco.org/real_property. Please note that the period for filing complaints

on the above assessment has passed.

For more information, call your assessor at 716/492-0961

<u>Exemption</u> <u>Value Tax Purpose</u> <u>Full Value Estimate</u> <u>Exemption</u> <u>Value Tax Purpose</u> <u>Full Value Estimate</u>

PROPERTY TAX	<u>ES</u>		% Change From	Taxable Assessed Value or Units	Rates per \$1000	
Taxing Purpose		Total Tax Levy	Prior Year		or per Unit	Tax Amount
County Tax - 2017		54,596,538	2.2	68,200.00	12.854959	876.71
Town Tax - 2017		486,474	0.5	68,200.00	4.152014	283.17
Arcade Fire	TOTAL	45,669	-13.8	68,200.00	.542396	36.99
Light	TOTAL	2,500	0.0	68,200.00	.249813	17.04
If 65 or over, and this is your primary residence, you may be						
eligible for a Sr. Citizen exemption. You must apply by 3/1.						

Property description(s): 38 6 3

PENALTY SCHEDUI	LE <u>Penaity/Interest</u>	Amount	<u> 1 otai Due</u>	TOTAL TAVEC DIE
Due By: 01/31/2017	0.00	1,213.91	1,213.91	TOTAL TAXES DUE
02/28/2017	12.14	1,213.91	1,226.05	
03/31/2017	24.28	1,213.91	1,238.19	

\$1,213.91

Apply For Third Party Notification By: 12/15/2017

Taxes paid by _____CA CH

CHECK BOX [] AND RETURN ENTIRE BILL FOR RECEIPT

Bill No. 000420 2017 TOWN & COUNTY TAXES 044200 14.005-2-11.2 RECEIVER'S STUB Town of: Freedom Pay By: 01/31/2017 Bank Code 017 0.00 1.213.91 1.213.91 School: Yorkshire/pioneer 02/28/2017 12.14 1,213.91 1,226.05 Property Address: 11389 Rte 98 TOTAL TAXES DUE 03/31/2017 24.28 1,213.91 1,238.19 \$1,213.91

Fitzpatrick Denise M 401 Genesee Rd Arcade, NY 14009



* For Fiscal Year 01/01/2017 to 12/31/2017

* Warrant Date 01/01/2017

Bill No. Sequence No.

5.11

000421

433 1 of 1

Page No.

MAKE CHECKS PAYABLE TO:

Freedom Tax Collector 1188 Eagle Street POB 89 Sandusky, NY 14133

TO PAY IN PERSON 1188 Eagle St Mon 9:00AM-1PM

Wed noon-3PM (Jan only) Thurs 12-3PM (Jan only) & 6-8

Fri 9:00AM-1PM

716-492-0961 ext 1

Sat 9:00AM - Noon

FLECK ROY

67 HERITAGE DRIVE LANCASTER, NY 14086

SWIS S/B/L ADDRESS & LEGAL DESCRIPTION & CK DIGIT

5.004-1-20 044200

Address: 11754 Brown School House Rd

Town of: Freedom

School: Yorkshire/pioneer

NYS Tax & Finance School District Code:

65.500

100.00

65.500

210 - 1 Family Res Roll Sect. 1

Parcel Acreage:

Account No.

Estimated State Aid:

Bank Code

CNTY 21,300,484

TOWN 92,000

PROPERTY TAXPAYER'S BILL OF RIGHTS

The Total Assessed Value of this property is:

The Uniform Percentage of Value used to establish assessments in your municipality was:

The assessor estimates the Full Market Value of this property as of July 1, 2015 was:

If you feel your assessment is too high, you have the right to seek a reduction in the future. For further information, please talk to your assessor or go to www.cattco.org/real_property. Please note that the period for filing complaints on the above assessment has passed.

Value Tax Purpose Full Value Estimate Value Exemption Exemption Tax Purpose Full Value Estimate

PROPERTY TAX Taxing Purpose		Total Tax Levy	% Change From <u>Prior Year</u>	Taxable Assessed Value or Units	Rates per \$1000 or per Unit	Tax Amount
County Tax - 2017	7	54,596,538	2.2	65,500.00	12.854959	842.00
Town Tax - 2017		486,474	0.5	65,500.00	4.152014	271.96
Arcade Fire	TOTAL	45,669	-13.8	65,500.00	.542396	35.53
If 65 or over, and	this is your prima	ry residence, you may be				

eligible for a Sr. Citizen exemption. You must apply by 3/1. For more information, call your assessor at 716/492-0961 Taxes from one or more prior levies remain due and owing.

For payment information contact the County Treasurers

Office at 716/701-3296 or 716/938-2290.

CONTINUED FAILURE TO PAY ALL OF THE TAXES LEVIED AGAINST THE

PROPERTY WILL RESULT IN THE LOSS OF YOUR PROPERTY.

Property description(s): 15 06 04

PENALTY SCHEDULE	Penalty/Interest	Amount	Total Due	TOTAL TAXES DIE
Due By: 01/31/2017	0.00	1,149.49	1,149.49	TOTAL TAXES DUE
02/28/2017	11.49	1,149.49	1,160.98	
03/31/2017	22.99	1,149.49	1,172.48	

\$1,149.49

** Prior Taxes Due **

Apply For Third Party Notification By: 12/15/2017

CHECK BOX [] AND RETURN ENTIRE BILL FOR RECEIPT

Bill No. 000421 2017 TOWN & COUNTY TAXES RECEIVER'S STUB 044200 5.004-1-20 Freedom Town of: Pay By: 01/31/2017 **Bank Code** 0.00 1.149.49 1.149.49 School: Yorkshire/pioneer 02/28/2017 11.49 1,149.49 1,160.98 Property Address: 11754 Brown School House Rd TOTAL TAXES DUE 1.149.49 03/31/2017 22.99 1,172.48 \$1,149,49

FLECK ROY **67 HERITAGE DRIVE** LANCASTER, NY 14086

* For Fiscal Year 01/01/2017 to 12/31/2017

* Warrant Date 01/01/2017

Bill No. Sequence No.

000422 434

Page No. 1 of 1

MAKE CHECKS PAYABLE TO:

Freedom Tax Collector 1188 Eagle Street POB 89 Sandusky, NY 14133

716-492-0961 ext 1

TO PAY IN PERSON

1188 Eagle St Mon 9:00AM-1PM Wed noon-3PM (Jan only) Thurs 12-3PM (Jan only) & 6-8

Fri 9:00AM-1PM Sat 9:00AM - Noon

Ford Darlene M Lang Danny A Sr 1519 Edmunds Rd Freedom, NY 14065 SWIS S/B/L ADDRESS & LEGAL DESCRIPTION & CK DIGIT

14.003-1-3.4 044200

Address: 1519 Edmunds Rd

Town of: Freedom

School: Yorkshire/pioneer

NYS Tax & Finance School District Code:

135.000

100.00

135.000

210 - 1 Family Res Roll Sect. 1

Parcel Acreage: 3.10 1122

Account No. **Bank Code** 032

Estimated State Aid:

CNTY 21,300,484

TOWN 92,000

PROPERTY TAXPAYER'S BILL OF RIGHTS

The Total Assessed Value of this property is:

The Uniform Percentage of Value used to establish assessments in your municipality was: The assessor estimates the Full Market Value of this property as of July 1, 2015 was:

If you feel your assessment is too high, you have the right to seek a reduction in the future. For further information, please talk to your assessor or go to www.cattco.org/real_property. Please note that the period for filing complaints on the above assessment has passed.

Value Tax Purpose Full Value Estimate Value Exemption Exemption Tax Purpose Full Value Estimate

PROPERTY TAXI	E <u>S</u>		% Change From	Taxable Assessed Value or Units	Rates per \$1000	
Taxing Purpose		Total Tax Levy	Prior Year	Tunuse Tablessed Value of Chills	or per Unit	Tax Amount
County Tax - 2017		54,596,538	2.2	135,000.00	12.854959	1,735.42
Town Tax - 2017		486,474	0.5	135,000.00	4.152014	560.52
Arcade Fire	TOTAL	45,669	-13.8	135,000.00	.542396	73.22
If 65 or over, and this is your primary residence, you may be						
eligible for a Sr. Citizen exemption. You must apply by 3/1.						

Property description(s): 04 06 04

For more information, call your assessor at 716/492-0961

Ff 400.00

PENALTY SCHEDULE	Penalty/Interest	<u>Amount</u>	Total Due	
Due By: 01/31/2017	0.00	2,369.16	2,369.16	
02/28/2017	23.69	2,369.16	2,392.85	
03/31/2017	47.38	2,369.16	2,416.54	

TOTAL TAXES DUE

\$2,369.16

\$2,369.16

Apply For Third Party Notification By: 12/15/2017

CHECK BOX [] AND RETURN ENTIRE BILL FOR RECEIPT

Bill No. 000422 2017 TOWN & COUNTY TAXES 044200 14.003-1-3.4 RECEIVER'S STUB Town of: Freedom Pay By: 01/31/2017 Bank Code 032 0.00 2,369,16 2,369.16 School: Yorkshire/pioneer 02/28/2017 23.69 2,369.16 2,392.85 Property Address: 1519 Edmunds Rd TOTAL TAXES DUE 03/31/2017 47.38 2,369.16 2,416.54

Ford Darlene M Lang Danny A Sr 1519 Edmunds Rd Freedom, NY 14065



* For Fiscal Year 01/01/2017 to 12/31/2017

* Warrant Date 01/01/2017

Bill No. Sequence No.

000423 435

Page No. 1 of 1

MAKE CHECKS PAYABLE TO:

Freedom Tax Collector 1188 Eagle Street POB 89 Sandusky, NY 14133

716-492-0961 ext 1

TO PAY IN PERSON

1188 Eagle St Mon 9:00AM-1PM Wed noon-3PM (Jan only) Thurs 12-3PM (Jan only) & 6-8

Fri 9:00AM-1PM Sat 9:00AM - Noon

Fortungbare Rudy Fortungbare Susan 1571 Edmunds Rd Freedom, NY 14065

SWIS S/B/L ADDRESS & LEGAL DESCRIPTION & CK DIGIT

14.003-1-3.8 044200 Address: 1571 Edmunds Rd

Town of: Freedom

School: Yorkshire/pioneer

NYS Tax & Finance School District Code:

60,000

100.00

60,000

270 - Mfg housing Roll Sect. 1

Parcel Acreage: 3.10 Account No. 1311 **Bank Code** 017

Estimated State Aid:

CNTY 21,300,484

TOWN 92,000

PROPERTY TAXPAYER'S BILL OF RIGHTS

The Total Assessed Value of this property is:

The Uniform Percentage of Value used to establish assessments in your municipality was: The assessor estimates the Full Market Value of this property as of July 1, 2015 was:

If you feel your assessment is too high, you have the right to seek a reduction in the future. For further information, please talk to your assessor or go to www.cattco.org/real_property. Please note that the period for filing complaints

on the above assessment has passed.

For more information, call your assessor at 716/492-0961

Value Tax Purpose Full Value Estimate Value Exemption Exemption Tax Purpose Full Value Estimate

PROPERTY TAXES Taxing Purpose		Total Tax Levy	% Change From <u>Prior Year</u>	Taxable Assessed Value or Units	Rates per \$1000 or per Unit	Tax Amount
County Tax - 2017		54,596,538	2.2	60,000.00	12.854959	771.30
Town Tax - 2017		486,474	0.5	60,000.00	4.152014	249.12
Arcade Fire	TOTAL	45,669	-13.8	60,000.00	.542396	32.54
If 65 or over, and this is your primary residence, you may be						
eligible for a Sr. Citizen exemption. You must apply by 3/1.						

Property description(s): 04 06 04

1,052.96
1,063.49
1,074.02

TOTAL TAXES DUE

\$1,052.96

\$1,052.96

Apply For Third Party Notification By: 12/15/2017

CHECK BOX [] AND RETURN ENTIRE BILL FOR RECEIPT

Bill No. 000423 2017 TOWN & COUNTY TAXES 044200 14.003-1-3.8 RECEIVER'S STUB Town of: Freedom Pay By: 01/31/2017 Bank Code 017 0.00 1.052.96 1.052.96 School: Yorkshire/pioneer 02/28/2017 10.53 1,052.96 1,063.49 Property Address: 1571 Edmunds Rd TOTAL TAXES DUE 03/31/2017 21.06 1,052.96 1,074.02

Fortungbare Rudy Fortungbare Susan 1571 Edmunds Rd Freedom, NY 14065



* For Fiscal Year 01/01/2017 to 12/31/2017

* Warrant Date 01/01/2017

Bill No. Sequence No.

000424

Page No. 1 of 1

436

MAKE CHECKS PAYABLE TO:

Freedom Tax Collector 1188 Eagle Street POB 89 Sandusky, NY 14133

716-492-0961 ext 1

TO PAY IN PERSON

Sat 9:00AM - Noon

1188 Eagle St Mon 9:00AM-1PM Wed noon-3PM (Jan only) Thurs 12-3PM (Jan only) & 6-8 Fri 9:00AM-1PM

Fox Karen Louise 11509 North Rd Freedom, NY 14065

SWIS S/B/L ADDRESS & LEGAL DESCRIPTION & CK DIGIT

14.002-1-2.3 044200 Address: 11509 North Rd Town of: Freedom

Yorkshire/pioneer School:

NYS Tax & Finance School District Code:

126,400

100.00

126,400

210 - 1 Family Res Roll Sect. 1

6.80

Parcel Acreage: Account No.

Bank Code

Estimated State Aid:

CNTY 21,300,484

TOWN 92,000

PROPERTY TAXPAYER'S BILL OF RIGHTS

The Total Assessed Value of this property is:

The Uniform Percentage of Value used to establish assessments in your municipality was: The assessor estimates the Full Market Value of this property as of July 1, 2015 was:

If you feel your assessment is too high, you have the right to seek a reduction in the future. For further information, please talk to your assessor or go to www.cattco.org/real_property. Please note that the period for filing complaints

on the above assessment has passed.

For more information, call your assessor at 716/492-0961

Value Tax Purpose Full Value Estimate Value Exemption Exemption Tax Purpose Full Value Estimate

PROPERTY TAXE Taxing Purpose	<u>s</u>	Total Tax Levy	% Change From <u>Prior Year</u>	Taxable Assessed Value or Units	Rates per \$1000 or per Unit	Tax Amount
County Tax - 2017		54,596,538	2.2	126,400.00	12.854959	1,624.87
Town Tax - 2017		486,474	0.5	126,400.00	4.152014	524.81
Arcade Fire	TOTAL	45,669	-13.8	126,400.00	.542396	68.56
If 65 or over, and this is your primary residence, you may be						
eligible for a Sr. Citizen exemption. You must apply by 3/1.						

Property description(s): 14 06 03

HEDULE PO	enaity/interest	Amount	<u> 1 otai Due</u>
/2017	0.00	2,218.24	2,218.24
3/2017	22.18	2,218.24	2,240.42
/2017	44.36	2,218.24	2,262.60
	/2017 8/2017	0.00 0/2017 0.00 0/2017 22.18	0.00 2,218.24 22.18 2,218.24 2,218.24

TOTAL TAXES DUE

\$2,218.24

Apply For Third Party Notification By: 12/15/2017

CHECK BOX [] AND RETURN ENTIRE BILL FOR RECEIPT

Bill No. 000424 2017 TOWN & COUNTY TAXES 044200 14.002-1-2.3 RECEIVER'S STUB Town of: Freedom Pay By: 01/31/2017 **Bank Code** 0.00 2,218,24 2,218,24 School: Yorkshire/pioneer 02/28/2017 22.18 2,218.24 2,240.42 Property Address: 11509 North Rd TOTAL TAXES DUE 03/31/2017 44.36 2,218.24 2,262.60 \$2,218.24

Fox Karen Louise 11509 North Rd Freedom, NY 14065



* For Fiscal Year 01/01/2017 to 12/31/2017

* Warrant Date 01/01/2017

Bill No. Sequence No.

000425

Page No.

437 1 of 1

MAKE CHECKS PAYABLE TO:

Freedom Tax Collector 1188 Eagle Street POB 89 Sandusky, NY 14133

716-492-0961 ext 1

TO PAY IN PERSON

Sat 9:00AM - Noon

1188 Eagle St Mon 9:00AM-1PM Wed noon-3PM (Jan only) Thurs 12-3PM (Jan only) & 6-8 Fri 9:00AM-1PM

Fox Nathanael Z Fox Lori S 1019 Eagle St Arcade, NY 14009

SWIS S/B/L ADDRESS & LEGAL DESCRIPTION & CK DIGIT

6.003-5-10 044200 Address: 1019 Eagle St Town of: Freedom

School: Yorkshire/pioneer

NYS Tax & Finance School District Code:

133,700

100.00

133,700

210 - 1 Family Res Roll Sect. 1 **Parcel Dimensions:** 465.00 X 0.00

Account No.

Bank Code

Estimated State Aid:

CNTY 21,300,484

TOWN 92,000

PROPERTY TAXPAYER'S BILL OF RIGHTS

The Total Assessed Value of this property is:

The Uniform Percentage of Value used to establish assessments in your municipality was: The assessor estimates the Full Market Value of this property as of July 1, 2015 was:

If you feel your assessment is too high, you have the right to seek a reduction in the future. For further information, please talk to your assessor or go to www.cattco.org/real_property. Please note that the period for filing complaints on the above assessment has passed.

For more information, call your assessor at 716/492-0961

Value Tax Purpose Full Value Estimate Value Exemption Exemption Tax Purpose Full Value Estimate

PROPERTY TAX Taxing Purpose	<u>ŒS</u>	Total Tax Levy	% Change From <u>Prior Year</u>	Taxable Assessed Value or Units	Rates per \$1000 or per Unit	Tax Amount
County Tax - 2017		54,596,538	2.2	133,700.00	12.854959	1,718.71
Town Tax - 2017		486,474	0.5	133,700.00	4.152014	555.12
Arcade Fire	TOTAL	45,669	-13.8	133,700.00	.542396	72.52
If 65 or over, and this is your primary residence, you may be						
eligible for a Sr. Ci	itizen exemption	. You must apply by 3/1.				

Property description(s): 31 06 03

Penalty/Interest	Amount	<u> 1 otal Due</u>
0.00	2,346.35	2,346.35
23.46	2,346.35	2,369.81
46.93	2,346.35	2,393.28
	0.00 23.46	23.46 2,346.35

TOTAL TAXES DUE

\$2,346.35

Apply For Third Party Notification By: 12/15/2017

CHECK BOX [] AND RETURN ENTIRE BILL FOR RECEIPT

Bill No. 000425 2017 TOWN & COUNTY TAXES RECEIVER'S STUB 044200 6.003-5-10 Freedom Town of: Pay By: 01/31/2017 **Bank Code** 0.00 2,346,35 2,346,35 School: Yorkshire/pioneer 02/28/2017 23.46 2,346.35 2,369.81 Property Address: TOTAL TAXES DUE 1019 Eagle St 03/31/2017 46.93 2,346.35 2,393.28 \$2,346.35

Fox Nathanael Z Fox Lori S 1019 Eagle St Arcade, NY 14009



* For Fiscal Year 01/01/2017 to 12/31/2017

* Warrant Date 01/01/2017

Bill No. Sequence No.

000426 438

Page No. 1 of 1

MAKE CHECKS PAYABLE TO:

Freedom Tax Collector 1188 Eagle Street POB 89 Sandusky, NY 14133

716-492-0961 ext 1

TO PAY IN PERSON

Sat 9:00AM - Noon

1188 Eagle St Mon 9:00AM-1PM Wed noon-3PM (Jan only) Thurs 12-3PM (Jan only) & 6-8 Fri 9:00AM-1PM

Fox Rachael M Fox Timothy G 11920 Sparks Rd Arcade, NY 14009

SWIS S/B/L ADDRESS & LEGAL DESCRIPTION & CK DIGIT

6.003-3-2 044200

Address: 11920 Sparks Rd

Town of: Freedom

School: Yorkshire/pioneer

NYS Tax & Finance School District Code:

130,000

100.00

130,000

210 - 1 Family Res Roll Sect. 1

Parcel Acreage: 5.28 Account No. 0626 **Bank Code** 017

Estimated State Aid:

CNTY 21,300,484

TOWN 92,000

PROPERTY TAXPAYER'S BILL OF RIGHTS

The Total Assessed Value of this property is:

The Uniform Percentage of Value used to establish assessments in your municipality was:

The assessor estimates the Full Market Value of this property as of July 1, 2015 was:

If you feel your assessment is too high, you have the right to seek a reduction in the future. For further information, please talk to your assessor or go to www.cattco.org/real_property. Please note that the period for filing complaints on the above assessment has passed.

For more information, call your assessor at 716/492-0961

Value Tax Purpose Full Value Estimate Value Exemption Exemption Tax Purpose Full Value Estimate

PROPERTY TAX	<u>ES</u>		% Change From	Taxable Assessed Value or Units	Rates per \$1000			
Taxing Purpose		Total Tax Levy	Prior Year		or per Unit	Tax Amount		
County Tax - 2017		54,596,538	2.2	130,000.00	12.854959	1,671.14		
Town Tax - 2017		486,474	0.5	130,000.00	4.152014	539.76		
Arcade Fire	TOTAL	45,669	-13.8	130,000.00	.542396	70.51		
If 65 or over, and this is your primary residence, you may be								
eligible for a Sr. Cit	eligible for a Sr. Citizen exemption. You must apply by 3/1.							

Property description(s): 40 06 03

renaity/interest	Amount	<u> 1 otai Due</u>
0.00	2,281.41	2,281.41
22.81	2,281.41	2,304.22
45.63	2,281.41	2,327.04
	0.00 22.81	0.00 2,281.41 22.81 2,281.41

TOTAL TAXES DUE

\$2,281.41

Apply For Third Party Notification By: 12/15/2017

CHECK BOX [] AND RETURN ENTIRE BILL FOR RECEIPT

Bill No. 000426 2017 TOWN & COUNTY TAXES RECEIVER'S STUB 044200 6.003-3-2 Town of: Freedom Pay By: 01/31/2017 Bank Code 017 0.00 2.281.41 2,281,41 School: Yorkshire/pioneer 02/28/2017 22.81 2,281.41 2,304.22 Property Address: TOTAL TAXES DUE 11920 Sparks Rd 03/31/2017 45.63 2,281.41 2,327.04 \$2,281.41

Fox Rachael M Fox Timothy G 11920 Sparks Rd Arcade, NY 14009



* For Fiscal Year 01/01/2017 to 12/31/2017

* Warrant Date 01/01/2017

Bill No. Sequence No.

Page No.

000427 439

1 of 1

MAKE CHECKS PAYABLE TO:

Freedom Tax Collector 1188 Eagle Street POB 89 Sandusky, NY 14133

716-492-0961 ext 1

TO PAY IN PERSON

Sat 9:00AM - Noon

1188 Eagle St Mon 9:00AM-1PM Wed noon-3PM (Jan only) Thurs 12-3PM (Jan only) & 6-8 Fri 9:00AM-1PM

Franco Christopher Franco Tameeka 1098 Woodstock Ave Tonawanda, NY 14150

SWIS S/B/L ADDRESS & LEGAL DESCRIPTION & CK DIGIT

23.002-2-10.1 044200 Address: 122 Rte 243 Town of: Freedom Cuba-Rush Cent School:

NYS Tax & Finance School District Code:

48,900

100.00

48,900

312 - Vac w/imprv Roll Sect. 1 50.00

Parcel Acreage:

Account No. **Bank Code**

Estimated State Aid:

CNTY 21,300,484

TOWN 92,000

PROPERTY TAXPAYER'S BILL OF RIGHTS

The Total Assessed Value of this property is: The Uniform Percentage of Value used to establish assessments in your municipality was:

The assessor estimates the Full Market Value of this property as of July 1, 2015 was:

If you feel your assessment is too high, you have the right to seek a reduction in the future. For further information, please talk to your assessor or go to www.cattco.org/real_property. Please note that the period for filing complaints on the above assessment has passed.

For more information, call your assessor at 716/492-0961

Value Tax Purpose Full Value Estimate Value Exemption Exemption Tax Purpose Full Value Estimate

PROPERTY TAXES Taxing Purpose	<u>S</u>	Total Tax Levy	% Change From <u>Prior Year</u>	Taxable Assessed Value or Units	Rates per \$1000 or per Unit	Tax Amount
County Tax - 2017		54,596,538	2.2	48,900.00	12.854959	628.61
Town Tax - 2017		486,474	0.5	48,900.00	4.152014	203.03
Famersville Fire	TOTAL	18,920	-6.8	48,900.00	.922197	45.10
If 65 or over, and this is your primary residence, you may be						
eligible for a Sr. Citizen exemption. You must apply by 3/1.						

Property description(s): 01 06 03

876.74
885.51
894.27

TOTAL TAXES DUE

\$876.74

Apply For Third Party Notification By: 12/15/2017

CHECK BOX [] AND RETURN ENTIRE BILL FOR RECEIPT

Bill No. 2017 TOWN & COUNTY TAXES 000427 044200 23.002-2-10.1 RECEIVER'S STUB Freedom Town of: Pay By: 01/31/2017 Bank Code 0.00 876.74 876.74 School: Cuba-Rush Cent 02/28/2017 8.77 876.74 885.51 Property Address: 122 Rte 243 TOTAL TAXES DUE 03/31/2017 17.53 876.74 894.27 \$876.74

Franco Christopher Franco Tameeka 1098 Woodstock Ave Tonawanda, NY 14150



* For Fiscal Year 01/01/2017 to 12/31/2017

* Warrant Date 01/01/2017

Bill No. Sequence No.

000428 440

Page No. 1 of 1

MAKE CHECKS PAYABLE TO:

Freedom Tax Collector 1188 Eagle Street POB 89 Sandusky, NY 14133

716-492-0961 ext 1

TO PAY IN PERSON

1188 Eagle St Mon 9:00AM-1PM Wed noon-3PM (Jan only) Thurs 12-3PM (Jan only) & 6-8 Fri 9:00AM-1PM

Sat 9:00AM - Noon

Frank Erik J Frank Brandi S 1809 Cheney Rd Freedom, NY 14065

SWIS S/B/L ADDRESS & LEGAL DESCRIPTION & CK DIGIT

13.002-1-17.2 044200 Address: 1809 Cheney Rd Town of: Freedom

School: Yorkshire/pioneer

NYS Tax & Finance School District Code:

149,900

100.00

149,900

210 - 1 Family Res Roll Sect. 1 Parcel Acreage: 4.87

Account No.

Bank Code

Estimated State Aid:

CNTY 21,300,484

TOWN 92,000

PROPERTY TAXPAYER'S BILL OF RIGHTS

The Total Assessed Value of this property is:

The Uniform Percentage of Value used to establish assessments in your municipality was: The assessor estimates the Full Market Value of this property as of July 1, 2015 was:

If you feel your assessment is too high, you have the right to seek a reduction in the future. For further information, please talk to your assessor or go to www.cattco.org/real_property. Please note that the period for filing complaints

on the above assessment has passed.

For more information, call your assessor at 716/492-0961

Value Tax Purpose Full Value Estimate Value Exemption Exemption Tax Purpose Full Value Estimate

PROPERTY TAXES Taxing Purpose		Total Tax Levy	% Change From <u>Prior Year</u>	Taxable Assessed Value or Units	Rates per \$1000 or per Unit	Tax Amount
County Tax - 2017		54,596,538	2.2	149,900.00	12.854959	1,926.96
Town Tax - 2017		486,474	0.5	149,900.00	4.152014	622.39
Arcade Fire	TOTAL	45,669	-13.8	149,900.00	.542396	81.31
If 65 or over, and this is your primary residence, you may be						
eligible for a Sr. Citizen exemption. You must apply by 3/1.						

Property description(s): 14 06 04

PENALTY SCHED	ULE <u>Penalty/Interest</u>	Amount	Total Due
Due By: 01/31/2017	0.00	2,630.66	2,630.66
02/28/2017	26.31	2,630.66	2,656.97
03/31/2017	52.61	2,630.66	2,683.27

TOTAL TAXES DUE

52.61

\$2,630.66

000428

\$2,630.66

Apply For Third Party Notification By: 12/15/2017

2,683.27

CHECK BOX [] AND RETURN ENTIRE BILL FOR RECEIPT

Bill No. 2017 TOWN & COUNTY TAXES 044200 13.002-1-17.2 RECEIVER'S STUB Freedom Town of: Pay By: 01/31/2017 **Bank Code** 0.00 2,630,66 2,630.66 School: Yorkshire/pioneer 02/28/2017 26.31 2,630.66 2,656.97 Property Address: TOTAL TAXES DUE 1809 Cheney Rd

03/31/2017

Frank Erik J Frank Brandi S 1809 Cheney Rd Freedom, NY 14065



2,630.66

* For Fiscal Year 01/01/2017 to 12/31/2017

* Warrant Date 01/01/2017

Bill No. Sequence No.

000429 441

Page No.

1 of 1

MAKE CHECKS PAYABLE TO:

Freedom Tax Collector 1188 Eagle Street POB 89 Sandusky, NY 14133

716-492-0961 ext 1

TO PAY IN PERSON

1188 Eagle St Mon 9:00AM-1PM Wed noon-3PM (Jan only) Thurs 12-3PM (Jan only) & 6-8 Fri 9:00AM-1PM

Sat 9:00AM - Noon

Frank Ruth M PO Box 223 Sandusky, NY 14133

SWIS S/B/L ADDRESS & LEGAL DESCRIPTION & CK DIGIT

6.003-2-8 044200 Address: 11689 Rte 98 Town of: Freedom

School: Yorkshire/pioneer

NYS Tax & Finance School District Code:

34,600

34,600

271 - Mfg housings Roll Sect. 1 Parcel Acreage: 1.00

Account No.

Bank Code

Estimated State Aid:

CNTY 21,300,484

TOWN 92,000

PROPERTY TAXPAYER'S BILL OF RIGHTS

The Total Assessed Value of this property is:

The Uniform Percentage of Value used to establish assessments in your municipality was: 100.00 The assessor estimates the Full Market Value of this property as of July 1, 2015 was:

If you feel your assessment is too high, you have the right to seek a reduction in the future. For further information, please talk to your assessor or go to www.cattco.org/real_property. Please note that the period for filing complaints on the above assessment has passed.

Value Tax Purpose Full Value Estimate Value Exemption Exemption Tax Purpose Full Value Estimate

PROPERTY TAXES <u>Taxing Purpose</u>	Total Tax Levy	% Change From <u>Prior Year</u>	Taxable Assessed Value or Units	Rates per \$1000 or per Unit	Tax Amount	
County Tax - 2017	54,596,538	2.2	34,600.00	12.854959	444.78	
Town Tax - 2017	486,474	0.5	34,600.00	4.152014	143.66	
School Relevy					76.01	
Arcade Fire T	OTAL 45,669	-13.8	34,600.00	.542396	18.77	
If 65 or over, and this is your primary residence, you may be						

eligible for a Sr. Citizen exemption. You must apply by 3/1. For more information, call your assessor at 716/492-0961 Taxes from one or more prior levies remain due and owing. For payment information contact the County Treasurers

Office at 716/701-3296 or 716/938-2290.

CONTINUED FAILURE TO PAY ALL OF THE TAXES LEVIED AGAINST THE

PROPERTY WILL RESULT IN THE LOSS OF YOUR PROPERTY.

Property description(s): 07 06 04

PENALTY SCHEDULE	Penalty/Interest	<u>Amount</u>	Total Due
Due By: 01/31/2017	0.00	683.22	683.22
02/28/2017	6.83	683.22	690.05
03/31/2017	13.66	683.22	696.88

TOTAL TAXES DUE

\$683.22

000429

6.003-2-8

\$683.22

Apply For Third Party Notification By: 12/15/2017

11689 Rte 98

CHECK BOX [] AND RETURN ENTIRE BILL FOR RECEIPT

2017 TOWN & COUNTY TAXES RECEIVER'S STUB Freedom Pay By: 01/31/2017 0.00 Yorkshire/pioneer

683.22 683.22 02/28/2017 6.83 683.22 690.05 03/31/2017 683.22 696.88 13.66

** Prior Taxes Due **

TOTAL TAXES DUE

Bill No.

Bank Code

044200

Frank Ruth M PO Box 223 Sandusky, NY 14133

Town of:

School:

Property Address:



* For Fiscal Year 01/01/2017 to 12/31/2017

* Warrant Date 01/01/2017

Bill No. Sequence No.

000430 442

Page No.

442 1 of 1

MAKE CHECKS PAYABLE TO:

Freedom Tax Collector 1188 Eagle Street POB 89 Sandusky, NY 14133

716-492-0961 ext 1

TO PAY IN PERSON

Sat 9:00AM - Noon

1188 Eagle St Mon 9:00AM-1PM Wed noon-3PM (Jan only) Thurs 12-3PM (Jan only) & 6-8 Fri 9:00AM-1PM

Frank Stephen H Jr Frank Stella 11399 North Rd Freedom, NY 14065

SWIS S/B/L ADDRESS & LEGAL DESCRIPTION & CK DIGIT

044200 14.002-1-3.3 Address: 11399 North Rd Freedom

School: Yorkshire/pioneer

NYS Tax & Finance School District Code:

35,000

100.00

270 - Mfg housing Roll Sect. 1

2.83

Parcel Acreage: Account No. 0853

Estimated State Aid:

Bank Code

CNTY 21,300,484

TOWN 92,000

PROPERTY TAXPAYER'S BILL OF RIGHTS

The Total Assessed Value of this property is:

The Uniform Percentage of Value used to establish assessments in your municipality was:

The assessor estimates the **Full Market Value** of this property **as of July 1, 2015 was:** 35,000

If you feel your assessment is too high, you have the right to seek a reduction in the future. For further information, please talk to your assessor or go to www.cattco.org/real_property. Please note that the period for filing complaints

on the above assessment has passed.

For more information, call your assessor at 716/492-0961

Exemption Value Tax Purpose Full Value Estimate Exemption Value Tax Purpose Full Value Estimate

PROPERTY TAX Taxing Purpose	KES	Total Tax Levy	% Change From <u>Prior Year</u>	Taxable Assessed Value or Units	Rates per \$1000 or per Unit	Tax Amount				
County Tax - 2017		54,596,538	2.2	35,000.00	12.854959	449.92				
Town Tax - 2017		486,474	0.5	35,000.00	4.152014	145.32				
Arcade Fire	TOTAL	45,669	-13.8	35,000.00	.542396	18.98				
If 65 or over, and this is your primary residence, you may be										
eligible for a Sr. Ci	itizen exemption	You must apply by 3/1	eligible for a Sr. Citizen exemption. You must apply by 3/1							

Property description(s): 14 06 03

PENALTY SCHEDULE	Penaity/Interest	<u>Amount</u>	Total Due
Due By: 01/31/2017	0.00	614.22	614.22
02/28/2017	6.14	614.22	620.36
03/31/2017	12.28	614.22	626.50

TOTAL TAXES DUE

\$614.22

Apply For Third Party Notification By: 12/15/2017

Taxes paid by _____CA CF

CHECK BOX [] AND RETURN ENTIRE BILL FOR RECEIPT

Bill No. 000430 2017 TOWN & COUNTY TAXES 044200 14.002-1-3.3 RECEIVER'S STUB Town of: Freedom Pay By: 01/31/2017 **Bank Code** 0.00 614.22 614.22 School: Yorkshire/pioneer 02/28/2017 6.14 614.22 620.36 Property Address: 11399 North Rd TOTAL TAXES DUE 03/31/2017 12.28 614.22 626.50 \$614.22

Frank Stephen H Jr Frank Stella 11399 North Rd Freedom, NY 14065



* For Fiscal Year 01/01/2017 to 12/31/2017

* Warrant Date 01/01/2017

Bill No. Sequence No.

000431 443

Page No. 1 of 1

MAKE CHECKS PAYABLE TO:

Freedom Tax Collector 1188 Eagle Street POB 89 Sandusky, NY 14133

716-492-0961 ext 1

TO PAY IN PERSON

1188 Eagle St Mon 9:00AM-1PM Wed noon-3PM (Jan only) Thurs 12-3PM (Jan only) & 6-8 Fri 9:00AM-1PM

Sat 9:00AM - Noon

Frank, Jr. Stephen H Frank Stella L 11399 North Rd Freedom, NY 14065

SWIS S/B/L ADDRESS & LEGAL DESCRIPTION & CK DIGIT

6.004-1-44.2 044200 Address: North Rd Town of: Freedom

Yorkshire/pioneer School:

NYS Tax & Finance School District Code: 322 - Rural vac>10 Roll Sect. 1

Parcel Acreage: 19.27

28,300

100.00

28,300

Account No.

Bank Code

Estimated State Aid:

CNTY 21,300,484

TOWN 92,000

PROPERTY TAXPAYER'S BILL OF RIGHTS

The Total Assessed Value of this property is:

The Uniform Percentage of Value used to establish assessments in your municipality was: The assessor estimates the Full Market Value of this property as of July 1, 2015 was:

If you feel your assessment is too high, you have the right to seek a reduction in the future. For further information, please talk to your assessor or go to www.cattco.org/real_property. Please note that the period for filing complaints on the above assessment has passed.

Value Tax Purpose Full Value Estimate Value Exemption Exemption Tax Purpose Full Value Estimate

PROPERTY TAXE	E <u>S</u>		% Change From	Taxable Assessed Value or Units	Rates per \$1000		
Taxing Purpose		Total Tax Levy	Prior Year		or per Unit	Tax Amount	
County Tax - 2017		54,596,538	2.2	28,300.00	12.854959	363.80	
Town Tax - 2017		486,474	0.5	28,300.00	4.152014	117.50	
Arcade Fire	TOTAL	45,669	-13.8	28,300.00	.542396	15.35	
If 65 or over, and this is your primary residence, you may be							
eligible for a Sr. Citizen exemption. You must apply by 3/1.							
For more informatio	For more information, call your assessor at 716/492-0961						

Property description(s): 15 06 03

PENALTY SCHEDULE	Penaity/Interest	<u>Amount</u>	Total Due
Due By: 01/31/2017	0.00	496.65	496.65
02/28/2017	4.97	496.65	501.62
03/31/2017	9.93	496.65	506.58

TOTAL TAXES DUE

\$496.65

Apply For Third Party Notification By: 12/15/2017

CHECK BOX [] AND RETURN ENTIRE BILL FOR RECEIPT

Bill No. 000431 2017 TOWN & COUNTY TAXES 044200 6.004-1-44.2 RECEIVER'S STUB Town of: Freedom Pay By: 01/31/2017 **Bank Code** 0.00 496.65 496.65 School: Yorkshire/pioneer 02/28/2017 4.97 496.65 501.62 Property Address: TOTAL TAXES DUE North Rd 03/31/2017 9.93 496.65 506.58 \$496.65

Frank, Jr. Stephen H Frank Stella L 11399 North Rd Freedom, NY 14065



* For Fiscal Year 01/01/2017 to 12/31/2017

* Warrant Date 01/01/2017

Bill No. Sequence No.

000432 444

Roll Sect. 1

Page No.

1 of 1

MAKE CHECKS PAYABLE TO:

Freedom Tax Collector 1188 Eagle Street POB 89 Sandusky, NY 14133

716-492-0961 ext 1

TO PAY IN PERSON

Sat 9:00AM - Noon

1188 Eagle St Mon 9:00AM-1PM Wed noon-3PM (Jan only) Thurs 12-3PM (Jan only) & 6-8 Fri 9:00AM-1PM

Franz Dawn Marie Franz Donald W 11745 Rte 98 Freedom, NY 14065

SWIS S/B/L ADDRESS & LEGAL DESCRIPTION & CK DIGIT

6.003-1-26.4 044200 Address: 11745 Rte 98 Town of: Freedom

Yorkshire/pioneer School:

NYS Tax & Finance School District Code:

31,400

100.00

31,400

270 - Mfg housing Parcel Acreage: 1.45

Account No. 0866

Estimated State Aid:

Bank Code

CNTY 21,300,484

TOWN 92,000

PROPERTY TAXPAYER'S BILL OF RIGHTS

The Total Assessed Value of this property is:

For more information, call your assessor at 716/492-0961

The Uniform Percentage of Value used to establish assessments in your municipality was:

The assessor estimates the Full Market Value of this property as of July 1, 2015 was:

If you feel your assessment is too high, you have the right to seek a reduction in the future. For further information, please talk to your assessor or go to www.cattco.org/real_property. Please note that the period for filing complaints on the above assessment has passed.

Value Tax Purpose Full Value Estimate Value Exemption Exemption Tax Purpose Full Value Estimate 4,710 CO/TOWN/SCH Vetwar Cts 4,710

PROPERTY TAXES		% Change From	Taxable Assessed Value or Units	Rates per \$1000		
Taxing Purpose		Total Tax Levy	Prior Year		or per Unit	Tax Amount
County Tax - 2017		54,596,538	2.2	26,690.00	12.854959	343.10
Town Tax - 2017		486,474	0.5	26,690.00	4.152014	110.82
Arcade Fire	TOTAL	45,669	-13.8	31,400.00	.542396	17.03
If 65 or over, and this is your primary residence, you may be						
eligible for a Sr. Citizen exemption. You must apply by 3/1.						

Property description(s): 07 06 04

Penalty/Interest	<u>Amount</u>	Total Due
0.00	470.95	470.95
4.71	470.95	475.66
9.42	470.95	480.37
	0.00 4.71	0.00 470.95 4.71 470.95

TOTAL TAXES DUE

\$470.95

Apply For Third Party Notification By: 12/15/2017

CHECK BOX [] AND RETURN ENTIRE BILL FOR RECEIPT

Bill No. 000432 2017 TOWN & COUNTY TAXES 044200 6.003-1-26.4 RECEIVER'S STUB Town of: Freedom Pay By: 01/31/2017 Bank Code 0.00 470.95 470.95 School: Yorkshire/pioneer 02/28/2017 4.71 470.95 475.66 Property Address: 11745 Rte 98 TOTAL TAXES DUE 470.95 03/31/2017 9.42 480.37 \$470.95

Franz Dawn Marie Franz Donald W 11745 Rte 98 Freedom, NY 14065



* For Fiscal Year 01/01/2017 to 12/31/2017

* Warrant Date 01/01/2017

Bill No. Sequence No. Page No.

000433 445

1 of 1

MAKE CHECKS PAYABLE TO:

Freedom Tax Collector 1188 Eagle Street POB 89 Sandusky, NY 14133

716-492-0961 ext 1

TO PAY IN PERSON

Sat 9:00AM - Noon

1188 Eagle St Mon 9:00AM-1PM Wed noon-3PM (Jan only) Thurs 12-3PM (Jan only) & 6-8 Fri 9:00AM-1PM

Frazier Dennis Siddle Amy 873 Eagle St Arcade, NY 14009

SWIS S/B/L ADDRESS & LEGAL DESCRIPTION & CK DIGIT

6.004-1-50 044200 Address: 873 Eagle St Town of: Freedom

School: Yorkshire/pioneer

NYS Tax & Finance School District Code:

210 - 1 Family Res Roll Sect. 1 **Parcel Dimensions:** 170.00 X 110.00

Account No.

Bank Code

Estimated State Aid:

CNTY 21,300,484

TOWN 92,000

PROPERTY TAXPAYER'S BILL OF RIGHTS The Total Assessed Value of this property is:

71,200 The Uniform Percentage of Value used to establish assessments in your municipality was: 100.00 The assessor estimates the Full Market Value of this property as of July 1, 2015 was: 71,200

If you feel your assessment is too high, you have the right to seek a reduction in the future. For further information, please talk to your assessor or go to www.cattco.org/real_property. Please note that the period for filing complaints on the above assessment has passed.

Value Tax Purpose Full Value Estimate Value Exemption Exemption Tax Purpose Full Value Estimate

PROPERTY TAXES			% Change From	Taxable Assessed Value or Units	Rates per \$1000	
Taxing Purpose		Total Tax Levy	Prior Year		or per Unit	Tax Amount
County Tax - 2017		54,596,538	2.2	71,200.00	12.854959	915.27
Town Tax - 2017		486,474	0.5	71,200.00	4.152014	295.62
Arcade Fire	TOTAL	45,669	-13.8	71,200.00	.542396	38.62
If 65 or over, and this i	s your primary	residence, you may be				
eligible for a Sr. Citizer	n exemption.	You must apply by 3/1.				
For more information,	call your asses	sor at 716/492-0961				

Property description(s): 24 06 03

renaity/interest	Amount	10tai Due
0.00	1,249.51	1,249.51
12.50	1,249.51	1,262.01
24.99	1,249.51	1,274.50
	0.00 12.50	0.00 1,249.51 12.50 1,249.51

TOTAL TAXES DUE

\$1,249.51

Apply For Third Party Notification By: 12/15/2017

CHECK BOX [] AND RETURN ENTIRE BILL FOR RECEIPT

Bill No. 000433 2017 TOWN & COUNTY TAXES 044200 RECEIVER'S STUB 6.004-1-50 Freedom Town of: Pay By: 01/31/2017 **Bank Code** 0.00 1,249.51 1.249.51 School: Yorkshire/pioneer 02/28/2017 12.50 1,249.51 1,262.01 Property Address: TOTAL TAXES DUE 873 Eagle St 03/31/2017 24.99 1,249.51 1,274.50 \$1,249.51

Frazier Dennis Siddle Amy 873 Eagle St Arcade, NY 14009



* For Fiscal Year 01/01/2017 to 12/31/2017

* Warrant Date 01/01/2017

Bill No. Sequence No.

000434 446

Page No.

1 of 1

MAKE CHECKS PAYABLE TO:

Freedom Tax Collector 1188 Eagle Street POB 89 Sandusky, NY 14133

716-492-0961 ext 1

TO PAY IN PERSON

1188 Eagle St Mon 9:00AM-1PM Wed noon-3PM (Jan only) Thurs 12-3PM (Jan only) & 6-8 Fri 9:00AM-1PM

Sat 9:00AM - Noon

SWIS S/B/L ADDRESS & LEGAL DESCRIPTION & CK DIGIT

14.005-1-46 044200 Address: 1348 Eagle St Town of: Freedom

School: Yorkshire/pioneer

NYS Tax & Finance School District Code: 210 - 1 Family Res Roll Sect. 1

Parcel Dimensions: 120.00 X 140.00

112,000

100.00

112,000

Account No.

Bank Code

Estimated State Aid:

CNTY 21,300,484

TOWN 92,000

PROPERTY TAXPAYER'S BILL OF RIGHTS

Frazier Kelly L

1348 Eagle St Arcade, NY 14009

The Total Assessed Value of this property is:

The Uniform Percentage of Value used to establish assessments in your municipality was: The assessor estimates the Full Market Value of this property as of July 1, 2015 was:

If you feel your assessment is too high, you have the right to seek a reduction in the future. For further information, please talk to your assessor or go to www.cattco.org/real_property. Please note that the period for filing complaints on the above assessment has passed.

Value Tax Purpose Full Value Estimate Value Exemption Exemption Tax Purpose Full Value Estimate

PROPERTY TAX	<u>ŒS</u>		% Change From	Taxable Assessed Value or Units	Rates per \$1000	
Taxing Purpose		Total Tax Levy	Prior Year	Tunusci i zisesseu Vuitue or einius	or per Unit	Tax Amount
County Tax - 2017		54,596,538	2.2	112,000.00	12.854959	1,439.76
Town Tax - 2017		486,474	0.5	112,000.00	4.152014	465.03
Arcade Fire	TOTAL	45,669	-13.8	112,000.00	.542396	60.75
Light	TOTAL	2,500	0.0	112,000.00	.249813	27.98
If 65 or over, and the	his is your prima	ry residence, you may be				
eligible for a Sr. Ci	tizen exemption.	You must apply by 3/1.				
For more informati	on, call your asse	essor at 716/492-0961				

Property description(s): 38 06 03

PENALTY SCHEDULE	renaity/interest	Amount	Total Due
Due By: 01/31/2017	0.00	1,993.52	1,993.52
02/28/2017	19.94	1,993.52	2,013.46
03/31/2017	39.87	1,993.52	2,033.39

TOTAL TAXES DUE

\$1,993.52

Apply For Third Party Notification By: 12/15/2017

CHECK BOX [] AND RETURN ENTIRE BILL FOR RECEIPT

Bill No. 000434 2017 TOWN & COUNTY TAXES 044200 RECEIVER'S STUB 14.005-1-46 Freedom Town of: Pay By: 01/31/2017 **Bank Code** 0.00 1,993.52 1.993.52 School: Yorkshire/pioneer 02/28/2017 19.94 1,993.52 2,013.46 Property Address: TOTAL TAXES DUE 1348 Eagle St 03/31/2017 39.87 1,993.52 2,033.39 \$1,993.52

Frazier Kelly L 1348 Eagle St Arcade, NY 14009



* For Fiscal Year 01/01/2017 to 12/31/2017

* Warrant Date 01/01/2017

Bill No. Sequence No.

000435 447

Page No. 1 of 1

MAKE CHECKS PAYABLE TO:

Freedom Tax Collector 1188 Eagle Street POB 89

716-492-0961 ext 1

Sandusky, NY 14133

TO PAY IN PERSON

Sat 9:00AM - Noon

1188 Eagle St Mon 9:00AM-1PM Wed noon-3PM (Jan only) Thurs 12-3PM (Jan only) & 6-8 Fri 9:00AM-1PM

Freeman Susan A 297 Bray Rd Arcade, NY 14009

SWIS S/B/L ADDRESS & LEGAL DESCRIPTION & CK DIGIT

6.004-1-4.29 044200 Address: 297 Bray Rd Town of: Freedom

School: Yorkshire/pioneer

NYS Tax & Finance School District Code: Roll Sect. 1

90,900

100.00

90,900

210 - 1 Family Res Parcel Acreage: 2.20 Account No. 1319 **Bank Code** 005

Estimated State Aid:

CNTY 21,300,484

TOWN 92,000

PROPERTY TAXPAYER'S BILL OF RIGHTS

The Total Assessed Value of this property is:

The Uniform Percentage of Value used to establish assessments in your municipality was: The assessor estimates the Full Market Value of this property as of July 1, 2015 was:

If you feel your assessment is too high, you have the right to seek a reduction in the future. For further information, please talk to your assessor or go to www.cattco.org/real_property. Please note that the period for filing complaints on the above assessment has passed.

Value Tax Purpose Full Value Estimate Value Exemption Exemption Tax Purpose Full Value Estimate

PROPERTY TAXE	E <u>S</u>		% Change From	Taxable Assessed Value or Units	Rates per \$1000	
Taxing Purpose		Total Tax Levy	Prior Year	Tunusci i zisesseu Vuitue or einius	or per Unit	Tax Amount
County Tax - 2017		54,596,538	2.2	90,900.00	12.854959	1,168.52
Town Tax - 2017		486,474	0.5	90,900.00	4.152014	377.42
Arcade Fire	TOTAL	45,669	-13.8	90,900.00	.542396	49.30
If 65 or over, and the	is is your prima	ry residence, you may be				
eligible for a Sr. Citi	izen exemption.	You must apply by 3/1.				
For more informatio	n, call your asse	essor at 716/492-0961				

Property description(s): 16 06 03

PENALTY SCHEDULE	renaity/interest	Amount	Total Due
Due By: 01/31/2017	0.00	1,595.24	1,595.24
02/28/2017	15.95	1,595.24	1,611.19
03/31/2017	31.90	1,595.24	1,627.14

TOTAL TAXES DUE

\$1,595.24

Apply For Third Party Notification By: 12/15/2017

CHECK BOX [] AND RETURN ENTIRE BILL FOR RECEIPT

Bill No. 000435 2017 TOWN & COUNTY TAXES 044200 6.004-1-4.29 RECEIVER'S STUB Freedom Town of: Pay By: 01/31/2017 Bank Code 005 0.00 1.595.24 1,595.24 School: Yorkshire/pioneer 02/28/2017 15.95 1,595.24 1,611.19 Property Address: 297 Bray Rd TOTAL TAXES DUE 1,595.24 03/31/2017 31.90 1,627.14 \$1,595.24

Freeman Susan A 297 Bray Rd Arcade, NY 14009



* For Fiscal Year 01/01/2017 to 12/31/2017

* Warrant Date 01/01/2017

TO PAY IN PERSON

Bill No. Sequence No. Page No.

000436 448

1 of 1

SWIS S/B/L ADDRESS & LEGAL DESCRIPTION & CK DIGIT

MAKE CHECKS PAYABLE TO:

Freedom Tax Collector 1188 Eagle Street POB 89 Sandusky, NY 14133

1188 Eagle St Mon 9:00AM-1PM Wed noon-3PM (Jan only) Thurs 12-3PM (Jan only) & 6-8 Fri 9:00AM-1PM 716-492-0961 ext 1 Sat 9:00AM - Noon

French Megan M

10468 Selevan-Elton Rd Delevan, NY 14042

22.002-1-2 044200

Address: 10468 Delevan-Elton Rd

Town of: Freedom

School: Yorkshire/pioneer

NYS Tax & Finance School District Code:

210 - 1 Family Res Roll Sect. 1 208.70 X 184.00

Parcel Dimensions:

72,000

100.00

72,000

Account No. 0433 017 **Bank Code**

Estimated State Aid:

CNTY 21,300,484

TOWN 92,000

PROPERTY TAXPAYER'S BILL OF RIGHTS

The Total Assessed Value of this property is:

The Uniform Percentage of Value used to establish assessments in your municipality was: The assessor estimates the Full Market Value of this property as of July 1, 2015 was:

If you feel your assessment is too high, you have the right to seek a reduction in the future. For further information, please talk to your assessor or go to www.cattco.org/real_property. Please note that the period for filing complaints

on the above assessment has passed.

For more information, call your assessor at 716/492-0961

Value Tax Purpose Full Value Estimate Value Exemption Exemption Tax Purpose Full Value Estimate

PROPERTY TAX Taxing Purpose	KES	Total Tax Levy	% Change From <u>Prior Year</u>	Taxable Assessed Value or Units	Rates per \$1000 or per Unit	Tax Amount
County Tax - 2017	,	54,596,538	2.2	72,000.00	12.854959	925.56
Town Tax - 2017		486,474	0.5	72,000.00	4.152014	298.95
Delevan Fire	TOTAL	10,000	0.0	72,000.00	.422232	30.40
If 65 or over, and t	his is your prima	ry residence, you may be				
eligible for a Sr. Ci	itizen exemption	You must apply by 3/1				

Property description(s): 26 06 04

PENALTY SCHEDULE	renaity/interest	Amount	Total Due
Due By: 01/31/2017	0.00	1,254.91	1,254.91
02/28/2017	12.55	1,254.91	1,267.46
03/31/2017	25.10	1,254.91	1,280.01

TOTAL TAXES DUE

\$1,254.91

Apply For Third Party Notification By: 12/15/2017

CHECK BOX [] AND RETURN ENTIRE BILL FOR RECEIPT

Bill No. 000436 2017 TOWN & COUNTY TAXES 044200 RECEIVER'S STUB 22.002-1-2 Town of: Freedom Pay By: 01/31/2017 Bank Code 017 0.00 1.254.91 1.254.91 School: Yorkshire/pioneer 02/28/2017 12.55 1,254.91 1,267.46 Property Address: TOTAL TAXES DUE 10468 Delevan-Elton Rd 03/31/2017 25.10 1,254.91 1,280.01 \$1,254.91

French Megan M 10468 Selevan-Elton Rd Delevan, NY 14042



* For Fiscal Year 01/01/2017 to 12/31/2017

* Warrant Date 01/01/2017

Bill No. Sequence No.

000437 449

Page No. 1 of 1

MAKE CHECKS PAYABLE TO:

Freedom Tax Collector 1188 Eagle Street POB 89 Sandusky, NY 14133

716-492-0961 ext 1

TO PAY IN PERSON

Sat 9:00AM - Noon

1188 Eagle St Mon 9:00AM-1PM Wed noon-3PM (Jan only) Thurs 12-3PM (Jan only) & 6-8 Fri 9:00AM-1PM

Froebel Rodd 13298 Rail Road St Alden, NY 14004

SWIS S/B/L ADDRESS & LEGAL DESCRIPTION & CK DIGIT

14.004-1-18.10 044200

Address: E County Line/Tower Rd

Town of: Freedom Cuba-Rush Cent School:

NYS Tax & Finance School District Code:

18,700

100.00

18,700

322 - Rural vac>10 Roll Sect. 1

Parcel Acreage: 11.30 Account No.

Estimated State Aid:

Bank Code

CNTY 21,300,484

TOWN 92,000

PROPERTY TAXPAYER'S BILL OF RIGHTS

The Total Assessed Value of this property is:

The Uniform Percentage of Value used to establish assessments in your municipality was: The assessor estimates the Full Market Value of this property as of July 1, 2015 was:

If you feel your assessment is too high, you have the right to seek a reduction in the future. For further information, please talk to your assessor or go to www.cattco.org/real_property. Please note that the period for filing complaints on the above assessment has passed.

Value Tax Purpose Full Value Estimate Value Exemption Exemption Tax Purpose Full Value Estimate

PROPERTY TAXES		% Change From	Taxable Assessed Value or Units	Rates per \$1000	
Taxing Purpose	Total Tax Levy	Prior Year		or per Unit	Tax Amount
County Tax - 2017	54,596,538	2.2	18,700.00	12.854959	240.39
Town Tax - 2017	486,474	0.5	18,700.00	4.152014	77.64
Arcade Fire TOTAL	45,669	-13.8	18,700.00	.542396	10.14
If 65 or over, and this is your pri	mary residence, you may be				
eligible for a Sr. Citizen exempt	ion. You must apply by 3/1.				
For more information, call your	assessor at 716/492-0961				

Property	description(s): 02/	03 06 03 L/p	704-557	Ff 660.00
PENALT	Y SCHEDULE	Penalty/Interest	Amount	Total Due
Due By:	01/31/2017	0.00	328.17	328.17
	02/28/2017	3.28	328.17	331.45
	03/31/2017	6.56	328.17	334.73

TOTAL TAXES DUE

6.56

\$328.17

000437

\$328.17

Apply For Third Party Notification By: 12/15/2017

334.73

CHECK BOX [] AND RETURN ENTIRE BILL FOR RECEIPT

Bill No. 2017 TOWN & COUNTY TAXES 044200 14.004-1-18.10 RECEIVER'S STUB Freedom Pay By: 01/31/2017 **Bank Code** 0.00 328.17 328.17 Cuba-Rush Cent 02/28/2017 3.28 328.17 331.45 Property Address: TOTAL TAXES DUE E County Line/ Tower Rd

03/31/2017

Froebel Rodd 13298 Rail Road St Alden, NY 14004

Town of:

School:



328.17

* For Fiscal Year 01/01/2017 to 12/31/2017

* Warrant Date 01/01/2017

Bill No. Sequence No.

000438 450

Page No. 1 of 1

MAKE CHECKS PAYABLE TO:

Freedom Tax Collector 1188 Eagle Street POB 89 Sandusky, NY 14133

716-492-0961 ext 1

TO PAY IN PERSON

1188 Eagle St Mon 9:00AM-1PM Wed noon-3PM (Jan only) Thurs 12-3PM (Jan only) & 6-8 Fri 9:00AM-1PM

Sat 9:00AM - Noon

Fugle Brian Fugle Jennifer 10494 Delevan Elton Rd delevan, NY 14042

SWIS S/B/L ADDRESS & LEGAL DESCRIPTION & CK DIGIT

13.004-1-20.2 044200

Address: 10494 Delevan Elton Rd

Town of: Freedom

Yorkshire/pioneer School:

NYS Tax & Finance School District Code:

40,300

100.00

40,300

270 - Mfg housing Roll Sect. 1

Parcel Acreage: Account No.

4.15

Bank Code

Estimated State Aid:

CNTY 21,300,484

TOWN 92,000

PROPERTY TAXPAYER'S BILL OF RIGHTS

The Total Assessed Value of this property is:

The Uniform Percentage of Value used to establish assessments in your municipality was: The assessor estimates the Full Market Value of this property as of July 1, 2015 was:

If you feel your assessment is too high, you have the right to seek a reduction in the future. For further information, please talk to your assessor or go to www.cattco.org/real_property. Please note that the period for filing complaints

on the above assessment has passed.

Value Tax Purpose Full Value Estimate Value Exemption Exemption Tax Purpose Full Value Estimate

PROPERTY TAXE	<u>ES</u>		% Change From	Taxable Assessed Value or Units	Rates per \$1000	
Taxing Purpose		Total Tax Levy	Prior Year	Tunusci i zisesseu Vuitue or einius	or per Unit	Tax Amount
County Tax - 2017		54,596,538	2.2	40,300.00	12.854959	518.05
Town Tax - 2017		486,474	0.5	40,300.00	4.152014	167.33
Delevan Fire	TOTAL	10,000	0.0	40,300.00	.422232	17.02
If 65 or over, and thi	s is your prima	ry residence, you may be				
eligible for a Sr. Citi	zen exemption.	You must apply by 3/1.				
For more information	n, call your asso	essor at 716/492-0961				

PENALTY SCHEDULE	Penalty/Interest	Amount	Total Due	TOTAL TAXES DUE
Due By: 01/31/2017	0.00	702.40	702.40	IOTAL TAXES DUE
02/28/2017	7.02	702.40	709.42	
03/31/2017	14.05	702 40	716.45	

\$702.40

CHECK BOX [] AND RETURN ENTIRE BILL FOR RECEIPT

Bill No. 000438 2017 TOWN & COUNTY TAXES 044200 13.004-1-20.2 RECEIVER'S STUB Town of: Freedom Pay By: 01/31/2017 **Bank Code** 0.00 702.40 702.40 School: Yorkshire/pioneer 02/28/2017 7.02 702.40 709.42 Property Address: 10494 Delevan Elton Rd TOTAL TAXES DUE 03/31/2017 14.05 702.40 716.45 \$702.40

Fugle Brian Fugle Jennifer 10494 Delevan Elton Rd delevan, NY 14042



Apply For Third Party Notification By: 12/15/2017

* For Fiscal Year 01/01/2017 to 12/31/2017

* Warrant Date 01/01/2017

Bill No. Sequence No.

Page No.

MAKE CHECKS PAYABLE TO:

Freedom Tax Collector 1188 Eagle Street POB 89 Sandusky, NY 14133

716-492-0961 ext 1

TO PAY IN PERSON

Sat 9:00AM - Noon

1188 Eagle St Mon 9:00AM-1PM Wed noon-3PM (Jan only) Thurs 12-3PM (Jan only) & 6-8 Fri 9:00AM-1PM

Fuller Charles L Fuller Shelby 11032 Nys Řte 98 Freedom, NY 14065

SWIS S/B/L ADDRESS & LEGAL DESCRIPTION & CK DIGIT

14.002-3-17 044200 Address: 11026 Rte 98 Town of: Freedom

School: Yorkshire/pioneer

NYS Tax & Finance School District Code: Roll Sect. 1

210 - 1 Family Res Parcel Acreage: 1.02

72,000

100.00

72,000

Account No.

Bank Code

Estimated State Aid:

CNTY 21,300,484

TOWN 92,000

PROPERTY TAXPAYER'S BILL OF RIGHTS

The Total Assessed Value of this property is:

The Uniform Percentage of Value used to establish assessments in your municipality was: The assessor estimates the Full Market Value of this property as of July 1, 2015 was:

If you feel your assessment is too high, you have the right to seek a reduction in the future. For further information, please talk to your assessor or go to www.cattco.org/real_property. Please note that the period for filing complaints

on the above assessment has passed.

For more information, call your assessor at 716/492-0961

Value Tax Purpose Full Value Estimate Value Exemption Exemption Tax Purpose Full Value Estimate

PROPERTY TAXI	E <u>S</u>		% Change From	Taxable Assessed Value or Units	Rates per \$1000		
Taxing Purpose		Total Tax Levy	Prior Year	Tunuse Tassessed Value of Chills	or per Unit	Tax Amount	
County Tax - 2017		54,596,538	2.2	72,000.00	12.854959	925.56	
Town Tax - 2017		486,474	0.5	72,000.00	4.152014	298.95	
Arcade Fire	TOTAL	45,669	-13.8	72,000.00	.542396	39.05	
If 65 or over, and this is your primary residence, you may be							
eligible for a Sr. Citizen exemption. You must apply by 3/1.							

Ff 208.00 Property description(s): 21 06 03

PENALTY SCHEDULE	Penalty/Interest	Amount	Total Due	
Due By: 01/31/2017	0.00	1,263.56	1,263.56	
02/28/2017	12.64	1,263.56	1,276.20	
03/31/2017	25.27	1,263.56	1,288.83	

TOTAL TAXES DUE

\$1,263.56

Apply For Third Party Notification By: 12/15/2017

CHECK BOX [] AND RETURN ENTIRE BILL FOR RECEIPT

Bill No. 000439 2017 TOWN & COUNTY TAXES 044200 RECEIVER'S STUB 14.002-3-17 Town of: Freedom Pay By: 01/31/2017 **Bank Code** 0.00 1.263.56 1.263.56 School: Yorkshire/pioneer 02/28/2017 12.64 1,263.56 1,276.20 Property Address: 11026 Rte 98 TOTAL TAXES DUE 03/31/2017 25.27 1,263.56 1,288.83 \$1,263.56

Fuller Charles L Fuller Shelby 11032 Nys Rte 98 Freedom, NY 14065



* For Fiscal Year 01/01/2017 to 12/31/2017

* Warrant Date 01/01/2017

Bill No. Sequence No.

000440 452

Roll Sect. 1

Page No. 1 of 1

MAKE CHECKS PAYABLE TO:

Freedom Tax Collector 1188 Eagle Street POB 89 Sandusky, NY 14133

716-492-0961 ext 1

TO PAY IN PERSON

1188 Eagle St Mon 9:00AM-1PM Wed noon-3PM (Jan only) Thurs 12-3PM (Jan only) & 6-8

Fri 9:00AM-1PM Sat 9:00AM - Noon

Fuller Charles L Fuller Shelby J 11032 Rte 98 Freedom, NY 14065 SWIS S/B/L ADDRESS & LEGAL DESCRIPTION & CK DIGIT

14.002-3-18.6 044200 Address: 11032 Rte 98 Town of: Freedom School: Yorkshire/pioneer

NYS Tax & Finance School District Code:

128,100

100.00

128,100

283 - Res w/Comuse Parcel Acreage: 1.00 Account No. 1280 **Bank Code** 081

Estimated State Aid:

CNTY 21,300,484

TOWN 92,000

PROPERTY TAXPAYER'S BILL OF RIGHTS

The Total Assessed Value of this property is:

The Uniform Percentage of Value used to establish assessments in your municipality was: The assessor estimates the Full Market Value of this property as of July 1, 2015 was:

If you feel your assessment is too high, you have the right to seek a reduction in the future. For further information, please talk to your assessor or go to www.cattco.org/real_property. Please note that the period for filing complaints

on the above assessment has passed.

Exemption	<u>Value Tax Purpose Ful</u>	ll Value Estimate	Exemption	Value	Tax Purpose	Full Value Estimate
Vetcom Cts	20,000 CO/TOWN/SCH	20,000	Vetdis Cts	40,00	0 CO/TOWN/SCI	H 40,000

PROPERTY TAXE	E <u>S</u>		% Change From	Taxable Assessed Value or Units	Rates per \$1000	
Taxing Purpose		Total Tax Levy	Prior Year	Tunusci i zisesseu Vuitue or einius	or per Unit	Tax Amount
County Tax - 2017		54,596,538	2.2	68,100.00	12.854959	875.42
Town Tax - 2017		486,474	0.5	68,100.00	4.152014	282.75
Arcade Fire	TOTAL	45,669	-13.8	128,100.00	.542396	69.48
If 65 or over, and this is your primary residence, you may be						
eligible for a Sr. Citizen exemption. You must apply by 3/1.						
For more information, call your assessor at 716/492-0961						

Property description(s): 21 06 03

PENALTY SCHEDULE	Penaity/Interest	<u>Amount</u>	Total Due
Due By: 01/31/2017	0.00	1,227.65	1,227.65
02/28/2017	12.28	1,227.65	1,239.93
03/31/2017	24.55	1,227.65	1,252.20

TOTAL TAXES DUE

\$1,227.65

Apply For Third Party Notification By: 12/15/2017

CHECK BOX [] AND RETURN ENTIRE BILL FOR RECEIPT

Bill No. 000440 2017 TOWN & COUNTY TAXES 044200 14.002-3-18.6 RECEIVER'S STUB Town of: Freedom Pay By: 01/31/2017 Bank Code 081 0.00 1,227.65 1,227.65 School: Yorkshire/pioneer 02/28/2017 12.28 1,227.65 1,239.93 Property Address: 11032 Rte 98 TOTAL TAXES DUE 24.55 1,227.65 1,252.20 03/31/2017 \$1,227.65

Fuller Charles L Fuller Shelby J 11032 Rte 98 Freedom, NY 14065



* For Fiscal Year 01/01/2017 to 12/31/2017

MAKE CHECKS PAYABLE TO:

* Warrant Date 01/01/2017

Bill No. Sequence No.

Page No.

000441

1 of 1

453

Roll Sect. 1

SWIS S/B/L ADDRESS & LEGAL DESCRIPTION & CK DIGIT TO PAY IN PERSON

Freedom Tax Collector 1188 Eagle Street POB 89

Sandusky, NY 14133

716-492-0961 ext 1

1188 Eagle St Mon 9:00AM-1PM Wed noon-3PM (Jan only) Thurs 12-3PM (Jan only) & 6-8

Fri 9:00AM-1PM Sat 9:00AM - Noon

Fura Michael J Fura Cecelia K 3663 Orangeport Rd Gasport, NY 14067

23.002-1-3.3 044200 Address: 10476 Osmun Rd

Town of: Freedom

School: Yorkshire/pioneer

NYS Tax & Finance School District Code:

16,400

100.00

16,400

312 - Vac w/imprv

Parcel Acreage: 2.35

Account No.

Estimated State Aid:

Bank Code

CNTY 21,300,484

TOWN 92,000

PROPERTY TAXPAYER'S BILL OF RIGHTS

The Total Assessed Value of this property is:

The Uniform Percentage of Value used to establish assessments in your municipality was:

The assessor estimates the Full Market Value of this property as of July 1, 2015 was:

If you feel your assessment is too high, you have the right to seek a reduction in the future. For further information, please talk to your assessor or go to www.cattco.org/real_property. Please note that the period for filing complaints on the above assessment has passed.

Value Tax Purpose Full Value Estimate Value Exemption Exemption Tax Purpose Full Value Estimate

PROPERTY TAXES	<u>S</u>		% Change From	Taxable Assessed Value or Units	Rates per \$1000		
Taxing Purpose		Total Tax Levy	<u>Prior Year</u>		<u>or per Unit</u>	Tax Amount	
County Tax - 2017		54,596,538	2.2	16,400.00	12.854959	210.82	
Town Tax - 2017		486,474	0.5	16,400.00	4.152014	68.09	
Famersville Fire	TOTAL	18,920	-6.8	16,400.00	.922197	15.12	
If 65 or over, and this	If 65 or over, and this is your primary residence, you may be						
eligible for a Sr. Citizen exemption. You must apply by 3/1.							
For more information, call your assessor at 716/492-0961							

Property description(s): 10/11 06 03

Penalty/Interest	Amount	<u> 1 otal Due</u>
0.00	294.03	294.03
2.94	294.03	296.97
5.88	294.03	299.91
	0.00 2.94	0.00 294.03 2.94 294.03

TOTAL TAXES DUE

\$294.03

Apply For Third Party Notification By: 12/15/2017

CHECK BOX [] AND RETURN ENTIRE BILL FOR RECEIPT

Bill No. 000441 2017 TOWN & COUNTY TAXES 044200 23.002-1-3.3 RECEIVER'S STUB Town of: Freedom Pay By: 01/31/2017 **Bank Code** 0.00 294.03 294.03 School: Yorkshire/pioneer 02/28/2017 2.94 294.03 296.97 Property Address: 10476 Osmun Rd TOTAL TAXES DUE 03/31/2017 5.88 294.03 299.91 \$294.03

Fura Michael J Fura Cecelia K 3663 Orangeport Rd Gasport, NY 14067



* For Fiscal Year 01/01/2017 to 12/31/2017

* Warrant Date 01/01/2017

Bill No. Sequence No.

000442 454

Page No. 1 of 1

MAKE CHECKS PAYABLE TO:

Freedom Tax Collector 1188 Eagle Street POB 89 Sandusky, NY 14133

716-492-0961 ext 1

TO PAY IN PERSON

1188 Eagle St Mon 9:00AM-1PM Wed noon-3PM (Jan only) Thurs 12-3PM (Jan only) & 6-8

Fri 9:00AM-1PM Sat 9:00AM - Noon

Gaines Virginia 19 Dickens Ln Sumrall, MS 39482 SWIS S/B/L ADDRESS & LEGAL DESCRIPTION & CK DIGIT

14.005-1-36 044200 Address: 1422 Eagle St Town of: Freedom

School: Yorkshire/pioneer

NYS Tax & Finance School District Code: 210 - 1 Family Res Roll Sect. 1

55,700

100.00

55,700

Parcel Dimensions: 100.00 X 270.00

Account No.

Bank Code

Estimated State Aid:

CNTY 21,300,484

TOWN 92,000

PROPERTY TAXPAYER'S BILL OF RIGHTS

The Total Assessed Value of this property is:

The Uniform Percentage of Value used to establish assessments in your municipality was:

The assessor estimates the Full Market Value of this property as of July 1, 2015 was:

If you feel your assessment is too high, you have the right to seek a reduction in the future. For further information, please talk to your assessor or go to www.cattco.org/real_property. Please note that the period for filing complaints on the above assessment has passed.

Value Tax Purpose Full Value Estimate Value Exemption Exemption Tax Purpose Full Value Estimate

PROPERTY TAX Taxing Purpose	<u>ES</u>	Total Tax Levy	% Change From <u>Prior Year</u>	Taxable Assessed Value or Units	Rates per \$1000 or per Unit	Tax Amount	
County Tax - 2017		54,596,538	2.2	55,700.00	12.854959	716.02	
Town Tax - 2017		486,474	0.5	55,700.00	4.152014	231.27	
Arcade Fire	TOTAL	45,669	-13.8	55,700.00	.542396	30.21	
Light	TOTAL	2,500	0.0	55,700.00	.249813	13.91	
If 65 or over, and this is your primary residence, you may be							
eligible for a Sr. Citizen exemption. You must apply by 3/1.							
For more information, call your assessor at 716/492-0961							

Property description(s): 38 06 03

Penaity/Interest	<u>Amount</u>	<u> 1 otai Due</u>
0.00	991.41	991.41
9.91	991.41	1,001.32
19.83	991.41	1,011.24
	0.00 9.91	0.00 991.41 9.91 991.41

TOTAL TAXES DUE

\$991.41

Apply For Third Party Notification By: 12/15/2017

CHECK BOX [] AND RETURN ENTIRE BILL FOR RECEIPT

Bill No. 000442 2017 TOWN & COUNTY TAXES 044200 RECEIVER'S STUB 14.005-1-36 Freedom Town of: Pay By: 01/31/2017 **Bank Code** 0.00 991.41 991.41 School: Yorkshire/pioneer 02/28/2017 9.91 991.41 1,001.32 Property Address: TOTAL TAXES DUE 1422 Eagle St 991.41 03/31/2017 19.83 1,011.24 \$991.41

Gaines Virginia 19 Dickens Ln Sumrall, MS 39482



* For Fiscal Year 01/01/2017 to 12/31/2017

* Warrant Date 01/01/2017

Bill No. Sequence No. Page No.

000443 455

1 of 1

MAKE CHECKS PAYABLE TO:

Freedom Tax Collector 1188 Eagle Street POB 89 Sandusky, NY 14133

716-492-0961 ext 1

TO PAY IN PERSON

Sat 9:00AM - Noon

1188 Eagle St Mon 9:00AM-1PM Wed noon-3PM (Jan only) Thurs 12-3PM (Jan only) & 6-8 Fri 9:00AM-1PM

Gamble Carol (Latham) 1707 Green Rd Freedom, NY 14065

SWIS S/B/L ADDRESS & LEGAL DESCRIPTION & CK DIGIT

13.002-1-27.9 044200 Address: 1707 Green Rd Town of: Freedom

Yorkshire/pioneer School:

NYS Tax & Finance School District Code:

94,900

100.00

94,900

210 - 1 Family Res Roll Sect. 1 Parcel Acreage: 2.35

Account No.

Bank Code

CNTY 21,300,484 **Estimated State Aid:**

TOWN 92,000

PROPERTY TAXPAYER'S BILL OF RIGHTS

The Total Assessed Value of this property is:

For more information, call your assessor at 716/492-0961

The Uniform Percentage of Value used to establish assessments in your municipality was: The assessor estimates the Full Market Value of this property as of July 1, 2015 was:

If you feel your assessment is too high, you have the right to seek a reduction in the future. For further information, please talk to your assessor or go to www.cattco.org/real_property. Please note that the period for filing complaints on the above assessment has passed.

Value Tax Purpose Full Value Estimate Value Exemption Exemption Tax Purpose Full Value Estimate

PROPERTY TAX Taxing Purpose	<u>ŒS</u>	Total Tax Levy	% Change From <u>Prior Year</u>	Taxable Assessed Value or Units	Rates per \$1000 or per Unit	Tax Amount	
County Tax - 2017		54,596,538	2.2	94,900.00	12.854959	1,219.94	
Town Tax - 2017		486,474	0.5	94,900.00	4.152014	394.03	
Arcade Fire	TOTAL	45,669	-13.8	94,900.00	.542396	51.47	
If 65 or over, and this is your primary residence, you may be							
eligible for a Sr. Citizen exemption. You must apply by 3/1.							

Property description(s): 14 06 04

PENALTY SCHEDULE	Penaity/Interest	<u>Amount</u>	Total Due
Due By: 01/31/2017	0.00	1,665.44	1,665.44
02/28/2017	16.65	1,665.44	1,682.09
03/31/2017	33.31	1,665.44	1,698.75

TOTAL TAXES DUE

\$1,665.44

Apply For Third Party Notification By: 12/15/2017

CHECK BOX [] AND RETURN ENTIRE BILL FOR RECEIPT

Bill No. 000443 2017 TOWN & COUNTY TAXES 044200 13.002-1-27.9 RECEIVER'S STUB Town of: Freedom Pay By: 01/31/2017 **Bank Code** 0.00 1,665,44 1,665.44 School: Yorkshire/pioneer 02/28/2017 16.65 1,665.44 1,682.09 Property Address: 1707 Green Rd TOTAL TAXES DUE 03/31/2017 1,665.44 1,698.75 33.31 \$1,665.44

Gamble Carol (Latham) 1707 Green Rd Freedom, NY 14065



* For Fiscal Year 01/01/2017 to 12/31/2017

* Warrant Date 01/01/2017

Bill No. Sequence No.

000444

Page No. 1 of 1

456

MAKE CHECKS PAYABLE TO:

Freedom Tax Collector 1188 Eagle Street POB 89 Sandusky, NY 14133

716-492-0961 ext 1

TO PAY IN PERSON

1188 Eagle St Mon 9:00AM-1PM Wed noon-3PM (Jan only) Thurs 12-3PM (Jan only) & 6-8 Fri 9:00AM-1PM

Sat 9:00AM - Noon

Gardner Audrev M 108 Ridgedale Cir Tonawanda, NY 14150

SWIS S/B/L ADDRESS & LEGAL DESCRIPTION & CK DIGIT

044200 6.003-4-9.1 Address: Beaver Ln Town of: Freedom

Yorkshire/pioneer School:

NYS Tax & Finance School District Code: 314 - Rural vac<10 Roll Sect. 1

6,100

6,100

100.00

Parcel Dimensions: 239.80 X 190.00

Account No.

Bank Code

Estimated State Aid:

CNTY 21,300,484

TOWN 92,000

PROPERTY TAXPAYER'S BILL OF RIGHTS

The Total Assessed Value of this property is:

The Uniform Percentage of Value used to establish assessments in your municipality was: The assessor estimates the Full Market Value of this property as of July 1, 2015 was:

If you feel your assessment is too high, you have the right to seek a reduction in the future. For further information, please talk to your assessor or go to www.cattco.org/real_property. Please note that the period for filing complaints

on the above assessment has passed.

For more information, call your assessor at 716/492-0961

Value Tax Purpose Full Value Estimate Value Exemption Exemption Tax Purpose Full Value Estimate

PROPERTY TAX	<u>ES</u>		% Change From	Taxable Assessed Value or Units	Rates per \$1000	
Taxing Purpose		Total Tax Levy	Prior Year		or per Unit	Tax Amount
County Tax - 2017		54,596,538	2.2	6,100.00	12.854959	78.42
Town Tax - 2017		486,474	0.5	6,100.00	4.152014	25.33
Arcade Fire	TOTAL	45,669	-13.8	6,100.00	.542396	3.31
If 65 or over, and this is your primary residence, you may be						
eligible for a Sr. Citizen exemption. You must apply by 3/1.						

Property description(s): 32 06 03 Roger Abell Sub Div Lot 7

PENALTY SCHEDULE	Penalty/Interest	Amount	Total Due
Due By: 01/31/2017	0.00	107.06	107.06
02/28/2017	1.07	107.06	108.13
03/31/2017	2.14	107.06	109.20

TOTAL TAXES DUE

\$107.06

Apply For Third Party Notification By: 12/15/2017

CHECK BOX [] AND RETURN ENTIRE BILL FOR RECEIPT

Bill No. 000444 2017 TOWN & COUNTY TAXES 044200 RECEIVER'S STUB 6.003-4-9.1 Town of: Freedom Pay By: 01/31/2017 **Bank Code** 0.00 107.06 107.06 School: Yorkshire/pioneer 02/28/2017 1.07 107.06 108.13 Property Address: TOTAL TAXES DUE Beaver Ln 03/31/2017 107.06 109.20 2.14 \$107.06

Gardner Audrey M 108 Ridgedale Cir Tonawanda, NY 14150



* For Fiscal Year 01/01/2017 to 12/31/2017

* Warrant Date 01/01/2017

Bill No. Sequence No.

000445 457

Page No. 1 of 1

MAKE CHECKS PAYABLE TO:

Freedom Tax Collector 1188 Eagle Street POB 89 Sandusky, NY 14133

716-492-0961 ext 1

TO PAY IN PERSON

Sat 9:00AM - Noon

1188 Eagle St Mon 9:00AM-1PM Wed noon-3PM (Jan only) Thurs 12-3PM (Jan only) & 6-8 Fri 9:00AM-1PM

Gardon Donna J Gardon Ronald J. PO Box 14 Arcade, NY 14009

SWIS S/B/L ADDRESS & LEGAL DESCRIPTION & CK DIGIT

6.004-1-2.2 044200 Address: 475 Bray Rd Town of: Freedom

School: Yorkshire/pioneer

NYS Tax & Finance School District Code: Roll Sect. 1

91,700

100.00

91,700

210 - 1 Family Res Parcel Acreage: 1.90 Account No. 1129 **Bank Code** 017

Estimated State Aid:

CNTY 21,300,484

TOWN 92,000

PROPERTY TAXPAYER'S BILL OF RIGHTS

The Total Assessed Value of this property is:

For more information, call your assessor at 716/492-0961

The Uniform Percentage of Value used to establish assessments in your municipality was: The assessor estimates the Full Market Value of this property as of July 1, 2015 was:

If you feel your assessment is too high, you have the right to seek a reduction in the future. For further information, please talk to your assessor or go to www.cattco.org/real_property. Please note that the period for filing complaints on the above assessment has passed.

Value Tax Purpose Full Value Estimate Exemption

Value Exemption Tax Purpose Full Value Estimate

PROPERTY TAX Taxing Purpose	<u>ES</u>	Total Tax Levy	% Change From <u>Prior Year</u>	Taxable Assessed Value or Units	Rates per \$1000 or per Unit	Tax Amount
County Tax - 2017		54,596,538	2.2	91,700.00	12.854959	1,178.80
Town Tax - 2017		486,474	0.5	91,700.00	4.152014	380.74
Arcade Fire	TOTAL	45,669	-13.8	91,700.00	.542396	49.74
If 65 or over, and the	nis is your prima	ry residence, you may be				
eligible for a Sr. Ci	tizen exemption. You must apply by 3/1.					

Property description(s): 16 06 03

PENALTY SCHEDULE	Penaity/Interest	<u>Amount</u>	Total Due
Due By: 01/31/2017	0.00	1,609.28	1,609.28
02/28/2017	16.09	1,609.28	1,625.37
03/31/2017	32.19	1,609.28	1,641.47

TOTAL TAXES DUE

\$1,609.28

Apply For Third Party Notification By: 12/15/2017

CHECK BOX [] AND RETURN ENTIRE BILL FOR RECEIPT

Bill No. 000445 2017 TOWN & COUNTY TAXES 044200 RECEIVER'S STUB 6.004-1-2.2 Freedom Town of: Pay By: 01/31/2017 Bank Code 017 0.00 1,609.28 1,609.28 School: Yorkshire/pioneer 02/28/2017 16.09 1,609.28 1,625.37 Property Address: TOTAL TAXES DUE 475 Bray Rd 03/31/2017 1,609.28 1,641.47 32.19 \$1,609.28

Gardon Donna J Gardon Ronald J. PO Box 14 Arcade, NY 14009



* For Fiscal Year 01/01/2017 to 12/31/2017

* Warrant Date 01/01/2017

Bill No. Sequence No.

000446

Page No.

458 1 of 1

MAKE CHECKS PAYABLE TO:

Freedom Tax Collector 1188 Eagle Street POB 89 Sandusky, NY 14133

716-492-0961 ext 1

TO PAY IN PERSON

1188 Eagle St Mon 9:00AM-1PM Wed noon-3PM (Jan only) Thurs 12-3PM (Jan only) & 6-8 Fri 9:00AM-1PM

Sat 9:00AM - Noon

Gaskill Patrick Gaskill Patricia 875 Hughes Rd Arcade, NY 14009

SWIS S/B/L ADDRESS & LEGAL DESCRIPTION & CK DIGIT

14.001-2-12.2 044200 Address: 875 Hughes Rd Town of: Freedom

School: Yorkshire/pioneer

NYS Tax & Finance School District Code:

210 - 1 Family Res Roll Sect. 1 Parcel Acreage: 3.65

Account No. 1056

Bank Code

CNTY 21,300,484 **Estimated State Aid:**

150,600

100.00

150,600

TOWN 92,000

PROPERTY TAXPAYER'S BILL OF RIGHTS

The Total Assessed Value of this property is:

The Uniform Percentage of Value used to establish assessments in your municipality was:

The assessor estimates the Full Market Value of this property as of July 1, 2015 was:

If you feel your assessment is too high, you have the right to seek a reduction in the future. For further information, please talk to your assessor or go to www.cattco.org/real_property. Please note that the period for filing complaints on the above assessment has passed.

For more information, call your assessor at 716/492-0961

Value Tax Purpose Full Value Estimate Value Exemption Exemption Tax Purpose Full Value Estimate

PROPERTY TAXES Taxing Purpose		Total Tax Levy	% Change From Prior Year	Taxable Assessed Value or Units	Rates per \$1000 or per Unit	Tax Amount
				450 500 00	12.05.1050	1.007.05
County Tax - 2017		54,596,538	2.2	150,600.00	12.854959	1,935.96
Town Tax - 2017		486,474	0.5	150,600.00	4.152014	625.29
Arcade Fire	TOTAL	45,669	-13.8	150,600.00	.542396	81.68
If 65 or over, and this is	your primary	residence, you may be				
eligible for a Sr. Citizen	exemption.	You must apply by 3/1.				

Property description(s): 30 06 03

Penalty/Interest	<u>Amount</u>	<u> 1 otai Due</u>
0.00	2,642.93	2,642.93
26.43	2,642.93	2,669.36
52.86	2,642.93	2,695.79
	0.00 26.43	0.00 2,642.93 26.43 2,642.93

TOTAL TAXES DUE

\$2,642.93

Apply For Third Party Notification By: 12/15/2017

CHECK BOX [] AND RETURN ENTIRE BILL FOR RECEIPT

Bill No. 000446 2017 TOWN & COUNTY TAXES 044200 14.001-2-12.2 RECEIVER'S STUB Town of: Freedom Pay By: 01/31/2017 **Bank Code** 0.00 2,642,93 2,642,93 School: Yorkshire/pioneer 02/28/2017 26.43 2,642.93 2,669.36 Property Address: TOTAL TAXES DUE 875 Hughes Rd 03/31/2017 52.86 2,642.93 2,695.79 \$2,642.93

Gaskill Patrick Gaskill Patricia 875 Hughes Rd Arcade, NY 14009



* For Fiscal Year 01/01/2017 to 12/31/2017

* Warrant Date 01/01/2017

Bill No. Sequence No.

000447 459

Page No. 1 of 1

Roll Sect. 1

MAKE CHECKS PAYABLE TO:

Freedom Tax Collector 1188 Eagle Street POB 89 Sandusky, NY 14133

716-492-0961 ext 1

TO PAY IN PERSON

Sat 9:00AM - Noon

1188 Eagle St Mon 9:00AM-1PM Wed noon-3PM (Jan only) Thurs 12-3PM (Jan only) & 6-8 Fri 9:00AM-1PM

GATES JEFFREY S. GATES SHARON L. 2140 Elton Rd Delevan, NY 14042

SWIS S/B/L ADDRESS & LEGAL DESCRIPTION & CK DIGIT

044200 22.002-2-5.2 Address: 2140 Elton Rd Town of: Freedom

Yorkshire/pioneer School:

NYS Tax & Finance School District Code:

210 - 1 Family Res Parcel Acreage: 1.85

90,000

100.00

90,000

Account No.

Bank Code 017

Estimated State Aid:

CNTY 21,300,484

TOWN 92,000

PROPERTY TAXPAYER'S BILL OF RIGHTS

The Total Assessed Value of this property is:

The Uniform Percentage of Value used to establish assessments in your municipality was: The assessor estimates the Full Market Value of this property as of July 1, 2015 was:

If you feel your assessment is too high, you have the right to seek a reduction in the future. For further information, please talk to your assessor or go to www.cattco.org/real_property. Please note that the period for filing complaints on the above assessment has passed.

Value Tax Purpose Full Value Estimate Value Full Value Estimate Exemption Exemption Tax Purpose

PROPERTY TAXE	<u> S</u>		% Change From	Taxable Assessed Value or Units	Rates per \$1000	
Taxing Purpose		Total Tax Levy	Prior Year		or per Unit	Tax Amount
County Tax - 2017		54,596,538	2.2	90,000.00	12.854959	1,156.95
Town Tax - 2017		486,474	0.5	90,000.00	4.152014	373.68
Delevan Fire	TOTAL	10,000	0.0	90,000.00	.422232	38.00
If 65 or over, and thi	s is your prima	ry residence, you may be				
eligible for a Sr. Citi	zen exemption	. You must apply by 3/1.				
For more information	n, call your ass	essor at 716/492-0961				

Property description(s): 09 06 04

renaity/interest	Amount	1 otal Due
0.00	1,568.63	1,568.63
15.69	1,568.63	1,584.32
31.37	1,568.63	1,600.00
	0.00 15.69	0.00 1,568.63 15.69 1,568.63

TOTAL TAXES DUE

\$1,568.63

Apply For Third Party Notification By: 12/15/2017

CHECK BOX [] AND RETURN ENTIRE BILL FOR RECEIPT

		2017 TOWN	2017 TOWN & COUNTY TAXES			Bill No.	000447
Town of:	Freedom	RECEIV	ER'S STUB			044200	22.002-2-5.2
School:	Yorkshire/pioneer	Pay By: 01/31/2017	0.00	1,568.63	1,568.63	Bank Code	017
Property Address:	2140 Elton Rd	02/28/2017	15.69	1,568.63	1,584.32	TOTAL T	CAXES DUE
		03/31/2017	31.37	1,568.63	1,600.00		\$1,568.63

GATES JEFFREY S. GATES SHARON L. 2140 Elton Rd Delevan, NY 14042



* For Fiscal Year 01/01/2017 to 12/31/2017

* Warrant Date 01/01/2017

Bill No. Sequence No.

000448

Page No.

460 1 of 1

MAKE CHECKS PAYABLE TO:

Freedom Tax Collector 1188 Eagle Street POB 89 Sandusky, NY 14133

716-492-0961 ext 1

TO PAY IN PERSON

1188 Eagle St Mon 9:00AM-1PM Wed noon-3PM (Jan only) Thurs 12-3PM (Jan only) & 6-8

Fri 9:00AM-1PM Sat 9:00AM - Noon

Gavford Genievene

Davidson James & Shirley L/U

James Davidson 11044 Route 98 Freedom, NY 14065 SWIS S/B/L ADDRESS & LEGAL DESCRIPTION & CK DIGIT

14.002-1-14.1 044200 Address: 11044 Rte 98 Town of: Freedom

Yorkshire/pioneer School:

NYS Tax & Finance School District Code:

77,000

100.00

77,000

210 - 1 Family Res Roll Sect. 1 **Parcel Dimensions:** 200.00 X 230.00

Account No.

Bank Code

Estimated State Aid:

CNTY 21,300,484

TOWN 92,000

PROPERTY TAXPAYER'S BILL OF RIGHTS

The Total Assessed Value of this property is:

The Uniform Percentage of Value used to establish assessments in your municipality was: The assessor estimates the Full Market Value of this property as of July 1, 2015 was:

If you feel your assessment is too high, you have the right to seek a reduction in the future. For further information, please talk to your assessor or go to www.cattco.org/real_property. Please note that the period for filing complaints

on the above assessment has passed.

For more information, call your assessor at 716/492-0961

Value Tax Purpose Full Value Estimate Value Exemption Exemption Tax Purpose Full Value Estimate

PROPERTY TAX Taxing Purpose	ŒS	Total Tax Levy	% Change From <u>Prior Year</u>	Taxable Assessed Value or Units	Rates per \$1000 or per Unit	Tax Amount
County Tax - 2017		54,596,538	2.2	77,000.00	12.854959	989.83
Town Tax - 2017		486,474	0.5	77,000.00	4.152014	319.71
Arcade Fire	TOTAL	45,669	-13.8	77,000.00	.542396	41.76
If 65 or over, and t	his is your prima	ary residence, you may be				
eligible for a Sr. Ci	tizen exemption	. You must apply by 3/1.				

Property description(s): 21 06 03

PENALTY SCHEDULE	Penaity/Interest	<u>Amount</u>	Total Due
Due By: 01/31/2017	0.00	1,351.30	1,351.30
02/28/2017	13.51	1,351.30	1,364.81
03/31/2017	27.03	1,351.30	1,378.33

TOTAL TAXES DUE

\$1,351.30

Apply For Third Party Notification By: 12/15/2017

CHECK BOX [] AND RETURN ENTIRE BILL FOR RECEIPT

Bill No. 000448 2017 TOWN & COUNTY TAXES 044200 14.002-1-14.1 RECEIVER'S STUB Town of: Freedom Pay By: 01/31/2017 Bank Code 0.00 1.351.30 1,351.30 School: Yorkshire/pioneer 02/28/2017 13.51 1,351.30 1,364.81 Property Address: 11044 Rte 98 TOTAL TAXES DUE 03/31/2017 27.03 1,351.30 1,378.33 \$1,351.30

Gayford Genievene Davidson James & Shirley L/U James Davidson 11044 Route 98 Freedom, NY 14065



* For Fiscal Year 01/01/2017 to 12/31/2017

* Warrant Date 01/01/2017

Bill No. Sequence No.

000449

461

Page No. 1 of 1

MAKE CHECKS PAYABLE TO:

Freedom Tax Collector 1188 Eagle Street POB 89 Sandusky, NY 14133

716-492-0961 ext 1

TO PAY IN PERSON

1188 Eagle St Mon 9:00AM-1PM Wed noon-3PM (Jan only) Thurs 12-3PM (Jan only) & 6-8 Fri 9:00AM-1PM

Sat 9:00AM - Noon

George Carl J George Barbara D 2272 Fisher Blake Rd Freedom, NY 14065

SWIS S/B/L ADDRESS & LEGAL DESCRIPTION & CK DIGIT

22.002-3-1 044200

Address: 10453 Maple Grove Rd

Town of: Freedom

School: Yorkshire/pioneer

NYS Tax & Finance School District Code:

189,000

100.00

189,000

112 - Dairy farm Roll Sect. 1

Parcel Acreage: 139.57

Account No.

Bank Code

CNTY 21,300,484 **Estimated State Aid:**

TOWN 92,000

PROPERTY TAXPAYER'S BILL OF RIGHTS

The Total Assessed Value of this property is:

The Uniform Percentage of Value used to establish assessments in your municipality was: The assessor estimates the Full Market Value of this property as of July 1, 2015 was:

If you feel your assessment is too high, you have the right to seek a reduction in the future. For further information, please talk to your assessor or go to www.cattco.org/real_property. Please note that the period for filing complaints on the above assessment has passed.

Value Tax Purpose Full Value Estimate Value Exemption Exemption Tax Purpose Full Value Estimate Ag Dist 68,490 CO/TOWN/SCH 68,490

PROPERTY TAX Taxing Purpose	<u>XES</u>	Total Tax Levy	% Change From <u>Prior Year</u>	Taxable Assessed Value or Units	Rates per \$1000 or per Unit	Tax Amount
County Tax - 2017	7	54,596,538	2.2	120,510.00	12.854959	1,549.15
Town Tax - 2017		486,474	0.5	120,510.00	4.152014	500.36
Arcade Fire	TOTAL	45,669	-13.8	189,000.00	.542396	102.51
If 65 or over, and t	this is your prima	ry residence, you may be				
eligible for a Sr. C	itizen exemption.	You must apply by 3/1.				

MAY BE SUBJECT TO PAYMENT UNDER AG DIST LAW UNTIL 2020

For more information, call your assessor at 716/492-0961

Property description(s): 02 06 04

TOTAL TA	Total Due	Amount	Penalty/Interest	PENALTY SCHEDULE
TOTAL TA	2,152.02	2,152.02	0.00	Due By: 01/31/2017
	2,173.54	2,152.02	21.52	02/28/2017
	2,195.06	2,152.02	43.04	03/31/2017

AXES DUE

\$2,152.02

Apply For Third Party Notification By: 12/15/2017

CHECK BOX [] AND RETURN ENTIRE BILL FOR RECEIPT

Bill No. 000449 2017 TOWN & COUNTY TAXES 044200 RECEIVER'S STUB 22.002-3-1 Town of: Freedom Pay By: 01/31/2017 **Bank Code** 0.00 2.152.02 2.152.02 School: Yorkshire/pioneer 02/28/2017 21.52 2,152.02 2,173.54 Property Address: 10453 Maple Grove Rd TOTAL TAXES DUE 03/31/2017 43.04 2,152.02 2,195.06 \$2,152.02

George Carl J George Barbara D 2272 Fisher Blake Rd Freedom, NY 14065



* For Fiscal Year 01/01/2017 to 12/31/2017

* Warrant Date 01/01/2017

Bill No. Sequence No.

000450 462

lo. 462 lo. 1 of 1

Page No.

MAKE CHECKS PAYABLE TO:

Freedom Tax Collector 1188 Eagle Street POB 89 Sandusky, NY 14133

716-492-0961 ext 1

TO PAY IN PERSON

1188 Eagle St Mon 9:00AM-1PM Wed noon-3PM (Jan only) Thurs 12-3PM (Jan only) & 6-8 Fri 9:00AM-1PM

Fri 9:00AM-1PM Sat 9:00AM - Noon

George Carl J Jr George Barbara D 2272 Fisher Blake Rd Freedom, NY 14065

SWIS S/B/L ADDRESS & LEGAL DESCRIPTION & CK DIGIT

044200 13.002-1-22.2

Address: 2272 Fisher Blake Rd

Town of: Freedom

School: Yorkshire/pioneer

NYS Tax & Finance School District Code:

255,300

100.00

255,300

240 - Rural res Roll Sect. 1

Parcel Acreage: 105.70

Account No. 1553

Bank Code

Estimated State Aid:

CNTY 21,300,484

TOWN 92,000

PROPERTY TAXPAYER'S BILL OF RIGHTS

The Total Assessed Value of this property is:

The **Uniform Percentage of Value** used to establish assessments in your municipality was: The assessor estimates the **Full Market Value** of this property **as of July 1, 2015 was:**

If you feel your assessment is too high, you have the right to seek a reduction in the future. For further information, please talk to your assessor or go to www.cattco.org/real_property. Please note that the period for filing complaints

on the above assessment has passed.

Exemption	<u>Value Tax Purpose</u> <u>Full Value Estimate</u>	<u>Exemption</u> <u>Val</u>	ue <u>Tax Purpose</u> <u>Full Value Estimate</u>
Ag Bldg	10,000 CO/TOWN/SCH 10,000	Ag Dist 67	7,660 CO/TOWN/SCH 67,660

PROPERTY TAXE	E <u>S</u>		% Change From	Taxable Assessed Value or Units	Rates per \$1000	
Taxing Purpose		Total Tax Levy	Prior Year		or per Unit	Tax Amount
County Tax - 2017		54,596,538	2.2	177,640.00	12.854959	2,283.55
Town Tax - 2017		486,474	0.5	177,640.00	4.152014	737.56
Delevan Fire	TOTAL	10,000	0.0	255,300.00	.422232	107.80
If 65 or over, and this is your primary residence, you may be						
eligible for a Sr. Citi	izen exemption	You must apply by 3/1.				

MAY BE SUBJECT TO PAYMENT UNDER RPTL 483 UNTIL 2025

For more information, call your assessor at 716/492-0961

Property description(s): 21 06 04

PENALTY SCHEDULE	Penaity/Interest	<u>Amount</u>	<u> 1 otal Due</u>
Due By: 01/31/2017	0.00	3,128.91	3,128.91
02/28/2017	31.29	3,128.91	3,160.20
03/31/2017	62.58	3,128.91	3,191.49

TOTAL TAXES DUE

\$3,128.91

Apply For Third Party Notification By: 12/15/2017

Taxes paid by _____CA CI

CHECK BOX [] AND RETURN ENTIRE BILL FOR RECEIPT

Bill No. 000450 2017 TOWN & COUNTY TAXES 044200 13.002-1-22.2 RECEIVER'S STUB Town of: Freedom Pay By: 01/31/2017 **Bank Code** 0.00 3.128.91 3.128.91 School: Yorkshire/pioneer 02/28/2017 31.29 3,128.91 3,160.20 Property Address: 2272 Fisher Blake Rd TOTAL TAXES DUE 03/31/2017 62.58 3,128.91 3,191.49 \$3,128.91

George Carl J Jr George Barbara D 2272 Fisher Blake Rd Freedom, NY 14065



* For Fiscal Year 01/01/2017 to 12/31/2017

* Warrant Date 01/01/2017

Bill No. Sequence No.

000451 463 1 of 1

Page No.

MAKE CHECKS PAYABLE TO:

Freedom Tax Collector 1188 Eagle Street POB 89 Sandusky, NY 14133

716-492-0961 ext 1

TO PAY IN PERSON

Sat 9:00AM - Noon

1188 Eagle St Mon 9:00AM-1PM Wed noon-3PM (Jan only) Thurs 12-3PM (Jan only) & 6-8 Fri 9:00AM-1PM

George Carl J Jr George Barbara D 2272 Fisher Blake Rd Freedom, NY 14065

SWIS S/B/L ADDRESS & LEGAL DESCRIPTION & CK DIGIT

14.003-1-20.1 044200 Address: Maple Grove Rd Town of: Freedom

School: Yorkshire/pioneer

NYS Tax & Finance School District Code:

70,600

100.00

70,600

322 - Rural vac>10 Roll Sect. 1 53.20

Parcel Acreage: Account No.

Bank Code

Estimated State Aid:

CNTY 21,300,484

TOWN 92,000

PROPERTY TAXPAYER'S BILL OF RIGHTS

The Total Assessed Value of this property is:

The Uniform Percentage of Value used to establish assessments in your municipality was: The assessor estimates the Full Market Value of this property as of July 1, 2015 was:

If you feel your assessment is too high, you have the right to seek a reduction in the future. For further information, please talk to your assessor or go to www.cattco.org/real_property. Please note that the period for filing complaints on the above assessment has passed.

For more information, call your assessor at 716/492-0961

Value Tax Purpose Full Value Estimate Value Exemption Exemption Tax Purpose Full Value Estimate Ag Dist 33,090 CO/TOWN/SCH 33,090

PROPERTY TAX Taxing Purpose		Total Tax Levy	% Change From <u>Prior Year</u>	Taxable Assessed Value or Units	Rates per \$1000 or per Unit	Tax Amount
County Tax - 2017	7	54,596,538	2.2	37,510.00	12.854959	482.19
Town Tax - 2017		486,474	0.5	37,510.00	4.152014	155.74
Arcade Fire	TOTAL	45,669	-13.8	70,600.00	.542396	38.29
If 65 or over, and this is your primary residence, you may be						
eligible for a Sr. Citizen exemption. You must apply by 3/1.						

MAY BE SUBJECT TO PAYMENT UNDER AG DIST LAW UNTIL 2020

Property description(s): 36 06 03 Ff 50.0

PENALTY SCHEDULE	Penaity/Interest	<u>Amount</u>	Total Due
Due By: 01/31/2017	0.00	676.22	676.22
02/28/2017	6.76	676.22	682.98
03/31/2017	13.52	676.22	689.74

TOTAL TAXES DUE

\$676.22

Apply For Third Party Notification By: 12/15/2017

CHECK BOX [] AND RETURN ENTIRE BILL FOR RECEIPT

Bill No. 000451 2017 TOWN & COUNTY TAXES 044200 14.003-1-20.1 RECEIVER'S STUB Town of: Freedom Pay By: 01/31/2017 **Bank Code** 0.00 676.22 676.22 School: Yorkshire/pioneer 02/28/2017 6.76 676.22 682.98 Property Address: Maple Grove Rd TOTAL TAXES DUE 03/31/2017 676.22 689.74 13.52 \$676.22

George Carl J Jr George Barbara D 2272 Fisher Blake Rd Freedom, NY 14065



* For Fiscal Year 01/01/2017 to 12/31/2017

* Warrant Date 01/01/2017

Bill No. Sequence No.

000452

Page No.

464 1 of 1

MAKE CHECKS PAYABLE TO:

Freedom Tax Collector 1188 Eagle Street POB 89 Sandusky, NY 14133

716-492-0961 ext 1

TO PAY IN PERSON

1188 Eagle St Mon 9:00AM-1PM Wed noon-3PM (Jan only) Thurs 12-3PM (Jan only) & 6-8

Fri 9:00AM-1PM Sat 9:00AM - Noon

George Carl J Jr George Barbara 2272 Fisher Blake Rd freedom, NY 14065

SWIS S/B/L ADDRESS & LEGAL DESCRIPTION & CK DIGIT

22.002-3-2 044200

Address: 10365 Maple Grove Rd

Town of: Freedom

School: Yorkshire/pioneer

NYS Tax & Finance School District Code:

112 - Dairy farm Roll Sect. 1

175.00

Parcel Acreage:

Account No. 0226

Bank Code

CNTY 21,300,484 **Estimated State Aid:**

724,700

100.00

724,700

TOWN 92,000

PROPERTY TAXPAYER'S BILL OF RIGHTS

The Total Assessed Value of this property is:

The Uniform Percentage of Value used to establish assessments in your municipality was: The assessor estimates the Full Market Value of this property as of July 1, 2015 was:

If you feel your assessment is too high, you have the right to seek a reduction in the future. For further information, please talk to your assessor or go to www.cattco.org/real_property. Please note that the period for filing complaints on the above assessment has passed.

Exemption	<u>Value</u> <u>Tax Purpose</u> <u>Ful</u>	ll Value Estimate	Exemption	Value	Tax Purpose	Full Value Estimate
Ag Dist	52,420 CO/TOWN/SCH	52,420	Silo T/c/s	58,00) CO/TOWN/SCH	58,000

PROPERTY TAX	ŒS		% Change From	Taxable Assessed Value or Units	Rates per \$1000		
Taxing Purpose		Total Tax Levy	Prior Year		or per Unit	Tax Amount	
County Tax - 2017		54,596,538	2.2	614,280.00	12.854959	7,896.54	
Town Tax - 2017		486,474	0.5	614,280.00	4.152014	2,550.50	
Arcade Fire	TOTAL	45,669	-13.8	724,700.00	.542396	393.07	
If 65 or over, and this is your primary residence, you may be							
eligible for a Sr. Citizen exemption. You must apply by 3/1							

MAY BE SUBJECT TO PAYMENT UNDER AG DIST LAW UNTIL 2020

For more information, call your assessor at 716/492-0961

Property description(s): 02/10 06 04

PENALTY SCHEDULE	renaity/interest	Amount	<u> 1 otai Due</u>
Due By: 01/31/2017	0.00	10,840.11	10,840.11
02/28/2017	108.40	10,840.11	10,948.51
03/31/2017	216.80	10,840.11	11,056.91

TOTAL TAXES DUE

\$10,840.11

000452

22.002-3-2

\$10,840.11

Bill No.

044200

TOTAL TAXES DUE

Bank Code

Apply For Third Party Notification By: 12/15/2017

10365 Maple Grove Rd

CHECK BOX [] AND RETURN ENTIRE BILL FOR RECEIPT

2017 TOWN & COUNTY TAXES RECEIVER'S STUB Town of: Freedom Pay By: 01/31/2017 School: Yorkshire/pioneer

0.00 10.840.11 10.840.11 02/28/2017 108.40 10,840.11 10,948.51 03/31/2017 216.80 10,840.11 11,056.91

George Carl J Jr George Barbara 2272 Fisher Blake Rd freedom, NY 14065

Property Address:



* For Fiscal Year 01/01/2017 to 12/31/2017

* Warrant Date 01/01/2017

Bill No. Sequence No. Page No.

000453 465

1 of 1

MAKE CHECKS PAYABLE TO:

Freedom Tax Collector 1188 Eagle Street POB 89 Sandusky, NY 14133

716-492-0961 ext 1

TO PAY IN PERSON

Sat 9:00AM - Noon

1188 Eagle St Mon 9:00AM-1PM Wed noon-3PM (Jan only) Thurs 12-3PM (Jan only) & 6-8 Fri 9:00AM-1PM

George Carl J Jr George Barbara 2272 Fisher Blake Rd

Freedom, NY 14065

SWIS S/B/L ADDRESS & LEGAL DESCRIPTION & CK DIGIT

22.002-3-6.1 044200

Address: 1700 Siloam Rd & Blue St

Town of: Freedom

School: Yorkshire/pioneer

NYS Tax & Finance School District Code:

124,100

100.00

124,100

105 - Vac farmland Roll Sect. 1

Parcel Acreage: 105.60

Account No. 0227

Bank Code

Estimated State Aid:

CNTY 21,300,484

TOWN 92,000

PROPERTY TAXPAYER'S BILL OF RIGHTS

The Total Assessed Value of this property is:

The Uniform Percentage of Value used to establish assessments in your municipality was:

The assessor estimates the Full Market Value of this property as of July 1, 2015 was:

If you feel your assessment is too high, you have the right to seek a reduction in the future. For further information, please talk to your assessor or go to www.cattco.org/real_property. Please note that the period for filing complaints

on the above assessment has passed.

Value Tax Purpose Full Value Estimate Value Exemption Exemption Tax Purpose Full Value Estimate Ag Dist 39,080 CO/TOWN/SCH 39,080

PROPERTY TAXES Taxing Purpose	<u>S</u>	Total Tax Levy	% Change From <u>Prior Year</u>	Taxable Assessed Value or Units	Rates per \$1000 or per Unit	Tax Amount
County Tax - 2017		54,596,538	2.2	85,020.00	12.854959	1,092.93
Town Tax - 2017		486,474	0.5	85,020.00	4.152014	353.00
Famersville Fire	TOTAL	18,920	-6.8	124,100.00	.922197	114.44
If 65 or over, and this is your primary residence, you may be						

eligible for a Sr. Citizen exemption. You must apply by 3/1. For more information, call your assessor at 716/492-0961

MAY BE SUBJECT TO PAYMENT UNDER AG DIST LAW UNTIL 2020

Property description(s): 01 06 04

Penalty/Interest	<u>Amount</u>	Total Due
0.00	1,560.37	1,560.37
15.60	1,560.37	1,575.97
31.21	1,560.37	1,591.58
	0.00 15.60	0.00 1,560.37 15.60 1,560.37

TOTAL TAXES DUE

\$1,560.37

Apply For Third Party Notification By: 12/15/2017

1700 Siloam Rd & Blue St

1,560.37

1,575.97

1,591.58

CHECK BOX [] AND RETURN ENTIRE BILL FOR RECEIPT

2017 TOWN & COUNTY TAXES RECEIVER'S STUB Town of: Freedom Yorkshire/pioneer

Pay By: 01/31/2017 0.00 02/28/2017

03/31/2017

1.560.37 15.60 1,560.37 1,560.37 31.21

Bill No. 000453 044200 22.002-3-6.1

Bank Code

TOTAL TAXES DUE

\$1,560.37

George Carl J Jr George Barbara 2272 Fisher Blake Rd Freedom, NY 14065

School:

Property Address:



* For Fiscal Year 01/01/2017 to 12/31/2017

* Warrant Date 01/01/2017

Bill No. Sequence No.

58.20

000454

Page No.

466 1 of 1

MAKE CHECKS PAYABLE TO:

Freedom Tax Collector 1188 Eagle Street POB 89 Sandusky, NY 14133

716-492-0961 ext 1

TO PAY IN PERSON

1188 Eagle St Mon 9:00AM-1PM Wed noon-3PM (Jan only) Thurs 12-3PM (Jan only) & 6-8

Fri 9:00AM-1PM Sat 9:00AM - Noon

George Jerald R George Evelyn O 10 Steele Ave Arcade, NY 14009 SWIS S/B/L ADDRESS & LEGAL DESCRIPTION & CK DIGIT

044200 5.004-1-2.1

Address: Bixby Hill Rd (Off)

Town of: Freedom

School: Yorkshire/pioneer

NYS Tax & Finance School District Code:

69,800

100.00

69,800

322 - Rural vac>10 Roll Sect. 1

Parcel Acreage:

Account No.

Bank Code

Estimated State Aid:

CNTY 21,300,484

TOWN 92,000

PROPERTY TAXPAYER'S BILL OF RIGHTS

The Total Assessed Value of this property is:

For more information, call your assessor at 716/492-0961

The Uniform Percentage of Value used to establish assessments in your municipality was: The assessor estimates the Full Market Value of this property as of July 1, 2015 was:

If you feel your assessment is too high, you have the right to seek a reduction in the future. For further information,

please talk to your assessor or go to www.cattco.org/real_property. Please note that the period for filing complaints on the above assessment has passed.

Value Tax Purpose Full Value Estimate Value Exemption Exemption Tax Purpose Full Value Estimate

PROPERTY TAXES Taxing Purpose	<u>S</u>	Total Tax Levy	% Change From <u>Prior Year</u>	Taxable Assessed Value or Units	Rates per \$1000 or per Unit	Tax Amount
County Tax - 2017		54,596,538	2.2	69,800.00	12.854959	897.28
Town Tax - 2017		486,474	0.5	69,800.00	4.152014	289.81
Arcade Fire	TOTAL	45,669	-13.8	69,800.00	.542396	37.86
If 65 or over, and this is your primary residence, you may be						
eligible for a Sr. Citizen exemption. You must apply by 3/1.						

Property description(s): 32 06 04

PENALTY SCHEDU	LE <u>Penaity/Interest</u>	<u>Amount</u>	Total Due
Due By: 01/31/2017	0.00	1,224.95	1,224.95
02/28/2017	12.25	1,224.95	1,237.20
03/31/2017	24.50	1,224.95	1,249.45

TOTAL TAXES DUE

\$1,224.95

Apply For Third Party Notification By: 12/15/2017

CHECK BOX [] AND RETURN ENTIRE BILL FOR RECEIPT

Bill No. 000454 2017 TOWN & COUNTY TAXES 044200 RECEIVER'S STUB 5.004-1-2.1 Town of: Freedom Pay By: 01/31/2017 **Bank Code** 0.00 1,224,95 1.224.95 School: Yorkshire/pioneer 02/28/2017 12.25 1,224.95 1,237.20 Property Address: Bixby Hill Rd (Off) TOTAL TAXES DUE 03/31/2017 24.50 1,224.95 1,249.45 \$1,224.95

George Jerald R George Evelyn O 10 Steele Ave Arcade, NY 14009



* For Fiscal Year 01/01/2017 to 12/31/2017

* Warrant Date 01/01/2017

Bill No. Sequence No.

000455 467

Page No. 1 of 1

MAKE CHECKS PAYABLE TO:

716-492-0961 ext 1

Sandusky, NY 14133

Freedom Tax Collector

1188 Eagle Street POB 89

TO PAY IN PERSON

1188 Eagle St Mon 9:00AM-1PM Wed noon-3PM (Jan only) Thurs 12-3PM (Jan only) & 6-8

Fri 9:00AM-1PM Sat 9:00AM - Noon

George Jerald R George Evelyn O 10 Steele Ave Arcade, NY 14009 SWIS S/B/L ADDRESS & LEGAL DESCRIPTION & CK DIGIT

044200 5.004-1-2.3

Address: Bixby Hill Rd (Off)

Town of: Freedom

School: Yorkshire/pioneer

NYS Tax & Finance School District Code:

15.000

100.00

322 - Rural vac>10 Roll Sect. 1

Parcel Acreage:

10.40

Bank Code

Account No.

Estimated State Aid:

CNTY 21,300,484

TOWN 92,000

PROPERTY TAXPAYER'S BILL OF RIGHTS

The Total Assessed Value of this property is:

The Uniform Percentage of Value used to establish assessments in your municipality was:

The assessor estimates the Full Market Value of this property as of July 1, 2015 was:

15.000 If you feel your assessment is too high, you have the right to seek a reduction in the future. For further information, please talk to your assessor or go to www.cattco.org/real_property. Please note that the period for filing complaints

on the above assessment has passed.

For more information, call your assessor at 716/492-0961

Value Tax Purpose Full Value Estimate Value Exemption Exemption Tax Purpose Full Value Estimate

PROPERTY TAXE Taxing Purpose	<u>S</u>	Total Tax Levy	% Change From <u>Prior Year</u>	Taxable Assessed Value or Units	Rates per \$1000 or per Unit	Tax Amount
County Tax - 2017		54,596,538	2.2	15,000.00	12.854959	192.82
Town Tax - 2017		486,474	0.5	15,000.00	4.152014	62.28
Arcade Fire	TOTAL	45,669	-13.8	15,000.00	.542396	8.14
If 65 or over, and this is your primary residence, you may be						
eligible for a Sr. Citizen exemption. You must apply by 3/1.						

Property description(s): 32 06 04

PENALTY SCHEDULE	renaity/interest	Amount	Total Due
Due By: 01/31/2017	0.00	263.24	263.24
02/28/2017	2.63	263.24	265.87
03/31/2017	5.26	263.24	268.50

TOTAL TAXES DUE

\$263.24

Apply For Third Party Notification By: 12/15/2017

CHECK BOX [] AND RETURN ENTIRE BILL FOR RECEIPT

Bill No. 000455 2017 TOWN & COUNTY TAXES 044200 RECEIVER'S STUB 5.004-1-2.3 Town of: Freedom Pay By: 01/31/2017 **Bank Code** 0.00 263.24 263.24 School: Yorkshire/pioneer 02/28/2017 2.63 263.24 265.87 Property Address: Bixby Hill Rd (Off) TOTAL TAXES DUE 03/31/2017 263.24 268.50 5.26 \$263.24

George Jerald R George Evelyn O 10 Steele Ave Arcade, NY 14009



* For Fiscal Year 01/01/2017 to 12/31/2017

* Warrant Date 01/01/2017

Bill No. Sequence No.

000456 468

Page No. 1 of 1

MAKE CHECKS PAYABLE TO: Freedom Tax Collector

716-492-0961 ext 1

Sandusky, NY 14133

1188 Eagle Street POB 89

TO PAY IN PERSON

1188 Eagle St Mon 9:00AM-1PM Wed noon-3PM (Jan only) Thurs 12-3PM (Jan only) & 6-8

Fri 9:00AM-1PM Sat 9:00AM - Noon

George Jerald R George Evelyn O 10 Steele Ave Arcade, NY 14009

SWIS S/B/L ADDRESS & LEGAL DESCRIPTION & CK DIGIT

5.004-1-6.1 044200

Address: 11841 Bixby Hill Rd

Town of: Freedom

School: Yorkshire/pioneer

NYS Tax & Finance School District Code:

18,100

100.00

18,100

120 - Field crops Roll Sect. 1 9.40

Parcel Acreage: Account No.

Estimated State Aid:

Bank Code

CNTY 21,300,484

TOWN 92,000

PROPERTY TAXPAYER'S BILL OF RIGHTS

The Total Assessed Value of this property is:

The Uniform Percentage of Value used to establish assessments in your municipality was: The assessor estimates the Full Market Value of this property as of July 1, 2015 was:

If you feel your assessment is too high, you have the right to seek a reduction in the future. For further information, please talk to your assessor or go to www.cattco.org/real_property. Please note that the period for filing complaints

on the above assessment has passed.

Value Tax Purpose Full Value Estimate Value Exemption Exemption Tax Purpose Full Value Estimate

PROPERTY TAXE	E <u>S</u>		% Change From	Taxable Assessed Value or Units	Rates per \$1000	
Taxing Purpose		Total Tax Levy	Prior Year	Tunuse Tablessed Value of Chills	or per Unit	Tax Amount
County Tax - 2017		54,596,538	2.2	18,100.00	12.854959	232.67
Town Tax - 2017		486,474	0.5	18,100.00	4.152014	75.15
Arcade Fire	TOTAL	45,669	-13.8	18,100.00	.542396	9.82
If 65 or over, and this is your primary residence, you may be						
eligible for a Sr. Citizen exemption. You must apply by 3/1.						
For more informatio	n, call your asse	essor at 716/492-0961				

Property description(s): 32 06 04

PENALTY SCHEDULE	renaity/interest	Amount	Total Due
Due By: 01/31/2017	0.00	317.64	317.64
02/28/2017	3.18	317.64	320.82
03/31/2017	6.35	317.64	323.99

TOTAL TAXES DUE

\$317.64

Apply For Third Party Notification By: 12/15/2017

CHECK BOX [] AND RETURN ENTIRE BILL FOR RECEIPT

Bill No. 000456 2017 TOWN & COUNTY TAXES 044200 RECEIVER'S STUB 5.004-1-6.1 Town of: Freedom Pay By: 01/31/2017 **Bank Code** 0.00 317.64 317.64 School: Yorkshire/pioneer 02/28/2017 3.18 317.64 320.82 Property Address: 11841 Bixby Hill Rd TOTAL TAXES DUE 03/31/2017 317.64 323.99 6.35 \$317.64

George Jerald R George Evelyn O 10 Steele Ave Arcade, NY 14009



* For Fiscal Year 01/01/2017 to 12/31/2017

* Warrant Date 01/01/2017

Bill No. Sequence No.

000457 469

Page No. 1 of 1

MAKE CHECKS PAYABLE TO:

Freedom Tax Collector 1188 Eagle Street POB 89 Sandusky, NY 14133

716-492-0961 ext 1

TO PAY IN PERSON

Sat 9:00AM - Noon

1188 Eagle St Mon 9:00AM-1PM Wed noon-3PM (Jan only) Thurs 12-3PM (Jan only) & 6-8 Fri 9:00AM-1PM

Geris William 128 Liberty Way Fort Pierce, FL 34951

SWIS S/B/L ADDRESS & LEGAL DESCRIPTION & CK DIGIT

14.001-1-8 044200 Address: Cheney Rd Town of: Freedom

School: Yorkshire/pioneer

NYS Tax & Finance School District Code: 314 - Rural vac<10 Roll Sect. 1

7,600

7,600

100.00

Parcel Dimensions: 100.00 X 215.00

Account No. 0266

Bank Code

Estimated State Aid:

CNTY 21,300,484

TOWN 92,000

PROPERTY TAXPAYER'S BILL OF RIGHTS

The Total Assessed Value of this property is:

For more information, call your assessor at 716/492-0961

The Uniform Percentage of Value used to establish assessments in your municipality was: The assessor estimates the Full Market Value of this property as of July 1, 2015 was:

If you feel your assessment is too high, you have the right to seek a reduction in the future. For further information, please talk to your assessor or go to www.cattco.org/real_property. Please note that the period for filing complaints on the above assessment has passed.

Value Tax Purpose Full Value Estimate Value Exemption Exemption Tax Purpose Full Value Estimate

PROPERTY TAXE	E <u>S</u>		% Change From	Taxable Assessed Value or Units	Rates per \$1000		
Taxing Purpose		Total Tax Levy	Prior Year		or per Unit	Tax Amount	
County Tax - 2017		54,596,538	2.2	7,600.00	12.854959	97.70	
Town Tax - 2017		486,474	0.5	7,600.00	4.152014	31.56	
Arcade Fire	TOTAL	45,669	-13.8	7,600.00	.542396	4.12	
If 65 or over, and this is your primary residence, you may be							
eligible for a Sr. Citi	eligible for a Sr. Citizen exemption. You must apply by 3/1.						

Property description(s): 06 06 04

PENALTY SCH	EDULE <u>Penan</u>	Penaity/Interest A		Total Due
Due By: 01/31/2	017	0.00	133.38	133.38
02/28/20	017	1.33	133.38	134.71
03/31/20	017	2.67	133.38	136.05

TOTAL TAXES DUE

\$133.38

Apply For Third Party Notification By: 12/15/2017

CHECK BOX [] AND RETURN ENTIRE BILL FOR RECEIPT

Bill No. 000457 2017 TOWN & COUNTY TAXES 044200 RECEIVER'S STUB 14.001-1-8 Town of: Freedom Pay By: 01/31/2017 **Bank Code** 0.00 133.38 133.38 School: Yorkshire/pioneer 02/28/2017 1.33 133.38 134.71 Property Address: TOTAL TAXES DUE Cheney Rd 03/31/2017 133.38 136.05 2.67 \$133.38

Geris William 128 Liberty Way Fort Pierce, FL 34951



* For Fiscal Year 01/01/2017 to 12/31/2017

* Warrant Date 01/01/2017

Bill No. Sequence No.

000458 470

Page No. 1 of 1

MAKE CHECKS PAYABLE TO:

Freedom Tax Collector 1188 Eagle Street POB 89 Sandusky, NY 14133

716-492-0961 ext 1

TO PAY IN PERSON

1188 Eagle St Mon 9:00AM-1PM Wed noon-3PM (Jan only) Thurs 12-3PM (Jan only) & 6-8

Fri 9:00AM-1PM Sat 9:00AM - Noon

Gernatt Asphalt Prod Inc 13870 Taylor Rd Collins, NY 14034

SWIS S/B/L ADDRESS & LEGAL DESCRIPTION & CK DIGIT

14.001-2-13.2 044200 Address: 11216 Rte 98 Town of: Freedom School:

Yorkshire/pioneer NYS Tax & Finance School District Code:

394,000

720 - Mine/quarry Roll Sect. 1 38.70

Parcel Acreage: Account No.

Estimated State Aid:

Bank Code

CNTY 21,300,484

TOWN 92,000

PROPERTY TAXPAYER'S BILL OF RIGHTS

The Total Assessed Value of this property is:

The Uniform Percentage of Value used to establish assessments in your municipality was: 100.00 The assessor estimates the Full Market Value of this property as of July 1, 2015 was: 394,000

If you feel your assessment is too high, you have the right to seek a reduction in the future. For further information, please talk to your assessor or go to www.cattco.org/real_property. Please note that the period for filing complaints on the above assessment has passed.

For more information, call your assessor at 716/492-0961

Value Tax Purpose Full Value Estimate Value Exemption Exemption Tax Purpose Full Value Estimate

PROPERTY TAX Taxing Purpose	ŒS	Total Tax Levy	% Change From <u>Prior Year</u>	Taxable Assessed Value or Units	Rates per \$1000 or per Unit	Tax Amount
County Tax - 2017		54,596,538	2.2	394,000.00	12.854959	5,064.85
Town Tax - 2017		486,474	0.5	394,000.00	4.152014	1,635.89
Arcade Fire	TOTAL	45,669	-13.8	394,000.00	.542396	213.70
If 65 or over, and this is your primary residence, you may be						
eligible for a Sr. Ci	tizen exemption	. You must apply by 3/1.				

Property description(s): 29/30 06 03

Penalty/Interest	<u>Amount</u>	Total Due
0.00	6,914.44	6,914.44
69.14	6,914.44	6,983.58
138.29	6,914.44	7,052.73
	0.00 69.14	0.00 6,914.44 69.14 6,914.44

TOTAL TAXES DUE

\$6,914.44

Apply For Third Party Notification By: 12/15/2017

CHECK BOX [] AND RETURN ENTIRE BILL FOR RECEIPT

Bill No. 000458 2017 TOWN & COUNTY TAXES 044200 14.001-2-13.2 RECEIVER'S STUB Town of: Freedom Pay By: 01/31/2017 **Bank Code** 0.00 6,914,44 6.914.44 School: Yorkshire/pioneer 02/28/2017 69.14 6,914.44 6,983.58 Property Address: TOTAL TAXES DUE 11216 Rte 98 03/31/2017 138.29 6,914.44 7,052.73 \$6,914.44

Gernatt Asphalt Prod Inc 13870 Taylor Rd Collins, NY 14034



* For Fiscal Year 01/01/2017 to 12/31/2017

* Warrant Date 01/01/2017

Bill No. Sequence No.

000459 471

Page No.

1 of 1

MAKE CHECKS PAYABLE TO:

Freedom Tax Collector 1188 Eagle Street POB 89 Sandusky, NY 14133

TO PAY IN PERSON

1188 Eagle St Mon 9:00AM-1PM Wed noon-3PM (Jan only) Thurs 12-3PM (Jan only) & 6-8 Fri 9:00AM-1PM

716-492-0961 ext 1

Sat 9:00AM - Noon

Gernatt Asphalt Products Inc 13870 Taylor Rd Collins, NY 14034

SWIS S/B/L ADDRESS & LEGAL DESCRIPTION & CK DIGIT

044200 14.001-1-19.2 Address: Maple Grove Rd Town of: Freedom

School: Yorkshire/pioneer

NYS Tax & Finance School District Code:

65,200

720 - Mine/quarry Roll Sect. 1

Parcel Acreage: 25.45

Account No.

Bank Code

Estimated State Aid:

CNTY 21,300,484

TOWN 92,000

PROPERTY TAXPAYER'S BILL OF RIGHTS

The Total Assessed Value of this property is:

The Uniform Percentage of Value used to establish assessments in your municipality was: 100.00 The assessor estimates the Full Market Value of this property as of July 1, 2015 was: 65,200

If you feel your assessment is too high, you have the right to seek a reduction in the future. For further information, please talk to your assessor or go to www.cattco.org/real_property. Please note that the period for filing complaints on the above assessment has passed.

For more information, call your assessor at 716/492-0961

Value Tax Purpose Full Value Estimate Value Tax Purpose Exemption Exemption Full Value Estimate Ag Dist 41,740 CO/TOWN/SCH 41,740

PROPERTY TAXE Taxing Purpose	E <u>S</u>	Total Tax Levy	% Change From <u>Prior Year</u>	Taxable Assessed Value or Units	Rates per \$1000 or per Unit	Tax Amount
County Tax - 2017		54,596,538	2.2	23,460.00	12.854959	301.58
Town Tax - 2017		486,474	0.5	23,460.00	4.152014	97.41
Arcade Fire	TOTAL	45,669	-13.8	65,200.00	.542396	35.36
If 65 or over, and this is your primary residence, you may be						
eligible for a Sr. Citizen exemption. You must apply by 3/1.						

MAY BE SUBJECT TO PAYMENT UNDER AG DIST LAW UNTIL 2020

Property description(s): 37 06 03

PENALTY SCHEDULE	Penalty/Interest	Amount	Total Due	TOTAL T
Due By: 01/31/2017	0.00	434.35	434.35	TOTAL TA
02/28/2017	4.34	434.35	438.69	
03/31/2017	8.69	434.35	443.04	

AXES DUE

\$434.35

Apply For Third Party Notification By: 12/15/2017

CHECK BOX [] AND RETURN ENTIRE BILL FOR RECEIPT

Bill No. 2017 TOWN & COUNTY TAXES 000459 044200 14.001-1-19.2 RECEIVER'S STUB Town of: Freedom Pay By: 01/31/2017 **Bank Code** 0.00 434.35 434.35 School: Yorkshire/pioneer 02/28/2017 4.34 434.35 438.69 Property Address: Maple Grove Rd TOTAL TAXES DUE 03/31/2017 8.69 434.35 443.04 \$434.35

Gernatt Asphalt Products Inc 13870 Taylor Rd

Collins, NY 14034



* For Fiscal Year 01/01/2017 to 12/31/2017

* Warrant Date 01/01/2017

Bill No. Sequence No.

000460

Page No.

472 1 of 1

MAKE CHECKS PAYABLE TO:

Freedom Tax Collector 1188 Eagle Street POB 89 Sandusky, NY 14133

716-492-0961 ext 1

TO PAY IN PERSON

Sat 9:00AM - Noon

1188 Eagle St Mon 9:00AM-1PM Wed noon-3PM (Jan only) Thurs 12-3PM (Jan only) & 6-8 Fri 9:00AM-1PM

Gernatt Asphalt Products Inc

13870 Taylor Rd Collins, NY 14034

SWIS S/B/L ADDRESS & LEGAL DESCRIPTION & CK DIGIT

14.001-2-13.1 044200 Address: Rte 98 (Off) Town of: Freedom

School: Yorkshire/pioneer

NYS Tax & Finance School District Code:

105 - Vac farmland Roll Sect. 1 134.50

Parcel Acreage: Account No. 0009

Bank Code

CNTY 21,300,484 **Estimated State Aid:**

158,900

TOWN 92,000

PROPERTY TAXPAYER'S BILL OF RIGHTS

The Total Assessed Value of this property is:

The Uniform Percentage of Value used to establish assessments in your municipality was: 100.00 The assessor estimates the Full Market Value of this property as of July 1, 2015 was: 158,900

If you feel your assessment is too high, you have the right to seek a reduction in the future. For further information, please talk to your assessor or go to www.cattco.org/real_property. Please note that the period for filing complaints

on the above assessment has passed.

For more information, call your assessor at 716/492-0961

Value Tax Purpose Full Value Estimate Value Exemption Exemption Tax Purpose Full Value Estimate Ag Distout 44,290 CO/TOWN/SCH 44,290

PROPERTY TAXES Taxing Purpose		Total Tax Levy	% Change From Prior Year	Taxable Assessed Value or Units	Rates per \$1000 or per Unit	Tax Amount
Taxing I til pose		Total Tax Ecvy	THOI ICAL		or per cint	Tax Amount
County Tax - 2017		54,596,538	2.2	114,610.00	12.854959	1,473.31
Town Tax - 2017		486,474	0.5	114,610.00	4.152014	475.86
Arcade Fire	TOTAL	45,669	-13.8	158,900.00	.542396	86.19
If 65 or over, and this is your primary residence, you may be						
eligible for a Sr. Citizen exemption. You must apply by 3/1.						

MAY BE SUBJECT TO PAYMENT UNDER AG DIST LAW UNTIL 2023

Property description(s): 29/30 06 05

PENALTY SCHEDULE	Penaity/Interest	Amount	Total Due	TOTAL TA
Due By: 01/31/2017	0.00	2,035.36	2,035.36	TOTAL TAX
02/28/2017	20.35	2,035.36	2,055.71	
03/31/2017	40.71	2,035.36	2,076.07	

XES DUE

\$2,035.36

Apply For Third Party Notification By: 12/15/2017

CHECK BOX [] AND RETURN ENTIRE BILL FOR RECEIPT

Bill No. 000460 2017 TOWN & COUNTY TAXES 044200 14.001-2-13.1 RECEIVER'S STUB Town of: Freedom Pay By: 01/31/2017 **Bank Code** 0.00 2.035.36 2.035.36 School: Yorkshire/pioneer 02/28/2017 20.35 2,035.36 2,055.71 Property Address: TOTAL TAXES DUE Rte 98 (Off) 03/31/2017 40.71 2,035.36 2,076.07 \$2,035.36

Gernatt Asphalt Products Inc 13870 Taylor Rd

Collins, NY 14034



* For Fiscal Year 01/01/2017 to 12/31/2017

* Warrant Date 01/01/2017

Bill No. Sequence No.

000461

473

Page No. 1 of 1

MAKE CHECKS PAYABLE TO:

Freedom Tax Collector 1188 Eagle Street POB 89 Sandusky, NY 14133

716-492-0961 ext 1

TO PAY IN PERSON

1188 Eagle St Mon 9:00AM-1PM

Wed noon-3PM (Jan only) Thurs 12-3PM (Jan only) & 6-8

Fri 9:00AM-1PM

Sat 9:00AM - Noon

Gernatt Asphalt Products Inc 13870 Taylor Rd Collins, NY 14034

SWIS S/B/L ADDRESS & LEGAL DESCRIPTION & CK DIGIT

14.001-3-5.2 044200

Address: Rte 98 Town of: Freedom

School: Yorkshire/pioneer

NYS Tax & Finance School District Code:

213,300

100.00

213,300

720 - Mine/quarry Roll Sect. 1

20.34

Parcel Acreage:

Account No.

Estimated State Aid:

Bank Code

CNTY 21,300,484

TOWN 92,000

PROPERTY TAXPAYER'S BILL OF RIGHTS

The Total Assessed Value of this property is:

For more information, call your assessor at 716/492-0961

The Uniform Percentage of Value used to establish assessments in your municipality was:

The assessor estimates the Full Market Value of this property as of July 1, 2015 was:

If you feel your assessment is too high, you have the right to seek a reduction in the future. For further information, please talk to your assessor or go to www.cattco.org/real_property. Please note that the period for filing complaints on the above assessment has passed.

Value Tax Purpose Full Value Estimate Value Exemption Exemption Tax Purpose Full Value Estimate

PROPERTY TAX Taxing Purpose	<u>ES</u>	Total Tax Levy	% Change From <u>Prior Year</u>	Taxable Assessed Value or Units	Rates per \$1000 or per Unit	Tax Amount
County Tax - 2017		54,596,538	2.2	213,300.00	12.854959	2,741.96
Town Tax - 2017		486,474	0.5	213,300.00	4.152014	885.62
Arcade Fire	TOTAL	45,669	-13.8	213,300.00	.542396	115.69
If 65 or over, and this is your primary residence, you may be						
eligible for a Sr. Citizen exemption. You must apply by 3/1.						

Property description(s): 29 06 03

E <u>Penaity/Interest</u>	Amount	<u> 1 otai Due</u>
0.00	3,743.27	3,743.27
37.43	3,743.27	3,780.70
74.87	3,743.27	3,818.14
	0.00 37.43	0.00 3,743.27 37.43 3,743.27

TOTAL TAXES DUE

\$3,743.27

000461

\$3,743.27

044200 14.001-3-5.2

Bill No.

Bank Code

Apply For Third Party Notification By: 12/15/2017

CHECK BOX [] AND RETURN ENTIRE BILL FOR RECEIPT

2017 TOWN & COUNTY TAXES RECEIVER'S STUB

Pay By: 01/31/2017 0.00 3,743.27 3,743.27 02/28/2017 37.43 3,743.27

3,780.70 TOTAL TAXES DUE 03/31/2017 74.87 3,818.14 3.743.27

Gernatt Asphalt Products Inc 13870 Taylor Rd Collins, NY 14034

Freedom

Rte 98

Yorkshire/pioneer

Town of:

School:

Property Address:



* For Fiscal Year 01/01/2017 to 12/31/2017

* Warrant Date 01/01/2017

Bill No. Sequence No.

000462 474 1 of 1

Page No.

MAKE CHECKS PAYABLE TO:

Freedom Tax Collector 1188 Eagle Street POB 89 Sandusky, NY 14133

716-492-0961 ext 1

TO PAY IN PERSON

1188 Eagle St Mon 9:00AM-1PM Wed noon-3PM (Jan only) Thurs 12-3PM (Jan only) & 6-8

Fri 9:00AM-1PM Sat 9:00AM - Noon

Gernatt Asphalt Products Inc.

13870 Taylor Rd Collins, NY 14034

SWIS S/B/L ADDRESS & LEGAL DESCRIPTION & CK DIGIT

14.001-2-12.6 044200 Address: 951 Hughes Rd Town of: Freedom

School: Yorkshire/pioneer

NYS Tax & Finance School District Code:

322 - Rural vac>10 Roll Sect. 1

76.45

Parcel Acreage:

Account No. 1503

Bank Code

CNTY 21,300,484 **Estimated State Aid:**

98,500

100.00

98,500

TOWN 92,000

PROPERTY TAXPAYER'S BILL OF RIGHTS

The Total Assessed Value of this property is:

The Uniform Percentage of Value used to establish assessments in your municipality was:

The assessor estimates the Full Market Value of this property as of July 1, 2015 was:

If you feel your assessment is too high, you have the right to seek a reduction in the future. For further information, please talk to your assessor or go to www.cattco.org/real_property. Please note that the period for filing complaints

on the above assessment has passed.

For more information, call your assessor at 716/492-0961

Value Tax Purpose Full Value Estimate Value Exemption Exemption Tax Purpose Full Value Estimate

PROPERTY TAXE	<u>S</u>		% Change From	Taxable Assessed Value or Units	Rates per \$1000	
Taxing Purpose		Total Tax Levy	Prior Year	Tunus 1255esseu (unue 62 emis	or per Unit	Tax Amount
County Tax - 2017		54,596,538	2.2	98,500.00	12.854959	1,266.21
Town Tax - 2017		486,474	0.5	98,500.00	4.152014	408.97
Arcade Fire	TOTAL	45,669	-13.8	98,500.00	.542396	53.43
If 65 or over, and this is your primary residence, you may be						
eligible for a Sr. Citizen exemption. You must apply by 3/1.						

PENALTY SCHEDULE		Penalty/Interest	Amount	Total Due	
Due By:	01/31/2017	0.00	1,728.61	1,728.61	
	02/28/2017	17.29	1,728.61	1,745.90	
	03/31/2017	34.57	1,728.61	1,763.18	

TOTAL TAXES DUE

\$1,728.61

Apply For Third Party Notification By: 12/15/2017

CHECK BOX [] AND RETURN ENTIRE BILL FOR RECEIPT

2017 TOWN & COUNTY TAXES RECEIVER'S STUB Town of: Freedom Pay By: 01/31/2017 0.00 School: Yorkshire/pioneer

1,728.61 1,728.61 02/28/2017 17.29 1,728.61 1,745.90 03/31/2017 34.57 1,728.61 1,763.18

TOTAL TAXES DUE \$1,728.61

044200 14.001-2-12.6

000462

Bill No.

Bank Code

Gernatt Asphalt Products Inc.

951 Hughes Rd

13870 Taylor Rd Collins, NY 14034

Property Address:



* For Fiscal Year 01/01/2017 to 12/31/2017

* Warrant Date 01/01/2017

Bill No. Sequence No.

000463

Page No.

475 1 of 1

MAKE CHECKS PAYABLE TO:

Freedom Tax Collector 1188 Eagle Street POB 89 Sandusky, NY 14133

716-492-0961 ext 1

TO PAY IN PERSON

1188 Eagle St Mon 9:00AM-1PM Wed noon-3PM (Jan only) Thurs 12-3PM (Jan only) & 6-8

Fri 9:00AM-1PM Sat 9:00AM - Noon

Gernatt Asphalt Products Inc.

13870 Taylor Rd Collins, NY 14034 SWIS S/B/L ADDRESS & LEGAL DESCRIPTION & CK DIGIT

14.001-3-7 044200 Address: Rte 98 Town of: Freedom

School: Yorkshire/pioneer

NYS Tax & Finance School District Code:

49,600

100.00

49,600

720 - Mine/quarry Roll Sect. 1 3.96

Parcel Acreage: Account No.

Bank Code

Estimated State Aid:

CNTY 21,300,484

TOWN 92,000

PROPERTY TAXPAYER'S BILL OF RIGHTS

The Total Assessed Value of this property is:

The Uniform Percentage of Value used to establish assessments in your municipality was: The assessor estimates the Full Market Value of this property as of July 1, 2015 was:

If you feel your assessment is too high, you have the right to seek a reduction in the future. For further information, please talk to your assessor or go to www.cattco.org/real_property. Please note that the period for filing complaints

on the above assessment has passed.

For more information, call your assessor at 716/492-0961

Value Tax Purpose Full Value Estimate Value Exemption Exemption Tax Purpose Full Value Estimate

PROPERTY TAX	<u>ES</u>		% Change From	Taxable Assessed Value or Units	Rates per \$1000		
Taxing Purpose		Total Tax Levy	Prior Year	14.40.02 1155.05500 (41.40 01 01.415	or per Unit	Tax Amount	
County Tax - 2017		54,596,538	2.2	49,600.00	12.854959	637.61	
Town Tax - 2017		486,474	0.5	49,600.00	4.152014	205.94	
Arcade Fire	TOTAL	45,669	-13.8	49,600.00	.542396	26.90	
If 65 or over, and this is your primary residence, you may be							
eligible for a Sr. Citizen exemption. You must apply by 3/1.							

Property description(s): 29 06 03

PENALTY SCHEDULE	Penalty/Interest	Amount	Total Due	
Due By: 01/31/2017	0.00	870.45	870.45	
02/28/2017	8.70	870.45	879.15	
03/31/2017	17.41	870.45	887.86	

TOTAL TAXES DUE

\$870.45

Apply For Third Party Notification By: 12/15/2017

CHECK BOX [] AND RETURN ENTIRE BILL FOR RECEIPT

Bill No. 000463 2017 TOWN & COUNTY TAXES 044200 RECEIVER'S STUB 14.001-3-7 Town of: Freedom Pay By: 01/31/2017 **Bank Code** 0.00 870.45 870.45 School: Yorkshire/pioneer 02/28/2017 8.70 870.45 879.15 Property Address: TOTAL TAXES DUE Rte 98 887.86 03/31/2017 17.41 870.45 \$870.45

Gernatt Asphalt Products Inc.

13870 Taylor Rd Collins, NY 14034



* For Fiscal Year 01/01/2017 to 12/31/2017

* Warrant Date 01/01/2017

Bill No. Sequence No.

000464 476

476 1 of 1

Page No. 1 of

MAKE CHECKS PAYABLE TO:

Freedom Tax Collector 1188 Eagle Street POB 89 Sandusky, NY 14133

716-492-0961 ext 1

TO PAY IN PERSON

1188 Eagle St Mon 9:00AM-1PM Wed noon-3PM (Jan only) Thurs 12-3PM (Jan only) & 6-8

Fri 9:00AM-1PM Sat 9:00AM - Noon

Gernatt Asphalt Products, Inc.

13870 Taylor Rd Colliins, NY 14034

SWIS S/B/L ADDRESS & LEGAL DESCRIPTION & CK DIGIT

044200 14.001-3-9 Address: Rte 98 **Town of:** Freedom

School: Yorkshire/pioneer

NYS Tax & Finance School District Code:

322 - Rural vac>10 **Roll Sect.** 1

50.89

Parcel Acreage:

Account No. 0420

Bank Code

Estimated State Aid: CNTY 21,300,484

96,800

100.00

96,800

TOWN 92,000

PROPERTY TAXPAYER'S BILL OF RIGHTS

The Total Assessed Value of this property is:

The **Uniform Percentage of Value** used to establish assessments in your municipality was:

The assessor estimates the **Full Market Value** of this property **as of July 1, 2015 was:**

If you feel your assessment is too high, you have the right to seek a reduction in the future. For further information, please talk to your assessor or go to www.cattco.org/real_property. Please note that the period for filing complaints

on the above assessment has passed.

For more information, call your assessor at 716/492-0961

Exemption Value Tax Purpose Full Value Estimate **Exemption** Value Tax Purpose Full Value Estimate

PROPERTY TAXES Taxing Purpose	<u>S</u>	Total Tax Levy	% Change From <u>Prior Year</u>	Taxable Assessed Value or Units	Rates per \$1000 or per Unit	Tax Amount
County Tax - 2017		54,596,538	2.2	96,800.00	12.854959	1,244.36
Town Tax - 2017		486,474	0.5	96,800.00	4.152014	401.91
Arcade Fire	TOTAL	45,669	-13.8	96,800.00	.542396	52.50
If 65 or over, and this is your primary residence, you may be						
eligible for a Sr. Citizen exemption. You must apply by 3/1.						

Property description(s): 29/30 06 03

Penalty/Interest	<u>Amount</u>	Total Due
0.00	1,698.77	1,698.77
16.99	1,698.77	1,715.76
33.98	1,698.77	1,732.75
	0.00 16.99	16.99 1,698.77

TOTAL TAXES DUE

\$1,698.77

Apply For Third Party Notification By: 12/15/2017

Taxes paid by _____CA CH

CHECK BOX [] AND RETURN ENTIRE BILL FOR RECEIPT

Bill No. 000464 2017 TOWN & COUNTY TAXES 044200 RECEIVER'S STUB 14.001-3-9 Town of: Freedom Pay By: 01/31/2017 **Bank Code** 0.00 1,698.77 1.698.77 School: Yorkshire/pioneer 02/28/2017 16.99 1,698.77 1,715.76 Property Address: TOTAL TAXES DUE Rte 98 03/31/2017 33.98 1,698.77 1,732.75 \$1,698.77

Gernatt Asphalt Products, Inc.

13870 Taylor Rd Colliins, NY 14034



* For Fiscal Year 01/01/2017 to 12/31/2017

* Warrant Date 01/01/2017

Bill No. Sequence No.

000465 477

Page No. 1 of 1

MAKE CHECKS PAYABLE TO:

Freedom Tax Collector 1188 Eagle Street POB 89 Sandusky, NY 14133

716-492-0961 ext 1

TO PAY IN PERSON

1188 Eagle St Mon 9:00AM-1PM Wed noon-3PM (Jan only) Thurs 12-3PM (Jan only) & 6-8

Fri 9:00AM-1PM Sat 9:00AM - Noon

Gernstl Anton W 10310 Rte. 98

Farmersville Station, NY 14065

SWIS S/B/L ADDRESS & LEGAL DESCRIPTION & CK DIGIT

23.002-2-3.4 044200 Address: Osmun Rd Town of: Freedom

Yorkshire/pioneer School:

NYS Tax & Finance School District Code:

18,000

100.00

18,000

314 - Rural vac<10 Roll Sect. 1 Parcel Acreage: 7.25

Account No. **Bank Code**

Estimated State Aid:

CNTY 21,300,484

TOWN 92,000

PROPERTY TAXPAYER'S BILL OF RIGHTS

The Total Assessed Value of this property is:

The Uniform Percentage of Value used to establish assessments in your municipality was: The assessor estimates the Full Market Value of this property as of July 1, 2015 was:

If you feel your assessment is too high, you have the right to seek a reduction in the future. For further information, please talk to your assessor or go to www.cattco.org/real_property. Please note that the period for filing complaints

on the above assessment has passed.

Exemption	Value	Tax Purpose	Full Value Estimate	Exemption	Value	Tax Purpose	Full Value Estimate
Exchiption	v aruc	Tux Turpose	I dii value Estillate	Excliption	v aruc	Tax Turpose	Tull value Estillate

PROPERTY TAXES	<u>s</u>		% Change From	Taxable Assessed Value or Units	Rates per \$1000		
Taxing Purpose		Total Tax Levy	Prior Year		or per Unit	Tax Amount	
County Tax - 2017		54,596,538	2.2	18,000.00	12.854959	231.39	
Town Tax - 2017		486,474	0.5	18,000.00	4.152014	74.74	
Famersville Fire	TOTAL	18,920	-6.8	18,000.00	.922197	16.60	
If 65 or over, and this is your primary residence, you may be							
eligible for a Sr. Citizen exemption. You must apply by 3/1.							
For more information	call your ass	essor at 716/492-0961					

Property description(s): 17/18 06 03

Penaity/Interest	<u>Amount</u>	<u> 1 otai Due</u>
0.00	322.73	322.73
3.23	322.73	325.96
6.45	322.73	329.18
	0.00 3.23	0.00 322.73 3.23 322.73

TOTAL TAXES DUE

\$322.73

Apply For Third Party Notification By: 12/15/2017

CHECK BOX [] AND RETURN ENTIRE BILL FOR RECEIPT

Bill No. 000465 2017 TOWN & COUNTY TAXES 044200 23.002-2-3.4 RECEIVER'S STUB Town of: Freedom 322.73 Bank Code Pay By: 01/31/2017 0.00 322.73 School: Yorkshire/pioneer 02/28/2017 3.23 322.73 325.96 Property Address: TOTAL TAXES DUE Osmun Rd 03/31/2017 6.45 322.73 329.18 \$322.73

Gernstl Anton W 10310 Rte. 98

Farmersville Station.NY 14065



* For Fiscal Year 01/01/2017 to 12/31/2017

* Warrant Date 01/01/2017

Bill No. Sequence No.

000466

478

Page No. 1 of 1

MAKE CHECKS PAYABLE TO:

Freedom Tax Collector 1188 Eagle Street POB 89 Sandusky, NY 14133

716-492-0961 ext 1

TO PAY IN PERSON

1188 Eagle St Mon 9:00AM-1PM Wed noon-3PM (Jan only) Thurs 12-3PM (Jan only) & 6-8 Fri 9:00AM-1PM

Sat 9:00AM - Noon

Gernstl Tracv 11924 North Rd Freedom, NY 14065

SWIS S/B/L ADDRESS & LEGAL DESCRIPTION & CK DIGIT

6.004-1-4.30 044200 Address: Bray Rd Town of: Freedom

School: Yorkshire/pioneer

NYS Tax & Finance School District Code:

81.500

100.00

210 - 1 Family Res Roll Sect. 1 3.25

Parcel Acreage: Account No.

Estimated State Aid:

Bank Code

CNTY 21,300,484 TOWN 92,000

PROPERTY TAXPAYER'S BILL OF RIGHTS

The Total Assessed Value of this property is:

The Uniform Percentage of Value used to establish assessments in your municipality was: The assessor estimates the Full Market Value of this property as of July 1, 2015 was:

81.500 If you feel your assessment is too high, you have the right to seek a reduction in the future. For further information, please talk to your assessor or go to www.cattco.org/real_property. Please note that the period for filing complaints

on the above assessment has passed.

For more information, call your assessor at 716/492-0961

Value Tax Purpose Full Value Estimate Value Exemption Exemption Tax Purpose Full Value Estimate

PROPERTY TAXES Taxing Purpose	Total Tax Levy	% Change From Prior Year	Taxable Assessed Value or Units	Rates per \$1000 or per Unit	Tax Amount		
Taxing Ful pose	Total Tax Levy	riioi ieai		or per Cint	1 ax Amount		
County Tax - 2017	54,596,538	2.2	81,500.00	12.854959	1,047.68		
Town Tax - 2017	486,474	0.5	81,500.00	4.152014	338.39		
Arcade Fire TO	OTAL 45,669	-13.8	81,500.00	.542396	44.21		
If 65 or over, and this is your primary residence, you may be							
eligible for a Sr. Citizen exemption. You must apply by 3/1.							

Property description(s): 16 06 03

Penalty/Interest	<u>Amount</u>	Total Due
0.00	1,430.28	1,430.28
14.30	1,430.28	1,444.58
28.61	1,430.28	1,458.89
	0.00 14.30	14.30 1,430.28

TOTAL TAXES DUE

\$1,430.28

Apply For Third Party Notification By: 12/15/2017

CHECK BOX [] AND RETURN ENTIRE BILL FOR RECEIPT

2017 TOWN & COUNTY TAXES RECEIVER'S STUB Freedom Town of: School: Yorkshire/pioneer

Pay By: 01/31/2017 0.00 1,430.28 1,430.28 02/28/2017 14.30 1,430.28 03/31/2017

1,444.58 28.61 1,430.28 1,458.89 Bill No. 000466 044200 6.004-1-4.30

Bank Code

TOTAL TAXES DUE

\$1,430.28

Gernstl Tracy 11924 North Rd Freedom, NY 14065

Bray Rd

Property Address:



* For Fiscal Year 01/01/2017 to 12/31/2017

* Warrant Date 01/01/2017

Bill No. Sequence No.

000467 479

Page No.

1 of 1

MAKE CHECKS PAYABLE TO:

Freedom Tax Collector 1188 Eagle Street POB 89 Sandusky, NY 14133

716-492-0961 ext 1

TO PAY IN PERSON

1188 Eagle St Mon 9:00AM-1PM Wed noon-3PM (Jan only) Thurs 12-3PM (Jan only) & 6-8 Fri 9:00AM-1PM

Sat 9:00AM - Noon

SWIS S/B/L ADDRESS & LEGAL DESCRIPTION & CK DIGIT

6.004-1-4.24 044200 Address: 11924 North Rd Town of: Freedom

School: Yorkshire/pioneer

NYS Tax & Finance School District Code:

311 - Res vac land Roll Sect. 1 Parcel Acreage: 4.90

Account No.

Bank Code

CNTY 21,300,484 **Estimated State Aid:**

11.600

TOWN 92,000

PROPERTY TAXPAYER'S BILL OF RIGHTS

Gernstl Tracy J

11924 North Rd Freedom, NY 14065

The Total Assessed Value of this property is:

The Uniform Percentage of Value used to establish assessments in your municipality was: 100.00 The assessor estimates the Full Market Value of this property as of July 1, 2015 was: 11.600

If you feel your assessment is too high, you have the right to seek a reduction in the future. For further information, please talk to your assessor or go to www.cattco.org/real_property. Please note that the period for filing complaints on the above assessment has passed.

Value Tax Purpose Full Value Estimate Value Exemption Exemption Tax Purpose Full Value Estimate

PROPERTY TAXI	E <u>S</u>		% Change From	Taxable Assessed Value or Units	Rates per \$1000	
Taxing Purpose		Total Tax Levy	Prior Year		or per Unit	Tax Amount
County Tax - 2017		54,596,538	2.2	11,600.00	12.854959	149.12
Town Tax - 2017		486,474	0.5	11,600.00	4.152014	48.16
Arcade Fire	TOTAL	45,669	-13.8	11,600.00	.542396	6.29
If 65 or over, and this is your primary residence, you may be						
eligible for a Sr. Citizen exemption. You must apply by 3/1.						
For more information, call your assessor at 716/492-0961						

Ff 174.00 Property description(s): 16 06 03

PENALTY SCHEDULE	Penalty/Interest	Amount	Total Due
Due By: 01/31/2017	0.00	203.57	203.57
02/28/2017	2.04	203.57	205.61
03/31/2017	4.07	203.57	207.64

TOTAL TAXES DUE

\$203.57

Apply For Third Party Notification By: 12/15/2017

CHECK BOX [] AND RETURN ENTIRE BILL FOR RECEIPT

Bill No. 000467 2017 TOWN & COUNTY TAXES 044200 6.004-1-4.24 RECEIVER'S STUB Town of: Freedom Pay By: 01/31/2017 **Bank Code** 0.00 203.57 203.57 School: Yorkshire/pioneer 02/28/2017 2.04 203.57 205.61 Property Address: 11924 North Rd TOTAL TAXES DUE 03/31/2017 4.07 203.57 207.64 \$203.57

Gernstl Tracy J 11924 North Rd Freedom, NY 14065



* For Fiscal Year 01/01/2017 to 12/31/2017

* Warrant Date 01/01/2017

Bill No. Sequence No.

4.90

Page No.

000468 480

1 of 1

MAKE CHECKS PAYABLE TO:

Freedom Tax Collector 1188 Eagle Street POB 89 Sandusky, NY 14133

716-492-0961 ext 1

TO PAY IN PERSON

1188 Eagle St Mon 9:00AM-1PM Wed noon-3PM (Jan only) Thurs 12-3PM (Jan only) & 6-8 Fri 9:00AM-1PM

Sat 9:00AM - Noon

Gernstl Tracy J 11924 North Rd Freedom, NY 14065

SWIS S/B/L ADDRESS & LEGAL DESCRIPTION & CK DIGIT

6.004-1-4.32 044200 Address: 11924 North Rd Town of: Freedom

Yorkshire/pioneer School:

NYS Tax & Finance School District Code:

210 - 1 Family Res Roll Sect. 1

Parcel Acreage: Account No.

Bank Code

Estimated State Aid:

125,300

100.00

125,300

CNTY 21,300,484 TOWN 92,000

PROPERTY TAXPAYER'S BILL OF RIGHTS

The Total Assessed Value of this property is:

The Uniform Percentage of Value used to establish assessments in your municipality was: The assessor estimates the Full Market Value of this property as of July 1, 2015 was:

If you feel your assessment is too high, you have the right to seek a reduction in the future. For further information, please talk to your assessor or go to www.cattco.org/real_property. Please note that the period for filing complaints on the above assessment has passed.

For more information, call your assessor at 716/492-0961

Value Tax Purpose Full Value Estimate Value Exemption Exemption Tax Purpose Full Value Estimate

PROPERTY TAXES Taxing Purpose	Total Tax Levy	% Change From <u>Prior Year</u>	Taxable Assessed Value or Units	Rates per \$1000 or per Unit	Tax Amount
County Tax - 2017	54,596,538	2.2	125,300.00	12.854959	1,610.73
Town Tax - 2017	486,474	0.5	125,300.00	4.152014	520.25
Arcade Fire TO	TAL 45,669	-13.8	125,300.00	.542396	67.96
If 65 or over, and this is your primary residence, you may be					
eligible for a Sr. Citizen exemption. You must apply by 3/1.					

Property description(s): 16 06 03

Freedom

Yorkshire/pioneer

11924 North Rd

Ff 174.00

PENALTY SCHEDULE	Penalty/Interest	<u>Amount</u>	Total Due
Due By: 01/31/2017	0.00	2,198.94	2,198.94
02/28/2017	21.99	2,198.94	2,220.93
03/31/2017	43.98	2,198.94	2,242.92
03/31/2017	43.96	2,196.94	2,242.9

TOTAL TAXES DUE

\$2,198.94

Apply For Third Party Notification By: 12/15/2017

CHECK BOX [] AND RETURN ENTIRE BILL FOR RECEIPT

2017 TOWN & COUNTY TAXES RECEIVER'S STUB

Pay By: 01/31/2017 0.00 2.198.94 2.198.94 02/28/2017 21.99 2,198.94 03/31/2017 43.98 2,198.94

2,220.93 2,242.92

Bill No. 000468 044200 6.004-1-4.32

Bank Code

TOTAL TAXES DUE

\$2,198.94

Gernstl Tracy J 11924 North Rd Freedom, NY 14065

Town of:

School:

Property Address:



* For Fiscal Year 01/01/2017 to 12/31/2017

* Warrant Date 01/01/2017

Bill No. Sequence No.

000469

Page No.

481 1 of 1

MAKE CHECKS PAYABLE TO:

Freedom Tax Collector 1188 Eagle Street POB 89 Sandusky, NY 14133

716-492-0961 ext 1

TO PAY IN PERSON

Sat 9:00AM - Noon

1188 Eagle St Mon 9:00AM-1PM Wed noon-3PM (Jan only) Thurs 12-3PM (Jan only) & 6-8 Fri 9:00AM-1PM

Gertis Maria 63 Rt. 98

Freedom, NY 14065

SWIS S/B/L ADDRESS & LEGAL DESCRIPTION & CK DIGIT

6.003-1-22 044200 Address: 11744 Rte 98 Town of: Freedom

School: Yorkshire/pioneer

NYS Tax & Finance School District Code:

106,200

100.00

106,200

210 - 1 Family Res Roll Sect. 1 **Parcel Dimensions:** 110.00 X 317.00

Account No.

Bank Code

Estimated State Aid:

CNTY 21,300,484

TOWN 92,000

PROPERTY TAXPAYER'S BILL OF RIGHTS

The Total Assessed Value of this property is:

The Uniform Percentage of Value used to establish assessments in your municipality was: The assessor estimates the Full Market Value of this property as of July 1, 2015 was:

If you feel your assessment is too high, you have the right to seek a reduction in the future. For further information, please talk to your assessor or go to www.cattco.org/real_property. Please note that the period for filing complaints on the above assessment has passed.

Value Tax Purpose Full Value Estimate Value Exemption Exemption Tax Purpose Full Value Estimate

PROPERTY TAXES Taxing Purpose	<u>S</u>	Total Tax Levy	% Change From <u>Prior Year</u>	Taxable Assessed Value or Units	Rates per \$1000 or per Unit	Tax Amount	
County Tax - 2017		54,596,538	2.2	106,200.00	12.854959	1,365.20	
Town Tax - 2017		486,474	0.5	106,200.00	4.152014	440.94	
School Relevy						1,578.47	
Arcade Fire	TOTAL	45,669	-13.8	106,200.00	.542396	57.60	
If 65 or over, and this is your primary residence, you may be							
eligible for a Sr. Citiz	en exemption.	You must apply by 3/1.					

For more information, call your assessor at 716/492-0961 Taxes from one or more prior levies remain due and owing. For payment information contact the County Treasurers

Office at 716/701-3296 or 716/938-2290.

CONTINUED FAILURE TO PAY ALL OF THE TAXES LEVIED AGAINST THE

PROPERTY WILL RESULT IN THE LOSS OF YOUR PROPERTY.

Property description(s): 07 06 04

PENALTY SCHEDULE	Penaity/Interest	<u>Amount</u>	Total Due
Due By: 01/31/2017	0.00	3,442.21	3,442.21
02/28/2017	34.42	3,442.21	3,476.63
03/31/2017	68.84	3,442.21	3,511.05

TOTAL TAXES DUE

\$3,442.21

000469

6.003-1-22

\$3,442.21

Apply For Third Party Notification By: 12/15/2017

CHECK BOX [] AND RETURN ENTIRE BILL FOR RECEIPT

2017 TOWN & COUNTY TAXES RECEIVER'S STUB Town of: Freedom Pay By: 01/31/2017 0.00 3,442.21 School: Yorkshire/pioneer Property Address: 11744 Rte 98

3,442.21 02/28/2017 34.42 3,442.21 3,476.63 03/31/2017 68.84 3,442.21 3,511.05

** Prior Taxes Due **

TOTAL TAXES DUE

Bill No.

Bank Code

044200

Gertis Maria 63 Rt. 98 Freedom, NY 14065

* For Fiscal Year 01/01/2017 to 12/31/2017

* Warrant Date 01/01/2017

Bill No. Sequence No.

000470 482

ience No.
Page No.
1 (

482 1 of 1

MAKE CHECKS PAYABLE TO:

Freedom Tax Collector 1188 Eagle Street POB 89 Sandusky, NY 14133

716-492-0961 ext 1

TO PAY IN PERSON

Sat 9:00AM - Noon

1188 Eagle St Mon 9:00AM-1PM Wed noon-3PM (Jan only) Thurs 12-3PM (Jan only) & 6-8 Fri 9:00AM-1PM

Gertis William A Gertis Maria 11744 Nys Rte 98 Freedom, NY 14065

SWIS S/B/L ADDRESS & LEGAL DESCRIPTION & CK DIGIT

044200 14.001-1-11.1 Address: Cheney Rd Freedom

School: Yorkshire/pioneer

NYS Tax & Finance School District Code:

10.500

100.00

10.500

314 - Rural vac<10 **Roll Sect.** 1 **Parcel Acreage:** 2.45

Account No. 0392

Bank Code

Estimated State Aid: CNTY 21,300,484

TOWN 92,000

PROPERTY TAXPAYER'S BILL OF RIGHTS

The Total Assessed Value of this property is:

The **Uniform Percentage of Value** used to establish assessments in your municipality was:

The assessor estimates the **Full Market Value** of this property **as of July 1, 2015 was:**

If you feel your assessment is too high, you have the right to seek a reduction in the future. For further information, please talk to your assessor or go to www.cattco.org/real_property. Please note that the period for filing complaints on the above assessment has passed.

Exemption Value Tax Purpose Full Value Estimate Exemption Value Tax Purpose Full Value Estimate

PROPERTY TAXES <u>Taxing Purpose</u>	<u>3</u>	Total Tax Levy	% Change From <u>Prior Year</u>	Taxable Assessed Value or Units	Rates per \$1000 or per Unit	Tax Amount	
County Tax - 2017		54,596,538	2.2	10,500.00	12.854959	134.98	
Town Tax - 2017		486,474	0.5	10,500.00	4.152014	43.60	
School Relevy						156.06	
Arcade Fire	TOTAL	45,669	-13.8	10,500.00	.542396	5.70	
If 65 or over, and this is your primary residence, you may be							

eligible for a Sr. Citizen exemption. You must apply by 3/1. For more information, call your assessor at 716/492-0961 Taxes from one or more prior levies remain due and owing. For payment information contact the County Treasurers

Office at 716/701-3296 or 716/938-2290.

CONTINUED FAILURE TO PAY ALL OF THE TAXES LEVIED AGAINST THE

PROPERTY WILL RESULT IN THE LOSS OF YOUR PROPERTY.

Property description(s): 06 06 04

Penalty/Interest	<u>Amount</u>	Total Due
0.00	340.34	340.34
3.40	340.34	343.74
6.81	340.34	347.15
	0.00 3.40	0.00 340.34 3.40 340.34

TOTAL TAXES DUE

\$340.34

** Prior Taxes Due **

Apply For Third Party Notification By: 12/15/2017

Taxes paid by _____CA CH

CHECK BOX [] AND RETURN ENTIRE BILL FOR RECEIPT

Bill No. 000470 2017 TOWN & COUNTY TAXES 044200 14.001-1-11.1 RECEIVER'S STUB Town of: Freedom Pay By: 01/31/2017 Bank Code 0.00 340.34 340.34 School: Yorkshire/pioneer 02/28/2017 3.40 340.34 343.74 TOTAL TAXES DUE Property Address: Cheney Rd 340.34 347.15 03/31/2017 6.81 \$340.34

Gertis William A Gertis Maria 11744 Nys Rte 98 Freedom, NY 14065



* For Fiscal Year 01/01/2017 to 12/31/2017

* Warrant Date 01/01/2017

Bill No. Sequence No. Page No.

000471

1 of 1

Roll Sect. 1

483

MAKE CHECKS PAYABLE TO: TO PAY IN PERSON

Freedom Tax Collector 1188 Eagle Street POB 89 Sandusky, NY 14133

716-492-0961 ext 1

1188 Eagle St Mon 9:00AM-1PM Wed noon-3PM (Jan only) Thurs 12-3PM (Jan only) & 6-8 Fri 9:00AM-1PM

Sat 9:00AM - Noon

Town of: Freedom

044200

Address:

22.002-1-8

School: Yorkshire/pioneer

NYS Tax & Finance School District Code:

136,900

100.00

136,900

SWIS S/B/L ADDRESS & LEGAL DESCRIPTION & CK DIGIT

10361 Marble Springs Rd

210 - 1 Family Res Parcel Acreage: 3.60

Account No. 0041 **Bank Code** 017

Estimated State Aid:

CNTY 21,300,484

TOWN 92,000

Giambrone Jeannette 10361 Marble Springs Rd Delevan, NY 14042

PROPERTY TAXPAYER'S BILL OF RIGHTS

The Total Assessed Value of this property is:

The Uniform Percentage of Value used to establish assessments in your municipality was:

Giambrone Nino

The assessor estimates the Full Market Value of this property as of July 1, 2015 was:

If you feel your assessment is too high, you have the right to seek a reduction in the future. For further information, please talk to your assessor or go to www.cattco.org/real_property. Please note that the period for filing complaints on the above assessment has passed.

Value Tax Purpose Full Value Estimate Value Exemption Exemption Tax Purpose Full Value Estimate

PROPERTY TAXE	E <u>S</u>		% Change From	Taxable Assessed Value or Units	Rates per \$1000			
Taxing Purpose		Total Tax Levy	Prior Year		or per Unit	Tax Amount		
County Tax - 2017		54,596,538	2.2	136,900.00	12.854959	1,759.84		
Town Tax - 2017		486,474	0.5	136,900.00	4.152014	568.41		
Delevan Fire	TOTAL	10,000	0.0	136,900.00	.422232	57.80		
If 65 or over, and thi	If 65 or over, and this is your primary residence, you may be							
eligible for a Sr. Citizen exemption. You must apply by 3/1.								
For more information	For more information, call your assessor at 716/492-0961							

Property description(s): 18 06 04

PENALTY SCHEDULE	Penaity/Interest	<u>Amount</u>	Total Due
Due By: 01/31/2017	0.00	2,386.05	2,386.05
02/28/2017	23.86	2,386.05	2,409.91
03/31/2017	47.72	2,386.05	2,433.77

TOTAL TAXES DUE

\$2,386.05

Apply For Third Party Notification By: 12/15/2017

CHECK BOX [] AND RETURN ENTIRE BILL FOR RECEIPT

Bill No. 000471 2017 TOWN & COUNTY TAXES 044200 RECEIVER'S STUB 22.002-1-8 Freedom Town of: Pay By: 01/31/2017 Bank Code 017 0.00 2.386.05 2,386.05 School: Yorkshire/pioneer 02/28/2017 23.86 2,386.05 2,409.91 Property Address: TOTAL TAXES DUE 10361 Marble Springs Rd 03/31/2017 47.72 2,386.05 2,433.77 \$2,386.05

Giambrone Nino Giambrone Jeannette 10361 Marble Springs Rd Delevan, NY 14042



* For Fiscal Year 01/01/2017 to 12/31/2017

* Warrant Date 01/01/2017

Bill No. Sequence No.

Page No.

000472

484

1 of 1

MAKE CHECKS PAYABLE TO:

Freedom Tax Collector 1188 Eagle Street POB 89 Sandusky, NY 14133

716-492-0961 ext 1

TO PAY IN PERSON

1188 Eagle St Mon 9:00AM-1PM Wed noon-3PM (Jan only) Thurs 12-3PM (Jan only) & 6-8 Fri 9:00AM-1PM

Sat 9:00AM - Noon

Gilbert Darrell R Gilbert Janet R 356 Main Rd Freedom, NY 14065

SWIS S/B/L ADDRESS & LEGAL DESCRIPTION & CK DIGIT

14.002-2-33.4 044200 Address: 11060 Depot St Town of: Freedom

School: Yorkshire/pioneer

NYS Tax & Finance School District Code: Roll Sect. 1

121,100

210 - 1 Family Res Parcel Acreage: 1.50 Account No. 1258 **Bank Code** 017

Estimated State Aid:

CNTY 21,300,484

TOWN 92,000

PROPERTY TAXPAYER'S BILL OF RIGHTS

For more information, call your assessor at 716/492-0961

The Total Assessed Value of this property is:

The Uniform Percentage of Value used to establish assessments in your municipality was: 100.00 The assessor estimates the Full Market Value of this property as of July 1, 2015 was: 121,100

If you feel your assessment is too high, you have the right to seek a reduction in the future. For further information, please talk to your assessor or go to www.cattco.org/real_property. Please note that the period for filing complaints on the above assessment has passed.

Value Tax Purpose Full Value Estimate Value Exemption Exemption Tax Purpose Full Value Estimate

PROPERTY TAXES			% Change From Taxable Assessed Value or Units	Rates per \$1000					
Taxing Purpose		Total Tax Levy	Prior Year		or per Unit	Tax Amount			
County Tax - 2017		54,596,538	2.2	121,100.00	12.854959	1,556.74			
Town Tax - 2017		486,474	0.5	121,100.00	4.152014	502.81			
Arcade Fire	TOTAL	45,669	-13.8	121,100.00	.542396	65.68			
If 65 or over, and this is your primary residence, you may be									
eligible for a Sr. Ci	eligible for a Sr. Citizen exemption. You must apply by 3/1.								

Property description(s): 13 06 03

PENALTY SCHEDULE	Penaity/Interest	<u>Amount</u>	Total Due
Due By: 01/31/2017	0.00	2,125.23	2,125.23
02/28/2017	21.25	2,125.23	2,146.48
03/31/2017	42.50	2,125.23	2,167.73

TOTAL TAXES DUE

\$2,125.23

Apply For Third Party Notification By: 12/15/2017

CHECK BOX [] AND RETURN ENTIRE BILL FOR RECEIPT

Bill No. 000472 2017 TOWN & COUNTY TAXES 044200 14.002-2-33.4 RECEIVER'S STUB Town of: Freedom Pay By: 01/31/2017 Bank Code 017 0.00 2.125.23 2.125.23 School: Yorkshire/pioneer 02/28/2017 21.25 2,125.23 2,146.48 Property Address: TOTAL TAXES DUE 11060 Depot St 2,167.73 03/31/2017 42.50 2,125.23 \$2,125.23

Gilbert Darrell R Gilbert Janet R 356 Main Rd Freedom, NY 14065



* For Fiscal Year 01/01/2017 to 12/31/2017

* Warrant Date 01/01/2017

Bill No. Sequence No.

000473 485

Page No.

1 of 1

MAKE CHECKS PAYABLE TO:

Freedom Tax Collector 1188 Eagle Street POB 89 Sandusky, NY 14133

716-492-0961 ext 1

TO PAY IN PERSON

1188 Eagle St Mon 9:00AM-1PM Wed noon-3PM (Jan only) Thurs 12-3PM (Jan only) & 6-8

Fri 9:00AM-1PM Sat 9:00AM - Noon

Gilleland Ladeena 990 Hughes Rd Arcade, NY 14009 SWIS S/B/L ADDRESS & LEGAL DESCRIPTION & CK DIGIT

6.003-5-12 044200 Address: 990 Hughes Rd Town of: Freedom

School: Yorkshire/pioneer

NYS Tax & Finance School District Code:

103,100

210 - 1 Family Res Roll Sect. 1 Parcel Acreage: 1.83

Account No. 0121 **Bank Code** 032

Estimated State Aid:

CNTY 21,300,484

TOWN 92,000

PROPERTY TAXPAYER'S BILL OF RIGHTS

The Total Assessed Value of this property is:

The Uniform Percentage of Value used to establish assessments in your municipality was: 100.00 The assessor estimates the Full Market Value of this property as of July 1, 2015 was: 103,100

If you feel your assessment is too high, you have the right to seek a reduction in the future. For further information, please talk to your assessor or go to www.cattco.org/real_property. Please note that the period for filing complaints

on the above assessment has passed.

Value Tax Purpose Full Value Estimate Value Exemption Exemption Tax Purpose Full Value Estimate

PROPERTY TAXE Taxing Purpose	<u>ES</u>	Total Tax Levy	% Change From <u>Prior Year</u>	Taxable Assessed Value or Units	Rates per \$1000 or per Unit	Tax Amount			
County Tax - 2017		54,596,538	2.2	103,100.00	12.854959	1,325.35			
Town Tax - 2017		486,474	0.5	103,100.00	4.152014	428.07			
Arcade Fire	TOTAL	45,669	-13.8	103,100.00	.542396	55.92			
If 65 or over, and the	If 65 or over, and this is your primary residence, you may be								
eligible for a Sr. Citizen exemption. You must apply by 3/1.									
For more informatio	For more information, call your assessor at 716/492-0961								

Property description(s): 31 06 03

PENALTY SCHEDULE	Penaity/Interest	<u>Amount</u>	<u> 1 otai Due</u>
Due By: 01/31/2017	0.00	1,809.34	1,809.34
02/28/2017	18.09	1,809.34	1,827.43
03/31/2017	36.19	1,809.34	1,845.53

TOTAL TAXES DUE

\$1,809.34

Apply For Third Party Notification By: 12/15/2017

CHECK BOX [] AND RETURN ENTIRE BILL FOR RECEIPT

Bill No. 000473 2017 TOWN & COUNTY TAXES 044200 RECEIVER'S STUB 6.003-5-12 Town of: Freedom Pay By: 01/31/2017 Bank Code 032 0.00 1.809.34 1.809.34 School: Yorkshire/pioneer 02/28/2017 18.09 1,809.34 1,827.43 Property Address: 990 Hughes Rd TOTAL TAXES DUE 03/31/2017 1,809.34 1,845.53 36.19 \$1,809.34

Gilleland Ladeena 990 Hughes Rd Arcade, NY 14009



* For Fiscal Year 01/01/2017 to 12/31/2017

* Warrant Date 01/01/2017

Bill No. Sequence No.

000474 486

Page No. 1 of 1

MAKE CHECKS PAYABLE TO:

Freedom Tax Collector 1188 Eagle Street POB 89 Sandusky, NY 14133

716-492-0961 ext 1

TO PAY IN PERSON

1188 Eagle St Mon 9:00AM-1PM Wed noon-3PM (Jan only) Thurs 12-3PM (Jan only) & 6-8 Fri 9:00AM-1PM

Sat 9:00AM - Noon

Glen Phillippi Lumber Company

10968 Rte. 98 Freedom, NY 14065

SWIS S/B/L ADDRESS & LEGAL DESCRIPTION & CK DIGIT

14.002-2-19 044200 Address: Freedom Rd Town of: Freedom

Yorkshire/pioneer School:

NYS Tax & Finance School District Code:

444 - Lumber yd/ml Roll Sect. 1

2.61

Parcel Acreage: Account No.

Estimated State Aid:

Bank Code

CNTY 21,300,484

TOWN 92,000

PROPERTY TAXPAYER'S BILL OF RIGHTS

The Total Assessed Value of this property is:

210,000 The Uniform Percentage of Value used to establish assessments in your municipality was: 100.00 The assessor estimates the Full Market Value of this property as of July 1, 2015 was: 210,000

If you feel your assessment is too high, you have the right to seek a reduction in the future. For further information, please talk to your assessor or go to www.cattco.org/real_property. Please note that the period for filing complaints

on the above assessment has passed.

Exemption	<u>Value</u>	Tax Purpose	Full Value Estimate	Exemption	Value	Tax Purpose	Full Value Estimate
------------------	--------------	-------------	---------------------	------------------	-------	-------------	---------------------

PROPERTY TAXE Taxing Purpose	<u>S</u>	Total Tax Levy	% Change From <u>Prior Year</u>	Taxable Assessed Value or Units	Rates per \$1000 or per Unit	Tax Amount	
County Tax - 2017		54,596,538	2.2	210,000.00	12.854959	2,699.54	
Town Tax - 2017		486,474	0.5	210,000.00	4.152014	871.92	
Arcade Fire	TOTAL	45,669	-13.8	210,000.00	.542396	113.90	
If 65 or over, and this is your primary residence, you may be							
eligible for a Sr. Citizen exemption. You must apply by 3/1.							
For more information	. call vour asse	essor at 716/492-0961					

Property description(s): 13 06 03

Penaity/Interest	<u>Amount</u>	<u> 1 otai Due</u>
0.00	3,685.36	3,685.36
36.85	3,685.36	3,722.21
73.71	3,685.36	3,759.07
	0.00 36.85	0.00 3,685.36 36.85 3,685.36

TOTAL TAXES DUE

\$3,685.36

Apply For Third Party Notification By: 12/15/2017

CHECK BOX [] AND RETURN ENTIRE BILL FOR RECEIPT

2017 TOWN & COUNTY TAXES RECEIVER'S STUB Freedom Yorkshire/pioneer

Pay By: 01/31/2017 0.00 3,685,36 3,685.36 02/28/2017 36.85 3,685.36 3,722.21 03/31/2017 3,685.36 3,759.07 73.71

Glen Phillippi Lumber Company 10968 Rte. 98

Freedom Rd

Freedom, NY 14065

Town of:

School:

Property Address:

Bill No. 000474 044200 14.002-2-19

Bank Code

TOTAL TAXES DUE

\$3,685.36

* For Fiscal Year 01/01/2017 to 12/31/2017

* Warrant Date 01/01/2017

Bill No. Sequence No.

1.15

000475

Page No.

487 1 of 1

MAKE CHECKS PAYABLE TO:

Freedom Tax Collector 1188 Eagle Street POB 89 Sandusky, NY 14133

716-492-0961 ext 1

TO PAY IN PERSON

1188 Eagle St Mon 9:00AM-1PM Wed noon-3PM (Jan only) Thurs 12-3PM (Jan only) & 6-8 Fri 9:00AM-1PM

Sat 9:00AM - Noon

Glen Phillippi Trustee of the

Revocalbe Trust 10968 Rte. 98 Freedom, NY 14065

SWIS S/B/L ADDRESS & LEGAL DESCRIPTION & CK DIGIT

14.004-1-4.1 044200 Address: 10968 Rte 98 Town of: Freedom

School: Yorkshire/pioneer

NYS Tax & Finance School District Code:

210 - 1 Family Res Roll Sect. 1

Parcel Acreage: Account No.

Bank Code

CNTY 21,300,484 **Estimated State Aid:**

115.800

100.00

115,800

TOWN 92,000

PROPERTY TAXPAYER'S BILL OF RIGHTS

The Total Assessed Value of this property is:

The Uniform Percentage of Value used to establish assessments in your municipality was:

The assessor estimates the Full Market Value of this property as of July 1, 2015 was: If you feel your assessment is too high, you have the right to seek a reduction in the future. For further information,

please talk to your assessor or go to www.cattco.org/real_property. Please note that the period for filing complaints on the above assessment has passed.

For more information, call your assessor at 716/492-0961

Value Tax Purpose Full Value Estimate Value Exemption Exemption Tax Purpose Full Value Estimate

PROPERTY TAXE	<u>S</u>		% Change From	Taxable Assessed Value or Units	Rates per \$1000	
Taxing Purpose		Total Tax Levy	Prior Year	Tunus Tabbesseu Vuide 62 Cinus	or per Unit	Tax Amount
County Tax - 2017		54,596,538	2.2	115,800.00	12.854959	1,488.60
Town Tax - 2017		486,474	0.5	115,800.00	4.152014	480.80
Famersville Fire	TOTAL	18,920	-6.8	115,800.00	.922197	106.79
If 65 or over, and this is your primary residence, you may be						
eligible for a Sr. Citizen exemption. You must apply by 3/1.						

Property description(s): 20 06 03

Penaity/Interest	Amount	<u> 1 otai Due</u>
0.00	2,076.19	2,076.19
20.76	2,076.19	2,096.95
41.52	2,076.19	2,117.71
	0.00 20.76	0.00 2,076.19 20.76 2,076.19

TOTAL TAXES DUE

\$2,076.19

Apply For Third Party Notification By: 12/15/2017

CHECK BOX [] AND RETURN ENTIRE BILL FOR RECEIPT

Bill No. 000475 2017 TOWN & COUNTY TAXES 044200 14.004-1-4.1 RECEIVER'S STUB Town of: Freedom Pay By: 01/31/2017 **Bank Code** 0.00 2.076.19 2.076.19 School: Yorkshire/pioneer 02/28/2017 20.76 2,076.19 2,096.95 Property Address: 10968 Rte 98 TOTAL TAXES DUE 03/31/2017 41.52 2,076.19 2,117.71 \$2,076.19

Glen Phillippi Trustee of the Revocalbe Trust 10968 Rte. 98 Freedom, NY 14065



* For Fiscal Year 01/01/2017 to 12/31/2017

* Warrant Date 01/01/2017

Bill No. Sequence No.

000476

Page No.

488 1 of 1

MAKE CHECKS PAYABLE TO:

Freedom Tax Collector 1188 Eagle Street POB 89 Sandusky, NY 14133

716-492-0961 ext 1

TO PAY IN PERSON

Sat 9:00AM - Noon

1188 Eagle St Mon 9:00AM-1PM Wed noon-3PM (Jan only) Thurs 12-3PM (Jan only) & 6-8 Fri 9:00AM-1PM

Glesk Martin M. Lauerman Margaret C. 46 Summit Avenue Buffalo, NY 14214

SWIS S/B/L ADDRESS & LEGAL DESCRIPTION & CK DIGIT

6.004-1-36 044200

Address: Scotch/Blooming Hill Rd

Town of: Freedom

School: Yorkshire/pioneer

NYS Tax & Finance School District Code:

6,200

6,200

100.00

314 - Rural vac<10 Roll Sect. 1

Parcel Acreage:

1.10

Account No.

Bank Code

Estimated State Aid:

CNTY 21,300,484

TOWN 92,000

PROPERTY TAXPAYER'S BILL OF RIGHTS

The Total Assessed Value of this property is:

The Uniform Percentage of Value used to establish assessments in your municipality was:

The assessor estimates the Full Market Value of this property as of July 1, 2015 was:

If you feel your assessment is too high, you have the right to seek a reduction in the future. For further information, please talk to your assessor or go to www.cattco.org/real_property. Please note that the period for filing complaints

on the above assessment has passed.

Exemption	Value	Tax Purpose	Full Value Estimate	Exemption	<u>Value</u>	Tax Purpose	Full Value Estimate

PROPERTY TAXE	E <u>S</u>		% Change From	Taxable Assessed Value or Units	Rates per \$1000	
Taxing Purpose		Total Tax Levy	Prior Year	Tunusci i zisesseu Vuitue or einius	or per Unit	Tax Amount
County Tax - 2017		54,596,538	2.2	6,200.00	12.854959	79.70
Town Tax - 2017		486,474	0.5	6,200.00	4.152014	25.74
Arcade Fire	TOTAL	45,669	-13.8	6,200.00	.542396	3.36
If 65 or over, and this is your primary residence, you may be						
eligible for a Sr. Citizen exemption. You must apply by 3/1.						
For more information, call your assessor at 716/492-0961						

Property description(s): 07 06 03 Blooming Hill Sd Lot 1

PENALTY SCHEDULE	renaity/interest	Amount	<u> 10tai Due</u>
Due By: 01/31/2017	0.00	108.80	108.80
02/28/2017	1.09	108.80	109.89
03/31/2017	2.18	108.80	110.98

TOTAL TAXES DUE

\$108.80

Apply For Third Party Notification By: 12/15/2017

CHECK BOX [] AND RETURN ENTIRE BILL FOR RECEIPT

Bill No. 000476 2017 TOWN & COUNTY TAXES RECEIVER'S STUB 044200 6.004-1-36 Town of: Freedom Pay By: 01/31/2017 **Bank Code** 0.00 108.80 108.80 School: Yorkshire/pioneer 02/28/2017 1.09 108.80 109.89 Property Address: Scotch/Blooming Hill Rd TOTAL TAXES DUE 108.80 110.98 03/31/2017 2.18 \$108.80

Glesk Martin M. Lauerman Margaret C. 46 Summit Avenue Buffalo, NY 14214



* For Fiscal Year 01/01/2017 to 12/31/2017

* Warrant Date 01/01/2017

Bill No. Sequence No.

000477 489

Page No. 1 of 1

MAKE CHECKS PAYABLE TO:

Freedom Tax Collector 1188 Eagle Street POB 89 Sandusky, NY 14133

716-492-0961 ext 1

TO PAY IN PERSON

1188 Eagle St Mon 9:00AM-1PM Wed noon-3PM (Jan only) Thurs 12-3PM (Jan only) & 6-8

Fri 9:00AM-1PM Sat 9:00AM - Noon

Full Value Estimate

Gloss Amanda J Kaiser Daniel P 10239 Pigeon Hill Rd Delevan, NY 14042

SWIS S/B/L ADDRESS & LEGAL DESCRIPTION & CK DIGIT

22.002-1-21 044200

Address: 10239 Pigeon Hill Rd

Town of: Freedom

School: Yorkshire/pioneer

NYS Tax & Finance School District Code:

210 - 1 Family Res Roll Sect. 1 **Parcel Dimensions:** 175.00 X 140.00

Account No.

Bank Code

Estimated State Aid:

Value

CNTY 21,300,484

TOWN 92,000

PROPERTY TAXPAYER'S BILL OF RIGHTS

The Total Assessed Value of this property is:

The Uniform Percentage of Value used to establish assessments in your municipality was:

The assessor estimates the Full Market Value of this property as of July 1, 2015 was:

If you feel your assessment is too high, you have the right to seek a reduction in the future. For further information,

on the above assessment has passed. Value Tax Purpose Exemption

For more information, call your assessor at 716/492-0961

68,500

Tax Purpose

68,500

100.00

please talk to your assessor or go to www.cattco.org/real_property. Please note that the period for filing complaints

Full Value Estimate

PROPERTY TAXE	<u>S</u>		% Change From	Taxable Assessed Value or Units	Rates per \$1000	
Taxing Purpose		Total Tax Levy	Prior Year		or per Unit	Tax Amount
County Tax - 2017		54,596,538	2.2	68,500.00	12.854959	880.56
Town Tax - 2017		486,474	0.5	68,500.00	4.152014	284.41
Delevan Fire	TOTAL	10,000	0.0	68,500.00	.422232	28.92
If 65 or over, and this is your primary residence, you may be						
eligible for a Sr. Citiz	zen exemption.	You must apply by 3/1.				

Property description(s): 18 06 04

PENALTY SCHEDULE	Penaity/Interest	<u>Amount</u>	Total Due
Due By: 01/31/2017	0.00	1,193.89	1,193.89
02/28/2017	11.94	1,193.89	1,205.83
03/31/2017	23.88	1,193.89	1,217.77

TOTAL TAXES DUE

Exemption

\$1,193.89

Apply For Third Party Notification By: 12/15/2017

CHECK BOX [] AND RETURN ENTIRE BILL FOR RECEIPT

Bill No. 000477 2017 TOWN & COUNTY TAXES 044200 RECEIVER'S STUB 22.002-1-21 Freedom Town of: Pay By: 01/31/2017 **Bank Code** 0.00 1.193.89 1.193.89 School: Yorkshire/pioneer 02/28/2017 11.94 1,193.89 1,205.83 Property Address: 10239 Pigeon Hill Rd TOTAL TAXES DUE 03/31/2017 23.88 1,193.89 1,217.77 \$1,193.89

Gloss Amanda J Kaiser Daniel P 10239 Pigeon Hill Rd Delevan, NY 14042



* For Fiscal Year 01/01/2017 to 12/31/2017

* Warrant Date 01/01/2017

Bill No. Sequence No.

000478 490

Page No. 1 of 1

MAKE CHECKS PAYABLE TO:

Freedom Tax Collector 1188 Eagle Street POB 89

716-492-0961 ext 1

Sandusky, NY 14133

TO PAY IN PERSON

1188 Eagle St Mon 9:00AM-1PM Wed noon-3PM (Jan only) Thurs 12-3PM (Jan only) & 6-8

Fri 9:00AM-1PM Sat 9:00AM - Noon

Gominiak Paul 11389 Scotch Rd Freedom, NY 14065 SWIS S/B/L ADDRESS & LEGAL DESCRIPTION & CK DIGIT

14.002-2-2.2 044200 Address: 11389 Scotch Rd

Town of: Freedom

Yorkshire/pioneer School:

NYS Tax & Finance School District Code:

66,900

100.00

270 - Mfg housing Roll Sect. 1

14.65

Account No.

Bank Code

Parcel Acreage:

Estimated State Aid:

CNTY 21,300,484

TOWN 92,000

PROPERTY TAXPAYER'S BILL OF RIGHTS

The Total Assessed Value of this property is:

The Uniform Percentage of Value used to establish assessments in your municipality was: The assessor estimates the Full Market Value of this property as of July 1, 2015 was:

66,900 If you feel your assessment is too high, you have the right to seek a reduction in the future. For further information, please talk to your assessor or go to www.cattco.org/real_property. Please note that the period for filing complaints

on the above assessment has passed.

For more information, call your assessor at 716/492-0961

Value Tax Purpose Full Value Estimate Value Exemption Exemption Tax Purpose Full Value Estimate 2,010 COUNTY/TOWN Vet C/t 2,010

PROPERTY TAXES Taxing Purpose	_	Total Tax Levy	% Change From <u>Prior Year</u>	Taxable Assessed Value or Units	Rates per \$1000 or per Unit	Tax Amount
County Tax - 2017		54,596,538	2.2	64,890.00	12.854959	834.16
Town Tax - 2017		486,474	0.5	64,890.00	4.152014	269.42
Arcade Fire	TOTAL	45,669	-13.8	66,900.00	.542396	36.29
If 65 or over, and this is your primary residence, you may be						
eligible for a Sr. Citizen exemption. You must apply by 3/1.						

Property description(s): 06 06 03

Freedom

Yorkshire/pioneer

11389 Scotch Rd

Inc. Trailer

PENALTY SCHEDULE	Penalty/Interest	<u>Amount</u>	Total Due
Due By: 01/31/2017	0.00	1,139.87	1,139.87
02/28/2017	11.40	1,139.87	1,151.27
03/31/2017	22.80	1,139.87	1,162.67

TOTAL TAXES DUE

\$1,139.87

Apply For Third Party Notification By: 12/15/2017

CHECK BOX [] AND RETURN ENTIRE BILL FOR RECEIPT

2017 TOWN & COUNTY TAXES RECEIVER'S STUB

03/31/2017

Pay By: 01/31/2017 0.00 1.139.87 02/28/2017 11.40 1,139.87

22.80

1.139.87 1,151.27 1,162.67

Bill No. 000478 044200 14.002-2-2.2

Bank Code

TOTAL TAXES DUE \$1,139.87

Gominiak Paul 11389 Scotch Rd Freedom, NY 14065

Town of:

School:

Property Address:



1,139.87

* For Fiscal Year 01/01/2017 to 12/31/2017

* Warrant Date 01/01/2017

Bill No. Sequence No.

000479

Page No.

MAKE CHECKS PAYABLE TO:

Freedom Tax Collector 1188 Eagle Street POB 89 Sandusky, NY 14133

716-492-0961 ext 1

TO PAY IN PERSON

Sat 9:00AM - Noon

1188 Eagle St Mon 9:00AM-1PM Wed noon-3PM (Jan only) Thurs 12-3PM (Jan only) & 6-8 Fri 9:00AM-1PM

Gominiak Paul 11389 Scotch Rd Freedom, NY 14065

SWIS S/B/L ADDRESS & LEGAL DESCRIPTION & CK DIGIT

044200 14.002-2-36 Address: 11219 Scotch Rd Town of: Freedom

Yorkshire/pioneer School:

NYS Tax & Finance School District Code:

45,000

100.00

45,000

270 - Mfg housing Roll Sect. 1

4.80

Parcel Acreage: Account No.

Bank Code

Estimated State Aid:

CNTY 21,300,484

TOWN 92,000

PROPERTY TAXPAYER'S BILL OF RIGHTS

The Total Assessed Value of this property is:

The Uniform Percentage of Value used to establish assessments in your municipality was: The assessor estimates the Full Market Value of this property as of July 1, 2015 was:

If you feel your assessment is too high, you have the right to seek a reduction in the future. For further information, please talk to your assessor or go to www.cattco.org/real_property. Please note that the period for filing complaints on the above assessment has passed.

Value Tax Purpose Full Value Estimate Value Exemption Exemption Tax Purpose Full Value Estimate

PROPERTY TAXES		% Change From	Taxable Assessed Value or Units	Rates per \$1000	
Taxing Purpose	Total Tax Levy	Prior Year		or per Unit	Tax Amount
County Tax - 2017	54,596,538	2.2	45,000.00	12.854959	578.47
Town Tax - 2017	486,474	0.5	45,000.00	4.152014	186.84
Arcade Fire TOTAL	45,669	-13.8	45,000.00	.542396	24.41
If 65 or over, and this is your prima	ry residence, you may be				
eligible for a Sr. Citizen exemption.	. You must apply by 3/1.				
For more information, call your assi	essor at 716/492-0961				

Property (description(s): 05	00 03	Lot 3	r.	1 320.30
PENALT	Y SCHEDULE	Penalty/	nterest	Amount	Total Due
Due By:	01/31/2017		0.00	789.72	789.72
	02/28/2017		7.90	789.72	797.62
	03/31/2017	1	5.79	789.72	805.51

TOTAL TAXES DUE

\$789.72

Apply For Third Party Notification By: 12/15/2017



CHECK BOX [] AND RETURN ENTIRE BILL FOR RECEIPT

Bill No. 000479 2017 TOWN & COUNTY TAXES 044200 RECEIVER'S STUB 14.002-2-36 Town of: Freedom 789.72 Bank Code Pay By: 01/31/2017 0.00 789.72 School: Yorkshire/pioneer 02/28/2017 7.90 789.72 797.62 Property Address: 11219 Scotch Rd TOTAL TAXES DUE 03/31/2017 15.79 789.72 805.51 \$789.72

Gominiak Paul 11389 Scotch Rd Freedom, NY 14065



* For Fiscal Year 01/01/2017 to 12/31/2017

* Warrant Date 01/01/2017

Bill No. Sequence No.

000480 492

Page No.

1 of 1

MAKE CHECKS PAYABLE TO:

Freedom Tax Collector 1188 Eagle Street POB 89 Sandusky, NY 14133

716-492-0961 ext 1

TO PAY IN PERSON

Sat 9:00AM - Noon

1188 Eagle St Mon 9:00AM-1PM Wed noon-3PM (Jan only) Thurs 12-3PM (Jan only) & 6-8 Fri 9:00AM-1PM

Gorny Valerie Gorny Evelyn 11682 North Rd Freedom, NY 14065

SWIS S/B/L ADDRESS & LEGAL DESCRIPTION & CK DIGIT

6.004-1-40.1 044200 Address: 11682 North Rd Town of: Freedom

Yorkshire/pioneer School:

NYS Tax & Finance School District Code:

30,000

210 - 1 Family Res Roll Sect. 1 1.60

Parcel Acreage: Account No.

Bank Code

Estimated State Aid:

CNTY 21,300,484

TOWN 92,000

PROPERTY TAXPAYER'S BILL OF RIGHTS

The Total Assessed Value of this property is:

The Uniform Percentage of Value used to establish assessments in your municipality was: 100.00 The assessor estimates the Full Market Value of this property as of July 1, 2015 was: 30,000

If you feel your assessment is too high, you have the right to seek a reduction in the future. For further information, please talk to your assessor or go to www.cattco.org/real_property. Please note that the period for filing complaints on the above assessment has passed.

Value Tax Purpose Full Value Estimate Value Exemption Exemption Tax Purpose Full Value Estimate

PROPERTY TAXE	<u>ES</u>		% Change From	Taxable Assessed Value or Units	Rates per \$1000	
Taxing Purpose		Total Tax Levy	Prior Year		or per Unit	Tax Amount
County Tax - 2017		54,596,538	2.2	30,000.00	12.854959	385.65
Town Tax - 2017		486,474	0.5	30,000.00	4.152014	124.56
Arcade Fire	TOTAL	45,669	-13.8	30,000.00	.542396	16.27
If 65 or over, and thi	s is your prima	ry residence, you may be				

eligible for a Sr. Citizen exemption. You must apply by 3/1. For more information, call your assessor at 716/492-0961 Taxes from one or more prior levies remain due and owing. For payment information contact the County Treasurers

Office at 716/701-3296 or 716/938-2290.

CONTINUED FAILURE TO PAY ALL OF THE TAXES LEVIED AGAINST THE PROPERTY WILL RESULT IN THE LOSS OF YOUR PROPERTY.

Property description(s): 15 06 03

PENALTY SCHEDULE	Penaity/Interest	Amount	Total Due
Due By: 01/31/2017	0.00	526.48	526.48
02/28/2017	5.26	526.48	531.74
03/31/2017	10.53	526.48	537.01

TOTAL TAXES DUE

\$526,48

** Prior Taxes Due **

Apply For Third Party Notification By: 12/15/2017

CHECK BOX [] AND RETURN ENTIRE BILL FOR RECEIPT

Bill No. 000480 2017 TOWN & COUNTY TAXES 044200 6.004-1-40.1 RECEIVER'S STUB Town of: Freedom Pay By: 01/31/2017 **Bank Code** 0.00 526.48 526.48 School: Yorkshire/pioneer 02/28/2017 5.26 526.48 531.74 Property Address: 11682 North Rd TOTAL TAXES DUE 526.48 03/31/2017 10.53 537.01 \$526.48

Gorny Valerie Gorny Evelyn 11682 North Rd Freedom, NY 14065



* For Fiscal Year 01/01/2017 to 12/31/2017

* Warrant Date 01/01/2017

Bill No. Sequence No.

11.30

000481

Page No.

493 1 of 1

MAKE CHECKS PAYABLE TO:

Freedom Tax Collector 1188 Eagle Street POB 89 Sandusky, NY 14133

716-492-0961 ext 1

TO PAY IN PERSON

1188 Eagle St Mon 9:00AM-1PM Wed noon-3PM (Jan only) Thurs 12-3PM (Jan only) & 6-8

Fri 9:00AM-1PM Sat 9:00AM - Noon

Grace Joseph G Graham Rebecca L 10054 Sandbank Rd Freedom, NY 14065

SWIS S/B/L ADDRESS & LEGAL DESCRIPTION & CK DIGIT

23.001-1-14.1 044200

Address: 10054 Sandbank Rd

Town of: Freedom

School: Yorkshire/pioneer

NYS Tax & Finance School District Code:

210 - 1 Family Res Roll Sect. 1

Parcel Acreage:

Account No.

Bank Code

CNTY 21,300,484 **Estimated State Aid:**

94,800

100.00

94,800

TOWN 92,000

PROPERTY TAXPAYER'S BILL OF RIGHTS

The Total Assessed Value of this property is:

The Uniform Percentage of Value used to establish assessments in your municipality was:

The assessor estimates the Full Market Value of this property as of July 1, 2015 was:

If you feel your assessment is too high, you have the right to seek a reduction in the future. For further information, please talk to your assessor or go to www.cattco.org/real_property. Please note that the period for filing complaints on the above assessment has passed.

Value Tax Purpose Full Value Estimate Value Exemption Exemption Tax Purpose Full Value Estimate

PROPERTY TAXES		% Change From	Taxable Assessed Value or Units	Rates per \$1000	
Taxing Purpose	Total Tax Levy	Prior Year		or per Unit	Tax Amount
County Tax - 2017	54,596,538	2.2	94,800.00	12.854959	1,218.65
Town Tax - 2017	486,474	0.5	94,800.00	4.152014	393.61
Famersville Fire TOTA	L 18,920	-6.8	94,800.00	.922197	87.42
If 65 or over, and this is your	primary residence, you may be				
eligible for a Sr. Citizen exem	ption. You must apply by 3/1.				
For more information, call you	ir assessor at 716/492-0961				

Property description(s): 33 06 03

E <u>Penaity/Interest</u>	Amount	<u> 1 otai Due</u>
0.00	1,699.68	1,699.68
17.00	1,699.68	1,716.68
33.99	1,699.68	1,733.67
	0.00 17.00	0.00 1,699.68 17.00 1,699.68

TOTAL TAXES DUE

\$1,699.68

Apply For Third Party Notification By: 12/15/2017

CHECK BOX [] AND RETURN ENTIRE BILL FOR RECEIPT

Bill No. 000481 2017 TOWN & COUNTY TAXES 044200 23.001-1-14.1 RECEIVER'S STUB Town of: Freedom Pay By: 01/31/2017 **Bank Code** 0.00 1,699,68 1,699.68 School: Yorkshire/pioneer 02/28/2017 17.00 1,699.68 1,716.68 Property Address: 10054 Sandbank Rd TOTAL TAXES DUE 1,699.68 03/31/2017 33.99 1,733.67 \$1,699.68

Grace Joseph G Graham Rebecca L 10054 Sandbank Rd Freedom, NY 14065



* For Fiscal Year 01/01/2017 to 12/31/2017

MAKE CHECKS PAYABLE TO:

* Warrant Date 01/01/2017

Bill No. Sequence No.

Page No.

000482

494 1 of 1

Freedom Tax Collector 1188 Eagle Street POB 89 Sandusky, NY 14133

716-492-0961 ext 1

1188 Eagle St Mon 9:00AM-1PM Wed noon-3PM (Jan only) Thurs 12-3PM (Jan only) & 6-8 Fri 9:00AM-1PM

TO PAY IN PERSON

Sat 9:00AM - Noon

Town of: Freedom School:

044200

Address:

Yorkshire/pioneer

13.004-1-25

NYS Tax & Finance School District Code:

210 - 1 Family Res Roll Sect. 1 Parcel Acreage: 6.89

SWIS S/B/L ADDRESS & LEGAL DESCRIPTION & CK DIGIT

10620 Delevan-Elton Rd

Account No.

Bank Code

CNTY 21,300,484 **Estimated State Aid:**

102,400

100.00

102,400

TOWN 92,000

Granger Lisa L 10620 Delevan-Elton Rd Delevan, NY 14042

Granger David R

PROPERTY TAXPAYER'S BILL OF RIGHTS

The Total Assessed Value of this property is:

The Uniform Percentage of Value used to establish assessments in your municipality was:

The assessor estimates the Full Market Value of this property as of July 1, 2015 was:

If you feel your assessment is too high, you have the right to seek a reduction in the future. For further information, please talk to your assessor or go to www.cattco.org/real_property. Please note that the period for filing complaints

on the above assessment has passed.

For more information, call your assessor at 716/492-0961

Value Tax Purpose Full Value Estimate Value Exemption Exemption Tax Purpose Full Value Estimate

PROPERTY TAXES	<u>S</u>		% Change From	Taxable Assessed Value or Units	Rates per \$1000	
Taxing Purpose		Total Tax Levy	Prior Year		or per Unit	Tax Amount
County Tax - 2017		54,596,538	2.2	102,400.00	12.854959	1,316.35
Town Tax - 2017		486,474	0.5	102,400.00	4.152014	425.17
Delevan Fire	TOTAL	10,000	0.0	102,400.00	.422232	43.24
If 65 or over, and this is your primary residence, you may be						
eligible for a Sr. Citiz	en exemption.	You must apply by 3/1.				

Property description(s): 27 06 04

PENALTY SCHEDULE	Penaity/Interest	<u>Amount</u>	Total Due
Due By: 01/31/2017	0.00	1,784.76	1,784.76
02/28/2017	17.85	1,784.76	1,802.61
03/31/2017	35.70	1,784.76	1,820.46

TOTAL TAXES DUE

\$1,784.76

Apply For Third Party Notification By: 12/15/2017

Yorkshire/pioneer

10620 Delevan-Elton Rd

1,820.46

CHECK BOX [] AND RETURN ENTIRE BILL FOR RECEIPT

2017 TOWN & COUNTY TAXES RECEIVER'S STUB Town of: Freedom

Pay By: 01/31/2017 0.00 1.784.76 1.784.76 02/28/2017 17.85 1,784.76 1,802.61

35.70

03/31/2017

Granger David R Granger Lisa L 10620 Delevan-Elton Rd Delevan, NY 14042

School:

Property Address:

1,784.76

044200

Bill No.

000482 13.004-1-25

Bank Code

TOTAL TAXES DUE

\$1,784.76

* For Fiscal Year 01/01/2017 to 12/31/2017

* Warrant Date 01/01/2017

Bill No. Sequence No. Page No.

000483 495

1 of 1

MAKE CHECKS PAYABLE TO:

Freedom Tax Collector 1188 Eagle Street POB 89 Sandusky, NY 14133

716-492-0961 ext 1

TO PAY IN PERSON

1188 Eagle St Mon 9:00AM-1PM Wed noon-3PM (Jan only) Thurs 12-3PM (Jan only) & 6-8

Fri 9:00AM-1PM Sat 9:00AM - Noon

GRATTON SCOTT J. 10507 Galen Hill Rd Freedom, NY 14065

SWIS S/B/L ADDRESS & LEGAL DESCRIPTION & CK DIGIT

14.003-1-15 044200

Address: 10507 Galen Hill Rd

Town of: Freedom

School: Yorkshire/pioneer

NYS Tax & Finance School District Code:

66,000

100.00

210 - 1 Family Res Roll Sect. 1

Parcel Dimensions: 231.00 X 140.00

Account No.

Bank Code

Estimated State Aid:

CNTY 21,300,484

TOWN 92,000

PROPERTY TAXPAYER'S BILL OF RIGHTS

The Total Assessed Value of this property is:

The Uniform Percentage of Value used to establish assessments in your municipality was: The assessor estimates the Full Market Value of this property as of July 1, 2015 was:

66,000 If you feel your assessment is too high, you have the right to seek a reduction in the future. For further information, please talk to your assessor or go to www.cattco.org/real_property. Please note that the period for filing complaints

on the above assessment has passed.

For more information, call your assessor at 716/492-0961

Value Tax Purpose Full Value Estimate Value Exemption Exemption Tax Purpose Full Value Estimate 16,500 CO/TOWN/SCH Vetcom Cts 16,500

PROPERTY TAXES Taxing Purpose	<u>S</u>	Total Tax Levy	% Change From <u>Prior Year</u>	Taxable Assessed Value or Units	Rates per \$1000 or per Unit	Tax Amount
County Tax - 2017		54,596,538	2.2	49,500.00	12.854959	636.32
Town Tax - 2017		486,474	0.5	49,500.00	4.152014	205.52
Famersville Fire	TOTAL	18,920	-6.8	66,000.00	.922197	60.87
If 65 or over, and this is your primary residence, you may be						
eligible for a Sr. Citiz	en exemption	. You must apply by 3/1.				

Property description(s): 27 06 03

PENALTY SCHEDULE	renaity/interest	Amount	<u> 1 otai Due</u>
Due By: 01/31/2017	0.00	902.71	902.71
02/28/2017	9.03	902.71	911.74
03/31/2017	18.05	902.71	920.76

TOTAL TAXES DUE

\$902.71

Apply For Third Party Notification By: 12/15/2017

CHECK BOX [] AND RETURN ENTIRE BILL FOR RECEIPT

Bill No. 000483 2017 TOWN & COUNTY TAXES 044200 14.003-1-15 RECEIVER'S STUB Freedom Town of: Pay By: 01/31/2017 Bank Code 0.00 902.71 902.71 School: Yorkshire/pioneer 02/28/2017 9.03 902.71 911.74 Property Address: 10507 Galen Hill Rd TOTAL TAXES DUE 03/31/2017 18.05 902.71 920.76 \$902.71

GRATTON SCOTT J. 10507 Galen Hill Rd Freedom, NY 14065



* For Fiscal Year 01/01/2017 to 12/31/2017

* Warrant Date 01/01/2017

Bill No. Sequence No.

000484 496

Page No. 1 of 1

MAKE CHECKS PAYABLE TO:

Freedom Tax Collector 1188 Eagle Street POB 89 Sandusky, NY 14133

716-492-0961 ext 1

TO PAY IN PERSON

Sat 9:00AM - Noon

1188 Eagle St Mon 9:00AM-1PM Wed noon-3PM (Jan only) Thurs 12-3PM (Jan only) & 6-8 Fri 9:00AM-1PM

Green Edwin 1496 Cheney Rd Freedom, NY 14065

SWIS S/B/L ADDRESS & LEGAL DESCRIPTION & CK DIGIT

14.005-1-6 044200 Address: 1496 Cheney Rd Town of: Freedom

School: Yorkshire/pioneer

NYS Tax & Finance School District Code:

106,000

100.00

106,000

210 - 1 Family Res Roll Sect. 1

Parcel Acreage: 1.72 Account No. 0037 **Bank Code** 017

Estimated State Aid:

CNTY 21,300,484

TOWN 92,000

PROPERTY TAXPAYER'S BILL OF RIGHTS

The Total Assessed Value of this property is:

For more information, call your assessor at 716/492-0961

The Uniform Percentage of Value used to establish assessments in your municipality was: The assessor estimates the Full Market Value of this property as of July 1, 2015 was:

If you feel your assessment is too high, you have the right to seek a reduction in the future. For further information, please talk to your assessor or go to www.cattco.org/real_property. Please note that the period for filing complaints on the above assessment has passed.

Value Tax Purpose Full Value Estimate Value Exemption Exemption Tax Purpose Full Value Estimate

PROPERTY TAX Taxing Purpose	<u>ES</u>	Total Tax Levy	% Change From <u>Prior Year</u>	Taxable Assessed Value or Units	Rates per \$1000 or per Unit	Tax Amount
County Tax - 2017		54,596,538	2.2	106,000.00	12.854959	1,362.63
Town Tax - 2017		486,474	0.5	106,000.00	4.152014	440.11
Arcade Fire	TOTAL	45,669	-13.8	106,000.00	.542396	57.49
If 65 or over, and the	nis is your prima	ry residence, you may be				
eligible for a Sr. Citizen exemption. You must apply by 3/1.						

Property description(s): 38 06 03

Penalty/Interest	<u>Amount</u>	Total Due
0.00	1,860.23	1,860.23
18.60	1,860.23	1,878.83
37.20	1,860.23	1,897.43
	0.00 18.60	18.60 1,860.23

TOTAL TAXES DUE

\$1,860.23

Apply For Third Party Notification By: 12/15/2017

CHECK BOX [] AND RETURN ENTIRE BILL FOR RECEIPT

Bill No. 000484 2017 TOWN & COUNTY TAXES 044200 RECEIVER'S STUB 14.005-1-6 Town of: Freedom Pay By: 01/31/2017 Bank Code 017 0.00 1.860.23 1.860.23 School: Yorkshire/pioneer 02/28/2017 18.60 1,860.23 1,878.83 Property Address: 1496 Cheney Rd TOTAL TAXES DUE 03/31/2017 37.20 1,860.23 1,897.43 \$1,860.23

Green Edwin 1496 Cheney Rd Freedom, NY 14065



* For Fiscal Year 01/01/2017 to 12/31/2017

* Warrant Date 01/01/2017

Bill No. Sequence No.

000485 497

Page No. 1 of 1

MAKE CHECKS PAYABLE TO:

Freedom Tax Collector 1188 Eagle Street POB 89 Sandusky, NY 14133

716-492-0961 ext 1

TO PAY IN PERSON

1188 Eagle St Mon 9:00AM-1PM Wed noon-3PM (Jan only) Thurs 12-3PM (Jan only) & 6-8

Fri 9:00AM-1PM Sat 9:00AM - Noon

Green Jefferv Green Wendy PO Box 13 Freedom, NY 14065

SWIS S/B/L ADDRESS & LEGAL DESCRIPTION & CK DIGIT

14.002-2-2.5 044200 Address: 11354 Scotch Rd

Town of: Freedom

School: Yorkshire/pioneer

NYS Tax & Finance School District Code:

306,000

100.00

306,000

210 - 1 Family Res Roll Sect. 1 7.60

Parcel Acreage: Account No.

Bank Code

Estimated State Aid:

CNTY 21,300,484

TOWN 92,000

PROPERTY TAXPAYER'S BILL OF RIGHTS

The Total Assessed Value of this property is:

The Uniform Percentage of Value used to establish assessments in your municipality was: The assessor estimates the Full Market Value of this property as of July 1, 2015 was:

If you feel your assessment is too high, you have the right to seek a reduction in the future. For further information, please talk to your assessor or go to www.cattco.org/real_property. Please note that the period for filing complaints

on the above assessment has passed.

For more information, call your assessor at 716/492-0961

Value Tax Purpose Full Value Estimate Value Exemption Exemption Tax Purpose Full Value Estimate

PROPERTY TAXES <u>Taxing Purpose</u>	<u>Te</u>	otal Tax Levy	% Change From <u>Prior Year</u>	Taxable Assessed Value or Units	Rates per \$1000 or per Unit	Tax Amount
County Tax - 2017		54,596,538	2.2	306,000.00	12.854959	3,933.62
Town Tax - 2017		486,474	0.5	306,000.00	4.152014	1,270.52
School Relevy						4,109.88
Arcade Fire	TOTAL	45,669	-13.8	306,000.00	.542396	165.97
If 65 or over, and this is your primary residence, you may be						
eligible for a Sr. Citizen exemption. You must apply by 3/1.						

Property description(s): 6 6 3

PENALTY SCHEDULE	renaity/interest	Amount	1 otai Due
Due By: 01/31/2017	0.00	9,479.99	9,479.99
02/28/2017	94.80	9,479.99	9,574.79
03/31/2017	189.60	9,479.99	9,669.59

TOTAL TAXES DUE

189.60

\$9,479.99

Apply For Third Party Notification By: 12/15/2017

9,669.59

CHECK BOX [] AND RETURN ENTIRE BILL FOR RECEIPT

Bill No. 2017 TOWN & COUNTY TAXES 044200 14.002-2-2.5 RECEIVER'S STUB Town of: Freedom Pay By: 01/31/2017 **Bank Code** 0.00 9,479,99 9,479,99 School: Yorkshire/pioneer 02/28/2017 94.80 9,479.99 9,574.79 Property Address: 11354 Scotch Rd

03/31/2017

Green Jeffery Green Wendy PO Box 13

9,479.99

TOTAL TAXES DUE \$9,479.99

000485

Freedom, NY 14065

* For Fiscal Year 01/01/2017 to 12/31/2017

MAKE CHECKS PAYABLE TO:

Freedom Tax Collector

Sandusky, NY 14133

716-492-0961 ext 1

1188 Eagle Street POB 89

* Warrant Date 01/01/2017

Bill No. Sequence No.

000486

Page No.

498 1 of 1

SWIS S/B/L ADDRESS & LEGAL DESCRIPTION & CK DIGIT TO PAY IN PERSON

1188 Eagle St Mon 9:00AM-1PM Wed noon-3PM (Jan only)

Thurs 12-3PM (Jan only) & 6-8

Fri 9:00AM-1PM Sat 9:00AM - Noon

Green Shirley

PROPERTY TAXPAYER'S BILL OF RIGHTS

Green Marie 1454 Pratt Rd Freedom, NY 14065 Address: 1454 Pratt Rd Town of: Freedom

044200

Yorkshire/pioneer School:

14.005-2-8

NYS Tax & Finance School District Code:

60,900

210 - 1 Family Res Roll Sect. 1 **Parcel Dimensions:** 99.00 X 118.00

Account No.

Bank Code

CNTY 21,300,484 **Estimated State Aid:**

TOWN 92,000

The Total Assessed Value of this property is: The Uniform Percentage of Value used to establish assessments in your municipality was:

100.00 The assessor estimates the Full Market Value of this property as of July 1, 2015 was: 60,900

If you feel your assessment is too high, you have the right to seek a reduction in the future. For further information, please talk to your assessor or go to www.cattco.org/real_property. Please note that the period for filing complaints on the above assessment has passed.

Value Tax Purpose Full Value Estimate Value Exemption Exemption Tax Purpose Full Value Estimate

PROPERTY TAX Taxing Purpose		Total Tax Levy	% Change From <u>Prior Year</u>	Taxable Assessed Value or Units	Rates per \$1000 or per Unit	Tax Amount
County Tax - 2017	7	54,596,538	2.2	60,900.00	12.854959	782.87
Town Tax - 2017		486,474	0.5	60,900.00	4.152014	252.86
Arcade Fire	TOTAL	45,669	-13.8	60,900.00	.542396	33.03
Light	TOTAL	2,500	0.0	60,900.00	.249813	15.21
If 65 or over, and t	this is your prima	ry residence, you may be				

eligible for a Sr. Citizen exemption. You must apply by 3/1. For more information, call your assessor at 716/492-0961 Taxes from one or more prior levies remain due and owing. For payment information contact the County Treasurers

Office at 716/701-3296 or 716/938-2290.

CONTINUED FAILURE TO PAY ALL OF THE TAXES LEVIED AGAINST THE

PROPERTY WILL RESULT IN THE LOSS OF YOUR PROPERTY.

Property description(s): 38 06 03

PENALTY SCHEDULE	Penalty/Interest	Amount	Total Due	TOTAL TAXEC DIE	φ 1 Λ0
Due By: 01/31/2017	0.00	1,083.97	1,083.97	TOTAL TAXES DUE	\$1,08
02/28/2017	10.84	1,083.97	1,094.81		
03/31/2017	21.68	1,083.97	1,105.65		

83.97

Apply For Third Party Notification By: 12/15/2017

CHECK BOX [] AND RETURN ENTIRE BILL FOR RECEIPT

Bill No. 000486 2017 TOWN & COUNTY TAXES RECEIVER'S STUB 044200 14.005-2-8 Town of: Freedom Pay By: 01/31/2017 **Bank Code** 0.00 1.083.97 1.083.97 School: Yorkshire/pioneer 02/28/2017 10.84 1,083.97 1,094.81 Property Address: 1454 Pratt Rd TOTAL TAXES DUE 03/31/2017 21.68 1,083.97 1,105.65 \$1,083,97 ** Prior Taxes Due **

Green Shirley Green Marie 1454 Pratt Rd Freedom, NY 14065



* For Fiscal Year 01/01/2017 to 12/31/2017

* Warrant Date 01/01/2017

Bill No. Sequence No.

6.20

Page No.

000487

499 1 of 1

MAKE CHECKS PAYABLE TO:

Freedom Tax Collector 1188 Eagle Street POB 89 Sandusky, NY 14133

716-492-0961 ext 1

TO PAY IN PERSON

Sat 9:00AM - Noon

1188 Eagle St Mon 9:00AM-1PM Wed noon-3PM (Jan only) Thurs 12-3PM (Jan only) & 6-8 Fri 9:00AM-1PM

Green Wendy Green Jeffery PO Box 13 Freedom, NY 14065

SWIS S/B/L ADDRESS & LEGAL DESCRIPTION & CK DIGIT

14.002-2-2.6 044200 Address: Scotch Rd Town of: Freedom

Yorkshire/pioneer School:

NYS Tax & Finance School District Code:

9,900

9,900

100.00

314 - Rural vac<10 Roll Sect. 1

Parcel Acreage: Account No.

Estimated State Aid:

Bank Code

CNTY 21,300,484

TOWN 92,000

PROPERTY TAXPAYER'S BILL OF RIGHTS

The Total Assessed Value of this property is:

For more information, call your assessor at 716/492-0961

The Uniform Percentage of Value used to establish assessments in your municipality was: The assessor estimates the Full Market Value of this property as of July 1, 2015 was:

If you feel your assessment is too high, you have the right to seek a reduction in the future. For further information, please talk to your assessor or go to www.cattco.org/real_property. Please note that the period for filing complaints on the above assessment has passed.

Value Tax Purpose Full Value Estimate Value Exemption Exemption Tax Purpose Full Value Estimate

PROPERTY TAXES <u>Taxing Purpose</u>	<u>, </u>	<u> Fotal Tax Levy</u>	% Change From <u>Prior Year</u>	Taxable Assessed Value or Units	Rates per \$1000 or per Unit	Tax Amount
County Tax - 2017		54,596,538	2.2	9,900.00	12.854959	127.26
Town Tax - 2017		486,474	0.5	9,900.00	4.152014	41.10
School Relevy						147.15
Arcade Fire	TOTAL	45,669	-13.8	9,900.00	.542396	5.37
If 65 or over, and this is your primary residence, you may be						
eligible for a Sr. Citizen exemption. You must apply by 3/1.						

PENALTY SCHEDULE	Penalty/Interest	Amount	Total Due	TOTAL TAXES DUE	\$320.88
Due By: 01/31/2017	0.00	320.88	320.88	IOIAL IAXES DUE	\$340.00
02/28/2017	3.21	320.88	324.09		
03/31/2017	6.42	320.88	327 30		

Apply For Third Party Notification By: 12/15/2017

CHECK BOX [] AND RETURN ENTIRE BILL FOR RECEIPT

Bill No. 000487 2017 TOWN & COUNTY TAXES 044200 14.002-2-2.6 RECEIVER'S STUB Town of: Freedom Pay By: 01/31/2017 **Bank Code** 0.00 320.88 320.88 School: Yorkshire/pioneer 02/28/2017 3.21 320.88 324.09 Property Address: TOTAL TAXES DUE Scotch Rd 03/31/2017 320.88 327.30 6.42 \$320.88

Green Wendy Green Jeffery PO Box 13 Freedom, NY 14065



* For Fiscal Year 01/01/2017 to 12/31/2017

* Warrant Date 01/01/2017

Bill No. Sequence No.

000488 500

Page No. 1 of 1

MAKE CHECKS PAYABLE TO:

Freedom Tax Collector 1188 Eagle Street POB 89 Sandusky, NY 14133

716-492-0961 ext 1

TO PAY IN PERSON

1188 Eagle St Mon 9:00AM-1PM Wed noon-3PM (Jan only) Thurs 12-3PM (Jan only) & 6-8

Fri 9:00AM-1PM Sat 9:00AM - Noon

Griffith Pamela 1890 Edmunds Rd Freedom, NY 14065

SWIS S/B/L ADDRESS & LEGAL DESCRIPTION & CK DIGIT

13.004-1-6.7 044200

Address: 1890 Edmunds Rd

Town of: Freedom

School: Yorkshire/pioneer

NYS Tax & Finance School District Code:

78,900

100.00

78,900

210 - 1 Family Res Roll Sect. 1

Parcel Acreage:

9.60

Account No.

Bank Code

Estimated State Aid:

CNTY 21,300,484

TOWN 92,000

PROPERTY TAXPAYER'S BILL OF RIGHTS

The Total Assessed Value of this property is:

The Uniform Percentage of Value used to establish assessments in your municipality was:

The assessor estimates the Full Market Value of this property as of July 1, 2015 was:

If you feel your assessment is too high, you have the right to seek a reduction in the future. For further information, please talk to your assessor or go to www.cattco.org/real_property. Please note that the period for filing complaints on the above assessment has passed.

Value Tax Purpose Full Value Estimate Value Exemption Exemption Tax Purpose Full Value Estimate

PROPERTY TAXE	E <u>S</u>		% Change From	Taxable Assessed Value or Units	Rates per \$1000	
Taxing Purpose		Total Tax Levy	Prior Year	Tunusci i zispesseu Vuitue or einius	or per Unit	Tax Amount
County Tax - 2017		54,596,538	2.2	78,900.00	12.854959	1,014.26
Town Tax - 2017		486,474	0.5	78,900.00	4.152014	327.59
Arcade Fire	TOTAL	45,669	-13.8	78,900.00	.542396	42.80
If 65 or over, and this is your primary residence, you may be						
eligible for a Sr. Citizen exemption. You must apply by 3/1.						
For more information, call your assessor at 716/492-0961						

Property description(s): 12/13 06 04

PENALTY SCHEL	OULE <u>Penalty/Interest</u>	<u>Amount</u>	Total Due
Due By: 01/31/2017	0.00	1,384.65	1,384.65
02/28/2017	13.85	1,384.65	1,398.50
03/31/2017	27.69	1,384.65	1,412.34

TOTAL TAXES DUE

\$1,384.65

Apply For Third Party Notification By: 12/15/2017

CHECK BOX [] AND RETURN ENTIRE BILL FOR RECEIPT

Bill No. 000488 2017 TOWN & COUNTY TAXES 044200 13.004-1-6.7 RECEIVER'S STUB Town of: Freedom Pay By: 01/31/2017 **Bank Code** 0.00 1.384.65 1.384.65 School: Yorkshire/pioneer 02/28/2017 13.85 1,384.65 1,398.50 Property Address: 1890 Edmunds Rd TOTAL TAXES DUE 03/31/2017 27.69 1,384.65 1,412.34 \$1,384.65

Griffith Pamela 1890 Edmunds Rd Freedom, NY 14065



* For Fiscal Year 01/01/2017 to 12/31/2017

* Warrant Date 01/01/2017

Bill No. Sequence No.

000489 501

Page No. 1 of 1

MAKE CHECKS PAYABLE TO:

Freedom Tax Collector 1188 Eagle Street POB 89 Sandusky, NY 14133

716-492-0961 ext 1

TO PAY IN PERSON

Sat 9:00AM - Noon

1188 Eagle St Mon 9:00AM-1PM Wed noon-3PM (Jan only) Thurs 12-3PM (Jan only) & 6-8 Fri 9:00AM-1PM

Groff Frederick C Groff Delnora 889 Eagle St Arcade, NY 14009

SWIS S/B/L ADDRESS & LEGAL DESCRIPTION & CK DIGIT

6.004-1-49.3 044200 Address: 889 Eagle St Town of: Freedom

School: Yorkshire/pioneer

NYS Tax & Finance School District Code:

79,100

100.00

79,100

210 - 1 Family Res Roll Sect. 1 **Parcel Dimensions:** 126.80 X 263.00

Account No.

Bank Code

Estimated State Aid:

CNTY 21,300,484

TOWN 92,000

PROPERTY TAXPAYER'S BILL OF RIGHTS

The Total Assessed Value of this property is:

The Uniform Percentage of Value used to establish assessments in your municipality was: The assessor estimates the Full Market Value of this property as of July 1, 2015 was:

If you feel your assessment is too high, you have the right to seek a reduction in the future. For further information, please talk to your assessor or go to www.cattco.org/real_property. Please note that the period for filing complaints on the above assessment has passed.

Value Tax Purpose Full Value Estimate Value Exemption Exemption Tax Purpose Full Value Estimate

PROPERTY TAXE	<u> </u>		% Change From	Taxable Assessed Value or Units	Rates per \$1000	
Taxing Purpose		Total Tax Levy	Prior Year		or per Unit	Tax Amount
County Tax - 2017		54,596,538	2.2	79,100.00	12.854959	1,016.83
Town Tax - 2017		486,474	0.5	79,100.00	4.152014	328.42
Arcade Fire	TOTAL	45,669	-13.8	79,100.00	.542396	42.90
If 65 or over, and thi	If 65 or over, and this is your primary residence, you may be					
eligible for a Sr. Citizen exemption. You must apply by 3/1.						
For more information, call your assessor at 716/492-0961						

Property description(s): 23 06 03 Life Use

Penalty/Interest	<u>Amount</u>	Total Due
0.00	1,388.15	1,388.15
13.88	1,388.15	1,402.03
27.76	1,388.15	1,415.91
	0.00 13.88	0.00 1,388.15 13.88 1,388.15

TOTAL TAXES DUE

\$1,388.15

Apply For Third Party Notification By: 12/15/2017

CHECK BOX [] AND RETURN ENTIRE BILL FOR RECEIPT

Bill No. 000489 2017 TOWN & COUNTY TAXES 044200 6.004-1-49.3 RECEIVER'S STUB Freedom Town of: Pay By: 01/31/2017 **Bank Code** 0.00 1.388.15 1.388.15 School: Yorkshire/pioneer 02/28/2017 13.88 1,388.15 1,402.03 Property Address: TOTAL TAXES DUE 889 Eagle St 03/31/2017 27.76 1,388.15 1,415.91 \$1,388.15

Groff Frederick C Groff Delnora 889 Eagle St Arcade, NY 14009



* For Fiscal Year 01/01/2017 to 12/31/2017

* Warrant Date 01/01/2017

Bill No. Sequence No.

000490

502

Page No. 1 of 1

MAKE CHECKS PAYABLE TO:

Freedom Tax Collector 1188 Eagle Street POB 89 Sandusky, NY 14133

716-492-0961 ext 1

TO PAY IN PERSON

1188 Eagle St Mon 9:00AM-1PM Wed noon-3PM (Jan only) Thurs 12-3PM (Jan only) & 6-8 Fri 9:00AM-1PM

GROFF JAMES PAUL PO Box 326 Yorkshire, NY 14173

Sat 9:00AM - Noon

SWIS S/B/L ADDRESS & LEGAL DESCRIPTION & CK DIGIT

6.003-5-7.4 044200 Address: 905 Eagle St Town of: Freedom

School: Yorkshire/pioneer

NYS Tax & Finance School District Code:

322 - Rural vac>10 Roll Sect. 1 Parcel Acreage: 11.25

Account No. 1540

Bank Code

CNTY 21,300,484 **Estimated State Aid:**

22,700

TOWN 92,000

PROPERTY TAXPAYER'S BILL OF RIGHTS

The Total Assessed Value of this property is:

For more information, call your assessor at 716/492-0961

The Uniform Percentage of Value used to establish assessments in your municipality was: 100.00 The assessor estimates the Full Market Value of this property as of July 1, 2015 was: 22,700

If you feel your assessment is too high, you have the right to seek a reduction in the future. For further information, please talk to your assessor or go to www.cattco.org/real_property. Please note that the period for filing complaints on the above assessment has passed.

Value Tax Purpose Full Value Estimate Value Exemption Exemption Tax Purpose Full Value Estimate

PROPERTY TAX Taxing Purpose	<u>KES</u>	Total Tax Levy	% Change From <u>Prior Year</u>	Taxable Assessed Value or Units	Rates per \$1000 or per Unit	Tax Amount	
County Tax - 2017	,	54,596,538	2.2	22,700.00	12.854959	291.81	
Town Tax - 2017		486,474	0.5	22,700.00	4.152014	94.25	
School Relevy						337.39	
Arcade Fire	TOTAL	45,669	-13.8	22,700.00	.542396	12.31	
If 65 or over, and this is your primary residence, you may be							
eligible for a Sr. C	eligible for a Sr. Citizen exemption. You must apply by 3/1.						

Property description(s): 31 06 03

Penalty/Interest	<u>Amount</u>	<u> 1 otai Due</u>
0.00	735.76	735.76
7.36	735.76	743.12
14.72	735.76	750.48
	0.00 7.36	0.00 735.76 7.36 735.76

TOTAL TAXES DUE

\$735.76

Apply For Third Party Notification By: 12/15/2017

CHECK BOX [] AND RETURN ENTIRE BILL FOR RECEIPT

Bill No. 2017 TOWN & COUNTY TAXES 000490 044200 RECEIVER'S STUB 6.003-5-7.4 Freedom Town of: Pay By: 01/31/2017 Bank Code 0.00 735.76 735.76 School: Yorkshire/pioneer 02/28/2017 7.36 735.76 743.12 Property Address: TOTAL TAXES DUE 905 Eagle St 03/31/2017 14.72 735.76 750.48 \$735.76

GROFF JAMES PAUL PO Box 326 Yorkshire, NY 14173



* For Fiscal Year 01/01/2017 to 12/31/2017

* Warrant Date 01/01/2017

Bill No. Sequence No.

000491 503

Page No. 1 of 1

MAKE CHECKS PAYABLE TO:

Freedom Tax Collector 1188 Eagle Street POB 89 Sandusky, NY 14133

716-492-0961 ext 1

TO PAY IN PERSON

1188 Eagle St Mon 9:00AM-1PM Wed noon-3PM (Jan only) Thurs 12-3PM (Jan only) & 6-8 Fri 9:00AM-1PM

Sat 9:00AM - Noon

Gross Donald D Gross Lynn Y 1316 Cross Rd Freedom, NY 14065

SWIS S/B/L ADDRESS & LEGAL DESCRIPTION & CK DIGIT

14.003-1-17.2 044200 Address: 1316 Cross Rd Town of: Freedom

Yorkshire/pioneer School:

NYS Tax & Finance School District Code:

165,900

100.00

165,900

210 - 1 Family Res Roll Sect. 1 Parcel Acreage: 9.30

Account No.

Bank Code

Estimated State Aid:

CNTY 21,300,484

TOWN 92,000

PROPERTY TAXPAYER'S BILL OF RIGHTS

The Total Assessed Value of this property is:

The Uniform Percentage of Value used to establish assessments in your municipality was: The assessor estimates the Full Market Value of this property as of July 1, 2015 was:

If you feel your assessment is too high, you have the right to seek a reduction in the future. For further information, please talk to your assessor or go to www.cattco.org/real_property. Please note that the period for filing complaints on the above assessment has passed.

Value Tax Purpose Full Value Estimate Value Exemption Exemption Tax Purpose Full Value Estimate

PROPERTY TAXES	<u>S</u>		% Change From	Taxable Assessed Value or Units	Rates per \$1000	
Taxing Purpose		Total Tax Levy	Prior Year		or per Unit	Tax Amount
County Tax - 2017		54,596,538	2.2	165,900.00	12.854959	2,132.64
Town Tax - 2017		486,474	0.5	165,900.00	4.152014	688.82
Famersville Fire	TOTAL	18,920	-6.8	165,900.00	.922197	152.99
If 65 or over, and this is your primary residence, you may be						
eligible for a Sr. Citizen exemption. You must apply by 3/1.						
For more information, call your assessor at 716/492-0961						

Property description(s): 35 06 03

PENALTY SCHEDUL	E <u>Penaity/Interest</u>	<u>Amount</u>	Total Due
Due By: 01/31/2017	0.00	2,974.45	2,974.45
02/28/2017	29.74	2,974.45	3,004.19
03/31/2017	59.49	2,974.45	3,033.94

TOTAL TAXES DUE

\$2,974.45

Apply For Third Party Notification By: 12/15/2017

CHECK BOX [] AND RETURN ENTIRE BILL FOR RECEIPT

Bill No. 000491 2017 TOWN & COUNTY TAXES 044200 14.003-1-17.2 RECEIVER'S STUB Town of: Freedom Pay By: 01/31/2017 **Bank Code** 0.00 2,974.45 2,974,45 School: Yorkshire/pioneer 02/28/2017 29.74 2,974.45 3,004.19 Property Address: 1316 Cross Rd TOTAL TAXES DUE 03/31/2017 59.49 2,974.45 3,033.94 \$2,974.45

Gross Donald D Gross Lynn Y 1316 Cross Rd Freedom, NY 14065



* For Fiscal Year 01/01/2017 to 12/31/2017

Bill No. Sequence No.

000492 504

Page No.

1 of 1

MAKE CHECKS PAYABLE TO:

* Warrant Date 01/01/2017

Freedom Tax Collector 1188 Eagle Street POB 89 Sandusky, NY 14133

716-492-0961 ext 1

TO PAY IN PERSON

1188 Eagle St Mon 9:00AM-1PM Wed noon-3PM (Jan only) Thurs 12-3PM (Jan only) & 6-8

Fri 9:00AM-1PM Sat 9:00AM - Noon

Grubb James R Grubb Janice H 37 Northwood Dr Depew, NY 14043 SWIS S/B/L ADDRESS & LEGAL DESCRIPTION & CK DIGIT

6.003-4-24 044200 Address: Fawn Ln Town of: Freedom

Yorkshire/pioneer School:

NYS Tax & Finance School District Code:

8,100

8,100

100.00

314 - Rural vac<10 Roll Sect. 1 Parcel Acreage:

Account No.

Bank Code

CNTY 21,300,484 **Estimated State Aid:**

2.25

TOWN 92,000

PROPERTY TAXPAYER'S BILL OF RIGHTS

The Total Assessed Value of this property is:

The Uniform Percentage of Value used to establish assessments in your municipality was:

The assessor estimates the Full Market Value of this property as of July 1, 2015 was:

If you feel your assessment is too high, you have the right to seek a reduction in the future. For further information, please talk to your assessor or go to www.cattco.org/real_property. Please note that the period for filing complaints

on the above assessment has passed.

Value Tax Purpose Full Value Estimate Value Exemption Exemption Tax Purpose Full Value Estimate

PROPERTY TAX Taxing Purpose	<u>ES</u>	Total Tax Levy	% Change From <u>Prior Year</u>	Taxable Assessed Value or Units	Rates per \$1000 or per Unit	Tax Amount
County Tax - 2017		54,596,538	2.2	8,100.00	12.854959	104.13
Town Tax - 2017		486,474	0.5	8,100.00	4.152014	33.63
Arcade Fire	TOTAL	45,669	-13.8	8,100.00	.542396	4.39
If 65 or over, and th	is is your prima	ry residence, you may be				
eligible for a Sr. Citizen exemption. You must apply by 3/1.						
For more information	on, call your ass	essor at 716/492-0961				

Property description(s): 32 06 03 Roger Abell Sd Lot 16

PENALTY SCHEDULE	Penaity/Interest	Amount	Total Due
Due By: 01/31/2017	0.00	142.15	142.15
02/28/2017	1.42	142.15	143.57
03/31/2017	2.84	142.15	144.99

TOTAL TAXES DUE

\$142.15

Apply For Third Party Notification By: 12/15/2017

CHECK BOX [] AND RETURN ENTIRE BILL FOR RECEIPT

Bill No. 000492 2017 TOWN & COUNTY TAXES 044200 RECEIVER'S STUB 6.003-4-24 Town of: Freedom Pay By: 01/31/2017 **Bank Code** 0.00 142.15 142.15 School: Yorkshire/pioneer 02/28/2017 1.42 142.15 143.57 Property Address: TOTAL TAXES DUE Fawn Ln 03/31/2017 142.15 144.99 2.84 \$142.15

Grubb James R Grubb Janice H 37 Northwood Dr Depew, NY 14043



* For Fiscal Year 01/01/2017 to 12/31/2017

* Warrant Date 01/01/2017

Bill No. Sequence No.

4.85

Page No.

000493 505

1 of 1

MAKE CHECKS PAYABLE TO:

Freedom Tax Collector 1188 Eagle Street POB 89 Sandusky, NY 14133

716-492-0961 ext 1

Exemption

TO PAY IN PERSON

1188 Eagle St Mon 9:00AM-1PM Wed noon-3PM (Jan only) Thurs 12-3PM (Jan only) & 6-8 Fri 9:00AM-1PM

Sat 9:00AM - Noon

Guenther Robert Guenther Roberta J 11713 Sparks Rd Freedom, NY 14065 SWIS S/B/L ADDRESS & LEGAL DESCRIPTION & CK DIGIT

6.003-2-29.1 044200

Address: 11713 Sparks Rd

Town of: Freedom

School: Yorkshire/pioneer

NYS Tax & Finance School District Code:

210 - 1 Family Res Roll Sect. 1

70,600

100.00

Parcel Acreage: Account No.

Bank Code

Estimated State Aid:

CNTY 21,300,484

TOWN 92,000

PROPERTY TAXPAYER'S BILL OF RIGHTS

The Total Assessed Value of this property is:

The Uniform Percentage of Value used to establish assessments in your municipality was: The assessor estimates the Full Market Value of this property as of July 1, 2015 was:

If you feel your assessment is too high, you have the right to seek a reduction in the future. For further information, please talk to your assessor or go to www.cattco.org/real_property. Please note that the period for filing complaints

Full Value Estimate

on the above assessment has passed.

Value

Tax Purpose

70,600

Value Exemption Tax Purpose Full Value Estimate

PROPERTY TAXE	E <u>S</u>		% Change From	Taxable Assessed Value or Units	Rates per \$1000	
Taxing Purpose		Total Tax Levy	Prior Year	Tunusci i zispesseu Vuitue or einius	or per Unit	Tax Amount
County Tax - 2017		54,596,538	2.2	70,600.00	12.854959	907.56
Town Tax - 2017		486,474	0.5	70,600.00	4.152014	293.13
School Relevy						611.07
Arcade Fire	TOTAL	45,669	-13.8	70,600.00	.542396	38.29
If 65 or over, and this is your primary residence, you may be						
eligible for a Sr. Citizen exemption. You must apply by 3/1.						
For more information	n, call your ass	essor at 716/492-0961				

Property description(s): 07 06 04

Penalty/Interest	<u>Amount</u>	Total Due
0.00	1,850.05	1,850.05
18.50	1,850.05	1,868.55
37.00	1,850.05	1,887.05
	0.00 18.50	0.00 1,850.05 18.50 1,850.05

TOTAL TAXES DUE

\$1,850.05

Apply For Third Party Notification By: 12/15/2017

CHECK BOX [] AND RETURN ENTIRE BILL FOR RECEIPT

Bill No. 000493 2017 TOWN & COUNTY TAXES 044200 6.003-2-29.1 RECEIVER'S STUB Town of: Freedom Pay By: 01/31/2017 **Bank Code** 0.00 1.850.05 1.850.05 School: Yorkshire/pioneer 02/28/2017 18.50 1,850.05 1,868.55 Property Address: TOTAL TAXES DUE 11713 Sparks Rd 03/31/2017 37.00 1,850.05 1,887.05 \$1,850.05

Guenther Robert Guenther Roberta J 11713 Sparks Rd Freedom, NY 14065



* For Fiscal Year 01/01/2017 to 12/31/2017

* Warrant Date 01/01/2017

Bill No. Sequence No.

000494 506

nence No. 506 Page No. 1 of 1

MAKE CHECKS PAYABLE TO:

Freedom Tax Collector 1188 Eagle Street POB 89 Sandusky, NY 14133

716-492-0961 ext 1

TO PAY IN PERSON

1188 Eagle St Mon 9:00AM-1PM Wed noon-3PM (Jan only) Thurs 12-3PM (Jan only) & 6-8 Fri 9:00AM-1PM

Fri 9:00AM-1PM Sat 9:00AM - Noon

Guenther Robert L Guenther Roberta 11713 Sparks Rd Freedom, NY 14065

SWIS S/B/L ADDRESS & LEGAL DESCRIPTION & CK DIGIT

044200 14.005-1-5 Address: 11537 Rte 98 **Town of:** Freedom

School: Yorkshire/pioneer

NYS Tax & Finance School District Code: 220 - 2 Family Res Roll Sect. 1

220 - 2 Family Res Parcel Acreage: 3.95

Account No. 0427

Bank Code

Estimated State Aid: CNTY 21,300,484

89,900

100.00

89,900

TOWN 92,000

PROPERTY TAXPAYER'S BILL OF RIGHTS
The Total Assessed Value of this property is:

The Total Assessed Value of this property is:

The Uniform Percentage of Value used to establish assessments in your municipality was:

The assessor estimates the Full Market Value of this property as of July 1, 2015 was:

If you feel your assessment is too high, you have the right to seek a reduction in the future. For further information, please talk to your assessor or go to www.cattco.org/real_property. Please note that the period for filing complaints on the above assessment has passed.

<u>Exemption</u> <u>Value</u> <u>Tax Purpose</u> <u>Full Value Estimate</u> <u>Exemption</u> <u>Value</u> <u>Tax Purpose</u> <u>Full Value Estimate</u>

PROPERTY TA Taxing Purpose		Total Tax Levy	% Change From <u>Prior Year</u>	Taxable Assessed Value or Units	Rates per \$1000 or per Unit	Tax Amount
County Tax - 201	7	54,596,538	2.2	89,900.00	12.854959	1,155.66
Town Tax - 2017		486,474	0.5	89,900.00	4.152014	373.27
School Relevy						1,336.21
Arcade Fire	TOTAL	45,669	-13.8	89,900.00	.542396	48.76
Light	TOTAL	2,500	0.0	89,900.00	.249813	22.46
If 65 or over, and	this is your prima	ry residence, you may be				
11 11 6 6 6		37 . 1 1 0/1				

If 65 or over, and this is your primary residence, you may be eligible for a Sr. Citizen exemption. You must apply by 3/1. For more information, call your assessor at 716/492-0961 Taxes from one or more prior levies remain due and owing.

For payment information contact the County Treasurers

Office at 716/701-3296 or 716/938-2290.

CONTINUED FAILURE TO PAY ALL OF THE TAXES LEVIED AGAINST THE

PROPERTY WILL RESULT IN THE LOSS OF YOUR PROPERTY.

Property description(s): 06/38 06 03

PENALTY SCHEDULE	Penalty/Interest	Amount	Total Due	TOTAL TAVECDIE
Due By: 01/31/2017	0.00	2,936.36	2,936.36	TOTAL TAXES DUE
02/28/2017	29.36	2,936.36	2,965.72	
03/31/2017	58.73	2,936.36	2,995.09	

\$2,936.36

** Prior Taxes Due **

Apply For Third Party Notification By: 12/15/2017

Taxes paid by _____CA CH

CHECK BOX [] AND RETURN ENTIRE BILL FOR RECEIPT

Bill No. 000494 2017 TOWN & COUNTY TAXES 044200 RECEIVER'S STUB 14.005-1-5 Town of: Freedom Pay By: 01/31/2017 **Bank Code** 0.00 2,936.36 2,936,36 School: Yorkshire/pioneer 02/28/2017 29.36 2,936.36 2,965.72 Property Address: 11537 Rte 98 TOTAL TAXES DUE 03/31/2017 58.73 2,936.36 2,995.09 \$2,936.36

Guenther Robert L Guenther Roberta 11713 Sparks Rd Freedom, NY 14065



* For Fiscal Year 01/01/2017 to 12/31/2017

* Warrant Date 01/01/2017

Bill No. Sequence No.

000495 507

Page No. 1 of 1

MAKE CHECKS PAYABLE TO:

Freedom Tax Collector 1188 Eagle Street POB 89 Sandusky, NY 14133

716-492-0961 ext 1

TO PAY IN PERSON

Sat 9:00AM - Noon

1188 Eagle St Mon 9:00AM-1PM Wed noon-3PM (Jan only) Thurs 12-3PM (Jan only) & 6-8 Fri 9:00AM-1PM

Gutchess Freedom Inc 880 McLean Est PO Box 5478 Cortland, NY 13045

SWIS S/B/L ADDRESS & LEGAL DESCRIPTION & CK DIGIT

044200 14.003-1-21.3 Address: Maple Grove Rd **Town of:** Freedom

School: Yorkshire/pioneer

NYS Tax & Finance School District Code:

330 - Vacant comm Roll Sect. 1

25.59

Parcel Acreage:

Account No. 5038

Bank Code

Estimated State Aid: CNTY 21,300,484

40,700

TOWN 92,000

PROPERTY TAXPAYER'S BILL OF RIGHTS

The Total Assessed Value of this property is:

The **Uniform Percentage of Value** used to establish assessments in your municipality was: 100.00
The assessor estimates the **Full Market Value** of this property **as of July 1, 2015 was:** 40,700

If you feel your assessment is too high, you have the right to seek a reduction in the future. For further information, please talk to your assessor or go to www.cattco.org/real_property. Please note that the period for filing complaints on the above assessment has passed.

<u>Exemption</u> <u>Value</u> <u>Tax Purpose</u> <u>Full Value Estimate</u> <u>Exemption</u> <u>Value</u> <u>Tax Purpose</u> <u>Full Value Estimate</u>

PROPERTY TAX Taxing Purpose	KES	Total Tax Levy	% Change From <u>Prior Year</u>	Taxable Assessed Value or Units	Rates per \$1000 or per Unit	Tax Amount
County Tax - 2017	,	54,596,538	2.2	40,700.00	12.854959	523.20
Town Tax - 2017		486,474	0.5	40,700.00	4.152014	168.99
Arcade Fire	TOTAL	45,669	-13.8	40,700.00	.542396	22.08
If 65 or over, and t	his is vour prima	rv residence, you may be				

If 65 or over, and this is your primary residence, you may be eligible for a Sr. Citizen exemption. You must apply by 3/1. For more information, call your assessor at 716/492-0961

MAY BE SUBJECT TO PAYMENT UNDER AG DIST LAW UNTIL 2016

Property description(s): 35 06 03

Penaity/Interest	Amount	<u> 1 otai Due</u>	T
0.00	714.27	714.27	T
7.14	714.27	721.41	
14.29	714.27	728.56	
	0.00 7.14	0.00 714.27 7.14 714.27	0.00 714.27 714.27 7.14 714.27 721.41

FOTAL TAXES DUE

\$714.27

Apply For Third Party Notification By: 12/15/2017

Taxes paid by _____CA CH

CHECK BOX [] AND RETURN ENTIRE BILL FOR RECEIPT

		20	017 TOWN &	COUNTY TA	XES		Bill No.	000495
Town of:	Freedom		RECEIVER'	S STUB			044200	14.003-1-21.3
School:	Yorkshire/pioneer	Pay By:	01/31/2017	0.00	714.27	714.27	Bank Coo	de
Property Address:	Maple Grove Rd		02/28/2017	7.14	714.27	721.41	TOTAL	TAXES DUE
1 7			03/31/2017	14.29	714.27	728.56	101111	\$714.27

Gutchess Freedom Inc 880 McLean Est PO Box 5478 Cortland, NY 13045



* For Fiscal Year 01/01/2017 to 12/31/2017

* Warrant Date 01/01/2017

Bill No. Sequence No.

000496 508

1 of 1

Page No.

MAKE CHECKS PAYABLE TO:

Freedom Tax Collector 1188 Eagle Street POB 89 Sandusky, NY 14133

716-492-0961 ext 1

TO PAY IN PERSON

1188 Eagle St Mon 9:00AM-1PM Wed noon-3PM (Jan only) Thurs 12-3PM (Jan only) & 6-8

Fri 9:00AM-1PM Sat 9:00AM - Noon

Gutchess Freedom Inc 150 McLean Rd Cortland, NY 13045

SWIS S/B/L ADDRESS & LEGAL DESCRIPTION & CK DIGIT

14.003-1-33.1 044200

Address: 10699 Maple Grove Rd

Town of: Freedom

School: Yorkshire/pioneer

NYS Tax & Finance School District Code:

898,700

100.00

898,700

444 - Lumber yd/ml Roll Sect. 1

Parcel Acreage: Account No.

11.18

Bank Code

Estimated State Aid:

CNTY 21,300,484 TOWN 92,000

PROPERTY TAXPAYER'S BILL OF RIGHTS

The Total Assessed Value of this property is:

The Uniform Percentage of Value used to establish assessments in your municipality was:

For more information, call your assessor at 716/492-0961

The assessor estimates the Full Market Value of this property as of July 1, 2015 was:

If you feel your assessment is too high, you have the right to seek a reduction in the future. For further information, please talk to your assessor or go to www.cattco.org/real_property. Please note that the period for filing complaints on the above assessment has passed.

Value Tax Purpose Full Value Estimate Value Exemption Exemption Tax Purpose Full Value Estimate 45,000 CO/TOWN/SCH Bus C/t/s 45,000

PROPERTY TAXES Taxing Purpose	<u>S</u>	Total Tax Levy	% Change From <u>Prior Year</u>	Taxable Assessed Value or Units	Rates per \$1000 or per Unit	Tax Amount
County Tax - 2017		54,596,538	2.2	853,700.00	12.854959	10,974.28
Town Tax - 2017		486,474	0.5	853,700.00	4.152014	3,544.57
Arcade Fire	TOTAL	45,669	-13.8	898,700.00	.542396	487.45
If 65 or over, and this is your primary residence, you may be						
eligible for a Sr. Citizen exemption. You must apply by 3/1.						

Property description(s): 03/35 06 03

Penalty/Interest	<u>Amount</u>	Total Due
0.00	15,006.30	15,006.30
150.06	15,006.30	15,156.36
300.13	15,006.30	15,306.43
	0.00 150.06	0.00 15,006.30 150.06 15,006.30

TOTAL TAXES DUE

\$15,006.30

Apply For Third Party Notification By: 12/15/2017

CHECK BOX [] AND RETURN ENTIRE BILL FOR RECEIPT

2017 TOWN & COUNTY TAXES RECEIVER'S STUB

03/31/2017

Pay By: 01/31/2017 0.00 15,006.30 02/28/2017

15,006.30 150.06 15,006.30 15,156.36 300.13 15,006.30 15,306.43

Bill No. 000496 044200 14.003-1-33.1

Bank Code

TOTAL TAXES DUE

\$15,006.30

Gutchess Freedom Inc 150 McLean Rd Cortland, NY 13045

Freedom

Yorkshire/pioneer

10699 Maple Grove Rd

Town of:

School:

Property Address:



* For Fiscal Year 01/01/2017 to 12/31/2017

* Warrant Date 01/01/2017

Bill No. Sequence No.

76.40

000497 509

Page No.

1 of 1

MAKE CHECKS PAYABLE TO:

Freedom Tax Collector 1188 Eagle Street POB 89 Sandusky, NY 14133

716-492-0961 ext 1

TO PAY IN PERSON

1188 Eagle St Mon 9:00AM-1PM Wed noon-3PM (Jan only) Thurs 12-3PM (Jan only) & 6-8

Fri 9:00AM-1PM Sat 9:00AM - Noon

Gutchess West, LLC 150 McLean Rd Cortland, NY 13045

SWIS S/B/L ADDRESS & LEGAL DESCRIPTION & CK DIGIT

14.003-1-33.4 044200

Address: 10643 Maple Grove

Town of: Freedom

School: Yorkshire/pioneer

NYS Tax & Finance School District Code:

322 - Rural vac>10 Roll Sect. 1

Parcel Acreage: Account No.

Bank Code

CNTY 21,300,484 **Estimated State Aid:** 61,200

100.00

61,200

TOWN 92,000

PROPERTY TAXPAYER'S BILL OF RIGHTS

The Total Assessed Value of this property is:

The Uniform Percentage of Value used to establish assessments in your municipality was:

The assessor estimates the Full Market Value of this property as of July 1, 2015 was:

If you feel your assessment is too high, you have the right to seek a reduction in the future. For further information, please talk to your assessor or go to www.cattco.org/real_property. Please note that the period for filing complaints on the above assessment has passed.

Value Tax Purpose Full Value Estimate Value Exemption Exemption Tax Purpose Full Value Estimate

PROPERTY TAXE	E <u>S</u>		% Change From	Taxable Assessed Value or Units	Rates per \$1000	
Taxing Purpose		Total Tax Levy	Prior Year		or per Unit	Tax Amount
County Tax - 2017		54,596,538	2.2	61,200.00	12.854959	786.72
Town Tax - 2017		486,474	0.5	61,200.00	4.152014	254.10
Arcade Fire	TOTAL	45,669	-13.8	61,200.00	.542396	33.19
If 65 or over, and thi	is is your primai	ry residence, you may be				
eligible for a Sr. Citizen exemption. You must apply by 3/1.						
For more information	n, call your asse	essor at 716/492-0961				

Property description(s): 35 06 03 & 03 06 04

PENALTY SCHEDULE	Penaity/Interest	Amount	Total Due
Due By: 01/31/2017	0.00	1,074.01	1,074.01
02/28/2017	10.74	1,074.01	1,084.75
03/31/2017	21.48	1,074.01	1,095.49

TOTAL TAXES DUE

21.48

\$1,074.01

000497

\$1,074.01

Apply For Third Party Notification By: 12/15/2017

1,095.49

CHECK BOX [] AND RETURN ENTIRE BILL FOR RECEIPT

Bill No. 2017 TOWN & COUNTY TAXES 044200 14.003-1-33.4 RECEIVER'S STUB Town of: Freedom Pay By: 01/31/2017 **Bank Code** 0.00 1.074.01 1.074.01 School: Yorkshire/pioneer 02/28/2017 10.74 1,074.01 1,084.75 Property Address: TOTAL TAXES DUE 10643 Maple Grove

03/31/2017

Gutchess West, LLC 150 McLean Rd Cortland, NY 13045



1,074.01

* For Fiscal Year 01/01/2017 to 12/31/2017

* Warrant Date 01/01/2017

Bill No. Sequence No.

1.05

Page No.

000498

1 of 1

510

Roll Sect. 1

MAKE CHECKS PAYABLE TO:

Freedom Tax Collector 1188 Eagle Street POB 89 Sandusky, NY 14133

716-492-0961 ext 1

TO PAY IN PERSON

Sat 9:00AM - Noon

1188 Eagle St Mon 9:00AM-1PM Wed noon-3PM (Jan only) Thurs 12-3PM (Jan only) & 6-8 Fri 9:00AM-1PM

Gynnip Susan E 11170 Sandbank Rd Freedom, NY 14065

SWIS S/B/L ADDRESS & LEGAL DESCRIPTION & CK DIGIT

14.001-3-25.3 044200

Address: 11170 Sandbank Rd

Town of: Freedom

School: Yorkshire/pioneer

NYS Tax & Finance School District Code:

18,800

100.00

18,800

270 - Mfg housing

Parcel Acreage: Account No. **Bank Code**

Estimated State Aid:

CNTY 21,300,484

TOWN 92,000

PROPERTY TAXPAYER'S BILL OF RIGHTS

The Total Assessed Value of this property is:

The Uniform Percentage of Value used to establish assessments in your municipality was: The assessor estimates the Full Market Value of this property as of July 1, 2015 was:

If you feel your assessment is too high, you have the right to seek a reduction in the future. For further information, please talk to your assessor or go to www.cattco.org/real_property. Please note that the period for filing complaints

on the above assessment has passed.

Value Tax Purpose Full Value Estimate Value Exemption Exemption Tax Purpose Full Value Estimate

PROPERTY TAXE	<u>S</u>		% Change From	Taxable Assessed Value or Units	Rates per \$1000	
Taxing Purpose		Total Tax Levy	Prior Year		or per Unit	Tax Amount
County Tax - 2017		54,596,538	2.2	18,800.00	12.854959	241.67
Town Tax - 2017		486,474	0.5	18,800.00	4.152014	78.06
Famersville Fire	TOTAL	18,920	-6.8	18,800.00	.922197	17.34
If 65 or over, and this	s is your prima	ry residence, you may be				

eligible for a Sr. Citizen exemption. You must apply by 3/1. For more information, call your assessor at 716/492-0961

MAY BE SUBJECT TO PAYMENT UNDER AG DIST LAW UNTIL 2020

Property description(s): 29/37 06 03

PENALTY SCHEDULE	Penalty/Interest	Amount	Total Due	TOTAL T
Due By: 01/31/2017	0.00	337.07	337.07	TOTAL T
02/28/2017	3.37	337.07	340.44	
03/31/2017	6.74	337.07	343.81	

TAXES DUE

\$337.07

\$337.07

Apply For Third Party Notification By: 12/15/2017

CHECK BOX [] AND RETURN ENTIRE BILL FOR RECEIPT

Bill No. 000498 2017 TOWN & COUNTY TAXES 044200 14.001-3-25.3 RECEIVER'S STUB Freedom Town of: Pay By: 01/31/2017 **Bank Code** 0.00 337.07 337.07 School: Yorkshire/pioneer 02/28/2017 3.37 337.07 340.44 Property Address: TOTAL TAXES DUE 11170 Sandbank Rd 03/31/2017 6.74 343.81 337.07

Gynnip Susan E 11170 Sandbank Rd Freedom, NY 14065



* For Fiscal Year 01/01/2017 to 12/31/2017

* Warrant Date 01/01/2017

Bill No. Sequence No.

1.50

000499

Page No.

511 1 of 1

MAKE CHECKS PAYABLE TO:

Freedom Tax Collector 1188 Eagle Street POB 89 Sandusky, NY 14133

716-492-0961 ext 1

TO PAY IN PERSON

1188 Eagle St Mon 9:00AM-1PM Wed noon-3PM (Jan only) Thurs 12-3PM (Jan only) & 6-8

Fri 9:00AM-1PM Sat 9:00AM - Noon

Hackett John D

Hackett Ann M 11909 Brown School House Rd

Freedom, NY 14065

SWIS S/B/L ADDRESS & LEGAL DESCRIPTION & CK DIGIT

5.004-1-15.5 044200

Address: 11909 Brown School House Rd

Town of: Freedom

School: Yorkshire/pioneer

NYS Tax & Finance School District Code:

97,400

210 - 1 Family Res Roll Sect. 1

Parcel Acreage:

Account No.

Estimated State Aid:

Bank Code

CNTY 21,300,484

TOWN 92,000

PROPERTY TAXPAYER'S BILL OF RIGHTS

The Total Assessed Value of this property is:

The Uniform Percentage of Value used to establish assessments in your municipality was:

100.00 The assessor estimates the Full Market Value of this property as of July 1, 2015 was: 97,400 If you feel your assessment is too high, you have the right to seek a reduction in the future. For further information,

please talk to your assessor or go to www.cattco.org/real_property. Please note that the period for filing complaints on the above assessment has passed.

<u>Exemption</u>	<u>Value</u> <u>Tax Purpose</u>	Full Value Estimate	<u>Exemption</u>	<u>Value</u> <u>Tax Purpose</u>	Full Value Estimate
Aged C/t	48,700 COUNTY	48,700	Aged C/t	48,700 TOWN	48,700

PROPERTY TAXES		% Change From	Taxable Assessed Value or Units	Rates per \$1000	
Taxing Purpose	Total Tax Levy	Prior Year		or per Unit	Tax Amount
County Tax - 2017	54,596,538	2.2	48,700.00	12.854959	626.04
Town Tax - 2017	486,474	0.5	48,700.00	4.152014	202.20
Arcade Fire TOTAL	45,669	-13.8	97,400.00	.542396	52.83
If 65 or over, and this is your primary residence, you may be					
eligible for a Sr. Citizen exemption. You must apply by 3/1.					
For more information, call your ass	sessor at 716/492-0961				

Property description(s): 08 06 04

PENALTY SCHEDULE	renaity/interest	Amount	1 otai Due
Due By: 01/31/2017	0.00	881.07	881.07
02/28/2017	8.81	881.07	889.88
03/31/2017	17.62	881.07	898.69

TOTAL TAXES DUE

\$881.07

Apply For Third Party Notification By: 12/15/2017

CHECK BOX [] AND RETURN ENTIRE BILL FOR RECEIPT

Bill No. 000499 2017 TOWN & COUNTY TAXES 044200 5.004-1-15.5 RECEIVER'S STUB Town of: Freedom Pay By: 01/31/2017 **Bank Code** 0.00 881.07 881.07 School: Yorkshire/pioneer 02/28/2017 8.81 881.07 889.88 Property Address: 11909 Brown School House Rd TOTAL TAXES DUE 898.69 03/31/2017 17.62 881.07 \$881.07

Hackett John D Hackett Ann M 11909 Brown School House Rd Freedom, NY 14065



* For Fiscal Year 01/01/2017 to 12/31/2017

* Warrant Date 01/01/2017

Bill No. Sequence No.

000500

Page No.

512 1 of 1

MAKE CHECKS PAYABLE TO:

Freedom Tax Collector 1188 Eagle Street POB 89 Sandusky, NY 14133

716-492-0961 ext 1

TO PAY IN PERSON

1188 Eagle St Mon 9:00AM-1PM Wed noon-3PM (Jan only) Thurs 12-3PM (Jan only) & 6-8 Fri 9:00AM-1PM

Sat 9:00AM - Noon

Hackett Joseph D Hackett Joyce M 1511 Edmunds Rd Freedom, NY 14065

SWIS S/B/L ADDRESS & LEGAL DESCRIPTION & CK DIGIT

14.003-1-3.5 044200

Address: 1511 Edmunds Rd

Town of: Freedom

Yorkshire/pioneer School:

NYS Tax & Finance School District Code:

210 - 1 Family Res Roll Sect. 1

Parcel Acreage: Account No.

6.20

Bank Code

CNTY 21,300,484 **Estimated State Aid:**

165,000

100.00

165,000

TOWN 92,000

PROPERTY TAXPAYER'S BILL OF RIGHTS

The Total Assessed Value of this property is:

The Uniform Percentage of Value used to establish assessments in your municipality was: The assessor estimates the Full Market Value of this property as of July 1, 2015 was:

If you feel your assessment is too high, you have the right to seek a reduction in the future. For further information, please talk to your assessor or go to www.cattco.org/real_property. Please note that the period for filing complaints on the above assessment has passed.

For more information, call your assessor at 716/492-0961

Value Tax Purpose Full Value Estimate Value Exemption Exemption Tax Purpose Full Value Estimate Cw_15_vet/ 12,000 COUNTY/TOWN 12,000

PROPERTY TAX Taxing Purpose	<u>ES</u>	Total Tax Levy	% Change From <u>Prior Year</u>	Taxable Assessed Value or Units	Rates per \$1000 or per Unit	Tax Amount
County Tax - 2017		54,596,538	2.2	153,000.00	12.854959	1,966.81
Town Tax - 2017		486,474	0.5	153,000.00	4.152014	635.26
Arcade Fire	TOTAL	45,669	-13.8	165,000.00	.542396	89.50
If 65 or over, and th	nis is your prima	ry residence, you may be				
eligible for a Sr. Cit	tizen exemption	. You must apply by 3/1.				

Property description(s): 04/36 06 03/04

Penaity/Interest	<u>Amount</u>	<u> 1 otai Due</u>
0.00	2,691.57	2,691.57
26.92	2,691.57	2,718.49
53.83	2,691.57	2,745.40
	0.00 26.92	0.00 2,691.57 26.92 2,691.57

TOTAL TAXES DUE

\$2,691.57

Apply For Third Party Notification By: 12/15/2017

CHECK BOX [] AND RETURN ENTIRE BILL FOR RECEIPT

Bill No. 000500 2017 TOWN & COUNTY TAXES 044200 14.003-1-3.5 RECEIVER'S STUB Town of: Freedom Pay By: 01/31/2017 **Bank Code** 0.00 2.691.57 2,691.57 School: Yorkshire/pioneer 02/28/2017 26.92 2,691.57 2,718.49 Property Address: 1511 Edmunds Rd TOTAL TAXES DUE 03/31/2017 2,691.57 2,745.40 53.83 \$2,691.57

Hackett Joseph D Hackett Joyce M 1511 Edmunds Rd Freedom, NY 14065



* For Fiscal Year 01/01/2017 to 12/31/2017

* Warrant Date 01/01/2017

Bill No. Sequence No.

Page No.

000501 513

1 of 1

MAKE CHECKS PAYABLE TO:

Freedom Tax Collector 1188 Eagle Street POB 89 Sandusky, NY 14133

716-492-0961 ext 1

TO PAY IN PERSON

1188 Eagle St Mon 9:00AM-1PM Wed noon-3PM (Jan only) Thurs 12-3PM (Jan only) & 6-8 Fri 9:00AM-1PM

Sat 9:00AM - Noon

Hackett Michelle L 155 East Main St Arcade, NY 14009

SWIS S/B/L ADDRESS & LEGAL DESCRIPTION & CK DIGIT

6.004-1-4.13 044200 Address: 11911 North Rd Town of: Freedom

Yorkshire/pioneer School:

NYS Tax & Finance School District Code:

142,400

100.00

142,400

210 - 1 Family Res Roll Sect. 1

5.65

Parcel Acreage: Account No.

Bank Code

Estimated State Aid:

CNTY 21,300,484

TOWN 92,000

PROPERTY TAXPAYER'S BILL OF RIGHTS

The Total Assessed Value of this property is:

The Uniform Percentage of Value used to establish assessments in your municipality was: The assessor estimates the Full Market Value of this property as of July 1, 2015 was:

If you feel your assessment is too high, you have the right to seek a reduction in the future. For further information, please talk to your assessor or go to www.cattco.org/real_property. Please note that the period for filing complaints on the above assessment has passed.

For more information, call your assessor at 716/492-0961

Value Tax Purpose Full Value Estimate Value Exemption Exemption Tax Purpose Full Value Estimate

PROPERTY TAXES Taxing Purpose		Total Tax Levy	% Change From <u>Prior Year</u>	Taxable Assessed Value or Units	Rates per \$1000 or per Unit	Tax Amount
County Tax - 2017		54,596,538	2.2	142,400.00	12.854959	1,830.55
Town Tax - 2017		486,474	0.5	142,400.00	4.152014	591.25
Arcade Fire	TOTAL	45,669	-13.8	142,400.00	.542396	77.24
If 65 or over, and this is your primary residence, you may be						
eligible for a Sr. Citizer	n exemption.	You must apply by 3/1.				

Property description(s): 16 06 03

Penaity/Interest	Amount	<u> 1 otai Due</u>
0.00	2,499.04	2,499.04
24.99	2,499.04	2,524.03
49.98	2,499.04	2,549.02
	0.00 24.99	0.00 2,499.04 24.99 2,499.04

TOTAL TAXES DUE

\$2,499.04

Apply For Third Party Notification By: 12/15/2017

CHECK BOX [] AND RETURN ENTIRE BILL FOR RECEIPT

Bill No. 000501 2017 TOWN & COUNTY TAXES 044200 6.004-1-4.13 RECEIVER'S STUB Town of: Freedom Pay By: 01/31/2017 **Bank Code** 0.00 2,499.04 2,499.04 School: Yorkshire/pioneer 02/28/2017 24.99 2,499.04 2,524.03 Property Address: TOTAL TAXES DUE 11911 North Rd 2,499,04 03/31/2017 49.98 2,549.02 \$2,499.04

Hackett Michelle L 155 East Main St Arcade, NY 14009



* For Fiscal Year 01/01/2017 to 12/31/2017

* Warrant Date 01/01/2017

Bill No. Sequence No.

000502 514 1 of 1

Page No.

MAKE CHECKS PAYABLE TO: Freedom Tax Collector

1188 Eagle Street POB 89 Sandusky, NY 14133

716-492-0961 ext 1

TO PAY IN PERSON

1188 Eagle St Mon 9:00AM-1PM Wed noon-3PM (Jan only) Thurs 12-3PM (Jan only) & 6-8

Fri 9:00AM-1PM Sat 9:00AM - Noon

Haggerty Darrell K Haggerty Anna 1305 Cross Rd Freedom, NY 14065 SWIS S/B/L ADDRESS & LEGAL DESCRIPTION & CK DIGIT

23.001-1-4.1 044200 Address: 1305 Cross Rd Town of: Freedom

School: Yorkshire/pioneer

NYS Tax & Finance School District Code: 240 - Rural res Roll Sect. 1

Parcel Acreage: 31.75

Account No. 0090

Bank Code

CNTY 21,300,484 **Estimated State Aid:**

129,100

TOWN 92,000

The Total Assessed Value of this property is: The Uniform Percentage of Value used to establish assessments in your municipality was: 100.00 The assessor estimates the Full Market Value of this property as of July 1, 2015 was: 129,100

If you feel your assessment is too high, you have the right to seek a reduction in the future. For further information, please talk to your assessor or go to www.cattco.org/real_property. Please note that the period for filing complaints on the above assessment has passed.

PROPERTY TAXPAYER'S BILL OF RIGHTS

Value Tax Purpose Full Value Estimate Value Exemption Exemption Tax Purpose Full Value Estimate Ag Dist CO/TOWN/SCH

PROPERTY TAXE Taxing Purpose	<u>S</u>	Total Tax Levy	% Change From <u>Prior Year</u>	Taxable Assessed Value or Units	Rates per \$1000 or per Unit	Tax Amount
County Tax - 2017		54,596,538	2.2	129,100.00	12.854959	1,659.58
Town Tax - 2017		486,474	0.5	129,100.00	4.152014	536.03
Famersville Fire	TOTAL	18,920	-6.8	129,100.00	.922197	119.06
If 65 or over, and this	s is your prima	ry residence, you may be				

eligible for a Sr. Citizen exemption. You must apply by 3/1. For more information, call your assessor at 716/492-0961

MAY BE SUBJECT TO PAYMENT UNDER AG DIST LAW UNTIL 2020

Property description(s): 34 06 03

PENALTY SCHEDULE	Penalty/Interest	Amount	Total Due	TOTAL TAX
Due By: 01/31/2017	0.00	2,314.67	2,314.67	TOTAL TAX
02/28/2017	23.15	2,314.67	2,337.82	
03/31/2017	46.29	2,314.67	2,360.96	

XES DUE

\$2,314.67

Apply For Third Party Notification By: 12/15/2017

CHECK BOX [] AND RETURN ENTIRE BILL FOR RECEIPT

Bill No. 2017 TOWN & COUNTY TAXES 000502 044200 23.001-1-4.1 RECEIVER'S STUB Town of: Freedom Pay By: 01/31/2017 **Bank Code** 0.00 2.314.67 2,314.67 School: Yorkshire/pioneer 02/28/2017 23.15 2,314.67 2,337.82 Property Address: 1305 Cross Rd TOTAL TAXES DUE 03/31/2017 46.29 2,314.67 2,360.96 \$2,314.67

Haggerty Darrell K Haggerty Anna 1305 Cross Rd Freedom, NY 14065



* For Fiscal Year 01/01/2017 to 12/31/2017

* Warrant Date 01/01/2017

Bill No. Sequence No. Page No. 000503 515

515 1 of 1

MAKE CHECKS PAYABLE TO:

Freedom Tax Collector 1188 Eagle Street POB 89 Sandusky, NY 14133

716-492-0961 ext 1

TO PAY IN PERSON

1188 Eagle St Mon 9:00AM-1PM Wed noon-3PM (Jan only) Thurs 12-3PM (Jan only) & 6-8 Fri 9:00AM-1PM

Sat 9:00AM - Noon

SWIS S/B/L ADDRESS & LEGAL DESCRIPTION & CK DIGIT

044200 23.001-1-17.1

Address: Blue St **Town of:** Freedom

School: Yorkshire/pioneer

NYS Tax & Finance School District Code:

71.800

100.00

71.800

105 - Vac farmland Roll Sect. 1

66.95

Parcel Acreage:

Account No. 0051

Bank Code

Estimated State Aid:

CNTY 21,300,484

TOWN 92,000

PROPERTY TAXPAYER'S BILL OF RIGHTS

Haggerty Donald L

1305 Cross Rd Freedom, NY 14065

The Total Assessed Value of this property is:

The **Uniform Percentage of Value** used to establish assessments in your municipality was:

The assessor estimates the **Full Market Value** of this property **as of July 1, 2015 was:**

If you feel your assessment is too high, you have the right to seek a reduction in the future. For further information, please talk to your assessor or go to www.cattco.org/real_property. Please note that the period for filing complaints on the above assessment has passed.

<u>Exemption</u> <u>Value</u> <u>Tax Purpose</u> <u>Full Value Estimate</u> <u>Exemption</u> <u>Value</u> <u>Tax Purpose</u> <u>Full Value Estimate</u>

Ag Dist CO/TOWN/SCH

PROPERTY TAXES		% Change From	Taxable Assessed Value or Units	Rates per \$1000		
Taxing Purpose		Total Tax Levy	Prior Year	Tunusci i zispesseu Vuitue or einius	or per Unit	Tax Amount
County Tax - 2017		54,596,538	2.2	71,800.00	12.854959	922.99
Town Tax - 2017		486,474	0.5	71,800.00	4.152014	298.11
Famersville Fire	TOTAL	18,920	-6.8	71,800.00	.922197	66.21
If 65 or over, and this	s is your prima	ry residence, you may be				
eligible for a Sr. Citiz	zen exemption.	You must apply by 3/1.				

MAY BE SUBJECT TO PAYMENT UNDER AG DIST LAW UNTIL 2020

For more information, call your assessor at 716/492-0961

Property description(s): 33 06 02

Penaity/Interest	Amount	<u> 1 otai Due</u>
0.00	1,287.31	1,287.31
12.87	1,287.31	1,300.18
25.75	1,287.31	1,313.06
	0.00 12.87	0.00 1,287.31 12.87 1,287.31

TOTAL TAXES DUE

\$1,287.31

Apply For Third Party Notification By: 12/15/2017

Taxes paid by _____CA CF

CHECK BOX [] AND RETURN ENTIRE BILL FOR RECEIPT

Bill No. 000503 2017 TOWN & COUNTY TAXES 044200 23.001-1-17.1 RECEIVER'S STUB Town of: Freedom Pay By: 01/31/2017 **Bank Code** 0.00 1.287.31 1,287,31 School: Yorkshire/pioneer 02/28/2017 12.87 1,287.31 1,300.18 Property Address: TOTAL TAXES DUE Blue St 03/31/2017 25.75 1,287.31 1,313.06 \$1,287.31

Haggerty Donald L 1305 Cross Rd Freedom, NY 14065



* For Fiscal Year 01/01/2017 to 12/31/2017

* Warrant Date 01/01/2017

Bill No. Sequence No. Page No.

000504

516 1 of 1

MAKE CHECKS PAYABLE TO:

Freedom Tax Collector 1188 Eagle Street POB 89 Sandusky, NY 14133

716-492-0961 ext 1

TO PAY IN PERSON 1188 Eagle St Mon 9:00AM-1PM Wed noon-3PM (Jan only) Thurs 12-3PM (Jan only) & 6-8 Fri 9:00AM-1PM

Sat 9:00AM - Noon

HAGGERTY JAMES B 1359 CROSS ROAD FREEDOM, NY 14065

SWIS S/B/L ADDRESS & LEGAL DESCRIPTION & CK DIGIT

6.003-1-17 044200 Address: 11778 Rte 98 Town of: Freedom

School: Yorkshire/pioneer

NYS Tax & Finance School District Code:

210 - 1 Family Res Roll Sect. 1 Parcel Acreage: 1.14

Account No.

Bank Code

CNTY 21,300,484 **Estimated State Aid:**

TOWN 92,000

PROPERTY TAXPAYER'S BILL OF RIGHTS

The Total Assessed Value of this property is:

51,200 The Uniform Percentage of Value used to establish assessments in your municipality was: 100.00 The assessor estimates the Full Market Value of this property as of July 1, 2015 was: 51,200

If you feel your assessment is too high, you have the right to seek a reduction in the future. For further information, please talk to your assessor or go to www.cattco.org/real_property. Please note that the period for filing complaints

on the above assessment has passed.

For more information, call your assessor at 716/492-0961

Value Tax Purpose Full Value Estimate Value Exemption Exemption Tax Purpose Full Value Estimate

PROPERTY TAX Taxing Purpose	<u>ŒS</u>	Total Tax Levy	% Change From <u>Prior Year</u>	Taxable Assessed Value or Units	Rates per \$1000 or per Unit	Tax Amount
County Tax - 2017		54,596,538	2.2	51,200.00	12.854959	658.17
Town Tax - 2017		486,474	0.5	51,200.00	4.152014	212.58
Arcade Fire	TOTAL	45,669	-13.8	51,200.00	.542396	27.77
If 65 or over, and t	his is your prima	ry residence, you may be				
eligible for a Sr. Ci	itizen exemption	You must apply by 3/1.				

Property description(s): 07 06 04

PENALTY SCHEDULE	Penaity/Interest	<u>Amount</u>	Total Due	,
Due By: 01/31/2017	0.00	898.52	898.52	
02/28/2017	8.99	898.52	907.51	
03/31/2017	17.97	898.52	916.49	

TOTAL TAXES DUE

\$898.52

Apply For Third Party Notification By: 12/15/2017

CHECK BOX [] AND RETURN ENTIRE BILL FOR RECEIPT

Bill No. 000504 2017 TOWN & COUNTY TAXES RECEIVER'S STUB 044200 6.003-1-17 Town of: Freedom Pay By: 01/31/2017 **Bank Code** 0.00 898.52 898.52 School: Yorkshire/pioneer 02/28/2017 8.99 898.52 907.51 Property Address: TOTAL TAXES DUE 11778 Rte 98 03/31/2017 17.97 898.52 916.49 \$898.52

HAGGERTY JAMES B 1359 CROSS ROAD FREEDOM, NY 14065



* For Fiscal Year 01/01/2017 to 12/31/2017

* Warrant Date 01/01/2017

Bill No. Sequence No.

000505

Page No.

517 1 of 1

MAKE CHECKS PAYABLE TO:

Freedom Tax Collector 1188 Eagle Street POB 89 Sandusky, NY 14133

716-492-0961 ext 1

TO PAY IN PERSON

1188 Eagle St Mon 9:00AM-1PM Wed noon-3PM (Jan only) Thurs 12-3PM (Jan only) & 6-8

Fri 9:00AM-1PM Sat 9:00AM - Noon

Haggerty James B 1359 Cross Rd Freedom, NY 14065 SWIS S/B/L ADDRESS & LEGAL DESCRIPTION & CK DIGIT

23.001-1-4.4 044200 Address: Cross Rd Town of: Freedom

Yorkshire/pioneer School:

NYS Tax & Finance School District Code: 314 - Rural vac<10 Roll Sect. 1

14.500

100.00

14.500

Parcel Acreage: 4.85 Account No.

Bank Code

Estimated State Aid:

CNTY 21,300,484

TOWN 92,000

PROPERTY TAXPAYER'S BILL OF RIGHTS

The Total Assessed Value of this property is:

For more information, call your assessor at 716/492-0961

The Uniform Percentage of Value used to establish assessments in your municipality was: The assessor estimates the Full Market Value of this property as of July 1, 2015 was:

If you feel your assessment is too high, you have the right to seek a reduction in the future. For further information, please talk to your assessor or go to www.cattco.org/real_property. Please note that the period for filing complaints on the above assessment has passed.

Value Tax Purpose Full Value Estimate Value Exemption Exemption Tax Purpose Full Value Estimate

PROPERTY TAXI Taxing Purpose	<u>ES</u>	Total Tax Levy	% Change From <u>Prior Year</u>	Taxable Assessed Value or Units	Rates per \$1000 or per Unit	Tax Amount
County Tax - 2017		54,596,538	2.2	14,500.00	12.854959	186.40
Town Tax - 2017		486,474	0.5	14,500.00	4.152014	60.20
Famersville Fire	TOTAL	18,920	-6.8	14,500.00	.922197	13.37
If 65 or over, and this is your primary residence, you may be						
eligible for a Sr. Citi	izen exemption.	You must apply by 3/1.				

Property description(s): 34 06 03

Penaity/Interest	<u>Amount</u>	<u> 1 otai Due</u>
0.00	259.97	259.97
2.60	259.97	262.57
5.20	259.97	265.17
	0.00 2.60	0.00 259.97 2.60 259.97

TOTAL TAXES DUE

\$259.97

Apply For Third Party Notification By: 12/15/2017

CHECK BOX [] AND RETURN ENTIRE BILL FOR RECEIPT

Bill No. 2017 TOWN & COUNTY TAXES 000505 044200 23.001-1-4.4 RECEIVER'S STUB Town of: Freedom Pay By: 01/31/2017 **Bank Code** 0.00 259.97 259.97 School: Yorkshire/pioneer 02/28/2017 2.60 259.97 262.57 Property Address: TOTAL TAXES DUE Cross Rd 03/31/2017 259.97 265.17 5.20 \$259.97

Haggerty James B 1359 Cross Rd Freedom, NY 14065



* For Fiscal Year 01/01/2017 to 12/31/2017

* Warrant Date 01/01/2017

Bill No. Sequence No.

000506 518

Page No.

1 of 1

MAKE CHECKS PAYABLE TO:

Freedom Tax Collector 1188 Eagle Street POB 89 Sandusky, NY 14133

716-492-0961 ext 1

TO PAY IN PERSON

Sat 9:00AM - Noon

1188 Eagle St Mon 9:00AM-1PM Wed noon-3PM (Jan only) Thurs 12-3PM (Jan only) & 6-8 Fri 9:00AM-1PM

Haggerty James B 1359 Cross Rd Freedom, NY 14065

SWIS S/B/L ADDRESS & LEGAL DESCRIPTION & CK DIGIT

23.001-1-4.13 044200 Address: 1359 Cross Rd Town of: Freedom

School: Yorkshire/pioneer

NYS Tax & Finance School District Code:

240 - Rural res Roll Sect. 1 49.50

Parcel Acreage: Account No.

Bank Code 081

Estimated State Aid:

100.00

204,700

CNTY 21,300,484 TOWN 92,000

204,700

PROPERTY TAXPAYER'S BILL OF RIGHTS The Total Assessed Value of this property is:

The Uniform Percentage of Value used to establish assessments in your municipality was: The assessor estimates the Full Market Value of this property as of July 1, 2015 was:

If you feel your assessment is too high, you have the right to seek a reduction in the future. For further information, please talk to your assessor or go to www.cattco.org/real_property. Please note that the period for filing complaints

on the above assessment has passed.

For more information, call your assessor at 716/492-0961

Value Tax Purpose Full Value Estimate Value Exemption Exemption Tax Purpose Full Value Estimate

PROPERTY TAXES			% Change From	Taxable Assessed Value or Units	Rates per \$1000	
Taxing Purpose		Total Tax Levy	Prior Year	Tunus Tabbesseu Vuide 62 Cinus	or per Unit	Tax Amount
County Tax - 2017		54,596,538	2.2	204,700.00	12.854959	2,631.41
Town Tax - 2017		486,474	0.5	204,700.00	4.152014	849.92
Famersville Fire	TOTAL	18,920	-6.8	204,700.00	.922197	188.77
If 65 or over, and this is your primary residence, you may be						
eligible for a Sr. Citizen exemption. You must apply by 3/1.						

Property description(s): 34 06 03

Penaity/Interest Amount		<u> 1 otai Due</u>	
0.00	3,670.10	3,670.10	
36.70	3,670.10	3,706.80	
73.40	3,670.10	3,743.50	
	36.70	0.00 3,670.10 36.70 3,670.10	

TOTAL TAXES DUE

\$3,670.10

Apply For Third Party Notification By: 12/15/2017

CHECK BOX [] AND RETURN ENTIRE BILL FOR RECEIPT

Bill No. 000506 2017 TOWN & COUNTY TAXES 044200 23.001-1-4.13 RECEIVER'S STUB Town of: Freedom Pay By: 01/31/2017 Bank Code 081 0.00 3,670.10 3,670.10 School: Yorkshire/pioneer 02/28/2017 36.70 3,670.10 3,706.80 Property Address: 1359 Cross Rd TOTAL TAXES DUE 03/31/2017 3,670.10 3,743.50 73.40 \$3,670.10

Haggerty James B 1359 Cross Rd Freedom, NY 14065



* For Fiscal Year 01/01/2017 to 12/31/2017

* Warrant Date 01/01/2017

Bill No. Sequence No.

000507 519

Page No.

1 of 1

MAKE CHECKS PAYABLE TO:

Freedom Tax Collector 1188 Eagle Street POB 89 Sandusky, NY 14133

716-492-0961 ext 1

TO PAY IN PERSON

1188 Eagle St Mon 9:00AM-1PM Wed noon-3PM (Jan only) Thurs 12-3PM (Jan only) & 6-8 Fri 9:00AM-1PM

Sat 9:00AM - Noon

Hagner William F Hagner Mary A 11696 Rte 98 Freedom, NY 14065

SWIS S/B/L ADDRESS & LEGAL DESCRIPTION & CK DIGIT

6.003-2-23 044200 Address: 11696 Rte 98 Town of: Freedom

Yorkshire/pioneer School:

NYS Tax & Finance School District Code: 270 - Mfg housing Roll Sect. 1

41,000

100.00

41.000

Parcel Acreage: 1.50 Account No.

Bank Code

Estimated State Aid:

CNTY 21,300,484

TOWN 92,000

PROPERTY TAXPAYER'S BILL OF RIGHTS

The Total Assessed Value of this property is:

The Uniform Percentage of Value used to establish assessments in your municipality was: The assessor estimates the Full Market Value of this property as of July 1, 2015 was:

If you feel your assessment is too high, you have the right to seek a reduction in the future. For further information, please talk to your assessor or go to www.cattco.org/real_property. Please note that the period for filing complaints on the above assessment has passed.

Value Tax Purpose Full Value Estimate Value Exemption Exemption Tax Purpose Full Value Estimate

PROPERTY TAX Taxing Purpose		Total Tax Levy	% Change From <u>Prior Year</u>	Taxable Assessed Value or Units	Rates per \$1000 or per Unit	Tax Amount
County Tax - 201	7	54,596,538	2.2	41,000.00	12.854959	527.05
Town Tax - 2017		486,474	0.5	41,000.00	4.152014	170.23
Arcade Fire	TOTAL	45,669	-13.8	41,000.00	.542396	22.24
If 65 or over, and this is your primary residence, you may be						
eligible for a Sr. C	itizen exemption	. You must apply by 3/1.				

Property description(s): 07 06 04

For more information, call your assessor at 716/492-0961

PENALTY SCHEDULE	Penaity/Interest	<u>Amount</u>	Total Due
Due By: 01/31/2017	0.00	719.52	719.52
02/28/2017	7.20	719.52	726.72
03/31/2017	14.39	719.52	733.91

TOTAL TAXES DUE

\$719.52

Apply For Third Party Notification By: 12/15/2017

CHECK BOX [] AND RETURN ENTIRE BILL FOR RECEIPT

Bill No. 2017 TOWN & COUNTY TAXES 000507 044200 RECEIVER'S STUB 6.003-2-23 Town of: Freedom Pay By: 01/31/2017 Bank Code 0.00 719.52 719.52 School: Yorkshire/pioneer 02/28/2017 7.20 719.52 726.72 Property Address: 11696 Rte 98 TOTAL TAXES DUE 03/31/2017 14.39 719.52 733.91 \$719.52

Hagner William F Hagner Mary A 11696 Rte 98 Freedom, NY 14065



* For Fiscal Year 01/01/2017 to 12/31/2017

* Warrant Date 01/01/2017

Bill No. Sequence No.

000508

Page No.

520 1 of 1

MAKE CHECKS PAYABLE TO:

Freedom Tax Collector 1188 Eagle Street POB 89 Sandusky, NY 14133

716-492-0961 ext 1

TO PAY IN PERSON

1188 Eagle St Mon 9:00AM-1PM Wed noon-3PM (Jan only) Thurs 12-3PM (Jan only) & 6-8 Fri 9:00AM-1PM

Sat 9:00AM - Noon

Halev Dianne M 1805 Cheney Rd Freedom, NY 14065

SWIS S/B/L ADDRESS & LEGAL DESCRIPTION & CK DIGIT

13.002-1-17.1 044200 Address: 1805 Cheney Rd Town of: Freedom

School: Yorkshire/pioneer

NYS Tax & Finance School District Code:

33,900

100.00

33,900

270 - Mfg housing Roll Sect. 1

4.83

Parcel Acreage: Account No.

Bank Code

Estimated State Aid:

CNTY 21,300,484

TOWN 92,000

PROPERTY TAXPAYER'S BILL OF RIGHTS

The Total Assessed Value of this property is:

For more information, call your assessor at 716/492-0961

The Uniform Percentage of Value used to establish assessments in your municipality was: The assessor estimates the Full Market Value of this property as of July 1, 2015 was:

If you feel your assessment is too high, you have the right to seek a reduction in the future. For further information, please talk to your assessor or go to www.cattco.org/real_property. Please note that the period for filing complaints on the above assessment has passed.

Value Tax Purpose Full Value Estimate Value Tax Purpose Exemption Exemption Full Value Estimate Aged C/t 16,950 COUNTY 16,950 TOWN 16,950 Aged C/t 16,950

PROPERTY TAX Taxing Purpose	KES	Total Tax Levy	% Change From <u>Prior Year</u>	Taxable Assessed Value or Units	Rates per \$1000 or per Unit	Tax Amount
County Tax - 2017	7	54,596,538	2.2	16,950.00	12.854959	217.89
Town Tax - 2017		486,474	0.5	16,950.00	4.152014	70.38
Arcade Fire	TOTAL	45,669	-13.8	33,900.00	.542396	18.39
If 65 or over, and this is your primary residence, you may be						
eligible for a Sr. Citizen exemption. You must apply by 3/1.						

Property description(s): 14 06 04

PENALTY SCHEDU	LE <u>Penalty/Interest</u>	<u>Amount</u>	Total Due
Due By: 01/31/2017	0.00	306.66	306.66
02/28/2017	3.07	306.66	309.73
03/31/2017	6.13	306.66	312.79

TOTAL TAXES DUE

\$306.66

Apply For Third Party Notification By: 12/15/2017

CHECK BOX [] AND RETURN ENTIRE BILL FOR RECEIPT

Bill No. 000508 2017 TOWN & COUNTY TAXES 044200 13.002-1-17.1 RECEIVER'S STUB Freedom Town of: Pay By: 01/31/2017 **Bank Code** 0.00 306.66 306.66 School: Yorkshire/pioneer 02/28/2017 3.07 306.66 309.73 Property Address: 1805 Cheney Rd TOTAL TAXES DUE 03/31/2017 306.66 312.79 6.13 \$306.66

Haley Dianne M 1805 Cheney Rd Freedom, NY 14065



* For Fiscal Year 01/01/2017 to 12/31/2017

Bill No. Sequence No.

000509

521

Page No. 1 of 1

MAKE CHECKS PAYABLE TO:

* Warrant Date 01/01/2017

Freedom Tax Collector 1188 Eagle Street POB 89 Sandusky, NY 14133

716-492-0961 ext 1

TO PAY IN PERSON

1188 Eagle St Mon 9:00AM-1PM Wed noon-3PM (Jan only) Thurs 12-3PM (Jan only) & 6-8 Fri 9:00AM-1PM Sat 9:00AM - Noon

Halev Lawrence E 10413 Delevan Elton Rd Delevan, NY 14042

SWIS S/B/L ADDRESS & LEGAL DESCRIPTION & CK DIGIT

14.005-2-49 044200

Address: Rte 98 Town of: Freedom

School: Yorkshire/pioneer

NYS Tax & Finance School District Code:

3,800

3,800

100.00

314 - Rural vac<10 Roll Sect. 1 **Parcel Dimensions:** 269.50 X 94.20

Account No. 1296

Estimated State Aid:

Bank Code

CNTY 21,300,484

TOWN 92,000

PROPERTY TAXPAYER'S BILL OF RIGHTS

The Total Assessed Value of this property is:

For more information, call your assessor at 716/492-0961

The Uniform Percentage of Value used to establish assessments in your municipality was:

The assessor estimates the Full Market Value of this property as of July 1, 2015 was:

If you feel your assessment is too high, you have the right to seek a reduction in the future. For further information, please talk to your assessor or go to www.cattco.org/real_property. Please note that the period for filing complaints on the above assessment has passed.

Value Tax Purpose Full Value Estimate Value Exemption Exemption Tax Purpose Full Value Estimate

PROPERTY TAXES		% Change From	Taxable Assessed Value or Units	Rates per \$1000		
Taxing Purpose		Total Tax Levy	Prior Year		or per Unit	Tax Amount
County Tax - 2017		54,596,538	2.2	3,800.00	12.854959	48.85
Town Tax - 2017		486,474	0.5	3,800.00	4.152014	15.78
Arcade Fire	TOTAL	45,669	-13.8	3,800.00	.542396	2.06
Light	TOTAL	2,500	0.0	3,800.00	.249813	0.95
If 65 or over, and this is your primary residence, you may be						
eligible for a Sr. Citizen exemption. You must apply by 3/1.						

Property description(s): 38 06 03

PENALTY SCHEDULE	renaity/interest	Amount	Total Due
Due By: 01/31/2017	0.00	67.64	67.64
02/28/2017	0.68	67.64	68.32
03/31/2017	1.35	67.64	68.99

TOTAL TAXES DUE

\$67.64

Apply For Third Party Notification By: 12/15/2017

CHECK BOX [] AND RETURN ENTIRE BILL FOR RECEIPT

Bill No. 000509 2017 TOWN & COUNTY TAXES 044200 RECEIVER'S STUB 14.005-2-49 Town of: Freedom Pay By: 01/31/2017 **Bank Code** 0.00 67.64 67.64 School: Yorkshire/pioneer 02/28/2017 0.68 67.64 68.32 Property Address: TOTAL TAXES DUE Rte 98 03/31/2017 67.64 68.99 1.35 \$67.64

Haley Lawrence E 10413 Delevan Elton Rd Delevan, NY 14042



* For Fiscal Year 01/01/2017 to 12/31/2017

* Warrant Date 01/01/2017

Bill No. Sequence No.

000510

522

Page No. 1 of 1

MAKE CHECKS PAYABLE TO:

Freedom Tax Collector 1188 Eagle Street POB 89

1188 Eagle St Mon 9:00AM-1PM Wed noon-3PM (Jan only) Sandusky, NY 14133 Thurs 12-3PM (Jan only) & 6-8 Fri 9:00AM-1PM 716-492-0961 ext 1 Sat 9:00AM - Noon

Haley Lawrence E II

Haley Susan 10413 Delevan-Elton Rd Delevan, NY 14042

SWIS S/B/L ADDRESS & LEGAL DESCRIPTION & CK DIGIT

14.005-2-26 044200 Address: 11426 Rte 98 Town of: Freedom

Yorkshire/pioneer School:

NYS Tax & Finance School District Code:

144,000

449 - Other Storag Roll Sect. 1 1.17

Parcel Acreage: Account No.

Estimated State Aid:

Bank Code

CNTY 21,300,484

TOWN 92,000

PROPERTY TAXPAYER'S BILL OF RIGHTS

The Total Assessed Value of this property is:

The Uniform Percentage of Value used to establish assessments in your municipality was: 100.00 The assessor estimates the Full Market Value of this property as of July 1, 2015 was: 144,000

TO PAY IN PERSON

If you feel your assessment is too high, you have the right to seek a reduction in the future. For further information, please talk to your assessor or go to www.cattco.org/real_property. Please note that the period for filing complaints on the above assessment has passed.

For more information, call your assessor at 716/492-0961

Value Tax Purpose Full Value Estimate Value Exemption Exemption Tax Purpose Full Value Estimate

PROPERTY TAX Taxing Purpose	<u>ES</u>	Total Tax Levy	% Change From Prior Year	Taxable Assessed Value or Units	Rates per \$1000 or per Unit	Tax Amount
County Tax - 2017		54,596,538	2.2	144.000.00	12.854959	1,851.11
County Tax - 2017		34,390,336	2.2	144,000.00	12.034939	1,651.11
Town Tax - 2017		486,474	0.5	144,000.00	4.152014	597.89
Arcade Fire	TOTAL	45,669	-13.8	144,000.00	.542396	78.11
Light	TOTAL	2,500	0.0	144,000.00	.249813	35.97
If 65 or over, and this is your primary residence, you may be						
eligible for a Sr. Citizen exemption. You must apply by 3/1.						

Property description(s): 38 06 03

Penalty/Interest	<u>Amount</u>	Total Due	
0.00	2,563.08	2,563.08	
25.63	2,563.08	2,588.71	
51.26	2,563.08	2,614.34	
	0.00 25.63	0.00 2,563.08 25.63 2,563.08	

TOTAL TAXES DUE

\$2,563.08

Apply For Third Party Notification By: 12/15/2017

CHECK BOX [] AND RETURN ENTIRE BILL FOR RECEIPT

Bill No. 2017 TOWN & COUNTY TAXES 000510 044200 RECEIVER'S STUB 14.005-2-26 Town of: Freedom Pay By: 01/31/2017 **Bank Code** 0.00 2,563.08 2,563.08 School: Yorkshire/pioneer 02/28/2017 25.63 2,563.08 2,588.71 Property Address: 11426 Rte 98 TOTAL TAXES DUE 03/31/2017 51.26 2,563.08 2,614.34 \$2,563.08

Haley Lawrence E II Haley Susan 10413 Delevan-Elton Rd Delevan, NY 14042



* For Fiscal Year 01/01/2017 to 12/31/2017

* Warrant Date 01/01/2017

Bill No. Sequence No.

000511

Page No.

523 1 of 1

MAKE CHECKS PAYABLE TO:

Freedom Tax Collector 1188 Eagle Street POB 89 Sandusky, NY 14133

716-492-0961 ext 1

1188 Eagle St Mon 9:00AM-1PM Wed noon-3PM (Jan only) Thurs 12-3PM (Jan only) & 6-8 Fri 9:00AM-1PM

TO PAY IN PERSON

Sat 9:00AM - Noon

Town of: Freedom Yorkshire/pioneer School:

22.002-1-29.5

NYS Tax & Finance School District Code: 314 - Rural vac<10 Roll Sect. 1

9,500

Delevan-Elton Rd

SWIS S/B/L ADDRESS & LEGAL DESCRIPTION & CK DIGIT

Parcel Acreage: 1.90 Account No.

Bank Code

Halev Lawrence E II 10413 Delevan-Elton Rd Delevan, NY 14042

044200

Address:

CNTY 21,300,484 **Estimated State Aid:**

TOWN 92,000

PROPERTY TAXPAYER'S BILL OF RIGHTS The Total Assessed Value of this property is:

The Uniform Percentage of Value used to establish assessments in your municipality was: 100.00 The assessor estimates the Full Market Value of this property as of July 1, 2015 was: 9,500

If you feel your assessment is too high, you have the right to seek a reduction in the future. For further information, please talk to your assessor or go to www.cattco.org/real_property. Please note that the period for filing complaints on the above assessment has passed.

Value Tax Purpose Full Value Estimate Value Exemption Exemption Tax Purpose Full Value Estimate

PROPERTY TAXE	<u>es</u>		% Change From	Taxable Assessed Value or Units	Rates per \$1000		
Taxing Purpose		Total Tax Levy	Prior Year	Tunus Tabbesseu Vunue of China	or per Unit	Tax Amount	
County Tax - 2017		54,596,538	2.2	9,500.00	12.854959	122.12	
Town Tax - 2017		486,474	0.5	9,500.00	4.152014	39.44	
Delevan Fire	TOTAL	10,000	0.0	9,500.00	.422232	4.01	
If 65 or over, and this is your primary residence, you may be							
eligible for a Sr. Citizen exemption. You must apply by 3/1.							
For more information	For more information, call your assessor at 716/492-0961						

Property description(s): 26 06 04

PENALTY SCHEDULE	renaity/interest	Amount	Total Due	7	
Due By: 01/31/2017	0.00	165.57	165.57	I	
02/28/2017	1.66	165.57	167.23		
03/31/2017	3.31	165.57	168.88		

TOTAL TAXES DUE

\$165.57

Apply For Third Party Notification By: 12/15/2017

CHECK BOX [] AND RETURN ENTIRE BILL FOR RECEIPT

Bill No. 2017 TOWN & COUNTY TAXES 000511 044200 22.002-1-29.5 RECEIVER'S STUB Freedom Town of: Pay By: 01/31/2017 **Bank Code** 0.00 165.57 165.57 School: Yorkshire/pioneer 02/28/2017 1.66 165.57 167.23 Property Address: TOTAL TAXES DUE Delevan-Elton Rd 03/31/2017 165.57 168.88 3.31 \$165.57

Haley Lawrence E II 10413 Delevan-Elton Rd Delevan, NY 14042



* For Fiscal Year 01/01/2017 to 12/31/2017

* Warrant Date 01/01/2017

Bill No. Sequence No.

000512 524

Page No. 1 of 1

MAKE CHECKS PAYABLE TO:

Freedom Tax Collector 1188 Eagle Street POB 89 Sandusky, NY 14133

TO PAY IN PERSON 1188 Eagle St Mon 9:00AM-1PM Wed noon-3PM (Jan only)

Thurs 12-3PM (Jan only) & 6-8

Fri 9:00AM-1PM 716-492-0961 ext 1 Sat 9:00AM - Noon

> Halev Lawrence E Ii 10413 Delevan Elton Rd Delevan, NY 14042

SWIS S/B/L ADDRESS & LEGAL DESCRIPTION & CK DIGIT

22.002-1-31.2 044200

Address: 10413 Delevan-Elton Rd

Town of: Freedom

School: Yorkshire/pioneer

NYS Tax & Finance School District Code:

109,300

100.00

109,300

710 - Manufacture Roll Sect. 1

Parcel Acreage:

Account No.

Bank Code

CNTY 21,300,484 **Estimated State Aid:**

1.65

TOWN 92,000

PROPERTY TAXPAYER'S BILL OF RIGHTS

The Total Assessed Value of this property is:

The Uniform Percentage of Value used to establish assessments in your municipality was: The assessor estimates the Full Market Value of this property as of July 1, 2015 was:

If you feel your assessment is too high, you have the right to seek a reduction in the future. For further information, please talk to your assessor or go to www.cattco.org/real_property. Please note that the period for filing complaints

on the above assessment has passed.

For more information, call your assessor at 716/492-0961

Value Tax Purpose Full Value Estimate Value Exemption Exemption Tax Purpose Full Value Estimate

PROPERTY TAXES			% Change From	Taxable Assessed Value or Units	Rates per \$1000	
Taxing Purpose		Total Tax Levy	Prior Year		or per Unit	Tax Amount
County Tax - 2017		54,596,538	2.2	109,300.00	12.854959	1,405.05
Town Tax - 2017		486,474	0.5	109,300.00	4.152014	453.82
Delevan Fire	TOTAL	10,000	0.0	109,300.00	.422232	46.15
If 65 or over, and this is your primary residence, you may be						
eligible for a Sr. Citiz	en exemption	. You must apply by 3/1.				

Property description(s): 26 06 04

Ff 460.00

Due
05.02
24.07
43.12
)

TOTAL TAXES DUE

\$1,905.02

Apply For Third Party Notification By: 12/15/2017

CHECK BOX [] AND RETURN ENTIRE BILL FOR RECEIPT

2017 TOWN & COUNTY TAXES RECEIVER'S STUB

1,905.02 Bank Code Pay By: 01/31/2017 0.00 1,905.02 02/28/2017 19.05 1,905.02

1,924.07 03/31/2017 38.10 1,905.02 1,943.12

TOTAL TAXES DUE

044200 22.002-1-31.2

Bill No.

\$1,905.02

000512

Haley Lawrence E Ii 10413 Delevan Elton Rd Delevan, NY 14042

Town of:

School:

Property Address:

Freedom

Yorkshire/pioneer

10413 Delevan-Elton Rd



* For Fiscal Year 01/01/2017 to 12/31/2017

* Warrant Date 01/01/2017

Bill No. Sequence No.

5.10

000513 525

Page No. 1 of 1

MAKE CHECKS PAYABLE TO:

Freedom Tax Collector 1188 Eagle Street POB 89 Sandusky, NY 14133

1188 Eagle St Mon 9:00AM-1PM Wed noon-3PM (Jan only) Thurs 12-3PM (Jan only) & 6-8 Fri 9:00AM-1PM 716-492-0961 ext 1 Sat 9:00AM - Noon

> Haley Lawrence E III Haley Monica L 31 East Main St Arcade, NY 14009

SWIS S/B/L ADDRESS & LEGAL DESCRIPTION & CK DIGIT

22.002-3-4.34 044200

Address: 1926 Cheeseman Hill Rd

Town of: Freedom

School: Yorkshire/pioneer

NYS Tax & Finance School District Code:

314 - Rural vac<10 Roll Sect. 1

Parcel Acreage: Account No.

Bank Code

CNTY 21,300,484 **Estimated State Aid:**

19,000

TOWN 92,000

PROPERTY TAXPAYER'S BILL OF RIGHTS

The Total Assessed Value of this property is:

For more information, call your assessor at 716/492-0961

The Uniform Percentage of Value used to establish assessments in your municipality was: 100.00 The assessor estimates the Full Market Value of this property as of July 1, 2015 was: 19,000

TO PAY IN PERSON

If you feel your assessment is too high, you have the right to seek a reduction in the future. For further information, please talk to your assessor or go to www.cattco.org/real_property. Please note that the period for filing complaints on the above assessment has passed.

Value Tax Purpose Full Value Estimate Value Exemption Exemption Tax Purpose Full Value Estimate

PROPERTY TAXES			% Change From	Taxable Assessed Value or Units	Rates per \$1000	
Taxing Purpose		Total Tax Levy	Prior Year		or per Unit	Tax Amount
County Tax - 2017		54,596,538	2.2	19,000.00	12.854959	244.24
Town Tax - 2017		486,474	0.5	19,000.00	4.152014	78.89
Delevan Fire	TOTAL	10,000	0.0	19,000.00	.422232	8.02
If 65 or over, and this is your primary residence, you may be						
eligible for a Sr. Citizen exemption. You must apply by 3/1.						

Property description(s): 10 06 04

Penalty/Interest	<u>Amount</u>	<u> 1 otai Due</u>
0.00	331.15	331.15
3.31	331.15	334.46
6.62	331.15	337.77
	0.00 3.31	0.00 331.15 3.31 331.15

TOTAL TAXES DUE

\$331.15

Apply For Third Party Notification By: 12/15/2017

CHECK BOX [] AND RETURN ENTIRE BILL FOR RECEIPT

Bill No. 000513 2017 TOWN & COUNTY TAXES 044200 22.002-3-4.34 RECEIVER'S STUB Town of: Freedom 331.15 Bank Code Pay By: 01/31/2017 0.00 331.15 School: Yorkshire/pioneer 02/28/2017 3.31 331.15 334.46 Property Address: TOTAL TAXES DUE 1926 Cheeseman Hill Rd 03/31/2017 331.15 337.77 6.62 \$331.15

Haley Lawrence E III Haley Monica L 31 East Main St Arcade, NY 14009



* For Fiscal Year 01/01/2017 to 12/31/2017

* Warrant Date 01/01/2017

Bill No. Sequence No. Page No.

000514 526

1 of 1

MAKE CHECKS PAYABLE TO:

Freedom Tax Collector 1188 Eagle Street POB 89 Sandusky, NY 14133

716-492-0961 ext 1

TO PAY IN PERSON

Sat 9:00AM - Noon

1188 Eagle St Mon 9:00AM-1PM Wed noon-3PM (Jan only) Thurs 12-3PM (Jan only) & 6-8 Fri 9:00AM-1PM

Halford Levi W. Halford Erica L. 11757 Sparks Rd Freedom, NY 14065

SWIS S/B/L ADDRESS & LEGAL DESCRIPTION & CK DIGIT

6.003-1-9.1 044200

Address: 11757 Sparks Rd

Town of: Freedom

School: Yorkshire/pioneer

NYS Tax & Finance School District Code:

108,300

100.00

108,300

240 - Rural res Roll Sect. 1

Parcel Acreage: 10.15 Account No. 0068 **Bank Code** 017

Estimated State Aid:

CNTY 21,300,484

TOWN 92,000

PROPERTY TAXPAYER'S BILL OF RIGHTS

The Total Assessed Value of this property is:

The Uniform Percentage of Value used to establish assessments in your municipality was: The assessor estimates the Full Market Value of this property as of July 1, 2015 was:

If you feel your assessment is too high, you have the right to seek a reduction in the future. For further information, please talk to your assessor or go to www.cattco.org/real_property. Please note that the period for filing complaints

on the above assessment has passed.

Exemption	<u>Value Tax Purpose</u> <u>Full Value Estimate</u>	Exemption	<u>Value</u> <u>Tax Purpose</u> <u>Full Value Estimate</u>
Vetdis Cts	5,415 CO/TOWN/SCH 5,415	Vetcom Cts	20,000 CO/TOWN/SCH 20,000

PROPERTY TAXE Taxing Purpose	<u>ES</u>	Total Tax Levy	% Change From <u>Prior Year</u>	Taxable Assessed Value or Units	Rates per \$1000 or per Unit	Tax Amount
County Tax - 2017		54,596,538	2.2	82,885.00	12.854959	1,065.48
Town Tax - 2017		486,474	0.5	82,885.00	4.152014	344.14
Arcade Fire	TOTAL	45,669	-13.8	108,300.00	.542396	58.74
If 65 or over, and this is your primary residence, you may be						
eligible for a Sr. Citizen exemption. You must apply by 3/1.						
For more information	n, call your ass	essor at 716/492-0961				

Property description(s): 07 06 04

Penalty/Interest	<u>Amount</u>	Total Due
0.00	1,468.36	1,468.36
14.68	1,468.36	1,483.04
29.37	1,468.36	1,497.73
	0.00 14.68	0.00 1,468.36 14.68 1,468.36

TOTAL TAXES DUE

\$1,468.36

Apply For Third Party Notification By: 12/15/2017

CHECK BOX [] AND RETURN ENTIRE BILL FOR RECEIPT

Bill No. 000514 2017 TOWN & COUNTY TAXES 044200 RECEIVER'S STUB 6.003-1-9.1 Town of: Freedom Pay By: 01/31/2017 Bank Code 017 0.00 1.468.36 1,468.36 School: Yorkshire/pioneer 02/28/2017 14.68 1,468.36 1,483.04 Property Address: TOTAL TAXES DUE 11757 Sparks Rd 03/31/2017 29.37 1,468.36 1,497.73 \$1,468.36

Halford Levi W. Halford Erica L. 11757 Sparks Rd Freedom, NY 14065



* For Fiscal Year 01/01/2017 to 12/31/2017

* Warrant Date 01/01/2017

Bill No. Sequence No. Page No.

000515 527

1 of 1

MAKE CHECKS PAYABLE TO:

Freedom Tax Collector 1188 Eagle Street POB 89 Sandusky, NY 14133

Wed noon-3PM (Jan only) Thurs 12-3PM (Jan only) & 6-8 Fri 9:00AM-1PM Sat 9:00AM - Noon

716-492-0961 ext 1

Hallock Karen F 11172 Maple Grove Rd Freedom, NY 14065

SWIS S/B/L ADDRESS & LEGAL DESCRIPTION & CK DIGIT

14.001-3-33 044200

Address: 11172 Maple Grove Rd

Town of: Freedom

School: Yorkshire/pioneer

NYS Tax & Finance School District Code:

75,000

210 - 1 Family Res Roll Sect. 1

Parcel Acreage: 9.45

Account No. 0281 **Bank Code** 017

Estimated State Aid:

CNTY 21,300,484

TOWN 92,000

PROPERTY TAXPAYER'S BILL OF RIGHTS The Total Assessed Value of this property is:

The Uniform Percentage of Value used to establish assessments in your municipality was: 100.00 The assessor estimates the Full Market Value of this property as of July 1, 2015 was: 75,000

TO PAY IN PERSON

1188 Eagle St Mon 9:00AM-1PM

If you feel your assessment is too high, you have the right to seek a reduction in the future. For further information, please talk to your assessor or go to www.cattco.org/real_property. Please note that the period for filing complaints

on the above assessment has passed.

on the above as	sessment na	is passeu.					
Exemption	Value	Tax Purpose	Full Value Estimate	Exemption _	Value	Tax Purpose	Full Value Estimate

PROPERTY TAXES Taxing Purpose	<u>S</u>	<u>Total Tax Levy</u>	% Change From <u>Prior Year</u>	Taxable Assessed Value or Units	Rates per \$1000 or per Unit	Tax Amount
County Tax - 2017		54,596,538	2.2	75,000.00	12.854959	964.12
Town Tax - 2017		486,474	0.5	75,000.00	4.152014	311.40
Arcade Fire	TOTAL	45,669	-13.8	75,000.00	.542396	40.68
If 65 or over, and this is your primary residence, you may be						
eligible for a Sr. Citize	en exemption.	You must apply by 3/1.				
For more information.	call your asse	essor at 716/492-0961				

Property description(s): 37 06 03

PENALTY SCHEDULE	Penaity/Interest	<u>Amount</u>	Total Due	T
Due By: 01/31/2017	0.00	1,316.20	1,316.20	T
02/28/2017	13.16	1,316.20	1,329.36	
03/31/2017	26.32	1,316.20	1,342.52	

OTAL TAXES DUE

\$1,316.20

Apply For Third Party Notification By: 12/15/2017

CHECK BOX [] AND RETURN ENTIRE BILL FOR RECEIPT

Bill No. 000515 2017 TOWN & COUNTY TAXES 044200 14.001-3-33 RECEIVER'S STUB Town of: Freedom Pay By: 01/31/2017 Bank Code 017 0.00 1.316.20 1,316,20 School: Yorkshire/pioneer 02/28/2017 13.16 1,316.20 1,329.36 Property Address: TOTAL TAXES DUE 11172 Maple Grove Rd 26.32 1,342.52 03/31/2017 1,316.20 \$1,316.20

Hallock Karen F 11172 Maple Grove Rd Freedom, NY 14065



* For Fiscal Year 01/01/2017 to 12/31/2017

* Warrant Date 01/01/2017

Bill No. Sequence No.

000516

Page No.

528 1 of 1

MAKE CHECKS PAYABLE TO:

Freedom Tax Collector 1188 Eagle Street POB 89 Sandusky, NY 14133

716-492-0961 ext 1

TO PAY IN PERSON

1188 Eagle St Mon 9:00AM-1PM Wed noon-3PM (Jan only) Thurs 12-3PM (Jan only) & 6-8

Fri 9:00AM-1PM Sat 9:00AM - Noon

Halteman Louis W Halteman Leona G 10491 Maple Grove Rd Delevan, NY 14042

SWIS S/B/L ADDRESS & LEGAL DESCRIPTION & CK DIGIT

14.003-1-29 044200

Address: 10491 Maple Grove Rd

Town of: Freedom

School: Yorkshire/pioneer

NYS Tax & Finance School District Code:

125,000

100.00

125,000

210 - 1 Family Res Roll Sect. 1

Parcel Acreage: Account No.

Bank Code

CNTY 21,300,484 **Estimated State Aid:**

2.61

TOWN 92,000

PROPERTY TAXPAYER'S BILL OF RIGHTS

The Total Assessed Value of this property is:

The Uniform Percentage of Value used to establish assessments in your municipality was: The assessor estimates the Full Market Value of this property as of July 1, 2015 was:

If you feel your assessment is too high, you have the right to seek a reduction in the future. For further information, please talk to your assessor or go to www.cattco.org/real_property. Please note that the period for filing complaints on the above assessment has passed.

Value Tax Purpose Full Value Estimate Value Exemption Exemption Tax Purpose Full Value Estimate

PROPERTY TAXI	E <u>S</u>		% Change From	Taxable Assessed Value or Units	Rates per \$1000	
Taxing Purpose		Total Tax Levy	Prior Year	Tunuse Tablessed Value of Chills	or per Unit	Tax Amount
County Tax - 2017		54,596,538	2.2	125,000.00	12.854959	1,606.87
Town Tax - 2017		486,474	0.5	125,000.00	4.152014	519.00
Arcade Fire	TOTAL	45,669	-13.8	125,000.00	.542396	67.80
If 65 or over, and this is your primary residence, you may be						
eligible for a Sr. Cit	izen exemption.	You must apply by 3/1.				
For more information	on, call your asso	essor at 716/492-0961				

Property description(s): 03 06 04

renaity/interest	Amount	10tal Due
0.00	2,193.67	2,193.67
21.94	2,193.67	2,215.61
43.87	2,193.67	2,237.54
	0.00 21.94	0.00 2,193.67 21.94 2,193.67

TOTAL TAXES DUE

\$2,193.67

Apply For Third Party Notification By: 12/15/2017

CHECK BOX [] AND RETURN ENTIRE BILL FOR RECEIPT

Bill No. 000516 2017 TOWN & COUNTY TAXES 044200 RECEIVER'S STUB 14.003-1-29 Town of: Freedom Pay By: 01/31/2017 **Bank Code** 0.00 2.193.67 2.193.67 School: Yorkshire/pioneer 02/28/2017 21.94 2,193.67 2,215.61 Property Address: 10491 Maple Grove Rd TOTAL TAXES DUE 03/31/2017 2,193.67 2,237.54 43.87 \$2,193.67

Halteman Louis W Halteman Leona G 10491 Maple Grove Rd Delevan, NY 14042



* For Fiscal Year 01/01/2017 to 12/31/2017

* Warrant Date 01/01/2017

Bill No. Sequence No.

000517 529

Page No. 1 of 1

MAKE CHECKS PAYABLE TO:

Freedom Tax Collector 1188 Eagle Street POB 89 Sandusky, NY 14133

TO PAY IN PERSON

1188 Eagle St Mon 9:00AM-1PM Wed noon-3PM (Jan only) Thurs 12-3PM (Jan only) & 6-8 Fri 9:00AM-1PM

716-492-0961 ext 1

Sat 9:00AM - Noon

Hamilton Deanne C

11759 Brown School House Rd

Freedom, NY 14065

SWIS S/B/L ADDRESS & LEGAL DESCRIPTION & CK DIGIT

5.004-1-15.8 044200

Address: 11759 Brown School House Rd

Town of: Freedom

School: Yorkshire/pioneer

NYS Tax & Finance School District Code:

143,500

100.00

143,500

210 - 1 Family Res Roll Sect. 1

Parcel Acreage: 4.70

Account No.

Bank Code

CNTY 21,300,484 **Estimated State Aid:**

TOWN 92,000

PROPERTY TAXPAYER'S BILL OF RIGHTS

The Total Assessed Value of this property is:

The Uniform Percentage of Value used to establish assessments in your municipality was: The assessor estimates the Full Market Value of this property as of July 1, 2015 was:

If you feel your assessment is too high, you have the right to seek a reduction in the future. For further information, please talk to your assessor or go to www.cattco.org/real_property. Please note that the period for filing complaints

on the above assessment has passed.

Exemption	Value	Tax Purpose	Full Value Estimate	Exemption	Value	Tax Purpose	Full Value Estimate
------------------	-------	-------------	---------------------	------------------	-------	-------------	---------------------

PROPERTY TAXE Taxing Purpose	<u>ES</u>	Total Tax Levy	% Change From <u>Prior Year</u>	Taxable Assessed Value or Units	Rates per \$1000 or per Unit	Tax Amount
County Tax - 2017		54.596.538	2.2	143.500.00	12.854959	1,844.69
Town Tax - 2017		486,474	0.5	143,500.00	4.152014	595.81
10wii 1ax - 2017		460,474	0.3	145,500.00	4.132014	393.81
Arcade Fire	TOTAL	45,669	-13.8	143,500.00	.542396	77.83
If 65 or over, and this is your primary residence, you may be						
eligible for a Sr. Citi	izen exemption.	You must apply by 3/1.				
For more informatio	n, call your asse	essor at 716/492-0961				

Property description(s): 07/15 06 04

PENALTY SCHEDULE	renaity/interest	Amount	1 otal Due
Due By: 01/31/2017	0.00	2,518.33	2,518.33
02/28/2017	25.18	2,518.33	2,543.51
03/31/2017	50.37	2,518.33	2,568.70

TOTAL TAXES DUE

\$2,518.33

Apply For Third Party Notification By: 12/15/2017

CHECK BOX [] AND RETURN ENTIRE BILL FOR RECEIPT

Bill No. 000517 2017 TOWN & COUNTY TAXES 044200 5.004-1-15.8 RECEIVER'S STUB Freedom Town of: Pay By: 01/31/2017 **Bank Code** 0.00 2.518.33 2,518.33 School: Yorkshire/pioneer 02/28/2017 25.18 2,518.33 2,543.51 Property Address: 11759 Brown School House Rd TOTAL TAXES DUE 03/31/2017 50.37 2,568.70 2.518.33 \$2,518.33

Hamilton Deanne C 11759 Brown School House Rd Freedom, NY 14065



* For Fiscal Year 01/01/2017 to 12/31/2017

* Warrant Date 01/01/2017

Bill No. Sequence No.

16.35

000518

Page No.

530 1 of 1

MAKE CHECKS PAYABLE TO:

Freedom Tax Collector 1188 Eagle Street POB 89 Sandusky, NY 14133

716-492-0961 ext 1

TO PAY IN PERSON

Sat 9:00AM - Noon

1188 Eagle St Mon 9:00AM-1PM Wed noon-3PM (Jan only) Thurs 12-3PM (Jan only) & 6-8 Fri 9:00AM-1PM

Hammer Joanne Venture John P 12100 Allen Rd Chaffee, NY 14030

SWIS S/B/L ADDRESS & LEGAL DESCRIPTION & CK DIGIT

044200 5.004-1-11.1

Address: 11714 Bixby Hill Rd

Town of: Freedom

Yorkshire/pioneer School:

NYS Tax & Finance School District Code:

43,300

100.00

43,300

Roll Sect. 1 270 - Mfg housing

Parcel Acreage: Account No.

Bank Code

Estimated State Aid:

CNTY 21,300,484

TOWN 92,000

PROPERTY TAXPAYER'S BILL OF RIGHTS

The Total Assessed Value of this property is: The Uniform Percentage of Value used to establish assessments in your municipality was:

The assessor estimates the Full Market Value of this property as of July 1, 2015 was:

If you feel your assessment is too high, you have the right to seek a reduction in the future. For further information, please talk to your assessor or go to www.cattco.org/real_property. Please note that the period for filing complaints on the above assessment has passed.

Exemption	Value	Tax Purpose	Full Value Estimate	Exemption	Value	Tax Purpose	Full Value Estimate
------------------	-------	-------------	---------------------	------------------	-------	-------------	---------------------

PROPERTY TAXES		% Change From	Taxable Assessed Value or Units	Rates per \$1000	
Taxing Purpose	Total Tax Levy	Prior Year		or per Unit	Tax Amount
County Tax - 2017	54,596,538	2.2	43,300.00	12.854959	556.62
Town Tax - 2017	486,474	0.5	43,300.00	4.152014	179.78
Arcade Fire TO	OTAL 45,669	-13.8	43,300.00	.542396	23.49
If 65 or over, and this is y	our primary residence, you may be				
eligible for a Sr. Citizen e	exemption. You must apply by 3/1.				
For more information, cal	1 your assessor at 716/492-0961				

Property description(s): 23 06 04

PENALTY SCHEDULE	Penalty/Interest	<u>Amount</u>	Total Due
Due By: 01/31/2017	0.00	759.89	759.89
02/28/2017	7.60	759.89	767.49
03/31/2017	15.20	759.89	775.09

TOTAL TAXES DUE

\$759.89

Apply For Third Party Notification By: 12/15/2017



CHECK BOX [] AND RETURN ENTIRE BILL FOR RECEIPT

		2017 TOWN	& COUNTY TA	XES		Bill No.	000518
Town of:	Freedom	RECEIVE	R'S STUB			044200	5.004-1-11.1
School:	Yorkshire/pioneer	Pay By: 01/31/2017	0.00	759.89	759.89	Bank Code	•
Property Address:	11714 Bixby Hill Rd	02/28/2017	7.60	759.89	767.49	TOTAL T	TAXES DUE
	Ž	03/31/2017	15.20	759.89	775.09	-	\$759.89

Hammer Joanne Venture John P 12100 Allen Rd Chaffee, NY 14030



* For Fiscal Year 01/01/2017 to 12/31/2017

* Warrant Date 01/01/2017

Bill No. Sequence No.

000519

532

Page No. 1 of 1

MAKE CHECKS PAYABLE TO:

Freedom Tax Collector 1188 Eagle Street POB 89 Sandusky, NY 14133

716-492-0961 ext 1

TO PAY IN PERSON

1188 Eagle St Mon 9:00AM-1PM Wed noon-3PM (Jan only) Thurs 12-3PM (Jan only) & 6-8

Fri 9:00AM-1PM Sat 9:00AM - Noon

Hanson Beverly 10354 Marble Springs Rd Delevan, NY 14042

SWIS S/B/L ADDRESS & LEGAL DESCRIPTION & CK DIGIT

22.002-2-23 044200

Address: 10354 Marble Springs Rd

Town of: Freedom

School: Yorkshire/pioneer

NYS Tax & Finance School District Code:

91,600

100.00

91,600

210 - 1 Family Res Roll Sect. 1 **Parcel Dimensions:** 94.00 X 105.00

Account No. 0156

Bank Code 017

Estimated State Aid:

CNTY 21,300,484

TOWN 92,000

PROPERTY TAXPAYER'S BILL OF RIGHTS

The Total Assessed Value of this property is:

The Uniform Percentage of Value used to establish assessments in your municipality was: The assessor estimates the Full Market Value of this property as of July 1, 2015 was:

If you feel your assessment is too high, you have the right to seek a reduction in the future. For further information, please talk to your assessor or go to www.cattco.org/real_property. Please note that the period for filing complaints on the above assessment has passed.

Value Tax Purpose Full Value Estimate Value Exemption Exemption Tax Purpose Full Value Estimate

PROPERTY TAXE Taxing Purpose	E <u>S</u>	Total Tax Levy	% Change From Prior Year	Taxable Assessed Value or Units	Rates per \$1000 or per Unit	Tax Amount
						
County Tax - 2017		54,596,538	2.2	91,600.00	12.854959	1,177.51
Town Tax - 2017		486,474	0.5	91,600.00	4.152014	380.32
Delevan Fire	TOTAL	10,000	0.0	91,600.00	.422232	38.68
If 65 or over, and this is your primary residence, you may be						
eligible for a Sr. Citi	izen exemption	You must apply by 3/1.				
For more informatio	n, call your ass	sessor at 716/492-0961				

Property description(s): 18 06 04

PENALTY SCHEDULE	renaity/interest	Amount	1 otal Due
Due By: 01/31/2017	0.00	1,596.51	1,596.51
02/28/2017	15.97	1,596.51	1,612.48
03/31/2017	31.93	1,596.51	1,628.44

TOTAL TAXES DUE

\$1,596.51

Apply For Third Party Notification By: 12/15/2017

CHECK BOX [] AND RETURN ENTIRE BILL FOR RECEIPT

Bill No. 000519 2017 TOWN & COUNTY TAXES 044200 22.002-2-23 RECEIVER'S STUB Town of: Freedom Pay By: 01/31/2017 Bank Code 017 0.00 1.596.51 1,596.51 School: Yorkshire/pioneer 02/28/2017 15.97 1,596.51 1,612.48 Property Address: TOTAL TAXES DUE 10354 Marble Springs Rd 31.93 1,596.51 1,628.44 03/31/2017 \$1,596.51

Hanson Beverly 10354 Marble Springs Rd Delevan, NY 14042



* For Fiscal Year 01/01/2017 to 12/31/2017

* Warrant Date 01/01/2017

Bill No. Sequence No.

000520

Page No. 1 of 1

533

MAKE CHECKS PAYABLE TO:

Freedom Tax Collector 1188 Eagle Street POB 89 Sandusky, NY 14133

716-492-0961 ext 1

TO PAY IN PERSON

Sat 9:00AM - Noon

1188 Eagle St Mon 9:00AM-1PM Wed noon-3PM (Jan only) Thurs 12-3PM (Jan only) & 6-8 Fri 9:00AM-1PM

Hanson Tonva L 3276 Williams Dr Delevan, NY 14042

SWIS S/B/L ADDRESS & LEGAL DESCRIPTION & CK DIGIT

044200 14.003-1-9.3 Address: 873 Phillippi Rd Town of: Freedom

School: Yorkshire/pioneer

NYS Tax & Finance School District Code:

10,000

100.00

10,000

314 - Rural vac<10 Roll Sect. 1

2.17

Parcel Acreage: Account No. **Bank Code**

Estimated State Aid:

CNTY 21,300,484

TOWN 92,000

PROPERTY TAXPAYER'S BILL OF RIGHTS

The Total Assessed Value of this property is:

The Uniform Percentage of Value used to establish assessments in your municipality was: The assessor estimates the Full Market Value of this property as of July 1, 2015 was:

If you feel your assessment is too high, you have the right to seek a reduction in the future. For further information, please talk to your assessor or go to www.cattco.org/real_property. Please note that the period for filing complaints on the above assessment has passed.

Value Tax Purpose Full Value Estimate Value Exemption Exemption Tax Purpose Full Value Estimate

PROPERTY TAXES	<u>S</u>	T-4-1 T I	% Change From	Taxable Assessed Value or Units	Rates per \$1000	T A
Taxing Purpose		Total Tax Levy	<u>Prior Year</u>		<u>or per Unit</u>	Tax Amount
County Tax - 2017		54,596,538	2.2	10,000.00	12.854959	128.55
Town Tax - 2017		486,474	0.5	10,000.00	4.152014	41.52
Famersville Fire	TOTAL	18,920	-6.8	10,000.00	.922197	9.22
If 65 or over, and this	is your prima	ary residence, you may be				
eligible for a Sr. Citizen exemption. You must apply by 3/1.						
For more information	, call your ass	essor at 716/492-0961				

Property description(s): 28 06 03

PENALTY SCHEDULE	Penaity/Interest	<u>Amount</u>	Total Due
Due By: 01/31/2017	0.00	179.29	179.29
02/28/2017	1.79	179.29	181.08
03/31/2017	3.59	179.29	182.88

TOTAL TAXES DUE

\$179.29

Apply For Third Party Notification By: 12/15/2017

CHECK BOX [] AND RETURN ENTIRE BILL FOR RECEIPT

Bill No. 2017 TOWN & COUNTY TAXES 000520 044200 14.003-1-9.3 RECEIVER'S STUB Freedom Town of: Pay By: 01/31/2017 **Bank Code** 0.00 179.29 179.29 School: Yorkshire/pioneer 02/28/2017 1.79 179.29 181.08 Property Address: 873 Phillippi Rd TOTAL TAXES DUE 03/31/2017 3.59 179.29 182.88 \$179.29

Hanson Tonya L 3276 Williams Dr Delevan, NY 14042



* For Fiscal Year 01/01/2017 to 12/31/2017

* Warrant Date 01/01/2017

Bill No. Sequence No.

000521 534

Roll Sect. 1

Page No.

534 1 of 1

MAKE CHECKS PAYABLE TO:

Freedom Tax Collector 1188 Eagle Street POB 89 Sandusky, NY 14133

716-492-0961 ext 1

TO PAY IN PERSON

1188 Eagle St Mon 9:00AM-1PM Wed noon-3PM (Jan only) Thurs 12-3PM (Jan only) & 6-8 Fri 9:00AM-1PM

Fri 9:00AM-1PM Sat 9:00AM - Noon

Harrington Barbara L 1388 Eagle St Arcade, NY 14009

SWIS S/B/L ADDRESS & LEGAL DESCRIPTION & CK DIGIT

044200 14.005-1-41 Address: 1388 Eagle St **Town of:** Freedom

School: Yorkshire/pioneer

NYS Tax & Finance School District Code:

210 - 1 Family Res
Parcel Acreage: 1.19

93,200

100.00

93,200

Account No. 0328

Bank Code

Estimated State Aid:

CNTY 21,300,484

TOWN 92,000

PROPERTY TAXPAYER'S BILL OF RIGHTS

The Total Assessed Value of this property is:

For more information, call your assessor at 716/492-0961

The **Uniform Percentage of Value** used to establish assessments in your municipality was: The assessor estimates the **Full Market Value** of this property **as of July 1, 2015 was:**

If you feel your assessment is too high, you have the right to seek a reduction in the future. For further information, please talk to your assessor or go to www.cattco.org/real_property. Please note that the period for filing complaints on the above assessment has passed.

<u>Exemption</u> <u>Value</u> <u>Tax Purpose</u> <u>Full Value Estimate</u> <u>Exemption</u> <u>Value</u> <u>Tax Purpose</u> <u>Full Value Estimate</u>

PROPERTY TAX	<u>ES</u>		% Change From	Taxable Assessed Value or Units	Rates per \$1000	
Taxing Purpose		Total Tax Levy	Prior Year		or per Unit	Tax Amount
County Tax - 2017		54,596,538	2.2	93,200.00	12.854959	1,198.08
Town Tax - 2017		486,474	0.5	93,200.00	4.152014	386.97
Arcade Fire	TOTAL	45,669	-13.8	93,200.00	.542396	50.55
Light	TOTAL	2,500	0.0	93,200.00	.249813	23.28
If 65 or over, and this is your primary residence, you may be						
eligible for a Sr. Citizen exemption. You must apply by 3/1.						

Property description(s): 38 06 03

PENALTY SCHEDULE	Penaity/Interest	<u>Amount</u>	<u> 1 otai Due</u>
Due By: 01/31/2017	0.00	1,658.88	1,658.88
02/28/2017	16.59	1,658.88	1,675.47
03/31/2017	33.18	1,658.88	1,692.06

TOTAL TAXES DUE

\$1,658.88

Apply For Third Party Notification By: 12/15/2017

Taxes paid by _____CA CH

CHECK BOX [] AND RETURN ENTIRE BILL FOR RECEIPT

Bill No. 2017 TOWN & COUNTY TAXES 000521 044200 RECEIVER'S STUB 14.005-1-41 Freedom Town of: Pay By: 01/31/2017 **Bank Code** 0.00 1.658.88 1,658.88 School: Yorkshire/pioneer 02/28/2017 16.59 1,658.88 1,675.47 Property Address: TOTAL TAXES DUE 1388 Eagle St 03/31/2017 1,658.88 1,692.06 33.18 \$1,658.88

Harrington Barbara L 1388 Eagle St Arcade, NY 14009



* For Fiscal Year 01/01/2017 to 12/31/2017

* Warrant Date 01/01/2017

Bill No. Sequence No.

000522 535

Page No. 1 of 1

MAKE CHECKS PAYABLE TO:

Freedom Tax Collector 1188 Eagle Street POB 89 Sandusky, NY 14133

716-492-0961 ext 1

TO PAY IN PERSON

1188 Eagle St Mon 9:00AM-1PM Wed noon-3PM (Jan only) Thurs 12-3PM (Jan only) & 6-8 Fri 9:00AM-1PM

Sat 9:00AM - Noon

Harrington Laura B 11619 Rte 98 Freedom, NY 14065 SWIS S/B/L ADDRESS & LEGAL DESCRIPTION & CK DIGIT

6.003-2-38 044200 Address: 11619 Rte 98 Town of: Freedom

Yorkshire/pioneer School:

NYS Tax & Finance School District Code:

210 - 1 Family Res Roll Sect. 1 Parcel Acreage: 1.16

92,800

100.00

92,800

Account No.

Bank Code

Estimated State Aid:

CNTY 21,300,484

TOWN 92,000

PROPERTY TAXPAYER'S BILL OF RIGHTS

The Total Assessed Value of this property is:

For more information, call your assessor at 716/492-0961

The Uniform Percentage of Value used to establish assessments in your municipality was: The assessor estimates the Full Market Value of this property as of July 1, 2015 was:

If you feel your assessment is too high, you have the right to seek a reduction in the future. For further information, please talk to your assessor or go to www.cattco.org/real_property. Please note that the period for filing complaints on the above assessment has passed.

Value Tax Purpose Full Value Estimate Value Tax Purpose Exemption Exemption Full Value Estimate Aged C/t 41,760 COUNTY 41,760 Aged C/t 41.760 TOWN 41,760

PROPERTY TAX	<u>ES</u>		% Change From	Taxable Assessed Value or Units	Rates per \$1000	
Taxing Purpose		Total Tax Levy	Prior Year		or per Unit	Tax Amount
County Tax - 2017		54,596,538	2.2	51,040.00	12.854959	656.12
Town Tax - 2017		486,474	0.5	51,040.00	4.152014	211.92
Arcade Fire	TOTAL	45,669	-13.8	92,800.00	.542396	50.33
Light	TOTAL	2,500	0.0	92,800.00	.249813	23.18
If 65 or over, and this is your primary residence, you may be						
eligible for a Sr. Ci	tizen exemption.	You must apply by 3/1.				

Property description(s): 07 06 04

PENALTY SCHEDULE	Penalty/Interest	Amount	<u> 1 otal Due</u>
Due By: 01/31/2017	0.00	941.55	941.55
02/28/2017	9.42	941.55	950.97
03/31/2017	18.83	941.55	960.38

TOTAL TAXES DUE

\$941.55

Apply For Third Party Notification By: 12/15/2017

CHECK BOX [] AND RETURN ENTIRE BILL FOR RECEIPT

Bill No. 2017 TOWN & COUNTY TAXES 000522 044200 RECEIVER'S STUB 6.003-2-38 Freedom Town of: Pay By: 01/31/2017 **Bank Code** 0.00 941.55 941.55 School: Yorkshire/pioneer 02/28/2017 9.42 941.55 950.97 Property Address: 11619 Rte 98 TOTAL TAXES DUE 03/31/2017 18.83 941.55 960.38 \$941.55

Harrington Laura B 11619 Rte 98 Freedom, NY 14065



* For Fiscal Year 01/01/2017 to 12/31/2017

* Warrant Date 01/01/2017

Bill No. Sequence No.

000523 536

Page No. 1 of 1

MAKE CHECKS PAYABLE TO:

Freedom Tax Collector 1188 Eagle Street POB 89 Sandusky, NY 14133

716-492-0961 ext 1

TO PAY IN PERSON

Sat 9:00AM - Noon

1188 Eagle St Mon 9:00AM-1PM Wed noon-3PM (Jan only) Thurs 12-3PM (Jan only) & 6-8 Fri 9:00AM-1PM

Harrington Robert Harrington Mary 11326 Scotch Rd Freedom, NY 14065

SWIS S/B/L ADDRESS & LEGAL DESCRIPTION & CK DIGIT

14.002-2-3.3 044200 Address: 11326 Scotch Rd Town of: Freedom

School:

Yorkshire/pioneer

NYS Tax & Finance School District Code: 210 - 1 Family Res Roll Sect. 1

Parcel Acreage: 5.00

Account No.

Bank Code

CNTY 21,300,484 **Estimated State Aid:**

105,000

100.00

105,000

TOWN 92,000

PROPERTY TAXPAYER'S BILL OF RIGHTS

The Total Assessed Value of this property is:

The Uniform Percentage of Value used to establish assessments in your municipality was: The assessor estimates the Full Market Value of this property as of July 1, 2015 was:

If you feel your assessment is too high, you have the right to seek a reduction in the future. For further information, please talk to your assessor or go to www.cattco.org/real_property. Please note that the period for filing complaints on the above assessment has passed.

Value Tax Purpose Full Value Estimate Value Exemption Exemption Tax Purpose Full Value Estimate

PROPERTY TAXES Taxing Purpose	Total Tax Levy	% Change From <u>Prior Year</u>	Taxable Assessed Value or Units	Rates per \$1000 or per Unit	Tax Amount	
County Tax - 2017	54,596,538	2.2	105,000.00	12.854959	1,349.77	
Town Tax - 2017	486,474	0.5	105,000.00	4.152014	435.96	
School Relevy					1,122.37	
Arcade Fire TOTAI	45,669	-13.8	105,000.00	.542396	56.95	
If 65 or over, and this is your primary residence, you may be						
eligible for a Sr. Citizen exemption. You must apply by 3/1.						

Property description(s): 06 06 03

Freedom

Yorkshire/pioneer

11326 Scotch Rd

For more information, call your assessor at 716/492-0961

Ff 188.60

PENALTY SCHEDULE	Penalty/Interest	Amount	Total Due	
Due By: 01/31/2017	0.00	2,965.05	2,965.05	
02/28/2017	29.65	2,965.05	2,994.70	
03/31/2017	59.30	2,965.05	3,024.35	

TOTAL TAXES DUE

\$2,965.05

Apply For Third Party Notification By: 12/15/2017

CHECK BOX [] AND RETURN ENTIRE BILL FOR RECEIPT

2017 TOWN & COUNTY TAXES RECEIVER'S STUB

Pay By: 01/31/2017 0.00 2,965.05 2,965.05 02/28/2017 29.65 2,965.05 03/31/2017 59.30 2,965.05

2,994.70 3,024.35 044200 14.002-2-3.3

Bank Code

Bill No.

TOTAL TAXES DUE

\$2,965.05

000523

Harrington Robert Harrington Mary 11326 Scotch Rd Freedom, NY 14065

Town of:

School:

Property Address:



* For Fiscal Year 01/01/2017 to 12/31/2017

* Warrant Date 01/01/2017

Bill No. Sequence No.

000524

537

Page No. 1 of 1

MAKE CHECKS PAYABLE TO:

Freedom Tax Collector 1188 Eagle Street POB 89 Sandusky, NY 14133

716-492-0961 ext 1

TO PAY IN PERSON

1188 Eagle St Mon 9:00AM-1PM Wed noon-3PM (Jan only) Thurs 12-3PM (Jan only) & 6-8

Fri 9:00AM-1PM Sat 9:00AM - Noon

Hartman Richard J 1417 Cross Rd Freedom, NY 14065

SWIS S/B/L ADDRESS & LEGAL DESCRIPTION & CK DIGIT

23.001-1-3.3 044200 Address: 1417 Cross Rd Town of: Freedom

School: Yorkshire/pioneer

NYS Tax & Finance School District Code:

88,600

100.00

88,600

210 - 1 Family Res Roll Sect. 1 Parcel Acreage: 1.85

Account No.

Bank Code

Estimated State Aid:

CNTY 21,300,484

TOWN 92,000

PROPERTY TAXPAYER'S BILL OF RIGHTS

The Total Assessed Value of this property is:

The Uniform Percentage of Value used to establish assessments in your municipality was: The assessor estimates the Full Market Value of this property as of July 1, 2015 was:

If you feel your assessment is too high, you have the right to seek a reduction in the future. For further information, please talk to your assessor or go to www.cattco.org/real_property. Please note that the period for filing complaints

on the above assessment has passed.

Value Tax Purpose Full Value Estimate Value Exemption Exemption Tax Purpose Full Value Estimate

PROPERTY TAXES Taxing Purpose	<u>S</u>	Total Tax Levy	% Change From Prior Year	Taxable Assessed Value or Units	Rates per \$1000 or per Unit	Tax Amount
Taxing I ut post		Total Tax Levy	11101 1 Cal		or per cint	1 ax Amount
County Tax - 2017		54,596,538	2.2	88,600.00	12.854959	1,138.95
Town Tax - 2017		486,474	0.5	88,600.00	4.152014	367.87
Famersville Fire	TOTAL	18,920	-6.8	88,600.00	.922197	81.71
If 65 or over, and this is your primary residence, you may be						
eligible for a Sr. Citizen exemption. You must apply by 3/1.						
For more information, call your assessor at 716/492-0961						

Property description(s): 34 06 03

Ff 270.00

PENALTY SCHEDULE Penalty/Interest Amount **Total Due** Due By: 01/31/2017 0.00 1.588.53 1.588.53 02/28/2017 1,588.53 1,604.42 15.89 03/31/2017 31.77 1,588.53 1,620.30

TOTAL TAXES DUE

\$1,588.53

Apply For Third Party Notification By: 12/15/2017

CHECK BOX [] AND RETURN ENTIRE BILL FOR RECEIPT

2017 TOWN & COUNTY TAXES RECEIVER'S STUB 0.00

1.588.53

000524 044200 23.001-1-3.3

Freedom School: Yorkshire/pioneer Property Address: 1417 Cross Rd

Pay By: 01/31/2017 02/28/2017 03/31/2017 1.588.53 1,588.53 1,588.53

15.89

31.77

Bank Code 1,604.42 1,620.30

TOTAL TAXES DUE

Bill No.

\$1,588.53

Hartman Richard J 1417 Cross Rd Freedom, NY 14065

Town of:



* For Fiscal Year 01/01/2017 to 12/31/2017

* Warrant Date 01/01/2017

Bill No. Sequence No. Page No.

000525

538 1 of 1

TO PAY IN PERSON

MAKE CHECKS PAYABLE TO:

Freedom Tax Collector 1188 Eagle Street POB 89 Sandusky, NY 14133

716-492-0961 ext 1

1188 Eagle St Mon 9:00AM-1PM Wed noon-3PM (Jan only) Thurs 12-3PM (Jan only) & 6-8

Fri 9:00AM-1PM Sat 9:00AM - Noon

Hartmann James A Hartmann Marjorie

11711 Brown Schoolhouse R

Freedom, NY 14065

SWIS S/B/L ADDRESS & LEGAL DESCRIPTION & CK DIGIT

5.004-1-23 044200

11711 Brown School House Rd Address:

Town of: Freedom

School: Yorkshire/pioneer

NYS Tax & Finance School District Code:

270 - Mfg housing Roll Sect. 1

Parcel Acreage: 1.40

35,300

35,300

Account No. 0185 **Bank Code** 017

Estimated State Aid:

CNTY 21,300,484

TOWN 92,000

PROPERTY TAXPAYER'S BILL OF RIGHTS

The Total Assessed Value of this property is:

The Uniform Percentage of Value used to establish assessments in your municipality was: 100.00 The assessor estimates the Full Market Value of this property as of July 1, 2015 was:

If you feel your assessment is too high, you have the right to seek a reduction in the future. For further information, please talk to your assessor or go to www.cattco.org/real_property. Please note that the period for filing complaints

on the above assessment has passed.

<u>Exemption</u>	<u>Value</u> <u>Tax Purpose</u>	Full Value Estimate	<u>Exemption</u>	<u>Value</u> <u>Tax Purpose</u>	Full Value Estimate
Aged C/t	7,060 COUNTY	7,060	Aged C/t	7,060 TOWN	7,060

PROPERTY TAXI Taxing Purpose	ES	Total Tax Levy	% Change From Prior Year	Taxable Assessed Value or Units	Rates per \$1000 or per Unit	Tax Amount
C + T 2017		54.506.520	2.2	20 240 00	12.054050	262.02
County Tax - 2017		54,596,538	2.2	28,240.00	12.854959	363.02
Town Tax - 2017		486,474	0.5	28,240.00	4.152014	117.25
Arcade Fire	TOTAL	45,669	-13.8	35,300.00	.542396	19.15
If 65 or over, and th	If 65 or over, and this is your primary residence, you may be					
eligible for a Sr. Citizen exemption. You must apply by 3/1.						
For more information, call your assessor at 716/492-0961						

Property description(s): 15 06 04

renaity/interest	Amount	Total Due
0.00	499.42	499.42
4.99	499.42	504.41
9.99	499.42	509.41
	0.00 4.99	0.00 499.42 4.99 499.42

TOTAL TAXES DUE

\$499.42

Apply For Third Party Notification By: 12/15/2017

CHECK BOX [] AND RETURN ENTIRE BILL FOR RECEIPT

Bill No. 000525 2017 TOWN & COUNTY TAXES 044200 5.004-1-23 RECEIVER'S STUB Town of: Freedom 499.42 Bank Code 017 Pay By: 01/31/2017 0.00 499.42 School: Yorkshire/pioneer 02/28/2017 4.99 499.42 504.41 Property Address: 11711 Brown School House Rd TOTAL TAXES DUE 03/31/2017 9.99 499.42 509.41 \$499.42

Hartmann James A Hartmann Mariorie 11711 Brown Schoolhouse R Freedom, NY 14065



* For Fiscal Year 01/01/2017 to 12/31/2017

* Warrant Date 01/01/2017

Bill No. Sequence No.

000526

Page No.

539 1 of 1

MAKE CHECKS PAYABLE TO:

Freedom Tax Collector 1188 Eagle Street POB 89 Sandusky, NY 14133

716-492-0961 ext 1

TO PAY IN PERSON

Sat 9:00AM - Noon

1188 Eagle St Mon 9:00AM-1PM Wed noon-3PM (Jan only) Thurs 12-3PM (Jan only) & 6-8 Fri 9:00AM-1PM

Haudricourt Rvan M. Gilbert Kayla M. 11055 Depot St Freedom, 14065

SWIS S/B/L ADDRESS & LEGAL DESCRIPTION & CK DIGIT

14.002-2-33.6 044200 Address: 11055 Depot St Town of: Freedom

School: Yorkshire/pioneer

NYS Tax & Finance School District Code:

210 - 1 Family Res Roll Sect. 1 3.00

114,200

100.00

114,200

Parcel Acreage: Account No. **Bank Code**

Estimated State Aid:

CNTY 21,300,484

TOWN 92,000

PROPERTY TAXPAYER'S BILL OF RIGHTS

The Total Assessed Value of this property is:

The Uniform Percentage of Value used to establish assessments in your municipality was: The assessor estimates the Full Market Value of this property as of July 1, 2015 was:

If you feel your assessment is too high, you have the right to seek a reduction in the future. For further information, please talk to your assessor or go to www.cattco.org/real_property. Please note that the period for filing complaints on the above assessment has passed.

For more information, call your assessor at 716/492-0961

Value Tax Purpose Full Value Estimate Value Exemption Exemption Tax Purpose Full Value Estimate

PROPERTY TAXES Taxing Purpose	<u>3</u>	Total Tax Levy	% Change From <u>Prior Year</u>	Taxable Assessed Value or Units	Rates per \$1000 or per Unit	Tax Amount
County Tax - 2017		54,596,538	2.2	114,200.00	12.854959	1,468.04
Town Tax - 2017		486,474	0.5	114,200.00	4.152014	474.16
Arcade Fire	TOTAL	45,669	-13.8	114,200.00	.542396	61.94
If 65 or over, and this is your primary residence, you may be						
eligible for a Sr. Citizen exemption. You must apply by 3/1.						

MAY BE SUBJECT TO PAYMENT UNDER AG DIST LAW UNTIL 2019

Property description(s): 06/13/14 06 03

PENALTY SCHEDULE		Penalty/Interest	<u>Amount</u>	Total Due
Due By:	01/31/2017	0.00	2,004.14	2,004.14
	02/28/2017	20.04	2,004.14	2,024.18
	03/31/2017	40.08	2,004.14	2,044.22

TOTAL TAXES DUE

\$2,004.14

Apply For Third Party Notification By: 12/15/2017

CHECK BOX [] AND RETURN ENTIRE BILL FOR RECEIPT

Bill No. 000526 2017 TOWN & COUNTY TAXES 044200 14.002-2-33.6 RECEIVER'S STUB Town of: Freedom Pay By: 01/31/2017 **Bank Code** 0.00 2,004.14 2,004.14 School: Yorkshire/pioneer 02/28/2017 20.04 2,004.14 2,024.18 Property Address: TOTAL TAXES DUE 11055 Depot St 03/31/2017 40.08 2,004.14 2,044.22 \$2,004.14

Haudricourt Ryan M. Gilbert Kayla M. 11055 Depot St Freedom, 14065



* For Fiscal Year 01/01/2017 to 12/31/2017

* Warrant Date 01/01/2017

Bill No. Sequence No.

000527 540

Page No.

1 of 1

MAKE CHECKS PAYABLE TO:

Freedom Tax Collector 1188 Eagle Street POB 89 Sandusky, NY 14133

716-492-0961 ext 1

TO PAY IN PERSON

1188 Eagle St Mon 9:00AM-1PM Wed noon-3PM (Jan only) Thurs 12-3PM (Jan only) & 6-8

Fri 9:00AM-1PM Sat 9:00AM - Noon

Haug Jessie M 178 Paradise Ln Tonawanda, NY 14150 SWIS S/B/L ADDRESS & LEGAL DESCRIPTION & CK DIGIT

23.001-1-4.11 044200

Address: 10447 Sandbank Rd

Town of: Freedom

School: Yorkshire/pioneer

NYS Tax & Finance School District Code:

34,600

100.00

34,600

312 - Vac w/imprv Roll Sect. 1

20.85

Parcel Acreage:

Account No.

Estimated State Aid:

Bank Code

CNTY 21,300,484

TOWN 92,000

PROPERTY TAXPAYER'S BILL OF RIGHTS

The Total Assessed Value of this property is:

The Uniform Percentage of Value used to establish assessments in your municipality was: The assessor estimates the Full Market Value of this property as of July 1, 2015 was:

If you feel your assessment is too high, you have the right to seek a reduction in the future. For further information, please talk to your assessor or go to www.cattco.org/real_property. Please note that the period for filing complaints on the above assessment has passed.

Exemption	<u>Value</u>	Tax Purpose	Full Value Estimate	Exemption	<u>Value</u>	Tax Purpose	Full Value Estimate
------------------	--------------	-------------	---------------------	------------------	--------------	-------------	---------------------

PROPERTY TAXES	<u>S</u>		% Change From	Taxable Assessed Value or Units	Rates per \$1000			
Taxing Purpose		Total Tax Levy	Prior Year		or per Unit	Tax Amount		
County Tax - 2017		54,596,538	2.2	34,600.00	12.854959	444.78		
Town Tax - 2017		486,474	0.5	34,600.00	4.152014	143.66		
Famersville Fire	TOTAL	18,920	-6.8	34,600.00	.922197	31.91		
If 65 or over, and this	If 65 or over, and this is your primary residence, you may be							
eligible for a Sr. Citizen exemption. You must apply by 3/1.								
For more information	For more information, call your assessor at 716/492-0961							

Property description(s): 34 06 03

PENALTY SCHEDULE	Penalty/Interest	Amount	Total Due
Due By: 01/31/2017	0.00	620.35	620.35
02/28/2017	6.20	620.35	626.55
03/31/2017	12.41	620.35	632.76

TOTAL TAXES DUE

\$620.35

Apply For Third Party Notification By: 12/15/2017

CHECK BOX [] AND RETURN ENTIRE BILL FOR RECEIPT

Bill No. 000527 2017 TOWN & COUNTY TAXES 044200 23.001-1-4.11 RECEIVER'S STUB Town of: Freedom Pay By: 01/31/2017 Bank Code 0.00 620.35 620.35 School: Yorkshire/pioneer 02/28/2017 6.20 620.35 626.55 Property Address: 10447 Sandbank Rd TOTAL TAXES DUE 03/31/2017 12.41 620.35 632.76 \$620.35

Haug Jessie M 178 Paradise Ln Tonawanda, NY 14150



* For Fiscal Year 01/01/2017 to 12/31/2017

* Warrant Date 01/01/2017

Bill No. Sequence No.

000528

541

Page No. 1 of 1

MAKE CHECKS PAYABLE TO:

Freedom Tax Collector 1188 Eagle Street POB 89 Sandusky, NY 14133

TO PAY IN PERSON

Sat 9:00AM - Noon

1188 Eagle St Mon 9:00AM-1PM Wed noon-3PM (Jan only) Thurs 12-3PM (Jan only) & 6-8 Fri 9:00AM-1PM

716-492-0961 ext 1

Havens Larry S.

11633 Holland Glenwood Rd

Holland, NY 14080

SWIS S/B/L ADDRESS & LEGAL DESCRIPTION & CK DIGIT

14.005-2-2 044200 Address: 11453 Rte 98 Town of: Freedom

School: Yorkshire/pioneer

NYS Tax & Finance School District Code:

37,000

100.00

37,000

210 - 1 Family Res Roll Sect. 1 **Parcel Dimensions:** 83.00 X 148.00

Account No.

Bank Code

CNTY 21,300,484 **Estimated State Aid:**

TOWN 92,000

PROPERTY TAXPAYER'S BILL OF RIGHTS

The Total Assessed Value of this property is:

For more information, call your assessor at 716/492-0961

The Uniform Percentage of Value used to establish assessments in your municipality was:

The assessor estimates the Full Market Value of this property as of July 1, 2015 was:

If you feel your assessment is too high, you have the right to seek a reduction in the future. For further information, please talk to your assessor or go to www.cattco.org/real_property. Please note that the period for filing complaints on the above assessment has passed.

Value Tax Purpose Full Value Estimate Value Exemption Exemption Tax Purpose Full Value Estimate

PROPERTY TAX	<u>ES</u>		% Change From	Taxable Assessed Value or Units	Rates per \$1000	
Taxing Purpose		Total Tax Levy	<u>Prior Year</u>		<u>or per Unit</u>	Tax Amount
County Tax - 2017		54,596,538	2.2	37,000.00	12.854959	475.63
Town Tax - 2017		486,474	0.5	37,000.00	4.152014	153.62
Arcade Fire	TOTAL	45,669	-13.8	37,000.00	.542396	20.07
Light	TOTAL	2,500	0.0	37,000.00	.249813	9.24
If 65 or over, and this is your primary residence, you may be						
eligible for a Sr. Citizen exemption. You must apply by 3/1.						

Property description(s): 38 06 03

PENALTY SCHEDULE	Penaity/Interest	<u>Amount</u>	Total Due
Due By: 01/31/2017	0.00	658.56	658.56
02/28/2017	6.59	658.56	665.15
03/31/2017	13.17	658.56	671.73

TOTAL TAXES DUE

\$658.56

Apply For Third Party Notification By: 12/15/2017

CHECK BOX [] AND RETURN ENTIRE BILL FOR RECEIPT

Bill No. 000528 2017 TOWN & COUNTY TAXES 044200 RECEIVER'S STUB 14.005-2-2 Town of: Freedom Pay By: 01/31/2017 **Bank Code** 0.00 658.56 658.56 School: Yorkshire/pioneer 02/28/2017 6.59 658.56 665.15 Property Address: 11453 Rte 98 TOTAL TAXES DUE 13.17 03/31/2017 658.56 671.73 \$658.56

Havens Larry S. 11633 Holland Glenwood Rd Holland, NY 14080



* For Fiscal Year 01/01/2017 to 12/31/2017

* Warrant Date 01/01/2017

Bill No. Sequence No.

000529 542

Page No. 542

MAKE CHECKS PAYABLE TO:

Freedom Tax Collector 1188 Eagle Street POB 89 Sandusky, NY 14133

716-492-0961 ext 1

TO PAY IN PERSON

Sat 9:00AM - Noon

1188 Eagle St Mon 9:00AM-1PM Wed noon-3PM (Jan only) Thurs 12-3PM (Jan only) & 6-8 Fri 9:00AM-1PM

Heckathorn James Heckathorn Brenda S 1511 Pratt Rd Freedom, NY 14065

SWIS S/B/L ADDRESS & LEGAL DESCRIPTION & CK DIGIT

044200 14.005-2-47 Address: 1511 Pratt Rd **Town of:** Freedom

School: Yorkshire/pioneer

NYS Tax & Finance School District Code: 210 - 1 Family Res Roll Sect. 1

210 - 1 Family Res Parcel Acreage: 1.40

99,600

100.00

99,600

Account No. 0747

Bank Code

Estimated State Aid:

CNTY 21,300,484

TOWN 92,000

PROPERTY TAXPAYER'S BILL OF RIGHTS

The Uniform Percentage of Value used to es

The **Uniform Percentage of Value** used to establish assessments in your municipality was:

The assessor estimates the **Full Market Value** of this property **as of July 1, 2015 was:**

If you feel your assessment is too high, you have the right to seek a reduction in the future. For further information, please talk to your assessor or go to www.cattco.org/real_property. Please note that the period for filing complaints on the above assessment has passed.

Exemption Value Tax Purpose Full Value Estimate **Exemption** Value Tax Purpose Full Value Estimate

PROPERTY TAXE	<u>s</u>		% Change From	Taxable Assessed Value or Units	Rates per \$1000		
Taxing Purpose		Total Tax Levy	Prior Year		or per Unit	Tax Amount	
County Tax - 2017		54,596,538	2.2	99,600.00	12.854959	1,280.35	
Town Tax - 2017		486,474	0.5	99,600.00	4.152014	413.54	
Arcade Fire	TOTAL	45,669	-13.8	99,600.00	.542396	54.02	
If 65 or over, and thi	If 65 or over, and this is your primary residence, you may be						
eligible for a Sr. Citizen exemption. You must apply by 3/1.							
For more information	n, call your asse	essor at 716/492-0961					

Property description(s): 38 06 03

Penaity/Interest	Amount	<u> 1 otai Due</u>
0.00	1,747.91	1,747.91
17.48	1,747.91	1,765.39
34.96	1,747.91	1,782.87
	0.00 17.48	0.00 1,747.91 17.48 1,747.91

TOTAL TAXES DUE

\$1,747.91

Apply For Third Party Notification By: 12/15/2017

Taxes paid by _____CA CH

CHECK BOX [] AND RETURN ENTIRE BILL FOR RECEIPT

Bill No. 000529 2017 TOWN & COUNTY TAXES 044200 RECEIVER'S STUB 14.005-2-47 Town of: Freedom Pay By: 01/31/2017 **Bank Code** 0.00 1,747.91 1,747.91 School: Yorkshire/pioneer 02/28/2017 17.48 1,747.91 1,765.39 Property Address: TOTAL TAXES DUE 1511 Pratt Rd 03/31/2017 34.96 1.747.91 1,782.87 \$1,747.91

Heckathorn James Heckathorn Brenda S 1511 Pratt Rd Freedom, NY 14065



* For Fiscal Year 01/01/2017 to 12/31/2017

* Warrant Date 01/01/2017

Bill No. Sequence No.

000530

Page No.

543 1 of 1

MAKE CHECKS PAYABLE TO:

Freedom Tax Collector 1188 Eagle Street POB 89 Sandusky, NY 14133

716-492-0961 ext 1

TO PAY IN PERSON

Wed noon-3PM (Jan only)

Fri 9:00AM-1PM

Sat 9:00AM - Noon

1188 Eagle St Mon 9:00AM-1PM

Thurs 12-3PM (Jan only) & 6-8

14.019-1-8 044200

Address: 10636 Crystal Lake Rd

Town of: Freedom

School: Yorkshire/pioneer

NYS Tax & Finance School District Code:

SWIS S/B/L ADDRESS & LEGAL DESCRIPTION & CK DIGIT

260 - Seasonal res Roll Sect. 1 **Parcel Dimensions:** 23.00 X 150.00

Account No. 0256

Bank Code

Estimated State Aid:

74,300

100.00

74,300

CNTY 21,300,484 TOWN 92,000

PROPERTY TAXPAYER'S BILL OF RIGHTS

Heidenburg Donald C

Heidenburg Charles P 3922 N Hampton Brook Rd

Hamburg, NŶ 14075

The Total Assessed Value of this property is:

The Uniform Percentage of Value used to establish assessments in your municipality was:

The assessor estimates the Full Market Value of this property as of July 1, 2015 was:

If you feel your assessment is too high, you have the right to seek a reduction in the future. For further information, please talk to your assessor or go to www.cattco.org/real_property. Please note that the period for filing complaints on the above assessment has passed.

Value Tax Purpose Full Value Estimate Value Exemption Exemption Tax Purpose Full Value Estimate

PROPERTY TAXES Taxing Purpose		Total Tax Levy	% Change From <u>Prior Year</u>	Taxable Assessed Value or Units	Rates per \$1000 or per Unit	Tax Amount
County Tax - 2017		54,596,538	2.2	74,300.00	12.854959	955.12
Town Tax - 2017		486,474	0.5	74,300.00	4.152014	308.49
Arcade Fire	TOTAL	45,669	-13.8	74,300.00	.542396	40.30
If 65 or over, and this is your primary residence, you may be						
eligible for a Sr. Citizen exemption. You must apply by 3/1.						

Property description(s): 19 06 03 Life Use

For more information, call your assessor at 716/492-0961

PENALTY SCHEDULE Penalty/Interest Amount **Total Due** Due By: 01/31/2017 0.00 1.303.91 1.303.91 02/28/2017 1,303.91 1,316.95 13.04 03/31/2017 26.08 1,303.91 1,329.99

TOTAL TAXES DUE

\$1,303.91

Apply For Third Party Notification By: 12/15/2017

CHECK BOX [] AND RETURN ENTIRE BILL FOR RECEIPT

Bill No. 000530 2017 TOWN & COUNTY TAXES RECEIVER'S STUB 044200 14.019-1-8 Town of: Freedom Pay By: 01/31/2017 **Bank Code** 0.00 1,303,91 1.303.91 School: Yorkshire/pioneer 02/28/2017 13.04 1,303.91 1,316.95 Property Address: TOTAL TAXES DUE 10636 Crystal Lake Rd 03/31/2017 26.08 1,303.91 1,329.99 \$1,303.91

Heidenburg Donald C Heidenburg Charles P 3922 N Hampton Brook Rd Hamburg, NY 14075



* For Fiscal Year 01/01/2017 to 12/31/2017

* Warrant Date 01/01/2017

Bill No. Sequence No.

5.01

000531 544

Page No. 1 of 1

MAKE CHECKS PAYABLE TO:

Freedom Tax Collector 1188 Eagle Street POB 89 Sandusky, NY 14133

716-492-0961 ext 1

TO PAY IN PERSON

1188 Eagle St Mon 9:00AM-1PM Wed noon-3PM (Jan only) Thurs 12-3PM (Jan only) & 6-8 Fri 9:00AM-1PM

Sat 9:00AM - Noon

Heineman Harlan T. 1861 Clear Meadow Drive Freedom, NY 14065

SWIS S/B/L ADDRESS & LEGAL DESCRIPTION & CK DIGIT

5.004-1-15.27 044200

Address: 1861 Clear Meadow Dr

Town of: Freedom

Yorkshire/pioneer School:

NYS Tax & Finance School District Code:

182,300

100.00

182,300

210 - 1 Family Res Roll Sect. 1

Parcel Acreage: Account No.

Bank Code

Estimated State Aid:

CNTY 21,300,484

TOWN 92,000

PROPERTY TAXPAYER'S BILL OF RIGHTS

The Total Assessed Value of this property is:

The Uniform Percentage of Value used to establish assessments in your municipality was: The assessor estimates the Full Market Value of this property as of July 1, 2015 was:

If you feel your assessment is too high, you have the right to seek a reduction in the future. For further information, please talk to your assessor or go to www.cattco.org/real_property. Please note that the period for filing complaints on the above assessment has passed.

Exemption	Value Tax Purpose	Full Value Estimate	Exemption	<u>Value</u> <u>Tax Purpose</u>	Full Value Estimate
------------------	-------------------	---------------------	------------------	---------------------------------	---------------------

PROPERTY TAXE	E <u>S</u>		% Change From	Taxable Assessed Value or Units	Rates per \$1000		
Taxing Purpose		Total Tax Levy	Prior Year	Tunuse Tablessed Value of Chills	or per Unit	Tax Amount	
County Tax - 2017		54,596,538	2.2	182,300.00	12.854959	2,343.46	
Town Tax - 2017		486,474	0.5	182,300.00	4.152014	756.91	
Arcade Fire	TOTAL	45,669	-13.8	182,300.00	.542396	98.88	
If 65 or over, and the	If 65 or over, and this is your primary residence, you may be						
eligible for a Sr. Citizen exemption. You must apply by 3/1.							
For more informatio	n, call your asse	essor at 716/492-0961					

Property description(s): 05 06 04

PENALTY SCHEDULE	Penaity/Interest	<u>Amount</u>	Total Due
Due By: 01/31/2017	0.00	3,199.25	3,199.25
02/28/2017	31.99	3,199.25	3,231.24
03/31/2017	63.99	3,199.25	3,263.24

TOTAL TAXES DUE

\$3,199.25

Apply For Third Party Notification By: 12/15/2017

CHECK BOX [] AND RETURN ENTIRE BILL FOR RECEIPT

Bill No. 000531 2017 TOWN & COUNTY TAXES 044200 5.004-1-15.27 RECEIVER'S STUB Freedom Town of: Pay By: 01/31/2017 **Bank Code** 0.00 3.199.25 3.199.25 School: Yorkshire/pioneer 02/28/2017 31.99 3,199.25 3,231.24 Property Address: 1861 Clear Meadow Dr TOTAL TAXES DUE 03/31/2017 63.99 3,199.25 3,263.24 \$3,199.25

Heineman Harlan T. 1861 Clear Meadow Drive Freedom, NY 14065



* For Fiscal Year 01/01/2017 to 12/31/2017

* Warrant Date 01/01/2017

Bill No. Sequence No. Page No.

000532 545

1 of 1

MAKE CHECKS PAYABLE TO:

Freedom Tax Collector 1188 Eagle Street POB 89 Sandusky, NY 14133

716-492-0961 ext 1

TO PAY IN PERSON

1188 Eagle St Mon 9:00AM-1PM Wed noon-3PM (Jan only) Thurs 12-3PM (Jan only) & 6-8

Fri 9:00AM-1PM Sat 9:00AM - Noon

Heineman Havden 47 Hardwood Rd Glenwood, NY 14069

SWIS S/B/L ADDRESS & LEGAL DESCRIPTION & CK DIGIT

13.004-1-4.2 044200

Address: Brown School House Rd

Town of: Freedom

Yorkshire/pioneer School:

NYS Tax & Finance School District Code:

12,000

100.00

12,000

314 - Rural vac<10 Roll Sect. 1

Parcel Acreage:

Account No.

Bank Code

CNTY 21,300,484 **Estimated State Aid:**

3.86

TOWN 92,000

PROPERTY TAXPAYER'S BILL OF RIGHTS

The Total Assessed Value of this property is:

The Uniform Percentage of Value used to establish assessments in your municipality was:

The assessor estimates the Full Market Value of this property as of July 1, 2015 was:

If you feel your assessment is too high, you have the right to seek a reduction in the future. For further information, please talk to your assessor or go to www.cattco.org/real_property. Please note that the period for filing complaints on the above assessment has passed.

Value Tax Purpose Full Value Estimate Value Exemption Exemption Tax Purpose Full Value Estimate

PROPERTY TAXES		% Change From	Taxable Assessed Value or Units	Rates per \$1000		
Taxing Purpose	Total Tax Levy	Prior Year		or per Unit	Tax Amount	
County Tax - 2017	54,596,538	2.2	12,000.00	12.854959	154.26	
Town Tax - 2017	486,474	0.5	12,000.00	4.152014	49.82	
Arcade Fire TOTAL	45,669	-13.8	12,000.00	.542396	6.51	
If 65 or over, and this is your primary residence, you may be						
eligible for a Sr. Citizen exemption	on. You must apply by 3/1.					
For more information, call your assessor at 716/492-0961						

Property description(s): 12 06 04

Penaity/Interest	<u>Amount</u>	<u> 1 otai Due</u>
0.00	210.59	210.59
2.11	210.59	212.70
4.21	210.59	214.80
	0.00 2.11	0.00 210.59 2.11 210.59

TOTAL TAXES DUE

\$210.59

Apply For Third Party Notification By: 12/15/2017

CHECK BOX [] AND RETURN ENTIRE BILL FOR RECEIPT

Bill No. 000532 2017 TOWN & COUNTY TAXES 044200 13.004-1-4.2 RECEIVER'S STUB Town of: Freedom Pay By: 01/31/2017 **Bank Code** 0.00 210.59 210.59 School: Yorkshire/pioneer 02/28/2017 2.11 210.59 212.70 Property Address: Brown School House Rd TOTAL TAXES DUE 03/31/2017 4.21 210.59 214.80 \$210.59

Heineman Hayden 47 Hardwood Rd Glenwood, NY 14069



* For Fiscal Year 01/01/2017 to 12/31/2017

* Warrant Date 01/01/2017

Bill No. Sequence No. Page No. 000533 546

546 1 of 1

MAKE CHECKS PAYABLE TO:

Freedom Tax Collector 1188 Eagle Street POB 89 Sandusky, NY 14133

716-492-0961 ext 1

TO PAY IN PERSON

1188 Eagle St Mon 9:00AM-1PM Wed noon-3PM (Jan only) Thurs 12-3PM (Jan only) & 6-8 Fri 9:00AM-1PM

Sat 9:00AM - Noon

Heineman Hayden 47 Hardwood Rd Glenwood, NY 14069

SWIS S/B/L ADDRESS & LEGAL DESCRIPTION & CK DIGIT

044200 13.004-1-4.3

Address: Brown School House Rd

Town of: Freedom

School: Yorkshire/pioneer

NYS Tax & Finance School District Code:

312 - Vac w/imprv Roll Sect. 1

Parcel Acreage: Account No. 0356

3.20

Bank Code

Estimated State Aid: CNTY 21,300,484

14.000

100.00

14,000

TOWN 92,000

PROPERTY TAXPAYER'S BILL OF RIGHTS

The Total Assessed Value of this property is:

The Uniform Percentage of Value used to establish assessments in your municipality was:

The assessor estimates the Full Market Value of this property as of July 1, 2015 was:

If you feel your assessment is too high, you have the right to seek a reduction in the future. For further information, please talk to your assessor or go to www.cattco.org/real_property. Please note that the period for filing complaints on the above assessment has passed.

Exemption Value Tax Purpose Full Value Estimate Exemption Value Tax Purpose Full Value Estimate

PROPERTY TAXES		% Change From	Taxable Assessed Value or Units	Rates per \$1000		
Taxing Purpose	Total Tax Levy	Prior Year		or per Unit	Tax Amount	
County Tax - 2017	54,596,538	2.2	14,000.00	12.854959	179.97	
Town Tax - 2017	486,474	0.5	14,000.00	4.152014	58.13	
Arcade Fire TOTAL	45,669	-13.8	14,000.00	.542396	7.59	
If 65 or over, and this is your primary residence, you may be						
eligible for a Sr. Citizen exempti	on. You must apply by 3/1.					
For more information, call your assessor at 716/492-0961						

Property description(s): 12 06 04

Ff 220.00

PENALTY SCHEDULE	Penalty/Interest	<u>Amount</u>	Total Due
Due By: 01/31/2017	0.00	245.69	245.69
02/28/2017	2.46	245.69	248.15
03/31/2017	4.91	245.69	250.60

TOTAL TAXES DUE

4.91

\$245.69

000533

\$245.69

044200 13.004-1-4.3

TOTAL TAXES DUE

Apply For Third Party Notification By: 12/15/2017

Taxes paid by _____CA CH

250.60

CHECK BOX [] AND RETURN ENTIRE BILL FOR RECEIPT

Bill No. 2017 TOWN & COUNTY TAXES RECEIVER'S STUB Town of: Freedom Pay By: 01/31/2017 **Bank Code** 0.00 245.69 245.69 School: Yorkshire/pioneer 02/28/2017 2.46 245.69 248.15 Property Address: Brown School House Rd

03/31/2017

Heineman Hayden 47 Hardwood Rd Glenwood, NY 14069

245.69

* For Fiscal Year 01/01/2017 to 12/31/2017

* Warrant Date 01/01/2017

Bill No. Sequence No. Page No.

27.71

000534 547

1 of 1

MAKE CHECKS PAYABLE TO:

Freedom Tax Collector 1188 Eagle Street POB 89 Sandusky, NY 14133

716-492-0961 ext 1

TO PAY IN PERSON

1188 Eagle St Mon 9:00AM-1PM Wed noon-3PM (Jan only) Thurs 12-3PM (Jan only) & 6-8

Fri 9:00AM-1PM Sat 9:00AM - Noon

Heist John P Heist Patricia D 257 Lake Ave Lancaster, NY 14086

SWIS S/B/L ADDRESS & LEGAL DESCRIPTION & CK DIGIT

22.002-1-30 044200

Address: Lime Lake-Elton Rd

Town of: Freedom

School: Yorkshire/pioneer

NYS Tax & Finance School District Code:

79,000

100.00

79,000

240 - Rural res Roll Sect. 1

Parcel Acreage:

Account No. 0512

Bank Code

Estimated State Aid:

CNTY 21,300,484

TOWN 92,000

PROPERTY TAXPAYER'S BILL OF RIGHTS

The Total Assessed Value of this property is:

For more information, call your assessor at 716/492-0961

The Uniform Percentage of Value used to establish assessments in your municipality was: The assessor estimates the Full Market Value of this property as of July 1, 2015 was:

If you feel your assessment is too high, you have the right to seek a reduction in the future. For further information, please talk to your assessor or go to www.cattco.org/real_property. Please note that the period for filing complaints on the above assessment has passed.

Value Tax Purpose Full Value Estimate Value Exemption Exemption Tax Purpose Full Value Estimate

PROPERTY TAX <u>Taxing Purpose</u>	<u>ES</u>	Total Tax Levy	% Change From <u>Prior Year</u>	Taxable Assessed Value or Units	Rates per \$1000 or per Unit	Tax Amount		
County Tax - 2017		54,596,538	2.2	79,000.00	12.854959	1,015.54		
Town Tax - 2017		486,474	0.5	79,000.00	4.152014	328.01		
Delevan Fire	TOTAL	10,000	0.0	79,000.00	.422232	33.36		
If 65 or over, and this is your primary residence, you may be								
eligible for a Sr. Ci	eligible for a Sr. Citizen exemption. You must apply by 3/1.							

Property description(s): 26 06 04

Penalty/Interest	<u>Amount</u>	Total Due
0.00	1,376.91	1,376.91
13.77	1,376.91	1,390.68
27.54	1,376.91	1,404.45
	0.00 13.77	0.00 1,376.91 13.77 1,376.91

TOTAL TAXES DUE

\$1,376.91

Apply For Third Party Notification By: 12/15/2017

CHECK BOX [] AND RETURN ENTIRE BILL FOR RECEIPT

Bill No. 2017 TOWN & COUNTY TAXES 000534 044200 RECEIVER'S STUB 22.002-1-30 Town of: Freedom Pay By: 01/31/2017 **Bank Code** 0.00 1.376.91 1.376.91 School: Yorkshire/pioneer 02/28/2017 13.77 1,376.91 1,390.68 Property Address: TOTAL TAXES DUE Lime Lake-Elton Rd 03/31/2017 27.54 1,376.91 1,404.45 \$1,376.91

Heist John P Heist Patricia D 257 Lake Ave Lancaster, NY 14086



* For Fiscal Year 01/01/2017 to 12/31/2017

* Warrant Date 01/01/2017

Bill No. Sequence No.

000535 548

Page No.

548 1 of 1

MAKE CHECKS PAYABLE TO:

Freedom Tax Collector 1188 Eagle Street POB 89 Sandusky, NY 14133

716-492-0961 ext 1

TO PAY IN PERSON

1188 Eagle St Mon 9:00AM-1PM Wed noon-3PM (Jan only) Thurs 12-3PM (Jan only) & 6-8 Fri 9:00AM-1PM

Fri 9:00AM-1PM Sat 9:00AM - Noon

Helmich David Helmich Nancy L 11253 North Rd Freedom, NY 14065

SWIS S/B/L ADDRESS & LEGAL DESCRIPTION & CK DIGIT

044200 14.002-1-4.1 Address: 11253 North Rd **Town of:** Freedom

School: Yorkshire/pioneer

NYS Tax & Finance School District Code:

91.800

100.00

91,800

210 - 1 Family Res Roll Sect. 1
Parcel Acreage: 5.70

Account No. 0292

Bank Code

Estimated State Aid:

CNTY 21,300,484

TOWN 92,000

PROPERTY TAXPAYER'S BILL OF RIGHTS

The Total Assessed Value of this property is:

The **Uniform Percentage of Value** used to establish assessments in your municipality was:

The assessor estimates the **Full Market Value** of this property **as of July 1, 2015 was:**

If you feel your assessment is too high, you have the right to seek a reduction in the future. For further information, please talk to your assessor or go to www.cattco.org/real_property. Please note that the period for filing complaints on the above assessment has passed.

Exemption Value Tax Purpose Full Value Estimate Exemption Value Tax Purpose Full Value Estimate

PROPERTY TAXE	E <u>S</u>		% Change From	Taxable Assessed Value or Units	Rates per \$1000	
Taxing Purpose		Total Tax Levy	Prior Year	Tunuse Tablessed Value of Chills	or per Unit	Tax Amount
County Tax - 2017		54,596,538	2.2	91,800.00	12.854959	1,180.09
Town Tax - 2017		486,474	0.5	91,800.00	4.152014	381.15
Arcade Fire	TOTAL	45,669	-13.8	91,800.00	.542396	49.79
If 65 or over, and this is your primary residence, you may be						
eligible for a Sr. Citizen exemption. You must apply by 3/1.						
For more information, call your assessor at 716/492-0961						

Property description(s): 14 06 03 Ff 433.80

PENALTY SCHEDULE	Penalty/Interest	Amount	Total Due	
Due By: 01/31/2017	0.00	1,611.03	1,611.03	
02/28/2017	16.11	1,611.03	1,627.14	
03/31/2017	32.22	1,611.03	1,643.25	

TOTAL TAXES DUE

\$1,611.03

Apply For Third Party Notification By: 12/15/2017

Taxes paid by _____CA CH

CHECK BOX [] AND RETURN ENTIRE BILL FOR RECEIPT

Bill No. 000535 2017 TOWN & COUNTY TAXES 044200 14.002-1-4.1 RECEIVER'S STUB Town of: Freedom Pay By: 01/31/2017 **Bank Code** 0.00 1.611.03 1.611.03 School: Yorkshire/pioneer 02/28/2017 16.11 1,611.03 1,627.14 Property Address: 11253 North Rd TOTAL TAXES DUE 03/31/2017 32.22 1,611.03 1,643.25 \$1,611.03

Helmich David Helmich Nancy L 11253 North Rd Freedom, NY 14065



* For Fiscal Year 01/01/2017 to 12/31/2017

* Warrant Date 01/01/2017

Bill No. Sequence No.

000536 549

Page No. 1 of 1

MAKE CHECKS PAYABLE TO:

Freedom Tax Collector 1188 Eagle Street POB 89 Sandusky, NY 14133

716-492-0961 ext 1

TO PAY IN PERSON

Sat 9:00AM - Noon

1188 Eagle St Mon 9:00AM-1PM Wed noon-3PM (Jan only) Thurs 12-3PM (Jan only) & 6-8 Fri 9:00AM-1PM

Hens H. Douglas

10582 Crystal Lake Rd

Farmersville Station, NY 14060

SWIS S/B/L ADDRESS & LEGAL DESCRIPTION & CK DIGIT

044200 14.019-1-14

Address: 10582 Crystal Lake Rd

Town of: Freedom

School: Yorkshire/pioneer

NYS Tax & Finance School District Code:

210 - 1 Family Res Roll Sect. 1

Parcel Dimensions: 72.50 X 185.00 **Account No.** 0623

Bank Code

Estimated State Aid: CNTY 21,300,484

79,700

100.00

79,700

TOWN 92,000

PROPERTY TAXPAYER'S BILL OF RIGHTS

The Total Assessed Value of this property is:

The Uniform Percentage of Value used to establish assessments in your municipality was:

The assessor estimates the $\ Full\ Market\ Value\ of\ this\ property\ as\ of\ July\ 1,2015\ was:$

If you feel your assessment is too high, you have the right to seek a reduction in the future. For further information,

please talk to your assessment is too nigh, you have the right to seek a reduction in the future. For further information, please talk to your assessor or go to www.cattco.org/real_property. Please note that the period for filing complaints on the above assessment has passed.

Exemption	<u>Value</u> <u>Tax Purpose</u>	Full Value Estimate	<u>Exemption</u>	<u>Value</u> <u>Tax Purpose</u>	Full Value Estimate
Aged C/t/s	39,850 COUNTY	39,850	Aged C/t/s	39,850 TOWN	39,850

PROPERTY TAXE	<u>S</u>		% Change From	Taxable Assessed Value or Units	Rates per \$1000			
Taxing Purpose		Total Tax Levy	Prior Year	1 mm 20 115505500	or per Unit	Tax Amount		
County Tax - 2017		54,596,538	2.2	39,850.00	12.854959	512.27		
Town Tax - 2017		486,474	0.5	39,850.00	4.152014	165.46		
Famersville Fire	TOTAL	18,920	-6.8	79,700.00	.922197	73.50		
If 65 or over, and this is your primary residence, you may be								
eligible for a Sr. Citiz	zen exemption.	You must apply by 3/1.						
For more information	For more information, call your assessor at 716/492,0961							

Property description(s): 19 06 03

PENALTY SCHEDULE	Penalty/Interest	<u>Amount</u>	Total Due
Due By: 01/31/2017	0.00	751.23	751.23
02/28/2017	7.51	751.23	758.74
03/31/2017	15.02	751.23	766.25

TOTAL TAXES DUE

\$751.23

Apply For Third Party Notification By: 12/15/2017

Taxes paid by _____CA CH

CHECK BOX [] AND RETURN ENTIRE BILL FOR RECEIPT

Bill No. 000536 2017 TOWN & COUNTY TAXES 044200 14.019-1-14 RECEIVER'S STUB Town of: Freedom 751.23 Bank Code Pay By: 01/31/2017 0.00 751.23 School: Yorkshire/pioneer 02/28/2017 7.51 751.23 758.74 Property Address: 10582 Crystal Lake Rd TOTAL TAXES DUE 751.23 03/31/2017 15.02 766.25 \$751.23

Hens H. Douglas 10582 Crystal Lake Rd Farmersville Station,NY 14060



* For Fiscal Year 01/01/2017 to 12/31/2017

* Warrant Date 01/01/2017

Bill No. Sequence No.

000537 550

Page No.

1 of 1

MAKE CHECKS PAYABLE TO:

Freedom Tax Collector 1188 Eagle Street POB 89 Sandusky, NY 14133

716-492-0961 ext 1

TO PAY IN PERSON

1188 Eagle St Mon 9:00AM-1PM Wed noon-3PM (Jan only) Thurs 12-3PM (Jan only) & 6-8 Fri 9:00AM-1PM

Sat 9:00AM - Noon

Hens-Zuppa Katherine Mahaney William 174 Margaret Dr Buffalo, NY 14226

SWIS S/B/L ADDRESS & LEGAL DESCRIPTION & CK DIGIT

14.019-1-12 044200

Address: 10598 Crystal Lake Rd

Town of: Freedom

School: Yorkshire/pioneer

NYS Tax & Finance School District Code:

76,300

100.00

76,300

260 - Seasonal res Roll Sect. 1 **Parcel Dimensions:**

46.30 X 190.00

Account No.

Bank Code

Estimated State Aid:

CNTY 21,300,484

TOWN 92,000

PROPERTY TAXPAYER'S BILL OF RIGHTS

The Total Assessed Value of this property is:

on the above assessment has passed.

For more information, call your assessor at 716/492-0961

The Uniform Percentage of Value used to establish assessments in your municipality was: The assessor estimates the Full Market Value of this property as of July 1, 2015 was:

If you feel your assessment is too high, you have the right to seek a reduction in the future. For further information,

please talk to your assessor or go to www.cattco.org/real_property. Please note that the period for filing complaints

Value Tax Purpose Full Value Estimate Value Exemption Exemption Tax Purpose Full Value Estimate

PROPERTY TAXE	<u>S</u>		% Change From	Taxable Assessed Value or Units	Rates per \$1000	
Taxing Purpose		Total Tax Levy	Prior Year	Tunuse Tablessed Value of Chills	or per Unit	Tax Amount
County Tax - 2017		54,596,538	2.2	76,300.00	12.854959	980.83
Town Tax - 2017		486,474	0.5	76,300.00	4.152014	316.80
Famersville Fire	TOTAL	18,920	-6.8	76,300.00	.922197	70.36
If 65 or over, and this is your primary residence, you may be						
eligible for a Sr. Citiz	zen exemption.	You must apply by 3/1.				

Property description(s): 19 06 03

<u>Penalty/Interest</u>	<u>Amount</u>	Total Due
0.00	1,367.99	1,367.99
13.68	1,367.99	1,381.67
27.36	1,367.99	1,395.35
	0.00 13.68	0.00 1,367.99 13.68 1,367.99

TOTAL TAXES DUE

\$1,367.99

Apply For Third Party Notification By: 12/15/2017

Yorkshire/pioneer

10598 Crystal Lake Rd

CHECK BOX [] AND RETURN ENTIRE BILL FOR RECEIPT

2017 TOWN & COUNTY TAXES RECEIVER'S STUB Town of: Freedom

Pay By: 01/31/2017 02/28/2017

03/31/2017

0.00 1.367.99 13.68 1,367.99 27.36 1,367.99 1.367.99 1,381.67 1,395.35

Bill No. 000537 044200 14.019-1-12

Bank Code

TOTAL TAXES DUE

\$1,367.99

Hens-Zuppa Katherine Mahaney William 174 Margaret Dr Buffalo, NY 14226

School:

Property Address:



* For Fiscal Year 01/01/2017 to 12/31/2017

Bill No. Sequence No.

000538 551

Page No. 1 of 1

* Warrant Date 01/01/2017

MAKE CHECKS PAYABLE TO:

Freedom Tax Collector 1188 Eagle Street POB 89 Sandusky, NY 14133

TO PAY IN PERSON

1188 Eagle St Mon 9:00AM-1PM Wed noon-3PM (Jan only) Thurs 12-3PM (Jan only) & 6-8

Fri 9:00AM-1PM Sat 9:00AM - Noon

716-492-0961 ext 1

Hermann Linda L Hermann John M 414 B & S Rd

Farmersville Station.NY 14060

SWIS S/B/L ADDRESS & LEGAL DESCRIPTION & CK DIGIT

23.002-2-7.1 044200 Address: 414 B & S Rd Town of: Freedom Cuba-Rush Cent School:

NYS Tax & Finance School District Code:

172,900

100.00

172,900

240 - Rural res Roll Sect. 1 67.20

Parcel Acreage: Account No.

Bank Code

Estimated State Aid:

CNTY 21,300,484

TOWN 92,000

PROPERTY TAXPAYER'S BILL OF RIGHTS

The Total Assessed Value of this property is:

The Uniform Percentage of Value used to establish assessments in your municipality was: The assessor estimates the Full Market Value of this property as of July 1, 2015 was:

If you feel your assessment is too high, you have the right to seek a reduction in the future. For further information, please talk to your assessor or go to www.cattco.org/real_property. Please note that the period for filing complaints

on the above assessment has passed.

For more information, call your assessor at 716/492-0961

Value Tax Purpose Full Value Estimate Value Exemption Exemption Tax Purpose Full Value Estimate

PROPERTY TAXES Taxing Purpose	<u>S</u>	Total Tax Levy	% Change From Prior Year	Taxable Assessed Value or Units	Rates per \$1000 or per Unit	Tax Amount
			·			
County Tax - 2017		54,596,538	2.2	172,900.00	12.854959	2,222.62
Town Tax - 2017		486,474	0.5	172,900.00	4.152014	717.88
Famersville Fire	TOTAL	18,920	-6.8	172,900.00	.922197	159.45
If 65 or over, and this is your primary residence, you may be						
eligible for a Sr. Citiz	en exemption.	You must apply by 3/1.				

Property description(s): 09 06 03

PENALTY SCHEDULE	Penalty/Interest	<u>Amount</u>	Total Due
Due By: 01/31/2017	0.00	3,099.95	3,099.95
02/28/2017	31.00	3,099.95	3,130.95
03/31/2017	62.00	3,099.95	3,161.95

TOTAL TAXES DUE

\$3,099.95

Apply For Third Party Notification By: 12/15/2017

3.099.95

3,130.95

3,161.95

CHECK BOX [] AND RETURN ENTIRE BILL FOR RECEIPT

2017 TOWN & COUNTY TAXES RECEIVER'S STUB

03/31/2017

Pay By: 01/31/2017 0.00 02/28/2017

3.099.95 31.00 3,099.95 3,099.95 62.00

Bill No. 044200 23.002-2-7.1

000538

Bank Code

TOTAL TAXES DUE

\$3,099.95

Hermann Linda L Hermann John M 414 B & S Rd Farmersville Station, NY 14060

Town of:

School:

Property Address:

Freedom

Cuba-Rush Cent

414 B & S Rd



* For Fiscal Year 01/01/2017 to 12/31/2017

* Warrant Date 01/01/2017

Bill No. Sequence No.

1.85

000539 552

Page No. 1 of 1

MAKE CHECKS PAYABLE TO:

Freedom Tax Collector 1188 Eagle Street POB 89 Sandusky, NY 14133

716-492-0961 ext 1

TO PAY IN PERSON

1188 Eagle St Mon 9:00AM-1PM Wed noon-3PM (Jan only) Thurs 12-3PM (Jan only) & 6-8 Fri 9:00AM-1PM

Fri 9:00AM-1PM Sat 9:00AM - Noon

Hewitt Mary Lyn Hewitt Philip W PO Box 145 Delevan, NY 14042

SWIS S/B/L ADDRESS & LEGAL DESCRIPTION & CK DIGIT

044200 22.002-1-23

Address: 10209 Pigeon Hill Rd

Town of: Freedom

School: Yorkshire/pioneer

NYS Tax & Finance School District Code:

70,500

100.00

70,500

210 - 1 Family Res Roll Sect. 1

Parcel Acreage:

Account No. 0084

Estimated State Aid:

Bank Code

CNTY 21,300,484

TOWN 92,000

PROPERTY TAXPAYER'S BILL OF RIGHTS

The Total Assessed Value of this property is:

The **Uniform Percentage of Value** used to establish assessments in your municipality was: The assessor estimates the **Full Market Value** of this property **as of July 1, 2015 was:**

If you feel your assessment is too high, you have the right to seek a reduction in the future. For further information, please talk to your assessor or go to www.cattco.org/real_property. Please note that the period for filing complaints

on the above assessment has passed.

<u>Exemption</u> <u>Value Tax Purpose</u> <u>Full Value Estimate</u> <u>Exemption</u> <u>Value Tax Purpose</u> <u>Full Value Estimate</u>

PROPERTY TAXES Taxing Purpose	Total Tax Levy	% Change From <u>Prior Year</u>	Taxable Assessed Value or Units	Rates per \$1000 or per Unit	Tax Amount
County Tax - 2017	54,596,538	2.2	70,500.00	12.854959	906.27
Town Tax - 2017	486,474	0.5	70,500.00	4.152014	292.72
School Relevy					609.59
Delevan Fire T	OTAL 10,000	0.0	70,500.00	.422232	29.77
If 65 or over, and this is	your primary residence, you may be				

If 65 or over, and this is your primary residence, you may be eligible for a Sr. Citizen exemption. You must apply by 3/1. For more information, call your assessor at 716/492-0961 Taxes from one or more prior levies remain due and owing. For payment information contact the County Treasurers

Office at 716/701-3296 or 716/938-2290.

CONTINUED FAILURE TO PAY ALL OF THE TAXES LEVIED AGAINST THE

PROPERTY WILL RESULT IN THE LOSS OF YOUR PROPERTY.

Property description(s): 17 06 04

Penalty/Interest	<u>Amount</u>	Total Due
0.00	1,838.35	1,838.35
18.38	1,838.35	1,856.73
36.77	1,838.35	1,875.12
	0.00 18.38	0.00 1,838.35 18.38 1,838.35

TOTAL TAXES DUE

\$1,838.35

000539

22.002-1-23

Apply For Third Party Notification By: 12/15/2017

Freedom

Yorkshire/pioneer

10209 Pigeon Hill Rd

Taxes paid by _____CA CH

CHECK BOX [] AND RETURN ENTIRE BILL FOR RECEIPT

2017 TOWN & COUNTY TAXES RECEIVER'S STUB

 Pay By:
 01/31/2017
 0.00
 1,838.35
 1,838.35

 02/28/2017
 18.38
 1,838.35
 1,856.73

 03/31/2017
 36.77
 1,838.35
 1,875.12

TOTAL TAXES DUE \$1.838.35

Bill No.

044200

Bank Code

** Prior Taxes Due **

Hewitt Mary Lyn Hewitt Philip W PO Box 145 Delevan, NY 14042

Town of:

School:

Property Address:



* For Fiscal Year 01/01/2017 to 12/31/2017

* Warrant Date 01/01/2017

Bill No. Sequence No.

000540

Page No.

553 1 of 1

MAKE CHECKS PAYABLE TO:

Freedom Tax Collector 1188 Eagle Street POB 89 Sandusky, NY 14133

716-492-0961 ext 1

TO PAY IN PERSON

Sat 9:00AM - Noon

1188 Eagle St Mon 9:00AM-1PM Wed noon-3PM (Jan only) Thurs 12-3PM (Jan only) & 6-8 Fri 9:00AM-1PM

Higgins Cory R Higgins Jennifer 91 Hagerdon Rd Freedom, NY 14065

SWIS S/B/L ADDRESS & LEGAL DESCRIPTION & CK DIGIT

6.004-1-37.5 044200 Address: 91 Hagerdon Rd Town of: Freedom

School: Yorkshire/pioneer

NYS Tax & Finance School District Code:

215,000

100.00

240 - Rural res Roll Sect. 1 23.80

Parcel Acreage: Account No. 1303

Bank Code

Estimated State Aid:

CNTY 21,300,484

TOWN 92,000

PROPERTY TAXPAYER'S BILL OF RIGHTS

The Total Assessed Value of this property is:

The Uniform Percentage of Value used to establish assessments in your municipality was: The assessor estimates the Full Market Value of this property as of July 1, 2015 was:

215,000 If you feel your assessment is too high, you have the right to seek a reduction in the future. For further information, please talk to your assessor or go to www.cattco.org/real_property. Please note that the period for filing complaints on the above assessment has passed.

Value Tax Purpose Full Value Estimate Value Exemption Exemption Tax Purpose Full Value Estimate

PROPERTY TAXE	E <u>S</u>		% Change From	Taxable Assessed Value or Units	Rates per \$1000	
Taxing Purpose		Total Tax Levy	Prior Year		or per Unit	Tax Amount
County Tax - 2017		54,596,538	2.2	215,000.00	12.854959	2,763.82
Town Tax - 2017		486,474	0.5	215,000.00	4.152014	892.68
Arcade Fire	TOTAL	45,669	-13.8	215,000.00	.542396	116.62
If 65 or over, and this is your primary residence, you may be						
eligible for a Sr. Citizen exemption. You must apply by 3/1.						
For more information, call your assessor at 716/492-0961						

Property description(s): 06/07 06 03

Freedom

Yorkshire/pioneer

91 Hagerdon Rd

Ff 626.00

EDULE <u>Penalty/Interest</u> <u>Amo</u>	unt Total Due
0.00 3,7	773.12 3,773.12
017 37.73 3,7	773.12 3,810.85
75.46	773.12 3,848.58
017 37.73 3,7	773.12 3,8

TOTAL TAXES DUE

\$3,773.12

Apply For Third Party Notification By: 12/15/2017

CHECK BOX [] AND RETURN ENTIRE BILL FOR RECEIPT

2017 TOWN & COUNTY TAXES RECEIVER'S STUB

Pay By: 01/31/2017

02/28/2017

03/31/2017

0.00 3,773.12 37.73 3,773.12

75.46

3,773.12 3,810.85 3,848.58

Bill No. 000540 044200 6.004-1-37.5

Bank Code

TOTAL TAXES DUE

\$3,773.12

Higgins Cory R Higgins Jennifer 91 Hagerdon Rd Freedom, NY 14065

Town of:

School:

Property Address:



3.773.12

* For Fiscal Year 01/01/2017 to 12/31/2017

* Warrant Date 01/01/2017

Bill No. Sequence No.

000541 554

Page No.

1 of 1

MAKE CHECKS PAYABLE TO:

Freedom Tax Collector 1188 Eagle Street POB 89 Sandusky, NY 14133

716-492-0961 ext 1

TO PAY IN PERSON

1188 Eagle St Mon 9:00AM-1PM Wed noon-3PM (Jan only) Thurs 12-3PM (Jan only) & 6-8 Fri 9:00AM-1PM

Sat 9:00AM - Noon

Higgins James P **Higgins Rosemary** 770 Higgins Rd Freedom, NY 14065

SWIS S/B/L ADDRESS & LEGAL DESCRIPTION & CK DIGIT

044200 14.004-1-5 Address: 770 Higgins Rd Town of: Freedom

School: Yorkshire/pioneer

NYS Tax & Finance School District Code:

210 - 1 Family Res Roll Sect. 1

3.60

Parcel Acreage: Account No.

Bank Code

CNTY 21,300,484 **Estimated State Aid:**

166,300

100.00

166,300

TOWN 92,000

PROPERTY TAXPAYER'S BILL OF RIGHTS

The Total Assessed Value of this property is:

For more information, call your assessor at 716/492-0961

The Uniform Percentage of Value used to establish assessments in your municipality was: The assessor estimates the Full Market Value of this property as of July 1, 2015 was:

If you feel your assessment is too high, you have the right to seek a reduction in the future. For further information, please talk to your assessor or go to www.cattco.org/real_property. Please note that the period for filing complaints on the above assessment has passed.

Value Tax Purpose Full Value Estimate Value Exemption Exemption Tax Purpose Full Value Estimate

PROPERTY TAXES Taxing Purpose	<u>S</u>	Total Tax Levy	% Change From <u>Prior Year</u>	Taxable Assessed Value or Units	Rates per \$1000 or per Unit	Tax Amount	
County Tax - 2017		54,596,538	2.2	166,300.00	12.854959	2,137.78	
Town Tax - 2017		486,474	0.5	166,300.00	4.152014	690.48	
Famersville Fire	TOTAL	18,920	-6.8	166,300.00	.922197	153.36	
If 65 or over, and this	is your prima	ary residence, you may be					
eligible for a Sr. Citizen exemption. You must apply by 3/1.							

Property description(s): 20 06 03

Penalty/Interest	<u>Amount</u>	Total Due
0.00	2,981.62	2,981.62
29.82	2,981.62	3,011.44
59.63	2,981.62	3,041.25
	0.00 29.82	0.00 2,981.62 29.82 2,981.62

TOTAL TAXES DUE

\$2,981.62

Apply For Third Party Notification By: 12/15/2017

CHECK BOX [] AND RETURN ENTIRE BILL FOR RECEIPT

Bill No. 000541 2017 TOWN & COUNTY TAXES 044200 RECEIVER'S STUB 14.004-1-5 Town of: Freedom Pay By: 01/31/2017 **Bank Code** 0.00 2,981.62 2,981.62 School: Yorkshire/pioneer 02/28/2017 29.82 2,981.62 3,011.44 Property Address: 770 Higgins Rd TOTAL TAXES DUE 3,041.25 03/31/2017 59.63 2,981.62 \$2,981.62

Higgins James P **Higgins Rosemary** 770 Higgins Rd Freedom, NY 14065



* For Fiscal Year 01/01/2017 to 12/31/2017

* Warrant Date 01/01/2017

Bill No. Sequence No.

000542

Page No.

555 1 of 1

MAKE CHECKS PAYABLE TO:

Freedom Tax Collector 1188 Eagle Street POB 89 Sandusky, NY 14133

716-492-0961 ext 1

TO PAY IN PERSON

Sat 9:00AM - Noon

1188 Eagle St Mon 9:00AM-1PM Wed noon-3PM (Jan only) Thurs 12-3PM (Jan only) & 6-8 Fri 9:00AM-1PM

Higgins Rosemary E 770 Higgins Rd Freedom, NY 14065

SWIS S/B/L ADDRESS & LEGAL DESCRIPTION & CK DIGIT

14.002-3-3 044200 Address: 445 Freedom Rd Town of:

Freedom School:

Yorkshire/pioneer **NYS Tax & Finance School District Code:**

> 210 - 1 Family Res Roll Sect. 1 **Parcel Dimensions:** 60.00 X 140.00

Account No.

Bank Code

Estimated State Aid:

54,200

100.00

54,200

CNTY 21,300,484

TOWN 92,000

PROPERTY TAXPAYER'S BILL OF RIGHTS

The Total Assessed Value of this property is:

The Uniform Percentage of Value used to establish assessments in your municipality was: The assessor estimates the Full Market Value of this property as of July 1, 2015 was:

If you feel your assessment is too high, you have the right to seek a reduction in the future. For further information, please talk to your assessor or go to www.cattco.org/real_property. Please note that the period for filing complaints on the above assessment has passed.

Value Tax Purpose Full Value Estimate Value Exemption Exemption Tax Purpose Full Value Estimate

PROPERTY TAX	<u>ES</u>		% Change From	Taxable Assessed Value or Units	Rates per \$1000	
Taxing Purpose		Total Tax Levy	Prior Year	Tunus Tissessed (und of cinis	or per Unit	Tax Amount
County Tax - 2017		54,596,538	2.2	54,200.00	12.854959	696.74
Town Tax - 2017		486,474	0.5	54,200.00	4.152014	225.04
Arcade Fire	TOTAL	45,669	-13.8	54,200.00	.542396	29.40
If 65 or over, and this is your primary residence, you may be						
eligible for a Sr. Citizen exemption. You must apply by 3/1.						
For more information	on, call your asse	essor at 716/492-0961				

Property description(s): 13 06 03

PENALTY SCHEDULE	renaity/interest	Amount	Total Due
Due By: 01/31/2017	0.00	951.18	951.18
02/28/2017	9.51	951.18	960.69
03/31/2017	19.02	951.18	970.20

TOTAL TAXES DUE

\$951.18

Apply For Third Party Notification By: 12/15/2017

CHECK BOX [] AND RETURN ENTIRE BILL FOR RECEIPT

Bill No. 000542 2017 TOWN & COUNTY TAXES 044200 RECEIVER'S STUB 14.002-3-3 Town of: Freedom Pay By: 01/31/2017 **Bank Code** 0.00 951.18 951.18 School: Yorkshire/pioneer 02/28/2017 9.51 951.18 960.69 Property Address: 445 Freedom Rd TOTAL TAXES DUE 03/31/2017 19.02 951.18 970.20 \$951.18

Higgins Rosemary E 770 Higgins Rd Freedom, NY 14065



* For Fiscal Year 01/01/2017 to 12/31/2017

* Warrant Date 01/01/2017

Bill No. Sequence No.

000543

Page No.

556 1 of 1

MAKE CHECKS PAYABLE TO:

Freedom Tax Collector 1188 Eagle Street POB 89 Sandusky, NY 14133

716-492-0961 ext 1

TO PAY IN PERSON

1188 Eagle St Mon 9:00AM-1PM Wed noon-3PM (Jan only) Thurs 12-3PM (Jan only) & 6-8

Fri 9:00AM-1PM Sat 9:00AM - Noon

Hill John A Hill Jean L 11582 North Rd Freedom, NY 14065 SWIS S/B/L ADDRESS & LEGAL DESCRIPTION & CK DIGIT

6.004-1-39 044200 Address: 11582 North Rd Town of: Freedom

School: Yorkshire/pioneer

NYS Tax & Finance School District Code:

129,000

240 - Rural res Roll Sect. 1

12.16

Parcel Acreage: Account No.

Bank Code

Estimated State Aid:

CNTY 21,300,484

TOWN 92,000

PROPERTY TAXPAYER'S BILL OF RIGHTS

The Total Assessed Value of this property is:

For more information, call your assessor at 716/492-0961

The Uniform Percentage of Value used to establish assessments in your municipality was: 100.00 The assessor estimates the Full Market Value of this property as of July 1, 2015 was: 129,000

If you feel your assessment is too high, you have the right to seek a reduction in the future. For further information, please talk to your assessor or go to www.cattco.org/real_property. Please note that the period for filing complaints on the above assessment has passed.

Value Tax Purpose Full Value Estimate Value Exemption Exemption Tax Purpose Full Value Estimate

PROPERTY TAX	<u>KES</u>	Total Tax Levy	% Change From Prior Year	Taxable Assessed Value or Units	Rates per \$1000 or per Unit	Tax Amount		
Tuning Turpose		<u> </u>			or per cine			
County Tax - 2017	7	54,596,538	2.2	129,000.00	12.854959	1,658.29		
Town Tax - 2017		486,474	0.5	129,000.00	4.152014	535.61		
Arcade Fire	TOTAL	45,669	-13.8	129,000.00	.542396	69.97		
If 65 or over, and t	this is your prima	ry residence, you may be						
eligible for a Sr. C	eligible for a Sr. Citizen exemption. You must apply by 3/1.							

Property description(s): 15 06 03

PENALTY SCHEDULE	renaity/interest	Amount	1 otai Due
Due By: 01/31/2017	0.00	2,263.87	2,263.87
02/28/2017	22.64	2,263.87	2,286.51
03/31/2017	45.28	2,263.87	2,309.15

TOTAL TAXES DUE

\$2,263.87

Apply For Third Party Notification By: 12/15/2017

CHECK BOX [] AND RETURN ENTIRE BILL FOR RECEIPT

Bill No. 000543 2017 TOWN & COUNTY TAXES RECEIVER'S STUB 044200 6.004-1-39 Town of: Freedom Pay By: 01/31/2017 **Bank Code** 0.00 2,263,87 2,263,87 School: Yorkshire/pioneer 02/28/2017 22.64 2,263.87 2,286.51 Property Address: TOTAL TAXES DUE 11582 North Rd 03/31/2017 45.28 2,309.15 2,263.87 \$2,263.87

Hill John A Hill Jean L. 11582 North Rd Freedom, NY 14065



* For Fiscal Year 01/01/2017 to 12/31/2017

* Warrant Date 01/01/2017

Bill No. Sequence No.

000544 557

1 of 1

Page No.

MAKE CHECKS PAYABLE TO:

Freedom Tax Collector 1188 Eagle Street POB 89 Sandusky, NY 14133

716-492-0961 ext 1

Taxing Purpose

TO PAY IN PERSON

1188 Eagle St Mon 9:00AM-1PM Wed noon-3PM (Jan only) Thurs 12-3PM (Jan only) & 6-8 Fri 9:00AM-1PM

Sat 9:00AM - Noon

Hill John A Sr 11582 North Rd Freedom, NY 14065

SWIS S/B/L ADDRESS & LEGAL DESCRIPTION & CK DIGIT

044200 6.004-1-44.7 Address: North Rd Town of: Freedom

Yorkshire/pioneer School:

NYS Tax & Finance School District Code:

2,800

2,800

Rates per \$1000

or per Unit

12.854959

4.152014

.542396

100.00

314 - Rural vac<10 Roll Sect. 1 1.65

Parcel Acreage: Account No.

Bank Code

Estimated State Aid:

CNTY 21,300,484

Full Value Estimate

Tax Amount

35.99

11.63 1.52

TOWN 92,000

PROPERTY TAXPAYER'S BILL OF RIGHTS

The Total Assessed Value of this property is:

The Uniform Percentage of Value used to establish assessments in your municipality was: The assessor estimates the Full Market Value of this property as of July 1, 2015 was:

If you feel your assessment is too high, you have the right to seek a reduction in the future. For further information, please talk to your assessor or go to www.cattco.org/real_property. Please note that the period for filing complaints on the above assessment has passed.

% Change From

Prior Year

2.2

0.5

-13.8

Value Tax Purpose Full Value Estimate Value Exemption Exemption Tax Purpose

PROPERTY TAXES	Tavabla Assessed Value or Units	Dates non \$1000	

County Tax - 2017		54,596,538			
Town Tax - 2017		486,474			
Arcade Fire	TOTAL	45,669			
If 65 or over, and this is your primary residence, you may be					
eligible for a Sr. Ci	tizen exemption.	You must apply by 3/1.			
For more information, call your assessor at 716/492-0961					

Property description(s): 15 06 03

PENALTY SCHEDULE	Penalty/Interest	Amount	Total Due
Due By: 01/31/2017	0.00	49.14	49.14
02/28/2017	0.49	49.14	49.63
03/31/2017	0.98	49.14	50.12

Total Tax Levy

TOTAL TAXES DUE

Taxable Assessed Value or Units

2,800.00

2,800.00

2,800.00

\$49.14

Apply For Third Party Notification By: 12/15/2017

CHECK BOX [] AND RETURN ENTIRE BILL FOR RECEIPT

		2017 TOWN & (COUNTY TA	XES		Bill No. 000544
Town of:	Freedom	RECEIVER'S	S STUB			044200 6.004-1-44.7
School:	Yorkshire/pioneer	Pay By: 01/31/2017	0.00	49.14	49.14	Bank Code
Property Address:	North Rd	02/28/2017	0.49	49.14	49.63	TOTAL TAXES DUE
Troperty Address.	Tiordi Ita	03/31/2017	0.98	49.14	50.12	\$40.14

Hill John A Sr 11582 North Rd Freedom, NY 14065



* For Fiscal Year 01/01/2017 to 12/31/2017

* Warrant Date 01/01/2017

Bill No. Sequence No.

Page No.

000545

558 1 of 1

MAKE CHECKS PAYABLE TO:

Freedom Tax Collector 1188 Eagle Street POB 89 Sandusky, NY 14133

716-492-0961 ext 1

TO PAY IN PERSON

Sat 9:00AM - Noon

1188 Eagle St Mon 9:00AM-1PM Wed noon-3PM (Jan only) Thurs 12-3PM (Jan only) & 6-8 Fri 9:00AM-1PM

Hill John S Hill Bonnie L 11511 Hughes Rd Arcade, NY 14009 SWIS S/B/L ADDRESS & LEGAL DESCRIPTION & CK DIGIT

6.004-1-46.4 044200 Address: 11511 Hughes Rd

Town of: Freedom

School: Yorkshire/pioneer

NYS Tax & Finance School District Code:

210 - 1 Family Res Roll Sect. 1 Parcel Acreage: 2.60

Account No.

Bank Code

CNTY 21,300,484 **Estimated State Aid:** 109,300

100.00

109,300

TOWN 92,000

PROPERTY TAXPAYER'S BILL OF RIGHTS

The Total Assessed Value of this property is:

For more information, call your assessor at 716/492-0961

The Uniform Percentage of Value used to establish assessments in your municipality was: The assessor estimates the Full Market Value of this property as of July 1, 2015 was:

If you feel your assessment is too high, you have the right to seek a reduction in the future. For further information, please talk to your assessor or go to www.cattco.org/real_property. Please note that the period for filing complaints on the above assessment has passed.

Value Tax Purpose Full Value Estimate Value Exemption Exemption Tax Purpose Full Value Estimate

PROPERTY TAXES Taxing Purpose	<u>3</u>	Total Tax Levy	% Change From <u>Prior Year</u>	Taxable Assessed Value or Units	Rates per \$1000 or per Unit	Tax Amount
County Tax - 2017		54,596,538	2.2	109,300.00	12.854959	1,405.05
Town Tax - 2017		486,474	0.5	109,300.00	4.152014	453.82
Arcade Fire	TOTAL	45,669	-13.8	109,300.00	.542396	59.28
If 65 or over, and this	is your primar	ry residence, you may be				
eligible for a Sr. Citize	en exemption.	You must apply by 3/1.				

Property description(s): 22 06 03

Penalty/Interest	<u>Amount</u>	Total Due
0.00	1,918.15	1,918.15
19.18	1,918.15	1,937.33
38.36	1,918.15	1,956.51
	0.00 19.18	0.00 1,918.15 19.18 1,918.15

TOTAL TAXES DUE

\$1,918.15

Apply For Third Party Notification By: 12/15/2017

CHECK BOX [] AND RETURN ENTIRE BILL FOR RECEIPT

Bill No. 000545 2017 TOWN & COUNTY TAXES 044200 6.004-1-46.4 RECEIVER'S STUB Town of: Freedom Pay By: 01/31/2017 **Bank Code** 0.00 1.918.15 1.918.15 School: Yorkshire/pioneer 02/28/2017 19.18 1,918.15 1,937.33 Property Address: TOTAL TAXES DUE 11511 Hughes Rd 03/31/2017 38.36 1,918.15 1,956.51 \$1,918.15

Hill John S Hill Bonnie L. 11511 Hughes Rd Arcade, NY 14009



* For Fiscal Year 01/01/2017 to 12/31/2017

* Warrant Date 01/01/2017

Bill No. Sequence No.

000546 559

Page No. 1 of 1

MAKE CHECKS PAYABLE TO:

Freedom Tax Collector 1188 Eagle Street POB 89

716-492-0961 ext 1

Sandusky, NY 14133

TO PAY IN PERSON

Sat 9:00AM - Noon

1188 Eagle St Mon 9:00AM-1PM Wed noon-3PM (Jan only) Thurs 12-3PM (Jan only) & 6-8 Fri 9:00AM-1PM

Hill Susan L 1306 Eagle St Arcade, NY 14009

SWIS S/B/L ADDRESS & LEGAL DESCRIPTION & CK DIGIT

14.005-1-51 044200 Address: 1306 Eagle St Town of: Freedom

School: Yorkshire/pioneer

NYS Tax & Finance School District Code:

72,200

100.00

72,200

210 - 1 Family Res Roll Sect. 1 **Parcel Dimensions:** 100.00 X 125.00

Account No. 0112 **Bank Code** 017

Estimated State Aid:

CNTY 21,300,484

TOWN 92,000

PROPERTY TAXPAYER'S BILL OF RIGHTS

The Total Assessed Value of this property is:

For more information, call your assessor at 716/492-0961

The Uniform Percentage of Value used to establish assessments in your municipality was: The assessor estimates the Full Market Value of this property as of July 1, 2015 was:

If you feel your assessment is too high, you have the right to seek a reduction in the future. For further information, please talk to your assessor or go to www.cattco.org/real_property. Please note that the period for filing complaints on the above assessment has passed.

Value Tax Purpose Full Value Estimate Value Exemption Exemption Tax Purpose Full Value Estimate

PROPERTY TAX	<u>ES</u>	T-4-1 T I	% Change From	Taxable Assessed Value or Units	Rates per \$1000	T A	
Taxing Purpose		Total Tax Levy	<u>Prior Year</u>		<u>or per Unit</u>	Tax Amount	
County Tax - 2017		54,596,538	2.2	72,200.00	12.854959	928.13	
Town Tax - 2017		486,474	0.5	72,200.00	4.152014	299.78	
Arcade Fire	TOTAL	45,669	-13.8	72,200.00	.542396	39.16	
Light	TOTAL	2,500	0.0	72,200.00	.249813	18.04	
If 65 or over, and this is your primary residence, you may be							
eligible for a Sr. Citizen exemption. You must apply by 3/1.							

Property description(s): 38 06 03

PENALTY SCHEDULE	Penalty/Interest	Amount	Total Due
Due By: 01/31/2017	0.00	1,285.11	1,285.11
02/28/2017	12.85	1,285.11	1,297.96
03/31/2017	25.70	1,285.11	1,310.81

TOTAL TAXES DUE

\$1,285.11

Apply For Third Party Notification By: 12/15/2017

CHECK BOX [] AND RETURN ENTIRE BILL FOR RECEIPT

Bill No. 000546 2017 TOWN & COUNTY TAXES 044200 14.005-1-51 RECEIVER'S STUB Freedom Town of: Pay By: 01/31/2017 Bank Code 017 0.00 1.285.11 1,285.11 School: Yorkshire/pioneer 02/28/2017 12.85 1,285.11 1,297.96 Property Address: TOTAL TAXES DUE 1306 Eagle St 03/31/2017 25.70 1,285.11 1,310.81 \$1,285.11

Hill Susan L 1306 Eagle St Arcade, NY 14009



* For Fiscal Year 01/01/2017 to 12/31/2017

* Warrant Date 01/01/2017

Bill No. Sequence No.

000547 560

Page No.

1 of 1

MAKE CHECKS PAYABLE TO:

Freedom Tax Collector 1188 Eagle Street POB 89 Sandusky, NY 14133

716-492-0961 ext 1

TO PAY IN PERSON

1188 Eagle St Mon 9:00AM-1PM Wed noon-3PM (Jan only) Thurs 12-3PM (Jan only) & 6-8

Fri 9:00AM-1PM Sat 9:00AM - Noon

Hillman Michael Hillman Margaret 1940 Edmunds Rd Freedom, NY 14065

SWIS S/B/L ADDRESS & LEGAL DESCRIPTION & CK DIGIT

13.004-1-6.2 044200 Address: 1940 Edmunds Rd

Town of: Freedom

School: Yorkshire/pioneer

NYS Tax & Finance School District Code:

185,300

100.00

185,300

240 - Rural res Roll Sect. 1

Parcel Acreage: 25.65 Account No. 1121 **Bank Code** 017

Estimated State Aid:

CNTY 21,300,484

TOWN 92,000

PROPERTY TAXPAYER'S BILL OF RIGHTS

The Total Assessed Value of this property is:

The Uniform Percentage of Value used to establish assessments in your municipality was:

The assessor estimates the Full Market Value of this property as of July 1, 2015 was:

If you feel your assessment is too high, you have the right to seek a reduction in the future. For further information, please talk to your assessor or go to www.cattco.org/real_property. Please note that the period for filing complaints on the above assessment has passed.

Value Tax Purpose Full Value Estimate Value Exemption Exemption Tax Purpose Full Value Estimate

PROPERTY TAXI	ES		% Change From	Taxable Assessed Value or Units	Rates per \$1000	
Taxing Purpose		Total Tax Levy	Prior Year		or per Unit	Tax Amount
County Tax - 2017		54,596,538	2.2	185,300.00	12.854959	2,382.02
Town Tax - 2017		486,474	0.5	185,300.00	4.152014	769.37
Arcade Fire	TOTAL	45,669	-13.8	185,300.00	.542396	100.51
If 65 or over, and this is your primary residence, you may be						
eligible for a Sr. Citizen exemption. You must apply by 3/1.						
For more information, call your assessor at 716/492-0961						

Property description(s): 12/13 06 04

Penaity/Interest	<u>Amount</u>	<u> 1 otai Due</u>
0.00	3,251.90	3,251.90
32.52	3,251.90	3,284.42
65.04	3,251.90	3,316.94
	0.00 32.52	0.00 3,251.90 32.52 3,251.90

TOTAL TAXES DUE

\$3,251.90

Apply For Third Party Notification By: 12/15/2017

CHECK BOX [] AND RETURN ENTIRE BILL FOR RECEIPT

Bill No. 000547 2017 TOWN & COUNTY TAXES 044200 13.004-1-6.2 RECEIVER'S STUB Town of: Freedom Pay By: 01/31/2017 Bank Code 017 0.00 3.251.90 3.251.90 School: Yorkshire/pioneer 02/28/2017 32.52 3,251.90 3,284.42 Property Address: 1940 Edmunds Rd TOTAL TAXES DUE 03/31/2017 65.04 3,251.90 3,316.94 \$3,251.90

Hillman Michael Hillman Margaret 1940 Edmunds Rd Freedom, NY 14065



* For Fiscal Year 01/01/2017 to 12/31/2017

* Warrant Date 01/01/2017

Bill No. Sequence No.

1.65

Page No.

000548 561

1 of 1

MAKE CHECKS PAYABLE TO:

Freedom Tax Collector 1188 Eagle Street POB 89 Sandusky, NY 14133

716-492-0961 ext 1

TO PAY IN PERSON

1188 Eagle St Mon 9:00AM-1PM Wed noon-3PM (Jan only) Thurs 12-3PM (Jan only) & 6-8

Fri 9:00AM-1PM Sat 9:00AM - Noon

Hint Jason A 11993 Bixby Hill Rd Arcade, NY 14009

SWIS S/B/L ADDRESS & LEGAL DESCRIPTION & CK DIGIT

5.004-1-33.2 044200

Address: 11993 Bixby Hill Rd

Town of: Freedom

School: Yorkshire/pioneer

NYS Tax & Finance School District Code:

210 - 1 Family Res Roll Sect. 1

Parcel Acreage:

Account No.

Bank Code

CNTY 21,300,484 **Estimated State Aid:** 100,700

100.00

100,700

TOWN 92,000

PROPERTY TAXPAYER'S BILL OF RIGHTS The Total Assessed Value of this property is:

The Uniform Percentage of Value used to establish assessments in your municipality was:

The assessor estimates the Full Market Value of this property as of July 1, 2015 was:

If you feel your assessment is too high, you have the right to seek a reduction in the future. For further information, please talk to your assessor or go to www.cattco.org/real_property. Please note that the period for filing complaints on the above assessment has passed.

Value Tax Purpose Full Value Estimate Value Exemption Exemption Tax Purpose Full Value Estimate

PROPERTY TAXE	<u>S</u>		% Change From	Taxable Assessed Value or Units	Rates per \$1000	
Taxing Purpose		Total Tax Levy	Prior Year		or per Unit	Tax Amount
County Tax - 2017		54,596,538	2.2	100,700.00	12.854959	1,294.49
Town Tax - 2017		486,474	0.5	100,700.00	4.152014	418.11
Delevan Fire	TOTAL	10,000	0.0	100,700.00	.422232	42.52
If 65 or over, and this is your primary residence, you may be						
eligible for a Sr. Citizen exemption. You must apply by 3/1.						
For more information, call your assessor at 716/492-0961						

Property description(s): 31 06 04

Penaity/Interest	Amount	<u> 1 otai Due</u>
0.00	1,755.12	1,755.12
17.55	1,755.12	1,772.67
35.10	1,755.12	1,790.22
	0.00 17.55	0.00 1,755.12 17.55 1,755.12

TOTAL TAXES DUE

\$1,755.12

Apply For Third Party Notification By: 12/15/2017

CHECK BOX [] AND RETURN ENTIRE BILL FOR RECEIPT

Bill No. 000548 2017 TOWN & COUNTY TAXES 044200 5.004-1-33.2 RECEIVER'S STUB Freedom Town of: Pay By: 01/31/2017 **Bank Code** 0.00 1.755.12 1,755,12 School: Yorkshire/pioneer 02/28/2017 17.55 1,755.12 1,772.67 Property Address: 11993 Bixby Hill Rd TOTAL TAXES DUE 03/31/2017 35.10 1,755.12 1,790.22 \$1,755.12

Hint Jason A 11993 Bixby Hill Rd Arcade, NY 14009



* For Fiscal Year 01/01/2017 to 12/31/2017

* Warrant Date 01/01/2017

Bill No. Sequence No.

000549 562 1 of 1

Page No.

MAKE CHECKS PAYABLE TO:

Freedom Tax Collector 1188 Eagle Street POB 89 Sandusky, NY 14133

716-492-0961 ext 1

TO PAY IN PERSON

1188 Eagle St Mon 9:00AM-1PM Wed noon-3PM (Jan only) Thurs 12-3PM (Jan only) & 6-8

Fri 9:00AM-1PM Sat 9:00AM - Noon

Hitchcock Alvina Hitchcock Jeffery 1630 Siloam Rd Delevan, NY 14042

SWIS S/B/L ADDRESS & LEGAL DESCRIPTION & CK DIGIT

22.002-3-7.1 044200 Address: 1630 Siloam Rd Town of: Freedom

Yorkshire/pioneer School:

NYS Tax & Finance School District Code:

136,800

100.00

136,800

210 - 1 Family Res Roll Sect. 1 7.85

Parcel Acreage: Account No.

Bank Code

Estimated State Aid:

CNTY 21,300,484

TOWN 92,000

PROPERTY TAXPAYER'S BILL OF RIGHTS

The Total Assessed Value of this property is:

The Uniform Percentage of Value used to establish assessments in your municipality was:

The assessor estimates the Full Market Value of this property as of July 1, 2015 was:

If you feel your assessment is too high, you have the right to seek a reduction in the future. For further information, please talk to your assessor or go to www.cattco.org/real_property. Please note that the period for filing complaints on the above assessment has passed.

Value Tax Purpose Full Value Estimate Value Exemption Exemption Tax Purpose Full Value Estimate Ag Dist 3,058 CO/TOWN/SCH 3,058

PROPERTY TAXE	E <u>S</u>		% Change From	Taxable Assessed Value or Units	Rates per \$1000			
Taxing Purpose		Total Tax Levy	Prior Year		or per Unit	Tax Amount		
County Tax - 2017		54,596,538	2.2	133,742.00	12.854959	1,719.25		
Town Tax - 2017		486,474	0.5	133,742.00	4.152014	555.30		
Famersville Fire	TOTAL	18,920	-6.8	136,800.00	.922197	126.16		
If 65 or over, and this is your primary residence, you may be								
eligible for a Sr. Citizen exemption. You must apply by 3/1								

MAY BE SUBJECT TO PAYMENT UNDER AG DIST LAW UNTIL 2020

For more information, call your assessor at 716/492-0961

Property description(s): 01 06 04

Penalty/Interest	<u>Amount</u>	Total Due
0.00	2,400.71	2,400.71
24.01	2,400.71	2,424.72
48.01	2,400.71	2,448.72
	0.00 24.01	0.00 2,400.71 24.01 2,400.71

TOTAL TAXES DUE

0.00

24.01

48.01

\$2,400.71

Apply For Third Party Notification By: 12/15/2017

Freedom

Yorkshire/pioneer

1630 Siloam Rd

CHECK BOX [] AND RETURN ENTIRE BILL FOR RECEIPT

2017 TOWN & COUNTY TAXES RECEIVER'S STUB

Pay By: 01/31/2017

02/28/2017

03/31/2017

2,400.71 2,400.71 2,400.71 2,424.72 2,448.72 2,400.71

Bill No. 000549 044200 22.002-3-7.1

Bank Code

TOTAL TAXES DUE

\$2,400.71

Hitchcock Alvina Hitchcock Jeffery 1630 Siloam Rd Delevan, NY 14042

Town of:

School:

Property Address:



* For Fiscal Year 01/01/2017 to 12/31/2017

* Warrant Date 01/01/2017

Bill No. Sequence No.

000550

Page No.

563 1 of 1

MAKE CHECKS PAYABLE TO:

Freedom Tax Collector 1188 Eagle Street POB 89 Sandusky, NY 14133

716-492-0961 ext 1

TO PAY IN PERSON

Sat 9:00AM - Noon

1188 Eagle St Mon 9:00AM-1PM Wed noon-3PM (Jan only) Thurs 12-3PM (Jan only) & 6-8 Fri 9:00AM-1PM

Hitchcock Alvina A 1630 Siloam Rd Delevan, NY 14042

SWIS S/B/L ADDRESS & LEGAL DESCRIPTION & CK DIGIT

14.004-1-21.6 044200 Address: 10736 Osmun Rd Town of: Freedom

School: Yorkshire/pioneer

NYS Tax & Finance School District Code:

210 - 1 Family Res Roll Sect. 1 **Parcel Dimensions:** 108.90 X 175.00

Account No.

Bank Code

Estimated State Aid:

CNTY 21,300,484

TOWN 92,000

PROPERTY TAXPAYER'S BILL OF RIGHTS The Total Assessed Value of this property is:

48,300 The Uniform Percentage of Value used to establish assessments in your municipality was: 100.00 The assessor estimates the Full Market Value of this property as of July 1, 2015 was: 48,300

If you feel your assessment is too high, you have the right to seek a reduction in the future. For further information, please talk to your assessor or go to www.cattco.org/real_property. Please note that the period for filing complaints on the above assessment has passed.

Total Due

865.97

874.63

883.29

Exemption	<u>Value</u>	Tax Purpose	Full Value Estimate	Exemption	<u>Value</u>	Tax Purpose	Full Value Estimate
------------------	--------------	-------------	---------------------	------------------	--------------	-------------	---------------------

PROPERTY TAXE	<u>S</u>		% Change From	Taxable Assessed Value or Units	Rates per \$1000		
Taxing Purpose		Total Tax Levy	Prior Year	Tunuse Tablessed Value of Chills	or per Unit	Tax Amount	
County Tax - 2017		54,596,538	2.2	48,300.00	12.854959	620.89	
Town Tax - 2017		486,474	0.5	48,300.00	4.152014	200.54	
Famersville Fire	TOTAL	18,920	-6.8	48,300.00	.922197	44.54	
If 65 or over, and this is your primary residence, you may be							
eligible for a Sr. Citizen exemption. You must apply by 3/1.							
For more information, call your assessor at 716/492-0961							

Property description(s): 11 06 03 Land Contract PENALTY SCHEDULE Penalty/Interest Amount Due By: 01/31/2017 0.00

10736 Osmun Rd

865.97 02/28/2017 8.66 865.97 03/31/2017 17.32 865.97 TOTAL TAXES DUE

\$865.97

000550

\$865.97

Apply For Third Party Notification By: 12/15/2017

CHECK BOX [] AND RETURN ENTIRE BILL FOR RECEIPT

2017 TOWN & COUNTY TAXES RECEIVER'S STUB Freedom Yorkshire/pioneer

Pay By: 01/31/2017 0.00 865.97 865.97 02/28/2017 8.66 865.97 874.63 03/31/2017 17.32 865.97 883.29

Hitchcock Alvina A 1630 Siloam Rd Delevan, NY 14042

Town of:

School:

Property Address:

044200 14.004-1-21.6

TOTAL TAXES DUE

Bill No.

Bank Code

* For Fiscal Year 01/01/2017 to 12/31/2017

* Warrant Date 01/01/2017

Bill No. Sequence No.

000551 564 1 of 1

Page No.

MAKE CHECKS PAYABLE TO:

Freedom Tax Collector 1188 Eagle Street POB 89 Sandusky, NY 14133

716-492-0961 ext 1

TO PAY IN PERSON

1188 Eagle St Mon 9:00AM-1PM Wed noon-3PM (Jan only) Thurs 12-3PM (Jan only) & 6-8

Fri 9:00AM-1PM Sat 9:00AM - Noon

Hitchcock Alvina A 1630 Siloam Rd Delevan, NY 14042 SWIS S/B/L ADDRESS & LEGAL DESCRIPTION & CK DIGIT

22.002-3-10.2 044200 Address: 1524 Siloam Rd Town of: Freedom

Yorkshire/pioneer School:

NYS Tax & Finance School District Code:

75,600

100.00

75,600

210 - 1 Family Res Roll Sect. 1

Parcel Acreage: 1.05

Account No.

Bank Code

Estimated State Aid:

CNTY 21,300,484

TOWN 92,000

PROPERTY TAXPAYER'S BILL OF RIGHTS

The Total Assessed Value of this property is:

The Uniform Percentage of Value used to establish assessments in your municipality was: The assessor estimates the Full Market Value of this property as of July 1, 2015 was:

If you feel your assessment is too high, you have the right to seek a reduction in the future. For further information, please talk to your assessor or go to www.cattco.org/real_property. Please note that the period for filing complaints on the above assessment has passed.

Value Tax Purpose Full Value Estimate Value Exemption Exemption Tax Purpose Full Value Estimate

PROPERTY TAXES	<u>S</u>		% Change From	Taxable Assessed Value or Units	Rates per \$1000		
Taxing Purpose		Total Tax Levy	Prior Year		or per Unit	Tax Amount	
County Tax - 2017		54,596,538	2.2	75,600.00	12.854959	971.83	
Town Tax - 2017		486,474	0.5	75,600.00	4.152014	313.89	
Famersville Fire	TOTAL	18,920	-6.8	75,600.00	.922197	69.72	
If 65 or over, and this is your primary residence, you may be							
eligible for a Sr. Citizen exemption. You must apply by 3/1.							
For more information, call your assessor at 716/492-0961							

Property description(s): 01 06 04

Penaity/Interest	Amount	<u> 1 otal Due</u>
0.00	1,355.44	1,355.44
13.55	1,355.44	1,368.99
27.11	1,355.44	1,382.55
	0.00 13.55	0.00 1,355.44 13.55 1,355.44

TOTAL TAXES DUE

\$1,355.44

Apply For Third Party Notification By: 12/15/2017

CHECK BOX [] AND RETURN ENTIRE BILL FOR RECEIPT

Bill No. 000551 2017 TOWN & COUNTY TAXES 044200 22.002-3-10.2 RECEIVER'S STUB Town of: Freedom Pay By: 01/31/2017 **Bank Code** 0.00 1.355.44 1,355,44 School: Yorkshire/pioneer 02/28/2017 13.55 1,355.44 1,368.99 Property Address: 1524 Siloam Rd TOTAL TAXES DUE 03/31/2017 27.11 1,355.44 1,382.55 \$1,355.44

Hitchcock Alvina A 1630 Siloam Rd Delevan, NY 14042



* For Fiscal Year 01/01/2017 to 12/31/2017

* Warrant Date 01/01/2017

Bill No. Sequence No.

Page No.

000552 565

1 of 1

Roll Sect. 1

MAKE CHECKS PAYABLE TO:

Freedom Tax Collector 1188 Eagle Street POB 89 Sandusky, NY 14133

716-492-0961 ext 1

TO PAY IN PERSON

1188 Eagle St Mon 9:00AM-1PM Wed noon-3PM (Jan only) Thurs 12-3PM (Jan only) & 6-8 Fri 9:00AM-1PM

Sat 9:00AM - Noon

Hitchcock Alvina A 1630 Siloam Rd Delevan, NY 14042

SWIS S/B/L ADDRESS & LEGAL DESCRIPTION & CK DIGIT

23.001-1-3.5 044200 Address: 1429 Cross Rd Town of: Freedom

Yorkshire/pioneer School:

NYS Tax & Finance School District Code:

270 - Mfg housing 1.75

Parcel Acreage: Account No.

Bank Code

CNTY 21,300,484 **Estimated State Aid:**

28,700

100.00

28,700

TOWN 92,000

PROPERTY TAXPAYER'S BILL OF RIGHTS

The Total Assessed Value of this property is:

For more information, call your assessor at 716/492-0961

The Uniform Percentage of Value used to establish assessments in your municipality was:

The assessor estimates the Full Market Value of this property as of July 1, 2015 was:

If you feel your assessment is too high, you have the right to seek a reduction in the future. For further information, please talk to your assessor or go to www.cattco.org/real_property. Please note that the period for filing complaints on the above assessment has passed.

Value Tax Purpose Full Value Estimate Value Exemption Exemption Tax Purpose Full Value Estimate

PROPERTY TAXES		% Change From Taxa	Taxable Assessed Value or Units	Rates per \$1000				
Taxing Purpose		Total Tax Levy	Prior Year		or per Unit	Tax Amount		
County Tax - 2017		54,596,538	2.2	28,700.00	12.854959	368.94		
Town Tax - 2017		486,474	0.5	28,700.00	4.152014	119.16		
Famersville Fire	TOTAL	18,920	-6.8	28,700.00	.922197	26.47		
If 65 or over, and this	If 65 or over, and this is your primary residence, you may be							
eligible for a Sr. Citiz	en exemption	You must apply by 3/1.						

Property description(s): 34 06 03

Penalty/Interest	<u>Amount</u>	Total Due
0.00	514.57	514.57
5.15	514.57	519.72
10.29	514.57	524.86
	0.00 5.15	0.00 514.57 5.15 514.57

TOTAL TAXES DUE

\$514.57

Apply For Third Party Notification By: 12/15/2017

CHECK BOX [] AND RETURN ENTIRE BILL FOR RECEIPT

Bill No. 000552 2017 TOWN & COUNTY TAXES 044200 23.001-1-3.5 RECEIVER'S STUB Freedom Town of: Pay By: 01/31/2017 **Bank Code** 0.00 514.57 514.57 School: Yorkshire/pioneer 02/28/2017 5.15 514.57 519.72 Property Address: 1429 Cross Rd TOTAL TAXES DUE 03/31/2017 10.29 514.57 524.86 \$514.57

Hitchcock Alvina A 1630 Siloam Rd Delevan, NY 14042



* For Fiscal Year 01/01/2017 to 12/31/2017

* Warrant Date 01/01/2017

Bill No. Sequence No.

000553 566

Page No.

1 of 1

MAKE CHECKS PAYABLE TO:

Freedom Tax Collector 1188 Eagle Street POB 89 Sandusky, NY 14133

716-492-0961 ext 1

TO PAY IN PERSON

1188 Eagle St Mon 9:00AM-1PM Wed noon-3PM (Jan only) Thurs 12-3PM (Jan only) & 6-8

Fri 9:00AM-1PM Sat 9:00AM - Noon

Hitchcock Andrew Hitchcock Shannon

10840 Brown Schoolhouse Rd

Freedom, NY 14065

SWIS S/B/L ADDRESS & LEGAL DESCRIPTION & CK DIGIT

13.004-1-4.13 044200

Address: 10840 Brown School House Rd

Town of: Freedom

School: Yorkshire/pioneer

NYS Tax & Finance School District Code:

210 - 1 Family Res Roll Sect. 1

Parcel Acreage: 4.45

143,000

100.00

143,000

Account No. 1451 **Bank Code** 017

Estimated State Aid:

CNTY 21,300,484

TOWN 92,000

PROPERTY TAXPAYER'S BILL OF RIGHTS

The Total Assessed Value of this property is:

The Uniform Percentage of Value used to establish assessments in your municipality was: The assessor estimates the Full Market Value of this property as of July 1, 2015 was:

If you feel your assessment is too high, you have the right to seek a reduction in the future. For further information, please talk to your assessor or go to www.cattco.org/real_property. Please note that the period for filing complaints on the above assessment has passed.

For more information, call your assessor at 716/492-0961

Value Tax Purpose Full Value Estimate Value Exemption Exemption Tax Purpose Full Value Estimate

PROPERTY TAXES	<u>5</u>		% Change From	Taxable Assessed Value or Units	Rates per \$1000	
Taxing Purpose		Total Tax Levy	Prior Year		or per Unit	Tax Amount
County Tax - 2017		54,596,538	2.2	143,000.00	12.854959	1,838.26
Town Tax - 2017		486,474	0.5	143,000.00	4.152014	593.74
Arcade Fire	TOTAL	45,669	-13.8	143,000.00	.542396	77.56
If 65 or over, and this is your primary residence, you may be						
eligible for a Sr. Citize	en exemption.	You must apply by 3/1.				

Ff 1055.00 Property description(s): 12 06 04

PENALTY SCHEDULE	Penalty/Interest	Amount	Total Due
Due By: 01/31/2017	0.00	2,509.56	2,509.56
02/28/2017	25.10	2,509.56	2,534.66
03/31/2017	50.19	2,509.56	2,559.75

TOTAL TAXES DUE

\$2,509.56

Apply For Third Party Notification By: 12/15/2017

CHECK BOX [] AND RETURN ENTIRE BILL FOR RECEIPT

Bill No. 000553 2017 TOWN & COUNTY TAXES 044200 13.004-1-4.13 RECEIVER'S STUB Town of: Freedom Pay By: 01/31/2017 Bank Code 017 0.00 2,509,56 2,509.56 School: Yorkshire/pioneer 02/28/2017 25.10 2,509.56 2,534.66 Property Address: 10840 Brown School House Rd TOTAL TAXES DUE 03/31/2017 50.19 2,509.56 2,559.75 \$2,509.56

Hitchcock Andrew Hitchcock Shannon 10840 Brown Schoolhouse Rd Freedom, NY 14065



* For Fiscal Year 01/01/2017 to 12/31/2017

* Warrant Date 01/01/2017

Bill No. Sequence No.

000554 567

Page No. 1 of 1

MAKE CHECKS PAYABLE TO:

Freedom Tax Collector 1188 Eagle Street POB 89 Sandusky, NY 14133

716-492-0961 ext 1

TO PAY IN PERSON

1188 Eagle St Mon 9:00AM-1PM Wed noon-3PM (Jan only) Thurs 12-3PM (Jan only) & 6-8

Fri 9:00AM-1PM Sat 9:00AM - Noon

Hitchcock Bruce Jr Hitchcock Michelle Michael Reynolds 11687 Sparks Rd Freedom, NY 14065

SWIS S/B/L ADDRESS & LEGAL DESCRIPTION & CK DIGIT

6.003-2-29.3 044200 Address: 11687 Sparks Rd

Town of: Freedom

School: Yorkshire/pioneer

NYS Tax & Finance School District Code:

270 - Mfg housing Roll Sect. 1 1.65

15.800

100.00

15.800

Parcel Acreage: Account No.

Bank Code

CNTY 21,300,484 **Estimated State Aid:**

TOWN 92,000

PROPERTY TAXPAYER'S BILL OF RIGHTS

The Total Assessed Value of this property is:

For more information, call your assessor at 716/492-0961

The Uniform Percentage of Value used to establish assessments in your municipality was: The assessor estimates the Full Market Value of this property as of July 1, 2015 was:

If you feel your assessment is too high, you have the right to seek a reduction in the future. For further information, please talk to your assessor or go to www.cattco.org/real_property. Please note that the period for filing complaints on the above assessment has passed.

Value Tax Purpose Full Value Estimate Value Exemption Exemption Tax Purpose Full Value Estimate

PROPERTY TAXES			% Change From	Taxable Assessed Value or Units	Rates per \$1000	
Taxing Purpose		Total Tax Levy	Prior Year		or per Unit	Tax Amount
County Tax - 2017		54,596,538	2.2	15,800.00	12.854959	203.11
Town Tax - 2017		486,474	0.5	15,800.00	4.152014	65.60
Arcade Fire	TOTAL	45,669	-13.8	15,800.00	.542396	8.57
If 65 or over, and this is your primary residence, you may be						
eligible for a Sr. Citizen	exemption. Y	You must apply by 3/1.				

Property description(s): 07 06 04

PENALT	Y SCHEDULE	Penaity/Interest	<u>Amount</u>	Total Due
Due By:	01/31/2017	0.00	277.28	277.28
	02/28/2017	2.77	277.28	280.05
	03/31/2017	5.55	277.28	282.83

TOTAL TAXES DUE

\$277.28

Apply For Third Party Notification By: 12/15/2017

CHECK BOX [] AND RETURN ENTIRE BILL FOR RECEIPT

Bill No. 000554 2017 TOWN & COUNTY TAXES 044200 6.003-2-29.3 RECEIVER'S STUB Town of: Freedom Pay By: 01/31/2017 **Bank Code** 0.00 277.28 277.28 School: Yorkshire/pioneer 02/28/2017 2.77 277.28 280.05 Property Address: TOTAL TAXES DUE 11687 Sparks Rd 03/31/2017 277.28 282.83 5.55 \$277.28

Hitchcock Bruce Jr Hitchcock Michelle Michael Reynolds 11687 Sparks Rd Freedom, NY 14065



* For Fiscal Year 01/01/2017 to 12/31/2017

* Warrant Date 01/01/2017

Bill No. Sequence No.

000555 568

Page No. 568

MAKE CHECKS PAYABLE TO:

Freedom Tax Collector 1188 Eagle Street POB 89 Sandusky, NY 14133

716-492-0961 ext 1

TO PAY IN PERSON

1188 Eagle St Mon 9:00AM-1PM Wed noon-3PM (Jan only) Thurs 12-3PM (Jan only) & 6-8 Fri 9:00AM-1PM

Sat 9:00AM - Noon

Hitchcock Jeffery L Hitchcock Alvina A 1630 Siloam Rd Delevan, NY 14042

SWIS S/B/L ADDRESS & LEGAL DESCRIPTION & CK DIGIT

044200 14.003-1-3.10

Address: 10935 Maple Grove Rd

Town of: Freedom

School: Yorkshire/pioneer

NYS Tax & Finance School District Code:

72,700

100.00

72,700

240 - Rural res Roll Sect. 1
Parcel Acreage: 13.20

Parcel Acreage: Account No. 1318

Bank Code

Estimated State Aid: CNTY 21,300,484

TOWN 92,000

PROPERTY TAXPAYER'S BILL OF RIGHTS

The Total Assessed Value of this property is:

The Uniform Percentage of Value used to establish assessments in your municipality was:

The assessor estimates the Full Market Value of this property as of July 1, 2015 was:

If you feel your assessment is too high, you have the right to seek a reduction in the future. For further information, please talk to your assessor or go to www.cattco.org/real_property. Please note that the period for filing complaints on the above assessment has passed.

 Exemption
 Value
 Tax Purpose
 Full Value Estimate
 Exemption
 Value
 Tax Purpose
 Full Value Estimate

 Ag Dist
 10,773
 CO/TOWN/SCH
 10,773

PROPERTY TAXI	ES		% Change From	Taxable Assessed Value or Units	Rates per \$1000			
Taxing Purpose		Total Tax Levy	Prior Year	Tunuse Tablessed Value of Chills	or per Unit	Tax Amount		
County Tax - 2017		54,596,538	2.2	61,927.00	12.854959	796.07		
Town Tax - 2017		486,474	0.5	61,927.00	4.152014	257.12		
Arcade Fire	TOTAL	45,669	-13.8	72,700.00	.542396	39.43		
If 65 or over, and th	is is your prima	ry residence, you may be						
eligible for a Sr. Cit	eligible for a Sr. Citizen exemption. You must apply by 3/1.							
For more information	on, call your asso	essor at 716/492-0961						

MAY BE SUBJECT TO PAYMENT UNDER AG DIST LAW UNTIL 2020

Property description(s): 04/36 06 03/04 Ff 803.10

PENALTY SCHEDULE	Penalty/Interest	<u>Amount</u>	Total Due	
Due By: 01/31/2017	0.00	1,092.62	1,092.62	
02/28/2017	10.93	1,092.62	1,103.55	
03/31/2017	21.85	1,092.62	1,114.47	

TOTAL TAXES DUE

\$1,092.62

Apply For Third Party Notification By: 12/15/2017

Taxes paid by _____CA CH

CHECK BOX [] AND RETURN ENTIRE BILL FOR RECEIPT

Bill No. 000555 2017 TOWN & COUNTY TAXES 044200 14.003-1-3.10 RECEIVER'S STUB Town of: Freedom Pay By: 01/31/2017 **Bank Code** 0.00 1.092.62 1.092.62 School: Yorkshire/pioneer 02/28/2017 10.93 1,092.62 1,103.55 Property Address: TOTAL TAXES DUE 10935 Maple Grove Rd 1,092.62 03/31/2017 21.85 1,114.47 \$1,092.62



* For Fiscal Year 01/01/2017 to 12/31/2017

* Warrant Date 01/01/2017

Bill No. Sequence No.

Page No.

000556

569 1 of 1

TO PAY IN PERSON

MAKE CHECKS PAYABLE TO:

Freedom Tax Collector 1188 Eagle Street POB 89 Sandusky, NY 14133

716-492-0961 ext 1

Sat 9:00AM - Noon

1188 Eagle St Mon 9:00AM-1PM Wed noon-3PM (Jan only) Thurs 12-3PM (Jan only) & 6-8 Fri 9:00AM-1PM

Hitchcock Jeffrey Hitchcock Alvina 1630 Siloam Rd Delevan, NY 14042

SWIS S/B/L ADDRESS & LEGAL DESCRIPTION & CK DIGIT

14.003-1-3.7 044200

Address: 10991 Edmonds Rd & Co Rd 22

Town of: Freedom

School: Yorkshire/pioneer

NYS Tax & Finance School District Code:

210 - 1 Family Res Roll Sect. 1

Parcel Acreage: 3.60

Account No.

Bank Code

CNTY 21,300,484 **Estimated State Aid:**

82,600

TOWN 92,000

PROPERTY TAXPAYER'S BILL OF RIGHTS

The Total Assessed Value of this property is:

The Uniform Percentage of Value used to establish assessments in your municipality was: 100.00 The assessor estimates the Full Market Value of this property as of July 1, 2015 was: 82,600

If you feel your assessment is too high, you have the right to seek a reduction in the future. For further information, please talk to your assessor or go to www.cattco.org/real_property. Please note that the period for filing complaints on the above assessment has passed.

Exemption	Value	Tax Purpose	Full Value Estimate	<u>Exemption</u>	Value	Tax Purpose	Full Value Estimate
-----------	-------	-------------	---------------------	------------------	-------	-------------	---------------------

PROPERTY TAXE	<u>S</u>		% Change From	Taxable Assessed Value or Units	Rates per \$1000			
Taxing Purpose		Total Tax Levy	Prior Year		or per Unit	Tax Amount		
County Tax - 2017		54,596,538	2.2	82,600.00	12.854959	1,061.82		
Town Tax - 2017		486,474	0.5	82,600.00	4.152014	342.96		
Arcade Fire	TOTAL	45,669	-13.8	82,600.00	.542396	44.80		
If 65 or over, and thi	s is your prima	ry residence, you may be						
eligible for a Sr. Citi	eligible for a Sr. Citizen exemption. You must apply by 3/1.							
For more information	n, call your asse	essor at 716/492-0961						

Property description(s): 36 06 04

PENALTY	SCHEDULE	Penaity/Interest	<u>Amount</u>	Total Due
Due By: 0	1/31/2017	0.00	1,449.58	1,449.58
0	2/28/2017	14.50	1,449.58	1,464.08
0	3/31/2017	28.99	1,449.58	1,478.57

TOTAL TAXES DUE

\$1,449.58

Apply For Third Party Notification By: 12/15/2017

CHECK BOX [] AND RETURN ENTIRE BILL FOR RECEIPT

Bill No. 000556 2017 TOWN & COUNTY TAXES 044200 14.003-1-3.7 RECEIVER'S STUB Town of: Freedom Pay By: 01/31/2017 **Bank Code** 0.00 1,449.58 1,449.58 School: Yorkshire/pioneer 02/28/2017 14.50 1,449.58 1,464.08 Property Address: 10991 Edmonds Rd & Co Rd 22 TOTAL TAXES DUE 1,449.58 03/31/2017 28.99 1,478.57 \$1,449.58



* For Fiscal Year 01/01/2017 to 12/31/2017

* Warrant Date 01/01/2017

Bill No. Sequence No.

10.70

000557 570

Page No.

570 1 of 1

MAKE CHECKS PAYABLE TO:

Freedom Tax Collector 1188 Eagle Street POB 89 Sandusky, NY 14133

716-492-0961 ext 1

TO PAY IN PERSON

1188 Eagle St Mon 9:00AM-1PM Wed noon-3PM (Jan only) Thurs 12-3PM (Jan only) & 6-8 Fri 9:00AM-1PM

Fri 9:00AM-1PM Sat 9:00AM - Noon

Hitchcock Jeffrey Hitchcock Alvina 1630 Siloam Rd Delevan, NY 14042

SWIS S/B/L ADDRESS & LEGAL DESCRIPTION & CK DIGIT

044200 14.003-1-3.11

Address: Maple Grove Rd (Co Rd 22)

Town of: Freedom

School: Yorkshire/pioneer

NYS Tax & Finance School District Code:

19,600

100.00

19,600

120 - Field crops Roll Sect. 1

Parcel Acreage:

Account No. 1404

Estimated State Aid:

Bank Code

CNTY 21,300,484

TOWN 92,000

PROPERTY TAXPAYER'S BILL OF RIGHTS

The Total Assessed Value of this property is:

The Uniform Percentage of Value used to establish assessments in your municipality was:

The assessor estimates the Full Market Value of this property as of July 1, 2015 was:

If you feel your assessment is too high, you have the right to seek a reduction in the future. For further information, please talk to your assessor or go to www.cattco.org/real_property. Please note that the period for filing complaints on the above assessment has passed.

 Exemption
 Value
 Tax Purpose
 Full Value Estimate
 Exemption
 Value
 Tax Purpose
 Full Value Estimate

 Ag Dist
 14,516 CO/TOWN/SCH
 14,516

PROPERTY TAX	<u>ŒS</u>		% Change From	Taxable Assessed Value or Units	Rates per \$1000	
Taxing Purpose		Total Tax Levy	Prior Year		or per Unit	Tax Amount
County Tax - 2017	,	54,596,538	2.2	5,084.00	12.854959	65.35
Town Tax - 2017		486,474	0.5	5,084.00	4.152014	21.11
Arcade Fire	TOTAL	45,669	-13.8	19,600.00	.542396	10.63
If 65 or over, and t	his is your prima	ry residence, you may be				
eligible for a Sr. C	itizen exemption	You must apply by 3/1.				

MAY BE SUBJECT TO PAYMENT UNDER AG DIST LAW UNTIL 2020

For more information, call your assessor at 716/492-0961

Property description(s): 36 06 03

PENALTY SCHEDULE	Penalty/Interest	Amount	Total Due	TOTA
Due By: 01/31/2017	0.00	97.09	97.09	TOTA
02/28/2017	0.97	97.09	98.06	
03/31/2017	1.94	97.09	99.03	

TOTAL TAXES DUE

\$97.09

Apply For Third Party Notification By: 12/15/2017

Taxes paid by _____CA CI

CHECK BOX [] AND RETURN ENTIRE BILL FOR RECEIPT

Bill No. 2017 TOWN & COUNTY TAXES 000557 044200 14.003-1-3.11 RECEIVER'S STUB Freedom Town of: Pay By: 01/31/2017 **Bank Code** 0.00 97.09 97.09 School: Yorkshire/pioneer 02/28/2017 0.97 97.09 98.06 Property Address: Maple Grove Rd (Co Rd 22) TOTAL TAXES DUE 1.94 97.09 99.03 03/31/2017 \$97.09



* For Fiscal Year 01/01/2017 to 12/31/2017

* Warrant Date 01/01/2017

Bill No. Sequence No.

000558 571 1 of 1

Page No.

MAKE CHECKS PAYABLE TO:

Freedom Tax Collector 1188 Eagle Street POB 89 Sandusky, NY 14133

716-492-0961 ext 1

TO PAY IN PERSON

1188 Eagle St Mon 9:00AM-1PM Wed noon-3PM (Jan only) Thurs 12-3PM (Jan only) & 6-8

Fri 9:00AM-1PM Sat 9:00AM - Noon

Hitchcock Jeffrey Hitchcock Alvina 1630 Siloam Rd Delevan, NY 14042

SWIS S/B/L ADDRESS & LEGAL DESCRIPTION & CK DIGIT

044200 14.003-1-3.12

Address: Maple Grove Rd (Co Rd Rd)

Town of: Freedom

School: Yorkshire/pioneer

NYS Tax & Finance School District Code:

24,400

100.00

120 - Field crops Roll Sect. 1

Parcel Acreage: 14.70 Account No.

Estimated State Aid:

Bank Code

CNTY 21,300,484

TOWN 92,000

PROPERTY TAXPAYER'S BILL OF RIGHTS

The Total Assessed Value of this property is:

The Uniform Percentage of Value used to establish assessments in your municipality was: The assessor estimates the Full Market Value of this property as of July 1, 2015 was:

24,400 If you feel your assessment is too high, you have the right to seek a reduction in the future. For further information, please talk to your assessor or go to www.cattco.org/real_property. Please note that the period for filing complaints

on the above assessment has passed.

Value Tax Purpose Full Value Estimate Value Tax Purpose Full Value Estimate Exemption Exemption Ag Dist 17,303 CO/TOWN/SCH 17,303

PROPERTY TAX Taxing Purpose	<u>ES</u>	Total Tax Levy	% Change From <u>Prior Year</u>	Taxable Assessed Value or Units	Rates per \$1000 or per Unit	Tax Amount
County Tax - 2017		54,596,538	2.2	7,097.00	12.854959	91.23
Town Tax - 2017		486,474	0.5	7,097.00	4.152014	29.47
Arcade Fire	TOTAL	45,669	-13.8	24,400.00	.542396	13.23
If 65 or over, and th	nis is your prima	ry residence, you may be				

eligible for a Sr. Citizen exemption. You must apply by 3/1. For more information, call your assessor at 716/492-0961

MAY BE SUBJECT TO PAYMENT UNDER AG DIST LAW UNTIL 2020

Property description(s): 36 06 03

PENALTY SCHEDULE	Penalty/Interest	Amount	Total Due	TOTAL TAXES DIE
Due By: 01/31/2017	0.00	133.93	133.93	TOTAL TAXES DUE
02/28/2017	1.34	133.93	135.27	
03/31/2017	2.68	133.93	136.61	

\$133.93

Apply For Third Party Notification By: 12/15/2017

CHECK BOX [] AND RETURN ENTIRE BILL FOR RECEIPT

		2017 TOWN &	COUNTY TA	XES		Bill No.	000558
Town of:	Freedom	RECEIVER'	S STUB			044200	14.003-1-3.12
School:	Yorkshire/pioneer	Pay By: 01/31/2017	0.00	133.93	133.93	Bank Coo	le
Property Address:	Maple Grove Rd (Co Rd Rd)	02/28/2017	1.34	133.93	135.27	TOTAL	TAXES DUE
	, ,	03/31/2017	2.68	133.93	136.61		\$133.93



* For Fiscal Year 01/01/2017 to 12/31/2017

* Warrant Date 01/01/2017

Bill No. Sequence No.

000559

Page No.

572 1 of 1

MAKE CHECKS PAYABLE TO:

Freedom Tax Collector 1188 Eagle Street POB 89 Sandusky, NY 14133

716-492-0961 ext 1

TO PAY IN PERSON

Sat 9:00AM - Noon

1188 Eagle St Mon 9:00AM-1PM Wed noon-3PM (Jan only) Thurs 12-3PM (Jan only) & 6-8 Fri 9:00AM-1PM

Hitchcock Jeffrey Hitchcock Alvina 1630 Siloam Rd

SWIS S/B/L ADDRESS & LEGAL DESCRIPTION & CK DIGIT

14.003-1-3.15 044200

Address: 10943 Maple Grove Rd

Town of: Freedom

School: Yorkshire/pioneer

NYS Tax & Finance School District Code:

77,600

100.00

77,600

270 - Mfg housing Roll Sect. 1

26.60

Parcel Acreage:

Account No.

Bank Code

Estimated State Aid:

CNTY 21,300,484

TOWN 92,000

PROPERTY TAXPAYER'S BILL OF RIGHTS

Delevan, NY 14042

The Total Assessed Value of this property is:

The Uniform Percentage of Value used to establish assessments in your municipality was: The assessor estimates the Full Market Value of this property as of July 1, 2015 was:

If you feel your assessment is too high, you have the right to seek a reduction in the future. For further information, please talk to your assessor or go to www.cattco.org/real_property. Please note that the period for filing complaints on the above assessment has passed.

Exemption	<u>Value</u> <u>Tax Purpose</u> <u>Fu</u>	ıll Value Estimate	Exemption	Value	Tax Purpose	Full Value Estimate
Ag Dist	19,306 CO/TOWN/SCH	19,306				

PROPERTY TAXES	<u>S</u>		% Change From	Taxable Assessed Value or Units	Rates per \$1000	
Taxing Purpose		Total Tax Levy	Prior Year		or per Unit	Tax Amount
County Tax - 2017		54,596,538	2.2	58,294.00	12.854959	749.37
Town Tax - 2017		486,474	0.5	58,294.00	4.152014	242.04
Arcade Fire	TOTAL	45,669	-13.8	77,600.00	.542396	42.09
If 65 or over, and this is your primary residence, you may be						
eligible for a Sr. Citiz	en exemption.	You must apply by 3/1.				

MAY BE SUBJECT TO PAYMENT UNDER AG DIST LAW UNTIL 2020

For more information, call your assessor at 716/492-0961

Property description(s): 04/36 06 04

PENALTY SCHEDULE	Penaity/Interest	<u>Amount</u>	Total Due
Due By: 01/31/2017	0.00	1,033.50	1,033.50
02/28/2017	10.34	1,033.50	1,043.84
03/31/2017	20.67	1,033.50	1,054.17

TOTAL TAXES DUE

\$1,033.50

000559

\$1,033.50

044200 14.003-1-3.15

TOTAL TAXES DUE

Bill No.

Apply For Third Party Notification By: 12/15/2017

CHECK BOX [] AND RETURN ENTIRE BILL FOR RECEIPT

2017 TOWN & COUNTY TAXES RECEIVER'S STUB Freedom

Pay By: 01/31/2017 **Bank Code** 0.00 1.033.50 1.033.50 School: Yorkshire/pioneer 02/28/2017 10.34 1,033.50 1,043.84 Property Address: 10943 Maple Grove Rd 03/31/2017 20.67 1,033.50 1,054.17

Hitchcock Jeffrey Hitchcock Alvina 1630 Siloam Rd Delevan, NY 14042

Town of:



* For Fiscal Year 01/01/2017 to 12/31/2017

* Warrant Date 01/01/2017

Bill No. Sequence No.

13.50

000560

Roll Sect. 1

Page No. 1 of 1

573

MAKE CHECKS PAYABLE TO:

Freedom Tax Collector 1188 Eagle Street POB 89 Sandusky, NY 14133

716-492-0961 ext 1

TO PAY IN PERSON

1188 Eagle St Mon 9:00AM-1PM Wed noon-3PM (Jan only) Thurs 12-3PM (Jan only) & 6-8 Fri 9:00AM-1PM

Hitchcock Jeffrey Hitchcock Alvina 1630 Siloam Rd Delevan, NY 14042

SWIS S/B/L ADDRESS & LEGAL DESCRIPTION & CK DIGIT

22.002-3-9.3 044200 Address: 1590 Siloam Rd Town of: Freedom

Yorkshire/pioneer School:

NYS Tax & Finance School District Code:

270 - Mfg housing

50,700

100.00

50,700

Parcel Acreage: Account No.

Bank Code

CNTY 21,300,484 **Estimated State Aid:**

TOWN 92,000

PROPERTY TAXPAYER'S BILL OF RIGHTS The Total Assessed Value of this property is:

The Uniform Percentage of Value used to establish assessments in your municipality was: The assessor estimates the Full Market Value of this property as of July 1, 2015 was:

Sat 9:00AM - Noon

If you feel your assessment is too high, you have the right to seek a reduction in the future. For further information, please talk to your assessor or go to www.cattco.org/real_property. Please note that the period for filing complaints on the above assessment has passed.

Value Tax Purpose Full Value Estimate Value Exemption Exemption Tax Purpose Full Value Estimate Ag Dist 4,837 CO/TOWN/SCH 4,837

PROPERTY TAXES Taxing Purpose	<u>S</u>	Total Tax Levy	% Change From <u>Prior Year</u>	Taxable Assessed Value or Units	Rates per \$1000 or per Unit	Tax Amount
County Tax - 2017		54,596,538	2.2	45,863.00	12.854959	589.57
Town Tax - 2017		486,474	0.5	45,863.00	4.152014	190.42
Famersville Fire	TOTAL	18,920	-6.8	50,700.00	.922197	46.76
If 65 or over, and this is your primary residence, you may be						

eligible for a Sr. Citizen exemption. You must apply by 3/1. For more information, call your assessor at 716/492-0961

MAY BE SUBJECT TO PAYMENT UNDER AG DIST LAW UNTIL 2020

Property description(s): 01 06 03

PENALTY SCHEDULE	Penalty/Interest	<u>Amount</u>	Total Due	TCOT
Due By: 01/31/2017	0.00	826.75	826.75	TOT
02/28/2017	8.27	826.75	835.02	
03/31/2017	16.54	826.75	843.29	

TAL TAXES DUE

\$826.75

Apply For Third Party Notification By: 12/15/2017

CHECK BOX [] AND RETURN ENTIRE BILL FOR RECEIPT

Bill No. 000560 2017 TOWN & COUNTY TAXES 044200 22.002-3-9.3 RECEIVER'S STUB Town of: Freedom Pay By: 01/31/2017 **Bank Code** 0.00 826.75 826.75 School: Yorkshire/pioneer 02/28/2017 8.27 826.75 835.02 Property Address: 1590 Siloam Rd TOTAL TAXES DUE 03/31/2017 16.54 843.29 826.75 \$826.75



* For Fiscal Year 01/01/2017 to 12/31/2017

* Warrant Date 01/01/2017

Bill No. Sequence No.

000561 574

Page No.

1 of 1

MAKE CHECKS PAYABLE TO:

Freedom Tax Collector 1188 Eagle Street POB 89 Sandusky, NY 14133

716-492-0961 ext 1

TO PAY IN PERSON

Sat 9:00AM - Noon

1188 Eagle St Mon 9:00AM-1PM Wed noon-3PM (Jan only) Thurs 12-3PM (Jan only) & 6-8 Fri 9:00AM-1PM

Hitchcock Jeffrey Hitchcock Alvina 1630 Siloam Rd Delevan, NY 14042

SWIS S/B/L ADDRESS & LEGAL DESCRIPTION & CK DIGIT

22.002-3-12.1 044200 Address: Delevan-Elton Rd

Town of: Freedom

Yorkshire/pioneer School:

NYS Tax & Finance School District Code:

148,300

100.00

148,300

312 - Vac w/imprv Roll Sect. 1

Parcel Acreage:

Account No.

51.74

Bank Code

Estimated State Aid:

CNTY 21,300,484

TOWN 92,000

PROPERTY TAXPAYER'S BILL OF RIGHTS

The Total Assessed Value of this property is:

The Uniform Percentage of Value used to establish assessments in your municipality was: The assessor estimates the Full Market Value of this property as of July 1, 2015 was:

If you feel your assessment is too high, you have the right to seek a reduction in the future. For further information, please talk to your assessor or go to www.cattco.org/real_property. Please note that the period for filing complaints on the above assessment has passed.

Exemption	Value Tax Purpose Full Value Estimate	<u>Exemption</u>	<u>Value</u> <u>Tax Purpose</u>	Full Value Estimate
Ag Bldg	8,000 CO/TOWN/SCH 8,000	Ag Bldg	48,000 CO/TOWN/SCH	48,000
Ag Dist	16,825 CO/TOWN/SCH 16,825	Ag Bldg	12,300 CO/TOWN/SCH	12,300

PROPERTY TAXE	E <u>S</u>		% Change From	Taxable Assessed Value or Units	Rates per \$1000		
Taxing Purpose		Total Tax Levy	Prior Year		or per Unit	Tax Amount	
County Tax - 2017		54,596,538	2.2	63,175.00	12.854959	812.11	
Town Tax - 2017		486,474	0.5	63,175.00	4.152014	262.30	
Delevan Fire	TOTAL	10,000	0.0	148,300.00	.422232	62.62	
If 65 or over, and thi	If 65 or over, and this is your primary residence, you may be						
eligible for a Sr. Citizen exemption. You must apply by 3/1.							
For more information	n, call your asso	essor at 716/492-0961					

MAY BE SUBJECT TO PAYMENT UNDER AG DIST LAW UNTIL 2020

Property description(s): 09 06 04

PENALTY SCHEDULI	<u>Penaity/Interest</u>	<u>Amount</u>	Total Due
Due By: 01/31/2017	0.00	1,137.03	1,137.03
02/28/2017	11.37	1,137.03	1,148.40
03/31/2017	22.74	1,137.03	1,159.77

TOTAL TAXES DUE

\$1,137.03

Apply For Third Party Notification By: 12/15/2017

CHECK BOX [] AND RETURN ENTIRE BILL FOR RECEIPT

Bill No. 000561 2017 TOWN & COUNTY TAXES 044200 22.002-3-12.1 RECEIVER'S STUB Town of: Freedom Pay By: 01/31/2017 **Bank Code** 0.00 1.137.03 1.137.03 School: Yorkshire/pioneer 02/28/2017 11.37 1,137.03 1,148.40 Property Address: Delevan-Elton Rd TOTAL TAXES DUE 03/31/2017 22.74 1,137.03 1,159.77 \$1,137.03



* For Fiscal Year 01/01/2017 to 12/31/2017

* Warrant Date 01/01/2017

Bill No. Sequence No. Page No.

000562

575 1 of 1

MAKE CHECKS PAYABLE TO:

Freedom Tax Collector 1188 Eagle Street POB 89 Sandusky, NY 14133

716-492-0961 ext 1

TO PAY IN PERSON

1188 Eagle St Mon 9:00AM-1PM Wed noon-3PM (Jan only) Thurs 12-3PM (Jan only) & 6-8

Fri 9:00AM-1PM Sat 9:00AM - Noon

Hitchcock Jeffrey Hitchcock Alvina 1630 Siloam Rd Delevan, NY 14042

SWIS S/B/L ADDRESS & LEGAL DESCRIPTION & CK DIGIT

044200 22.002-3-12.2

Address: 10067 Delevan Elton Rd

Town of: Freedom

Yorkshire/pioneer School:

NYS Tax & Finance School District Code:

75,600

100.00

75,600

210 - 1 Family Res Roll Sect. 1 **Parcel Dimensions:** 170.00 X 125.00

Account No.

Bank Code

Estimated State Aid:

CNTY 21,300,484

TOWN 92,000

PROPERTY TAXPAYER'S BILL OF RIGHTS

The Total Assessed Value of this property is:

The Uniform Percentage of Value used to establish assessments in your municipality was: The assessor estimates the Full Market Value of this property as of July 1, 2015 was:

If you feel your assessment is too high, you have the right to seek a reduction in the future. For further information, please talk to your assessor or go to www.cattco.org/real_property. Please note that the period for filing complaints on the above assessment has passed.

Value Tax Purpose Full Value Estimate Value Full Value Estimate Exemption Exemption Tax Purpose

PROPERTY TAXE Taxing Purpose	<u>S</u>	Total Tax Levy	% Change From Prior Year	Taxable Assessed Value or Units	Rates per \$1000 or per Unit	Tax Amount
Taxing Turpose		Total Tax Ecvy	THUI Tear		or per eme	1 da 7 mount
County Tax - 2017		54,596,538	2.2	75,600.00	12.854959	971.83
Town Tax - 2017		486,474	0.5	75,600.00	4.152014	313.89
Delevan Fire	TOTAL	10,000	0.0	75,600.00	.422232	31.92
If 65 or over, and this	s is your prima	ry residence, you may be				
eligible for a Sr. Citiz	zen exemption.	You must apply by 3/1.				
For more information	n, call your ass	essor at 716/492-0961				

Property description(s): 09 06 04

PENALTY SCHEDULE	renaity/interest	Amount	Total Due
Due By: 01/31/2017	0.00	1,317.64	1,317.64
02/28/2017	13.18	1,317.64	1,330.82
03/31/2017	26.35	1,317.64	1,343.99

TOTAL TAXES DUE

\$1,317.64

Apply For Third Party Notification By: 12/15/2017

CHECK BOX [] AND RETURN ENTIRE BILL FOR RECEIPT

		2017 TOWN & COUNTY TAXES					000562
Town of:	Freedom	RECEIVER'	S STUB			044200	22.002-3-12.2
School:	Yorkshire/pioneer	Pay By: 01/31/2017	0.00	1,317.64	1,317.64	Bank Cod	le
Property Address:	10067 Delevan Elton Rd	02/28/2017	13.18	1,317.64	1,330.82	TOTAL	TAXES DUE
		03/31/2017	26.35	1,317.64	1,343.99		\$1,317.64



* For Fiscal Year 01/01/2017 to 12/31/2017

* Warrant Date 01/01/2017

Bill No. Sequence No.

000563 576

Page No. 5/6

Roll Sect. 1

MAKE CHECKS PAYABLE TO:

Freedom Tax Collector 1188 Eagle Street POB 89 Sandusky, NY 14133

716-492-0961 ext 1

TO PAY IN PERSON

1188 Eagle St Mon 9:00AM-1PM Wed noon-3PM (Jan only) Thurs 12-3PM (Jan only) & 6-8 Fri 9:00AM-1PM

Fri 9:00AM-1PM Sat 9:00AM - Noon

Hitchcock Michelle M 11412 Scotch Rd Freedom, NY 14065

SWIS S/B/L ADDRESS & LEGAL DESCRIPTION & CK DIGIT

044200 6.004-1-37.14 Address: 11412 Scotch Rd **Town of:** Freedom

School: Yorkshire/pioneer

NYS Tax & Finance School District Code:

74,000

100.00

74,000

210 - 1 Family Res
Parcel Acreage: 3.00
Account No. 1394
Bank Code 032

Estimated State Aid:

CNTY 21,300,484

TOWN 92,000

PROPERTY TAXPAYER'S BILL OF RIGHTS

The Itsiform Percentage of Volve used to estab

The **Uniform Percentage of Value** used to establish assessments in your municipality was:

The assessor estimates the **Full Market Value** of this property **as of July 1, 2015 was:**

If you feel your assessment is too high, you have the right to seek a reduction in the future. For further information, please talk to your assessor or go to www.cattco.org/real_property. Please note that the period for filing complaints on the above assessment has passed.

<u>Exemption</u> <u>Value</u> <u>Tax Purpose</u> <u>Full Value Estimate</u> <u>Exemption</u> <u>Value</u> <u>Tax Purpose</u> <u>Full Value Estimate</u>

PROPERTY TAXI	ES		% Change From	Taxable Assessed Value or Units	Rates per \$1000		
Taxing Purpose		Total Tax Levy	Prior Year	Tunuse Tablessed Value of Chills	or per Unit	Tax Amount	
County Tax - 2017		54,596,538	2.2	74,000.00	12.854959	951.27	
Town Tax - 2017		486,474	0.5	74,000.00	4.152014	307.25	
Arcade Fire	TOTAL	45,669	-13.8	74,000.00	.542396	40.14	
If 65 or over, and th	is is your prima	ry residence, you may be					
eligible for a Sr. Cit	eligible for a Sr. Citizen exemption. You must apply by 3/1.						
For more information	on, call your asso	essor at 716/492-0961					

Property description(s): 06 06 03

Ff 300.00

PENALTY SCHEDULE	Penalty/Interest	Amount	Total Due
Due By: 01/31/2017	0.00	1,298.66	1,298.66
02/28/2017	12.99	1,298.66	1,311.65
03/31/2017	25.97	1,298.66	1,324.63

TOTAL TAXES DUE

\$1,298.66

Apply For Third Party Notification By: 12/15/2017

Taxes paid by _____CA CH

CHECK BOX [] AND RETURN ENTIRE BILL FOR RECEIPT

Bill No. 000563 2017 TOWN & COUNTY TAXES 044200 6.004-1-37.14 RECEIVER'S STUB Town of: Freedom Pay By: 01/31/2017 Bank Code 032 0.00 1,298,66 1,298.66 School: Yorkshire/pioneer 02/28/2017 12.99 1,298.66 1,311.65 Property Address: TOTAL TAXES DUE 11412 Scotch Rd 03/31/2017 25.97 1,298.66 1,324.63 \$1,298.66

Hitchcock Michelle M 11412 Scotch Rd Freedom, NY 14065



* For Fiscal Year 01/01/2017 to 12/31/2017

* Warrant Date 01/01/2017

Bill No. Sequence No. Page No.

000564 577

1 of 1

MAKE CHECKS PAYABLE TO:

Freedom Tax Collector 1188 Eagle Street POB 89 Sandusky, NY 14133

716-492-0961 ext 1

TO PAY IN PERSON

1188 Eagle St Mon 9:00AM-1PM Wed noon-3PM (Jan only) Thurs 12-3PM (Jan only) & 6-8

Fri 9:00AM-1PM Sat 9:00AM - Noon

Hitchcock Ronald Hitchcock Pauline 10053 Blue St Rd Delevan, NY 14042

SWIS S/B/L ADDRESS & LEGAL DESCRIPTION & CK DIGIT

22.002-3-8 044200 Address: 10053 Blue St Town of: Freedom

Yorkshire/pioneer School:

NYS Tax & Finance School District Code:

38,800

100.00

38,800

270 - Mfg housing Roll Sect. 1

11.57

Parcel Acreage: Account No.

Estimated State Aid:

Bank Code

CNTY 21,300,484

TOWN 92,000

PROPERTY TAXPAYER'S BILL OF RIGHTS

The Total Assessed Value of this property is:

The Uniform Percentage of Value used to establish assessments in your municipality was:

The assessor estimates the Full Market Value of this property as of July 1, 2015 was:

If you feel your assessment is too high, you have the right to seek a reduction in the future. For further information, please talk to your assessor or go to www.cattco.org/real_property. Please note that the period for filing complaints on the above assessment has passed.

Value Tax Purpose Full Value Estimate Value Exemption Exemption Tax Purpose Full Value Estimate

PROPERTY TAXES	<u> </u>		% Change From	Taxable Assessed Value or Units	Rates per \$1000		
Taxing Purpose		Total Tax Levy	Prior Year		or per Unit	Tax Amount	
County Tax - 2017		54,596,538	2.2	38,800.00	12.854959	498.77	
Town Tax - 2017		486,474	0.5	38,800.00	4.152014	161.10	
Famersville Fire	TOTAL	18,920	-6.8	38,800.00	.922197	35.78	
If 65 or over, and this	is your prima	ary residence, you may be					
eligible for a Sr. Citize	eligible for a Sr. Citizen exemption. You must apply by 3/1.						
For more information,	call your ass	sessor at 716/492-0961					

Property description(s): 01 06 04

Penalty/Interest	Amount	<u> 1 otal Due</u>
0.00	695.65	695.65
6.96	695.65	702.61
13.91	695.65	709.56
	0.00 6.96	6.96 695.65

TOTAL TAXES DUE

\$695.65

Apply For Third Party Notification By: 12/15/2017

CHECK BOX [] AND RETURN ENTIRE BILL FOR RECEIPT

Bill No. 2017 TOWN & COUNTY TAXES 000564 044200 RECEIVER'S STUB 22.002-3-8 Town of: Freedom Pay By: 01/31/2017 **Bank Code** 0.00 695.65 695.65 School: Yorkshire/pioneer 02/28/2017 6.96 695.65 702.61 Property Address: 10053 Blue St TOTAL TAXES DUE 03/31/2017 13.91 695.65 709.56 \$695.65

Hitchcock Ronald Hitchcock Pauline 10053 Blue St Rd Delevan, NY 14042



* For Fiscal Year 01/01/2017 to 12/31/2017

* Warrant Date 01/01/2017

Bill No. Sequence No.

Page No.

000565 578

1 of 1

MAKE CHECKS PAYABLE TO:

Freedom Tax Collector 1188 Eagle Street POB 89 Sandusky, NY 14133

716-492-0961 ext 1

TO PAY IN PERSON

Sat 9:00AM - Noon

1188 Eagle St Mon 9:00AM-1PM Wed noon-3PM (Jan only) Thurs 12-3PM (Jan only) & 6-8 Fri 9:00AM-1PM

Hitchock Jeffrev L Hitchcock Alvina A 1630 Siloam Rd Delevan, NY 14042

SWIS S/B/L ADDRESS & LEGAL DESCRIPTION & CK DIGIT

22.002-2-7.4 044200 Address: Swanson Hill Rd Town of: Freedom

School: Yorkshire/pioneer

NYS Tax & Finance School District Code:

45,200

100.00

45,200

105 - Vac farmland Roll Sect. 1 31.95

Parcel Acreage: Account No. 1576

Bank Code

Estimated State Aid:

CNTY 21,300,484

TOWN 92,000

PROPERTY TAXPAYER'S BILL OF RIGHTS

The Total Assessed Value of this property is: The Uniform Percentage of Value used to establish assessments in your municipality was:

The assessor estimates the Full Market Value of this property as of July 1, 2015 was:

If you feel your assessment is too high, you have the right to seek a reduction in the future. For further information, please talk to your assessor or go to www.cattco.org/real_property. Please note that the period for filing complaints on the above assessment has passed.

For more information, call your assessor at 716/492-0961

Value Tax Purpose Full Value Estimate Value Exemption Exemption Tax Purpose Full Value Estimate Ag Dist 20,040 CO/TOWN/SCH 20,040

PROPERTY TAXE Taxing Purpose	<u>ES</u>	Total Tax Levy	% Change From <u>Prior Year</u>	Taxable Assessed Value or Units	Rates per \$1000 or per Unit	Tax Amount		
County Tax - 2017		54,596,538	2.2	25,160.00	12.854959	323.43		
Town Tax - 2017		486,474	0.5	25,160.00	4.152014	104.46		
Delevan Fire	TOTAL	10,000	0.0	45,200.00	.422232	19.08		
If 65 or over, and thi	If 65 or over, and this is your primary residence, you may be							
eligible for a Sr. Citi	eligible for a Sr. Citizen exemption. You must apply by 3/1.							

MAY BE SUBJECT TO PAYMENT UNDER AG DIST LAW UNTIL 2020

Property description(s): 09 06 04 Ff 1740.00

PENALTY SCHEDULE		Penalty/Interest	<u>Amount</u>	Total Due
Due By:	01/31/2017	0.00	446.97	446.97
	02/28/2017	4.47	446.97	451.44
	03/31/2017	8.94	446.97	455.91

TOTAL TAXES DUE

\$446.97

Apply For Third Party Notification By: 12/15/2017

CHECK BOX [] AND RETURN ENTIRE BILL FOR RECEIPT

Bill No. 000565 2017 TOWN & COUNTY TAXES 044200 22.002-2-7.4 RECEIVER'S STUB Town of: Freedom Pay By: 01/31/2017 **Bank Code** 0.00 446.97 446.97 School: Yorkshire/pioneer 02/28/2017 4.47 446.97 451.44 Property Address: Swanson Hill Rd TOTAL TAXES DUE 03/31/2017 8.94 446.97 455.91 \$446.97



* For Fiscal Year 01/01/2017 to 12/31/2017

* Warrant Date 01/01/2017

Bill No. Sequence No.

000566 579

Page No. 1 of 1

Roll Sect. 1

MAKE CHECKS PAYABLE TO:

Freedom Tax Collector 1188 Eagle Street POB 89 Sandusky, NY 14133

716-492-0961 ext 1

TO PAY IN PERSON

Sat 9:00AM - Noon

1188 Eagle St Mon 9:00AM-1PM Wed noon-3PM (Jan only) Thurs 12-3PM (Jan only) & 6-8 Fri 9:00AM-1PM

Hobin Theodore R Jr. Hobin Michele A 11056 Witt Rd Freedom, NY 14065

SWIS S/B/L ADDRESS & LEGAL DESCRIPTION & CK DIGIT

14.002-2-12.7 044200 Address: 11056 Witt Rd Town of: Freedom

School: Yorkshire/pioneer **NYS Tax & Finance School District Code:**

210 - 1 Family Res Parcel Acreage: 1.05 Account No. 0704 **Bank Code** 017

154,900

100.00

154,900

Estimated State Aid:

CNTY 21,300,484

TOWN 92,000

PROPERTY TAXPAYER'S BILL OF RIGHTS

The Total Assessed Value of this property is:

The Uniform Percentage of Value used to establish assessments in your municipality was: The assessor estimates the Full Market Value of this property as of July 1, 2015 was:

If you feel your assessment is too high, you have the right to seek a reduction in the future. For further information, please talk to your assessor or go to www.cattco.org/real_property. Please note that the period for filing complaints on the above assessment has passed.

Value Tax Purpose Full Value Estimate Value Exemption Exemption Tax Purpose Full Value Estimate

PROPERTY TAXE Taxing Purpose	<u>ES</u>	Total Tax Levy	% Change From <u>Prior Year</u>	Taxable Assessed Value or Units	Rates per \$1000 or per Unit	Tax Amount	
County Tax - 2017		54,596,538	2.2	154,900.00	12.854959	1,991.23	
Town Tax - 2017		486,474	0.5	154,900.00	4.152014	643.15	
Arcade Fire	TOTAL	45,669	-13.8	154,900.00	.542396	84.02	
If 65 or over, and thi	is is your prima	ry residence, you may be					
eligible for a Sr. Citi	eligible for a Sr. Citizen exemption. You must apply by 3/1.						
For more informatio	n, call your asse	essor at 716/492-0961					

Property description(s): 05 06 03

PENALTY SCHEDULE	Penaity/Interest	<u>Amount</u>	<u> 1 otal Due</u>
Due By: 01/31/2017	0.00	2,718.40	2,718.40
02/28/2017	27.18	2,718.40	2,745.58
03/31/2017	54.37	2,718.40	2,772.77

TOTAL TAXES DUE

\$2,718.40

Apply For Third Party Notification By: 12/15/2017

CHECK BOX [] AND RETURN ENTIRE BILL FOR RECEIPT

Bill No. 000566 2017 TOWN & COUNTY TAXES 044200 14.002-2-12.7 RECEIVER'S STUB Town of: Freedom Pay By: 01/31/2017 Bank Code 017 0.00 2,718.40 2,718.40 School: Yorkshire/pioneer 02/28/2017 27.18 2,718.40 2,745.58 Property Address: 11056 Witt Rd TOTAL TAXES DUE 03/31/2017 54.37 2,772.77 2,718.40 \$2,718.40

Hobin Theodore R Jr. Hobin Michele A 11056 Witt Rd Freedom, NY 14065



* For Fiscal Year 01/01/2017 to 12/31/2017

* Warrant Date 01/01/2017

Bill No. Sequence No.

Page No.

000567 580

1 of 1

MAKE CHECKS PAYABLE TO:

Freedom Tax Collector 1188 Eagle Street POB 89 Sandusky, NY 14133

716-492-0961 ext 1

TO PAY IN PERSON

Sat 9:00AM - Noon

1188 Eagle St Mon 9:00AM-1PM Wed noon-3PM (Jan only) Thurs 12-3PM (Jan only) & 6-8 Fri 9:00AM-1PM

Hoffman Daniel T. 2821 Dunham Rd Varrysburg, NY 14167

SWIS S/B/L ADDRESS & LEGAL DESCRIPTION & CK DIGIT

044200 6.003-3-9.2 Address: 11594 Sparks Rd

Town of: Freedom

School: Yorkshire/pioneer

NYS Tax & Finance School District Code:

81.000

210 - 1 Family Res Roll Sect. 1 **Parcel Dimensions:** 100.00 X 340.00

Account No. 0309 **Bank Code** 032

Estimated State Aid:

CNTY 21,300,484

TOWN 92,000

PROPERTY TAXPAYER'S BILL OF RIGHTS

The Total Assessed Value of this property is:

The Uniform Percentage of Value used to establish assessments in your municipality was: 100.00 The assessor estimates the Full Market Value of this property as of July 1, 2015 was: 81.000

If you feel your assessment is too high, you have the right to seek a reduction in the future. For further information, please talk to your assessor or go to www.cattco.org/real_property. Please note that the period for filing complaints on the above assessment has passed.

on the above asser	ssmem na	s passeu.					
Exemption	Value	Tax Purpose	Full Value Estimate	Exemption	Value	Tax Purpose	Full Value Estimate

PROPERTY TAX	ŒS		% Change From	Taxable Assessed Value or Units	Rates per \$1000	
Taxing Purpose		Total Tax Levy	Prior Year		or per Unit	Tax Amount
County Tax - 2017		54,596,538	2.2	81,000.00	12.854959	1,041.25
Town Tax - 2017		486,474	0.5	81,000.00	4.152014	336.31
Arcade Fire	TOTAL	45,669	-13.8	81,000.00	.542396	43.93
Light	TOTAL	2,500	0.0	81,000.00	.249813	20.23
If 65 or over, and this is your primary residence, you may be						
eligible for a Sr. Citizen exemption. You must apply by 3/1.						
For more information, call your assessor at 716/492-0961						

Property description(s): 39 06 03

Penaity/Interest	<u>Amount</u>	<u> 1 otai Due</u>
0.00	1,441.72	1,441.72
14.42	1,441.72	1,456.14
28.83	1,441.72	1,470.55
	0.00 14.42	0.00 1,441.72 14.42 1,441.72

TOTAL TAXES DUE

\$1,441.72

Apply For Third Party Notification By: 12/15/2017

CHECK BOX [] AND RETURN ENTIRE BILL FOR RECEIPT

		2017 TOWN &	COUNTY T	AXES		Bill No.	000567
Town of:	Freedom	RECEIVER	R'S STUB			044200	6.003-3-9.2
School:	Yorkshire/pioneer	Pay By: 01/31/2017	0.00	1,441.72	1,441.72	Bank Code	032
Property Address:	11594 Sparks Rd	02/28/2017	14.42	1,441.72	1,456.14	TOTAL T	CAXES DUE
	1135 i Spanis ita	03/31/2017	28.83	1,441.72	1,470.55	TOTAL	\$1.441.72

Hoffman Daniel T. 2821 Dunham Rd Varrysburg, NY 14167



* For Fiscal Year 01/01/2017 to 12/31/2017

MAKE CHECKS PAYABLE TO:

* Warrant Date 01/01/2017

Bill No. Sequence No. Page No.

000568 581

1 of 1

SWIS S/B/L ADDRESS & LEGAL DESCRIPTION & CK DIGIT TO PAY IN PERSON

Freedom Tax Collector 1188 Eagle Street POB 89 Sandusky, NY 14133

716-492-0961 ext 1

1188 Eagle St Mon 9:00AM-1PM Wed noon-3PM (Jan only) Thurs 12-3PM (Jan only) & 6-8 Fri 9:00AM-1PM

Sat 9:00AM - Noon

Hoffman Kathleen A 3015 Stony Point Rd Grand Island, NY 14072

14.002-2-13.2 044200 Address: 229 Freedom Rd Town of: Freedom Yorkshire/pioneer School:

NYS Tax & Finance School District Code:

210 - 1 Family Res Roll Sect. 1

Parcel Acreage: 1.18 Account No.

Bank Code

CNTY 21,300,484 **Estimated State Aid:**

TOWN 92,000

PROPERTY TAXPAYER'S BILL OF RIGHTS

The Total Assessed Value of this property is: 74,700 The Uniform Percentage of Value used to establish assessments in your municipality was: 100.00 The assessor estimates the Full Market Value of this property as of July 1, 2015 was: 74,700

If you feel your assessment is too high, you have the right to seek a reduction in the future. For further information, please talk to your assessor or go to www.cattco.org/real_property. Please note that the period for filing complaints

on the above assessment has passed.

For more information, call your assessor at 716/492-0961

Value Tax Purpose Full Value Estimate Value Exemption Exemption Tax Purpose Full Value Estimate

PROPERTY TAXES Taxing Purpose	<u>-</u>	Fotal Tax Levy	% Change From <u>Prior Year</u>	Taxable Assessed Value or Units	Rates per \$1000 or per Unit	Tax Amount	
County Tax - 2017		54,596,538	2.2	74,700.00	12.854959	960.27	
Town Tax - 2017		486,474	0.5	74,700.00	4.152014	310.16	
Arcade Fire T	ΓΟΤΑL	45,669	-13.8	74,700.00	.542396	40.52	
If 65 or over, and this is your primary residence, you may be							
eligible for a Sr. Citizen exemption. You must apply by 3/1.							

Property description(s): 05 06 03

PENALTY SCHEDULE	Penalty/Interest	<u>Amount</u>	Total Due
Due By: 01/31/2017	0.00	1,310.95	1,310.95
02/28/2017	13.11	1,310.95	1,324.06
03/31/2017	26.22	1,310.95	1,337.17

TOTAL TAXES DUE

\$1,310.95

Apply For Third Party Notification By: 12/15/2017

CHECK BOX [] AND RETURN ENTIRE BILL FOR RECEIPT

Bill No. 000568 2017 TOWN & COUNTY TAXES 044200 14.002-2-13.2 RECEIVER'S STUB Town of: Freedom 1,310.95 Bank Code Pay By: 01/31/2017 0.00 1.310.95 School: Yorkshire/pioneer 02/28/2017 13.11 1,310.95 1,324.06 Property Address: 229 Freedom Rd TOTAL TAXES DUE 03/31/2017 26.22 1,310.95 1,337.17 \$1,310.95

Hoffman Kathleen A 3015 Stony Point Rd Grand Island, NY 14072



* For Fiscal Year 01/01/2017 to 12/31/2017

* Warrant Date 01/01/2017

Bill No. Sequence No.

000569

Page No. 1 of 1

582

MAKE CHECKS PAYABLE TO:

Freedom Tax Collector 1188 Eagle Street POB 89 Sandusky, NY 14133

716-492-0961 ext 1

1188 Eagle St Mon 9:00AM-1PM Wed noon-3PM (Jan only) Thurs 12-3PM (Jan only) & 6-8

TO PAY IN PERSON

Fri 9:00AM-1PM Sat 9:00AM - Noon

Hoffmann Daniel P Hoffman Karen A 10488 Delevan-Elton Rd Delevan, NY 14042

SWIS S/B/L ADDRESS & LEGAL DESCRIPTION & CK DIGIT

22.002-1-1 044200

Address: 10488 Delevan-Elton Rd

Town of: Freedom

School: Yorkshire/pioneer

NYS Tax & Finance School District Code:

90,000

100.00

90,000

210 - 1 Family Res Roll Sect. 1 **Parcel Dimensions:** 200.00 X 180.00

Account No.

Bank Code

Estimated State Aid:

CNTY 21,300,484

TOWN 92,000

PROPERTY TAXPAYER'S BILL OF RIGHTS

The Total Assessed Value of this property is:

The Uniform Percentage of Value used to establish assessments in your municipality was: The assessor estimates the Full Market Value of this property as of July 1, 2015 was:

If you feel your assessment is too high, you have the right to seek a reduction in the future. For further information, please talk to your assessor or go to www.cattco.org/real_property. Please note that the period for filing complaints on the above assessment has passed.

For more information, call your assessor at 716/492-0961

Value Tax Purpose Full Value Estimate Value Exemption Exemption Tax Purpose Full Value Estimate

PROPERTY TAXE	<u>S</u>		% Change From	Taxable Assessed Value or Units	Rates per \$1000			
Taxing Purpose		Total Tax Levy	Prior Year		or per Unit	Tax Amount		
County Tax - 2017		54,596,538	2.2	90,000.00	12.854959	1,156.95		
Town Tax - 2017		486,474	0.5	90,000.00	4.152014	373.68		
Delevan Fire	TOTAL	10,000	0.0	90,000.00	.422232	38.00		
If 65 or over, and this is your primary residence, you may be								
eligible for a Sr. Citizen exemption. You must apply by 3/1.								

Property description(s): 26 06 04

CHEDULE E	renaity/interest	<u>Amount</u>	1 otal Due
31/2017	0.00	1,568.63	1,568.63
28/2017	15.69	1,568.63	1,584.32
31/2017	31.37	1,568.63	1,600.00
	31/2017 28/2017	31/2017 0.00 28/2017 15.69	0.00 1,568.63 1,568.63 1,568.63

TOTAL TAXES DUE

\$1,568.63

Apply For Third Party Notification By: 12/15/2017

CHECK BOX [] AND RETURN ENTIRE BILL FOR RECEIPT

Bill No. 000569 2017 TOWN & COUNTY TAXES 044200 RECEIVER'S STUB 22.002-1-1 Town of: Freedom Pay By: 01/31/2017 **Bank Code** 0.00 1.568.63 1,568.63 School: Yorkshire/pioneer 02/28/2017 15.69 1,568.63 1,584.32 Property Address: TOTAL TAXES DUE 10488 Delevan-Elton Rd 03/31/2017 1,568.63 1,600.00 31.37 \$1,568.63

Hoffmann Daniel P Hoffman Karen A 10488 Delevan-Elton Rd Delevan, NY 14042



* For Fiscal Year 01/01/2017 to 12/31/2017

* Warrant Date 01/01/2017

Bill No. Sequence No.

000570 583

Page No. 1 of 1

MAKE CHECKS PAYABLE TO:

Freedom Tax Collector 1188 Eagle Street POB 89 Sandusky, NY 14133

716-492-0961 ext 1

TO PAY IN PERSON 1188 Eagle St Mon 9:00AM-1PM Wed noon-3PM (Jan only) Thurs 12-3PM (Jan only) & 6-8

Fri 9:00AM-1PM Sat 9:00AM - Noon

Hoffmann Daniel P Hoffmann Karen A

10448 Delevan-Elton Rd Delevan, NY 14042

SWIS S/B/L ADDRESS & LEGAL DESCRIPTION & CK DIGIT

22.002-1-3.2 044200

Address: 10480 Delevan-Elton Rd

Town of: Freedom

School: Yorkshire/pioneer

NYS Tax & Finance School District Code:

20,400

100.00

20,400

270 - Mfg housing Roll Sect. 1 **Parcel Dimensions:** 200.00 X 180.00

Account No.

Bank Code

Estimated State Aid:

CNTY 21,300,484

TOWN 92,000

PROPERTY TAXPAYER'S BILL OF RIGHTS

The Total Assessed Value of this property is:

The Uniform Percentage of Value used to establish assessments in your municipality was: The assessor estimates the Full Market Value of this property as of July 1, 2015 was:

If you feel your assessment is too high, you have the right to seek a reduction in the future. For further information, please talk to your assessor or go to www.cattco.org/real_property. Please note that the period for filing complaints

on the above assessment has passed.

For more information, call your assessor at 716/492-0961

Value Tax Purpose Full Value Estimate Value Exemption Exemption Tax Purpose Full Value Estimate

PROPERTY TAXES	<u>S</u>		% Change From	Taxable Assessed Value or Units	Rates per \$1000			
Taxing Purpose		Total Tax Levy	Prior Year		or per Unit	Tax Amount		
County Tax - 2017		54,596,538	2.2	20,400.00	12.854959	262.24		
Town Tax - 2017		486,474	0.5	20,400.00	4.152014	84.70		
Delevan Fire	TOTAL	10,000	0.0	20,400.00	.422232	8.61		
If 65 or over, and this is your primary residence, you may be								
eligible for a Sr. Citiz	eligible for a Sr. Citizen exemption. You must apply by 3/1.							

Property description(s): 26 06 04

Penaity/Interest	Amount	<u> 1 otal Due</u>
0.00	355.55	355.55
3.56	355.55	359.11
7.11	355.55	362.66
	0.00 3.56	0.00 355.55 3.56 355.55

TOTAL TAXES DUE

\$355.55

Apply For Third Party Notification By: 12/15/2017

CHECK BOX [] AND RETURN ENTIRE BILL FOR RECEIPT

Bill No. 000570 2017 TOWN & COUNTY TAXES 044200 22.002-1-3.2 RECEIVER'S STUB Town of: Freedom Pay By: 01/31/2017 **Bank Code** 0.00 355.55 355.55 School: Yorkshire/pioneer 02/28/2017 3.56 355.55 359.11 Property Address: 10480 Delevan-Elton Rd TOTAL TAXES DUE 03/31/2017 7.11 355.55 362.66 \$355.55

Hoffmann Daniel P Hoffmann Karen A 10448 Delevan-Elton Rd Delevan, NY 14042



* For Fiscal Year 01/01/2017 to 12/31/2017

* Warrant Date 01/01/2017

Bill No. Sequence No.

000571 584

Page No. 1 of 1

MAKE CHECKS PAYABLE TO:

Freedom Tax Collector 1188 Eagle Street POB 89 Sandusky, NY 14133

716-492-0961 ext 1

TO PAY IN PERSON

1188 Eagle St Mon 9:00AM-1PM Wed noon-3PM (Jan only) Thurs 12-3PM (Jan only) & 6-8 Fri 9:00AM-1PM

Sat 9:00AM - Noon

Holland Clarence G PO Box 333 Arcade, NY 14009

SWIS S/B/L ADDRESS & LEGAL DESCRIPTION & CK DIGIT

6.003-2-3 044200 Address: 11717 Rte 98 Town of: Freedom

Yorkshire/pioneer School:

NYS Tax & Finance School District Code:

126,600

100.00

126,600

210 - 1 Family Res Roll Sect. 1 **Parcel Dimensions:** 100.00 X 427.10

Account No.

Bank Code

Estimated State Aid:

CNTY 21,300,484 TOWN 92,000

PROPERTY TAXPAYER'S BILL OF RIGHTS

The Total Assessed Value of this property is:

For more information, call your assessor at 716/492-0961

The Uniform Percentage of Value used to establish assessments in your municipality was: The assessor estimates the Full Market Value of this property as of July 1, 2015 was:

If you feel your assessment is too high, you have the right to seek a reduction in the future. For further information, please talk to your assessor or go to www.cattco.org/real_property. Please note that the period for filing complaints on the above assessment has passed.

Value Tax Purpose Full Value Estimate Value Exemption Exemption Tax Purpose Full Value Estimate

PROPERTY TAXES Taxing Purpose	<u>S</u>	Total Tax Levy	% Change From <u>Prior Year</u>	Taxable Assessed Value or Units	Rates per \$1000 or per Unit	Tax Amount
County Tax - 2017		54,596,538	2.2	126,600.00	12.854959	1,627.44
Town Tax - 2017		486,474	0.5	126,600.00	4.152014	525.64
Arcade Fire	TOTAL	45,669	-13.8	126,600.00	.542396	68.67
If 65 or over, and this is your primary residence, you may be eligible for a Sr. Citizen exemption. You must apply by 3/1.						
eligible for a St. Citiz	en exemption.	Tou must apply by 3/1.				

Property description(s): 07 06 04

Penaity/Interest	<u>Amount</u>	<u> 1 otal Due</u>
0.00	2,221.75	2,221.75
22.22	2,221.75	2,243.97
44.44	2,221.75	2,266.19
	0.00 22.22	0.00 2,221.75 22.22 2,221.75

TOTAL TAXES DUE

\$2,221.75

Apply For Third Party Notification By: 12/15/2017

CHECK BOX [] AND RETURN ENTIRE BILL FOR RECEIPT

Bill No. 000571 2017 TOWN & COUNTY TAXES RECEIVER'S STUB 044200 6.003-2-3 Town of: Freedom Pay By: 01/31/2017 **Bank Code** 0.00 2,221.75 2,221.75 School: Yorkshire/pioneer 02/28/2017 22.22 2,221.75 2,243.97 11717 Rte 98 Property Address: TOTAL TAXES DUE 03/31/2017 44.44 2,266.19 2.221.75 \$2,221.75

Holland Clarence G PO Box 333 Arcade, NY 14009



* For Fiscal Year 01/01/2017 to 12/31/2017

* Warrant Date 01/01/2017

Bill No. Sequence No.

000572

585

Page No. 1 of 1

MAKE CHECKS PAYABLE TO:

Freedom Tax Collector 1188 Eagle Street POB 89 Sandusky, NY 14133

716-492-0961 ext 1

TO PAY IN PERSON

Sat 9:00AM - Noon

1188 Eagle St Mon 9:00AM-1PM Wed noon-3PM (Jan only) Thurs 12-3PM (Jan only) & 6-8 Fri 9:00AM-1PM

Holland Glenn D Holland Molly M PO Box 126 Arcade, NY 14009

SWIS S/B/L ADDRESS & LEGAL DESCRIPTION & CK DIGIT

6.003-2-19 044200 Address: 11678 Rte 98 Town of: Freedom

Yorkshire/pioneer School:

NYS Tax & Finance School District Code:

20,800

100.00

270 - Mfg housing Roll Sect. 1 **Parcel Dimensions:** 100.00 X 200.00

Account No.

Bank Code

CNTY 21,300,484 **Estimated State Aid:**

TOWN 92,000

PROPERTY TAXPAYER'S BILL OF RIGHTS

The Total Assessed Value of this property is:

The Uniform Percentage of Value used to establish assessments in your municipality was: The assessor estimates the Full Market Value of this property as of July 1, 2015 was:

20,800 If you feel your assessment is too high, you have the right to seek a reduction in the future. For further information, please talk to your assessor or go to www.cattco.org/real_property. Please note that the period for filing complaints

on the above assessment has passed.

Value Tax Purpose Full Value Estimate Value Exemption Exemption Tax Purpose Full Value Estimate

PROPERTY TAX	ES		% Change From	Taxable Assessed Value or Units	Rates per \$1000		
Taxing Purpose		Total Tax Levy	Prior Year	Tunuse Tablessed Value of Chills	or per Unit	Tax Amount	
County Tax - 2017		54,596,538	2.2	20,800.00	12.854959	267.38	
Town Tax - 2017		486,474	0.5	20,800.00	4.152014	86.36	
Arcade Fire	TOTAL	45,669	-13.8	20,800.00	.542396	11.28	
Light	TOTAL	2,500	0.0	20,800.00	.249813	5.20	
If 65 or over, and this is your primary residence, you may be							
eligible for a Sr. Citizen exemption. You must apply by 3/1.							

Property description(s): 07 06 04 Lot No 15

For more information, call your assessor at 716/492-0961

Penalty/Interest	<u>Amount</u>	Total Due
0.00	370.22	370.22
3.70	370.22	373.92
7.40	370.22	377.62
	0.00 3.70	0.00 370.22 3.70 370.22

TOTAL TAXES DUE

\$370.22

Apply For Third Party Notification By: 12/15/2017

CHECK BOX [] AND RETURN ENTIRE BILL FOR RECEIPT

Bill No. 000572 2017 TOWN & COUNTY TAXES 044200 RECEIVER'S STUB 6.003-2-19 Town of: Freedom Pay By: 01/31/2017 Bank Code 0.00 370.22 370.22 School: Yorkshire/pioneer 02/28/2017 3.70 370.22 373.92 Property Address: 11678 Rte 98 TOTAL TAXES DUE 370.22 03/31/2017 7.40 377.62 \$370.22

Holland Glenn D Holland Molly M PO Box 126 Arcade, NY 14009



* For Fiscal Year 01/01/2017 to 12/31/2017

* Warrant Date 01/01/2017

Bill No. Sequence No.

000573 586

Page No.

1 of 1

MAKE CHECKS PAYABLE TO:

Freedom Tax Collector 1188 Eagle Street POB 89 Sandusky, NY 14133

716-492-0961 ext 1

TO PAY IN PERSON

1188 Eagle St Mon 9:00AM-1PM Wed noon-3PM (Jan only) Thurs 12-3PM (Jan only) & 6-8 Fri 9:00AM-1PM

Sat 9:00AM - Noon

Holland Robert Frost Mindy 1583 Green Rd Freedom, NY 14065

SWIS S/B/L ADDRESS & LEGAL DESCRIPTION & CK DIGIT

14.001-1-5.3 044200 Address: 1583 Green Rd Town of: Freedom

Yorkshire/pioneer School:

NYS Tax & Finance School District Code:

210 - 1 Family Res Roll Sect. 1 3.25

Parcel Acreage: Account No.

Bank Code

CNTY 21,300,484 **Estimated State Aid:**

128,000

100.00

128,000

TOWN 92,000

PROPERTY TAXPAYER'S BILL OF RIGHTS

The Total Assessed Value of this property is:

The Uniform Percentage of Value used to establish assessments in your municipality was: The assessor estimates the Full Market Value of this property as of July 1, 2015 was:

If you feel your assessment is too high, you have the right to seek a reduction in the future. For further information, please talk to your assessor or go to www.cattco.org/real_property. Please note that the period for filing complaints

on the above assessment has passed.

For more information, call your assessor at 716/492-0961

Value Tax Purpose Full Value Estimate Value Exemption Exemption Tax Purpose Full Value Estimate

PROPERTY TAXES <u>Taxing Purpose</u>	_	Total Tax Levy	% Change From <u>Prior Year</u>	Taxable Assessed Value or Units	Rates per \$1000 or per Unit	Tax Amount
County Tax - 2017		54,596,538	2.2	128,000.00	12.854959	1,645.43
Town Tax - 2017		486,474	0.5	128,000.00	4.152014	531.46
Arcade Fire	TOTAL	45,669	-13.8	128,000.00	.542396	69.43
If 65 or over, and this is your primary residence, you may be						
eligible for a Sr. Citize	en exemption.	You must apply by 3/1.				

Property description(s): 06 06 03

Penalty/Interest	<u>Amount</u>	Total Due
0.00	2,246.32	2,246.32
22.46	2,246.32	2,268.78
44.93	2,246.32	2,291.25
	0.00 22.46	0.00 2,246.32 22.46 2,246.32

TOTAL TAXES DUE

\$2,246.32

Apply For Third Party Notification By: 12/15/2017

CHECK BOX [] AND RETURN ENTIRE BILL FOR RECEIPT

Bill No. 000573 2017 TOWN & COUNTY TAXES 044200 14.001-1-5.3 RECEIVER'S STUB Town of: Freedom Pay By: 01/31/2017 **Bank Code** 0.00 2,246,32 2,246,32 School: Yorkshire/pioneer 02/28/2017 22.46 2,246.32 2,268.78 Property Address: 1583 Green Rd TOTAL TAXES DUE 03/31/2017 44.93 2,246.32 2,291.25 \$2,246.32

Holland Robert Frost Mindy 1583 Green Rd Freedom, NY 14065



* For Fiscal Year 01/01/2017 to 12/31/2017

* Warrant Date 01/01/2017

Bill No. Sequence No. Page No.

000574 587

1 of 1

Roll Sect. 1

MAKE CHECKS PAYABLE TO:

Freedom Tax Collector 1188 Eagle Street POB 89 Sandusky, NY 14133

716-492-0961 ext 1

TO PAY IN PERSON

Sat 9:00AM - Noon

1188 Eagle St Mon 9:00AM-1PM Wed noon-3PM (Jan only) Thurs 12-3PM (Jan only) & 6-8 Fri 9:00AM-1PM

Holmes Scott A Holmes Louisa M 1796 Edmunds Rd Freedom, NY 14065

SWIS S/B/L ADDRESS & LEGAL DESCRIPTION & CK DIGIT

14.003-1-38.2 044200 Address: Edmunds Rd Town of: Freedom

322 - Rural vac>10

Yorkshire/pioneer School:

NYS Tax & Finance School District Code:

Parcel Acreage: 17.20 Account No. 1162 **Bank Code** 017

Estimated State Aid:

CNTY 21,300,484

TOWN 92,000

PROPERTY TAXPAYER'S BILL OF RIGHTS

The Total Assessed Value of this property is: 27,400 The Uniform Percentage of Value used to establish assessments in your municipality was: 100.00 The assessor estimates the Full Market Value of this property as of July 1, 2015 was: 27,400

If you feel your assessment is too high, you have the right to seek a reduction in the future. For further information, please talk to your assessor or go to www.cattco.org/real_property. Please note that the period for filing complaints on the above assessment has passed.

Value Tax Purpose Full Value Estimate Value Exemption Exemption Tax Purpose Full Value Estimate

PROPERTY TAXE	E <u>S</u>		% Change From	Taxable Assessed Value or Units	Rates per \$1000	
Taxing Purpose		Total Tax Levy	Prior Year	Tunusci i zisesseu Vuitue or einius	or per Unit	Tax Amount
County Tax - 2017		54,596,538	2.2	27,400.00	12.854959	352.23
Town Tax - 2017		486,474	0.5	27,400.00	4.152014	113.77
Arcade Fire	TOTAL	45,669	-13.8	27,400.00	.542396	14.86
If 65 or over, and this is your primary residence, you may be						
eligible for a Sr. Citizen exemption. You must apply by 3/1.						
For more information, call your assessor at 716/492-0961						

Property description(s): 04/05 06 04

PENALTY SCHEDULE	Penaity/Interest	<u>Amount</u>	Total Due
Due By: 01/31/2017	0.00	480.86	480.86
02/28/2017	4.81	480.86	485.67
03/31/2017	9.62	480.86	490.48

TOTAL TAXES DUE

\$480.86

Apply For Third Party Notification By: 12/15/2017

CHECK BOX [] AND RETURN ENTIRE BILL FOR RECEIPT

Bill No. 000574 2017 TOWN & COUNTY TAXES 044200 14.003-1-38.2 RECEIVER'S STUB Town of: Freedom Pay By: 01/31/2017 Bank Code 017 0.00 480.86 480.86 School: Yorkshire/pioneer 02/28/2017 4.81 480.86 485.67 Property Address: Edmunds Rd TOTAL TAXES DUE 03/31/2017 480.86 490.48 9.62 \$480.86

Holmes Scott A Holmes Louisa M 1796 Edmunds Rd Freedom, NY 14065



* For Fiscal Year 01/01/2017 to 12/31/2017

* Warrant Date 01/01/2017

Bill No. Sequence No. Page No.

000575 588

1 of 1

SWIS S/B/L ADDRESS & LEGAL DESCRIPTION & CK DIGIT

MAKE CHECKS PAYABLE TO:

Freedom Tax Collector 1188 Eagle Street POB 89 Sandusky, NY 14133

716-492-0961 ext 1

TO PAY IN PERSON

1188 Eagle St Mon 9:00AM-1PM Wed noon-3PM (Jan only) Thurs 12-3PM (Jan only) & 6-8

Fri 9:00AM-1PM Sat 9:00AM - Noon

Holmes Scott A Holmes Louisa M 1796 Edmunds Rd Freedom, NY 14065

14.003-1-39 044200

Address: 1796 Edmunds Rd

Town of: Freedom

School: Yorkshire/pioneer

NYS Tax & Finance School District Code:

185,000

100.00

240 - Rural res Roll Sect. 1 22.00

Parcel Acreage: Account No. 1094 **Bank Code** 017

Estimated State Aid:

CNTY 21,300,484

TOWN 92,000

PROPERTY TAXPAYER'S BILL OF RIGHTS

The Total Assessed Value of this property is:

The Uniform Percentage of Value used to establish assessments in your municipality was:

The assessor estimates the Full Market Value of this property as of July 1, 2015 was: 185,000 If you feel your assessment is too high, you have the right to seek a reduction in the future. For further information,

please talk to your assessor or go to www.cattco.org/real_property. Please note that the period for filing complaints on the above assessment has passed.

For more information, call your assessor at 716/492-0961

Value Tax Purpose Full Value Estimate Value Exemption Exemption Tax Purpose Full Value Estimate

PROPERTY TAX Taxing Purpose		Total Tax Levy	% Change From <u>Prior Year</u>	Taxable Assessed Value or Units	Rates per \$1000 or per Unit	Tax Amount
County Tax - 2017	7	54,596,538	2.2	185,000.00	12.854959	2,378.17
Town Tax - 2017		486,474	0.5	185,000.00	4.152014	768.12
Arcade Fire	TOTAL	45,669	-13.8	185,000.00	.542396	100.34
If 65 or over, and	this is your prima	ry residence, you may be				
eligible for a Sr. C	itizen exemption	You must apply by 3/1				

Property description(s): 04/05 06 04

Penalty/Interest	<u>Amount</u>	Total Due
0.00	3,246.63	3,246.63
32.47	3,246.63	3,279.10
64.93	3,246.63	3,311.56
	0.00 32.47	0.00 3,246.63 32.47 3,246.63

TOTAL TAXES DUE

\$3,246.63

Apply For Third Party Notification By: 12/15/2017

CHECK BOX [] AND RETURN ENTIRE BILL FOR RECEIPT

Bill No. 000575 2017 TOWN & COUNTY TAXES 044200 14.003-1-39 RECEIVER'S STUB Town of: Freedom Pay By: 01/31/2017 Bank Code 017 0.00 3,246,63 3,246.63 School: Yorkshire/pioneer 02/28/2017 32.47 3,246.63 3,279.10 Property Address: 1796 Edmunds Rd TOTAL TAXES DUE 03/31/2017 64.93 3,246.63 3,311.56 \$3,246.63

Holmes Scott A Holmes Louisa M 1796 Edmunds Rd Freedom, NY 14065



* For Fiscal Year 01/01/2017 to 12/31/2017

* Warrant Date 01/01/2017

Bill No. Sequence No.

000576

589

Page No. 1 of 1

MAKE CHECKS PAYABLE TO:

Freedom Tax Collector 1188 Eagle Street POB 89 Sandusky, NY 14133

716-492-0961 ext 1

TO PAY IN PERSON

1188 Eagle St Mon 9:00AM-1PM Wed noon-3PM (Jan only) Thurs 12-3PM (Jan only) & 6-8

Fri 9:00AM-1PM Sat 9:00AM - Noon

Holmes Wade

10336 Marble Springs Rd Delevan, NY 14042

SWIS S/B/L ADDRESS & LEGAL DESCRIPTION & CK DIGIT

22.002-2-22 044200

Address: 10336 Marble Springs Rd

Town of: Freedom

School: Yorkshire/pioneer

NYS Tax & Finance School District Code:

98,500

100.00

98,500

210 - 1 Family Res Roll Sect. 1 160.00 X 264.00

Parcel Dimensions: Account No. 0327

Bank Code 017

Estimated State Aid:

CNTY 21,300,484

TOWN 92,000

PROPERTY TAXPAYER'S BILL OF RIGHTS

The Total Assessed Value of this property is:

The Uniform Percentage of Value used to establish assessments in your municipality was: The assessor estimates the Full Market Value of this property as of July 1, 2015 was:

If you feel your assessment is too high, you have the right to seek a reduction in the future. For further information, please talk to your assessor or go to www.cattco.org/real_property. Please note that the period for filing complaints

on the above assessment has passed.

For more information, call your assessor at 716/492-0961

Value Tax Purpose Full Value Estimate Value Exemption Exemption Tax Purpose Full Value Estimate

PROPERTY TAX Taxing Purpose	<u>ES</u>	Total Tax Levy	% Change From <u>Prior Year</u>	Taxable Assessed Value or Units	Rates per \$1000 or per Unit	Tax Amount
County Tax - 2017		54,596,538	2.2	98,500.00	12.854959	1,266.21
Town Tax - 2017		486,474	0.5	98,500.00	4.152014	408.97
Delevan Fire	TOTAL	10,000	0.0	98,500.00	.422232	41.59
If 65 or over, and the	nis is your prima	ry residence, you may be				
eligible for a Sr. Ci	tizen exemption	. You must apply by 3/1.				

Property description(s): 18 06 04

PENALTY SCHEDULE	Penaity/Interest	Amount	Total Due
Due By: 01/31/2017	0.00	1,716.77	1,716.77
02/28/2017	17.17	1,716.77	1,733.94
03/31/2017	34.34	1,716.77	1,751.11

TOTAL TAXES DUE

\$1,716.77

Apply For Third Party Notification By: 12/15/2017

CHECK BOX [] AND RETURN ENTIRE BILL FOR RECEIPT

Bill No. 000576 2017 TOWN & COUNTY TAXES 044200 22.002-2-22 RECEIVER'S STUB Freedom Town of: Pay By: 01/31/2017 Bank Code 017 0.00 1,716,77 1,716,77 School: Yorkshire/pioneer 02/28/2017 17.17 1,716.77 1,733.94 Property Address: TOTAL TAXES DUE 10336 Marble Springs Rd 03/31/2017 34.34 1,751.11 1,716.77 \$1,716.77

Holmes Wade 10336 Marble Springs Rd Delevan, NY 14042



* For Fiscal Year 01/01/2017 to 12/31/2017

* Warrant Date 01/01/2017

Bill No. Sequence No. Page No.

000577 590

1 of 1

MAKE CHECKS PAYABLE TO:

Freedom Tax Collector 1188 Eagle Street POB 89 Sandusky, NY 14133

716-492-0961 ext 1

TO PAY IN PERSON

1188 Eagle St Mon 9:00AM-1PM Wed noon-3PM (Jan only) Thurs 12-3PM (Jan only) & 6-8

Fri 9:00AM-1PM Sat 9:00AM - Noon

Hooker Glenda C 7366 Old Co Rd 26 Belfast, NY 14711

SWIS S/B/L ADDRESS & LEGAL DESCRIPTION & CK DIGIT

22.002-3-4.13 044200

Address: 1547 Maple Grove Rd

Town of: Freedom

School: Yorkshire/pioneer

NYS Tax & Finance School District Code:

71.300

100.00

71.300

210 - 1 Family Res Roll Sect. 1 **Parcel Dimensions:** 81.20 X 296.60

Account No.

Bank Code

Estimated State Aid:

CNTY 21,300,484

TOWN 92,000

PROPERTY TAXPAYER'S BILL OF RIGHTS

The Total Assessed Value of this property is:

For more information, call your assessor at 716/492-0961

The Uniform Percentage of Value used to establish assessments in your municipality was:

The assessor estimates the Full Market Value of this property as of July 1, 2015 was:

If you feel your assessment is too high, you have the right to seek a reduction in the future. For further information,

please talk to your assessor or go to www.cattco.org/real_property. Please note that the period for filing complaints on the above assessment has passed.

Value Tax Purpose Full Value Estimate Value Exemption Exemption Tax Purpose Full Value Estimate

PROPERTY TAXES <u>Taxing Purpose</u>	<u> </u>	Total Tax Levy	% Change From <u>Prior Year</u>	Taxable Assessed Value or Units	Rates per \$1000 or per Unit	Tax Amount
County Tax - 2017		54,596,538	2.2	71,300.00	12.854959	916.56
Town Tax - 2017		486,474	0.5	71,300.00	4.152014	296.04
Famersville Fire	TOTAL	18,920	-6.8	71,300.00	.922197	65.75
If 65 or over, and this is your primary residence, you may be						
eligible for a Sr. Citize	en exemption	. You must apply by 3/1.				

Property description(s): 01/02 06 04

PENALTY SCHEDULE	Penaity/Interest	<u>Amount</u>	Total Due
Due By: 01/31/2017	0.00	1,278.35	1,278.35
02/28/2017	12.78	1,278.35	1,291.13
03/31/2017	25.57	1,278.35	1,303.92

TOTAL TAXES DUE

\$1,278.35

\$1,278.35

Apply For Third Party Notification By: 12/15/2017

CHECK BOX [] AND RETURN ENTIRE BILL FOR RECEIPT

Bill No. 000577 2017 TOWN & COUNTY TAXES 044200 22.002-3-4.13 RECEIVER'S STUB Town of: Freedom Pay By: 01/31/2017 **Bank Code** 0.00 1.278.35 1.278.35 School: Yorkshire/pioneer 02/28/2017 12.78 1,278.35 1,291.13 Property Address: 1547 Maple Grove Rd TOTAL TAXES DUE 03/31/2017 25.57 1,278.35 1,303.92

Hooker Glenda C 7366 Old Co Rd 26 Belfast, NY 14711



* For Fiscal Year 01/01/2017 to 12/31/2017

* Warrant Date 01/01/2017

Bill No. Sequence No.

000578 591

Page No. 1 of 1

MAKE CHECKS PAYABLE TO:

Freedom Tax Collector 1188 Eagle Street POB 89 Sandusky, NY 14133

716-492-0961 ext 1

TO PAY IN PERSON

Sat 9:00AM - Noon

1188 Eagle St Mon 9:00AM-1PM Wed noon-3PM (Jan only) Thurs 12-3PM (Jan only) & 6-8 Fri 9:00AM-1PM

Hooper Linda 1757 Cheney Rd Freedom, NY 14065

SWIS S/B/L ADDRESS & LEGAL DESCRIPTION & CK DIGIT

13.002-1-19 044200 Address: 1757 Cheney Rd Town of: Freedom

School: Yorkshire/pioneer

NYS Tax & Finance School District Code:

46,600

100.00

46,600

270 - Mfg housing Roll Sect. 1 4.65

Parcel Acreage: Account No.

Bank Code

Estimated State Aid:

CNTY 21,300,484

TOWN 92,000

PROPERTY TAXPAYER'S BILL OF RIGHTS

The Total Assessed Value of this property is:

The Uniform Percentage of Value used to establish assessments in your municipality was: The assessor estimates the Full Market Value of this property as of July 1, 2015 was:

If you feel your assessment is too high, you have the right to seek a reduction in the future. For further information, please talk to your assessor or go to www.cattco.org/real_property. Please note that the period for filing complaints on the above assessment has passed.

Exemption	<u>Value</u> <u>Tax Purpose</u>	Full Value Estimate	<u>Exemption</u>	<u>Value</u> <u>Tax Purpose</u>	Full Value Estimate
Aged C/t	23,300 COUNTY	23,300	Aged C/t	23,300 TOWN	23,300

PROPERTY TAX	<u>ES</u>		% Change From	Taxable Assessed Value or Units	Rates per \$1000	
Taxing Purpose		Total Tax Levy	Prior Year		or per Unit	Tax Amount
County Tax - 2017		54,596,538	2.2	23,300.00	12.854959	299.52
Town Tax - 2017		486,474	0.5	23,300.00	4.152014	96.74
Arcade Fire	TOTAL	45,669	-13.8	46,600.00	.542396	25.28
If 65 or over, and this is your primary residence, you may be						
eligible for a Sr. Citizen exemption. You must apply by 3/1.						
For more information	on call your asses	ssor at 716/492-0961				

Property description(s): 14 06 04

PENALTY SCHEDULE	Penaity/Interest	<u>Amount</u>	Total Due
Due By: 01/31/2017	0.00	421.54	421.54
02/28/2017	4.22	421.54	425.76
03/31/2017	8.43	421.54	429.97

TOTAL TAXES DUE

\$421.54

Apply For Third Party Notification By: 12/15/2017

CHECK BOX [] AND RETURN ENTIRE BILL FOR RECEIPT

Bill No. 000578 2017 TOWN & COUNTY TAXES 044200 13.002-1-19 RECEIVER'S STUB Freedom Town of: Pay By: 01/31/2017 **Bank Code** 0.00 421.54 421.54 School: Yorkshire/pioneer 02/28/2017 4.22 421.54 425.76 Property Address: 1757 Cheney Rd TOTAL TAXES DUE 03/31/2017 8.43 421.54 429.97 \$421.54

Hooper Linda 1757 Cheney Rd Freedom, NY 14065



* For Fiscal Year 01/01/2017 to 12/31/2017

* Warrant Date 01/01/2017

Bill No. Sequence No.

Page No.

000579

592 1 of 1

SWIS S/B/L ADDRESS & LEGAL DESCRIPTION & CK DIGIT TO PAY IN PERSON

MAKE CHECKS PAYABLE TO: Freedom Tax Collector 1188 Eagle Street POB 89

Sandusky, NY 14133

716-492-0961 ext 1

1188 Eagle St Mon 9:00AM-1PM Wed noon-3PM (Jan only) Thurs 12-3PM (Jan only) & 6-8 Fri 9:00AM-1PM

Sat 9:00AM - Noon

Hope Anna C Hope Damon 11475 Mutton Hollow Rd Arcade, NY 14009

14.005-1-57 044200

Address: 11475 Mutton Hollow Rd

Town of: Freedom

Yorkshire/pioneer School:

NYS Tax & Finance School District Code:

270 - Mfg housing Roll Sect. 1 9.93

Parcel Acreage: Account No.

Bank Code

CNTY 21,300,484 **Estimated State Aid:**

37,700

100.00

37,700

TOWN 92,000

PROPERTY TAXPAYER'S BILL OF RIGHTS

The Total Assessed Value of this property is: The Uniform Percentage of Value used to establish assessments in your municipality was:

The assessor estimates the Full Market Value of this property as of July 1, 2015 was:

If you feel your assessment is too high, you have the right to seek a reduction in the future. For further information, please talk to your assessor or go to www.cattco.org/real_property. Please note that the period for filing complaints on the above assessment has passed.

Value Tax Purpose Full Value Estimate Value Tax Purpose Exemption Exemption Full Value Estimate Aged C/t 18,850 COUNTY 18,850 TOWN 18,850 Aged C/t 18,850

PROPERTY TAXES		% Change From	Taxable Assessed Value or Units	Rates per \$1000		
Taxing Purpose	Total Tax Lev			or per Unit	Tax Amount	
County Tax - 2017	54,596,5	38 2.2	18,850.00	12.854959	242.32	
Town Tax - 2017	486,4	74 0.5	18,850.00	4.152014	78.27	
Arcade Fire	ΓΟΤΑL 45,6	-13.8	37,700.00	.542396	20.45	
If 65 or over, and this is your primary residence, you may be						
eligible for a Sr. Citizen exemption. You must apply by 3/1.						
For more information, ca	all your assessor at 716/492-0	061				

Property description(s): 38 06 03

renaity/interest	Amount	10tai Due
0.00	341.04	341.04
3.41	341.04	344.45
6.82	341.04	347.86
	0.00 3.41	0.00 341.04 3.41 341.04

TOTAL TAXES DUE

\$341.04

Apply For Third Party Notification By: 12/15/2017

CHECK BOX [] AND RETURN ENTIRE BILL FOR RECEIPT

Bill No. 2017 TOWN & COUNTY TAXES 000579 044200 RECEIVER'S STUB 14.005-1-57 Freedom Town of: Pay By: 01/31/2017 Bank Code 0.00 341.04 341.04 School: Yorkshire/pioneer 02/28/2017 3.41 341.04 344.45 Property Address: 11475 Mutton Hollow Rd TOTAL TAXES DUE 341.04 347.86 03/31/2017 6.82 \$341.04

Hope Anna C Hope Damon 11475 Mutton Hollow Rd Arcade, NY 14009



* For Fiscal Year 01/01/2017 to 12/31/2017

* Warrant Date 01/01/2017

Bill No. Sequence No.

000580 593

Page No. 1 of 1

MAKE CHECKS PAYABLE TO:

Freedom Tax Collector 1188 Eagle Street POB 89 Sandusky, NY 14133

716-492-0961 ext 1

TO PAY IN PERSON

1188 Eagle St Mon 9:00AM-1PM Wed noon-3PM (Jan only) Thurs 12-3PM (Jan only) & 6-8 Fri 9:00AM-1PM

Sat 9:00AM - Noon

Hope Damon D Hope Amy L 10920 Witt Rd Freedom, NY 14065

SWIS S/B/L ADDRESS & LEGAL DESCRIPTION & CK DIGIT

14.004-1-9.2 044200

Address: 10920 Witt Rd (Off)

Town of: Freedom

School: Yorkshire/pioneer

NYS Tax & Finance School District Code:

168,400

100.00

168,400

210 - 1 Family Res Roll Sect. 1

Parcel Acreage: 5.15 Account No. 1200 **Bank Code** 017

Estimated State Aid:

CNTY 21,300,484

TOWN 92,000

PROPERTY TAXPAYER'S BILL OF RIGHTS

The Total Assessed Value of this property is:

The Uniform Percentage of Value used to establish assessments in your municipality was: The assessor estimates the Full Market Value of this property as of July 1, 2015 was:

If you feel your assessment is too high, you have the right to seek a reduction in the future. For further information, please talk to your assessor or go to www.cattco.org/real_property. Please note that the period for filing complaints on the above assessment has passed.

Value Tax Purpose Full Value Estimate Value Exemption Exemption Tax Purpose Full Value Estimate

PROPERTY TAXE	<u>S</u>		% Change From	Taxable Assessed Value or Units	Rates per \$1000	
Taxing Purpose		Total Tax Levy	Prior Year		or per Unit	Tax Amount
County Tax - 2017		54,596,538	2.2	168,400.00	12.854959	2,164.78
Town Tax - 2017		486,474	0.5	168,400.00	4.152014	699.20
Arcade Fire	TOTAL	45,669	-13.8	168,400.00	.542396	91.34
If 65 or over, and this is your primary residence, you may be						
eligible for a Sr. Citizen exemption. You must apply by 3/1.						
For more information, call your assessor at 716/492-0961						

Property description(s): 04 06 03

Penaity/Interest	<u>Amount</u>	<u> 1 otai Due</u>
0.00	2,955.32	2,955.32
29.55	2,955.32	2,984.87
59.11	2,955.32	3,014.43
	0.00 29.55	0.00 2,955.32 29.55 2,955.32

TOTAL TAXES DUE

\$2,955.32

Apply For Third Party Notification By: 12/15/2017

CHECK BOX [] AND RETURN ENTIRE BILL FOR RECEIPT

Bill No. 000580 2017 TOWN & COUNTY TAXES 044200 14.004-1-9.2 RECEIVER'S STUB Town of: Freedom Pay By: 01/31/2017 Bank Code 017 0.00 2,955,32 2,955.32 School: Yorkshire/pioneer 02/28/2017 29.55 2,955.32 2,984.87 Property Address: 10920 Witt Rd (Off) TOTAL TAXES DUE 03/31/2017 59.11 2,955.32 3,014.43 \$2,955.32

Hope Damon D Hope Amy L 10920 Witt Rd Freedom, NY 14065



* For Fiscal Year 01/01/2017 to 12/31/2017

* Warrant Date 01/01/2017

Bill No. Sequence No.

1.75

000581

Page No.

594 1 of 1

MAKE CHECKS PAYABLE TO:

Freedom Tax Collector 1188 Eagle Street POB 89 Sandusky, NY 14133

716-492-0961 ext 1

TO PAY IN PERSON

1188 Eagle St Mon 9:00AM-1PM Wed noon-3PM (Jan only) Thurs 12-3PM (Jan only) & 6-8

Fri 9:00AM-1PM Sat 9:00AM - Noon

Horner Graham Hilary S 11929 Sunrise Ln Arcade, NY 14009

SWIS S/B/L ADDRESS & LEGAL DESCRIPTION & CK DIGIT

6.003-4-16.2 044200 11929 Sunrise Ln Address:

Town of: Freedom

Yorkshire/pioneer School:

NYS Tax & Finance School District Code:

100.00

210 - 1 Family Res Roll Sect. 1

Parcel Acreage: Account No.

Bank Code

Estimated State Aid:

CNTY 21,300,484

TOWN 92,000

PROPERTY TAXPAYER'S BILL OF RIGHTS

The Total Assessed Value of this property is:

108,000 The Uniform Percentage of Value used to establish assessments in your municipality was: The assessor estimates the Full Market Value of this property as of July 1, 2015 was: 108,000

If you feel your assessment is too high, you have the right to seek a reduction in the future. For further information, please talk to your assessor or go to www.cattco.org/real_property. Please note that the period for filing complaints on the above assessment has passed.

For more information, call your assessor at 716/492-0961

Value Tax Purpose Full Value Estimate Value Exemption Exemption Tax Purpose Full Value Estimate

PROPERTY TAXES			% Change From Taxable Assessed Value	Taxable Assessed Value or Units	Rates per \$1000	0	
Taxing Purpose		Total Tax Levy	Prior Year		or per Unit	Tax Amount	
County Tax - 2017		54,596,538	2.2	108,000.00	12.854959	1,388.34	
Town Tax - 2017		486,474	0.5	108,000.00	4.152014	448.42	
Arcade Fire	TOTAL	45,669	-13.8	108,000.00	.542396	58.58	
If 65 or over, and this is your primary residence, you may be							
eligible for a Sr. Citizen exemption. You must apply by 3/1.							

Property description(s): 32 06 03 Roger Abell Sd Lot 11

Penalty/Interest	<u>Amount</u>	Total Due
0.00	1,895.34	1,895.34
18.95	1,895.34	1,914.29
37.91	1,895.34	1,933.25
	0.00 18.95	0.00 1,895.34 18.95 1,895.34

TOTAL TAXES DUE

\$1,895.34

Apply For Third Party Notification By: 12/15/2017

CHECK BOX [] AND RETURN ENTIRE BILL FOR RECEIPT

Bill No. 000581 2017 TOWN & COUNTY TAXES 044200 6.003-4-16.2 RECEIVER'S STUB Town of: Freedom Pay By: 01/31/2017 **Bank Code** 0.00 1.895.34 1.895.34 School: Yorkshire/pioneer 02/28/2017 18.95 1,895.34 1,914.29 Property Address: 11929 Sunrise Ln TOTAL TAXES DUE 1,895.34 03/31/2017 37.91 1,933.25 \$1,895.34

Horner Graham Hilary S 11929 Sunrise Ln Arcade, NY 14009



* For Fiscal Year 01/01/2017 to 12/31/2017

* Warrant Date 01/01/2017

Bill No. Sequence No. Page No.

000582

595 1 of 1

MAKE CHECKS PAYABLE TO:

Freedom Tax Collector 1188 Eagle Street POB 89 Sandusky, NY 14133

716-492-0961 ext 1

TO PAY IN PERSON

Sat 9:00AM - Noon

1188 Eagle St Mon 9:00AM-1PM Wed noon-3PM (Jan only) Thurs 12-3PM (Jan only) & 6-8 Fri 9:00AM-1PM

Horrigan Diane L 1765 Reed Rd Arcade, NY 14009

SWIS S/B/L ADDRESS & LEGAL DESCRIPTION & CK DIGIT

22.002-3-7.2 044200 Address: 1648 Siloam Rd Town of: Freedom

Yorkshire/pioneer School:

NYS Tax & Finance School District Code:

53,100

100.00

53,100

210 - 1 Family Res Roll Sect. 1

1.45

Parcel Acreage: Account No.

Bank Code

Estimated State Aid:

CNTY 21,300,484

TOWN 92,000

PROPERTY TAXPAYER'S BILL OF RIGHTS

The Total Assessed Value of this property is:

The Uniform Percentage of Value used to establish assessments in your municipality was: The assessor estimates the Full Market Value of this property as of July 1, 2015 was:

If you feel your assessment is too high, you have the right to seek a reduction in the future. For further information, please talk to your assessor or go to www.cattco.org/real_property. Please note that the period for filing complaints on the above assessment has passed.

Value Tax Purpose Full Value Estimate Value Exemption Exemption Tax Purpose Full Value Estimate

PROPERTY TAXE	<u>S</u>		% Change From	Taxable Assessed Value or Units	Rates per \$1000	
Taxing Purpose		Total Tax Levy	Prior Year	Tunusci i zisesseu Vuitue or einius	or per Unit	Tax Amount
County Tax - 2017		54,596,538	2.2	53,100.00	12.854959	682.60
Town Tax - 2017		486,474	0.5	53,100.00	4.152014	220.47
Famersville Fire	TOTAL	18,920	-6.8	53,100.00	.922197	48.97
If 65 or over, and this is your primary residence, you may be						
eligible for a Sr. Citizen exemption. You must apply by 3/1.						
For more information, call your assessor at 716/492-0961						

Property description(s): 01 06 04

Penalty/Interest	Amount	<u> 1 otal Due</u>
0.00	952.04	952.04
9.52	952.04	961.56
19.04	952.04	971.08
	0.00 9.52	9.52 952.04

TOTAL TAXES DUE

\$952.04

Apply For Third Party Notification By: 12/15/2017

CHECK BOX [] AND RETURN ENTIRE BILL FOR RECEIPT

Bill No. 000582 2017 TOWN & COUNTY TAXES 044200 22.002-3-7.2 RECEIVER'S STUB Town of: Freedom Pay By: 01/31/2017 **Bank Code** 0.00 952.04 952.04 School: Yorkshire/pioneer 02/28/2017 9.52 952.04 961.56 Property Address: 1648 Siloam Rd TOTAL TAXES DUE 971.08 03/31/2017 19.04 952.04 \$952.04

Horrigan Diane L 1765 Reed Rd Arcade, NY 14009



* For Fiscal Year 01/01/2017 to 12/31/2017

* Warrant Date 01/01/2017

Bill No. Sequence No.

000583

597

Page No. 1 of 1

MAKE CHECKS PAYABLE TO:

Freedom Tax Collector 1188 Eagle Street POB 89 Sandusky, NY 14133

716-492-0961 ext 1

TO PAY IN PERSON

1188 Eagle St Mon 9:00AM-1PM Wed noon-3PM (Jan only) Thurs 12-3PM (Jan only) & 6-8

Fri 9:00AM-1PM Sat 9:00AM - Noon

Houck Mark A PO Box 203 Sandusky, NY 14133

SWIS S/B/L ADDRESS & LEGAL DESCRIPTION & CK DIGIT

044200 14.005-1-54 Address: 1278 Eagle St Town of: Freedom

School: Yorkshire/pioneer

NYS Tax & Finance School District Code:

100,700

100.00

100,700

220 - 2 Family Res Roll Sect. 1 **Parcel Dimensions:** 125.00 X 270.00

Account No. 0354 **Bank Code** 005

Estimated State Aid:

CNTY 21,300,484

TOWN 92,000

PROPERTY TAXPAYER'S BILL OF RIGHTS

The Total Assessed Value of this property is:

The Uniform Percentage of Value used to establish assessments in your municipality was: The assessor estimates the Full Market Value of this property as of July 1, 2015 was:

If you feel your assessment is too high, you have the right to seek a reduction in the future. For further information, please talk to your assessor or go to www.cattco.org/real_property. Please note that the period for filing complaints

on the above assessment has passed.

For more information, call your assessor at 716/492-0961

Value Tax Purpose Full Value Estimate Value Exemption Exemption Tax Purpose Full Value Estimate

PROPERTY TAX	<u>ES</u>		% Change From	Taxable Assessed Value or Units	Rates per \$1000	
Taxing Purpose		Total Tax Levy	Prior Year	Tunus Tassessed Value of Chills	or per Unit	Tax Amount
County Tax - 2017		54,596,538	2.2	100,700.00	12.854959	1,294.49
Town Tax - 2017		486,474	0.5	100,700.00	4.152014	418.11
Arcade Fire	TOTAL	45,669	-13.8	100,700.00	.542396	54.62
Light	TOTAL	2,500	0.0	100,700.00	.249813	25.16
If 65 or over, and this is your primary residence, you may be						
eligible for a Sr. Cit	izen exemption	You must apply by 3/1.				

Property description(s): 38 06 03

PENALTY SCHEDULE	Penalty/Interest	Amount	Total Due
Due By: 01/31/2017	0.00	1,792.38	1,792.38
02/28/2017	17.92	1,792.38	1,810.30
03/31/2017	35.85	1.792.38	1.828.23

TOTAL TAXES DUE

\$1,792.38

Apply For Third Party Notification By: 12/15/2017

CHECK BOX [] AND RETURN ENTIRE BILL FOR RECEIPT

Bill No. 000583 2017 TOWN & COUNTY TAXES 044200 RECEIVER'S STUB 14.005-1-54 Freedom Town of: Pay By: 01/31/2017 Bank Code 005 0.00 1,792,38 1,792,38 School: Yorkshire/pioneer 02/28/2017 17.92 1,792.38 1,810.30 Property Address: TOTAL TAXES DUE 1278 Eagle St 03/31/2017 35.85 1,792.38 1,828.23 \$1,792.38

Houck Mark A PO Box 203 Sandusky, NY 14133



* For Fiscal Year 01/01/2017 to 12/31/2017

* Warrant Date 01/01/2017

Bill No. Sequence No.

000584 598

nence No. 598 Page No. 1 of 1

MAKE CHECKS PAYABLE TO:

Freedom Tax Collector 1188 Eagle Street POB 89 Sandusky, NY 14133

716-492-0961 ext 1

TO PAY IN PERSON

Sat 9:00AM - Noon

1188 Eagle St Mon 9:00AM-1PM Wed noon-3PM (Jan only) Thurs 12-3PM (Jan only) & 6-8 Fri 9:00AM-1PM

Howard Danny Howard Bonnie 10022 Pigeon Hill Rd Delevan, NY 14042

SWIS S/B/L ADDRESS & LEGAL DESCRIPTION & CK DIGIT

044200 22.002-2-10.2

Address: 10022 Pigeon Hill Rd

Town of: Freedom

School: Yorkshire/pioneer

NYS Tax & Finance School District Code:

65.500

100.00

65.500

271 - Mfg housings **Roll Sect.** 1 **Parcel Dimensions:** 200.00 X 150.00

Account No. 0983

Bank Code

Estimated State Aid:

CNTY 21,300,484

TOWN 92,000

PROPERTY TAXPAYER'S BILL OF RIGHTS

The Total Assessed Value of this property is:

The **Uniform Percentage of Value** used to establish assessments in your municipality was: The assessor estimates the **Full Market Value** of this property **as of July 1, 2015 was:**

If you feel your assessment is too high, you have the right to seek a reduction in the future. For further information, please talk to your assessor or go to www.cattco.org/real_property. Please note that the period for filing complaints

on the above assessment has passed.

For more information, call your assessor at 716/492-0961

Exemption Value Tax Purpose Full Value Estimate **Exemption** Value Tax Purpose Full Value Estimate

PROPERTY TAX	<u>ES</u>		% Change From	Taxable Assessed Value or Units	Rates per \$1000	
Taxing Purpose		Total Tax Levy	Prior Year		or per Unit	Tax Amount
County Tax - 2017		54,596,538	2.2	65,500.00	12.854959	842.00
Town Tax - 2017		486,474	0.5	65,500.00	4.152014	271.96
Delevan Fire	TOTAL	10,000	0.0	65,500.00	.422232	27.66
If 65 or over, and th	is is your prima	ry residence, you may be				
eligible for a Sr. Cit	izen exemption	You must apply by 3/1				

Property description(s): 17 06 04

Penalty/Interest	<u>Amount</u>	Total Due
0.00	1,141.62	1,141.62
11.42	1,141.62	1,153.04
22.83	1,141.62	1,164.45
	0.00 11.42	0.00 1,141.62 11.42 1,141.62

TOTAL TAXES DUE

\$1,141.62

Apply For Third Party Notification By: 12/15/2017

Taxes paid by _____CA CI

CHECK BOX [] AND RETURN ENTIRE BILL FOR RECEIPT

Bill No. 000584 2017 TOWN & COUNTY TAXES 044200 22.002-2-10.2 RECEIVER'S STUB Freedom Town of: Pay By: 01/31/2017 **Bank Code** 0.00 1.141.62 1.141.62 School: Yorkshire/pioneer 02/28/2017 11.42 1,141.62 1,153.04 Property Address: 10022 Pigeon Hill Rd TOTAL TAXES DUE 03/31/2017 22.83 1,141.62 1,164.45 \$1,141.62

Howard Danny Howard Bonnie 10022 Pigeon Hill Rd Delevan, NY 14042



* For Fiscal Year 01/01/2017 to 12/31/2017

* Warrant Date 01/01/2017

Bill No. Sequence No.

000585 599

Page No.

599 1 of 1

MAKE CHECKS PAYABLE TO:

Freedom Tax Collector 1188 Eagle Street POB 89 Sandusky, NY 14133

716-492-0961 ext 1

TO PAY IN PERSON

1188 Eagle St Mon 9:00AM-1PM Wed noon-3PM (Jan only) Thurs 12-3PM (Jan only) & 6-8 Fri 9:00AM-1PM

Fri 9:00AM-1PM Sat 9:00AM - Noon

Howard James L 6530 Java Lake Rd Arcade, NY 14009

SWIS S/B/L ADDRESS & LEGAL DESCRIPTION & CK DIGIT

044200 6.003-1-12 Address: 11810 Rte 98 **Town of:** Freedom

School: Yorkshire/pioneer

NYS Tax & Finance School District Code:

66,800

100.00

66,800

210 - 1 Family Res **Roll Sect.** 1 **Parcel Dimensions:** 77.00 X 135.00

Account No. 0612 **Bank Code** 017

Estimated State Aid:

CNTY 21,300,484

TOWN 92,000

PROPERTY TAXPAYER'S BILL OF RIGHTS

The Total Assessed Value of this property is:

The **Uniform Percentage of Value** used to establish assessments in your municipality was:

The assessor estimates the **Full Market Value** of this property **as of July 1, 2015 was:**

If you feel your assessment is too high, you have the right to seek a reduction in the future. For further information, please talk to your assessor or go to www.cattco.org/real_property. Please note that the period for filing complaints on the above assessment has passed.

Exemption Value Tax Purpose Full Value Estimate Exemption Value Tax Purpose Full Value Estimate

PROPERTY TAXE Taxing Purpose	<u>ES</u>	Total Tax Levy	% Change From <u>Prior Year</u>	Taxable Assessed Value or Units	Rates per \$1000 or per Unit	Tax Amount
County Tax - 2017		54,596,538	2.2	66,800.00	12.854959	858.71
Town Tax - 2017		486,474	0.5	66,800.00	4.152014	277.35
Arcade Fire	TOTAL	45,669	-13.8	66,800.00	.542396	36.23
If 65 or over, and this is your primary residence, you may be						
eligible for a Sr. Citizen exemption. You must apply by 3/1.						
For more informatio	For more information, call your assessor at 716/492-0961					

Property description(s): 07 06 04

PENALTY SCHEDULE	Penalty/Interest	<u>Amount</u>	Total Due
Due By: 01/31/2017	0.00	1,172.29	1,172.29
02/28/2017	11.72	1,172.29	1,184.01
03/31/2017	23.45	1,172.29	1,195.74

TOTAL TAXES DUE

\$1,172.29

Apply For Third Party Notification By: 12/15/2017

Taxes paid by _____CA CH

CHECK BOX [] AND RETURN ENTIRE BILL FOR RECEIPT

Bill No. 000585 2017 TOWN & COUNTY TAXES 044200 RECEIVER'S STUB 6.003-1-12 Town of: Freedom Pay By: 01/31/2017 Bank Code 017 0.00 1.172.29 1.172.29 School: Yorkshire/pioneer 02/28/2017 11.72 1,172.29 1,184.01 Property Address: 11810 Rte 98 TOTAL TAXES DUE 03/31/2017 1,172.29 1,195.74 23.45 \$1,172.29

Howard James L 6530 Java Lake Rd Arcade, NY 14009



* For Fiscal Year 01/01/2017 to 12/31/2017

* Warrant Date 01/01/2017

Bill No. Sequence No.

000586

Page No.

600 1 of 1

MAKE CHECKS PAYABLE TO:

Freedom Tax Collector 1188 Eagle Street POB 89 Sandusky, NY 14133

716-492-0961 ext 1

TO PAY IN PERSON

Sat 9:00AM - Noon

1188 Eagle St Mon 9:00AM-1PM Wed noon-3PM (Jan only) Thurs 12-3PM (Jan only) & 6-8 Fri 9:00AM-1PM

Howard Jenna Palmateer Nicholas 11640 Rte 98 Freedom, NY 14065

SWIS S/B/L ADDRESS & LEGAL DESCRIPTION & CK DIGIT

6.003-2-31.2 044200 Address: 11640 Rte 98 Town of: Freedom

Yorkshire/pioneer School: **NYS Tax & Finance School District Code:**

> 210 - 1 Family Res Roll Sect. 1 **Parcel Dimensions:** 185.00 X 200.00

Account No. 1591

Bank Code

Estimated State Aid:

70,900

100.00

70,900

CNTY 21,300,484

TOWN 92,000

PROPERTY TAXPAYER'S BILL OF RIGHTS

The Total Assessed Value of this property is:

The Uniform Percentage of Value used to establish assessments in your municipality was: The assessor estimates the Full Market Value of this property as of July 1, 2015 was:

If you feel your assessment is too high, you have the right to seek a reduction in the future. For further information, please talk to your assessor or go to www.cattco.org/real_property. Please note that the period for filing complaints on the above assessment has passed.

For more information, call your assessor at 716/492-0961

Value Tax Purpose Full Value Estimate Value Exemption Exemption Tax Purpose Full Value Estimate

PROPERTY TAX Taxing Purpose	KES	Total Tax Levy	% Change From <u>Prior Year</u>	Taxable Assessed Value or Units	Rates per \$1000 or per Unit	Tax Amount
County Tax - 2017	,	54,596,538	2.2	70,900.00	12.854959	911.42
Town Tax - 2017		486,474	0.5	70,900.00	4.152014	294.38
Arcade Fire	TOTAL	45,669	-13.8	70,900.00	.542396	38.46
If 65 or over, and t	his is your prima	ry residence, you may be				
eligible for a Sr. C	itizen exemption	You must apply by 3/1.				

Property description(s): 07 06 04

Penalty/Interest	<u>Amount</u>	Total Due
0.00	1,244.26	1,244.26
12.44	1,244.26	1,256.70
24.89	1,244.26	1,269.15
	0.00 12.44	0.00 1,244.26 12.44 1,244.26

TOTAL TAXES DUE

\$1,244.26

Apply For Third Party Notification By: 12/15/2017

CHECK BOX [] AND RETURN ENTIRE BILL FOR RECEIPT

Bill No. 000586 2017 TOWN & COUNTY TAXES 044200 6.003-2-31.2 RECEIVER'S STUB Town of: Freedom Pay By: 01/31/2017 **Bank Code** 0.00 1.244.26 1,244,26 School: Yorkshire/pioneer 02/28/2017 12.44 1,244.26 1,256.70 11640 Rte 98 Property Address: TOTAL TAXES DUE 03/31/2017 24.89 1,244.26 1,269.15 \$1,244.26

Howard Jenna Palmateer Nicholas 11640 Rte 98 Freedom, NY 14065



* For Fiscal Year 01/01/2017 to 12/31/2017

* Warrant Date 01/01/2017

Bill No. Sequence No.

53.95

000587 601

Page No. 1 of 1

MAKE CHECKS PAYABLE TO:

Freedom Tax Collector 1188 Eagle Street POB 89 Sandusky, NY 14133

716-492-0961 ext 1

TO PAY IN PERSON

1188 Eagle St Mon 9:00AM-1PM Wed noon-3PM (Jan only) Thurs 12-3PM (Jan only) & 6-8

Fri 9:00AM-1PM Sat 9:00AM - Noon

Howbill Auto Parts PO Box 87 Elma, NY 14059

SWIS S/B/L ADDRESS & LEGAL DESCRIPTION & CK DIGIT

14.003-1-5.1 044200

Address: 11969 Sandbank Rd

Town of: Freedom

School: Yorkshire/pioneer

NYS Tax & Finance School District Code:

149,300

100.00

149,300

240 - Rural res Roll Sect. 1

Parcel Acreage: Account No. 0340

Bank Code

CNTY 21,300,484 **Estimated State Aid:**

TOWN 92,000

PROPERTY TAXPAYER'S BILL OF RIGHTS

The Total Assessed Value of this property is:

The Uniform Percentage of Value used to establish assessments in your municipality was:

The assessor estimates the Full Market Value of this property as of July 1, 2015 was:

If you feel your assessment is too high, you have the right to seek a reduction in the future. For further information, please talk to your assessor or go to www.cattco.org/real_property. Please note that the period for filing complaints on the above assessment has passed.

Value Tax Purpose Full Value Estimate Value Exemption Exemption Tax Purpose Full Value Estimate Ag Dist 10,840 CO/TOWN/SCH 10,840

PROPERTY TAXI Taxing Purpose	E <u>S</u>	Total Tax Levy	% Change From <u>Prior Year</u>	Taxable Assessed Value or Units	Rates per \$1000 or per Unit	Tax Amount
County Tax - 2017		54,596,538	2.2	138,460.00	12.854959	1,779.90
Town Tax - 2017		486,474	0.5	138,460.00	4.152014	574.89
Famersville Fire	TOTAL	18,920	-6.8	149,300.00	.922197	137.68
If 65 or over, and th	is is your prima	ry residence, you may be				
eligible for a Sr. Cit	izen exemption.	You must apply by 3/1.				

MAY BE SUBJECT TO PAYMENT UNDER AG DIST LAW UNTIL 2020

For more information, call your assessor at 716/492-0961

Property description(s): 36/37 06 03

PENALTY	SCHEDULE	Penalty/Interest	<u>Amount</u>	Total Due
Due By: (01/31/2017	0.00	2,492.47	2,492.47
(02/28/2017	24.92	2,492.47	2,517.39
(03/31/2017	49.85	2,492.47	2,542.32

TOTAL TAXES DUE

49.85

\$2,492.47

000587

\$2,492.47

Apply For Third Party Notification By: 12/15/2017

2,542.32

CHECK BOX [] AND RETURN ENTIRE BILL FOR RECEIPT

Bill No. 2017 TOWN & COUNTY TAXES 044200 14.003-1-5.1 RECEIVER'S STUB Town of: Freedom Pay By: 01/31/2017 **Bank Code** 0.00 2,492,47 2,492,47 School: Yorkshire/pioneer 02/28/2017 24.92 2,492.47 2,517.39 Property Address: TOTAL TAXES DUE 11969 Sandbank Rd

03/31/2017

Howbill Auto Parts PO Box 87 Elma, NY 14059



2,492.47

* For Fiscal Year 01/01/2017 to 12/31/2017

* Warrant Date 01/01/2017

Bill No. Sequence No.

000588 602 1 of 1

Page No.

MAKE CHECKS PAYABLE TO:

Freedom Tax Collector 1188 Eagle Street POB 89 Sandusky, NY 14133

716-492-0961 ext 1

TO PAY IN PERSON

1188 Eagle St Mon 9:00AM-1PM Wed noon-3PM (Jan only) Thurs 12-3PM (Jan only) & 6-8

Fri 9:00AM-1PM Sat 9:00AM - Noon

Howbill Auto Parts 550 Pound Rd PO Box 87 Elma, NY 14059

SWIS S/B/L ADDRESS & LEGAL DESCRIPTION & CK DIGIT

23.002-1-7 044200 Address: Osmun Rd Town of: Freedom

Yorkshire/pioneer School:

NYS Tax & Finance School District Code:

322 - Rural vac>10 Roll Sect. 1 Parcel Acreage: 15.12

25,400

100.00

25,400

Account No.

Estimated State Aid:

Bank Code

CNTY 21,300,484

TOWN 92,000

PROPERTY TAXPAYER'S BILL OF RIGHTS

The Total Assessed Value of this property is:

The Uniform Percentage of Value used to establish assessments in your municipality was: The assessor estimates the Full Market Value of this property as of July 1, 2015 was:

If you feel your assessment is too high, you have the right to seek a reduction in the future. For further information, please talk to your assessor or go to www.cattco.org/real_property. Please note that the period for filing complaints

on the above assessment has passed.

For more information, call your assessor at 716/492-0961

Value Tax Purpose Full Value Estimate Value Exemption Exemption Tax Purpose Full Value Estimate

PROPERTY TAXES Taxing Purpose	Total Tax Levy	% Change From Prior Year	Taxable Assessed Value or Units	Rates per \$1000 or per Unit	Tax Amount
					
County Tax - 2017	54,596,538	2.2	25,400.00	12.854959	326.52
Town Tax - 2017	486,474	0.5	25,400.00	4.152014	105.46
Famersville Fire TOTA	AL 18,920	-6.8	25,400.00	.922197	23.42
If 65 or over, and this is your primary residence, you may be					
eligible for a Sr. Citizen exemption. You must apply by 3/1.					

Property description(s): 10 06 03

PENALTY SCHEDULE	Penaity/Interest	<u>Amount</u>	Total Due
Due By: 01/31/2017	0.00	455.40	455.40
02/28/2017	4.55	455.40	459.95
03/31/2017	9.11	455.40	464.51

TOTAL TAXES DUE

\$455,40

Apply For Third Party Notification By: 12/15/2017

CHECK BOX [] AND RETURN ENTIRE BILL FOR RECEIPT

Bill No. 000588 2017 TOWN & COUNTY TAXES 044200 RECEIVER'S STUB 23.002-1-7 Town of: Freedom Pay By: 01/31/2017 **Bank Code** 0.00 455.40 455.40 School: Yorkshire/pioneer 02/28/2017 4.55 455.40 459.95 Property Address: TOTAL TAXES DUE Osmun Rd 03/31/2017 9.11 455.40 464.51 \$455.40

Howbill Auto Parts 550 Pound Rd PO Box 87 Elma, NY 14059



* For Fiscal Year 01/01/2017 to 12/31/2017

* Warrant Date 01/01/2017

Bill No. Sequence No.

000589 603

Page No. 1 of 1

MAKE CHECKS PAYABLE TO:

Freedom Tax Collector 1188 Eagle Street POB 89

716-492-0961 ext 1

Sandusky, NY 14133

TO PAY IN PERSON

Sat 9:00AM - Noon

1188 Eagle St Mon 9:00AM-1PM Wed noon-3PM (Jan only) Thurs 12-3PM (Jan only) & 6-8 Fri 9:00AM-1PM

Howbill Auto Parts Inc 550 Pound Rd PO Box 87 Elma, NY 14059

SWIS S/B/L ADDRESS & LEGAL DESCRIPTION & CK DIGIT

23.002-1-8 044200 Address: 10268 Osmun Rd

Town of: Freedom

School: Yorkshire/pioneer

NYS Tax & Finance School District Code:

57,800

100.00

57,800

260 - Seasonal res Roll Sect. 1

Parcel Acreage: 17.10

Account No.

Estimated State Aid:

Bank Code

CNTY 21,300,484

TOWN 92,000

PROPERTY TAXPAYER'S BILL OF RIGHTS

The Total Assessed Value of this property is:

The Uniform Percentage of Value used to establish assessments in your municipality was: The assessor estimates the Full Market Value of this property as of July 1, 2015 was:

If you feel your assessment is too high, you have the right to seek a reduction in the future. For further information, please talk to your assessor or go to www.cattco.org/real_property. Please note that the period for filing complaints on the above assessment has passed.

Value Tax Purpose Full Value Estimate Value Exemption Exemption Tax Purpose Full Value Estimate

PROPERTY TAXES	<u>\$</u>		% Change From	Taxable Assessed Value or Units	Rates per \$1000	
Taxing Purpose		Total Tax Levy	Prior Year		or per Unit	Tax Amount
County Tax - 2017		54,596,538	2.2	57,800.00	12.854959	743.02
Town Tax - 2017		486,474	0.5	57,800.00	4.152014	239.99
Famersville Fire	TOTAL	18,920	-6.8	57,800.00	.922197	53.30
If 65 or over, and this is your primary residence, you may be						
eligible for a Sr. Citizen exemption. You must apply by 3/1.						
For more information, call your assessor at 716/492-0961						

Property description(s): 10 06 03

HEDULE <u>Pen</u>	anty/interest	Amount	Total Due
/2017	0.00	1,036.31	1,036.31
/2017	10.36	1,036.31	1,046.67
/2017	20.73	1,036.31	1,057.04
	/ 2017 / 201 7	0.00 0.00 10.36	1,036.31 10.36 1,036.31 10.36 10.36

TOTAL TAXES DUE

\$1,036.31

Apply For Third Party Notification By: 12/15/2017

CHECK BOX [] AND RETURN ENTIRE BILL FOR RECEIPT

Bill No. 000589 2017 TOWN & COUNTY TAXES 044200 RECEIVER'S STUB 23.002-1-8 Town of: Freedom Pay By: 01/31/2017 **Bank Code** 0.00 1.036.31 1.036.31 School: Yorkshire/pioneer 02/28/2017 10.36 1,036.31 1,046.67 Property Address: 10268 Osmun Rd TOTAL TAXES DUE 03/31/2017 20.73 1,036.31 1,057.04 \$1,036.31

Howbill Auto Parts Inc 550 Pound Rd PO Box 87 Elma, NY 14059



* For Fiscal Year 01/01/2017 to 12/31/2017

* Warrant Date 01/01/2017

Bill No. Sequence No.

17.39

000590

Page No.

604 1 of 1

MAKE CHECKS PAYABLE TO:

Freedom Tax Collector 1188 Eagle Street POB 89 Sandusky, NY 14133

716-492-0961 ext 1

TO PAY IN PERSON

Sat 9:00AM - Noon

1188 Eagle St Mon 9:00AM-1PM Wed noon-3PM (Jan only) Thurs 12-3PM (Jan only) & 6-8 Fri 9:00AM-1PM

Howbill Auto Parts Inc 550 Pound Rd PO Box 87 Elma, NY 14059

SWIS S/B/L ADDRESS & LEGAL DESCRIPTION & CK DIGIT

044200 23.002-1-10 Address: Osmun Rd Town of: Freedom

Yorkshire/pioneer School:

NYS Tax & Finance School District Code:

27,000

100.00

27,000

322 - Rural vac>10 Roll Sect. 1

Parcel Acreage: Account No. 0630

Bank Code

Estimated State Aid:

CNTY 21,300,484

TOWN 92,000

PROPERTY TAXPAYER'S BILL OF RIGHTS

The Total Assessed Value of this property is:

The Uniform Percentage of Value used to establish assessments in your municipality was: The assessor estimates the Full Market Value of this property as of July 1, 2015 was:

If you feel your assessment is too high, you have the right to seek a reduction in the future. For further information, please talk to your assessor or go to www.cattco.org/real_property. Please note that the period for filing complaints on the above assessment has passed.

Value Tax Purpose Full Value Estimate Value Exemption Exemption Tax Purpose Full Value Estimate

PROPERTY TAXES		% Change From	Taxable Assessed Value or Units	Rates per \$1000	
Taxing Purpose	Total Tax Levy	Prior Year		or per Unit	Tax Amount
County Tax - 2017	54,596,538	2.2	27,000.00	12.854959	347.08
Town Tax - 2017	486,474	0.5	27,000.00	4.152014	112.10
Famersville Fire TOTA	AL 18,920	-6.8	27,000.00	.922197	24.90
If 65 or over, and this is your primary residence, you may be					
eligible for a Sr. Citizen exemption. You must apply by 3/1.					
For more information, call vo	our assessor at 716/492-0961				

Property description(s): 10 06 03

Penalty/Interest	<u>Amount</u>	Total Due
0.00	484.08	484.08
4.84	484.08	488.92
9.68	484.08	493.76
	0.00 4.84	0.00 484.08 4.84 484.08

TOTAL TAXES DUE

\$484.08

Apply For Third Party Notification By: 12/15/2017

CHECK BOX [] AND RETURN ENTIRE BILL FOR RECEIPT

Bill No. 000590 2017 TOWN & COUNTY TAXES 044200 RECEIVER'S STUB 23.002-1-10 Town of: Freedom Pay By: 01/31/2017 **Bank Code** 0.00 484.08 484.08 School: Yorkshire/pioneer 02/28/2017 4.84 484.08 488.92 Property Address: TOTAL TAXES DUE Osmun Rd 03/31/2017 9.68 484.08 493.76 \$484.08

Howbill Auto Parts Inc 550 Pound Rd PO Box 87 Elma, NY 14059



* For Fiscal Year 01/01/2017 to 12/31/2017

* Warrant Date 01/01/2017

Bill No. Sequence No. Page No.

000591

1 of 1

605

MAKE CHECKS PAYABLE TO:

Freedom Tax Collector 1188 Eagle Street POB 89 Sandusky, NY 14133

716-492-0961 ext 1

TO PAY IN PERSON

1188 Eagle St Mon 9:00AM-1PM Wed noon-3PM (Jan only) Thurs 12-3PM (Jan only) & 6-8

Fri 9:00AM-1PM Sat 9:00AM - Noon

Howbill Auto Parts, Inc.

550 Pound Rd Elma, NY 14059

SWIS S/B/L ADDRESS & LEGAL DESCRIPTION & CK DIGIT

23.002-1-9 044200 Address: Osmun Rd Town of: Freedom

Yorkshire/pioneer School:

NYS Tax & Finance School District Code:

26,900

100.00

26,900

322 - Rural vac>10 Roll Sect. 1 17.29

Parcel Acreage: Account No.

Bank Code

CNTY 21,300,484 **Estimated State Aid:**

TOWN 92,000

PROPERTY TAXPAYER'S BILL OF RIGHTS

The Total Assessed Value of this property is:

The Uniform Percentage of Value used to establish assessments in your municipality was:

The assessor estimates the Full Market Value of this property as of July 1, 2015 was:

If you feel your assessment is too high, you have the right to seek a reduction in the future. For further information, please talk to your assessor or go to www.cattco.org/real_property. Please note that the period for filing complaints

on the above assessment has passed.

For more information, call your assessor at 716/492-0961

Value Tax Purpose Full Value Estimate Value Exemption Exemption Tax Purpose Full Value Estimate

PROPERTY TAXE	<u>S</u>		% Change From	Taxable Assessed Value or Units	Rates per \$1000	
Taxing Purpose		Total Tax Levy	Prior Year	Tunusci i zisesseu Vuitue or einius	or per Unit	Tax Amount
County Tax - 2017		54,596,538	2.2	26,900.00	12.854959	345.80
Town Tax - 2017		486,474	0.5	26,900.00	4.152014	111.69
Famersville Fire	TOTAL	18,920	-6.8	26,900.00	.922197	24.81
If 65 or over, and thi	s is your prima	ry residence, you may be				
eligible for a Sr. Citi	zen exemption.	You must apply by 3/1.				

Property description(s): 10 06 03

Penalty/Interest	<u>Amount</u>	Total Due
0.00	482.30	482.30
4.82	482.30	487.12
9.65	482.30	491.95
	0.00 4.82	0.00 482.30 4.82 482.30

TOTAL TAXES DUE

\$482.30

Apply For Third Party Notification By: 12/15/2017

CHECK BOX [] AND RETURN ENTIRE BILL FOR RECEIPT

Bill No. 000591 2017 TOWN & COUNTY TAXES 044200 RECEIVER'S STUB 23.002-1-9 Town of: Freedom Pay By: 01/31/2017 **Bank Code** 0.00 482.30 482.30 School: Yorkshire/pioneer 02/28/2017 4.82 482.30 487.12 Property Address: TOTAL TAXES DUE Osmun Rd 491.95 03/31/2017 482.30 9.65 \$482.30

Howbill Auto Parts, Inc.

550 Pound Rd Elma, NY 14059



* For Fiscal Year 01/01/2017 to 12/31/2017

* Warrant Date 01/01/2017

Bill No. Sequence No.

000592 606

1 of 1

Page No.

MAKE CHECKS PAYABLE TO:

Freedom Tax Collector 1188 Eagle Street POB 89 Sandusky, NY 14133

TO PAY IN PERSON 1188 Eagle St Mon 9:00AM-1PM Wed noon-3PM (Jan only) Thurs 12-3PM (Jan only) & 6-8 Fri 9:00AM-1PM

Sat 9:00AM - Noon

716-492-0961 ext 1

Howe Donald G Sr Howe Sherry L

11201 Marble Springs Rd Delevan, NY 14042

SWIS S/B/L ADDRESS & LEGAL DESCRIPTION & CK DIGIT

13.002-1-24.6 044200

Address: 11201 Marble Springs Rd

Town of: Freedom

School: Yorkshire/pioneer

NYS Tax & Finance School District Code:

154,100

100.00

154,100

220 - 2 Family Res Roll Sect. 1

6.40

Parcel Acreage: Account No.

Bank Code

Estimated State Aid:

CNTY 21,300,484

TOWN 92,000

PROPERTY TAXPAYER'S BILL OF RIGHTS

The Total Assessed Value of this property is:

The Uniform Percentage of Value used to establish assessments in your municipality was: The assessor estimates the Full Market Value of this property as of July 1, 2015 was:

If you feel your assessment is too high, you have the right to seek a reduction in the future. For further information, please talk to your assessor or go to www.cattco.org/real_property. Please note that the period for filing complaints on the above assessment has passed.

For more information, call your assessor at 716/492-0961

Value Tax Purpose Full Value Estimate Value Exemption Exemption Tax Purpose Full Value Estimate

PROPERTY TAXE	<u>S</u>		% Change From	Taxable Assessed Value or Units	Rates per \$1000	
Taxing Purpose		Total Tax Levy	Prior Year	Tunus Tabbesseu Vuide 62 Cinus	or per Unit	Tax Amount
County Tax - 2017		54,596,538	2.2	154,100.00	12.854959	1,980.95
Town Tax - 2017		486,474	0.5	154,100.00	4.152014	639.83
Delevan Fire	TOTAL	10,000	0.0	154,100.00	.422232	65.07
If 65 or over, and this is your primary residence, you may be						
eligible for a Sr. Citizen exemption. You must apply by 3/1.						

Property description(s): 29 06 04

Penalty/Interest	<u>Amount</u>	Total Due
0.00	2,685.85	2,685.85
26.86	2,685.85	2,712.71
53.72	2,685.85	2,739.57
	0.00 26.86	26.86 2,685.85

TOTAL TAXES DUE

\$2,685.85

000592

\$2,685.85

Apply For Third Party Notification By: 12/15/2017

11201 Marble Springs Rd

CHECK BOX [] AND RETURN ENTIRE BILL FOR RECEIPT

2017 TOWN & COUNTY TAXES RECEIVER'S STUB Freedom Town of: School: Yorkshire/pioneer

Pay By: 01/31/2017 0.00 2,685.85 02/28/2017

2,685.85 26.86 2,685.85 2,712.71 03/31/2017 2,685.85 2,739.57 53.72

Bank Code TOTAL TAXES DUE

044200 13.002-1-24.6

Bill No.

Howe Donald G Sr Howe Sherry L 11201 Marble Springs Rd Delevan, NY 14042

Property Address:



* For Fiscal Year 01/01/2017 to 12/31/2017

* Warrant Date 01/01/2017

Bill No. Sequence No.

Page No.

MAKE CHECKS PAYABLE TO:

Freedom Tax Collector 1188 Eagle Street POB 89 Sandusky, NY 14133

716-492-0961 ext 1

Vetcom Cts

TO PAY IN PERSON

1188 Eagle St Mon 9:00AM-1PM Wed noon-3PM (Jan only) Thurs 12-3PM (Jan only) & 6-8

Fri 9:00AM-1PM Sat 9:00AM - Noon

Howe Douglas 293 Bray Rd Arcade, NY 14009

SWIS S/B/L ADDRESS & LEGAL DESCRIPTION & CK DIGIT

6.004-1-4.6 044200 Address: 293 Bray Rd Town of: Freedom

School: Yorkshire/pioneer

NYS Tax & Finance School District Code:

48,600

100.00

48,600

270 - Mfg housing Roll Sect. 1 Parcel Acreage: 1.90

Account No.

Bank Code

Estimated State Aid:

CNTY 21,300,484

TOWN 92,000

PROPERTY TAXPAYER'S BILL OF RIGHTS

The Total Assessed Value of this property is:

The Uniform Percentage of Value used to establish assessments in your municipality was: The assessor estimates the Full Market Value of this property as of July 1, 2015 was:

12,150 CO/TOWN/SCH

If you feel your assessment is too high, you have the right to seek a reduction in the future. For further information, please talk to your assessor or go to www.cattco.org/real_property. Please note that the period for filing complaints

12,150

on the above assessment has passed. Value Tax Purpose Full Value Estimate Value Exemption Exemption Tax Purpose Full Value Estimate

PROPERTY TAXI	ES		% Change From	Taxable Assessed Value or Units	Rates per \$1000	
Taxing Purpose		Total Tax Levy	Prior Year	Tunusci i zisesseu Vuitue or einius	or per Unit	Tax Amount
County Tax - 2017		54,596,538	2.2	36,450.00	12.854959	468.56
Town Tax - 2017		486,474	0.5	36,450.00	4.152014	151.34
Arcade Fire	TOTAL	45,669	-13.8	48,600.00	.542396	26.36
If 65 or over, and this is your primary residence, you may be						
eligible for a Sr. Citizen exemption. You must apply by 3/1.						
For more information, call your assessor at 716/492-0961						

Property description(s): 16 06 03

PENALTY SCHEDULE	Penaity/Interest	<u>Amount</u>	<u> 1 otal Due</u>
Due By: 01/31/2017	0.00	646.26	646.26
02/28/2017	6.46	646.26	652.72
03/31/2017	12.93	646.26	659.19

TOTAL TAXES DUE

\$646.26

Apply For Third Party Notification By: 12/15/2017

CHECK BOX [] AND RETURN ENTIRE BILL FOR RECEIPT

Bill No. 000593 2017 TOWN & COUNTY TAXES 044200 RECEIVER'S STUB 6.004-1-4.6 Freedom Town of: Pay By: 01/31/2017 **Bank Code** 0.00 646.26 646.26 School: Yorkshire/pioneer 02/28/2017 6.46 646.26 652.72 Property Address: 293 Bray Rd TOTAL TAXES DUE 03/31/2017 12.93 646.26 659.19 \$646.26

Howe Douglas 293 Bray Rd Arcade, NY 14009



* For Fiscal Year 01/01/2017 to 12/31/2017

* Warrant Date 01/01/2017

Bill No. Sequence No.

Page No.

MAKE CHECKS PAYABLE TO:

Freedom Tax Collector 1188 Eagle Street POB 89 Sandusky, NY 14133

716-492-0961 ext 1

TO PAY IN PERSON

Sat 9:00AM - Noon

1188 Eagle St Mon 9:00AM-1PM Wed noon-3PM (Jan only) Thurs 12-3PM (Jan only) & 6-8 Fri 9:00AM-1PM

Howlett Fav Farrell Diane 383 W Main St Arcade, NY 14009 SWIS S/B/L ADDRESS & LEGAL DESCRIPTION & CK DIGIT

044200 14.019-1-1

Address: 10678 Crystal Lake Rd

Town of: Freedom

School: Yorkshire/pioneer

NYS Tax & Finance School District Code:

78,400

100.00

78,400

260 - Seasonal res Roll Sect. 1 **Parcel Dimensions:** 83.00 X 98.00

Account No.

Bank Code

Estimated State Aid:

CNTY 21,300,484

TOWN 92,000

PROPERTY TAXPAYER'S BILL OF RIGHTS

The Total Assessed Value of this property is:

The Uniform Percentage of Value used to establish assessments in your municipality was: The assessor estimates the Full Market Value of this property as of July 1, 2015 was:

If you feel your assessment is too high, you have the right to seek a reduction in the future. For further information, please talk to your assessor or go to www.cattco.org/real_property. Please note that the period for filing complaints

on the above assessment has passed.

Value Tax Purpose Full Value Estimate Value Exemption Exemption Tax Purpose Full Value Estimate

PROPERTY TAXES Taxing Purpose	<u>S</u>	Total Tax Levy	% Change From Prior Year	Taxable Assessed Value or Units	Rates per \$1000 or per Unit	Tax Amount
Taxing I ut post		Total Tax Levy	11101 1 Cal		or per Cint	1 ax Amount
County Tax - 2017		54,596,538	2.2	78,400.00	12.854959	1,007.83
Town Tax - 2017		486,474	0.5	78,400.00	4.152014	325.52
Famersville Fire	TOTAL	18,920	-6.8	78,400.00	.922197	72.30
If 65 or over, and this is your primary residence, you may be						
eligible for a Sr. Citizen exemption. You must apply by 3/1.						
For more information	, call your ass	sessor at 716/492-0961				

Property description(s): 19 06 03

Penaity/Interest	Amount	<u> 1 otal Due</u>
0.00	1,405.65	1,405.65
14.06	1,405.65	1,419.71
28.11	1,405.65	1,433.76
	0.00 14.06	0.00 1,405.65 14.06 1,405.65

TOTAL TAXES DUE

\$1,405.65

Apply For Third Party Notification By: 12/15/2017

CHECK BOX [] AND RETURN ENTIRE BILL FOR RECEIPT

Bill No. 000594 2017 TOWN & COUNTY TAXES 044200 RECEIVER'S STUB 14.019-1-1 Freedom Town of: Pay By: 01/31/2017 **Bank Code** 0.00 1,405.65 1,405.65 School: Yorkshire/pioneer 02/28/2017 14.06 1,405.65 1,419.71 Property Address: TOTAL TAXES DUE 10678 Crystal Lake Rd 03/31/2017 28.11 1,405.65 1,433.76 \$1,405.65

Howlett Fay Farrell Diane 383 W Main St Arcade, NY 14009



* For Fiscal Year 01/01/2017 to 12/31/2017

* Warrant Date 01/01/2017

Bill No. Sequence No.

000595 609

Page No. 1 of 1

MAKE CHECKS PAYABLE TO:

Freedom Tax Collector 1188 Eagle Street POB 89 Sandusky, NY 14133

716-492-0961 ext 1

TO PAY IN PERSON

Sat 9:00AM - Noon

1188 Eagle St Mon 9:00AM-1PM Wed noon-3PM (Jan only) Thurs 12-3PM (Jan only) & 6-8 Fri 9:00AM-1PM

Hubbard John Jr **Hubbard Lizabeth**

11543 Brown School House Freedom, NY 14065

SWIS S/B/L ADDRESS & LEGAL DESCRIPTION & CK DIGIT

13.002-1-12 044200

11543 Brown School House Rd Address:

Town of: Freedom

School: Yorkshire/pioneer

NYS Tax & Finance School District Code:

63,600

100.00

63,600

210 - 1 Family Res Roll Sect. 1 **Parcel Dimensions:** 165.00 X 125.00

Account No. 0240 **Bank Code** 017

Estimated State Aid:

CNTY 21,300,484

TOWN 92,000

PROPERTY TAXPAYER'S BILL OF RIGHTS

The Total Assessed Value of this property is:

For more information, call your assessor at 716/492-0961

The Uniform Percentage of Value used to establish assessments in your municipality was:

The assessor estimates the Full Market Value of this property as of July 1, 2015 was:

If you feel your assessment is too high, you have the right to seek a reduction in the future. For further information,

please talk to your assessor or go to www.cattco.org/real_property. Please note that the period for filing complaints on the above assessment has passed.

Value Tax Purpose Full Value Estimate Value Exemption Exemption Tax Purpose Full Value Estimate

PROPERTY TAX Taxing Purpose	<u>ES</u>	Total Tax Levy	% Change From <u>Prior Year</u>	Taxable Assessed Value or Units	Rates per \$1000 or per Unit	Tax Amount
County Tax - 2017		54,596,538	2.2	63,600.00	12.854959	817.58
Town Tax - 2017		486,474	0.5	63,600.00	4.152014	264.07
Arcade Fire	TOTAL	45,669	-13.8	63,600.00	.542396	34.50
If 65 or over, and this is your primary residence, you may be						
eligible for a Sr. Ci	tizen exemption	You must apply by 3/1				

Property description(s): 14 06 04

PENALTY SCHEDULE	Penalty/Interest	<u>Amount</u>	Total Due
Due By: 01/31/2017	0.00	1,116.15	1,116.15
02/28/2017	11.16	1,116.15	1,127.31
03/31/2017	22.32	1,116.15	1,138.47

TOTAL TAXES DUE

\$1,116.15

Apply For Third Party Notification By: 12/15/2017

CHECK BOX [] AND RETURN ENTIRE BILL FOR RECEIPT

Bill No. 000595 2017 TOWN & COUNTY TAXES 044200 13.002-1-12 RECEIVER'S STUB Town of: Freedom Pay By: 01/31/2017 Bank Code 017 0.00 1.116.15 1.116.15 School: Yorkshire/pioneer 02/28/2017 11.16 1,116.15 1,127.31 Property Address: 11543 Brown School House Rd TOTAL TAXES DUE 03/31/2017 22.32 1,116.15 1,138.47 \$1,116.15

Hubbard John Jr Hubbard Lizabeth 11543 Brown School House Freedom, NY 14065



* For Fiscal Year 01/01/2017 to 12/31/2017

* Warrant Date 01/01/2017

Bill No. Sequence No.

000596 610

Page No.

1 of 1

MAKE CHECKS PAYABLE TO:

Freedom Tax Collector 1188 Eagle Street POB 89 Sandusky, NY 14133

716-492-0961 ext 1

TO PAY IN PERSON

1188 Eagle St Mon 9:00AM-1PM Wed noon-3PM (Jan only) Thurs 12-3PM (Jan only) & 6-8

Fri 9:00AM-1PM Sat 9:00AM - Noon

Hubbard Robert W **Hubbard Lorane** 11798 Rte 98

Freedom, NY 14065-9788

SWIS S/B/L ADDRESS & LEGAL DESCRIPTION & CK DIGIT

6.003-1-14 044200 Address: 11798 Rte 98 Town of: Freedom

School: Yorkshire/pioneer

NYS Tax & Finance School District Code: 210 - 1 Family Res Roll Sect. 1

Parcel Dimensions: 132.00 X 285.00

Account No.

Bank Code

Estimated State Aid:

108,600

100.00

CNTY 21,300,484

TOWN 92,000

PROPERTY TAXPAYER'S BILL OF RIGHTS

The Total Assessed Value of this property is:

The Uniform Percentage of Value used to establish assessments in your municipality was: The assessor estimates the Full Market Value of this property as of July 1, 2015 was:

108,600 If you feel your assessment is too high, you have the right to seek a reduction in the future. For further information, please talk to your assessor or go to www.cattco.org/real_property. Please note that the period for filing complaints

on the above assessment has passed.

For more information, call your assessor at 716/492-0961

Value Tax Purpose Full Value Estimate Value Exemption Exemption Tax Purpose Full Value Estimate Vetwar Cts 12,000 CO/TOWN/SCH 12,000

PROPERTY TAX	<u>ES</u>		% Change From	Taxable Assessed Value or Units	Rates per \$1000	
Taxing Purpose		Total Tax Levy	Prior Year	Tunusci i zisesseu Vuitue or einius	or per Unit	Tax Amount
County Tax - 2017		54,596,538	2.2	96,600.00	12.854959	1,241.79
Town Tax - 2017		486,474	0.5	96,600.00	4.152014	401.08
Arcade Fire	TOTAL	45,669	-13.8	108,600.00	.542396	58.90
If 65 or over, and this is your primary residence, you may be						
eligible for a Sr. Ci	tizen exemption	. You must apply by 3/1.				

Property description(s): 07 06 04

PENALT	Y SCHEDULE	Penaity/Interest	<u>Amount</u>	Total Due
Due By:	01/31/2017	0.00	1,701.77	1,701.77
	02/28/2017	17.02	1,701.77	1,718.79
	03/31/2017	34.04	1,701.77	1,735.81

TOTAL TAXES DUE

\$1,701.77

Apply For Third Party Notification By: 12/15/2017

CHECK BOX [] AND RETURN ENTIRE BILL FOR RECEIPT

Bill No. 000596 2017 TOWN & COUNTY TAXES 044200 RECEIVER'S STUB 6.003-1-14 Town of: Freedom Pay By: 01/31/2017 **Bank Code** 0.00 1,701,77 1.701.77 School: Yorkshire/pioneer 02/28/2017 17.02 1,701.77 1,718.79 11798 Rte 98 Property Address: TOTAL TAXES DUE 03/31/2017 34.04 1,701.77 1,735.81 \$1,701.77

Hubbard Robert W Hubbard Lorane 11798 Rte 98 Freedom, NY 14065-9788



* For Fiscal Year 01/01/2017 to 12/31/2017

* Warrant Date 01/01/2017

Bill No. Sequence No. Page No.

000597 611

1 of 1

SWIS S/B/L ADDRESS & LEGAL DESCRIPTION & CK DIGIT TO PAY IN PERSON

MAKE CHECKS PAYABLE TO:

Freedom Tax Collector 1188 Eagle Street POB 89 Sandusky, NY 14133

716-492-0961 ext 1

1188 Eagle St Mon 9:00AM-1PM Wed noon-3PM (Jan only) Thurs 12-3PM (Jan only) & 6-8 Fri 9:00AM-1PM Sat 9:00AM - Noon

Hudson George 40 Prospect St Arcade, NY 14009

6.003-1-11 044200 Address: 11814 Rte 98 Town of: Freedom School: Yorkshire/pioneer

NYS Tax & Finance School District Code:

61.000

100.00

61.000

210 - 1 Family Res Roll Sect. 1 **Parcel Dimensions:** 145.00 X 200.00

Account No.

Bank Code

Estimated State Aid:

CNTY 21,300,484

TOWN 92,000

PROPERTY TAXPAYER'S BILL OF RIGHTS

The Total Assessed Value of this property is:

The Uniform Percentage of Value used to establish assessments in your municipality was: The assessor estimates the Full Market Value of this property as of July 1, 2015 was:

If you feel your assessment is too high, you have the right to seek a reduction in the future. For further information, please talk to your assessor or go to www.cattco.org/real_property. Please note that the period for filing complaints on the above assessment has passed.

Value Tax Purpose Full Value Estimate Value Exemption Exemption Tax Purpose Full Value Estimate

PROPERTY TAXE	<u>S</u>		% Change From	Taxable Assessed Value or Units	Rates per \$1000	
Taxing Purpose		Total Tax Levy	Prior Year		or per Unit	Tax Amount
County Tax - 2017		54,596,538	2.2	61,000.00	12.854959	784.15
Town Tax - 2017		486,474	0.5	61,000.00	4.152014	253.27
Arcade Fire	TOTAL	45,669	-13.8	61,000.00	.542396	33.09
If 65 or over, and this is your primary residence, you may be						
eligible for a Sr. Citizen exemption. You must apply by 3/1.						
For more information	For more information, call your assessor at 716/492-0961					

Property description(s): 07 06 04

PENALTY SCHEDULE	Penalty/Interest	<u>Amount</u>	Total Due
Due By: 01/31/2017	0.00	1,070.51	1,070.51
02/28/2017	10.71	1,070.51	1,081.22
03/31/2017	21.41	1,070.51	1,091.92

TOTAL TAXES DUE

\$1,070.51

Apply For Third Party Notification By: 12/15/2017

CHECK BOX [] AND RETURN ENTIRE BILL FOR RECEIPT

Bill No. 2017 TOWN & COUNTY TAXES 000597 044200 RECEIVER'S STUB 6.003-1-11 Town of: Freedom Pay By: 01/31/2017 **Bank Code** 0.00 1.070.51 1.070.51 School: Yorkshire/pioneer 02/28/2017 10.71 1,070.51 1,081.22 Property Address: 11814 Rte 98 TOTAL TAXES DUE 03/31/2017 1,070.51 1,091.92 21.41 \$1,070.51

Hudson George 40 Prospect St Arcade, NY 14009



* For Fiscal Year 01/01/2017 to 12/31/2017

* Warrant Date 01/01/2017

Bill No. Sequence No.

000598 612

Page No. 1 of 1

MAKE CHECKS PAYABLE TO:

Freedom Tax Collector 1188 Eagle Street POB 89 Sandusky, NY 14133

716-492-0961 ext 1

TO PAY IN PERSON

1188 Eagle St Mon 9:00AM-1PM Wed noon-3PM (Jan only) Thurs 12-3PM (Jan only) & 6-8 Fri 9:00AM-1PM

Sat 9:00AM - Noon

Hudson George 40 Prospect Street Arcade, NY 14009

SWIS S/B/L ADDRESS & LEGAL DESCRIPTION & CK DIGIT

14.001-3-29.3 044200 Address: 11325 Rte 98 Town of: Freedom

Yorkshire/pioneer School:

NYS Tax & Finance School District Code:

210 - 1 Family Res Roll Sect. 1 **Parcel Dimensions:** 190.00 X 169.00

Account No.

Bank Code

Estimated State Aid:

15.000

100.00

CNTY 21,300,484 TOWN 92,000

PROPERTY TAXPAYER'S BILL OF RIGHTS

The Total Assessed Value of this property is:

For more information, call your assessor at 716/492-0961

The Uniform Percentage of Value used to establish assessments in your municipality was:

The assessor estimates the Full Market Value of this property as of July 1, 2015 was:

15.000 If you feel your assessment is too high, you have the right to seek a reduction in the future. For further information,

please talk to your assessor or go to www.cattco.org/real_property. Please note that the period for filing complaints on the above assessment has passed.

Value Tax Purpose Full Value Estimate Value Exemption Exemption Tax Purpose Full Value Estimate

PROPERTY TAX	<u>ŒS</u>		% Change From	Taxable Assessed Value or Units	Rates per \$1000		
Taxing Purpose		Total Tax Levy	Prior Year		or per Unit	Tax Amount	
County Tax - 2017		54,596,538	2.2	15,000.00	12.854959	192.82	
Town Tax - 2017		486,474	0.5	15,000.00	4.152014	62.28	
Arcade Fire	TOTAL	45,669	-13.8	15,000.00	.542396	8.14	
If 65 or over, and this is your primary residence, you may be							
eligible for a Sr. Ci	eligible for a Sr. Citizen exemption. You must apply by 3/1.						

Property description(s): 37 06 03

Penaity/Interest	<u>Amount</u>	<u> 1 otai Due</u>
0.00	263.24	263.24
2.63	263.24	265.87
5.26	263.24	268.50
	0.00 2.63	0.00 263.24 2.63 263.24

TOTAL TAXES DUE

\$263.24

Apply For Third Party Notification By: 12/15/2017

CHECK BOX [] AND RETURN ENTIRE BILL FOR RECEIPT

Bill No. 000598 2017 TOWN & COUNTY TAXES 044200 14.001-3-29.3 RECEIVER'S STUB Town of: Freedom Pay By: 01/31/2017 **Bank Code** 0.00 263.24 263.24 School: Yorkshire/pioneer 02/28/2017 2.63 263.24 265.87 Property Address: 11325 Rte 98 TOTAL TAXES DUE 03/31/2017 263.24 268.50 5.26 \$263.24

Hudson George 40 Prospect Street Arcade, NY 14009



* For Fiscal Year 01/01/2017 to 12/31/2017

* Warrant Date 01/01/2017

Bill No. Sequence No.

14.55

000599 613

Page No.

1 of 1

MAKE CHECKS PAYABLE TO:

Freedom Tax Collector 1188 Eagle Street POB 89 Sandusky, NY 14133

716-492-0961 ext 1

TO PAY IN PERSON

1188 Eagle St Mon 9:00AM-1PM Wed noon-3PM (Jan only) Thurs 12-3PM (Jan only) & 6-8

Fri 9:00AM-1PM Sat 9:00AM - Noon

Hudson George 40 Prospect Street Arcade, NY 14009 SWIS S/B/L ADDRESS & LEGAL DESCRIPTION & CK DIGIT

14.002-2-7.3 044200 Address: 36 Freedom Rd Town of: Freedom

Yorkshire/pioneer School:

NYS Tax & Finance School District Code:

101,700

100.00

101,700

210 - 1 Family Res Roll Sect. 1

Parcel Acreage: Account No.

Bank Code

Estimated State Aid:

CNTY 21,300,484

TOWN 92,000

PROPERTY TAXPAYER'S BILL OF RIGHTS

The Total Assessed Value of this property is:

The Uniform Percentage of Value used to establish assessments in your municipality was: The assessor estimates the Full Market Value of this property as of July 1, 2015 was:

If you feel your assessment is too high, you have the right to seek a reduction in the future. For further information, please talk to your assessor or go to www.cattco.org/real_property. Please note that the period for filing complaints on the above assessment has passed.

Value Tax Purpose Full Value Estimate Value Exemption Exemption Tax Purpose Full Value Estimate

PROPERTY TAXE Taxing Purpose	<u>ES</u>	Total Tax Levy	% Change From <u>Prior Year</u>	Taxable Assessed Value or Units	Rates per \$1000 or per Unit	Tax Amount
County Tax - 2017		54,596,538	2.2	101,700.00	12.854959	1,307.35
Town Tax - 2017		486,474	0.5	101,700.00	4.152014	422.26
Arcade Fire	TOTAL	45,669	-13.8	101,700.00	.542396	55.16
If 65 or over, and thi	If 65 or over, and this is your primary residence, you may be					
eligible for a Sr. Citizen exemption. You must apply by 3/1.						
For more informatio	n, call your asse	essor at 716/492-0961				

Property description(s): 05 06 03

PENALT	Y SCHEDULE	Penaity/Interest	<u>Amount</u>	Total Due
Due By:	01/31/2017	0.00	1,784.77	1,784.77
	02/28/2017	17.85	1,784.77	1,802.62
	03/31/2017	35.70	1,784.77	1,820.47

TOTAL TAXES DUE

\$1,784.77

Apply For Third Party Notification By: 12/15/2017

CHECK BOX [] AND RETURN ENTIRE BILL FOR RECEIPT

Bill No. 000599 2017 TOWN & COUNTY TAXES 044200 14.002-2-7.3 RECEIVER'S STUB Town of: Freedom Pay By: 01/31/2017 **Bank Code** 0.00 1.784.77 1.784.77 School: Yorkshire/pioneer 02/28/2017 17.85 1,784.77 1,802.62 Property Address: 36 Freedom Rd TOTAL TAXES DUE 03/31/2017 35.70 1,784.77 1,820.47 \$1,784.77

Hudson George 40 Prospect Street Arcade, NY 14009



* For Fiscal Year 01/01/2017 to 12/31/2017

* Warrant Date 01/01/2017

Bill No. Sequence No.

000600 614

Page No.

1 of 1

MAKE CHECKS PAYABLE TO:

Freedom Tax Collector 1188 Eagle Street POB 89 Sandusky, NY 14133

716-492-0961 ext 1

TO PAY IN PERSON

1188 Eagle St Mon 9:00AM-1PM Wed noon-3PM (Jan only) Thurs 12-3PM (Jan only) & 6-8 Fri 9:00AM-1PM

Sat 9:00AM - Noon

Hudson George 40 Prospect St Arcade, NY 14009

SWIS S/B/L ADDRESS & LEGAL DESCRIPTION & CK DIGIT

23.001-1-3.6 044200 Address: 1491 Cross Rd Town of: Freedom

Yorkshire/pioneer School:

NYS Tax & Finance School District Code:

210 - 1 Family Res Roll Sect. 1 Parcel Acreage: 2.30

Account No.

Bank Code

CNTY 21,300,484 **Estimated State Aid:**

77,200

100.00

77,200

TOWN 92,000

PROPERTY TAXPAYER'S BILL OF RIGHTS

The Total Assessed Value of this property is:

The Uniform Percentage of Value used to establish assessments in your municipality was: The assessor estimates the Full Market Value of this property as of July 1, 2015 was:

If you feel your assessment is too high, you have the right to seek a reduction in the future. For further information, please talk to your assessor or go to www.cattco.org/real_property. Please note that the period for filing complaints on the above assessment has passed.

Value Tax Purpose Full Value Estimate Value Exemption Exemption Tax Purpose Full Value Estimate

PROPERTY TAXE	<u>S</u>		% Change From	Taxable Assessed Value or Units	Rates per \$1000	
Taxing Purpose		Total Tax Levy	Prior Year	Tunus Tabbesseu Vunue of China	or per Unit	Tax Amount
County Tax - 2017		54,596,538	2.2	77,200.00	12.854959	992.40
Town Tax - 2017		486,474	0.5	77,200.00	4.152014	320.54
Famersville Fire	TOTAL	18,920	-6.8	77,200.00	.922197	71.19
If 65 or over, and this is your primary residence, you may be						
eligible for a Sr. Citizen exemption. You must apply by 3/1.						
For more information	n, call your ass	essor at 716/492-0961				

Ff 380.00 Property description(s): 34 06 03

PENALTY SCHEDULE	Penalty/Interest	Amount	Total Due	
Due By: 01/31/2017	0.00	1,384.13	1,384.13	
02/28/2017	13.84	1,384.13	1,397.97	
03/31/2017	27.68	1,384.13	1,411.81	

TOTAL TAXES DUE

\$1,384.13

Apply For Third Party Notification By: 12/15/2017

CHECK BOX [] AND RETURN ENTIRE BILL FOR RECEIPT

Bill No. 000600 2017 TOWN & COUNTY TAXES 044200 23.001-1-3.6 RECEIVER'S STUB Freedom Town of: Pay By: 01/31/2017 **Bank Code** 0.00 1.384.13 1.384.13 School: Yorkshire/pioneer 02/28/2017 13.84 1,384.13 1,397.97 Property Address: 1491 Cross Rd TOTAL TAXES DUE 1,384.13 03/31/2017 27.68 1,411.81 \$1,384.13

Hudson George 40 Prospect St Arcade, NY 14009



* For Fiscal Year 01/01/2017 to 12/31/2017

* Warrant Date 01/01/2017

Bill No. Sequence No.

000601

Page No.

615 1 of 1

MAKE CHECKS PAYABLE TO:

Freedom Tax Collector 1188 Eagle Street POB 89 Sandusky, NY 14133

716-492-0961 ext 1

Hudson George 40 Prospect Street

TO PAY IN PERSON

1188 Eagle St Mon 9:00AM-1PM Wed noon-3PM (Jan only) Thurs 12-3PM (Jan only) & 6-8 Fri 9:00AM-1PM

Sat 9:00AM - Noon

SWIS S/B/L ADDRESS & LEGAL DESCRIPTION & CK DIGIT

23.002-2-13.5 044200 Address: 260 Rte 98 Town of: Freedom

Yorkshire/pioneer School: NYS Tax & Finance School District Code:

210 - 1 Family Res Roll Sect. 1

Parcel Dimensions: 89.10 X 229.20

78,800

100.00

78,800

Account No.

Bank Code

Estimated State Aid:

CNTY 21,300,484

TOWN 92,000

PROPERTY TAXPAYER'S BILL OF RIGHTS

Arcade, NY 14009

The Total Assessed Value of this property is:

The Uniform Percentage of Value used to establish assessments in your municipality was: The assessor estimates the Full Market Value of this property as of July 1, 2015 was:

If you feel your assessment is too high, you have the right to seek a reduction in the future. For further information, please talk to your assessor or go to www.cattco.org/real_property. Please note that the period for filing complaints

on the above assessment has passed.

Value Tax Purpose Full Value Estimate Value Exemption Exemption Tax Purpose Full Value Estimate

PROPERTY TAXES		% Change From	Taxable Assessed Value or Units	Rates per \$1000	
Taxing Purpose	Total Tax Levy	Prior Year		or per Unit	Tax Amount
County Tax - 2017	54,596,538	2.2	78,800.00	12.854959	1,012.97
Town Tax - 2017	486,474	0.5	78,800.00	4.152014	327.18
Famersville Fire TOTAL	18,920	-6.8	78,800.00	.922197	72.67
If 65 or over, and this is your primary residence, you may be					
eligible for a Sr. Citizen exemption	. You must apply by 3/1.				
For more information, call your ass	essor at 716/492-0961				

Property description(s): 17 06 03

PENALTY SCHEDULE	renaity/interest	Amount	Total Due
Due By: 01/31/2017	0.00	1,412.82	1,412.82
02/28/2017	14.13	1,412.82	1,426.95
03/31/2017	28.26	1,412.82	1,441.08

TOTAL TAXES DUE

\$1,412.82

Apply For Third Party Notification By: 12/15/2017

CHECK BOX [] AND RETURN ENTIRE BILL FOR RECEIPT

Bill No. 000601 2017 TOWN & COUNTY TAXES 044200 23.002-2-13.5 RECEIVER'S STUB Town of: Freedom Pay By: 01/31/2017 Bank Code 0.00 1,412.82 1.412.82 School: Yorkshire/pioneer 02/28/2017 14.13 1,412.82 1,426.95 Property Address: 260 Rte 98 TOTAL TAXES DUE 03/31/2017 28.26 1,412.82 1,441.08 \$1,412.82

Hudson George 40 Prospect Street Arcade, NY 14009



* For Fiscal Year 01/01/2017 to 12/31/2017

* Warrant Date 01/01/2017

Bill No. Sequence No.

000602 616

Page No. 1 of 1

MAKE CHECKS PAYABLE TO:

Freedom Tax Collector 1188 Eagle Street POB 89 Sandusky, NY 14133

716-492-0961 ext 1

TO PAY IN PERSON

1188 Eagle St Mon 9:00AM-1PM Wed noon-3PM (Jan only) Thurs 12-3PM (Jan only) & 6-8

Fri 9:00AM-1PM Sat 9:00AM - Noon

HUDSON GEORGE J 40 PROSPECT STREET ARCADE, NY 14009

SWIS S/B/L ADDRESS & LEGAL DESCRIPTION & CK DIGIT

14.003-1-27.7 044200 Address: 1418 Cross Rd Town of: Freedom

School: Yorkshire/pioneer

NYS Tax & Finance School District Code:

116,400

210 - 1 Family Res Roll Sect. 1 Parcel Acreage: 4.70

Account No.

Bank Code

Estimated State Aid:

CNTY 21,300,484

TOWN 92,000

PROPERTY TAXPAYER'S BILL OF RIGHTS

The Total Assessed Value of this property is:

The Uniform Percentage of Value used to establish assessments in your municipality was: 100.00 The assessor estimates the Full Market Value of this property as of July 1, 2015 was: 116,400

If you feel your assessment is too high, you have the right to seek a reduction in the future. For further information, please talk to your assessor or go to www.cattco.org/real_property. Please note that the period for filing complaints on the above assessment has passed.

For more information, call your assessor at 716/492-0961

Value Tax Purpose Full Value Estimate Value Exemption Exemption Tax Purpose Full Value Estimate

PROPERTY TAXES	<u>S</u>		% Change From	Taxable Assessed Value or Units	Rates per \$1000	
Taxing Purpose		Total Tax Levy	Prior Year		or per Unit	Tax Amount
County Tax - 2017		54,596,538	2.2	116,400.00	12.854959	1,496.32
Town Tax - 2017		486,474	0.5	116,400.00	4.152014	483.29
Famersville Fire	TOTAL	18,920	-6.8	116,400.00	.922197	107.34
If 65 or over, and this is your primary residence, you may be						
eligible for a Sr. Citizen exemption. You must apply by 3/1.						

Property description(s): 35 06 03

Ff 265.00

PENALTY SCHEDULE Penalty/Interest Amount **Total Due** Due By: 01/31/2017 2.086.95 2.086.95 0.0002/28/2017 20.87 2,086.95 2,107.82 03/31/2017 41.74 2,086.95 2,128.69

TOTAL TAXES DUE

\$2,086.95

Apply For Third Party Notification By: 12/15/2017

CHECK BOX [] AND RETURN ENTIRE BILL FOR RECEIPT

2017 TOWN & COUNTY TAXES RECEIVER'S STUB

Bill No.

000602

Freedom Town of: School:

Property Address:

Yorkshire/pioneer

1418 Cross Rd

Pay By: 01/31/2017 02/28/2017

03/31/2017

0.00 2.086.95 20.87 2,086.95

41.74

2.086.95 2,107.82

044200 14.003-1-27.7 **Bank Code**

TOTAL TAXES DUE 2,128.69 \$2,086.95

HUDSON GEORGE J 40 PROSPECT STREET ARCADE, NY 14009



2,086.95

* For Fiscal Year 01/01/2017 to 12/31/2017

* Warrant Date 01/01/2017

Bill No. Sequence No.

000603 617

Page No.

1 of 1

MAKE CHECKS PAYABLE TO:

Freedom Tax Collector 1188 Eagle Street POB 89 Sandusky, NY 14133

716-492-0961 ext 1

TO PAY IN PERSON

1188 Eagle St Mon 9:00AM-1PM Wed noon-3PM (Jan only) Thurs 12-3PM (Jan only) & 6-8 Fri 9:00AM-1PM

Sat 9:00AM - Noon

HUDSON GEORGE J. 40 PROSPECT St ARCADE, NY 14009

SWIS S/B/L ADDRESS & LEGAL DESCRIPTION & CK DIGIT

13.002-1-27.8 044200 Address: 1716 Cheney Rd Town of: Freedom

School: Yorkshire/pioneer

NYS Tax & Finance School District Code:

65,300

100.00

65,300

210 - 1 Family Res Roll Sect. 1

1.75

Parcel Acreage:

Account No.

Bank Code

Estimated State Aid:

CNTY 21,300,484

TOWN 92,000

PROPERTY TAXPAYER'S BILL OF RIGHTS

The Total Assessed Value of this property is:

The Uniform Percentage of Value used to establish assessments in your municipality was: The assessor estimates the Full Market Value of this property as of July 1, 2015 was:

If you feel your assessment is too high, you have the right to seek a reduction in the future. For further information, please talk to your assessor or go to www.cattco.org/real_property. Please note that the period for filing complaints on the above assessment has passed.

Value Tax Purpose Full Value Estimate Value Exemption Exemption Tax Purpose Full Value Estimate

PROPERTY TAXE	E <u>S</u>		% Change From	Taxable Assessed Value or Units	Rates per \$1000	
Taxing Purpose		Total Tax Levy	Prior Year	Tunuse Tablessed Value of Chills	or per Unit	Tax Amount
County Tax - 2017		54,596,538	2.2	65,300.00	12.854959	839.43
Town Tax - 2017		486,474	0.5	65,300.00	4.152014	271.13
Arcade Fire	TOTAL	45,669	-13.8	65,300.00	.542396	35.42
If 65 or over, and this is your primary residence, you may be						
eligible for a Sr. Citizen exemption. You must apply by 3/1.						
For more informatio	For more information, call your assessor at 716/492-0961					

Property description(s): 14 06 04

PENALTY SCHEDULE	Penaity/Interest	<u>Amount</u>	<u> 1 otai Due</u>
Due By: 01/31/2017	0.00	1,145.98	1,145.98
02/28/2017	11.46	1,145.98	1,157.44
03/31/2017	22.92	1,145.98	1,168.90

TOTAL TAXES DUE

\$1,145.98

Apply For Third Party Notification By: 12/15/2017

CHECK BOX [] AND RETURN ENTIRE BILL FOR RECEIPT

Bill No. 000603 2017 TOWN & COUNTY TAXES 044200 13.002-1-27.8 RECEIVER'S STUB Freedom Town of: Pay By: 01/31/2017 **Bank Code** 0.00 1.145.98 1.145.98 School: Yorkshire/pioneer 02/28/2017 11.46 1,145.98 1,157.44 Property Address: TOTAL TAXES DUE 1716 Cheney Rd 1,145.98 1,168.90 03/31/2017 22.92 \$1,145.98

HUDSON GEORGE J. 40 PROSPECT St ARCADE, NY 14009



* For Fiscal Year 01/01/2017 to 12/31/2017

* Warrant Date 01/01/2017

Bill No. Sequence No. Page No.

000604 618

1 of 1

MAKE CHECKS PAYABLE TO:

Freedom Tax Collector 1188 Eagle Street POB 89 Sandusky, NY 14133

716-492-0961 ext 1

TO PAY IN PERSON

Sat 9:00AM - Noon

1188 Eagle St Mon 9:00AM-1PM Wed noon-3PM (Jan only) Thurs 12-3PM (Jan only) & 6-8 Fri 9:00AM-1PM

Hudzinski Mark

PO Box 371 Yorkshire, NY 14173

SWIS S/B/L ADDRESS & LEGAL DESCRIPTION & CK DIGIT

23.002-1-3.4 044200 Address: 10450 Osmun Rd Town of: Freedom

School: Yorkshire/pioneer

NYS Tax & Finance School District Code:

36,000

270 - Mfg housing Roll Sect. 1 Parcel Acreage: 2.35

Account No.

Bank Code

Estimated State Aid:

CNTY 21,300,484

TOWN 92,000

PROPERTY TAXPAYER'S BILL OF RIGHTS

The Total Assessed Value of this property is:

For more information, call your assessor at 716/492-0961

The Uniform Percentage of Value used to establish assessments in your municipality was: 100.00 The assessor estimates the Full Market Value of this property as of July 1, 2015 was: 36,000

If you feel your assessment is too high, you have the right to seek a reduction in the future. For further information, please talk to your assessor or go to www.cattco.org/real_property. Please note that the period for filing complaints on the above assessment has passed.

Value Tax Purpose Full Value Estimate Value Exemption Exemption Tax Purpose Full Value Estimate

PROPERTY TAXES <u>Taxing Purpose</u>	Total Tax Levy	% Change From <u>Prior Year</u>	Taxable Assessed Value or Units	Rates per \$1000 or per Unit	Tax Amount
County Tax - 2017	54,596,538	2.2	36,000.00	12.854959	462.78
Town Tax - 2017	486,474	0.5	36,000.00	4.152014	149.47
School Relevy					96.81
Famersville Fire TOTAI	18,920	-6.8	36,000.00	.922197	33.20
If 65 or over, and this is your primary residence, you may be					
eligible for a Sr. Citizen exemp	tion. You must apply by 3/1.				

Property description(s): 10 06 03

Penalty/Interest	Amount	<u> 1 otal Due</u>
0.00	742.26	742.26
7.42	742.26	749.68
14.85	742.26	757.11
	0.00 7.42	7.42 742.26

TOTAL TAXES DUE

\$742.26

Apply For Third Party Notification By: 12/15/2017

CHECK BOX [] AND RETURN ENTIRE BILL FOR RECEIPT

Bill No. 000604 2017 TOWN & COUNTY TAXES 044200 23.002-1-3.4 RECEIVER'S STUB Town of: Freedom Pay By: 01/31/2017 **Bank Code** 0.00 742.26 742.26 School: Yorkshire/pioneer 02/28/2017 7.42 742.26 749.68 Property Address: 10450 Osmun Rd TOTAL TAXES DUE 03/31/2017 14.85 742.26 757.11 \$742.26

Hudzinski Mark PO Box 371 Yorkshire, NY 14173



* For Fiscal Year 01/01/2017 to 12/31/2017

* Warrant Date 01/01/2017

Bill No. Sequence No.

000605 619

Page No.

1 of 1

MAKE CHECKS PAYABLE TO:

Freedom Tax Collector 1188 Eagle Street POB 89

Sandusky, NY 14133

716-492-0961 ext 1

TO PAY IN PERSON 1188 Eagle St Mon 9:00AM-1PM

Thurs 12-3PM (Jan only) & 6-8

Wed noon-3PM (Jan only)

Fri 9:00AM-1PM

Sat 9:00AM - Noon

044200 14.001-2-12.7

Address: Hughes Rd Town of: Freedom

School: Yorkshire/pioneer

NYS Tax & Finance School District Code:

314 - Rural vac<10 Roll Sect. 1 Parcel Acreage: 5.75

SWIS S/B/L ADDRESS & LEGAL DESCRIPTION & CK DIGIT

Account No.

Bank Code

CNTY 21,300,484 **Estimated State Aid:**

16,100

100.00

16,100

TOWN 92,000

Hughes Gerald Hughes Joan 951 Hughes Rd Arcade, NY 14009

PROPERTY TAXPAYER'S BILL OF RIGHTS

The Total Assessed Value of this property is:

For more information, call your assessor at 716/492-0961

The Uniform Percentage of Value used to establish assessments in your municipality was: The assessor estimates the Full Market Value of this property as of July 1, 2015 was:

If you feel your assessment is too high, you have the right to seek a reduction in the future. For further information, please talk to your assessor or go to www.cattco.org/real_property. Please note that the period for filing complaints on the above assessment has passed.

Value Tax Purpose Full Value Estimate Value Exemption Exemption Tax Purpose Full Value Estimate

PROPERTY TAX Taxing Purpose	<u>ES</u>	Total Tax Levy	% Change From Prior Year	Taxable Assessed Value or Units	Rates per \$1000 or per Unit	Tax Amount
Taxing Turposc		Total Tax Levy	THOI ICAL		or per cint	Tax Amount
County Tax - 2017		54,596,538	2.2	16,100.00	12.854959	206.96
Town Tax - 2017		486,474	0.5	16,100.00	4.152014	66.85
Arcade Fire	TOTAL	45,669	-13.8	16,100.00	.542396	8.73
If 65 or over, and the	his is your prima	ry residence, you may be				
eligible for a Sr. Ci	tizen exemption	You must apply by 3/1.				

PENALTY SCHEDULE	Penalty/Interest	Amount	Total Due	
Due By: 01/31/2017	0.00	282.54	282.54	
02/28/2017	2.83	282.54	285.37	
03/31/2017	5.65	282.54	288.19	

TOTAL TAXES DUE

\$282.54

Freedom

Hughes Rd

Yorkshire/pioneer

CHECK BOX [] AND RETURN ENTIRE BILL FOR RECEIPT

2017 TOWN & COUNTY TAXES RECEIVER'S STUB

Pay By: 01/31/2017 0.00 02/28/2017

03/31/2017

282.54 2.83 282.54 282.54 5.65

Apply For Third Party Notification By: 12/15/2017

282.54

285.37

288.19

000605 044200 14.001-2-12.7

Bank Code

Bill No.

TOTAL TAXES DUE

\$282.54

Hughes Gerald Hughes Joan 951 Hughes Rd Arcade, NY 14009

Town of:

School:

Property Address:



* For Fiscal Year 01/01/2017 to 12/31/2017

* Warrant Date 01/01/2017

Bill No. Sequence No.

000606

Page No.

620 1 of 1

MAKE CHECKS PAYABLE TO:

Freedom Tax Collector 1188 Eagle Street POB 89 Sandusky, NY 14133

716-492-0961 ext 1

TO PAY IN PERSON

1188 Eagle St Mon 9:00AM-1PM Wed noon-3PM (Jan only) Thurs 12-3PM (Jan only) & 6-8

Fri 9:00AM-1PM Sat 9:00AM - Noon

Hughes Gerald D Hughes Joan A 951 Hughes Rd Arcade, NY 14009 SWIS S/B/L ADDRESS & LEGAL DESCRIPTION & CK DIGIT

14.001-2-12.1 044200 Address: 951 Hughes Rd Town of: Freedom

School: Yorkshire/pioneer

NYS Tax & Finance School District Code:

146,200

100.00

146,200

113 - Cattle farm Roll Sect. 1

32.80

Parcel Acreage: Account No. 0284

Bank Code

Estimated State Aid:

CNTY 21,300,484

TOWN 92,000

PROPERTY TAXPAYER'S BILL OF RIGHTS

The Total Assessed Value of this property is:

The Uniform Percentage of Value used to establish assessments in your municipality was: The assessor estimates the Full Market Value of this property as of July 1, 2015 was:

If you feel your assessment is too high, you have the right to seek a reduction in the future. For further information, please talk to your assessor or go to www.cattco.org/real_property. Please note that the period for filing complaints on the above assessment has passed.

Value Tax Purpose Full Value Estimate Value Exemption Exemption Tax Purpose Full Value Estimate

PROPERTY TAXE Taxing Purpose	<u>ES</u>	Total Tax Levy	% Change From <u>Prior Year</u>	Taxable Assessed Value or Units	Rates per \$1000 or per Unit	Tax Amount
County Tax - 2017		54,596,538	2.2	146,200.00	12.854959	1,879.40
Town Tax - 2017		486,474	0.5	146,200.00	4.152014	607.02
Arcade Fire	TOTAL	45,669	-13.8	146,200.00	.542396	79.30
If 65 or over, and this is your primary residence, you may be						
eligible for a Sr. Citizen exemption. You must apply by 3/1.						
For more information, call your assessor at 716/492-0961						

Property description(s): 30 06 03

Penaity/Interest	<u>Amount</u>	<u> 1 otai Due</u>
0.00	2,565.72	2,565.72
25.66	2,565.72	2,591.38
51.31	2,565.72	2,617.03
	0.00 25.66	0.00 2,565.72 25.66 2,565.72

TOTAL TAXES DUE

\$2,565.72

Apply For Third Party Notification By: 12/15/2017

CHECK BOX [] AND RETURN ENTIRE BILL FOR RECEIPT

Bill No. 000606 2017 TOWN & COUNTY TAXES 044200 14.001-2-12.1 RECEIVER'S STUB Town of: Freedom Pay By: 01/31/2017 **Bank Code** 0.00 2,565.72 2,565.72 School: Yorkshire/pioneer 02/28/2017 25.66 2,565.72 2,591.38 Property Address: 951 Hughes Rd TOTAL TAXES DUE 03/31/2017 51.31 2,565.72 2,617.03 \$2,565.72

Hughes Gerald D Hughes Joan A 951 Hughes Rd Arcade, NY 14009



* For Fiscal Year 01/01/2017 to 12/31/2017

* Warrant Date 01/01/2017

Bill No. Sequence No.

000607 621

Page No.

1 of 1

MAKE CHECKS PAYABLE TO:

Freedom Tax Collector 1188 Eagle Street POB 89 Sandusky, NY 14133

716-492-0961 ext 1

TO PAY IN PERSON

1188 Eagle St Mon 9:00AM-1PM Wed noon-3PM (Jan only) Thurs 12-3PM (Jan only) & 6-8

Fri 9:00AM-1PM Sat 9:00AM - Noon

Hughes Gerald D Hughes Joan A 951 Hughes Rd Arcade, NY 14009 SWIS S/B/L ADDRESS & LEGAL DESCRIPTION & CK DIGIT

044200 14.001-2-12.5 Address: Eagle St (Off) Town of: Freedom

School: Yorkshire/pioneer

NYS Tax & Finance School District Code:

100

100

100.00

314 - Rural vac<10 Roll Sect. 1 **Parcel Dimensions:** 33.00 X 330.00

Account No.

Bank Code

Estimated State Aid:

CNTY 21,300,484

TOWN 92,000

PROPERTY TAXPAYER'S BILL OF RIGHTS

The Total Assessed Value of this property is:

The Uniform Percentage of Value used to establish assessments in your municipality was:

The assessor estimates the Full Market Value of this property as of July 1, 2015 was:

If you feel your assessment is too high, you have the right to seek a reduction in the future. For further information, please talk to your assessor or go to www.cattco.org/real_property. Please note that the period for filing complaints on the above assessment has passed.

Value Tax Purpose Full Value Estimate Value Tax Purpose Full Value Estimate Exemption Exemption

PROPERTY TAXE	E <u>S</u>		% Change From	Taxable Assessed Value or Units	Rates per \$1000	
Taxing Purpose		Total Tax Levy	Prior Year	Tunuse Tablessed Value of Chills	or per Unit	Tax Amount
County Tax - 2017		54,596,538	2.2	100.00	12.854959	1.29
Town Tax - 2017		486,474	0.5	100.00	4.152014	0.42
Arcade Fire	TOTAL	45,669	-13.8	100.00	.542396	0.05
If 65 or over, and thi	is is your prima	ry residence, you may be				
eligible for a Sr. Citizen exemption. You must apply by 3/1.						
For more informatio	n, call your asso	essor at 716/492-0961				

Property description(s): 30 06 03

Penaity/Interest	<u>Amount</u>	<u> 1 otai Due</u>
0.00	1.76	1.76
0.02	1.76	1.78
0.04	1.76	1.80
	0.00 0.02	0.02 1.76

TOTAL TAXES DUE

\$1.76

Apply For Third Party Notification By: 12/15/2017

CHECK BOX [] AND RETURN ENTIRE BILL FOR RECEIPT

		201	.7 TOWN & (COUNTY TAX	ES		Bill No.	000607
Town of:	Freedom		RECEIVER'S	S STUB			044200	14.001-2-12.5
School:	Yorkshire/pioneer	Pay By: 0	1/31/2017	0.00	1.76	1.76	Bank Coo	le
Property Address:	Eagle St (Off)	0	2/28/2017	0.02	1.76	1.78	TOTAL	TAXES DUE
. ,	,	0	3/31/2017	0.04	1.76	1.80	- 3 - 1 - 1	\$1.76

Hughes Gerald D Hughes Joan A 951 Hughes Rd Arcade, NY 14009



* For Fiscal Year 01/01/2017 to 12/31/2017

* Warrant Date 01/01/2017

Bill No. Sequence No.

000608

622

Page No. 1 of 1

MAKE CHECKS PAYABLE TO:

Freedom Tax Collector 1188 Eagle Street POB 89 Sandusky, NY 14133

716-492-0961 ext 1

TO PAY IN PERSON

Sat 9:00AM - Noon

1188 Eagle St Mon 9:00AM-1PM Wed noon-3PM (Jan only) Thurs 12-3PM (Jan only) & 6-8 Fri 9:00AM-1PM

Hughes James E

11553 Brown Schoolhouse Rd

Freedom, NY 14065

SWIS S/B/L ADDRESS & LEGAL DESCRIPTION & CK DIGIT

13.002-1-13 044200

Address: 11553 Brown School House Rd

Town of: Freedom

School: Yorkshire/pioneer

NYS Tax & Finance School District Code:

210 - 1 Family Res Roll Sect. 1

1.65

Parcel Acreage:

Account No.

Bank Code

CNTY 21,300,484 **Estimated State Aid:** 82,500

100.00

TOWN 92,000

PROPERTY TAXPAYER'S BILL OF RIGHTS

The Total Assessed Value of this property is:

The Uniform Percentage of Value used to establish assessments in your municipality was: The assessor estimates the Full Market Value of this property as of July 1, 2015 was:

82,500 If you feel your assessment is too high, you have the right to seek a reduction in the future. For further information, please talk to your assessor or go to www.cattco.org/real_property. Please note that the period for filing complaints

on the above assessment has passed.

Exemption	Value <u>Tax Purpose</u>	Full Value Estimate	<u>Exemption</u>	Value	Tax Purpose	Full Value Estimate
Aged C/t	41,250 COUNTY	41,250	Aged C/t	41,250) TOWN	41,250

PROPERTY TAXE Taxing Purpose	<u>S</u>	Total Tax Levy	% Change From <u>Prior Year</u>	Taxable Assessed Value or Units	Rates per \$1000 or per Unit	Tax Amount
County Tax - 2017		54,596,538	2.2	41,250.00	12.854959	530.27
Town Tax - 2017		486,474	0.5	41,250.00	4.152014	171.27
Arcade Fire	TOTAL	45,669	-13.8	82,500.00	.542396	44.75
If 65 or over, and thi	s is your prima	ry residence, you may be				
eligible for a Sr. Citizen exemption. You must apply by 3/1.						
For more information	n, call your asso	essor at 716/492-0961				

Property description(s): 14 06 04

PENALTY SCHEDULE	Penaity/Interest	Amount	Total Due	TO
Due By: 01/31/2017	0.00	746.29	746.29	TO
02/28/2017	7.46	746.29	753.75	
03/31/2017	14.93	746.29	761.22	

DTAL TAXES DUE

\$746.29

Apply For Third Party Notification By: 12/15/2017

CHECK BOX [] AND RETURN ENTIRE BILL FOR RECEIPT

Bill No. 000608 2017 TOWN & COUNTY TAXES 044200 13.002-1-13 RECEIVER'S STUB Town of: Freedom Pay By: 01/31/2017 **Bank Code** 0.00 746.29 746.29 School: Yorkshire/pioneer 02/28/2017 7.46 746.29 753.75 Property Address: 11553 Brown School House Rd TOTAL TAXES DUE 03/31/2017 14.93 746.29 761.22 \$746.29

Hughes James E 11553 Brown Schoolhouse Rd Freedom, NY 14065



* For Fiscal Year 01/01/2017 to 12/31/2017

* Warrant Date 01/01/2017

Bill No. Sequence No.

000609 623 1 of 1

Page No.

MAKE CHECKS PAYABLE TO:

Freedom Tax Collector 1188 Eagle Street POB 89 Sandusky, NY 14133

716-492-0961 ext 1

TO PAY IN PERSON

1188 Eagle St Mon 9:00AM-1PM Wed noon-3PM (Jan only) Thurs 12-3PM (Jan only) & 6-8

Fri 9:00AM-1PM Sat 9:00AM - Noon

Hughes Judy 11757 Bixby Hill Rd Arcade, NY 14009

SWIS S/B/L ADDRESS & LEGAL DESCRIPTION & CK DIGIT

5.004-1-6.2 044200

Address: 11757 Bixby Hill Rd

Town of: Freedom

School: Yorkshire/pioneer

NYS Tax & Finance School District Code:

74,200

100.00

74,200

210 - 1 Family Res Roll Sect. 1

Parcel Acreage: 1.10 1149 Account No. **Bank Code** 017

Estimated State Aid:

CNTY 21,300,484

TOWN 92,000

PROPERTY TAXPAYER'S BILL OF RIGHTS

The Total Assessed Value of this property is:

The Uniform Percentage of Value used to establish assessments in your municipality was:

The assessor estimates the Full Market Value of this property as of July 1, 2015 was:

If you feel your assessment is too high, you have the right to seek a reduction in the future. For further information, please talk to your assessor or go to www.cattco.org/real_property. Please note that the period for filing complaints

on the above assessment has passed.

Exemption	<u>Value</u> <u>Tax Purpose</u>	Full Value Estimate	<u>Exemption</u>	Value Tax Purpose	Full Value Estimate
Aged C/t/s	37,100 COUNTY	37,100	Aged C/t/s	37,100 TOWN	37,100

PROPERTY TAXI	ES		% Change From	Taxable Assessed Value or Units	Rates per \$1000	
Taxing Purpose		Total Tax Levy	Prior Year	Tunuse Tablessed Value of Chills	or per Unit	Tax Amount
County Tax - 2017		54,596,538	2.2	37,100.00	12.854959	476.92
Town Tax - 2017		486,474	0.5	37,100.00	4.152014	154.04
Arcade Fire	TOTAL	45,669	-13.8	74,200.00	.542396	40.25
If 65 or over, and this is your primary residence, you may be						
eligible for a Sr. Citizen exemption. You must apply by 3/1.						
For more information	on, call your asso	essor at 716/492-0961				

Property description(s): 32 06 04

PENALTY SCHEDULE	renaity/interest	Amount	<u> 1 otai Due</u>
Due By: 01/31/2017	0.00	671.21	671.21
02/28/2017	6.71	671.21	677.92
03/31/2017	13.42	671.21	684.63

TOTAL TAXES DUE

\$671.21

Apply For Third Party Notification By: 12/15/2017

CHECK BOX [] AND RETURN ENTIRE BILL FOR RECEIPT

Bill No. 000609 2017 TOWN & COUNTY TAXES 044200 5.004-1-6.2 RECEIVER'S STUB Town of: Freedom Pay By: 01/31/2017 Bank Code 017 0.00 671.21 671.21 School: Yorkshire/pioneer 02/28/2017 6.71 671.21 677.92 Property Address: 11757 Bixby Hill Rd TOTAL TAXES DUE 671.21 684.63 03/31/2017 13.42 \$671.21

Hughes Judy 11757 Bixby Hill Rd Arcade, NY 14009



* For Fiscal Year 01/01/2017 to 12/31/2017

* Warrant Date 01/01/2017

Bill No. Sequence No.

000610 624 1 of 1

Page No.

MAKE CHECKS PAYABLE TO:

Freedom Tax Collector 1188 Eagle Street POB 89 Sandusky, NY 14133

716-492-0961 ext 1

TO PAY IN PERSON

1188 Eagle St Mon 9:00AM-1PM Wed noon-3PM (Jan only) Thurs 12-3PM (Jan only) & 6-8

Fri 9:00AM-1PM Sat 9:00AM - Noon

Hummer Albert C Hummer Evelyn J 4750 N Bailey Ave Amherst, NY 14226

SWIS S/B/L ADDRESS & LEGAL DESCRIPTION & CK DIGIT

23.001-1-14.3 044200

Address: 10029 Sandbank Rd

Town of: Freedom

School: Yorkshire/pioneer

NYS Tax & Finance School District Code:

17,700

100.00

17,700

312 - Vac w/imprv 7.00 Roll Sect. 1

Parcel Acreage:

Account No.

Bank Code

Estimated State Aid:

CNTY 21,300,484

TOWN 92,000

PROPERTY TAXPAYER'S BILL OF RIGHTS

The Total Assessed Value of this property is:

The Uniform Percentage of Value used to establish assessments in your municipality was: The assessor estimates the Full Market Value of this property as of July 1, 2015 was:

If you feel your assessment is too high, you have the right to seek a reduction in the future. For further information, please talk to your assessor or go to www.cattco.org/real_property. Please note that the period for filing complaints on the above assessment has passed.

Value Tax Purpose Full Value Estimate Value Exemption Exemption Tax Purpose Full Value Estimate

PROPERTY TAXES	<u>S</u>	T-4-1 T I	% Change From	Taxable Assessed Value or Units	Rates per \$1000	T 4
Taxing Purpose		Total Tax Levy	Prior Year		<u>or per Unit</u>	Tax Amount
County Tax - 2017		54,596,538	2.2	17,700.00	12.854959	227.53
Town Tax - 2017		486,474	0.5	17,700.00	4.152014	73.49
Famersville Fire	TOTAL	18,920	-6.8	17,700.00	.922197	16.32
If 65 or over, and this	is your prima	ry residence, you may be				
eligible for a Sr. Citizen exemption. You must apply by 3/1.						
For more information	, call your asso	essor at 716/492-0961				

Property description(s): 33 06 03

PENALTY SCHEDULE	Penalty/Interest	Amount	Total Due
Due By: 01/31/2017	0.00	317.34	317.34
02/28/2017	3.17	317.34	320.51
03/31/2017	6.35	317.34	323.69

TOTAL TAXES DUE

\$317.34

Apply For Third Party Notification By: 12/15/2017

CHECK BOX [] AND RETURN ENTIRE BILL FOR RECEIPT

Bill No. 000610 2017 TOWN & COUNTY TAXES 044200 23.001-1-14.3 RECEIVER'S STUB Town of: Freedom Pay By: 01/31/2017 **Bank Code** 0.00 317.34 317.34 School: Yorkshire/pioneer 02/28/2017 3.17 317.34 320.51 Property Address: 10029 Sandbank Rd TOTAL TAXES DUE 03/31/2017 317.34 323.69 6.35 \$317.34

Hummer Albert C Hummer Evelyn J 4750 N Bailey Ave Amherst, NY 14226



* For Fiscal Year 01/01/2017 to 12/31/2017

* Warrant Date 01/01/2017

Bill No. Sequence No.

000611 625

Page No. 1 of 1

SWIS S/B/L ADDRESS & LEGAL DESCRIPTION & CK DIGIT TO PAY IN PERSON

MAKE CHECKS PAYABLE TO:

Freedom Tax Collector 1188 Eagle Street POB 89 Sandusky, NY 14133

716-492-0961 ext 1

1188 Eagle St Mon 9:00AM-1PM Wed noon-3PM (Jan only) Thurs 12-3PM (Jan only) & 6-8

Fri 9:00AM-1PM Sat 9:00AM - Noon

Hummer Albert C Hummer Evelyn J

23.001-1-14.4 044200

Address: 10029 Sandbank Rd

Town of: Freedom

School: Yorkshire/pioneer

NYS Tax & Finance School District Code:

146,000

100.00

146,000

240 - Rural res Roll Sect. 1 17.40

Parcel Acreage: Account No. 1114

Estimated State Aid:

Bank Code

CNTY 21,300,484

TOWN 92,000

4750 N Bailey Ave Amherst, NY 14226

PROPERTY TAXPAYER'S BILL OF RIGHTS

The Total Assessed Value of this property is:

The Uniform Percentage of Value used to establish assessments in your municipality was:

The assessor estimates the Full Market Value of this property as of July 1, 2015 was:

If you feel your assessment is too high, you have the right to seek a reduction in the future. For further information, please talk to your assessor or go to www.cattco.org/real_property. Please note that the period for filing complaints on the above assessment has passed.

Value Tax Purpose Full Value Estimate Value Exemption Exemption Tax Purpose Full Value Estimate

PROPERTY TAXES Taxing Purpose	<u>S</u>	Total Tax Levy	% Change From Prior Year	Taxable Assessed Value or Units	Rates per \$1000 or per Unit	Tax Amount
						
County Tax - 2017		54,596,538	2.2	146,000.00	12.854959	1,876.82
Town Tax - 2017		486,474	0.5	146,000.00	4.152014	606.19
Famersville Fire	TOTAL	18,920	-6.8	146,000.00	.922197	134.64
If 65 or over, and this	is your prim	ary residence, you may be				
eligible for a Sr. Citizen exemption. You must apply by 3/1.						
For more information,	, call your ass	sessor at 716/492-0961				

Property description(s): 33 06 03

PENALTY SCHEDULE	renaity/interest	Amount	10tai Due
Due By: 01/31/2017	0.00	2,617.65	2,617.65
02/28/2017	26.18	2,617.65	2,643.83
03/31/2017	52.35	2,617.65	2,670.00

TOTAL TAXES DUE

\$2,617.65

Apply For Third Party Notification By: 12/15/2017

CHECK BOX [] AND RETURN ENTIRE BILL FOR RECEIPT

Bill No. 000611 2017 TOWN & COUNTY TAXES 044200 23.001-1-14.4 RECEIVER'S STUB Town of: Freedom Pay By: 01/31/2017 **Bank Code** 0.00 2,617.65 2,617.65 School: Yorkshire/pioneer 02/28/2017 26.18 2,617.65 2,643.83 Property Address: 10029 Sandbank Rd TOTAL TAXES DUE 03/31/2017 52.35 2,617.65 2,670.00 \$2,617.65

Hummer Albert C Hummer Evelyn J 4750 N Bailey Ave Amherst, NY 14226



* For Fiscal Year 01/01/2017 to 12/31/2017

* Warrant Date 01/01/2017

Bill No. Sequence No.

000612 626

Page No. 1 of 1

MAKE CHECKS PAYABLE TO:

Freedom Tax Collector 1188 Eagle Street POB 89 Sandusky, NY 14133

716-492-0961 ext 1

TO PAY IN PERSON

Sat 9:00AM - Noon

1188 Eagle St Mon 9:00AM-1PM Wed noon-3PM (Jan only) Thurs 12-3PM (Jan only) & 6-8 Fri 9:00AM-1PM

Hunt Richard D Powers Mary 11046 Sandbank Rd Freedom, NY 14065

SWIS S/B/L ADDRESS & LEGAL DESCRIPTION & CK DIGIT

14.003-1-5.6 044200

Address: 11046 Sandbank Rd

Town of: Freedom

School: Yorkshire/pioneer

NYS Tax & Finance School District Code:

104,600

100.00

104,600

210 - 1 Family Res Roll Sect. 1

Parcel Acreage: 4.90 Account No. 1086 **Bank Code** 029

Estimated State Aid:

CNTY 21,300,484

TOWN 92,000

PROPERTY TAXPAYER'S BILL OF RIGHTS

The Total Assessed Value of this property is:

For more information, call your assessor at 716/492-0961

The Uniform Percentage of Value used to establish assessments in your municipality was: The assessor estimates the Full Market Value of this property as of July 1, 2015 was:

If you feel your assessment is too high, you have the right to seek a reduction in the future. For further information, please talk to your assessor or go to www.cattco.org/real_property. Please note that the period for filing complaints on the above assessment has passed.

Value Tax Purpose Full Value Estimate Exemption Exemption

Value Tax Purpose Full Value Estimate

PROPERTY TAXE Taxing Purpose	<u> </u>	Total Tax Levy	% Change From <u>Prior Year</u>	Taxable Assessed Value or Units	Rates per \$1000 or per Unit	Tax Amount	
County Tax - 2017		54,596,538	2.2	104,600.00	12.854959	1,344.63	
Town Tax - 2017		486,474	0.5	104,600.00	4.152014	434.30	
Famersville Fire	TOTAL	18,920	-6.8	104,600.00	.922197	96.46	
If 65 or over, and this is your primary residence, you may be							
eligible for a Sr. Citi	zen exemption	. You must apply by 3/1.					

Property description(s): 36/37 06 03

PENALTY SCHEDULE	renaity/interest	Amount	Total Due
Due By: 01/31/2017	0.00	1,875.39	1,875.39
02/28/2017	18.75	1,875.39	1,894.14
03/31/2017	37.51	1,875.39	1,912.90

TOTAL TAXES DUE

\$1,875.39

Apply For Third Party Notification By: 12/15/2017

CHECK BOX [] AND RETURN ENTIRE BILL FOR RECEIPT

Bill No. 000612 2017 TOWN & COUNTY TAXES 044200 14.003-1-5.6 RECEIVER'S STUB Town of: Freedom Pay By: 01/31/2017 Bank Code 029 0.00 1.875.39 1.875.39 School: Yorkshire/pioneer 02/28/2017 18.75 1,875.39 1,894.14 Property Address: TOTAL TAXES DUE 11046 Sandbank Rd 03/31/2017 37.51 1,875.39 1,912.90 \$1,875.39

Hunt Richard D Powers Mary 11046 Sandbank Rd Freedom, NY 14065



* For Fiscal Year 01/01/2017 to 12/31/2017

* Warrant Date 01/01/2017

Bill No. Sequence No.

000613 627

Page No. 1 of 1

MAKE CHECKS PAYABLE TO:

Freedom Tax Collector 1188 Eagle Street POB 89 Sandusky, NY 14133

716-492-0961 ext 1

TO PAY IN PERSON

1188 Eagle St Mon 9:00AM-1PM Wed noon-3PM (Jan only) Thurs 12-3PM (Jan only) & 6-8

Fri 9:00AM-1PM Sat 9:00AM - Noon

Huntz Joseph M Huntz Audrey L

11714 Brown School House

Freedom, NY 14065

SWIS S/B/L ADDRESS & LEGAL DESCRIPTION & CK DIGIT

5.004-1-22.1 044200

Address: 11714 Brown School House Rd

Town of: Freedom

School: Yorkshire/pioneer

NYS Tax & Finance School District Code:

118,200

100.00

118,200

240 - Rural res Roll Sect. 1

10.60

Parcel Acreage:

Account No. 0287

Bank Code

Estimated State Aid:

CNTY 21,300,484

TOWN 92,000

PROPERTY TAXPAYER'S BILL OF RIGHTS

The Total Assessed Value of this property is:

The Uniform Percentage of Value used to establish assessments in your municipality was: The assessor estimates the Full Market Value of this property as of July 1, 2015 was:

If you feel your assessment is too high, you have the right to seek a reduction in the future. For further information, please talk to your assessor or go to www.cattco.org/real_property. Please note that the period for filing complaints

on the above assessment has passed.

For more information, call your assessor at 716/492-0961

Value Tax Purpose Full Value Estimate Value Exemption Exemption Tax Purpose Full Value Estimate

PROPERTY TAXI	E <u>S</u>		% Change From	Taxable Assessed Value or Units	Rates per \$1000	
Taxing Purpose		Total Tax Levy	Prior Year	Tunusci i zisesseu Vuitue or einius	or per Unit	Tax Amount
County Tax - 2017		54,596,538	2.2	118,200.00	12.854959	1,519.46
Town Tax - 2017		486,474	0.5	118,200.00	4.152014	490.77
Arcade Fire	TOTAL	45,669	-13.8	118,200.00	.542396	64.11
If 65 or over, and this is your primary residence, you may be						
eligible for a Sr. Citizen exemption. You must apply by 3/1.						

Property description(s): 07/15 06 04

Penalty/Interest	Amount	Total Due
0.00	2,074.34	2,074.34
20.74	2,074.34	2,095.08
41.49	2,074.34	2,115.83
	0.00 20.74	0.00 2,074.34 20.74 2,074.34

TOTAL TAXES DUE

\$2,074.34

Apply For Third Party Notification By: 12/15/2017

CHECK BOX [] AND RETURN ENTIRE BILL FOR RECEIPT

Bill No. 000613 2017 TOWN & COUNTY TAXES 044200 5.004-1-22.1 RECEIVER'S STUB Town of: Freedom Pay By: 01/31/2017 **Bank Code** 0.00 2.074.34 2,074.34 School: Yorkshire/pioneer 02/28/2017 20.74 2,074.34 2,095.08 Property Address: 11714 Brown School House Rd TOTAL TAXES DUE 03/31/2017 41.49 2,074.34 2,115.83 \$2,074.34

Huntz Joseph M Huntz Audrey L 11714 Brown School House Freedom, NY 14065



* For Fiscal Year 01/01/2017 to 12/31/2017

* Warrant Date 01/01/2017

Bill No. Sequence No.

000614 628

Page No.

1 of 1

MAKE CHECKS PAYABLE TO:

Freedom Tax Collector 1188 Eagle Street POB 89 Sandusky, NY 14133

716-492-0961 ext 1

TO PAY IN PERSON

1188 Eagle St Mon 9:00AM-1PM Wed noon-3PM (Jan only)

Thurs 12-3PM (Jan only) & 6-8

Fri 9:00AM-1PM Sat 9:00AM - Noon

Huntz Michael Huntz Jeanette

11672 Brown School House Rd

Freedom, NY 14065

SWIS S/B/L ADDRESS & LEGAL DESCRIPTION & CK DIGIT

5.004-1-22.2 044200

Address: 11672 Brown School House Rd

Town of: Freedom

School: Yorkshire/pioneer

NYS Tax & Finance School District Code:

240 - Rural res Roll Sect. 1

Parcel Acreage: 20.32

165,200

100.00

165,200

Account No. 1407 **Bank Code** 012

Estimated State Aid:

CNTY 21,300,484

TOWN 92,000

PROPERTY TAXPAYER'S BILL OF RIGHTS

The Total Assessed Value of this property is:

The Uniform Percentage of Value used to establish assessments in your municipality was: The assessor estimates the Full Market Value of this property as of July 1, 2015 was:

If you feel your assessment is too high, you have the right to seek a reduction in the future. For further information, please talk to your assessor or go to www.cattco.org/real_property. Please note that the period for filing complaints

on the above assessment has passed.

Exemption	Value	Tax Purpose	Full Value Estimate	Exemption	Value	Tax Purpose	Full Value Estimate
------------------	-------	-------------	---------------------	------------------	-------	-------------	---------------------

PROPERTY TAX	<u>ES</u>		% Change From	Taxable Assessed Value or Units	Rates per \$1000	
Taxing Purpose		Total Tax Levy	Prior Year		or per Unit	Tax Amount
County Tax - 2017		54,596,538	2.2	165,200.00	12.854959	2,123.64
Town Tax - 2017		486,474	0.5	165,200.00	4.152014	685.91
Arcade Fire	TOTAL	45,669	-13.8	165,200.00	.542396	89.60
If 65 or over, and this is your primary residence, you may be						
eligible for a Sr. Citizen exemption. You must apply by 3/1.						
For more information	on, call your asse	ssor at 716/492-0961				

Property description(s): 07 And 15 06 04

PENALTY SCHEDUL	E <u>Penalty/Interest</u>	<u>Amount</u>	Total Due
Due By: 01/31/2017	0.00	2,899.15	2,899.15
02/28/2017	28.99	2,899.15	2,928.14
03/31/2017	57.98	2,899.15	2,957.13

TOTAL TAXES DUE

\$2,899.15

Apply For Third Party Notification By: 12/15/2017

CHECK BOX [] AND RETURN ENTIRE BILL FOR RECEIPT

Bill No. 000614 2017 TOWN & COUNTY TAXES 044200 5.004-1-22.2 RECEIVER'S STUB Town of: Freedom Pay By: 01/31/2017 Bank Code 012 0.00 2.899.15 2.899.15 School: Yorkshire/pioneer 02/28/2017 28.99 2,899.15 2,928.14 Property Address: 11672 Brown School House Rd TOTAL TAXES DUE 57.98 2,899.15 2,957.13 03/31/2017 \$2,899.15

Huntz Michael Huntz Jeanette 11672 Brown School House Rd Freedom, NY 14065



* For Fiscal Year 01/01/2017 to 12/31/2017

* Warrant Date 01/01/2017

Bill No. Sequence No.

000615

629 1 of 1

Page No.

MAKE CHECKS PAYABLE TO:

Freedom Tax Collector 1188 Eagle Street POB 89 Sandusky, NY 14133

TO PAY IN PERSON

1188 Eagle St Mon 9:00AM-1PM Wed noon-3PM (Jan only) Thurs 12-3PM (Jan only) & 6-8 Fri 9:00AM-1PM

716-492-0961 ext 1

Sat 9:00AM - Noon Hurlburt Burdette R.

Hurlburt Russell B. Francis & Josephine Hoffman

2426 Rte. 39 Rd Arcade, NY 14009

SWIS S/B/L ADDRESS & LEGAL DESCRIPTION & CK DIGIT

6.004-1-2.1 044200 Address: 647 Bray Rd Town of: Freedom

School: Yorkshire/pioneer

NYS Tax & Finance School District Code:

156,300

112 - Dairy farm Roll Sect. 1 Parcel Acreage: 118.00

Account No. 0268

Bank Code

Estimated State Aid:

CNTY 21,300,484

TOWN 92,000

PROPERTY TAXPAYER'S BILL OF RIGHTS

The Total Assessed Value of this property is:

The Uniform Percentage of Value used to establish assessments in your municipality was: 100.00 The assessor estimates the Full Market Value of this property as of July 1, 2015 was: 156,300

If you feel your assessment is too high, you have the right to seek a reduction in the future. For further information, please talk to your assessor or go to www.cattco.org/real_property. Please note that the period for filing complaints

on the above assessment has passed.

For more information, call your assessor at 716/492-0961

Exemption	<u>Value</u> <u>Tax Purpose</u> <u>Full Value Estimate</u>	<u>Exemption</u>	Value	Tax Purpose	Full Value Estimate
Ag Dist	44.380 CO/TOWN/SCH 44.380				

PROPERTY TAXE	<u>ES</u>		% Change From	Taxable Assessed Value or Units	Rates per \$1000	
Taxing Purpose		Total Tax Levy	<u>Prior Year</u>		<u>or per Unit</u>	Tax Amount
County Tax - 2017		54,596,538	2.2	111,920.00	12.854959	1,438.73
Town Tax - 2017		486,474	0.5	111,920.00	4.152014	464.69
Arcade Fire	TOTAL	45,669	-13.8	156,300.00	.542396	84.78
If 65 or over, and this is your primary residence, you may be						
eligible for a Sr. Citizen exemption. You must apply by 3/1.						

MAY BE SUBJECT TO PAYMENT UNDER AG DIST LAW UNTIL 2020

Property description(s): 16/24 06 03

Penaity/Interest	<u>Amount</u>	<u> 1 otai Due</u>
0.00	1,988.20	1,988.20
19.88	1,988.20	2,008.08
39.76	1,988.20	2,027.96
	0.00 19.88	0.00 1,988.20 19.88 1,988.20

TOTAL TAXES DUE

\$1,988.20

Apply For Third Party Notification By: 12/15/2017

CHECK BOX [] AND RETURN ENTIRE BILL FOR RECEIPT

Bill No. 000615 2017 TOWN & COUNTY TAXES 044200 RECEIVER'S STUB 6.004-1-2.1 Town of: Freedom Pay By: 01/31/2017 **Bank Code** 0.00 1.988.20 1.988.20 School: Yorkshire/pioneer 02/28/2017 19.88 1,988.20 2,008.08 Property Address: TOTAL TAXES DUE 647 Bray Rd 03/31/2017 39.76 1,988.20 2,027.96 \$1,988.20

Hurlburt Burdette R. Hurlburt Russell B. Francis & Josephine Hoffman 2426 Rte. 39 Rd Arcade, NY 14009



* For Fiscal Year 01/01/2017 to 12/31/2017

* Warrant Date 01/01/2017

Bill No. Sequence No.

000616 630

Page No. 1 of 1

MAKE CHECKS PAYABLE TO:

Freedom Tax Collector 1188 Eagle Street POB 89 Sandusky, NY 14133

716-492-0961 ext 1

TO PAY IN PERSON

1188 Eagle St Mon 9:00AM-1PM Wed noon-3PM (Jan only) Thurs 12-3PM (Jan only) & 6-8

Fri 9:00AM-1PM Sat 9:00AM - Noon

Hurlburt Franklin E Hurlburt Helen PO Box 105 Freedom, NY 14065 SWIS S/B/L ADDRESS & LEGAL DESCRIPTION & CK DIGIT

14.002-2-2.3 044200 Address: 11370 Scotch Rd

Town of: Freedom

School: Yorkshire/pioneer

NYS Tax & Finance School District Code:

240 - Rural res Roll Sect. 1 Parcel Acreage: 25.00

Account No. 1023

Bank Code

CNTY 21,300,484 **Estimated State Aid:**

195,000

100.00

195,000

TOWN 92,000

PROPERTY TAXPAYER'S BILL OF RIGHTS

The Total Assessed Value of this property is:

The Uniform Percentage of Value used to establish assessments in your municipality was: The assessor estimates the Full Market Value of this property as of July 1, 2015 was:

If you feel your assessment is too high, you have the right to seek a reduction in the future. For further information, please talk to your assessor or go to www.cattco.org/real_property. Please note that the period for filing complaints

on the above assessment has passed.

For more information, call your assessor at 716/492-0961

Value Tax Purpose Full Value Estimate Value Exemption Exemption Tax Purpose Full Value Estimate 12,000 CO/TOWN/SCH Vetwar Cts 12,000

PROPERTY TAX Taxing Purpose	KES	Total Tax Levy	% Change From <u>Prior Year</u>	Taxable Assessed Value or Units	Rates per \$1000 or per Unit	Tax Amount
County Tax - 2017	,	54,596,538	2.2	183,000.00	12.854959	2,352.46
Town Tax - 2017		486,474	0.5	183,000.00	4.152014	759.82
Arcade Fire	TOTAL	45,669	-13.8	195,000.00	.542396	105.77
If 65 or over, and this is your primary residence, you may be						
eligible for a Sr. Citizen exemption. You must apply by 3/1.						

Property description(s): 06 06 03 Ff 800.00

PENALTY SCHEDULE	Penalty/Interest	Amount	Total Due
Due By: 01/31/2017	0.00	3,218.05	3,218.05
02/28/2017	32.18	3,218.05	3,250.23
03/31/2017	64.36	3,218.05	3,282.41

TOTAL TAXES DUE

64.36

\$3,218.05

000616

\$3,218.05

Apply For Third Party Notification By: 12/15/2017

3,282.41

CHECK BOX [] AND RETURN ENTIRE BILL FOR RECEIPT

Bill No. 2017 TOWN & COUNTY TAXES 044200 14.002-2-2.3 RECEIVER'S STUB Freedom Pay By: 01/31/2017 **Bank Code** 0.00 3.218.05 3.218.05 Yorkshire/pioneer 02/28/2017 32.18 3,218.05 3,250.23 Property Address: 11370 Scotch Rd TOTAL TAXES DUE

03/31/2017

Hurlburt Franklin E Hurlburt Helen PO Box 105 Freedom, NY 14065

Town of:

School:



3,218.05

* For Fiscal Year 01/01/2017 to 12/31/2017

* Warrant Date 01/01/2017

Bill No. Sequence No.

000617

Page No.

631 1 of 1

MAKE CHECKS PAYABLE TO:

Freedom Tax Collector 1188 Eagle Street POB 89 Sandusky, NY 14133

716-492-0961 ext 1

TO PAY IN PERSON

1188 Eagle St Mon 9:00AM-1PM Wed noon-3PM (Jan only) Thurs 12-3PM (Jan only) & 6-8 Fri 9:00AM-1PM

Sat 9:00AM - Noon

Hurlburt Howard A Sr

Box 187

Sandusky, NY 14133

SWIS S/B/L ADDRESS & LEGAL DESCRIPTION & CK DIGIT

14.005-2-34.2 044200 Address: 1373 Eagle St Town of: Freedom

School: Yorkshire/pioneer

NYS Tax & Finance School District Code:

270 - Mfg housing Roll Sect. 1 **Parcel Dimensions:** 87.00 X 173.00

Account No.

Bank Code

Estimated State Aid: 20,700

100.00

20,700

CNTY 21,300,484 TOWN 92,000

PROPERTY TAXPAYER'S BILL OF RIGHTS The Total Assessed Value of this property is:

The Uniform Percentage of Value used to establish assessments in your municipality was:

For more information, call your assessor at 716/492-0961

The assessor estimates the Full Market Value of this property as of July 1, 2015 was:

If you feel your assessment is too high, you have the right to seek a reduction in the future. For further information, please talk to your assessor or go to www.cattco.org/real_property. Please note that the period for filing complaints on the above assessment has passed.

Value Tax Purpose Full Value Estimate Value Exemption Exemption Tax Purpose Full Value Estimate

PROPERTY TAX Taxing Purpose	KES	Total Tax Levy	% Change From <u>Prior Year</u>	Taxable Assessed Value or Units	Rates per \$1000 or per Unit	Tax Amount
County Tax - 2017	7	54,596,538	2.2	20,700.00	12.854959	266.10
Town Tax - 2017		486,474	0.5	20,700.00	4.152014	85.95
Arcade Fire	TOTAL	45,669	-13.8	20,700.00	.542396	11.23
Light	TOTAL	2,500	0.0	20,700.00	.249813	5.17
If 65 or over, and this is your primary residence, you may be						
eligible for a Sr. Citizen exemption. You must apply by 3/1.						

Property description(s): 38 06 03

E <u>Penalty/Interest</u>	<u>Amount</u>	Total Due
0.00	368.45	368.45
3.68	368.45	372.13
7.37	368.45	375.82
	0.00 3.68	0.00 368.45 3.68 368.45

TOTAL TAXES DUE

\$368.45

Apply For Third Party Notification By: 12/15/2017

CHECK BOX [] AND RETURN ENTIRE BILL FOR RECEIPT

Bill No. 000617 2017 TOWN & COUNTY TAXES 044200 14.005-2-34.2 RECEIVER'S STUB Freedom Town of: Pay By: 01/31/2017 **Bank Code** 0.00 368.45 368.45 School: Yorkshire/pioneer 02/28/2017 3.68 368.45 372.13 Property Address: TOTAL TAXES DUE 1373 Eagle St 03/31/2017 7.37 368.45 375.82 \$368.45

Hurlburt Howard A Sr Box 187 Sandusky, NY 14133



* For Fiscal Year 01/01/2017 to 12/31/2017

Bill No. Sequence No.

000618 632 1 of 1

Page No.

MAKE CHECKS PAYABLE TO:

* Warrant Date 01/01/2017

Freedom Tax Collector 1188 Eagle Street POB 89 Sandusky, NY 14133

TO PAY IN PERSON

1188 Eagle St Mon 9:00AM-1PM Wed noon-3PM (Jan only) Thurs 12-3PM (Jan only) & 6-8

Fri 9:00AM-1PM Sat 9:00AM - Noon

716-492-0961 ext 1

Hurlburt Kenneth Hurlburt Debra A PO Box 77

Farmersville Station.NY 14060

SWIS S/B/L ADDRESS & LEGAL DESCRIPTION & CK DIGIT

044200 14.002-2-20.4

Address: Witt Rd Town of: Freedom

School: Yorkshire/pioneer

NYS Tax & Finance School District Code:

30,300

100.00

30,300

322 - Rural vac>10 Roll Sect. 1

22.20

Parcel Acreage:

Account No. 1229

Bank Code

Estimated State Aid:

CNTY 21,300,484

TOWN 92,000

PROPERTY TAXPAYER'S BILL OF RIGHTS

The Total Assessed Value of this property is:

The Uniform Percentage of Value used to establish assessments in your municipality was: The assessor estimates the Full Market Value of this property as of July 1, 2015 was:

If you feel your assessment is too high, you have the right to seek a reduction in the future. For further information, please talk to your assessor or go to www.cattco.org/real_property. Please note that the period for filing complaints

on the above assessment has passed.

For more information, call your assessor at 716/492-0961

Value Tax Purpose Full Value Estimate Value Exemption Exemption Tax Purpose Full Value Estimate

PROPERTY TAXE Taxing Purpose	<u>S</u>	Total Tax Levy	% Change From <u>Prior Year</u>	Taxable Assessed Value or Units	Rates per \$1000 or per Unit	Tax Amount
County Tax - 2017		54,596,538	2.2	30,300.00	12.854959	389.51
Town Tax - 2017		486,474	0.5	30,300.00	4.152014	125.81
Arcade Fire	TOTAL	45,669	-13.8	30,300.00	.542396	16.43
If 65 or over, and this is your primary residence, you may be						
eligible for a Sr. Citizen exemption. You must apply by 3/1.						

Property description(s): 13 06 03

PENALTY SCHEDULE	Penaity/Interest	<u>Amount</u>	Total Due
Due By: 01/31/2017	0.00	531.75	531.75
02/28/2017	5.32	531.75	537.07
03/31/2017	10.64	531.75	542.39

TOTAL TAXES DUE

\$531.75

Apply For Third Party Notification By: 12/15/2017

CHECK BOX [] AND RETURN ENTIRE BILL FOR RECEIPT

Bill No. 000618 2017 TOWN & COUNTY TAXES 044200 14.002-2-20.4 RECEIVER'S STUB Freedom Town of: Pay By: 01/31/2017 Bank Code 0.00 531.75 531.75 School: Yorkshire/pioneer 02/28/2017 5.32 531.75 537.07 Property Address: Witt Rd TOTAL TAXES DUE 03/31/2017 10.64 531.75 542.39 \$531.75

Hurlburt Kenneth Hurlburt Debra A PO Box 77

Farmersville Station, NY 14060



* For Fiscal Year 01/01/2017 to 12/31/2017

* Warrant Date 01/01/2017

Bill No. Sequence No.

000619 633

Page No. 1 of 1

MAKE CHECKS PAYABLE TO:

Freedom Tax Collector 1188 Eagle Street POB 89 Sandusky, NY 14133

716-492-0961 ext 1

TO PAY IN PERSON

1188 Eagle St Mon 9:00AM-1PM Wed noon-3PM (Jan only) Thurs 12-3PM (Jan only) & 6-8 Fri 9:00AM-1PM

Sat 9:00AM - Noon Hurlburt Randall L 7252 Rick Meyer Rd

SWIS S/B/L ADDRESS & LEGAL DESCRIPTION & CK DIGIT

14.002-2-2.4 044200 Address: 11338 Scotch Rd Town of: Freedom

School:

Yorkshire/pioneer

NYS Tax & Finance School District Code:

43,500

100.00

43,500

270 - Mfg housing Roll Sect. 1

Parcel Acreage: Account No.

Bank Code

CNTY 21,300,484 **Estimated State Aid:**

4.85

TOWN 92,000

PROPERTY TAXPAYER'S BILL OF RIGHTS

Rome, NY 13440

The Total Assessed Value of this property is:

For more information, call your assessor at 716/492-0961

The Uniform Percentage of Value used to establish assessments in your municipality was: The assessor estimates the Full Market Value of this property as of July 1, 2015 was:

If you feel your assessment is too high, you have the right to seek a reduction in the future. For further information, please talk to your assessor or go to www.cattco.org/real_property. Please note that the period for filing complaints on the above assessment has passed.

Value Tax Purpose Full Value Estimate Value Exemption Exemption Tax Purpose Full Value Estimate

PROPERTY TAX Taxing Purpose	<u>ES</u>	Total Tax Levy	% Change From <u>Prior Year</u>	Taxable Assessed Value or Units	Rates per \$1000 or per Unit	Tax Amount
County Tax - 2017		54,596,538	2.2	43,500.00	12.854959	559.19
Town Tax - 2017		486,474	0.5	43,500.00	4.152014	180.61
Arcade Fire	TOTAL	45,669	-13.8	43,500.00	.542396	23.59
If 65 or over, and this is your primary residence, you may be						
eligible for a Sr. Citizen exemption. You must apply by 3/1.						

Property description(s): 06 06 03 Ff 235.00

PENALTY SCHEDULE	Penalty/Interest	Amount	Total Due	
Due By: 01/31/2017	0.00	763.39	763.39	
02/28/2017	7.63	763.39	771.02	
03/31/2017	15.27	763.39	778.66	

TOTAL TAXES DUE

\$763.39

Apply For Third Party Notification By: 12/15/2017

CHECK BOX [] AND RETURN ENTIRE BILL FOR RECEIPT

Bill No. 000619 2017 TOWN & COUNTY TAXES 044200 14.002-2-2.4 RECEIVER'S STUB Town of: Freedom Pay By: 01/31/2017 **Bank Code** 0.00 763.39 763.39 School: Yorkshire/pioneer 02/28/2017 7.63 763.39 771.02 Property Address: 11338 Scotch Rd TOTAL TAXES DUE 03/31/2017 15.27 763.39 778.66 \$763.39

Hurlburt Randall L 7252 Rick Meyer Rd Rome, NY 13440



* For Fiscal Year 01/01/2017 to 12/31/2017

* Warrant Date 01/01/2017

Bill No. Sequence No.

000620 634

Page No.

1 of 1

MAKE CHECKS PAYABLE TO:

Freedom Tax Collector 1188 Eagle Street POB 89 Sandusky, NY 14133

716-492-0961 ext 1

TO PAY IN PERSON

Sat 9:00AM - Noon

1188 Eagle St Mon 9:00AM-1PM Wed noon-3PM (Jan only) Thurs 12-3PM (Jan only) & 6-8 Fri 9:00AM-1PM

HURLBURT SHAWN W

11074 WITT ROAD Freedom, NY 14065

SWIS S/B/L ADDRESS & LEGAL DESCRIPTION & CK DIGIT

14.002-2-20.5 044200 Address: 11074 Witt Rd Town of: Freedom

Yorkshire/pioneer School:

NYS Tax & Finance School District Code:

91,100

100.00

210 - 1 Family Res Roll Sect. 1 **Parcel Dimensions:** 200.00 X 305.00

Account No.

Bank Code

Estimated State Aid:

CNTY 21,300,484

TOWN 92,000

PROPERTY TAXPAYER'S BILL OF RIGHTS

The Total Assessed Value of this property is:

The Uniform Percentage of Value used to establish assessments in your municipality was: The assessor estimates the Full Market Value of this property as of July 1, 2015 was:

91,100 If you feel your assessment is too high, you have the right to seek a reduction in the future. For further information, please talk to your assessor or go to www.cattco.org/real_property. Please note that the period for filing complaints

on the above assessment has passed.

For more information, call your assessor at 716/492-0961

Value Tax Purpose Full Value Estimate Value Exemption Exemption Tax Purpose Full Value Estimate

PROPERTY TAX	<u>ES</u>		% Change From	Taxable Assessed Value or Units	Rates per \$1000	
Taxing Purpose		Total Tax Levy	Prior Year		or per Unit	Tax Amount
County Tax - 2017		54,596,538	2.2	91,100.00	12.854959	1,171.09
Town Tax - 2017		486,474	0.5	91,100.00	4.152014	378.25
Arcade Fire	TOTAL	45,669	-13.8	91,100.00	.542396	49.41
If 65 or over, and this is your primary residence, you may be						
eligible for a Sr. Cit	izen exemption	You must apply by 3/1.				

Property description(s): 13 6 3

Penalty/Interest	<u>Amount</u>	Total Due
0.00	1,598.75	1,598.75
15.99	1,598.75	1,614.74
31.98	1,598.75	1,630.73
	0.00 15.99	0.00 1,598.75 15.99 1,598.75

TOTAL TAXES DUE

31.98

\$1,598.75

000620

\$1,598.75

Apply For Third Party Notification By: 12/15/2017

1,630.73

CHECK BOX [] AND RETURN ENTIRE BILL FOR RECEIPT

Bill No. 2017 TOWN & COUNTY TAXES 044200 14.002-2-20.5 RECEIVER'S STUB Town of: Freedom Pay By: 01/31/2017 **Bank Code** 0.00 1.598.75 1,598.75 School: Yorkshire/pioneer 02/28/2017 15.99 1,598.75 1,614.74 Property Address: 11074 Witt Rd TOTAL TAXES DUE

03/31/2017

HURLBURT SHAWN W 11074 WITT ROAD Freedom, NY 14065

1,598.75

* For Fiscal Year 01/01/2017 to 12/31/2017

* Warrant Date 01/01/2017

Bill No. Sequence No.

000621 635

1 of 1

Page No.

MAKE CHECKS PAYABLE TO:

Freedom Tax Collector 1188 Eagle Street POB 89 Sandusky, NY 14133

716-492-0961 ext 1

TO PAY IN PERSON

1188 Eagle St Mon 9:00AM-1PM Wed noon-3PM (Jan only) Thurs 12-3PM (Jan only) & 6-8

Fri 9:00AM-1PM Sat 9:00AM - Noon

Hyjek Thomas Hyjek Kathy PO Box 26 Freedom, NY 14065

SWIS S/B/L ADDRESS & LEGAL DESCRIPTION & CK DIGIT

13.004-1-4.15 044200

Address: 10906 Brown School House Rd

Town of: Freedom

School: Yorkshire/pioneer

NYS Tax & Finance School District Code:

210 - 1 Family Res Roll Sect. 1

Parcel Acreage:

Account No.

Bank Code

CNTY 21,300,484 **Estimated State Aid:**

155,000

100.00

155,000

TOWN 92,000

4.95

PROPERTY TAXPAYER'S BILL OF RIGHTS

The Total Assessed Value of this property is:

For more information, call your assessor at 716/492-0961

The Uniform Percentage of Value used to establish assessments in your municipality was:

The assessor estimates the Full Market Value of this property as of July 1, 2015 was:

If you feel your assessment is too high, you have the right to seek a reduction in the future. For further information, please talk to your assessor or go to www.cattco.org/real_property. Please note that the period for filing complaints on the above assessment has passed.

Value Tax Purpose Full Value Estimate Value Exemption Exemption Tax Purpose Full Value Estimate Vetcom Cts 20,000 CO/TOWN/SCH 20,000

PROPERTY TAXES Taxing Purpose	Total Tax Levy	% Change From <u>Prior Year</u>	Taxable Assessed Value or Units	Rates per \$1000 or per Unit	Tax Amount
County Tax - 2017	54,596,538	2.2	135,000.00	12.854959	1,735.42
Town Tax - 2017	486,474	0.5	135,000.00	4.152014	560.52
School Relevy					1,055.43
Arcade Fire TOTA	AL 45,669	-13.8	155,000.00	.542396	84.07
If 65 or over, and this is your primary residence, you may be					
eligible for a Sr. Citizen exer	nption. You must apply by 3/1.				

PENALTY SCHEDULE	Penalty/Interest	<u>Amount</u>	Total Due	TOTAL TAXES DUE
Due By: 01/31/2017	0.00	3,435.44	3,435.44	TOTAL TAXES DUE
02/28/2017	34.35	3,435.44	3,469.79	
03/31/2017	68.71	3 435 44	3.504.15	

\$3,435.44

Apply For Third Party Notification By: 12/15/2017

CHECK BOX [] AND RETURN ENTIRE BILL FOR RECEIPT

Bill No. 000621 2017 TOWN & COUNTY TAXES 044200 13.004-1-4.15 RECEIVER'S STUB Town of: Freedom Pay By: 01/31/2017 **Bank Code** 0.00 3,435,44 3,435,44 School: Yorkshire/pioneer 02/28/2017 34.35 3,435.44 3,469.79 Property Address: 10906 Brown School House Rd TOTAL TAXES DUE 03/31/2017 68.71 3,435.44 3,504.15 \$3,435.44

Hyjek Thomas Hyjek Kathy PO Box 26 Freedom, NY 14065



* For Fiscal Year 01/01/2017 to 12/31/2017

* Warrant Date 01/01/2017

Bill No. Sequence No.

2.70

000622 636

Page No. 1 of 1

MAKE CHECKS PAYABLE TO:

Freedom Tax Collector 1188 Eagle Street POB 89 Sandusky, NY 14133

716-492-0961 ext 1

TO PAY IN PERSON

Sat 9:00AM - Noon

1188 Eagle St Mon 9:00AM-1PM Wed noon-3PM (Jan only) Thurs 12-3PM (Jan only) & 6-8 Fri 9:00AM-1PM

Iglesias Angelo Iglesias Carole 10453 Delevan Elton Rd Delevan, NY 14042

SWIS S/B/L ADDRESS & LEGAL DESCRIPTION & CK DIGIT

22.002-1-29.2 044200

Address: 10453 Elton-Delevan Rd

Town of: Freedom

School: Yorkshire/pioneer

NYS Tax & Finance School District Code:

133.000

100.00

133.000

210 - 1 Family Res Roll Sect. 1

Parcel Acreage: Account No.

Bank Code

Estimated State Aid:

CNTY 21,300,484

TOWN 92,000

PROPERTY TAXPAYER'S BILL OF RIGHTS

The Total Assessed Value of this property is:

The Uniform Percentage of Value used to establish assessments in your municipality was: The assessor estimates the Full Market Value of this property as of July 1, 2015 was:

If you feel your assessment is too high, you have the right to seek a reduction in the future. For further information, please talk to your assessor or go to www.cattco.org/real_property. Please note that the period for filing complaints

on the above assessment has passed.

For more information, call your assessor at 716/492-0961

Value Tax Purpose Full Value Estimate Value Exemption Exemption Tax Purpose Full Value Estimate

PROPERTY TAXES Taxing Purpose	<u> </u>	Total Tax Levy	% Change From Prior Year	Taxable Assessed Value or Units	Rates per \$1000 or per Unit	Tax Amount
Taxing I ut pose		Total Tax Levy	11101 Tear		or per cint	Tax Amount
County Tax - 2017		54,596,538	2.2	133,000.00	12.854959	1,709.71
Town Tax - 2017		486,474	0.5	133,000.00	4.152014	552.22
Delevan Fire	TOTAL	10,000	0.0	133,000.00	.422232	56.16
If 65 or over, and this is your primary residence, you may be						
eligible for a Sr. Citizen exemption. You must apply by 3/1.						

Property description(s): 26 06 04

Penalty/Interest	<u>Amount</u>	Total Due
0.00	2,318.09	2,318.09
23.18	2,318.09	2,341.27
46.36	2,318.09	2,364.45
	0.00 23.18	0.00 2,318.09 23.18 2,318.09

TOTAL TAXES DUE

\$2,318.09

Apply For Third Party Notification By: 12/15/2017

CHECK BOX [] AND RETURN ENTIRE BILL FOR RECEIPT

Bill No. 000622 2017 TOWN & COUNTY TAXES 044200 22.002-1-29.2 RECEIVER'S STUB Town of: Freedom Pay By: 01/31/2017 **Bank Code** 0.00 2.318.09 2,318.09 School: Yorkshire/pioneer 02/28/2017 23.18 2,318.09 2,341.27 Property Address: 10453 Elton-Delevan Rd TOTAL TAXES DUE 03/31/2017 46.36 2,318.09 2,364.45 \$2,318.09

Iglesias Angelo Iglesias Carole 10453 Delevan Elton Rd Delevan, NY 14042



* For Fiscal Year 01/01/2017 to 12/31/2017

* Warrant Date 01/01/2017

Bill No. Sequence No.

000623 637

Page No. 1 of 1

MAKE CHECKS PAYABLE TO:

Freedom Tax Collector 1188 Eagle Street POB 89 Sandusky, NY 14133

716-492-0961 ext 1

TO PAY IN PERSON 1188 Eagle St Mon 9:00AM-1PM

Wed noon-3PM (Jan only) Thurs 12-3PM (Jan only) & 6-8

Fri 9:00AM-1PM Sat 9:00AM - Noon

Isaacs Bradley D Isaacs Tika R

10326 Marble Springs Rd Delevan, NY 14042

SWIS S/B/L ADDRESS & LEGAL DESCRIPTION & CK DIGIT

22.002-2-20 044200

Address: 10326 Marble Springs Rd

Town of: Freedom

School: Yorkshire/pioneer

NYS Tax & Finance School District Code:

61.700

100.00

61.700

210 - 1 Family Res Roll Sect. 1 **Parcel Dimensions:** 60.00 X 70.00

Account No. 0357 **Bank Code** 017

Estimated State Aid:

CNTY 21,300,484

TOWN 92,000

PROPERTY TAXPAYER'S BILL OF RIGHTS

The Total Assessed Value of this property is:

The Uniform Percentage of Value used to establish assessments in your municipality was: The assessor estimates the Full Market Value of this property as of July 1, 2015 was:

If you feel your assessment is too high, you have the right to seek a reduction in the future. For further information, please talk to your assessor or go to www.cattco.org/real_property. Please note that the period for filing complaints on the above assessment has passed.

Value Tax Purpose Full Value Estimate Value Exemption Exemption Tax Purpose Full Value Estimate

PROPERTY TAXE	<u>S</u>		% Change From	Taxable Assessed Value or Units	Rates per \$1000	
Taxing Purpose		Total Tax Levy	Prior Year		or per Unit	Tax Amount
County Tax - 2017		54,596,538	2.2	61,700.00	12.854959	793.15
Town Tax - 2017		486,474	0.5	61,700.00	4.152014	256.18
Delevan Fire	TOTAL	10,000	0.0	61,700.00	.422232	26.05
If 65 or over, and this is your primary residence, you may be						
eligible for a Sr. Citizen exemption. You must apply by 3/1.						
For more information, call your assessor at 716/492-0961						

Property description(s): 18 06 04

PENALTY SCHEDULE	renaity/interest	Amount	Total Due
Due By: 01/31/2017	0.00	1,075.38	1,075.38
02/28/2017	10.75	1,075.38	1,086.13
03/31/2017	21.51	1,075.38	1,096.89

TOTAL TAXES DUE

\$1,075.38

Apply For Third Party Notification By: 12/15/2017

CHECK BOX [] AND RETURN ENTIRE BILL FOR RECEIPT

Bill No. 000623 2017 TOWN & COUNTY TAXES 044200 22.002-2-20 RECEIVER'S STUB Town of: Freedom Pay By: 01/31/2017 Bank Code 017 0.00 1.075.38 1.075.38 School: Yorkshire/pioneer 02/28/2017 10.75 1,075.38 1,086.13 Property Address: TOTAL TAXES DUE 10326 Marble Springs Rd 03/31/2017 1,075.38 1,096.89 21.51 \$1,075.38

Isaacs Bradley D Isaacs Tika R 10326 Marble Springs Rd Delevan, NY 14042



* For Fiscal Year 01/01/2017 to 12/31/2017

* Warrant Date 01/01/2017

Bill No. Sequence No.

Roll Sect. 1

Page No.

MAKE CHECKS PAYABLE TO:

Freedom Tax Collector 1188 Eagle Street POB 89 Sandusky, NY 14133

1188 Eagle St Mon 9:00AM-1PM Wed noon-3PM (Jan only) Thurs 12-3PM (Jan only) & 6-8 Fri 9:00AM-1PM

TO PAY IN PERSON

Sat 9:00AM - Noon

716-492-0961 ext 1

J & S FREEDOM, LLC 11931 Rte. 98 Arcade, NY 14009

SWIS S/B/L ADDRESS & LEGAL DESCRIPTION & CK DIGIT

5.004-1-15.4 044200 Address: 11931 Rte 98 Town of: Freedom

School: Yorkshire/pioneer

NYS Tax & Finance School District Code:

219,500

210 - 1 Family Res Parcel Acreage: 5.00 1117

Account No. **Bank Code** 017

Estimated State Aid:

CNTY 21,300,484

TOWN 92,000

PROPERTY TAXPAYER'S BILL OF RIGHTS

The Total Assessed Value of this property is:

The Uniform Percentage of Value used to establish assessments in your municipality was: 100.00 The assessor estimates the Full Market Value of this property as of July 1, 2015 was: 219,500

If you feel your assessment is too high, you have the right to seek a reduction in the future. For further information, please talk to your assessor or go to www.cattco.org/real_property. Please note that the period for filing complaints on the above assessment has passed.

Value Tax Purpose Full Value Estimate Value Exemption Exemption Tax Purpose Full Value Estimate

PROPERTY TAXES		% Change From	Taxable Assessed Value or Units	Rates per \$1000	
Taxing Purpose	Total Tax Levy	Prior Year		or per Unit	Tax Amount
County Tax - 2017	54,596,538	2.2	219,500.00	12.854959	2,821.66
Town Tax - 2017	486,474	0.5	219,500.00	4.152014	911.37
Arcade Fire TOTAL	45,669	-13.8	219,500.00	.542396	119.06
If 65 or over, and this is your primar	ry residence, you may be				
eligible for a Sr. Citizen exemption.	You must apply by 3/1.				
For more information, call your asse	essor at 716/492-0961				

Property description(s): 08 06 04

Penalty/Interest	<u>Amount</u>	Total Due
0.00	3,852.09	3,852.09
38.52	3,852.09	3,890.61
77.04	3,852.09	3,929.13
	0.00 38.52	0.00 3,852.09 38.52 3,852.09

TOTAL TAXES DUE

\$3,852.09

Apply For Third Party Notification By: 12/15/2017

CHECK BOX [] AND RETURN ENTIRE BILL FOR RECEIPT

Bill No. 000624 2017 TOWN & COUNTY TAXES 044200 5.004-1-15.4 RECEIVER'S STUB Town of: Freedom Pay By: 01/31/2017 Bank Code 017 0.00 3.852.09 3.852.09 School: Yorkshire/pioneer 02/28/2017 38.52 3,852.09 3,890.61 Property Address: 11931 Rte 98 TOTAL TAXES DUE 03/31/2017 77.04 3,852.09 3,929.13 \$3,852.09

J & S FREEDOM, LLC 11931 Rte. 98 Arcade, NY 14009



* For Fiscal Year 01/01/2017 to 12/31/2017

* Warrant Date 01/01/2017

Bill No. Sequence No.

000625 639

Page No.

1 of 1

MAKE CHECKS PAYABLE TO:

Freedom Tax Collector 1188 Eagle Street POB 89 Sandusky, NY 14133

716-492-0961 ext 1

TO PAY IN PERSON

1188 Eagle St Mon 9:00AM-1PM Wed noon-3PM (Jan only) Thurs 12-3PM (Jan only) & 6-8

Fri 9:00AM-1PM Sat 9:00AM - Noon

J & S FREEDOM, LLC 11931 Rte. 98 Arcade, NY 14009

SWIS S/B/L ADDRESS & LEGAL DESCRIPTION & CK DIGIT

5.004-1-16 044200

Address: 11929 Brown School House Rd

Town of: Freedom

School: Yorkshire/pioneer

NYS Tax & Finance School District Code:

7,900

7,900

100.00

314 - Rural vac<10 Roll Sect. 1 **Parcel Dimensions:**

Account No.

80.00 X 405.00

Bank Code

Estimated State Aid:

CNTY 21,300,484

TOWN 92,000

PROPERTY TAXPAYER'S BILL OF RIGHTS

The Total Assessed Value of this property is:

The Uniform Percentage of Value used to establish assessments in your municipality was:

The assessor estimates the Full Market Value of this property as of July 1, 2015 was:

If you feel your assessment is too high, you have the right to seek a reduction in the future. For further information, please talk to your assessor or go to www.cattco.org/real_property. Please note that the period for filing complaints

on the above assessment has passed.

For more information, call your assessor at 716/492-0961

Value Tax Purpose Full Value Estimate Value Exemption Exemption Tax Purpose Full Value Estimate

PROPERTY TAXI	<u>ES</u>		% Change From	Taxable Assessed Value or Units	Rates per \$1000	
Taxing Purpose		Total Tax Levy	Prior Year	Tunusci i zisesseu Vuitue or einius	or per Unit	Tax Amount
County Tax - 2017		54,596,538	2.2	7,900.00	12.854959	101.55
Town Tax - 2017		486,474	0.5	7,900.00	4.152014	32.80
Arcade Fire	TOTAL	45,669	-13.8	7,900.00	.542396	4.28
If 65 or over, and the	is is your prima	ry residence, you may be				
eligible for a Sr. Citi	izen exemption.	You must apply by 3/1.				

Property description(s): 08 06 04

PENALTY SCHEDULE	Penaity/Interest	<u>Amount</u>	Total Due
Due By: 01/31/2017	0.00	138.63	138.63
02/28/2017	1.39	138.63	140.02
03/31/2017	2.77	138.63	141.40

TOTAL TAXES DUE

\$138.63

Apply For Third Party Notification By: 12/15/2017

CHECK BOX [] AND RETURN ENTIRE BILL FOR RECEIPT

Bill No. 000625 2017 TOWN & COUNTY TAXES RECEIVER'S STUB 044200 5.004-1-16 Freedom Town of: Pay By: 01/31/2017 **Bank Code** 0.00 138.63 138.63 School: Yorkshire/pioneer 02/28/2017 1.39 138.63 140.02 Property Address: 11929 Brown School House Rd TOTAL TAXES DUE 03/31/2017 2.77 138.63 141.40 \$138.63

J & S FREEDOM, LLC 11931 Rte. 98 Arcade, NY 14009



* For Fiscal Year 01/01/2017 to 12/31/2017

* Warrant Date 01/01/2017

Bill No. Sequence No.

000626 640

Page No. 1 of 1

MAKE CHECKS PAYABLE TO:

Freedom Tax Collector 1188 Eagle Street POB 89 Sandusky, NY 14133

716-492-0961 ext 1

TO PAY IN PERSON

1188 Eagle St Mon 9:00AM-1PM Wed noon-3PM (Jan only) Thurs 12-3PM (Jan only) & 6-8 Fri 9:00AM-1PM

Sat 9:00AM - Noon

Jablonski Robert L Jablonski Donna 2177 Fisher Blake Rd Freedom, NY 14065

SWIS S/B/L ADDRESS & LEGAL DESCRIPTION & CK DIGIT

13.004-1-5.1 044200

Address: 2177 Fisher Blake Rd

Town of: Freedom

School: Yorkshire/pioneer

NYS Tax & Finance School District Code:

240 - Rural res Roll Sect. 1

Parcel Acreage: 119.50

Account No.

Bank Code

CNTY 21,300,484 **Estimated State Aid:** 286,700

100.00

286,700

TOWN 92,000

PROPERTY TAXPAYER'S BILL OF RIGHTS

The Total Assessed Value of this property is:

The Uniform Percentage of Value used to establish assessments in your municipality was: The assessor estimates the Full Market Value of this property as of July 1, 2015 was:

If you feel your assessment is too high, you have the right to seek a reduction in the future. For further information, please talk to your assessor or go to www.cattco.org/real_property. Please note that the period for filing complaints on the above assessment has passed.

For more information, call your assessor at 716/492-0961

Value Tax Purpose Full Value Estimate Value Exemption Exemption Tax Purpose Full Value Estimate

PROPERTY TAXES	<u>S</u>		% Change From	Taxable Assessed Value or Units	Rates per \$1000	
Taxing Purpose		Total Tax Levy	Prior Year		or per Unit	Tax Amount
County Tax - 2017		54,596,538	2.2	286,700.00	12.854959	3,685.52
Town Tax - 2017		486,474	0.5	286,700.00	4.152014	1,190.38
Arcade Fire	TOTAL	45,669	-13.8	286,700.00	.542396	155.50
If 65 or over, and this	is your prima	ry residence, you may be				
eligible for a Sr. Citize	en exemption.	You must apply by 3/1.				

Property description(s): 12/20/21 06 04

PENALTY SCHEDULE	Penalty/Interest	<u>Amount</u>	Total Due
Due By: 01/31/2017	0.00	5,031.40	5,031.40
02/28/2017	50.31	5,031.40	5,081.71
03/31/2017	100.63	5,031.40	5,132.03

TOTAL TAXES DUE

\$5,031.40

Apply For Third Party Notification By: 12/15/2017

CHECK BOX [] AND RETURN ENTIRE BILL FOR RECEIPT

Bill No. 000626 2017 TOWN & COUNTY TAXES 044200 13.004-1-5.1 RECEIVER'S STUB Town of: Freedom 5,031.40 Bank Code Pay By: 01/31/2017 0.00 5.031.40 School: Yorkshire/pioneer 02/28/2017 50.31 5,031.40 5,081.71 Property Address: 2177 Fisher Blake Rd TOTAL TAXES DUE 03/31/2017 100.63 5,132.03 5,031.40 \$5,031.40

Jablonski Robert L Jablonski Donna 2177 Fisher Blake Rd Freedom, NY 14065



* For Fiscal Year 01/01/2017 to 12/31/2017

* Warrant Date 01/01/2017

Bill No. Sequence No.

000627

Page No.

641 1 of 1

MAKE CHECKS PAYABLE TO:

Freedom Tax Collector 1188 Eagle Street POB 89 Sandusky, NY 14133

Wed noon-3PM (Jan only) Thurs 12-3PM (Jan only) & 6-8 Fri 9:00AM-1PM 716-492-0961 ext 1 Sat 9:00AM - Noon

> Jackson Rose A Hitchcock Michelle M 1816 Edmunds Rd Freedom, NY 14065

SWIS S/B/L ADDRESS & LEGAL DESCRIPTION & CK DIGIT

13.004-1-6.3 044200

Address: 1816 Edmunds Rd

Town of: Freedom

School: Yorkshire/pioneer

NYS Tax & Finance School District Code:

270 - Mfg housing Roll Sect. 1

Parcel Acreage: Account No.

7.20

Bank Code

Estimated State Aid:

CNTY 21,300,484

TOWN 92,000

PROPERTY TAXPAYER'S BILL OF RIGHTS

The Total Assessed Value of this property is: 25,800 The Uniform Percentage of Value used to establish assessments in your municipality was: 100.00 The assessor estimates the Full Market Value of this property as of July 1, 2015 was: 25,800

TO PAY IN PERSON 1188 Eagle St Mon 9:00AM-1PM

If you feel your assessment is too high, you have the right to seek a reduction in the future. For further information, please talk to your assessor or go to www.cattco.org/real_property. Please note that the period for filing complaints on the above assessment has passed.

Value Tax Purpose Full Value Estimate Value Exemption Exemption Tax Purpose Full Value Estimate

PROPERTY TAXE	<u> </u>		% Change From	Taxable Assessed Value or Units	Rates per \$1000	
Taxing Purpose		Total Tax Levy	Prior Year		or per Unit	Tax Amount
County Tax - 2017		54,596,538	2.2	25,800.00	12.854959	331.66
Town Tax - 2017		486,474	0.5	25,800.00	4.152014	107.12
Arcade Fire	TOTAL	45,669	-13.8	25,800.00	.542396	13.99
If 65 or over, and this is your primary residence, you may be						
eligible for a Sr. Citizen exemption. You must apply by 3/1.						
For more information	n, call your asse	essor at 716/492-0961				

Property description(s): 12/13 06 04 L/p 963-112

unt Total Due
152.77 452.77
457.30
152.77 461.83
ļ.

TOTAL TAXES DUE

\$452.77

Apply For Third Party Notification By: 12/15/2017

CHECK BOX [] AND RETURN ENTIRE BILL FOR RECEIPT

Bill No. 2017 TOWN & COUNTY TAXES 000627 044200 13.004-1-6.3 RECEIVER'S STUB Freedom Town of: Pay By: 01/31/2017 **Bank Code** 0.00 452.77 452.77 School: Yorkshire/pioneer 02/28/2017 4.53 452.77 457.30 Property Address: 1816 Edmunds Rd TOTAL TAXES DUE 03/31/2017 9.06 452.77 461.83 \$452.77

Jackson Rose A Hitchcock Michelle M 1816 Edmunds Rd Freedom, NY 14065



* For Fiscal Year 01/01/2017 to 12/31/2017

* Warrant Date 01/01/2017

Bill No. Sequence No.

000628 642 1 of 1

Page No.

MAKE CHECKS PAYABLE TO:

Freedom Tax Collector 1188 Eagle Street POB 89 Sandusky, NY 14133

716-492-0961 ext 1

TO PAY IN PERSON

1188 Eagle St Mon 9:00AM-1PM Wed noon-3PM (Jan only) Thurs 12-3PM (Jan only) & 6-8

Fri 9:00AM-1PM Sat 9:00AM - Noon

Jakubowski Joseph S 1040 Hughes Rd Arcade, NY 14009

SWIS S/B/L ADDRESS & LEGAL DESCRIPTION & CK DIGIT

6.003-5-13.1 044200 Address: 1040 Hughes Rd

Town of: Freedom

School: Yorkshire/pioneer

NYS Tax & Finance School District Code:

93,000

100.00

93,000

210 - 1 Family Res Roll Sect. 1 **Parcel Dimensions:** 290.00 X 330.00

Account No.

Bank Code

Estimated State Aid:

CNTY 21,300,484

TOWN 92,000

PROPERTY TAXPAYER'S BILL OF RIGHTS

The Total Assessed Value of this property is:

The Uniform Percentage of Value used to establish assessments in your municipality was:

The assessor estimates the Full Market Value of this property as of July 1, 2015 was:

If you feel your assessment is too high, you have the right to seek a reduction in the future. For further information, please talk to your assessor or go to www.cattco.org/real_property. Please note that the period for filing complaints

on the above assessment has passed.

For more information, call your assessor at 716/492-0961

Value Tax Purpose Full Value Estimate Value Exemption Exemption Tax Purpose Full Value Estimate

PROPERTY TAXI	E <u>S</u>		% Change From	Taxable Assessed Value or Units	Rates per \$1000	
Taxing Purpose		Total Tax Levy	Prior Year		or per Unit	Tax Amount
County Tax - 2017		54,596,538	2.2	93,000.00	12.854959	1,195.51
Town Tax - 2017		486,474	0.5	93,000.00	4.152014	386.14
Arcade Fire	TOTAL	45,669	-13.8	93,000.00	.542396	50.44
If 65 or over, and th	is is your prima	ry residence, you may be				
eligible for a Sr. Cit	izen exemption.	You must apply by 3/1.				

Property description(s): 31 06 03

Penalty/Interest	<u>Amount</u>	Total Due
0.00	1,632.09	1,632.09
16.32	1,632.09	1,648.41
32.64	1,632.09	1,664.73
	0.00 16.32	0.00 1,632.09 16.32 1,632.09

TOTAL TAXES DUE

32.64

\$1,632.09

000628

\$1,632.09

Apply For Third Party Notification By: 12/15/2017

1,664.73

CHECK BOX [] AND RETURN ENTIRE BILL FOR RECEIPT

Bill No. 2017 TOWN & COUNTY TAXES 044200 6.003-5-13.1 RECEIVER'S STUB Freedom Town of: Pay By: 01/31/2017 **Bank Code** 0.00 1,632.09 1,632.09 School: Yorkshire/pioneer 02/28/2017 16.32 1,632.09 1,648.41 Property Address: TOTAL TAXES DUE 1040 Hughes Rd

03/31/2017

Jakubowski Joseph S 1040 Hughes Rd Arcade, NY 14009



1,632.09

* For Fiscal Year 01/01/2017 to 12/31/2017

* Warrant Date 01/01/2017

Bill No. Sequence No. Page No.

000629 643

1 of 1

MAKE CHECKS PAYABLE TO:

Freedom Tax Collector 1188 Eagle Street POB 89 Sandusky, NY 14133

716-492-0961 ext 1

TO PAY IN PERSON

1188 Eagle St Mon 9:00AM-1PM Wed noon-3PM (Jan only) Thurs 12-3PM (Jan only) & 6-8

Fri 9:00AM-1PM Sat 9:00AM - Noon

JAKUBOWSKI JOSEPH S.

9424 County Rd 3 Freedom, NY 14065 SWIS S/B/L ADDRESS & LEGAL DESCRIPTION & CK DIGIT

14.004-1-12.1 044200

Address: 5 Freedom-Centerville Rd

Town of: Freedom

School: Yorkshire/pioneer

NYS Tax & Finance School District Code:

100,700

100.00

100,700

240 - Rural res Roll Sect. 1

51.17

Parcel Acreage: Account No. 0271

Bank Code

Estimated State Aid:

CNTY 21,300,484

TOWN 92,000

PROPERTY TAXPAYER'S BILL OF RIGHTS

The Total Assessed Value of this property is:

The Uniform Percentage of Value used to establish assessments in your municipality was: The assessor estimates the Full Market Value of this property as of July 1, 2015 was:

If you feel your assessment is too high, you have the right to seek a reduction in the future. For further information, please talk to your assessor or go to www.cattco.org/real_property. Please note that the period for filing complaints

on the above assessment has passed.

Value Tax Purpose Full Value Estimate Value Exemption Exemption Tax Purpose Full Value Estimate

PROPERTY TAXE	<u>s</u>		% Change From	Taxable Assessed Value or Units	Rates per \$1000	
Taxing Purpose		Total Tax Levy	Prior Year		or per Unit	Tax Amount
County Tax - 2017		54,596,538	2.2	100,700.00	12.854959	1,294.49
Town Tax - 2017		486,474	0.5	100,700.00	4.152014	418.11
Arcade Fire	TOTAL	45,669	-13.8	100,700.00	.542396	54.62
If 65 or over, and this is your primary residence, you may be						
eligible for a Sr. Citizen exemption. You must apply by 3/1.						
For more information	n, call your asse	essor at 716/492-0961				

Property description(s): 04 06 03

Penaity/Interest	Amount	<u> 1 otai Due</u>
0.00	1,767.22	1,767.22
17.67	1,767.22	1,784.89
35.34	1,767.22	1,802.56
	17.67	0.00 1,767.22 17.67 1,767.22

TOTAL TAXES DUE

\$1,767.22

000629

\$1,767.22

Apply For Third Party Notification By: 12/15/2017

5 Freedom-Centerville Rd

CHECK BOX [] AND RETURN ENTIRE BILL FOR RECEIPT

Bill No. 2017 TOWN & COUNTY TAXES 044200 14.004-1-12.1 RECEIVER'S STUB Town of: Freedom Pay By: 01/31/2017 **Bank Code** 0.00 1.767.22 1,767.22 School: Yorkshire/pioneer Property Address:

02/28/2017 17.67 1,767.22 1,784.89 TOTAL TAXES DUE 03/31/2017 35.34 1,767.22 1,802.56

JAKUBOWSKI JOSEPH S. 9424 County Rd 3

Freedom, NY 14065



* For Fiscal Year 01/01/2017 to 12/31/2017

* Warrant Date 01/01/2017

Bill No. Sequence No.

000630 644

Roll Sect. 1

Page No. 1 of 1

MAKE CHECKS PAYABLE TO:

Freedom Tax Collector 1188 Eagle Street POB 89 Sandusky, NY 14133

716-492-0961 ext 1

TO PAY IN PERSON

1188 Eagle St Mon 9:00AM-1PM Wed noon-3PM (Jan only) Thurs 12-3PM (Jan only) & 6-8 Fri 9:00AM-1PM

Sat 9:00AM - Noon

Jaquish Daniel R Jaquish Sue A 389 Bray Rd Arcade, NY 14009

SWIS S/B/L ADDRESS & LEGAL DESCRIPTION & CK DIGIT

6.004-1-4.9 044200 Address: 389 Bray Rd Town of: Freedom

School: Yorkshire/pioneer

NYS Tax & Finance School District Code:

210 - 1 Family Res Parcel Acreage: 4.35

115.500

Account No. 1238 **Bank Code** 017

Estimated State Aid:

CNTY 21,300,484

TOWN 92,000

PROPERTY TAXPAYER'S BILL OF RIGHTS

The Total Assessed Value of this property is:

The Uniform Percentage of Value used to establish assessments in your municipality was: 100.00 The assessor estimates the Full Market Value of this property as of July 1, 2015 was: 115,500

If you feel your assessment is too high, you have the right to seek a reduction in the future. For further information, please talk to your assessor or go to www.cattco.org/real_property. Please note that the period for filing complaints on the above assessment has passed.

For more information, call your assessor at 716/492-0961

Value Tax Purpose Full Value Estimate Value Exemption Exemption Tax Purpose Full Value Estimate

PROPERTY TAX	<u>ES</u>		% Change From	Taxable Assessed Value or Units	Rates per \$1000	
Taxing Purpose		Total Tax Levy	Prior Year		or per Unit	Tax Amount
County Tax - 2017		54,596,538	2.2	115,500.00	12.854959	1,484.75
Town Tax - 2017		486,474	0.5	115,500.00	4.152014	479.56
Arcade Fire	TOTAL	45,669	-13.8	115,500.00	.542396	62.65
If 65 or over, and this is your primary residence, you may be						
eligible for a Sr. Citizen exemption. You must apply by 3/1.						

Property description(s): 16 06 03

PENALTY SCHEDULE	Penalty/Interest	<u>Amount</u>	Total Due
Due By: 01/31/2017	0.00	2,026.96	2,026.96
02/28/2017	20.27	2,026.96	2,047.23
03/31/2017	40.54	2,026.96	2,067.50

TOTAL TAXES DUE

\$2,026.96

Apply For Third Party Notification By: 12/15/2017

CHECK BOX [] AND RETURN ENTIRE BILL FOR RECEIPT

Bill No. 000630 2017 TOWN & COUNTY TAXES 044200 RECEIVER'S STUB 6.004-1-4.9 Town of: Freedom Pay By: 01/31/2017 Bank Code 017 0.00 2,026,96 2,026,96 School: Yorkshire/pioneer 02/28/2017 20.27 2,026.96 2,047.23 Property Address: TOTAL TAXES DUE 389 Bray Rd 03/31/2017 40.54 2,026.96 2,067.50 \$2,026.96

Jaquish Daniel R Jaquish Sue A 389 Bray Rd Arcade, NY 14009



* For Fiscal Year 01/01/2017 to 12/31/2017

* Warrant Date 01/01/2017

Bill No. Sequence No.

6.80

000631 645 1 of 1

Page No.

MAKE CHECKS PAYABLE TO:

Freedom Tax Collector 1188 Eagle Street POB 89 Sandusky, NY 14133

716-492-0961 ext 1

TO PAY IN PERSON

1188 Eagle St Mon 9:00AM-1PM Wed noon-3PM (Jan only) Thurs 12-3PM (Jan only) & 6-8 Fri 9:00AM-1PM

Sat 9:00AM - Noon

Jaremka Nicholas B 11031 Mcmurray Rd Freedom, NY 14065

SWIS S/B/L ADDRESS & LEGAL DESCRIPTION & CK DIGIT

044200 14.002-2-10

Address: 11031 McMurry Rd

Town of: Freedom

School: Yorkshire/pioneer

NYS Tax & Finance School District Code:

280 - Res Multiple Roll Sect. 1

Parcel Acreage:

Account No. 0763

Bank Code

Estimated State Aid: CNTY 21,300,484

70,600

100.00

70,600

TOWN 92,000

PROPERTY TAXPAYER'S BILL OF RIGHTS

The Total Assessed Value of this property is:

The **Uniform Percentage of Value** used to establish assessments in your municipality was: The assessor estimates the **Full Market Value** of this property **as of July 1, 2015 was:**

If you feel your assessment is too high, you have the right to seek a reduction in the future. For further information, please talk to your assessor or go to www.cattco.org/real_property. Please note that the period for filing complaints on the above assessment has passed.

Exemption Value Tax Purpose Full Value Estimate Exemption Value Tax Purpose Full Value Estimate

PROPERTY TAXES Taxing Purpose	<u>S</u>	Total Tax Levy	% Change From <u>Prior Year</u>	Taxable Assessed Value or Units	Rates per \$1000 or per Unit	Tax Amount
County Tax - 2017		54,596,538	2.2	70,600.00	12.854959	907.56
Town Tax - 2017		486,474	0.5	70,600.00	4.152014	293.13
Arcade Fire	TOTAL	45,669	-13.8	70,600.00	.542396	38.29
If 65 or over, and this is your primary residence, you may be						
eligible for a Sr. Citizen exemption. You must apply by 3/1.						

Property description(s): 05 06 03 Lot 12

For more information, call your assessor at 716/492-0961

Penalty/Interest	<u>Amount</u>	Total Due
0.00	1,238.98	1,238.98
12.39	1,238.98	1,251.37
24.78	1,238.98	1,263.76
	0.00 12.39	0.00 1,238.98 12.39 1,238.98

TOTAL TAXES DUE

\$1,238.98

Apply For Third Party Notification By: 12/15/2017

Taxes paid by _____CA CH

CHECK BOX [] AND RETURN ENTIRE BILL FOR RECEIPT

Bill No. 000631 2017 TOWN & COUNTY TAXES 044200 RECEIVER'S STUB 14.002-2-10 Freedom Town of: Pay By: 01/31/2017 **Bank Code** 0.00 1.238.98 1.238.98 School: Yorkshire/pioneer 02/28/2017 12.39 1,238.98 1,251.37 Property Address: TOTAL TAXES DUE 11031 McMurry Rd 03/31/2017 24.78 1,238.98 1,263.76 \$1,238.98

Jaremka Nicholas B 11031 Mcmurray Rd Freedom, NY 14065



* For Fiscal Year 01/01/2017 to 12/31/2017

* Warrant Date 01/01/2017

Bill No. Sequence No.

000632

Page No.

646 1 of 1

MAKE CHECKS PAYABLE TO:

Freedom Tax Collector 1188 Eagle Street POB 89 Sandusky, NY 14133

716-492-0961 ext 1

TO PAY IN PERSON

1188 Eagle St Mon 9:00AM-1PM Wed noon-3PM (Jan only) Thurs 12-3PM (Jan only) & 6-8

Fri 9:00AM-1PM Sat 9:00AM - Noon

Jaworski David A Jaworski Karen J 6 Lake Forest Pkwy Lancaster, NY 14086

SWIS S/B/L ADDRESS & LEGAL DESCRIPTION & CK DIGIT

22.002-3-4.12 044200

Address: 1553 Maple Grove Rd

Town of: Freedom

School: Yorkshire/pioneer

NYS Tax & Finance School District Code:

260 - Seasonal res Roll Sect. 1 **Parcel Dimensions:** 87.90 X 288.80

Account No.

Bank Code

CNTY 21,300,484 **Estimated State Aid:**

65,000

100.00

65,000

TOWN 92,000

PROPERTY TAXPAYER'S BILL OF RIGHTS

The Total Assessed Value of this property is:

The Uniform Percentage of Value used to establish assessments in your municipality was: The assessor estimates the Full Market Value of this property as of July 1, 2015 was:

If you feel your assessment is too high, you have the right to seek a reduction in the future. For further information, please talk to your assessor or go to www.cattco.org/real_property. Please note that the period for filing complaints on the above assessment has passed.

Value Tax Purpose Full Value Estimate Value Exemption Exemption Tax Purpose Full Value Estimate

PROPERTY TAXES Taxing Purpose	<u>S</u>	Total Tax Levy	% Change From Prior Year	Taxable Assessed Value or Units	Rates per \$1000 or per Unit	Tax Amount
Taxing Turpose		Total Tax Levy	THO Tear		or per cint	1 da 2 mount
County Tax - 2017		54,596,538	2.2	65,000.00	12.854959	835.57
Town Tax - 2017		486,474	0.5	65,000.00	4.152014	269.88
Famersville Fire	TOTAL	18,920	-6.8	65,000.00	.922197	59.94
If 65 or over, and this is your primary residence, you may be						
eligible for a Sr. Citizen exemption. You must apply by 3/1.						
For more information, call your assessor at 716/492-0961						

Property description(s): 01/02 06 04

PENALTY SCHEDULE	renaity/interest	Amount	Total Due
Due By: 01/31/2017	0.00	1,165.39	1,165.39
02/28/2017	11.65	1,165.39	1,177.04
03/31/2017	23.31	1,165.39	1,188.70

TOTAL TAXES DUE

\$1,165.39

Apply For Third Party Notification By: 12/15/2017

CHECK BOX [] AND RETURN ENTIRE BILL FOR RECEIPT

Bill No. 000632 2017 TOWN & COUNTY TAXES 044200 22.002-3-4.12 RECEIVER'S STUB Town of: Freedom Pay By: 01/31/2017 **Bank Code** 0.00 1.165.39 1.165.39 School: Yorkshire/pioneer 02/28/2017 11.65 1,165.39 1,177.04 Property Address: TOTAL TAXES DUE 1553 Maple Grove Rd 03/31/2017 1,165.39 1,188.70 23.31 \$1,165.39

Jaworski David A Jaworski Karen J 6 Lake Forest Pkwv Lancaster, NY 14086



* For Fiscal Year 01/01/2017 to 12/31/2017

* Warrant Date 01/01/2017

Bill No. Sequence No.

000633

Page No.

647

1 of 1

Roll Sect. 1

MAKE CHECKS PAYABLE TO:

Freedom Tax Collector 1188 Eagle Street POB 89 Sandusky, NY 14133

716-492-0961 ext 1

TO PAY IN PERSON

Sat 9:00AM - Noon

1188 Eagle St Mon 9:00AM-1PM Wed noon-3PM (Jan only) Thurs 12-3PM (Jan only) & 6-8 Fri 9:00AM-1PM

Jay Timberlands, LLC 245 North St Arcade, NY 14009

SWIS S/B/L ADDRESS & LEGAL DESCRIPTION & CK DIGIT

14.004-1-6 044200 Address: Moore Rd Town of: Freedom

Yorkshire/pioneer School:

NYS Tax & Finance School District Code:

312 - Vac w/imprv Parcel Acreage: 180.78

176,200

100.00

176,200

Account No. 0647

Bank Code

Estimated State Aid:

CNTY 21,300,484

TOWN 92,000

PROPERTY TAXPAYER'S BILL OF RIGHTS

The Total Assessed Value of this property is:

The Uniform Percentage of Value used to establish assessments in your municipality was: The assessor estimates the Full Market Value of this property as of July 1, 2015 was:

If you feel your assessment is too high, you have the right to seek a reduction in the future. For further information, please talk to your assessor or go to www.cattco.org/real_property. Please note that the period for filing complaints

on the above assessment has passed.

For more information, call your assessor at 716/492-0961

Value Tax Purpose Full Value Estimate Value Exemption Exemption Tax Purpose Full Value Estimate

PROPERTY TAXES Taxing Purpose		Total Tax Levy	% Change From <u>Prior Year</u>	Taxable Assessed Value or Units	Rates per \$1000 or per Unit	Tax Amount
County Tax - 2017		54,596,538	2.2	176,200.00	12.854959	2,265.04
Town Tax - 2017		486,474	0.5	176,200.00	4.152014	731.58
Arcade Fire	TOTAL	45,669	-13.8	176,200.00	.542396	95.57
If 65 or over, and this is your primary residence, you may be						
eligible for a Sr. Citizen exemption. You must apply by 3/1.						

Property description(s): 20 06 03

PENALTY SCHEDULE	Penaity/Interest	<u>Amount</u>	<u> 1 otai Due</u>
Due By: 01/31/2017	0.00	3,092.19	3,092.19
02/28/2017	30.92	3,092.19	3,123.11
03/31/2017	61.84	3,092.19	3,154.03

TOTAL TAXES DUE

\$3,092.19

Apply For Third Party Notification By: 12/15/2017

CHECK BOX [] AND RETURN ENTIRE BILL FOR RECEIPT

Bill No. 000633 2017 TOWN & COUNTY TAXES 044200 RECEIVER'S STUB 14.004-1-6 Freedom Town of: Pay By: 01/31/2017 **Bank Code** 0.00 3.092.19 3.092.19 School: Yorkshire/pioneer 02/28/2017 30.92 3,092.19 3,123.11 Property Address: TOTAL TAXES DUE Moore Rd 03/31/2017 61.84 3,092.19 3,154.03 \$3,092.19

Jay Timberlands, LLC 245 North St Arcade, NY 14009



* For Fiscal Year 01/01/2017 to 12/31/2017

* Warrant Date 01/01/2017

Bill No. Sequence No.

000634 648

Page No.

1 of 1

MAKE CHECKS PAYABLE TO:

Freedom Tax Collector 1188 Eagle Street POB 89

716-492-0961 ext 1

Sandusky, NY 14133

TO PAY IN PERSON

Sat 9:00AM - Noon

1188 Eagle St Mon 9:00AM-1PM Wed noon-3PM (Jan only) Thurs 12-3PM (Jan only) & 6-8 Fri 9:00AM-1PM

Jednat Mark 1461 Pratt Rd Freedom, NY 14065 SWIS S/B/L ADDRESS & LEGAL DESCRIPTION & CK DIGIT

14.005-2-48 044200 Address: 1461 Pratt Rd Town of: Freedom

Yorkshire/pioneer School:

NYS Tax & Finance School District Code: 210 - 1 Family Res Roll Sect. 1

Parcel Dimensions: 115.00 X 161.71 Account No. 0575 **Bank Code** 012

Estimated State Aid:

97,600

100.00

97,600

CNTY 21,300,484

TOWN 92,000

PROPERTY TAXPAYER'S BILL OF RIGHTS

The Total Assessed Value of this property is:

The Uniform Percentage of Value used to establish assessments in your municipality was: The assessor estimates the Full Market Value of this property as of July 1, 2015 was:

If you feel your assessment is too high, you have the right to seek a reduction in the future. For further information, please talk to your assessor or go to www.cattco.org/real_property. Please note that the period for filing complaints

on the above assessment has passed.

For more information, call your assessor at 716/492-0961

Value Tax Purpose Full Value Estimate Value Exemption Exemption Tax Purpose Full Value Estimate

PROPERTY TAX	<u>ES</u>		% Change From	Taxable Assessed Value or Units	Rates per \$1000	
Taxing Purpose		Total Tax Levy	Prior Year		or per Unit	Tax Amount
County Tax - 2017		54,596,538	2.2	97,600.00	12.854959	1,254.64
Town Tax - 2017		486,474	0.5	97,600.00	4.152014	405.24
Arcade Fire	TOTAL	45,669	-13.8	97,600.00	.542396	52.94
Light	TOTAL	2,500	0.0	97,600.00	.249813	24.38
If 65 or over, and this is your primary residence, you may be						
eligible for a Sr. Citizen exemption. You must apply by 3/1.						

Property description(s): 38 06 03

PENALTY SCHEDULE	renaity/interest	Amount	Total Due
Due By: 01/31/2017	0.00	1,737.20	1,737.20
02/28/2017	17.37	1,737.20	1,754.57
03/31/2017	34.74	1,737.20	1,771.94

TOTAL TAXES DUE

\$1,737.20

Apply For Third Party Notification By: 12/15/2017

CHECK BOX [] AND RETURN ENTIRE BILL FOR RECEIPT

Bill No. 000634 2017 TOWN & COUNTY TAXES 044200 14.005-2-48 RECEIVER'S STUB Town of: Freedom Pay By: 01/31/2017 Bank Code 012 0.00 1,737,20 1,737.20 School: Yorkshire/pioneer 02/28/2017 17.37 1,737.20 1,754.57 1461 Pratt Rd Property Address: TOTAL TAXES DUE 03/31/2017 34.74 1.737.20 1,771.94 \$1,737.20

Jednat Mark 1461 Pratt Rd Freedom, NY 14065



* For Fiscal Year 01/01/2017 to 12/31/2017

* Warrant Date 01/01/2017

Bill No. Sequence No.

000635 649

Page No.

1 of 1

MAKE CHECKS PAYABLE TO:

Freedom Tax Collector 1188 Eagle Street POB 89 Sandusky, NY 14133

716-492-0961 ext 1

TO PAY IN PERSON

1188 Eagle St Mon 9:00AM-1PM Wed noon-3PM (Jan only) Thurs 12-3PM (Jan only) & 6-8

Fri 9:00AM-1PM Sat 9:00AM - Noon

Jeffrey R. Edmunds Revocable T

2153 Edmunds Rd Freedom, NY 14065 SWIS S/B/L ADDRESS & LEGAL DESCRIPTION & CK DIGIT

13.004-1-4.1 044200

Address: 2075 Edmunds Rd

Town of: Freedom

School: Yorkshire/pioneer

NYS Tax & Finance School District Code:

292,200

100.00

113 - Cattle farm Roll Sect. 1

206.45

Parcel Acreage:

Account No. 0202

Estimated State Aid:

Bank Code

CNTY 21,300,484

TOWN 92,000

PROPERTY TAXPAYER'S BILL OF RIGHTS

The Total Assessed Value of this property is:

The Uniform Percentage of Value used to establish assessments in your municipality was:

The assessor estimates the Full Market Value of this property as of July 1, 2015 was:

292,200 If you feel your assessment is too high, you have the right to seek a reduction in the future. For further information, please talk to your assessor or go to www.cattco.org/real_property. Please note that the period for filing complaints

on the above assessment has passed.

Value Tax Purpose Full Value Estimate Value Exemption Exemption Tax Purpose Full Value Estimate Ag Bldg 20,000 CO/TOWN/SCH 20,000

PROPERTY TAXE Taxing Purpose	<u>s</u>	Total Tax Levy	% Change From <u>Prior Year</u>	Taxable Assessed Value or Units	Rates per \$1000 or per Unit	Tax Amount
County Tax - 2017		54,596,538	2.2	272,200.00	12.854959	3,499.12
Town Tax - 2017		486,474	0.5	272,200.00	4.152014	1,130.18
School Relevy						3,607.51
Delevan Fire	TOTAL	10,000	0.0	292,200.00	.422232	123.38
If 65 or over, and this is your primary residence, you may be						

eligible for a Sr. Citizen exemption. You must apply by 3/1. For more information, call your assessor at 716/492-0961

MAY BE SUBJECT TO PAYMENT UNDER RPTL 483 UNTIL 2019

Property description(s): 11/12/19/20 06 04

Penalty/Interest	<u>Amount</u>	Total Due
0.00	8,360.19	8,360.19
83.60	8,360.19	8,443.79
167.20	8,360.19	8,527.39
	0.00 83.60	0.00 8,360.19 83.60 8,360.19

TOTAL TAXES DUE

\$8,360.19

Apply For Third Party Notification By: 12/15/2017

CHECK BOX [] AND RETURN ENTIRE BILL FOR RECEIPT

2017 TOWN & COUNTY TAXES RECEIVER'S STUB

Pay By: 01/31/2017 0.00 8,360.19 02/28/2017 83.60 8,360.19 03/31/2017 167.20 8,360.19 8,360.19 8,443.79 8,527.39

044200 13.004-1-4.1

Bank Code

Bill No.

TOTAL TAXES DUE

\$8,360.19

000635

Jeffrey R. Edmunds Revocable T 2153 Edmunds Rd Freedom, NY 14065

Freedom

Yorkshire/pioneer

2075 Edmunds Rd

Town of:

School:

Property Address:



* For Fiscal Year 01/01/2017 to 12/31/2017

* Warrant Date 01/01/2017

Bill No. Sequence No.

000636 650 1 of 1

Page No.

MAKE CHECKS PAYABLE TO:

Freedom Tax Collector 1188 Eagle Street POB 89 Sandusky, NY 14133

716-492-0961 ext 1

Exemption

TO PAY IN PERSON

1188 Eagle St Mon 9:00AM-1PM Wed noon-3PM (Jan only) Thurs 12-3PM (Jan only) & 6-8

Fri 9:00AM-1PM Sat 9:00AM - Noon

Jerge Allen R PO Box 95 Machias, NY 14101 SWIS S/B/L ADDRESS & LEGAL DESCRIPTION & CK DIGIT

22.002-2-6 044200

Address: 2152 Delevan-Elton Rd

Town of: Freedom

School: Yorkshire/pioneer

NYS Tax & Finance School District Code:

59,000

100.00

59,000

210 - 1 Family Res Roll Sect. 1

1.00

Parcel Acreage:

Account No.

Bank Code

Estimated State Aid:

CNTY 21,300,484

TOWN 92,000

PROPERTY TAXPAYER'S BILL OF RIGHTS

The Total Assessed Value of this property is:

The Uniform Percentage of Value used to establish assessments in your municipality was: The assessor estimates the Full Market Value of this property as of July 1, 2015 was:

Tax Purpose

If you feel your assessment is too high, you have the right to seek a reduction in the future. For further information, please talk to your assessor or go to www.cattco.org/real_property. Please note that the period for filing complaints

on the above assessment has passed.

For more information, call your assessor at 716/492-0961

Value

Full Value Estimate Value Exemption Tax Purpose Full Value Estimate

PROPERTY TAXES	<u>S</u>		% Change From	Taxable Assessed Value or Units	Rates per \$1000	
Taxing Purpose		Total Tax Levy	Prior Year	Tulium 1 1 1 1 1 1 1 1 1 1 1 1 1 1 1 1 1 1 1	or per Unit	Tax Amount
County Tax - 2017		54,596,538	2.2	59,000.00	12.854959	758.44
Town Tax - 2017		486,474	0.5	59,000.00	4.152014	244.97
Delevan Fire	TOTAL	10,000	0.0	59,000.00	.422232	24.91
If 65 or over, and this is your primary residence, you may be						
eligible for a Sr. Citiz	en exemption.	You must apply by 3/1.				

Property description(s): 09 06 04

PENALI	Y SCHEDULE	renaity/interest	Amount	Total Due
Due By:	01/31/2017	0.00	1,028.32	1,028.32
	02/28/2017	10.28	1,028.32	1,038.60
	03/31/2017	20.57	1,028.32	1,048.89

TOTAL TAXES DUE

\$1,028.32

Apply For Third Party Notification By: 12/15/2017

Freedom

Yorkshire/pioneer

2152 Delevan-Elton Rd

CHECK BOX [] AND RETURN ENTIRE BILL FOR RECEIPT

2017 TOWN & COUNTY TAXES RECEIVER'S STUB

Pay By: 01/31/2017

03/31/2017

10.28 1,028.32 20.57 1,028.32 044200

000636 22.002-2-6

Bank Code 0.00 1.028.32 1.028.32 02/28/2017

1,038.60 1,048.89

Bill No.

TOTAL TAXES DUE \$1,028.32

Jerge Allen R PO Box 95 Machias, NY 14101

Property Address:

Town of:

School:



* For Fiscal Year 01/01/2017 to 12/31/2017

* Warrant Date 01/01/2017

Bill No. Sequence No.

Page No.

000637 651

Roll Sect. 1

651 1 of 1

MAKE CHECKS PAYABLE TO:

Freedom Tax Collector 1188 Eagle Street POB 89 Sandusky, NY 14133

716-492-0961 ext 1

TO PAY IN PERSON

1188 Eagle St Mon 9:00AM-1PM Wed noon-3PM (Jan only) Thurs 12-3PM (Jan only) & 6-8 Fri 9:00AM-1PM

Fri 9:00AM-1PM Sat 9:00AM - Noon

Johnson Michael 844 Hughes Rd Arcade, NY 14009

SWIS S/B/L ADDRESS & LEGAL DESCRIPTION & CK DIGIT

044200 6.003-5-9.1 Address: 844 Hughes Rd **Town of:** Freedom

School: Yorkshire/pioneer

NYS Tax & Finance School District Code:

85,200

100.00

85,200

210 - 1 Family Res

Parcel Acreage: 1.25

Account No. 0276

Bank Code 017

Estimated State Aid:

CNTY 21,300,484

TOWN 92,000

PROPERTY TAXPAYER'S BILL OF RIGHTS

The Total Assessed Value of this property is:

The **Uniform Percentage of Value** used to establish assessments in your municipality was:

The assessor estimates the **Full Market Value** of this property **as of July 1, 2015 was:**

If you feel your assessment is too high, you have the right to seek a reduction in the future. For further information, please talk to your assessor or go to www.cattco.org/real_property. Please note that the period for filing complaints on the above assessment has passed.

Exemption Value Tax Purpose Full Value Estimate Exemption Value Tax Purpose Full Value Estimate

PROPERTY TAXI Taxing Purpose	<u>ES</u>	Total Tax Levy	% Change From <u>Prior Year</u>	Taxable Assessed Value or Units	Rates per \$1000 or per Unit	Tax Amount
County Tax - 2017		54.596.538	2.2	85.200.00	12.854959	1.095.24
Town Tax - 2017		486,474	0.5	85,200.00	4.152014	353.75
Arcade Fire	TOTAL	45,669	-13.8	85,200.00	.542396	46.21
If 65 or over, and this is your primary residence, you may be						
eligible for a Sr. Citizen exemption. You must apply by 3/1.						
For more information, call your assessor at 716/492-0961						

Property description(s): 31 06 03

PENALTY SCHEDULE	Penaity/Interest	Amount	Total Due
Due By: 01/31/2017	0.00	1,495.20	1,495.20
02/28/2017	14.95	1,495.20	1,510.15
03/31/2017	29.90	1,495.20	1,525.10

TOTAL TAXES DUE

\$1,495.20

Apply For Third Party Notification By: 12/15/2017

Taxes paid by _____CA CF

CHECK BOX [] AND RETURN ENTIRE BILL FOR RECEIPT

Bill No. 2017 TOWN & COUNTY TAXES 000637 044200 RECEIVER'S STUB 6.003-5-9.1 Freedom Town of: Pay By: 01/31/2017 Bank Code 017 0.00 1,495.20 1,495.20 School: Yorkshire/pioneer 02/28/2017 14.95 1,495.20 1,510.15 Property Address: 844 Hughes Rd TOTAL TAXES DUE 03/31/2017 29.90 1,495.20 1,525.10 \$1,495.20

Johnson Michael 844 Hughes Rd Arcade, NY 14009



* For Fiscal Year 01/01/2017 to 12/31/2017

* Warrant Date 01/01/2017

Bill No. Sequence No.

000638

Page No. 1 of 1

652

MAKE CHECKS PAYABLE TO:

Freedom Tax Collector 1188 Eagle Street POB 89 Sandusky, NY 14133

716-492-0961 ext 1

TO PAY IN PERSON

Sat 9:00AM - Noon

1188 Eagle St Mon 9:00AM-1PM Wed noon-3PM (Jan only) Thurs 12-3PM (Jan only) & 6-8 Fri 9:00AM-1PM

Jones Catherine Grube Kellie 1608 Cheney Rd Freedom, NY 14065

SWIS S/B/L ADDRESS & LEGAL DESCRIPTION & CK DIGIT

14.001-1-6.1 044200 Address: 1608 Cheney Rd Town of: Freedom

School: Yorkshire/pioneer

NYS Tax & Finance School District Code:

210 - 1 Family Res Roll Sect. 1 4.46

Parcel Acreage: Account No.

Bank Code

CNTY 21,300,484 **Estimated State Aid:**

TOWN 92,000

PROPERTY TAXPAYER'S BILL OF RIGHTS The Total Assessed Value of this property is:

85,700 The Uniform Percentage of Value used to establish assessments in your municipality was: 100.00 The assessor estimates the Full Market Value of this property as of July 1, 2015 was: 85,700

If you feel your assessment is too high, you have the right to seek a reduction in the future. For further information, please talk to your assessor or go to www.cattco.org/real_property. Please note that the period for filing complaints on the above assessment has passed.

Value Tax Purpose Full Value Estimate Value Exemption Exemption Tax Purpose Full Value Estimate

PROPERTY TAXI	ES		% Change From	Taxable Assessed Value or Units	Rates per \$1000	
Taxing Purpose		Total Tax Levy	Prior Year	Tunusci i zisesseu Vuitue or einius	or per Unit	Tax Amount
County Tax - 2017		54,596,538	2.2	85,700.00	12.854959	1,101.67
Town Tax - 2017		486,474	0.5	85,700.00	4.152014	355.83
Arcade Fire	TOTAL	45,669	-13.8	85,700.00	.542396	46.48
If 65 or over, and this is your primary residence, you may be						
eligible for a Sr. Citizen exemption. You must apply by 3/1.						
For more information, call your assessor at 716/492-0961						

Property description(s): 06 06 04

PENALTY SO	CHEDULE	Penaity/Interest	Amount	Total Due
Due By: 01/3	1/2017	0.00	1,503.98	1,503.98
02/2	8/2017	15.04	1,503.98	1,519.02
03/3	1/2017	30.08	1,503.98	1,534.06

TOTAL TAXES DUE

\$1,503.98

Apply For Third Party Notification By: 12/15/2017

CHECK BOX [] AND RETURN ENTIRE BILL FOR RECEIPT

Bill No. 000638 2017 TOWN & COUNTY TAXES 044200 14.001-1-6.1 RECEIVER'S STUB Freedom Town of: Pay By: 01/31/2017 **Bank Code** 0.00 1,503.98 1,503.98 School: Yorkshire/pioneer 02/28/2017 15.04 1,503.98 1,519.02 Property Address: 1608 Cheney Rd TOTAL TAXES DUE 03/31/2017 30.08 1,503.98 1,534.06 \$1,503.98

Jones Catherine Grube Kellie 1608 Cheney Rd Freedom, NY 14065



* For Fiscal Year 01/01/2017 to 12/31/2017

* Warrant Date 01/01/2017

Bill No. Sequence No.

000639 653

Page No. 1 of 1

MAKE CHECKS PAYABLE TO:

Freedom Tax Collector 1188 Eagle Street POB 89 Sandusky, NY 14133

716-492-0961 ext 1

TO PAY IN PERSON

1188 Eagle St Mon 9:00AM-1PM Wed noon-3PM (Jan only) Thurs 12-3PM (Jan only) & 6-8

Fri 9:00AM-1PM Sat 9:00AM - Noon

Jones Christopher Jones Sandra 3229 West Over Ave Yorkshire, NY 14173 SWIS S/B/L ADDRESS & LEGAL DESCRIPTION & CK DIGIT

5.004-1-28 044200

Address: 11537 Brown School House Rd

Town of: Freedom

School: Yorkshire/pioneer

NYS Tax & Finance School District Code:

322 - Rural vac>10 Roll Sect. 1

Parcel Acreage: Account No. 0300

182.97

Bank Code

CNTY 21,300,484 **Estimated State Aid:** 120,500

100.00

120,500

TOWN 92,000

PROPERTY TAXPAYER'S BILL OF RIGHTS

The Total Assessed Value of this property is:

The Uniform Percentage of Value used to establish assessments in your municipality was: The assessor estimates the Full Market Value of this property as of July 1, 2015 was:

If you feel your assessment is too high, you have the right to seek a reduction in the future. For further information, please talk to your assessor or go to www.cattco.org/real_property. Please note that the period for filing complaints on the above assessment has passed.

For more information, call your assessor at 716/492-0961

Value Tax Purpose Full Value Estimate Value Exemption Exemption Tax Purpose Full Value Estimate

PROPERTY TAX Taxing Purpose	<u>ŒS</u>	Total Tax Levy	% Change From <u>Prior Year</u>	Taxable Assessed Value or Units	Rates per \$1000 or per Unit	Tax Amount
County Tax - 2017		54,596,538	2.2	120,500.00	12.854959	1,549.02
Town Tax - 2017		486,474	0.5	120,500.00	4.152014	500.32
Arcade Fire	TOTAL	45,669	-13.8	120,500.00	.542396	65.36
If 65 or over, and t	his is your prima	ary residence, you may be				
eligible for a Sr. Ci	itizen exemption	. You must apply by 3/1.				

Property description(s): 15 06 03

renaity/interest	Amount	Total Due
0.00	2,114.70	2,114.70
21.15	2,114.70	2,135.85
42.29	2,114.70	2,156.99
	0.00 21.15	0.00 2,114.70 21.15 2,114.70

TOTAL TAXES DUE

\$2,114.70

Apply For Third Party Notification By: 12/15/2017

CHECK BOX [] AND RETURN ENTIRE BILL FOR RECEIPT

Bill No. 000639 2017 TOWN & COUNTY TAXES 044200 RECEIVER'S STUB 5.004-1-28 Town of: Freedom Pay By: 01/31/2017 **Bank Code** 0.00 2.114.70 2.114.70 School: Yorkshire/pioneer 02/28/2017 21.15 2,114.70 2,135.85 Property Address: 11537 Brown School House Rd TOTAL TAXES DUE 03/31/2017 42.29 2,114.70 2,156.99 \$2,114.70

Jones Christopher Jones Sandra 3229 West Over Ave Yorkshire, NY 14173



* For Fiscal Year 01/01/2017 to 12/31/2017

* Warrant Date 01/01/2017

Bill No. Sequence No.

000640 654 1 of 1

Page No.

MAKE CHECKS PAYABLE TO:

Freedom Tax Collector 1188 Eagle Street POB 89 Sandusky, NY 14133

716-492-0961 ext 1

TO PAY IN PERSON

1188 Eagle St Mon 9:00AM-1PM Wed noon-3PM (Jan only) Thurs 12-3PM (Jan only) & 6-8

Fri 9:00AM-1PM Sat 9:00AM - Noon

Jones Christopher J Jones Christie A

11892 Brown School House Rd

Freedom, NY 14065

SWIS S/B/L ADDRESS & LEGAL DESCRIPTION & CK DIGIT

6.003-1-34.2 044200

Address: 11892 Brown School House Rd

Town of: Freedom

Yorkshire/pioneer School:

NYS Tax & Finance School District Code:

210 - 1 Family Res Roll Sect. 1

Parcel Acreage: 2.55

136,100

100.00

136,100

Account No. 1069 **Bank Code** 012

Estimated State Aid:

CNTY 21,300,484

TOWN 92,000

PROPERTY TAXPAYER'S BILL OF RIGHTS

The Total Assessed Value of this property is:

The Uniform Percentage of Value used to establish assessments in your municipality was: The assessor estimates the Full Market Value of this property as of July 1, 2015 was:

If you feel your assessment is too high, you have the right to seek a reduction in the future. For further information, please talk to your assessor or go to www.cattco.org/real_property. Please note that the period for filing complaints

on the above assessment has passed.

For more information, call your assessor at 716/492-0961

Value Tax Purpose Full Value Estimate Value Exemption Exemption Tax Purpose Full Value Estimate

PROPERTY TAX Taxing Purpose	ŒS.	Total Tax Levy	% Change From <u>Prior Year</u>	Taxable Assessed Value or Units	Rates per \$1000 or per Unit	Tax Amount
County Tax - 2017		54,596,538	2.2	136,100.00	12.854959	1,749.56
Town Tax - 2017		486,474	0.5	136,100.00	4.152014	565.09
Arcade Fire	TOTAL	45,669	-13.8	136,100.00	.542396	73.82
If 65 or over, and the	his is your prima	ary residence, you may be				
eligible for a Sr. Ci	itizen exemption	. You must apply by 3/1.				

Property description(s): 08 06 04

PENALTY SCHEDULE	Penaity/Interest	<u>Amount</u>	Total Due
Due By: 01/31/2017	0.00	2,388.47	2,388.47
02/28/2017	23.88	2,388.47	2,412.35
03/31/2017	47.77	2,388.47	2,436.24

TOTAL TAXES DUE

\$2,388.47

Apply For Third Party Notification By: 12/15/2017

CHECK BOX [] AND RETURN ENTIRE BILL FOR RECEIPT

Bill No. 000640 2017 TOWN & COUNTY TAXES 044200 6.003-1-34.2 RECEIVER'S STUB Town of: Freedom Pay By: 01/31/2017 Bank Code 012 0.00 2,388,47 2,388,47 School: Yorkshire/pioneer 02/28/2017 23.88 2,388.47 2,412.35 Property Address: 11892 Brown School House Rd TOTAL TAXES DUE 03/31/2017 47.77 2,388.47 2,436.24 \$2,388.47

Jones Christopher J Jones Christie A 11892 Brown School House Rd Freedom, NY 14065



* For Fiscal Year 01/01/2017 to 12/31/2017

* Warrant Date 01/01/2017

Bill No. Sequence No.

000641

Page No. 1 of 1

655

MAKE CHECKS PAYABLE TO:

Freedom Tax Collector 1188 Eagle Street POB 89 Sandusky, NY 14133

1188 Eagle St Mon 9:00AM-1PM Wed noon-3PM (Jan only) Thurs 12-3PM (Jan only) & 6-8

TO PAY IN PERSON

Fri 9:00AM-1PM Sat 9:00AM - Noon

716-492-0961 ext 1

Jones Lois S Mary Phillipson

11459 Brown School House Rd

Freedom, NY 14065

SWIS S/B/L ADDRESS & LEGAL DESCRIPTION & CK DIGIT

13.002-1-9.1 044200

Address: 11459 Brown School House Rd

Town of: Freedom

School: Yorkshire/pioneer

NYS Tax & Finance School District Code:

96,900

100.00

96,900

210 - 1 Family Res Roll Sect. 1

Parcel Acreage:

1.90

Account No.

Bank Code

Estimated State Aid:

CNTY 21,300,484

TOWN 92,000

PROPERTY TAXPAYER'S BILL OF RIGHTS

The Total Assessed Value of this property is:

The Uniform Percentage of Value used to establish assessments in your municipality was: The assessor estimates the Full Market Value of this property as of July 1, 2015 was:

If you feel your assessment is too high, you have the right to seek a reduction in the future. For further information, please talk to your assessor or go to www.cattco.org/real_property. Please note that the period for filing complaints

on the above assessment has passed.

Value Tax Purpose Full Value Estimate Value Exemption Exemption Tax Purpose Full Value Estimate

PROPERTY TAX	<u>ŒS</u>		% Change From	Taxable Assessed Value or Units	Rates per \$1000	
Taxing Purpose		Total Tax Levy	Prior Year		or per Unit	Tax Amount
County Tax - 2017		54,596,538	2.2	96,900.00	12.854959	1,245.65
Town Tax - 2017		486,474	0.5	96,900.00	4.152014	402.33
Arcade Fire	TOTAL	45,669	-13.8	96,900.00	.542396	52.56
If 65 or over, and the	his is your prima	ry residence, you may be				
eligible for a Sr. Ci	tizen exemption	You must apply by 3/1				

Property description(s): 14 06 04

For more information, call your assessor at 716/492-0961

PENALTY SCHEDULE	Penalty/Interest	<u>Amount</u>	Total Due
Due By: 01/31/2017	0.00	1,700.54	1,700.54
02/28/2017	17.01	1,700.54	1,717.55
03/31/2017	34.01	1,700.54	1,734.55

TOTAL TAXES DUE

17.01

34.01

\$1,700.54

Apply For Third Party Notification By: 12/15/2017

CHECK BOX [] AND RETURN ENTIRE BILL FOR RECEIPT

2017 TOWN & COUNTY TAXES RECEIVER'S STUB

Bill No.

000641 044200 13.002-1-9.1

Town of: Freedom School:

Property Address:

Yorkshire/pioneer 11459 Brown School House Rd Pay By: 01/31/2017 0.00

02/28/2017

03/31/2017

1,700.54 1,700.54 1,700.54

1,700.54 1,717.55 1,734.55

Bank Code TOTAL TAXES DUE

\$1,700.54

Jones Lois S Mary Phillipson 11459 Brown School House Rd Freedom, NY 14065



* For Fiscal Year 01/01/2017 to 12/31/2017

* Warrant Date 01/01/2017

Bill No. Sequence No.

2.18

000642 656

Page No. 1 of 1

MAKE CHECKS PAYABLE TO:

Freedom Tax Collector 1188 Eagle Street POB 89 Sandusky, NY 14133

716-492-0961 ext 1

TO PAY IN PERSON

1188 Eagle St Mon 9:00AM-1PM Wed noon-3PM (Jan only) Thurs 12-3PM (Jan only) & 6-8

Fri 9:00AM-1PM Sat 9:00AM - Noon

Jones Meldon B III 250 Baker Ave Lake Helen, FL 32744

SWIS S/B/L ADDRESS & LEGAL DESCRIPTION & CK DIGIT

13.002-1-10 044200

Address: 11635 Brown School House Rd

Town of: Freedom

School: Yorkshire/pioneer

NYS Tax & Finance School District Code:

14.000

100.00

14,000

312 - Vac w/imprv Roll Sect. 1

Parcel Acreage: Account No.

Estimated State Aid:

Bank Code

CNTY 21,300,484

TOWN 92,000

PROPERTY TAXPAYER'S BILL OF RIGHTS

The Total Assessed Value of this property is:

The Uniform Percentage of Value used to establish assessments in your municipality was:

The assessor estimates the Full Market Value of this property as of July 1, 2015 was:

If you feel your assessment is too high, you have the right to seek a reduction in the future. For further information, please talk to your assessor or go to www.cattco.org/real_property. Please note that the period for filing complaints on the above assessment has passed.

Value Tax Purpose Full Value Estimate Value Exemption Exemption Tax Purpose Full Value Estimate

PROPERTY TAX Taxing Purpose	<u>ES</u>	<u>Total Tax Levy</u>	% Change From <u>Prior Year</u>	Taxable Assessed Value or Units	Rates per \$1000 or per Unit	Tax Amount
County Tax - 2017		54,596,538	2.2	14,000.00	12.854959	179.97
Town Tax - 2017		486,474	0.5	14,000.00	4.152014	58.13
Arcade Fire	TOTAL	45,669	-13.8	14,000.00	.542396	7.59
If 65 or over, and this is your primary residence, you may be						
eligible for a Sr. Citizen exemption. You must apply by 3/1.						
For more information, call your assessor at 716/492-0961						

Property description(s): 14 06 04

Penaity/Interest	Amount	<u> 1 otai Due</u>
0.00	245.69	245.69
2.46	245.69	248.15
4.91	245.69	250.60
	0.00 2.46	0.00 245.69 2.46 245.69

TOTAL TAXES DUE

\$245.69

Apply For Third Party Notification By: 12/15/2017

CHECK BOX [] AND RETURN ENTIRE BILL FOR RECEIPT

Bill No. 000642 2017 TOWN & COUNTY TAXES 044200 13.002-1-10 RECEIVER'S STUB Town of: Freedom Pay By: 01/31/2017 **Bank Code** 0.00 245.69 245.69 School: Yorkshire/pioneer 02/28/2017 2.46 245.69 248.15 Property Address: 11635 Brown School House Rd TOTAL TAXES DUE 03/31/2017 4.91 245.69 250.60 \$245.69

Jones Meldon B III 250 Baker Ave Lake Helen, FL 32744



* For Fiscal Year 01/01/2017 to 12/31/2017

Bill No. Sequence No.

000643

Page No.

657 1 of 1

MAKE CHECKS PAYABLE TO:

* Warrant Date 01/01/2017

Freedom Tax Collector 1188 Eagle Street POB 89 Sandusky, NY 14133

716-492-0961 ext 1

TO PAY IN PERSON

Sat 9:00AM - Noon

1188 Eagle St Mon 9:00AM-1PM Wed noon-3PM (Jan only) Thurs 12-3PM (Jan only) & 6-8 Fri 9:00AM-1PM

Jones Motocross, LLC Calvin Kowalski 74 Livingston St Lancaster, NY 14086

SWIS S/B/L ADDRESS & LEGAL DESCRIPTION & CK DIGIT

044200 6.003-3-4.1

Address: Sparks Rd (Off)

Town of: Freedom

School: Yorkshire/pioneer

NYS Tax & Finance School District Code:

322 - Rural vac>10 Roll Sect. 1 Parcel Acreage: 28.77

34,900

100.00

34,900

Account No.

Bank Code

CNTY 21,300,484 **Estimated State Aid:**

TOWN 92,000

PROPERTY TAXPAYER'S BILL OF RIGHTS

The Total Assessed Value of this property is:

The Uniform Percentage of Value used to establish assessments in your municipality was: The assessor estimates the Full Market Value of this property as of July 1, 2015 was:

If you feel your assessment is too high, you have the right to seek a reduction in the future. For further information, please talk to your assessor or go to www.cattco.org/real_property. Please note that the period for filing complaints

on the above assessment has passed.

For more information, call your assessor at 716/492-0961

Value Tax Purpose Full Value Estimate Value Exemption Exemption Tax Purpose Full Value Estimate

PROPERTY TAX Taxing Purpose		Total Tax Levy	% Change From <u>Prior Year</u>	Taxable Assessed Value or Units	Rates per \$1000 or per Unit	Tax Amount
County Tax - 2017	7	54,596,538	2.2	34,900.00	12.854959	448.64
Town Tax - 2017		486,474	0.5	34,900.00	4.152014	144.91
Arcade Fire	TOTAL	45,669	-13.8	34,900.00	.542396	18.93
If 65 or over, and this is your primary residence, you may be						
eligible for a Sr. C	Citizen exemption	You must apply by 3/1.				

Property description(s): 39 06 03

Penalty/Interest	<u>Amount</u>	Total Due
0.00	612.48	612.48
6.12	612.48	618.60
12.25	612.48	624.73
	0.00 6.12	0.00 612.48 6.12 612.48

TOTAL TAXES DUE


\$612.48

Apply For Third Party Notification By: 12/15/2017

CHECK BOX [] AND RETURN ENTIRE BILL FOR RECEIPT

Bill No. 000643 2017 TOWN & COUNTY TAXES 044200 RECEIVER'S STUB 6.003-3-4.1 Freedom Town of: Pay By: 01/31/2017 **Bank Code** 0.00 612.48 612.48 School: Yorkshire/pioneer 02/28/2017 6.12 612.48 618.60 Property Address: TOTAL TAXES DUE Sparks Rd (Off) 03/31/2017 12.25 612.48 624.73 \$612.48

Jones Motocross, LLC Calvin Kowalski 74 Livingston St Lancaster, NY 14086



* For Fiscal Year 01/01/2017 to 12/31/2017

* Warrant Date 01/01/2017

Bill No. Sequence No.

000644

Page No.

658 1 of 1

MAKE CHECKS PAYABLE TO:

Freedom Tax Collector 1188 Eagle Street POB 89 Sandusky, NY 14133

716-492-0961 ext 1

Exemption

TO PAY IN PERSON

1188 Eagle St Mon 9:00AM-1PM Wed noon-3PM (Jan only) Thurs 12-3PM (Jan only) & 6-8

Fri 9:00AM-1PM Sat 9:00AM - Noon

Full Value Estimate

Jones Todd B

10943 Maple Grove Rd Freedom, NY 14065

SWIS S/B/L ADDRESS & LEGAL DESCRIPTION & CK DIGIT

14.003-1-3.6 044200

Address: 10943 Maple Grove Rd

Town of: Freedom

School: Yorkshire/pioneer

NYS Tax & Finance School District Code:

210 - 1 Family Res Roll Sect. 1

Parcel Acreage: 1.20 Account No. 1304 **Bank Code** 017

Estimated State Aid:

Value

CNTY 21,300,484

TOWN 92,000

PROPERTY TAXPAYER'S BILL OF RIGHTS

The Total Assessed Value of this property is:

The Uniform Percentage of Value used to establish assessments in your municipality was:

Tax Purpose

The assessor estimates the Full Market Value of this property as of July 1, 2015 was: If you feel your assessment is too high, you have the right to seek a reduction in the future. For further information,

on the above assessment has passed.

For more information, call your assessor at 716/492-0961

Value

108,800

Tax Purpose

108,800

100.00

please talk to your assessor or go to www.cattco.org/real_property. Please note that the period for filing complaints

Full Value Estimate

PROPERTY TAXI Taxing Purpose	<u>ES</u>	Total Tax Levy	% Change From <u>Prior Year</u>	Taxable Assessed Value or Units	Rates per \$1000 or per Unit	Tax Amount
County Tax - 2017		54,596,538	2.2	108,800.00	12.854959	1,398.62
Town Tax - 2017		486,474	0.5	108,800.00	4.152014	451.74
Arcade Fire	TOTAL	45,669	-13.8	108,800.00	.542396	59.01
If 65 or over, and this is your primary residence, you may be						
eligible for a Sr. Citizen exemption. You must apply by 3/1.						

Property description(s): 04/36 06 04

PENALTY SCHEDULE	Penaity/Interest	<u>Amount</u>	Total Due
Due By: 01/31/2017	0.00	1,909.37	1,909.37
02/28/2017	19.09	1,909.37	1,928.46
03/31/2017	38.19	1,909.37	1,947.56

TOTAL TAXES DUE

38.19

Exemption

\$1,909.37

Apply For Third Party Notification By: 12/15/2017

1,947.56

CHECK BOX [] AND RETURN ENTIRE BILL FOR RECEIPT

2017 TOWN & COUNTY TAXES RECEIVER'S STUB Town of: Freedom Pay By: 01/31/2017 0.00 1,909.37 1.909.37 School: Yorkshire/pioneer 02/28/2017 19.09 1,909.37 1,928.46 Property Address: 10943 Maple Grove Rd

03/31/2017

Jones Todd B 10943 Maple Grove Rd Freedom, NY 14065

1,909.37

Bill No.

000644 044200 14.003-1-3.6

Bank Code 017

TOTAL TAXES DUE

\$1,909.37

* For Fiscal Year 01/01/2017 to 12/31/2017

* Warrant Date 01/01/2017

Bill No. Sequence No.

000645

Page No.

659 1 of 1

MAKE CHECKS PAYABLE TO:

Freedom Tax Collector 1188 Eagle Street POB 89 Sandusky, NY 14133

716-492-0961 ext 1

TO PAY IN PERSON

1188 Eagle St Mon 9:00AM-1PM Wed noon-3PM (Jan only) Thurs 12-3PM (Jan only) & 6-8

Fri 9:00AM-1PM Sat 9:00AM - Noon

Jorgensen Timothy Jorgensen Patricia 76 Remington Pl Buffalo, NY 14210

SWIS S/B/L ADDRESS & LEGAL DESCRIPTION & CK DIGIT

22.002-3-4.18 044200

Address: 1525 Maple Grove Rd

Town of: Freedom

School: Yorkshire/pioneer

NYS Tax & Finance School District Code:

50,900

100.00

50,900

260 - Seasonal res Roll Sect. 1 **Parcel Dimensions:**

Account No.

64.70 X 406.90

Bank Code

Estimated State Aid:

CNTY 21,300,484

TOWN 92,000

PROPERTY TAXPAYER'S BILL OF RIGHTS

The Total Assessed Value of this property is:

The Uniform Percentage of Value used to establish assessments in your municipality was: The assessor estimates the Full Market Value of this property as of July 1, 2015 was:

If you feel your assessment is too high, you have the right to seek a reduction in the future. For further information, please talk to your assessor or go to www.cattco.org/real_property. Please note that the period for filing complaints

on the above assessment has passed.

For more information, call your assessor at 716/492-0961

Value Tax Purpose Full Value Estimate Value Exemption Exemption Tax Purpose Full Value Estimate

PROPERTY TAXES Taxing Purpose	<u>S</u>	Total Tax Levy	% Change From <u>Prior Year</u>	Taxable Assessed Value or Units	Rates per \$1000 or per Unit	Tax Amount
County Tax - 2017		54,596,538	2.2	50,900.00	12.854959	654.32
Town Tax - 2017		486,474	0.5	50,900.00	4.152014	211.34
Famersville Fire	TOTAL	18,920	-6.8	50,900.00	.922197	46.94
If 65 or over, and this is your primary residence, you may be eligible for a Sr. Citizen exemption. You must apply by 3/1.						

Property description(s): 01/02 06 04

PENALTY SCHEDULE	Penaity/Interest	<u>Amount</u>	Total Due
Due By: 01/31/2017	0.00	912.60	912.60
02/28/2017	9.13	912.60	921.73
03/31/2017	18.25	912.60	930.85

TOTAL TAXES DUE

\$912.60

Apply For Third Party Notification By: 12/15/2017

CHECK BOX [] AND RETURN ENTIRE BILL FOR RECEIPT

Bill No. 000645 2017 TOWN & COUNTY TAXES 044200 22.002-3-4.18 RECEIVER'S STUB Town of: Freedom Pay By: 01/31/2017 **Bank Code** 0.00 912.60 912.60 School: Yorkshire/pioneer 02/28/2017 9.13 912.60 921.73 Property Address: 1525 Maple Grove Rd TOTAL TAXES DUE 03/31/2017 18.25 912.60 930.85 \$912.60

Jorgensen Timothy Jorgensen Patricia 76 Remington Pl Buffalo, NY 14210



* For Fiscal Year 01/01/2017 to 12/31/2017

* Warrant Date 01/01/2017

Bill No. Sequence No.

000646 660

Page No.

1 of 1

MAKE CHECKS PAYABLE TO:

Freedom Tax Collector 1188 Eagle Street POB 89 Sandusky, NY 14133

716-492-0961 ext 1

TO PAY IN PERSON

1188 Eagle St Mon 9:00AM-1PM Wed noon-3PM (Jan only) Thurs 12-3PM (Jan only) & 6-8 Fri 9:00AM-1PM

Sat 9:00AM - Noon

Jump Kenneth Jump Carolyn A 7999 Hayes Hollow Rd Colden, NY 14033

SWIS S/B/L ADDRESS & LEGAL DESCRIPTION & CK DIGIT

22.002-3-4.7 044200

Address: 1929 Cheeseman Hill Rd

Town of: Freedom

School: Yorkshire/pioneer

NYS Tax & Finance School District Code:

14.300

100.00

14.300

314 - Rural vac<10 Roll Sect. 1 **Parcel Dimensions:**

Account No.

500.00 X 0.00

Bank Code

Estimated State Aid:

CNTY 21,300,484

TOWN 92,000

PROPERTY TAXPAYER'S BILL OF RIGHTS

The Total Assessed Value of this property is:

The Uniform Percentage of Value used to establish assessments in your municipality was: The assessor estimates the Full Market Value of this property as of July 1, 2015 was:

If you feel your assessment is too high, you have the right to seek a reduction in the future. For further information, please talk to your assessor or go to www.cattco.org/real_property. Please note that the period for filing complaints on the above assessment has passed.

Value Tax Purpose Full Value Estimate Value Exemption Exemption Tax Purpose Full Value Estimate

PROPERTY TAXE	<u>S</u>		% Change From	Taxable Assessed Value or Units	Rates per \$1000	
Taxing Purpose		Total Tax Levy	Prior Year		or per Unit	Tax Amount
County Tax - 2017		54,596,538	2.2	14,300.00	12.854959	183.83
Town Tax - 2017		486,474	0.5	14,300.00	4.152014	59.37
Delevan Fire	TOTAL	10,000	0.0	14,300.00	.422232	6.04
If 65 or over, and this is your primary residence, you may be						
eligible for a Sr. Citizen exemption. You must apply by 3/1.						
For more information, call your assessor at 716/492-0961						

Property description(s): 10 06 04

Penalty/Interest	<u>Amount</u>	Total Due
0.00	249.24	249.24
2.49	249.24	251.73
4.98	249.24	254.22
	0.00 2.49	0.00 249.24 2.49 249.24

TOTAL TAXES DUE

\$249.24

Apply For Third Party Notification By: 12/15/2017

CHECK BOX [] AND RETURN ENTIRE BILL FOR RECEIPT

Bill No. 000646 2017 TOWN & COUNTY TAXES 044200 22.002-3-4.7 RECEIVER'S STUB Town of: Freedom Pay By: 01/31/2017 **Bank Code** 0.00 249.24 249.24 School: Yorkshire/pioneer 02/28/2017 2.49 249.24 251.73 Property Address: 1929 Cheeseman Hill Rd TOTAL TAXES DUE 249.24 03/31/2017 4.98 254.22 \$249.24

Jump Kenneth Jump Carolyn A 7999 Hayes Hollow Rd Colden, NY 14033



* For Fiscal Year 01/01/2017 to 12/31/2017

* Warrant Date 01/01/2017

Bill No. Sequence No.

000647 661

Page No. 1 of 1

MAKE CHECKS PAYABLE TO:

Freedom Tax Collector 1188 Eagle Street POB 89 Sandusky, NY 14133

716-492-0961 ext 1

TO PAY IN PERSON

1188 Eagle St Mon 9:00AM-1PM Wed noon-3PM (Jan only) Thurs 12-3PM (Jan only) & 6-8

Fri 9:00AM-1PM Sat 9:00AM - Noon

Kaczmarowski Daniel J Kaczmarowski Bonnie A 1698 Cheney Rd Freedom, NY 14065

SWIS S/B/L ADDRESS & LEGAL DESCRIPTION & CK DIGIT

13.002-1-27.5 044200 Address: 1698 Cheney Rd Town of: Freedom

School: Yorkshire/pioneer NYS Tax & Finance School District Code:

> 281 - Multiple res Roll Sect. 1 Parcel Acreage: 2.35

Account No.

Bank Code

CNTY 21,300,484 **Estimated State Aid:**

129,500

TOWN 92,000

PROPERTY TAXPAYER'S BILL OF RIGHTS

The Total Assessed Value of this property is:

The Uniform Percentage of Value used to establish assessments in your municipality was: 100.00 The assessor estimates the Full Market Value of this property as of July 1, 2015 was: 129,500

If you feel your assessment is too high, you have the right to seek a reduction in the future. For further information, please talk to your assessor or go to www.cattco.org/real_property. Please note that the period for filing complaints

on the above assessment has passed.

For more information, call your assessor at 716/492-0961

Value Tax Purpose Full Value Estimate Value Exemption Exemption Tax Purpose Full Value Estimate

PROPERTY TAX	<u>ES</u>		% Change From	Taxable Assessed Value or Units	Rates per \$1000	
Taxing Purpose		Total Tax Levy	Prior Year		or per Unit	Tax Amount
County Tax - 2017		54,596,538	2.2	129,500.00	12.854959	1,664.72
Town Tax - 2017		486,474	0.5	129,500.00	4.152014	537.69
Arcade Fire	TOTAL	45,669	-13.8	129,500.00	.542396	70.24
If 65 or over, and this is your primary residence, you may be						
eligible for a Sr. Citizen exemption. You must apply by 3/1.						

Property description(s): 14 06 04

PENALTY SCHEDULE		Penaity/Interest	<u>Amount</u>	Total Due	
Due By: 01	1/31/2017	0.00	2,272.65	2,272.65	
02	2/28/2017	22.73	2,272.65	2,295.38	
03	3/31/2017	45.45	2,272.65	2,318.10	

TOTAL TAXES DUE

\$2,272.65

Apply For Third Party Notification By: 12/15/2017

CHECK BOX [] AND RETURN ENTIRE BILL FOR RECEIPT

Bill No. 2017 TOWN & COUNTY TAXES 000647 044200 13.002-1-27.5 RECEIVER'S STUB Freedom Town of: Pay By: 01/31/2017 **Bank Code** 0.00 2,272,65 2,272.65 School: Yorkshire/pioneer 02/28/2017 22.73 2,272.65 2,295.38 Property Address: TOTAL TAXES DUE 1698 Cheney Rd 03/31/2017 45.45 2,318.10 2.272.65 \$2,272.65

Kaczmarowski Daniel J Kaczmarowski Bonnie A 1698 Chenev Rd Freedom, NY 14065



* For Fiscal Year 01/01/2017 to 12/31/2017

* Warrant Date 01/01/2017

Bill No. Sequence No.

000648 662 1 of 1

Page No.

MAKE CHECKS PAYABLE TO:

Freedom Tax Collector 1188 Eagle Street POB 89 Sandusky, NY 14133

716-492-0961 ext 1

TO PAY IN PERSON

1188 Eagle St Mon 9:00AM-1PM Wed noon-3PM (Jan only) Thurs 12-3PM (Jan only) & 6-8 Fri 9:00AM-1PM

Fri 9:00AM-1PM Sat 9:00AM - Noon

Kaiser Robert C 5 McNinch Ln Belmont, NY 14813

SWIS S/B/L ADDRESS & LEGAL DESCRIPTION & CK DIGIT

044200 14.002-2-2.1 Address: 11339 Scotch Rd **Town of:** Freedom

School: Yorkshire/pioneer

NYS Tax & Finance School District Code:

270 - Mfg housing Roll Sect. 1

Parcel Acreage: 2.25

42,600

100.00

42,600

Account No. 0088

Bank Code

Estimated State Aid:

CNTY 21,300,484

TOWN 92,000

PROPERTY TAXPAYER'S BILL OF RIGHTS

The Total Assessed Value of this property is:

The **Uniform Percentage of Value** used to establish assessments in your municipality was:

The assessor estimates the **Full Market Value** of this property **as of July 1, 2015 was:**

If you feel your assessment is too high, you have the right to seek a reduction in the future. For further information, please talk to your assessor or go to www.cattco.org/real_property. Please note that the period for filing complaints on the above assessment has passed.

Exemption Value Tax Purpose Full Value Estimate Exemption Value Tax Purpose Full Value Estimate

PROPERTY TAXE Taxing Purpose	<u>ES</u>	Total Tax Levy	% Change From <u>Prior Year</u>	Taxable Assessed Value or Units	Rates per \$1000 or per Unit	Tax Amount	
County Tax - 2017		54,596,538	2.2	42,600.00	12.854959	547.62	
Town Tax - 2017		486,474	0.5	42,600.00	4.152014	176.88	
Arcade Fire	TOTAL	45,669	-13.8	42,600.00	.542396	23.11	
If 65 or over, and this is your primary residence, you may be							
eligible for a Sr. Citizen exemption. You must apply by 3/1.							
For more information, call your assessor at 716/492-0961							

Property description(s): 06 06 03 Ff 150.00

PENALTY SCHEDULE	Penalty/Interest	Amount	Total Due	
Due By: 01/31/2017	0.00	747.61	747.61	
02/28/2017	7.48	747.61	755.09	
03/31/2017	14.95	747.61	762.56	

TOTAL TAXES DUE

\$747.61

Apply For Third Party Notification By: 12/15/2017

Taxes paid by _____CA CF

CHECK BOX [] AND RETURN ENTIRE BILL FOR RECEIPT

Bill No. 2017 TOWN & COUNTY TAXES 000648 044200 14.002-2-2.1 RECEIVER'S STUB Freedom Town of: Pay By: 01/31/2017 **Bank Code** 0.00 747.61 747.61 School: Yorkshire/pioneer 02/28/2017 7.48 747.61 755.09 Property Address: 11339 Scotch Rd TOTAL TAXES DUE 03/31/2017 14.95 747.61 762.56 \$747.61

Kaiser Robert C 5 McNinch Ln Belmont, NY 14813



* For Fiscal Year 01/01/2017 to 12/31/2017

* Warrant Date 01/01/2017

Bill No. Sequence No.

000649 663

Roll Sect. 1

Page No.

1 of 1

MAKE CHECKS PAYABLE TO:

Freedom Tax Collector 1188 Eagle Street POB 89 Sandusky, NY 14133

716-492-0961 ext 1

TO PAY IN PERSON

Sat 9:00AM - Noon

1188 Eagle St Mon 9:00AM-1PM Wed noon-3PM (Jan only) Thurs 12-3PM (Jan only) & 6-8 Fri 9:00AM-1PM

Kane Alan S 1656 Green Rd Freedom, NY 14065

SWIS S/B/L ADDRESS & LEGAL DESCRIPTION & CK DIGIT

6.003-2-42.4 044200 Address: 1656 Green Rd Town of: Freedom

Yorkshire/pioneer School:

NYS Tax & Finance School District Code:

210 - 1 Family Res Parcel Acreage: 2.30

Account No. 1145 **Bank Code** 017

Estimated State Aid:

CNTY 21,300,484

TOWN 92,000

PROPERTY TAXPAYER'S BILL OF RIGHTS

For more information, call your assessor at 716/492-0961

The Total Assessed Value of this property is: 77,300 The Uniform Percentage of Value used to establish assessments in your municipality was: 100.00 The assessor estimates the Full Market Value of this property as of July 1, 2015 was: 77,300

If you feel your assessment is too high, you have the right to seek a reduction in the future. For further information, please talk to your assessor or go to www.cattco.org/real_property. Please note that the period for filing complaints on the above assessment has passed.

Value Tax Purpose Full Value Estimate Value Exemption Exemption Tax Purpose Full Value Estimate

PROPERTY TAXI Taxing Purpose	<u>ES</u>	Total Tax Levy	% Change From <u>Prior Year</u>	Taxable Assessed Value or Units	Rates per \$1000 or per Unit	Tax Amount			
County Tax - 2017		54,596,538	2.2	77,300.00	12.854959	993.69			
Town Tax - 2017		486,474	0.5	77,300.00	4.152014	320.95			
School Relevy						710.65			
Arcade Fire	TOTAL	45,669	-13.8	77,300.00	.542396	41.93			
If 65 or over, and this is your primary residence, you may be									
eligible for a Sr. Cit	eligible for a Sr. Citizen exemption. You must apply by 3/1.								

Property description(s): 07 06 04

Penaity/Interest	Amount	1 otal Due
0.00	2,067.22	2,067.22
20.67	2,067.22	2,087.89
41.34	2,067.22	2,108.56
	0.00 20.67	0.00 2,067.22 20.67 2,067.22

TOTAL TAXES DUE

\$2,067.22

Apply For Third Party Notification By: 12/15/2017

CHECK BOX [] AND RETURN ENTIRE BILL FOR RECEIPT

Bill No. 000649 2017 TOWN & COUNTY TAXES 044200 6.003-2-42.4 RECEIVER'S STUB Town of: Freedom Pay By: 01/31/2017 Bank Code 017 0.00 2,067,22 2,067.22 School: Yorkshire/pioneer 02/28/2017 20.67 2,067.22 2,087.89 Property Address: 1656 Green Rd TOTAL TAXES DUE 03/31/2017 41.34 2,067.22 2,108.56 \$2,067.22

Kane Alan S 1656 Green Rd Freedom, NY 14065



* For Fiscal Year 01/01/2017 to 12/31/2017

* Warrant Date 01/01/2017

Bill No. Sequence No.

000650

664

Page No. 1 of 1 SWIS S/B/L ADDRESS & LEGAL DESCRIPTION & CK DIGIT

MAKE CHECKS PAYABLE TO:

Freedom Tax Collector 1188 Eagle Street POB 89 Sandusky, NY 14133

1188 Eagle St Mon 9:00AM-1PM Wed noon-3PM (Jan only) Thurs 12-3PM (Jan only) & 6-8 Fri 9:00AM-1PM

TO PAY IN PERSON

Sat 9:00AM - Noon

Town of: School:

044200

Address:

Freedom Yorkshire/pioneer

716-492-0961 ext 1

Karpinski Christopher S Hopkins Michelle 11732 Sparks Rd Freedom, NY 14065

NYS Tax & Finance School District Code:

11732 Sparks Rd

210 - 1 Family Res

6.003-3-14

Roll Sect. 1

Parcel Acreage:

6.46

Account No. 0846 **Bank Code** 017

Estimated State Aid:

CNTY 21,300,484

TOWN 92,000

PROPERTY TAXPAYER'S BILL OF RIGHTS

The Total Assessed Value of this property is:

119,100

The Uniform Percentage of Value used to establish assessments in your municipality was: 100.00 The assessor estimates the Full Market Value of this property as of July 1, 2015 was: 119,100

If you feel your assessment is too high, you have the right to seek a reduction in the future. For further information, please talk to your assessor or go to www.cattco.org/real_property. Please note that the period for filing complaints on the above assessment has passed.

Value Tax Purpose Full Value Estimate Value Exemption Exemption Tax Purpose Full Value Estimate

PROPERTY TAXE <u>Taxing Purpose</u>	<u>ES</u>	Total Tax Levy	% Change From <u>Prior Year</u>	Taxable Assessed Value or Units	Rates per \$1000 or per Unit	Tax Amount		
County Tax - 2017		54,596,538	2.2	119,100.00	12.854959	1,531.03		
Town Tax - 2017		486,474	0.5	119,100.00	4.152014	494.50		
Arcade Fire	TOTAL	45,669	-13.8	119,100.00	.542396	64.60		
If 65 or over, and this is your primary residence, you may be								
eligible for a Sr. Citizen exemption. You must apply by 3/1.								
For more informatio	n, call your asse	For more information, call your assessor at 716/492-0961						

Property description(s): 39 06 03

PENALTY SCHEDULE		Penalty/Interest	<u>Amount</u>	Total Due
Due By:	01/31/2017	0.00	2,090.13	2,090.13
	02/28/2017	20.90	2,090.13	2,111.03
	03/31/2017	41.80	2,090.13	2,131.93

TOTAL TAXES DUE

\$2,090.13

Apply For Third Party Notification By: 12/15/2017

CHECK BOX [] AND RETURN ENTIRE BILL FOR RECEIPT

Bill No. 000650 2017 TOWN & COUNTY TAXES 044200 RECEIVER'S STUB 6.003-3-14 Town of: Freedom Pay By: 01/31/2017 Bank Code 017 0.00 2.090.13 2.090.13 School: Yorkshire/pioneer 02/28/2017 20.90 2,090.13 2,111.03 Property Address: TOTAL TAXES DUE 11732 Sparks Rd 03/31/2017 41.80 2,090.13 2,131.93 \$2,090.13

Karpinski Christopher S Hopkins Michelle 11732 Sparks Rd Freedom, NY 14065



* For Fiscal Year 01/01/2017 to 12/31/2017

* Warrant Date 01/01/2017

Bill No. Sequence No.

000651

Page No.

665 1 of 1

MAKE CHECKS PAYABLE TO:

Freedom Tax Collector 1188 Eagle Street POB 89 Sandusky, NY 14133

716-492-0961 ext 1

TO PAY IN PERSON

1188 Eagle St Mon 9:00AM-1PM Wed noon-3PM (Jan only) Thurs 12-3PM (Jan only) & 6-8

Fri 9:00AM-1PM Sat 9:00AM - Noon

Karpinski Kathleen Karpinski Stephen 740 Freedom Rd Freedom, NY 14065

SWIS S/B/L ADDRESS & LEGAL DESCRIPTION & CK DIGIT

14.002-1-11.1 044200 Address: 740 Freedom Rd Town of: Freedom

Yorkshire/pioneer School:

NYS Tax & Finance School District Code:

129,000

100.00

129,000

210 - 1 Family Res Roll Sect. 1

Parcel Acreage: 3.10

Account No.

Bank Code

Estimated State Aid:

CNTY 21,300,484

TOWN 92,000

PROPERTY TAXPAYER'S BILL OF RIGHTS

The Total Assessed Value of this property is:

The Uniform Percentage of Value used to establish assessments in your municipality was: The assessor estimates the Full Market Value of this property as of July 1, 2015 was:

If you feel your assessment is too high, you have the right to seek a reduction in the future. For further information, please talk to your assessor or go to www.cattco.org/real_property. Please note that the period for filing complaints on the above assessment has passed.

For more information, call your assessor at 716/492-0961

Value Tax Purpose Full Value Estimate Value Exemption Exemption Tax Purpose Full Value Estimate

PROPERTY TAXE	E <u>S</u>		% Change From	Taxable Assessed Value or Units	Rates per \$1000			
Taxing Purpose		Total Tax Levy	Prior Year		or per Unit	Tax Amount		
County Tax - 2017		54,596,538	2.2	129,000.00	12.854959	1,658.29		
Town Tax - 2017		486,474	0.5	129,000.00	4.152014	535.61		
Arcade Fire	TOTAL	45,669	-13.8	129,000.00	.542396	69.97		
If 65 or over, and thi	If 65 or over, and this is your primary residence, you may be							
eligible for a Sr. Citi	eligible for a Sr. Citizen exemption. You must apply by 3/1.							

Property description(s): 21 06 03

Penalty/Interest	<u>Amount</u>	Total Due
0.00	2,263.87	2,263.87
22.64	2,263.87	2,286.51
45.28	2,263.87	2,309.15
	0.00 22.64	0.00 2,263.87 22.64 2,263.87

TOTAL TAXES DUE

\$2,263.87

Apply For Third Party Notification By: 12/15/2017

CHECK BOX [] AND RETURN ENTIRE BILL FOR RECEIPT

Bill No. 000651 2017 TOWN & COUNTY TAXES 044200 14.002-1-11.1 RECEIVER'S STUB Town of: Freedom Pay By: 01/31/2017 **Bank Code** 0.00 2,263,87 2,263.87 School: Yorkshire/pioneer 02/28/2017 22.64 2,263.87 2,286.51 Property Address: 740 Freedom Rd TOTAL TAXES DUE 03/31/2017 45.28 2,263.87 2,309.15 \$2,263.87

Karpinski Kathleen Karpinski Stephen 740 Freedom Rd Freedom, NY 14065



* For Fiscal Year 01/01/2017 to 12/31/2017

* Warrant Date 01/01/2017

Bill No. Sequence No.

000652 666 1 of 1

Page No.

MAKE CHECKS PAYABLE TO:

Freedom Tax Collector 1188 Eagle Street POB 89 Sandusky, NY 14133

716-492-0961 ext 1

TO PAY IN PERSON

Sat 9:00AM - Noon

1188 Eagle St Mon 9:00AM-1PM Wed noon-3PM (Jan only) Thurs 12-3PM (Jan only) & 6-8 Fri 9:00AM-1PM

Keesler Warren 11436 Route 98 Freedom, NY 14065

SWIS S/B/L ADDRESS & LEGAL DESCRIPTION & CK DIGIT

044200 14.005-2-24 Address: 11436 Rte 98 Freedom

School: Yorkshire/pioneer

NYS Tax & Finance School District Code:

86,500

100.00

86,500

210 - 1 Family Res **Roll Sect.** 1 **Parcel Dimensions:** 155.30 X 188.00

Account No. 0324

Bank Code

Estimated State Aid:

CNTY 21,300,484

TOWN 92,000

PROPERTY TAXPAYER'S BILL OF RIGHTS

The Uniform Percentage of Value used to get

The **Uniform Percentage of Value** used to establish assessments in your municipality was:

The assessor estimates the **Full Market Value** of this property **as of July 1, 2015 was:**

If you feel your assessment is too high, you have the right to seek a reduction in the future. For further information, please talk to your assessor or go to www.cattco.org/real_property. Please note that the period for filing complaints on the above assessment has passed.

on the above assessment has passed.

Exemption	Value	Tax Purpose	Full Value Estimate	Exemption	Value	Tax Purpose	Full Value Estimate
------------------	-------	-------------	---------------------	------------------	-------	-------------	---------------------

PROPERTY TAXES		% Change From	Taxable Assessed Value or Units	Rates per \$1000		
Taxing Purpose		Total Tax Levy	<u>Prior Year</u>		<u>or per Unit</u>	Tax Amount
County Tax - 2017		54,596,538	2.2	86,500.00	12.854959	1,111.95
Town Tax - 2017		486,474	0.5	86,500.00	4.152014	359.15
Arcade Fire	TOTAL	45,669	-13.8	86,500.00	.542396	46.92
Light	TOTAL	2,500	0.0	86,500.00	.249813	21.61
If 65 or over, and this is your primary residence, you may be						
aliaible for a Cr. Ci		V 2/1				

eligible for a Sr. Citizen exemption. You must apply by 3/1. For more information, call your assessor at 716/492-0961 Taxes from one or more prior levies remain due and owing. For payment information contact the County Treasurers

Office at 716/701-3296 or 716/938-2290.

CONTINUED FAILURE TO PAY ALL OF THE TAXES LEVIED AGAINST THE PROPERTY WILL RESULT IN THE LOSS OF YOUR PROPERTY.

Property description(s): 38 06 03

PENALTY SCHEDULE	Penalty/Interest	Amount	Total Due	
Due By: 01/31/2017	0.00	1,539.63	1,539.63	
02/28/2017	15.40	1,539.63	1,555.03	
03/31/2017	30.79	1,539.63	1,570.42	

TOTAL TAXES DUE

\$1,539.63

Apply For Third Party Notification By: 12/15/2017

Taxes paid by _____CA CH

CHECK BOX [] AND RETURN ENTIRE BILL FOR RECEIPT

Bill No. 000652 2017 TOWN & COUNTY TAXES 044200 14.005-2-24 RECEIVER'S STUB Town of: Freedom Pay By: 01/31/2017 **Bank Code** 0.00 1.539.63 1,539.63 School: Yorkshire/pioneer 02/28/2017 15.40 1,539.63 1,555.03 Property Address: 11436 Rte 98 TOTAL TAXES DUE 03/31/2017 30.79 1,539.63 1,570.42 \$1,539.63

Keesler Warren 11436 Route 98 Freedom, NY 14065

** Prior Taxes Due **



* For Fiscal Year 01/01/2017 to 12/31/2017

* Warrant Date 01/01/2017

Bill No. Sequence No.

Page No.

000653

667 1 of 1

MAKE CHECKS PAYABLE TO:

Freedom Tax Collector 1188 Eagle Street POB 89 Sandusky, NY 14133

716-492-0961 ext 1

TO PAY IN PERSON

1188 Eagle St Mon 9:00AM-1PM Wed noon-3PM (Jan only) Thurs 12-3PM (Jan only) & 6-8

Fri 9:00AM-1PM Sat 9:00AM - Noon

KELLOGG PHILLIP L. 6070 Michigan Rd Lot 25 Arcade, NY 14009

SWIS S/B/L ADDRESS & LEGAL DESCRIPTION & CK DIGIT

6.003-4-10 044200 Address: Sunrise Ln Town of: Freedom

Yorkshire/pioneer School:

NYS Tax & Finance School District Code:

314 - Rural vac<10 Roll Sect. 1

5.07

Parcel Acreage: Account No.

Bank Code

Estimated State Aid:

12,900

100.00

12,900

CNTY 21,300,484

TOWN 92,000

PROPERTY TAXPAYER'S BILL OF RIGHTS

The Total Assessed Value of this property is:

The Uniform Percentage of Value used to establish assessments in your municipality was:

The assessor estimates the Full Market Value of this property as of July 1, 2015 was:

If you feel your assessment is too high, you have the right to seek a reduction in the future. For further information, please talk to your assessor or go to www.cattco.org/real_property. Please note that the period for filing complaints on the above assessment has passed.

Value Tax Purpose Full Value Estimate Value Exemption Exemption Tax Purpose Full Value Estimate

PROPERTY TAXE	E <u>S</u>		% Change From	Taxable Assessed Value or Units	Rates per \$1000			
Taxing Purpose		Total Tax Levy	Prior Year		or per Unit	Tax Amount		
County Tax - 2017		54,596,538	2.2	12,900.00	12.854959	165.83		
Town Tax - 2017		486,474	0.5	12,900.00	4.152014	53.56		
Arcade Fire	TOTAL	45,669	-13.8	12,900.00	.542396	7.00		
If 65 or over, and this is your primary residence, you may be								
eligible for a Sr. Citi	eligible for a Sr. Citizen exemption. You must apply by 3/1.							

Property description(s): 32 06 03 Hill Top Forest

For more information, call your assessor at 716/492-0961

Penalty/Interest	<u>Amount</u>	Total Due
0.00	226.39	226.39
2.26	226.39	228.65
4.53	226.39	230.92
	0.00 2.26	0.00 226.39 2.26 226.39

TOTAL TAXES DUE

\$226.39

Apply For Third Party Notification By: 12/15/2017

CHECK BOX [] AND RETURN ENTIRE BILL FOR RECEIPT

Bill No. 2017 TOWN & COUNTY TAXES 000653 RECEIVER'S STUB 044200 6.003-4-10 Town of: Freedom Pay By: 01/31/2017 **Bank Code** 0.00 226.39 226.39 School: Yorkshire/pioneer 02/28/2017 2.26 226.39 228.65 Property Address: TOTAL TAXES DUE Sunrise Ln 03/31/2017 4.53 226.39 230.92 \$226.39

KELLOGG PHILLIP L. 6070 Michigan Rd Lot 25 Arcade, NY 14009



* For Fiscal Year 01/01/2017 to 12/31/2017

* Warrant Date 01/01/2017

Bill No. Sequence No.

Page No.

MAKE CHECKS PAYABLE TO:

Freedom Tax Collector 1188 Eagle Street POB 89 Sandusky, NY 14133

716-492-0961 ext 1

TO PAY IN PERSON

1188 Eagle St Mon 9:00AM-1PM Wed noon-3PM (Jan only) Thurs 12-3PM (Jan only) & 6-8 Fri 9:00AM-1PM Sat 9:00AM - Noon

Kemp Edgar G 11608 Nys Rte 98 Freedom, NY 14065

SWIS S/B/L ADDRESS & LEGAL DESCRIPTION & CK DIGIT

044200 6.003-2-33 Address: 11608 Rte 98 **Town of:** Freedom

School: Yorkshire/pioneer

NYS Tax & Finance School District Code:

43,400

100.00

43,400

270 - Mfg housing **Roll Sect.** 1 **Parcel Dimensions:** 102.00 X 210.00

Account No. 0469 **Bank Code** 012

Estimated State Aid:

CNTY 21,300,484

TOWN 92,000

PROPERTY TAXPAYER'S BILL OF RIGHTS

For more information, call your assessor at 716/492-0961

The Total Assessed Value of this property is:

The **Uniform Percentage of Value** used to establish assessments in your municipality was:

The assessor estimates the **Full Market Value** of this property **as of July 1, 2015 was:**

If you feel your assessment is too high, you have the right to seek a reduction in the future. For further information, please talk to your assessor or go to www.cattco.org/real_property. Please note that the period for filing complaints

on the above assessment has passed.

<u>Exemption</u> <u>Value Tax Purpose</u> <u>Full Value Estimate</u> <u>Exemption</u> <u>Value Tax Purpose</u> <u>Full Value Estimate</u>

PROPERTY TAX	<u>ES</u>		% Change From	Taxable Assessed Value or Units	Rates per \$1000		
Taxing Purpose		Total Tax Levy	Prior Year		or per Unit	Tax Amount	
County Tax - 2017		54,596,538	2.2	43,400.00	12.854959	557.91	
Town Tax - 2017		486,474	0.5	43,400.00	4.152014	180.20	
Arcade Fire	TOTAL	45,669	-13.8	43,400.00	.542396	23.54	
Light	TOTAL	2,500	0.0	43,400.00	.249813	10.84	
If 65 or over, and this is your primary residence, you may be							
eligible for a Sr. Citizen exemption. You must apply by 3/1.							

Property description(s): 07 06 04

PENALTY SCHEDULE	Penaity/Interest	<u>Amount</u>	Total Due
Due By: 01/31/2017	0.00	772.49	772.49
02/28/2017	7.72	772.49	780.21
03/31/2017	15.45	772.49	787.94

TOTAL TAXES DUE

\$772.49

Apply For Third Party Notification By: 12/15/2017

Taxes paid by _____CA CH

CHECK BOX [] AND RETURN ENTIRE BILL FOR RECEIPT

Bill No. 000654 2017 TOWN & COUNTY TAXES 044200 RECEIVER'S STUB 6.003-2-33 Town of: Freedom Pay By: 01/31/2017 Bank Code 012 0.00 772.49 772.49 School: Yorkshire/pioneer 02/28/2017 7.72 772.49 780.21 Property Address: 11608 Rte 98 TOTAL TAXES DUE 03/31/2017 15.45 772.49 787.94 \$772.49

Kemp Edgar G 11608 Nys Rte 98 Freedom, NY 14065



* For Fiscal Year 01/01/2017 to 12/31/2017

* Warrant Date 01/01/2017

Bill No. Sequence No. Page No.

000655

1 of 1

669

MAKE CHECKS PAYABLE TO:

Freedom Tax Collector 1188 Eagle Street POB 89 Sandusky, NY 14133

716-492-0961 ext 1

TO PAY IN PERSON

Sat 9:00AM - Noon

1188 Eagle St Mon 9:00AM-1PM Wed noon-3PM (Jan only) Thurs 12-3PM (Jan only) & 6-8 Fri 9:00AM-1PM

Kensy Felicia 11870 North Rd Freedom, NY 14065

SWIS S/B/L ADDRESS & LEGAL DESCRIPTION & CK DIGIT

6.004-1-5.2 044200 Address: 11870 North Rd Town of: Freedom

School: Yorkshire/pioneer

NYS Tax & Finance School District Code:

123,700

100.00

123,700

240 - Rural res Roll Sect. 1

10.30

Parcel Acreage: Account No. 0900

Bank Code

Estimated State Aid:

CNTY 21,300,484

TOWN 92,000

PROPERTY TAXPAYER'S BILL OF RIGHTS

The Total Assessed Value of this property is:

For more information, call your assessor at 716/492-0961

The Uniform Percentage of Value used to establish assessments in your municipality was: The assessor estimates the Full Market Value of this property as of July 1, 2015 was:

If you feel your assessment is too high, you have the right to seek a reduction in the future. For further information, please talk to your assessor or go to www.cattco.org/real_property. Please note that the period for filing complaints on the above assessment has passed.

Value Tax Purpose Full Value Estimate Exemption Exemption

Value Tax Purpose Full Value Estimate Aged C/t 61,850 TOWN 61,850 COUNTY 61,850 Aged C/t 61,850

PROPERTY TAX Taxing Purpose		Total Tax Levy	% Change From <u>Prior Year</u>	Taxable Assessed Value or Units	Rates per \$1000 or per Unit	Tax Amount
County Tax - 2017	7	54,596,538	2.2	61,850.00	12.854959	795.08
Town Tax - 2017		486,474	0.5	61,850.00	4.152014	256.80
Arcade Fire	TOTAL	45,669	-13.8	123,700.00	.542396	67.09
If 65 or over, and t	this is your prima	ry residence, you may be				
eligible for a Sr. C	itizen exemption	You must apply by 3/1				

Property description(s): 08/16 06 03

PENALTY SCHEDULE	Penalty/Interest	<u>Amount</u>	Total Due
Due By: 01/31/2017	0.00	1,118.97	1,118.97
02/28/2017	11.19	1,118.97	1,130.16
03/31/2017	22.38	1,118.97	1,141.35

TOTAL TAXES DUE

\$1,118.97

Apply For Third Party Notification By: 12/15/2017

CHECK BOX [] AND RETURN ENTIRE BILL FOR RECEIPT

Bill No. 2017 TOWN & COUNTY TAXES 000655 044200 RECEIVER'S STUB 6.004-1-5.2 Town of: Freedom Pay By: 01/31/2017 **Bank Code** 0.00 1.118.97 1.118.97 School: Yorkshire/pioneer 02/28/2017 11.19 1,118.97 1,130.16 Property Address: 11870 North Rd TOTAL TAXES DUE 03/31/2017 22.38 1,118.97 1,141.35 \$1,118.97

Kensy Felicia 11870 North Rd Freedom, NY 14065



* For Fiscal Year 01/01/2017 to 12/31/2017

* Warrant Date 01/01/2017

Bill No. Sequence No.

20.30

000656

Page No.

670 1 of 1

MAKE CHECKS PAYABLE TO:

Freedom Tax Collector 1188 Eagle Street POB 89 Sandusky, NY 14133

716-492-0961 ext 1

TO PAY IN PERSON

Sat 9:00AM - Noon

1188 Eagle St Mon 9:00AM-1PM Wed noon-3PM (Jan only) Thurs 12-3PM (Jan only) & 6-8 Fri 9:00AM-1PM

Kepp Gary A Kepp Jean H 6066 Curriers Rd Arcade, NY 14009

SWIS S/B/L ADDRESS & LEGAL DESCRIPTION & CK DIGIT

6.003-3-3.4 044200

Address: 11796 Sparks Rd

Town of: Freedom

School: Yorkshire/pioneer

NYS Tax & Finance School District Code:

405.831

100.00

405.831

416 - Mfg hsing pk Roll Sect. 1

Parcel Acreage:

Account No.

Estimated State Aid:

Bank Code

CNTY 21,300,484

TOWN 92,000

PROPERTY TAXPAYER'S BILL OF RIGHTS

The Total Assessed Value of this property is:

The Uniform Percentage of Value used to establish assessments in your municipality was:

The assessor estimates the Full Market Value of this property as of July 1, 2015 was:

If you feel your assessment is too high, you have the right to seek a reduction in the future. For further information,

please talk to your assessor or go to www.cattco.org/real_property. Please note that the period for filing complaints on the above assessment has passed.

Value Tax Purpose Full Value Estimate Value Exemption Exemption Tax Purpose Full Value Estimate Vet War Ct 12,000 COUNTY/TOWN 12,000

PROPERTY TAXE	E <u>S</u>		% Change From	Taxable Assessed Value or Units	Rates per \$1000	
Taxing Purpose		Total Tax Levy	Prior Year	Tunus 1255esseu (unue 62 emis	or per Unit	Tax Amount
County Tax - 2017		54,596,538	2.2	393,831.00	12.854959	5,062.68
Town Tax - 2017		486,474	0.5	393,831.00	4.152014	1,635.19
Arcade Fire	TOTAL	45,669	-13.8	405,831.00	.542396	220.12
If 65 or over, and this is your primary residence, you may be						
eligible for a Sr. Citizen exemption. You must apply by 3/1.						
For more information, call your assessor at 716/492-0961						

One or more residents of this parcel may be entitled to a STAR check from the NYS Tax Department.

Property description(s): 39/40 06 03 Ff 369 50

PENALTY SCHEDULE	Penalty/Interest	Amount	Total Due	
Due By: 01/31/2017	0.00	6,917.99	6,917.99	
02/28/2017	69.18	6,917.99	6,987.17	
03/31/2017	138.36	6,917.99	7,056.35	

TOTAL TAXES DUE

\$6,917.99

Apply For Third Party Notification By: 12/15/2017

Yorkshire/pioneer

11796 Sparks Rd

CHECK BOX [] AND RETURN ENTIRE BILL FOR RECEIPT

2017 TOWN & COUNTY TAXES RECEIVER'S STUB Freedom

Pay By: 01/31/2017 02/28/2017 03/31/2017

0.00 6.917.99 69.18 6,917.99 138.36 6,917.99 6.917.99

6,987.17

7,056.35

000656 6.003-3-3.4

Bank Code

Bill No.

044200

TOTAL TAXES DUE

\$6,917.99

Kepp Gary A Kepp Jean H 6066 Curriers Rd Arcade, NY 14009

Property Address:

Town of:

School:



* For Fiscal Year 01/01/2017 to 12/31/2017

* Warrant Date 01/01/2017

Bill No. Sequence No.

000657 671

Page No. 1 of 1

MAKE CHECKS PAYABLE TO:

Freedom Tax Collector 1188 Eagle Street POB 89 Sandusky, NY 14133

716-492-0961 ext 1

TO PAY IN PERSON

1188 Eagle St Mon 9:00AM-1PM Wed noon-3PM (Jan only) Thurs 12-3PM (Jan only) & 6-8

Fri 9:00AM-1PM Sat 9:00AM - Noon

Kessler Jason Kessler Nicole 2292 Elton Rd Delevan, NY 14042 SWIS S/B/L ADDRESS & LEGAL DESCRIPTION & CK DIGIT

22.002-2-8.8 044200 Address: 2292 Elton Rd Town of: Freedom

Yorkshire/pioneer School:

NYS Tax & Finance School District Code: 210 - 1 Family Res Roll Sect. 1

Parcel Acreage: 4.25

175,900

100.00

175,900

Account No.

Bank Code

Estimated State Aid:

CNTY 21,300,484

TOWN 92,000

PROPERTY TAXPAYER'S BILL OF RIGHTS

The Total Assessed Value of this property is:

For more information, call your assessor at 716/492-0961

The Uniform Percentage of Value used to establish assessments in your municipality was: The assessor estimates the Full Market Value of this property as of July 1, 2015 was:

If you feel your assessment is too high, you have the right to seek a reduction in the future. For further information, please talk to your assessor or go to www.cattco.org/real_property. Please note that the period for filing complaints on the above assessment has passed.

Value Tax Purpose Full Value Estimate Value Exemption Exemption Tax Purpose Full Value Estimate

PROPERTY TAXES Taxing Purpose	<u>S</u>	Total Tax Levy	% Change From <u>Prior Year</u>	Taxable Assessed Value or Units	Rates per \$1000 or per Unit	Tax Amount
County Tax - 2017		54,596,538	2.2	175,900.00	12.854959	2,261.19
Town Tax - 2017		486,474	0.5	175,900.00	4.152014	730.34
Delevan Fire	TOTAL	10,000	0.0	175,900.00	.422232	74.27
If 65 or over, and this is your primary residence, you may be						
eligible for a Sr. Citizen exemption. You must apply by 3/1.						

Property description(s): 09/17 06 04

Penalty/Interest	<u>Amount</u>	Total Due
0.00	3,065.80	3,065.80
30.66	3,065.80	3,096.46
61.32	3,065.80	3,127.12
	0.00 30.66	30.66 3,065.80

TOTAL TAXES DUE

\$3,065.80

Apply For Third Party Notification By: 12/15/2017

Freedom

Yorkshire/pioneer

2292 Elton Rd

CHECK BOX [] AND RETURN ENTIRE BILL FOR RECEIPT

2017 TOWN & COUNTY TAXES RECEIVER'S STUB

Pay By: 01/31/2017

02/28/2017

03/31/2017

0.00 3.065.80 3.065.80 30.66 3,065.80 3,096.46 61.32 3,065.80 3,127.12

Bill No. 000657 044200 22.002-2-8.8

Bank Code

TOTAL TAXES DUE

\$3,065.80

Kessler Jason Kessler Nicole 2292 Elton Rd Delevan, NY 14042

Town of:

School:

Property Address:



* For Fiscal Year 01/01/2017 to 12/31/2017

* Warrant Date 01/01/2017

Bill No. Sequence No.

000658 672 1 of 1

Page No.

MAKE CHECKS PAYABLE TO:

Freedom Tax Collector 1188 Eagle Street POB 89 Sandusky, NY 14133

716-492-0961 ext 1

TO PAY IN PERSON

1188 Eagle St Mon 9:00AM-1PM Wed noon-3PM (Jan only) Thurs 12-3PM (Jan only) & 6-8 Fri 9:00AM-1PM

Sat 9:00AM - Noon

Kessler Ruth 2175 Elton Rd Delevan, NY 14042

SWIS S/B/L ADDRESS & LEGAL DESCRIPTION & CK DIGIT

22.002-2-8.9 044200 Address: 2175 Elton Rd Town of: Freedom

Yorkshire/pioneer School:

NYS Tax & Finance School District Code: 270 - Mfg housing Roll Sect. 1

55.300

Parcel Acreage: 1.85

Account No.

Bank Code

Estimated State Aid:

CNTY 21,300,484

TOWN 92,000

PROPERTY TAXPAYER'S BILL OF RIGHTS

The Total Assessed Value of this property is:

For more information, call your assessor at 716/492-0961

The Uniform Percentage of Value used to establish assessments in your municipality was: 100.00 The assessor estimates the Full Market Value of this property as of July 1, 2015 was: 55.300

If you feel your assessment is too high, you have the right to seek a reduction in the future. For further information, please talk to your assessor or go to www.cattco.org/real_property. Please note that the period for filing complaints on the above assessment has passed.

Exemption Value Tax Purpose Full Value Estimate Exemption Value Tax Purpose Full Value Estimate 8,295 CO/TOWN/SCH Vetwar Cts 8,295 Aged C/t 23.503 COUNTY 23,503 23,503 TOWN 23,503 Aged C/t

PROPERTY TAX	<u>ES</u>		% Change From	Taxable Assessed Value or Units	Rates per \$1000	
Taxing Purpose		Total Tax Levy	<u>Prior Year</u>		or per Unit	Tax Amount
County Tax - 2017		54,596,538	2.2	23,502.00	12.854959	302.12
Town Tax - 2017		486,474	0.5	23,502.00	4.152014	97.58
Delevan Fire	TOTAL	10,000	0.0	55,300.00	.422232	23.35
If 65 or over, and th	nis is your prima	ry residence, you may be				
eligible for a Sr. Cit	tizen exemption.	You must apply by 3/1.				

PENALTY SCHEDULE	Penalty/Interest	Amount	Total Due	TOTAL TAXES DUE
Due By: 01/31/2017	0.00	423.05	423.05	TOTAL TAXES DUE
02/28/2017	4.23	423.05	427.28	
03/31/2017	8.46	423.05	431.51	

\$423.05

Apply For Third Party Notification By: 12/15/2017

CHECK BOX [] AND RETURN ENTIRE BILL FOR RECEIPT

Bill No. 000658 2017 TOWN & COUNTY TAXES 044200 22.002-2-8.9 RECEIVER'S STUB Freedom Town of: Pay By: 01/31/2017 **Bank Code** 0.00 423.05 423.05 School: Yorkshire/pioneer 02/28/2017 4.23 423.05 427.28 Property Address: 2175 Elton Rd TOTAL TAXES DUE 03/31/2017 8.46 423.05 431.51 \$423.05

Kessler Ruth 2175 Elton Rd Delevan, NY 14042



* For Fiscal Year 01/01/2017 to 12/31/2017

* Warrant Date 01/01/2017

Bill No. Sequence No.

000659

673 1 of 1

Page No.

MAKE CHECKS PAYABLE TO:

Freedom Tax Collector 1188 Eagle Street POB 89 Sandusky, NY 14133

716-492-0961 ext 1

TO PAY IN PERSON

Sat 9:00AM - Noon

1188 Eagle St Mon 9:00AM-1PM Wed noon-3PM (Jan only) Thurs 12-3PM (Jan only) & 6-8 Fri 9:00AM-1PM

King Donald D., Jr. 6511 Seneca St Elma, NY 14057

SWIS S/B/L ADDRESS & LEGAL DESCRIPTION & CK DIGIT

14.004-1-18.15 044200 Address: 49 Ruff Rd Town of: Freedom Cuba-Rush Cent School:

NYS Tax & Finance School District Code:

45,000

100.00

45,000

Roll Sect. 1 210 - 1 Family Res Parcel Acreage: 9.67

Account No.

Bank Code

Estimated State Aid:

CNTY 21,300,484

TOWN 92,000

PROPERTY TAXPAYER'S BILL OF RIGHTS

The Total Assessed Value of this property is:

For more information, call your assessor at 716/492-0961

The Uniform Percentage of Value used to establish assessments in your municipality was: The assessor estimates the Full Market Value of this property as of July 1, 2015 was:

If you feel your assessment is too high, you have the right to seek a reduction in the future. For further information, please talk to your assessor or go to www.cattco.org/real_property. Please note that the period for filing complaints on the above assessment has passed.

Value Tax Purpose Full Value Estimate Value Exemption Exemption Tax Purpose Full Value Estimate

PROPERTY TAX Taxing Purpose		Total Tax Levy	% Change From <u>Prior Year</u>	Taxable Assessed Value or Units	Rates per \$1000 or per Unit	Tax Amount
County Tax - 2017	7	54,596,538	2.2	45,000.00	12.854959	578.47
Town Tax - 2017		486,474	0.5	45,000.00	4.152014	186.84
Arcade Fire	TOTAL	45,669	-13.8	45,000.00	.542396	24.41
If 65 or over, and	this is your prima	ry residence, you may be				
eligible for a Sr. C	Citizen exemption	You must apply by 3/1.				

PENALTY SCHEDULE	Penalty/Interest	Amount	Total Due	TOTAL TAVECDUE
Due By: 01/31/2017	0.00	789.72	789.72	TOTAL TAXES DUE
02/28/2017	7.90	789.72	797.62	
03/31/2017	15.79	789.72	805.51	

\$789.72

Apply For Third Party Notification By: 12/15/2017

CHECK BOX [] AND RETURN ENTIRE BILL FOR RECEIPT

Bill No. 000659 2017 TOWN & COUNTY TAXES 044200 14.004-1-18.15 RECEIVER'S STUB Freedom Town of: Pay By: 01/31/2017 **Bank Code** 0.00 789.72 789.72 School: Cuba-Rush Cent 02/28/2017 7.90 789.72 797.62 Property Address: 49 Ruff Rd TOTAL TAXES DUE 03/31/2017 15.79 789.72 805.51 \$789.72

King Donald D., Jr. 6511 Seneca St Elma, NY 14057



* For Fiscal Year 01/01/2017 to 12/31/2017

* Warrant Date 01/01/2017

Bill No. Sequence No.

000660 674 1 of 1

Page No.

MAKE CHECKS PAYABLE TO:

Freedom Tax Collector 1188 Eagle Street POB 89 Sandusky, NY 14133

716-492-0961 ext 1

TO PAY IN PERSON

Sat 9:00AM - Noon

1188 Eagle St Mon 9:00AM-1PM Wed noon-3PM (Jan only) Thurs 12-3PM (Jan only) & 6-8 Fri 9:00AM-1PM

King Donald D., Jr. 6511 Seneca St Elma, NY 14059

SWIS S/B/L ADDRESS & LEGAL DESCRIPTION & CK DIGIT

044200 14.004-1-18.17 Address: East County Line Rd

Town of: Freedom **School:** Cuba-Rush Cent

NYS Tax & Finance School District Code:

314 - Rural vac<10 **Roll Sect.** 1

4.10

Parcel Acreage:

Account No. 1580

Bank Code

Estimated State Aid: CNTY 21,300,484

9,300

9,300

100.00

TOWN 92,000

PROPERTY TAXPAYER'S BILL OF RIGHTS

The Total Assessed Value of this property is:

The Uniform Percentage of Value used to establish assessments in your municipality was:

The assessor estimates the Full Market Value of this property as of July 1, 2015 was:

If you feel your assessment is too high, you have the right to seek a reduction in the future. For further information, please talk to your assessor or go to www.cattco.org/real_property. Please note that the period for filing complaints on the above assessment has passed.

Exemption Value Tax Purpose Full Value Estimate Exemption Value Tax Purpose Full Value Estimate

PROPERTY TAXES			% Change From	Taxable Assessed Value or Units	Rates per \$1000	
Taxing Purpose		Total Tax Levy	Prior Year		or per Unit	Tax Amount
County Tax - 2017		54,596,538	2.2	9,300.00	12.854959	119.55
Town Tax - 2017		486,474	0.5	9,300.00	4.152014	38.61
Arcade Fire	TOTAL	45,669	-13.8	9,300.00	.542396	5.04
If 65 or over, and this is your primary residence, you may be						
eligible for a Sr. Citizen exemption. You must apply by 3/1.						
For more information, ca	all your assesso	r at 716/492-0961				

Property description(s): 02/	03 06 03 L/p	704-557	Ff 660.00
PENALTY SCHEDULE	Penalty/Interest	Amount	Total Due
Due By: 01/31/2017	0.00	163.20	163.20
02/28/2017	1.63	163.20	164.83
03/31/2017	3.26	163.20	166.46

TOTAL TAXES DUE

\$163.20

Apply For Third Party Notification By: 12/15/2017

Taxes paid by _____CA CH

CHECK BOX [] AND RETURN ENTIRE BILL FOR RECEIPT

Bill No. 000660 2017 TOWN & COUNTY TAXES 044200 14.004-1-18.17 RECEIVER'S STUB Freedom Town of: Pay By: 01/31/2017 **Bank Code** 0.00 163.20 163.20 School: Cuba-Rush Cent 02/28/2017 1.63 163.20 164.83 Property Address: TOTAL TAXES DUE East County Line Rd 03/31/2017 163.20 166.46 3.26 \$163.20

King Donald D., Jr. 6511 Seneca St Elma, NY 14059



* For Fiscal Year 01/01/2017 to 12/31/2017

* Warrant Date 01/01/2017

Bill No. Sequence No.

000661 675

Page No.

1 of 1

MAKE CHECKS PAYABLE TO:

Freedom Tax Collector 1188 Eagle Street POB 89 Sandusky, NY 14133

716-492-0961 ext 1

TO PAY IN PERSON

Sat 9:00AM - Noon

1188 Eagle St Mon 9:00AM-1PM Wed noon-3PM (Jan only) Thurs 12-3PM (Jan only) & 6-8 Fri 9:00AM-1PM

King Eldon III PO Box 28

Freedom, NY 14065

SWIS S/B/L ADDRESS & LEGAL DESCRIPTION & CK DIGIT

5.004-1-15.34 044200

Address: 1978 Clear Meadow Dr

Town of: Freedom

School: Yorkshire/pioneer

NYS Tax & Finance School District Code:

300,000

100.00

300,000

210 - 1 Family Res Roll Sect. 1

Parcel Acreage: 5.00

Account No.

Estimated State Aid:

Bank Code

CNTY 21,300,484

TOWN 92,000

PROPERTY TAXPAYER'S BILL OF RIGHTS

The Total Assessed Value of this property is:

The Uniform Percentage of Value used to establish assessments in your municipality was:

The assessor estimates the Full Market Value of this property as of July 1, 2015 was:

If you feel your assessment is too high, you have the right to seek a reduction in the future. For further information, please talk to your assessor or go to www.cattco.org/real_property. Please note that the period for filing complaints

on the above assessment has passed.

For more information, call your assessor at 716/492-0961

Value Tax Purpose Full Value Estimate Value Exemption Exemption Tax Purpose Full Value Estimate

PROPERTY TAX	ES		% Change From	Taxable Assessed Value or Units	Rates per \$1000	
Taxing Purpose		Total Tax Levy	Prior Year		or per Unit	Tax Amount
County Tax - 2017		54,596,538	2.2	300,000.00	12.854959	3,856.49
Town Tax - 2017		486,474	0.5	300,000.00	4.152014	1,245.60
Arcade Fire	TOTAL	45,669	-13.8	300,000.00	.542396	162.72
If 65 or over, and this is your primary residence, you may be						
eligible for a Sr. Cit	izen exemption	You must apply by 3/1.				

Property description(s): 15/23 06 04

PENALTY SCHEDULE	Penaity/Interest	<u>Amount</u>	Total Due
Due By: 01/31/2017	0.00	5,264.81	5,264.81
02/28/2017	52.65	5,264.81	5,317.46
03/31/2017	105.30	5,264.81	5,370.11

TOTAL TAXES DUE

\$5,264.81

Apply For Third Party Notification By: 12/15/2017

Freedom

Yorkshire/pioneer

1978 Clear Meadow Dr

CHECK BOX [] AND RETURN ENTIRE BILL FOR RECEIPT

2017 TOWN & COUNTY TAXES RECEIVER'S STUB

Pay By: 01/31/2017 0.00 5.264.81

5.264.81 02/28/2017 52.65 5,264.81 5,317.46 03/31/2017 105.30 5,264.81 5,370.11

TOTAL TAXES DUE

044200 5.004-1-15.34

Bill No.

Bank Code

\$5,264.81

000661

King Eldon III PO Box 28 Freedom, NY 14065

Town of:

School:

Property Address:



* For Fiscal Year 01/01/2017 to 12/31/2017

* Warrant Date 01/01/2017

Bill No. Sequence No.

000662 676

Page No.

1 of 1

MAKE CHECKS PAYABLE TO:

Freedom Tax Collector 1188 Eagle Street POB 89 Sandusky, NY 14133

716-492-0961 ext 1

TO PAY IN PERSON

Sat 9:00AM - Noon

1188 Eagle St Mon 9:00AM-1PM Wed noon-3PM (Jan only) Thurs 12-3PM (Jan only) & 6-8 Fri 9:00AM-1PM

King Eldon Jr King Eldon III 11939 S Rte.98 Arcade, NY 14009

SWIS S/B/L ADDRESS & LEGAL DESCRIPTION & CK DIGIT

044200 5.004-1-10.1

Address: 11852 Bixby Hill Rd

Town of: Freedom

School: Yorkshire/pioneer

NYS Tax & Finance School District Code:

105 - Vac farmland Roll Sect. 1

Parcel Acreage: Account No.

15.47

Bank Code

18,600

100.00

18,600

CNTY 21,300,484 **Estimated State Aid:**

TOWN 92,000

PROPERTY TAXPAYER'S BILL OF RIGHTS

The Total Assessed Value of this property is:

The Uniform Percentage of Value used to establish assessments in your municipality was: The assessor estimates the Full Market Value of this property as of July 1, 2015 was:

If you feel your assessment is too high, you have the right to seek a reduction in the future. For further information, please talk to your assessor or go to www.cattco.org/real_property. Please note that the period for filing complaints on the above assessment has passed.

Value Tax Purpose Full Value Estimate Value Full Value Estimate Exemption Exemption Tax Purpose Ag Dist 8,480 CO/TOWN/SCH 8,480

PROPERTY TAX Taxing Purpose	<u>ES</u>	Total Tax Levy	% Change From <u>Prior Year</u>	Taxable Assessed Value or Units	Rates per \$1000 or per Unit	Tax Amount
County Tax - 2017		54,596,538	2.2	10,120.00	12.854959	130.09
Town Tax - 2017		486,474	0.5	10,120.00	4.152014	42.02
Arcade Fire	TOTAL	45,669	-13.8	18,600.00	.542396	10.09
If 65 or over, and this is your primary residence, you may be						
eligible for a Sr. Cit	tizen exemption.	You must apply by 3/1.				

MAY BE SUBJECT TO PAYMENT UNDER AG DIST LAW UNTIL 2020

For more information, call your assessor at 716/492-0961

Property description(s): 24 06 04

HEDULE <u>renaity/interes</u>	Amount Total Due	,
1/2017 0.00	182.20 182.20	
8/2017 1.82	182.20 184.02	
1/2017 3.64	182.20 185.84	
8/2017 1.82	182.20 184.02	

TOTAL TAXES DUE

\$182.20

Apply For Third Party Notification By: 12/15/2017

CHECK BOX [] AND RETURN ENTIRE BILL FOR RECEIPT

		20:	17 TOWN & (COUNTY TAX	KES		Bill No.	000662
Town of:	Freedom		RECEIVER'S	S STUB			044200	5.004-1-10.1
School:	Yorkshire/pioneer	Pay By:	01/31/2017	0.00	182.20	182.20	Bank Cod	e
Property Address:	11852 Bixby Hill Rd	(02/28/2017	1.82	182.20	184.02	TOTAL	TAXES DUE
1	11002 2210 / 11111 110	(03/31/2017	3.64	182.20	185.84	101112	\$182.20

King Eldon Jr King Eldon III 11939 S Rte.98 Arcade, NY 14009



* For Fiscal Year 01/01/2017 to 12/31/2017

* Warrant Date 01/01/2017

Bill No. Sequence No.

000663 677

Page No.

1 of 1

MAKE CHECKS PAYABLE TO:

Freedom Tax Collector 1188 Eagle Street POB 89 Sandusky, NY 14133

716-492-0961 ext 1

TO PAY IN PERSON

1188 Eagle St Mon 9:00AM-1PM Wed noon-3PM (Jan only) Thurs 12-3PM (Jan only) & 6-8

Fri 9:00AM-1PM Sat 9:00AM - Noon

King Eldon Jr King Eldon III 11939 Route 98 S Arcade, NY 14009 SWIS S/B/L ADDRESS & LEGAL DESCRIPTION & CK DIGIT

5.004-1-15.3 044200

Address: Rte 98 Town of: Freedom

School: Yorkshire/pioneer

NYS Tax & Finance School District Code:

37,900

100.00

37,900

270 - Mfg housing Roll Sect. 1

Parcel Acreage:

Account No.

Estimated State Aid:

Bank Code

CNTY 21,300,484

4.35

TOWN 92,000

PROPERTY TAXPAYER'S BILL OF RIGHTS

The Total Assessed Value of this property is:

The Uniform Percentage of Value used to establish assessments in your municipality was:

The assessor estimates the Full Market Value of this property as of July 1, 2015 was:

If you feel your assessment is too high, you have the right to seek a reduction in the future. For further information, please talk to your assessor or go to www.cattco.org/real_property. Please note that the period for filing complaints on the above assessment has passed.

Value Tax Purpose Full Value Estimate Value Exemption Exemption Tax Purpose Full Value Estimate

PROPERTY TAXE <u>Taxing Purpose</u>	<u>ES</u>	Total Tax Levy	% Change From <u>Prior Year</u>	Taxable Assessed Value or Units	Rates per \$1000 or per Unit	Tax Amount
County Tax - 2017		54,596,538	2.2	37,900.00	12.854959	487.20
Town Tax - 2017		486,474	0.5	37,900.00	4.152014	157.36
Arcade Fire	TOTAL	45,669	-13.8	37,900.00	.542396	20.56
If 65 or over, and this is your primary residence, you may be						
eligible for a Sr. Citizen exemption. You must apply by 3/1.						
For more information, call your assessor at 716/492-0961						

Property description(s): 16 06 04

PENALTY SCHEDULE	Penalty/Interest	Amount	Total Due
Due By: 01/31/2017	0.00	665.12	665.12
02/28/2017	6.65	665.12	671.77
03/31/2017	13.30	665.12	678.42

TOTAL TAXES DUE

\$665.12

Apply For Third Party Notification By: 12/15/2017

CHECK BOX [] AND RETURN ENTIRE BILL FOR RECEIPT

Bill No. 000663 2017 TOWN & COUNTY TAXES 044200 5.004-1-15.3 RECEIVER'S STUB Freedom Town of: 665.12 Bank Code Pay By: 01/31/2017 0.00 665.12 School: Yorkshire/pioneer 02/28/2017 6.65 665.12 671.77 Property Address: TOTAL TAXES DUE Rte 98 03/31/2017 13.30 665.12 678.42 \$665.12

King Eldon Jr King Eldon III 11939 Route 98 S Arcade, NY 14009



* For Fiscal Year 01/01/2017 to 12/31/2017

* Warrant Date 01/01/2017

Bill No. Sequence No.

000664 678

Page No.

1 of 1

MAKE CHECKS PAYABLE TO: Freedom Tax Collector 1188 Eagle Street POB 89

Sandusky, NY 14133 716-492-0961 ext 1

TO PAY IN PERSON

1188 Eagle St Mon 9:00AM-1PM Wed noon-3PM (Jan only) Thurs 12-3PM (Jan only) & 6-8

Fri 9:00AM-1PM Sat 9:00AM - Noon

King Eldon Jr 2035 Clear Meadow Dr Freedom, NY 14065

SWIS S/B/L ADDRESS & LEGAL DESCRIPTION & CK DIGIT

5.004-1-15.21 044200

Address: 2029 Clear Meadow Dr

Town of: Freedom

Yorkshire/pioneer School:

NYS Tax & Finance School District Code:

210 - 1 Family Res Roll Sect. 1

Parcel Acreage: 3.15

Account No.

Bank Code

CNTY 21,300,484 **Estimated State Aid:**

159,400

100.00

159,400

TOWN 92,000

PROPERTY TAXPAYER'S BILL OF RIGHTS

The Total Assessed Value of this property is:

The Uniform Percentage of Value used to establish assessments in your municipality was:

The assessor estimates the Full Market Value of this property as of July 1, 2015 was:

If you feel your assessment is too high, you have the right to seek a reduction in the future. For further information, please talk to your assessor or go to www.cattco.org/real_property. Please note that the period for filing complaints on the above assessment has passed.

Value Tax Purpose Full Value Estimate Value Exemption Exemption Tax Purpose Full Value Estimate

PROPERTY TAXES			% Change From	Taxable Assessed Value or Units	Rates per \$1000	
Taxing Purpose		Total Tax Levy	Prior Year		or per Unit	Tax Amount
County Tax - 2017		54,596,538	2.2	159,400.00	12.854959	2,049.08
Town Tax - 2017		486,474	0.5	159,400.00	4.152014	661.83
Arcade Fire	TOTAL	45,669	-13.8	159,400.00	.542396	86.46
If 65 or over, and this is your primary residence, you may be						
eligible for a Sr. Citizen exemption. You must apply by 3/1.						
For more information, o	call your asses	sor at 716/492-0961				

Property description(s): 15/23 06 04

Penaity/Interest	<u>Amount</u>	<u> 1 otai Due</u>
0.00	2,797.37	2,797.37
27.97	2,797.37	2,825.34
55.95	2,797.37	2,853.32
	0.00 27.97	0.00 2,797.37 27.97 2,797.37

TOTAL TAXES DUE

55.95

\$2,797.37

000664

\$2,797.37

Apply For Third Party Notification By: 12/15/2017

2,853.32

CHECK BOX [] AND RETURN ENTIRE BILL FOR RECEIPT

Bill No. 2017 TOWN & COUNTY TAXES 044200 5.004-1-15.21 RECEIVER'S STUB Freedom Town of: Pay By: 01/31/2017 **Bank Code** 0.00 2,797.37 2,797,37 School: Yorkshire/pioneer 02/28/2017 27.97 2,797.37 2,825.34 Property Address: 2029 Clear Meadow Dr TOTAL TAXES DUE

03/31/2017

King Eldon Jr 2035 Clear Meadow Dr Freedom, NY 14065



2,797.37

* For Fiscal Year 01/01/2017 to 12/31/2017

* Warrant Date 01/01/2017

Bill No. Sequence No.

000665 679

1 of 1

Page No.

MAKE CHECKS PAYABLE TO:

Freedom Tax Collector 1188 Eagle Street POB 89 Sandusky, NY 14133

716-492-0961 ext 1

TO PAY IN PERSON

1188 Eagle St Mon 9:00AM-1PM Wed noon-3PM (Jan only) Thurs 12-3PM (Jan only) & 6-8

Fri 9:00AM-1PM Sat 9:00AM - Noon

King Eldon Jr 2035 Clearmeadow Dr Freedom, NY 14065

SWIS S/B/L ADDRESS & LEGAL DESCRIPTION & CK DIGIT

5.004-1-15.25 044200

Address: 1949 Clear Meadow Dr

Town of: Freedom

School: Yorkshire/pioneer

NYS Tax & Finance School District Code:

210 - 1 Family Res Roll Sect. 1

Parcel Acreage: 5.01

Account No.

Bank Code

Estimated State Aid:

104,600

100.00

104,600

CNTY 21,300,484

TOWN 92,000

PROPERTY TAXPAYER'S BILL OF RIGHTS

The Total Assessed Value of this property is:

The Uniform Percentage of Value used to establish assessments in your municipality was: The assessor estimates the Full Market Value of this property as of July 1, 2015 was:

If you feel your assessment is too high, you have the right to seek a reduction in the future. For further information, please talk to your assessor or go to www.cattco.org/real_property. Please note that the period for filing complaints on the above assessment has passed.

For more information, call your assessor at 716/492-0961

Value Tax Purpose Full Value Estimate Value Exemption Exemption Tax Purpose Full Value Estimate

PROPERTY TAXE	E <u>S</u>		% Change From	Taxable Assessed Value or Units	Rates per \$1000	
Taxing Purpose		Total Tax Levy	Prior Year		or per Unit	Tax Amount
County Tax - 2017		54,596,538	2.2	104,600.00	12.854959	1,344.63
Town Tax - 2017		486,474	0.5	104,600.00	4.152014	434.30
Arcade Fire	TOTAL	45,669	-13.8	104,600.00	.542396	56.73
If 65 or over, and this is your primary residence, you may be						
eligible for a Sr. Citi	zen exemption	You must apply by 3/1.				

Property description(s): 15 06 04

Penalty/Interest	<u>Amount</u>	Total Due
0.00	1,835.66	1,835.66
18.36	1,835.66	1,854.02
36.71	1,835.66	1,872.37
	0.00 18.36	0.00 1,835.66 18.36 1,835.66

TOTAL TAXES DUE

\$1,835.66

\$1,835.66

Apply For Third Party Notification By: 12/15/2017

CHECK BOX [] AND RETURN ENTIRE BILL FOR RECEIPT

Bill No. 000665 2017 TOWN & COUNTY TAXES 044200 5.004-1-15.25 RECEIVER'S STUB Town of: Freedom Pay By: 01/31/2017 **Bank Code** 0.00 1.835.66 1.835.66 School: Yorkshire/pioneer 02/28/2017 18.36 1,835.66 1,854.02 Property Address: TOTAL TAXES DUE 1949 Clear Meadow Dr 03/31/2017 36.71 1,835.66 1,872.37

King Eldon Jr 2035 Clearmeadow Dr Freedom, NY 14065



* For Fiscal Year 01/01/2017 to 12/31/2017

* Warrant Date 01/01/2017

Bill No. Sequence No.

000666 680

1 of 1

Page No.

MAKE CHECKS PAYABLE TO:

Freedom Tax Collector 1188 Eagle Street POB 89 Sandusky, NY 14133

716-492-0961 ext 1

TO PAY IN PERSON

Sat 9:00AM - Noon

1188 Eagle St Mon 9:00AM-1PM Wed noon-3PM (Jan only) Thurs 12-3PM (Jan only) & 6-8 Fri 9:00AM-1PM

King Eldon Jr. King Eldon III 11939 Route 98 South Arcade, NY 14009

SWIS S/B/L ADDRESS & LEGAL DESCRIPTION & CK DIGIT

044200 5.004-1-11.13

Address: Bixby Hill Rd-Off Co Rd90

Town of: Freedom

School: Yorkshire/pioneer

NYS Tax & Finance School District Code:

33.800

100.00

105 - Vac farmland Roll Sect. 1

28.15

Parcel Acreage:

Account No.

Bank Code

Estimated State Aid:

CNTY 21,300,484

TOWN 92,000

PROPERTY TAXPAYER'S BILL OF RIGHTS

The Total Assessed Value of this property is:

The Uniform Percentage of Value used to establish assessments in your municipality was: The assessor estimates the Full Market Value of this property as of July 1, 2015 was:

33.800 If you feel your assessment is too high, you have the right to seek a reduction in the future. For further information, please talk to your assessor or go to www.cattco.org/real_property. Please note that the period for filing complaints

on the above assessment has passed.

Value Tax Purpose Full Value Estimate Value Full Value Estimate Exemption Exemption Tax Purpose Ag Dist 16,843 CO/TOWN/SCH 16,843

PROPERTY TAXI Taxing Purpose	<u>ES</u>	Total Tax Levy	% Change From <u>Prior Year</u>	Taxable Assessed Value or Units	Rates per \$1000 or per Unit	Tax Amount	
County Tax - 2017		54,596,538	2.2	16,957.00	12.854959	217.98	
Town Tax - 2017		486,474	0.5	16,957.00	4.152014	70.41	
Arcade Fire	TOTAL	45,669	-13.8	33,800.00	.542396	18.33	
If 65 or over, and this is your primary residence, you may be							

eligible for a Sr. Citizen exemption. You must apply by 3/1. For more information, call your assessor at 716/492-0961

MAY BE SUBJECT TO PAYMENT UNDER AG DIST LAW UNTIL 2020

Property description(s): 23,24 6 4

PENALTY SCHEDULE	Penalty/Interest	Amount	Total Due	TOTAL TAVECDIE
Due By: 01/31/2017	0.00	306.72	306.72	TOTAL TAXES DUE
02/28/2017	3.07	306.72	309.79	
03/31/2017	6.13	306.72	312.85	

\$306.72

Apply For Third Party Notification By: 12/15/2017

CHECK BOX [] AND RETURN ENTIRE BILL FOR RECEIPT

		2017 TOW	'N & COUNTY T	AXES		Bill No.	000666
Town of:	Freedom	RECEI	VER'S STUB			044200	5.004-1-11.13
School:	Yorkshire/pioneer	Pay By: 01/31/2017	0.00	306.72	306.72	Bank Co	de
Property Address:	Bixby Hill Rd-Off Co Rd90	02/28/2017	3.07	306.72	309.79	TOTAL	TAXES DUE
	,	03/31/2017	6.13	306.72	312.85	3	\$306.72

King Eldon Jr. King Eldon III 11939 Route 98 South Arcade, NY 14009



* For Fiscal Year 01/01/2017 to 12/31/2017

* Warrant Date 01/01/2017

Bill No. Sequence No.

Page No.

MAKE CHECKS PAYABLE TO:

Freedom Tax Collector 1188 Eagle Street POB 89 Sandusky, NY 14133

716-492-0961 ext 1

TO PAY IN PERSON

1188 Eagle St Mon 9:00AM-1PM Wed noon-3PM (Jan only) Thurs 12-3PM (Jan only) & 6-8 Fri 9:00AM-1PM

Fri 9:00AM-1PM Sat 9:00AM - Noon

King Eldon Jr. King Eldon III 11939 Rt 98 South Arcade, NY 14009

SWIS S/B/L ADDRESS & LEGAL DESCRIPTION & CK DIGIT

044200 5.004-1-11.14 Address: Bixby Hill Rd **Town of:** Freedom

School: Yorkshire/pioneer

NYS Tax & Finance School District Code:

34,100

100.00

34,100

105 - Vac farmland Roll Sect. 1
Parcel Acreage: 28.45

Account No. 1458

account No. 1458

Bank Code

Estimated State Aid: CN

CNTY 21,300,484

TOWN 92,000

PROPERTY TAXPAYER'S BILL OF RIGHTS

The Total Assessed Value of this property is:

The **Uniform Percentage of Value** used to establish assessments in your municipality was:

The assessor estimates the **Full Market Value** of this property **as of July 1, 2015 was:**

If you feel your assessment is too high, you have the right to seek a reduction in the future. For further information, please talk to your assessor or go to www.cattco.org/real_property. Please note that the period for filing complaints

on the above assessment has passed.

 Exemption
 Value
 Tax Purpose
 Full Value Estimate
 Exemption
 Value
 Tax Purpose
 Full Value Estimate

 Ag Dist
 19,992
 CO/TOWN/SCH
 19,992

PROPERTY TAX Taxing Purpose		Total Tax Levy	% Change From <u>Prior Year</u>	Taxable Assessed Value or Units	Rates per \$1000 or per Unit	<u>Tax Amount</u>	
County Tax - 2017	7	54,596,538	2.2	14,108.00	12.854959	181.36	
Town Tax - 2017		486,474	0.5	14,108.00	4.152014	58.58	
Arcade Fire	TOTAL	45,669	-13.8	34,100.00	.542396	18.50	
If 65 or over, and	If 65 or over, and this is your primary residence, you may be						
eligible for a Sr. C	itizen exemption	You must apply by 3/1					

MAY BE SUBJECT TO PAYMENT UNDER AG DIST LAW UNTIL 2020

For more information, call your assessor at 716/492-0961

PENALTY SCHEDULE	Penalty/Interest	Amount	Total Due	TOTAL TAYED DIE	\$250 44
Due By: 01/31/2017	0.00	258.44	258.44	TOTAL TAXES DUE	\$258.44
02/28/2017	2.58	258.44	261.02		
03/31/2017	5.17	258.44	263.61		

Apply For Third Party Notification By: 12/15/2017

Taxes paid by_____CA_CH

CHECK BOX [] AND RETURN ENTIRE BILL FOR RECEIPT

Bill No. 000667 2017 TOWN & COUNTY TAXES 044200 5.004-1-11.14 RECEIVER'S STUB Freedom Town of: Pay By: 01/31/2017 **Bank Code** 0.00 258.44 258.44 School: Yorkshire/pioneer 02/28/2017 2.58 258.44 261.02 Property Address: Bixby Hill Rd TOTAL TAXES DUE 03/31/2017 258.44 263.61 5.17 \$258.44

King Eldon Jr. King Eldon III 11939 Rt 98 South Arcade, NY 14009



* For Fiscal Year 01/01/2017 to 12/31/2017

MAKE CHECKS PAYABLE TO:

Freedom Tax Collector

Sandusky, NY 14133

716-492-0961 ext 1

1188 Eagle Street POB 89

* Warrant Date 01/01/2017

TO PAY IN PERSON

Wed noon-3PM (Jan only)

Fri 9:00AM-1PM

Sat 9:00AM - Noon

1188 Eagle St Mon 9:00AM-1PM

Thurs 12-3PM (Jan only) & 6-8

Bill No. Sequence No.

Page No.

000668

682 1 of 1

SWIS S/B/L ADDRESS & LEGAL DESCRIPTION & CK DIGIT

Clear Meadow Dr

5.004-1-15.19 044200

Town of: Freedom

Address:

Yorkshire/pioneer School:

NYS Tax & Finance School District Code:

312 - Vac w/imprv Roll Sect. 1 Parcel Acreage: 5.21

63,000

100.00

63,000

Account No. 1250 **Bank Code** 017

Estimated State Aid:

CNTY 21,300,484

TOWN 92,000

King Eldon Jr.

2083 Clear Meadow Dr Freedom, NY 14065

PROPERTY TAXPAYER'S BILL OF RIGHTS

The Total Assessed Value of this property is:

The Uniform Percentage of Value used to establish assessments in your municipality was:

The assessor estimates the Full Market Value of this property as of July 1, 2015 was:

If you feel your assessment is too high, you have the right to seek a reduction in the future. For further information, please talk to your assessor or go to www.cattco.org/real_property. Please note that the period for filing complaints

on the above assessment has passed.

For more information, call your assessor at 716/492-0961

Value Tax Purpose Full Value Estimate Value Exemption Exemption Tax Purpose Full Value Estimate

PROPERTY TAXES			% Change From	Taxable Assessed Value or Units	Rates per \$1000	
Taxing Purpose		Total Tax Levy	Prior Year		or per Unit	Tax Amount
County Tax - 2017		54,596,538	2.2	63,000.00	12.854959	809.86
Town Tax - 2017		486,474	0.5	63,000.00	4.152014	261.58
Arcade Fire	TOTAL	45,669	-13.8	63,000.00	.542396	34.17
If 65 or over, and this is your primary residence, you may be						
eligible for a Sr. Citize	en exemption.	You must apply by 3/1.				

Property description(s): 23 06 04

PENALTY SCHEDULE	Penaity/Interest	<u>Amount</u>	Total Due
Due By: 01/31/2017	0.00	1,105.61	1,105.61
02/28/2017	11.06	1,105.61	1,116.67
03/31/2017	22.11	1,105.61	1,127.72

TOTAL TAXES DUE

\$1,105.61

Apply For Third Party Notification By: 12/15/2017

CHECK BOX [] AND RETURN ENTIRE BILL FOR RECEIPT

Bill No. 000668 2017 TOWN & COUNTY TAXES 044200 5.004-1-15.19 RECEIVER'S STUB Town of: Freedom Pay By: 01/31/2017 Bank Code 017 0.00 1.105.61 1.105.61 School: Yorkshire/pioneer 02/28/2017 11.06 1,105.61 1,116.67 Property Address: TOTAL TAXES DUE Clear Meadow Dr 03/31/2017 22.11 1,105.61 1,127.72 \$1,105.61

King Eldon Jr. 2083 Clear Meadow Dr Freedom, NY 14065



* For Fiscal Year 01/01/2017 to 12/31/2017

* Warrant Date 01/01/2017

Bill No. Sequence No.

000669 683

Page No.

1 of 1

MAKE CHECKS PAYABLE TO:

Freedom Tax Collector 1188 Eagle Street POB 89 Sandusky, NY 14133

716-492-0961 ext 1

TO PAY IN PERSON

Sat 9:00AM - Noon

1188 Eagle St Mon 9:00AM-1PM Wed noon-3PM (Jan only) Thurs 12-3PM (Jan only) & 6-8 Fri 9:00AM-1PM

King Eldon M III PO Box 28

Freedom, NY 14065

SWIS S/B/L ADDRESS & LEGAL DESCRIPTION & CK DIGIT

5.004-1-15.11 044200

Address: 1818 Clear Meadow Dr

Town of: Freedom

School: Yorkshire/pioneer

NYS Tax & Finance School District Code:

127,400

100.00

127,400

210 - 1 Family Res Roll Sect. 1

Parcel Acreage: 5.10

Account No.

Bank Code

Estimated State Aid:

CNTY 21,300,484

TOWN 92,000

PROPERTY TAXPAYER'S BILL OF RIGHTS

The Total Assessed Value of this property is:

The Uniform Percentage of Value used to establish assessments in your municipality was: The assessor estimates the Full Market Value of this property as of July 1, 2015 was:

If you feel your assessment is too high, you have the right to seek a reduction in the future. For further information, please talk to your assessor or go to www.cattco.org/real_property. Please note that the period for filing complaints

on the above assessment has passed.

Value Tax Purpose Full Value Estimate Value Exemption Exemption Tax Purpose Full Value Estimate

PROPERTY TAXE	<u>ES</u>		% Change From	Taxable Assessed Value or Units	Rates per \$1000	
Taxing Purpose		Total Tax Levy	Prior Year		or per Unit	Tax Amount
County Tax - 2017		54,596,538	2.2	127,400.00	12.854959	1,637.72
Town Tax - 2017		486,474	0.5	127,400.00	4.152014	528.97
Arcade Fire	TOTAL	45,669	-13.8	127,400.00	.542396	69.10
If 65 or over, and thi	s is your prima	ry residence, you may be				
eligible for a Sr. Citizen exemption. You must apply by 3/1.						
For more information	n, call your asse	essor at 716/492-0961				

Property description(s): 15 06 04

renaity/interest	Amount	Total Due
0.00	2,235.79	2,235.79
22.36	2,235.79	2,258.15
44.72	2,235.79	2,280.51
	0.00 22.36	0.00 2,235.79 22.36 2,235.79

TOTAL TAXES DUE

\$2,235.79

Apply For Third Party Notification By: 12/15/2017

CHECK BOX [] AND RETURN ENTIRE BILL FOR RECEIPT

Bill No. 000669 2017 TOWN & COUNTY TAXES 044200 5.004-1-15.11 RECEIVER'S STUB Town of: Freedom Pay By: 01/31/2017 **Bank Code** 0.00 2,235,79 2,235,79 School: Yorkshire/pioneer 02/28/2017 22.36 2,235.79 2,258.15 Property Address: TOTAL TAXES DUE 1818 Clear Meadow Dr 03/31/2017 44.72 2,235.79 2,280.51 \$2,235.79

King Eldon M III PO Box 28 Freedom, NY 14065

* For Fiscal Year 01/01/2017 to 12/31/2017

* Warrant Date 01/01/2017

Bill No. Sequence No.

 $\begin{array}{c} 000670 \\ 684 \end{array}$

6

Page No. 1 of 1

MAKE CHECKS PAYABLE TO:

Freedom Tax Collector 1188 Eagle Street POB 89 Sandusky, NY 14133

716-492-0961 ext 1

TO PAY IN PERSON

1188 Eagle St Mon 9:00AM-1PM Wed noon-3PM (Jan only) Thurs 12-3PM (Jan only) & 6-8 Fri 9:00AM-1PM

Fri 9:00AM-1PM Sat 9:00AM - Noon

King Eldon M III 11939 Rte. 98 Arcade, NY 14009

SWIS S/B/L ADDRESS & LEGAL DESCRIPTION & CK DIGIT

044200 5.004-1-15.31

Address: Brown School House Rd

Town of: Freedom

School: Yorkshire/pioneer

NYS Tax & Finance School District Code:

314 - Rural vac<10 **Roll Sect.** 1

Parcel Acreage: 2.95

Account No. 1546

Bank Code

Estimated State Aid: CNTY

10.300

100.00

10.300

CNTY 21,300,484 TOWN 92,000

PROPERTY TAXPAYER'S BILL OF RIGHTS

The Total Assessed Value of this property is:

The Uniform Percentage of Value used to establish assessments in your municipality was:

The assessor estimates the Full Market Value of this property as of July 1, 2015 was:

If you feel your assessment is too high, you have the right to seek a reduction in the future. For further information, please talk to your assessor or go to www.cattco.org/real_property. Please note that the period for filing complaints on the above assessment has passed.

Exemption Value Tax Purpose Full Value Estimate Exemption Value Tax Purpose Full Value Estimate

PROPERTY TAXES		% Change From	Taxable Assessed Value or Units	Rates per \$1000		
Taxing Purpose	Total Tax Levy	Prior Year		or per Unit	Tax Amount	
County Tax - 2017	54,596,538	2.2	10,300.00	12.854959	132.41	
Town Tax - 2017	486,474	0.5	10,300.00	4.152014	42.77	
Arcade Fire TOTAL	45,669	-13.8	10,300.00	.542396	5.59	
If 65 or over, and this is your primary residence, you may be						
eligible for a Sr. Citizen exemption. You must apply by 3/1.						
For more information, call your as	ssessor at 716/492-0961					

Property description(s): 7,8,15&16 06 04

Penaity/Interest	Amount	<u> 1 otai Due</u>
0.00	180.77	180.77
1.81	180.77	182.58
3.62	180.77	184.39
	0.00 1.81	0.00 180.77 1.81 180.77

TOTAL TAXES DUE

\$180.77

Apply For Third Party Notification By: 12/15/2017

Taxes paid by _____CA CH

CHECK BOX [] AND RETURN ENTIRE BILL FOR RECEIPT

Bill No. 000670 2017 TOWN & COUNTY TAXES 044200 5.004-1-15.31 RECEIVER'S STUB Town of: Freedom Pay By: 01/31/2017 **Bank Code** 0.00 180.77 180.77 School: Yorkshire/pioneer 02/28/2017 1.81 180.77 182.58 Property Address: Brown School House Rd TOTAL TAXES DUE 03/31/2017 180.77 184.39 3.62 \$180.77

King Eldon M III 11939 Rte. 98 Arcade, NY 14009



* For Fiscal Year 01/01/2017 to 12/31/2017

* Warrant Date 01/01/2017

Bill No. Sequence No.

000671 685

Page No.

1 of 1

MAKE CHECKS PAYABLE TO:

Freedom Tax Collector 1188 Eagle Street POB 89 Sandusky, NY 14133

716-492-0961 ext 1

TO PAY IN PERSON

Sat 9:00AM - Noon

1188 Eagle St Mon 9:00AM-1PM Wed noon-3PM (Jan only) Thurs 12-3PM (Jan only) & 6-8 Fri 9:00AM-1PM

King Eldon M Jr King Eldon M III 1939 Route 98 Arcade, NY 14009

SWIS S/B/L ADDRESS & LEGAL DESCRIPTION & CK DIGIT

5.004-1-11.7 044200 Address: Bixby Hill Rd Town of: Freedom

School: Yorkshire/pioneer

NYS Tax & Finance School District Code:

35,800

100.00

35,800

322 - Rural vac>10 Roll Sect. 1

Parcel Acreage: Account No.

Bank Code

CNTY 21,300,484 **Estimated State Aid:**

30.00

TOWN 92,000

PROPERTY TAXPAYER'S BILL OF RIGHTS

The Total Assessed Value of this property is: The Uniform Percentage of Value used to establish assessments in your municipality was: The assessor estimates the Full Market Value of this property as of July 1, 2015 was:

If you feel your assessment is too high, you have the right to seek a reduction in the future. For further information, please talk to your assessor or go to www.cattco.org/real_property. Please note that the period for filing complaints on the above assessment has passed.

Value Tax Purpose Full Value Estimate Value Exemption Exemption Tax Purpose Full Value Estimate

PROPERTY TAXE	E <u>S</u>		% Change From	Taxable Assessed Value or Units	Rates per \$1000		
Taxing Purpose		Total Tax Levy	Prior Year	Tunusci i zisesseu Vuitue or einius	or per Unit	Tax Amount	
County Tax - 2017		54,596,538	2.2	35,800.00	12.854959	460.21	
Town Tax - 2017		486,474	0.5	35,800.00	4.152014	148.64	
Arcade Fire	TOTAL	45,669	-13.8	35,800.00	.542396	19.42	
If 65 or over, and thi	If 65 or over, and this is your primary residence, you may be						
eligible for a Sr. Citi	eligible for a Sr. Citizen exemption. You must apply by 3/1.						
For more informatio	n, call your asso	essor at 716/492-0961					

Property description(s): 23 06 04

Penalty/Interest	<u>Amount</u>	Total Due
0.00	628.27	628.27
6.28	628.27	634.55
12.57	628.27	640.84
	0.00 6.28	0.00 628.27 6.28 628.27

TOTAL TAXES DUE

\$628.27

Apply For Third Party Notification By: 12/15/2017

CHECK BOX [] AND RETURN ENTIRE BILL FOR RECEIPT

Bill No. 000671 2017 TOWN & COUNTY TAXES 044200 5.004-1-11.7 RECEIVER'S STUB Town of: Freedom Pay By: 01/31/2017 **Bank Code** 0.00 628.27 628.27 School: Yorkshire/pioneer 02/28/2017 6.28 628.27 634.55 Property Address: Bixby Hill Rd TOTAL TAXES DUE 640.84 03/31/2017 12.57 628.27 \$628.27

King Eldon M Jr King Eldon M III 1939 Route 98 Arcade, NY 14009



* For Fiscal Year 01/01/2017 to 12/31/2017

* Warrant Date 01/01/2017

Bill No. Sequence No.

000672

686

Page No. 1 of 1

MAKE CHECKS PAYABLE TO:

Freedom Tax Collector 1188 Eagle Street POB 89 Sandusky, NY 14133

716-492-0961 ext 1

TO PAY IN PERSON

1188 Eagle St Mon 9:00AM-1PM Wed noon-3PM (Jan only) Thurs 12-3PM (Jan only) & 6-8

Fri 9:00AM-1PM Sat 9:00AM - Noon

King Eldon M Jr King Eldon M III 11939 Route 98 South Arcade, NY 14009

SWIS S/B/L ADDRESS & LEGAL DESCRIPTION & CK DIGIT

5.004-1-14.2 044200

Address: Brown School House (Off)

Town of: Freedom

School: Yorkshire/pioneer

NYS Tax & Finance School District Code:

59,300

100.00

322 - Rural vac>10 Roll Sect. 1

87.64

Parcel Acreage:

Account No.

Estimated State Aid:

Bank Code

CNTY 21,300,484

TOWN 92,000

PROPERTY TAXPAYER'S BILL OF RIGHTS

The Total Assessed Value of this property is:

The Uniform Percentage of Value used to establish assessments in your municipality was: The assessor estimates the Full Market Value of this property as of July 1, 2015 was:

59,300 If you feel your assessment is too high, you have the right to seek a reduction in the future. For further information, please talk to your assessor or go to www.cattco.org/real_property. Please note that the period for filing complaints

on the above assessment has passed.

For more information, call your assessor at 716/492-0961

Value Tax Purpose Full Value Estimate Value Exemption Exemption Tax Purpose Full Value Estimate

PROPERTY TAX	<u>ES</u>		% Change From	Taxable Assessed Value or Units	Rates per \$1000	
Taxing Purpose		Total Tax Levy	Prior Year		or per Unit	Tax Amount
County Tax - 2017		54,596,538	2.2	59,300.00	12.854959	762.30
Town Tax - 2017		486,474	0.5	59,300.00	4.152014	246.21
Arcade Fire	TOTAL	45,669	-13.8	59,300.00	.542396	32.16
If 65 or over, and th	is is your prima	ry residence, you may be				
eligible for a Sr. Cit	izen exemption.	You must apply by 3/1.				

Property description(s): 16 6 4

PENALT	Y SCHEDULE	Penalty/Interest	<u>Amount</u>	Total Due
Due By:	01/31/2017	0.00	1,040.67	1,040.67
	02/28/2017	10.41	1,040.67	1,051.08
	03/31/2017	20.81	1,040.67	1,061.48

TOTAL TAXES DUE

\$1,040.67

Apply For Third Party Notification By: 12/15/2017

Brown School House (Off)

CHECK BOX [] AND RETURN ENTIRE BILL FOR RECEIPT

2017 TOWN & COUNTY TAXES RECEIVER'S STUB Town of: Freedom School: Yorkshire/pioneer

Pay By: 01/31/2017 02/28/2017

03/31/2017

0.00 1.040.67 10.41 1,040.67 20.81 1,040.67 1.040.67 1,051.08 1,061.48

Bill No. 000672 044200 5.004-1-14.2

Bank Code

TOTAL TAXES DUE

\$1,040.67

King Eldon M Jr King Eldon M III 11939 Route 98 South Arcade, NY 14009

Property Address:



* For Fiscal Year 01/01/2017 to 12/31/2017

* Warrant Date 01/01/2017

Bill No. Sequence No.

11.23

000673 687

Page No.

1 of 1

MAKE CHECKS PAYABLE TO:

Freedom Tax Collector 1188 Eagle Street POB 89 Sandusky, NY 14133

716-492-0961 ext 1

TO PAY IN PERSON

1188 Eagle St Mon 9:00AM-1PM Wed noon-3PM (Jan only) Thurs 12-3PM (Jan only) & 6-8 Fri 9:00AM-1PM

Sat 9:00AM - Noon

King Eldon M Jr 11939 Rt 98 S Arcade, NY 14009

SWIS S/B/L ADDRESS & LEGAL DESCRIPTION & CK DIGIT

5.004-1-15.1 044200

Address: Clear Meadow Dr

Town of: Freedom

Yorkshire/pioneer School:

NYS Tax & Finance School District Code:

20,300

100.00

20,300

105 - Vac farmland Roll Sect. 1

Parcel Acreage:

Account No.

Estimated State Aid:

Bank Code

CNTY 21,300,484

TOWN 92,000

PROPERTY TAXPAYER'S BILL OF RIGHTS

The Total Assessed Value of this property is:

The Uniform Percentage of Value used to establish assessments in your municipality was:

The assessor estimates the Full Market Value of this property as of July 1, 2015 was:

If you feel your assessment is too high, you have the right to seek a reduction in the future. For further information, please talk to your assessor or go to www.cattco.org/real_property. Please note that the period for filing complaints on the above assessment has passed.

Value Tax Purpose Full Value Estimate Value Exemption Exemption Tax Purpose Full Value Estimate Ag Dist 15,898 CO/TOWN/SCH 15,898

PROPERTY TAXI Taxing Purpose	E <u>S</u>	Total Tax Levy	% Change From <u>Prior Year</u>	Taxable Assessed Value or Units	Rates per \$1000 or per Unit	Tax Amount
County Tax - 2017		54,596,538	2.2	4,402.00	12.854959	56.59
Town Tax - 2017		486,474	0.5	4,402.00	4.152014	18.28
Arcade Fire	TOTAL	45,669	-13.8	20,300.00	.542396	11.01
If 65 or over, and the	is is your prima	ry residence, you may be				

eligible for a Sr. Citizen exemption. You must apply by 3/1. For more information, call your assessor at 716/492-0961

MAY BE SUBJECT TO PAYMENT UNDER AG DIST LAW UNTIL 2020

Property description(s): 8/15/16 06 04

PENALTY SCHEDULE	Penalty/Interest	<u>Amount</u>	Total Due	TOTAT
Due By: 01/31/2017	0.00	85.88	85.88	TOTAL
02/28/2017	0.86	85.88	86.74	
03/31/2017	1.72	85.88	87.60	

L TAXES DUE

\$85.88

Apply For Third Party Notification By: 12/15/2017

Yorkshire/pioneer

Clear Meadow Dr

CHECK BOX [] AND RETURN ENTIRE BILL FOR RECEIPT

2017 TOWN & COUNTY TAXES RECEIVER'S STUB Town of: Freedom

Pay By: 01/31/2017 02/28/2017 03/31/2017 0.00 85.88 0.86 85.88 1.72 85.88 85.88 86.74 87.60

Bill No. 000673 044200 5.004-1-15.1

Bank Code

TOTAL TAXES DUE

\$85.88

King Eldon M Jr 11939 Rt 98 S Arcade, NY 14009

Property Address:

School:



* For Fiscal Year 01/01/2017 to 12/31/2017

* Warrant Date 01/01/2017

Bill No. Sequence No. Page No.

000674

1 of 1

688

TO PAY IN PERSON

MAKE CHECKS PAYABLE TO:

Freedom Tax Collector 1188 Eagle Street POB 89 Sandusky, NY 14133

716-492-0961 ext 1

1188 Eagle St Mon 9:00AM-1PM Wed noon-3PM (Jan only) Thurs 12-3PM (Jan only) & 6-8

Fri 9:00AM-1PM Sat 9:00AM - Noon

King Eldon M Jr 11939 Route 98 S Arcade, NY 14009 SWIS S/B/L ADDRESS & LEGAL DESCRIPTION & CK DIGIT

044200 5.004-1-15.16 Address: Clear Meadow Dr

Town of: Freedom

Yorkshire/pioneer School:

NYS Tax & Finance School District Code:

20,000

100.00

20,000

105 - Vac farmland Roll Sect. 1

10.99

Parcel Acreage:

Account No.

Bank Code

Estimated State Aid:

CNTY 21,300,484

TOWN 92,000

PROPERTY TAXPAYER'S BILL OF RIGHTS

The Total Assessed Value of this property is:

The Uniform Percentage of Value used to establish assessments in your municipality was: The assessor estimates the Full Market Value of this property as of July 1, 2015 was:

If you feel your assessment is too high, you have the right to seek a reduction in the future. For further information, please talk to your assessor or go to www.cattco.org/real_property. Please note that the period for filing complaints on the above assessment has passed.

Value Tax Purpose Full Value Estimate Value Tax Purpose Full Value Estimate Exemption Exemption Ag Dist 7,864 CO/TOWN/SCH 7,864

PROPERTY TAX Taxing Purpose	<u>ES</u>	Total Tax Levy	% Change From <u>Prior Year</u>	Taxable Assessed Value or Units	Rates per \$1000 or per Unit	Tax Amount
County Tax - 2017		54,596,538	2.2	12,136.00	12.854959	156.01
Town Tax - 2017		486,474	0.5	12,136.00	4.152014	50.39
Arcade Fire	TOTAL	45,669	-13.8	20,000.00	.542396	10.85
If 65 or over, and the	nis is your prima	ry residence, you may be				
eligible for a Sr. Ci	tizen exemption.	You must apply by 3/1.				

MAY BE SUBJECT TO PAYMENT UNDER AG DIST LAW UNTIL 2020

For more information, call your assessor at 716/492-0961

Property description(s): 15/23 06 04

PENALTY SCHEDULE	Penalty/Interest	Amount	Total Due
Due By: 01/31/2017	0.00	217.25	217.25
02/28/2017	2.17	217.25	219.42
03/31/2017	4.35	217.25	221.60

TOTAL TAXES DUE

\$217.25

Apply For Third Party Notification By: 12/15/2017

CHECK BOX [] AND RETURN ENTIRE BILL FOR RECEIPT

T	F 1	2017 TOWN & C RECEIVER'S		XES		Bill No. 000674 044200 5.004-1-15.16
Town of: School:	Freedom Yorkshire/pioneer	Pay By: 01/31/2017	0.00	217.25	217.25	Bank Code
Property Address:	Clear Meadow Dr	02/28/2017 03/31/2017	2.17 4.35	217.25 217.25	219.42 221.60	TOTAL TAXES DUE

King Eldon M Jr 11939 Route 98 S Arcade, NY 14009



* For Fiscal Year 01/01/2017 to 12/31/2017

* Warrant Date 01/01/2017

Bill No. Sequence No.

000675 689

1 of 1

Page No.

MAKE CHECKS PAYABLE TO:

Freedom Tax Collector 1188 Eagle Street POB 89 Sandusky, NY 14133

716-492-0961 ext 1

TO PAY IN PERSON

1188 Eagle St Mon 9:00AM-1PM Wed noon-3PM (Jan only) Thurs 12-3PM (Jan only) & 6-8 Fri 9:00AM-1PM

Sat 9:00AM - Noon

King Eldon M Jr 2083 Clear Meadow Dr Freedom, NY 14065

SWIS S/B/L ADDRESS & LEGAL DESCRIPTION & CK DIGIT

5.004-1-15.17 044200

Address: 2035 Clear Meadow Dr

Town of: Freedom

School: Yorkshire/pioneer

NYS Tax & Finance School District Code:

240 - Rural res Roll Sect. 1

90.65

Parcel Acreage:

Account No. 1219

Bank Code

CNTY 21,300,484 **Estimated State Aid:** 275,300

100.00

TOWN 92,000

PROPERTY TAXPAYER'S BILL OF RIGHTS

The Total Assessed Value of this property is:

The Uniform Percentage of Value used to establish assessments in your municipality was: The assessor estimates the Full Market Value of this property as of July 1, 2015 was:

275,300 If you feel your assessment is too high, you have the right to seek a reduction in the future. For further information, please talk to your assessor or go to www.cattco.org/real_property. Please note that the period for filing complaints

on the above assessment has passed.

For more information, call your assessor at 716/492-0961

Value Tax Purpose Full Value Estimate Value Exemption Exemption Tax Purpose Full Value Estimate

PROPERTY TAXES Taxing Purpose	Total Tax Levy	% Change From <u>Prior Year</u>	Taxable Assessed Value or Units	Rates per \$1000 or per Unit	Tax Amount	
County Tax - 2017	54,596,538	2.2	275,300.00	12.854959	3,538.97	
Town Tax - 2017	486,474	0.5	275,300.00	4.152014	1,143.05	
Arcade Fire TOTA	AL 45,669	-13.8	275,300.00	.542396	149.32	
If 65 or over, and this is your primary residence, you may be						
eligible for a Sr. Citizen exer	nption. You must apply by 3/1.					

Property description(s): 15/23 06 04

PENALTY SCHEDULE	Penalty/Interest	<u>Amount</u>	Total Due
Due By: 01/31/2017	0.00	4,831.34	4,831.34
02/28/2017	48.31	4,831.34	4,879.65
03/31/2017	96.63	4,831.34	4,927.97

TOTAL TAXES DUE

\$4,831.34

Apply For Third Party Notification By: 12/15/2017

CHECK BOX [] AND RETURN ENTIRE BILL FOR RECEIPT

Bill No. 000675 2017 TOWN & COUNTY TAXES 044200 5.004-1-15.17 RECEIVER'S STUB Town of: Freedom Pay By: 01/31/2017 **Bank Code** 0.00 4.831.34 4.831.34 School: Yorkshire/pioneer 02/28/2017 48.31 4,831.34 4,879.65 Property Address: 2035 Clear Meadow Dr TOTAL TAXES DUE 4,831.34 03/31/2017 4,927.97 96.63 \$4,831.34

King Eldon M Jr 2083 Clear Meadow Dr Freedom, NY 14065



* For Fiscal Year 01/01/2017 to 12/31/2017

* Warrant Date 01/01/2017

Bill No. Sequence No.

000676

Page No.

690 1 of 1

MAKE CHECKS PAYABLE TO:

Freedom Tax Collector 1188 Eagle Street POB 89 Sandusky, NY 14133

716-492-0961 ext 1

TO PAY IN PERSON

1188 Eagle St Mon 9:00AM-1PM Wed noon-3PM (Jan only) Thurs 12-3PM (Jan only) & 6-8

Fri 9:00AM-1PM Sat 9:00AM - Noon

King Eldon M Jr King Eldon M 11939 Rte 98 S Arcade, NY 14009 SWIS S/B/L ADDRESS & LEGAL DESCRIPTION & CK DIGIT

5.004-1-15.28 044200 Address: 11939 Rte 98 Town of: Freedom

School: Yorkshire/pioneer

NYS Tax & Finance School District Code:

447 - Truck termnl Roll Sect. 1 Parcel Acreage: 4.55

Account No.

Bank Code

CNTY 21,300,484 **Estimated State Aid:**

246,800

100.00

246,800

TOWN 92,000

PROPERTY TAXPAYER'S BILL OF RIGHTS

The Total Assessed Value of this property is:

The Uniform Percentage of Value used to establish assessments in your municipality was: The assessor estimates the Full Market Value of this property as of July 1, 2015 was:

If you feel your assessment is too high, you have the right to seek a reduction in the future. For further information, please talk to your assessor or go to www.cattco.org/real_property. Please note that the period for filing complaints

on the above assessment has passed.

For more information, call your assessor at 716/492-0961

Value Tax Purpose Full Value Estimate Value Exemption Exemption Tax Purpose Full Value Estimate

PROPERTY TAX Taxing Purpose	ŒS	Total Tax Levy	% Change From <u>Prior Year</u>	Taxable Assessed Value or Units	Rates per \$1000 or per Unit	Tax Amount
County Tax - 2017		54,596,538	2.2	246,800.00	12.854959	3,172.60
Town Tax - 2017		486,474	0.5	246,800.00	4.152014	1,024.72
Arcade Fire	TOTAL	45,669	-13.8	246,800.00	.542396	133.86
If 65 or over, and t	his is your prima	ry residence, you may be				
eligible for a Sr. Ci	itizen exemption	You must apply by 3/1				

Property description(s): 08/16 06 04

Ff 208.00

PENALTY SCHEDULE	Penalty/Interest	<u>Amount</u>	Total Due	
Due By: 01/31/2017	0.00	4,331.18	4,331.18	
02/28/2017	43.31	4,331.18	4,374.49	
03/31/2017	86.62	4,331.18	4,417.80	

TOTAL TAXES DUE

\$4,331.18

Apply For Third Party Notification By: 12/15/2017

Freedom

Yorkshire/pioneer

11939 Rte 98

CHECK BOX [] AND RETURN ENTIRE BILL FOR RECEIPT

2017 TOWN & COUNTY TAXES RECEIVER'S STUB

Pay By: 01/31/2017 0.00 4.331.18 4.331.18 02/28/2017 43.31 4,331.18 03/31/2017 86.62 4,331.18

4,374.49 4,417.80

044200 5.004-1-15.28 **Bank Code**

Bill No.

TOTAL TAXES DUE \$4,331.18

000676

King Eldon M Jr King Eldon M 11939 Rte 98 S Arcade, NY 14009

Town of:

School:

Property Address:



* For Fiscal Year 01/01/2017 to 12/31/2017

* Warrant Date 01/01/2017

Bill No. Sequence No.

000677 691

Page No.

1 of 1

MAKE CHECKS PAYABLE TO:

Freedom Tax Collector 1188 Eagle Street POB 89 Sandusky, NY 14133

716-492-0961 ext 1

TO PAY IN PERSON

1188 Eagle St Mon 9:00AM-1PM Wed noon-3PM (Jan only) Thurs 12-3PM (Jan only) & 6-8 Fri 9:00AM-1PM

Sat 9:00AM - Noon

King Eldon M Jr 11939 Route 98 South Arcade, NY 14009

SWIS S/B/L ADDRESS & LEGAL DESCRIPTION & CK DIGIT

044200 5.004-1-15.29

Address: Brown School House Rd

Town of: Freedom

Yorkshire/pioneer School:

NYS Tax & Finance School District Code:

95,800

100.00

95,800

322 - Rural vac>10 Roll Sect. 1

Parcel Acreage: Account No. 1396

72.20

Bank Code

Estimated State Aid:

CNTY 21,300,484

TOWN 92,000

PROPERTY TAXPAYER'S BILL OF RIGHTS

The Total Assessed Value of this property is:

The Uniform Percentage of Value used to establish assessments in your municipality was: The assessor estimates the Full Market Value of this property as of July 1, 2015 was:

If you feel your assessment is too high, you have the right to seek a reduction in the future. For further information, please talk to your assessor or go to www.cattco.org/real_property. Please note that the period for filing complaints on the above assessment has passed.

Value Tax Purpose Full Value Estimate Value Tax Purpose Full Value Estimate Exemption Exemption 45,041 CO/TOWN/SCH Ag Dist 45,041

PROPERTY TAX	<u>ES</u>		% Change From	Taxable Assessed Value or Units	Rates per \$1000	
Taxing Purpose		Total Tax Levy	Prior Year		or per Unit	Tax Amount
County Tax - 2017		54,596,538	2.2	50,759.00	12.854959	652.50
Town Tax - 2017		486,474	0.5	50,759.00	4.152014	210.75
Arcade Fire	TOTAL	45,669	-13.8	95,800.00	.542396	51.96
If 65 or over, and this is your primary residence, you may be						
eligible for a Sr. Citizen exemption. You must apply by 3/1.						

MAY BE SUBJECT TO PAYMENT UNDER AG DIST LAW UNTIL 2020

For more information, call your assessor at 716/492-0961

Property description(s): 7,8,15&16 06 04

PENALTY SCHEDULE	Penalty/Interest	Amount	Total Due	ТОТА
Due By: 01/31/2017	0.00	915.21	915.21	TOTA
02/28/2017	9.15	915.21	924.36	
03/31/2017	18.30	915.21	933.51	

AL TAXES DUE

\$915.21

Apply For Third Party Notification By: 12/15/2017

CHECK BOX [] AND RETURN ENTIRE BILL FOR RECEIPT

T	P. 1	2017 TOWN & ' RECEIVER'		XES		Bill No. 000677 044200 5.004-1-15.29
Town of: School:	Freedom Yorkshire/pioneer	Pay By: 01/31/2017	0.00	915.21	915.21	Bank Code
Property Address:	Brown School House Rd	02/28/2017 03/31/2017	9.15 18.30	915.21 915.21	924.36 933.51	TOTAL TAXES DUE

King Eldon M Jr 11939 Route 98 South Arcade, NY 14009



* For Fiscal Year 01/01/2017 to 12/31/2017

MAKE CHECKS PAYABLE TO:

* Warrant Date 01/01/2017

Bill No. Sequence No.

000678

Page No.

692 1 of 1

Sat 9:00AM - Noon

TO PAY IN PERSON

Freedom Tax Collector 1188 Eagle Street POB 89 Sandusky, NY 14133

716-492-0961 ext 1

1188 Eagle St Mon 9:00AM-1PM Wed noon-3PM (Jan only) Thurs 12-3PM (Jan only) & 6-8 Fri 9:00AM-1PM

> King Eldon M Jr King Mary Jane 2083 Clear Meadow Dr Freedom, NY 14065

SWIS S/B/L ADDRESS & LEGAL DESCRIPTION & CK DIGIT

6.003-3-1.7 044200 Address: Bray Rd Town of: Freedom

School: Yorkshire/pioneer

NYS Tax & Finance School District Code:

322 - Rural vac>10 Roll Sect. 1

30.15

Parcel Acreage: Account No.

Bank Code

CNTY 21,300,484 **Estimated State Aid:**

TOWN 92,000

PROPERTY TAXPAYER'S BILL OF RIGHTS

The Total Assessed Value of this property is: 35,900 The Uniform Percentage of Value used to establish assessments in your municipality was: 100.00 The assessor estimates the Full Market Value of this property as of July 1, 2015 was: 35,900

If you feel your assessment is too high, you have the right to seek a reduction in the future. For further information, please talk to your assessor or go to www.cattco.org/real_property. Please note that the period for filing complaints

on the above assessment has passed.

For more information, call your assessor at 716/492-0961

Value Tax Purpose Full Value Estimate Value Exemption Exemption Tax Purpose Full Value Estimate

PROPERTY TAX Taxing Purpose		Total Tax Levy	% Change From <u>Prior Year</u>	Taxable Assessed Value or Units	Rates per \$1000 or per Unit	Tax Amount
County Tax - 2017	7	54,596,538	2.2	35,900.00	12.854959	461.49
Town Tax - 2017		486,474	0.5	35,900.00	4.152014	149.06
Arcade Fire	TOTAL	45,669	-13.8	35,900.00	.542396	19.47
If 65 or over, and t	this is your prima	ry residence, you may be				
eligible for a Sr. C	itizen exemption	You must apply by 3/1				

Property description(s): 40 06 03

PENALTY SCHEDULE	Penalty/Interest	<u>Amount</u>	Total Due	TO
Due By: 01/31/2017	0.00	630.02	630.02	TO
02/28/2017	6.30	630.02	636.32	
03/31/2017	12.60	630.02	642.62	

DTAL TAXES DUE

\$630.02

Apply For Third Party Notification By: 12/15/2017

CHECK BOX [] AND RETURN ENTIRE BILL FOR RECEIPT

Bill No. 000678 2017 TOWN & COUNTY TAXES 044200 RECEIVER'S STUB 6.003-3-1.7 Town of: Freedom Pay By: 01/31/2017 Bank Code 0.00 630.02 630.02 School: Yorkshire/pioneer 02/28/2017 6.30 630.02 636.32 Property Address: TOTAL TAXES DUE Bray Rd 03/31/2017 630.02 642.62 12.60 \$630.02

King Eldon M Jr King Mary Jane 2083 Clear Meadow Dr Freedom, NY 14065



* For Fiscal Year 01/01/2017 to 12/31/2017

* Warrant Date 01/01/2017

Bill No. Sequence No.

Page No.

CNTY 21,300,484

TOWN 92,000

MAKE CHECKS PAYABLE TO:

Freedom Tax Collector 1188 Eagle Street POB 89 Sandusky, NY 14133

716-492-0961 ext 1

TO PAY IN PERSON

Sat 9:00AM - Noon

1188 Eagle St Mon 9:00AM-1PM Wed noon-3PM (Jan only) Thurs 12-3PM (Jan only) & 6-8 Fri 9:00AM-1PM

Town of: Freedom

044200

Address:

School: Yorkshire/pioneer

5.004-1-24.1

SWIS S/B/L ADDRESS & LEGAL DESCRIPTION & CK DIGIT

NYS Tax & Finance School District Code: 240 - Rural res Roll Sect. 1

11691 Brown School House Rd

Parcel Acreage: Account No.

Estimated State Aid:

54.30

160,700

100.00

160,700

Bank Code

PROPERTY TAXPAYER'S BILL OF RIGHTS

The Total Assessed Value of this property is:

The Uniform Percentage of Value used to establish assessments in your municipality was:

KING ELDON M., III

KING TRACEY L. 1978 Clear Meadow Dr

Freedom, NY 14065

The assessor estimates the Full Market Value of this property as of July 1, 2015 was:

If you feel your assessment is too high, you have the right to seek a reduction in the future. For further information, please talk to your assessor or go to www.cattco.org/real_property. Please note that the period for filing complaints on the above assessment has passed.

Value Tax Purpose Full Value Estimate Value Exemption Exemption Tax Purpose Full Value Estimate Ag Distout 42,610 CO/TOWN/SCH 42,610

PROPERTY TAX Taxing Purpose		Total Tax Levy	% Change From <u>Prior Year</u>	Taxable Assessed Value or Units	Rates per \$1000 or per Unit	Tax Amount
County Tax - 2017	7	54,596,538	2.2	118,090.00	12.854959	1,518.04
Town Tax - 2017		486,474	0.5	118,090.00	4.152014	490.31
Arcade Fire	TOTAL	45,669	-13.8	160,700.00	.542396	87.16
If 65 or over, and	this is your prima	ry residence, you may be				
eligible for a Sr. C	itizen exemption	You must apply by 3/1				

MAY BE SUBJECT TO PAYMENT UNDER AG DIST LAW UNTIL 2023

For more information, call your assessor at 716/492-0961

Property description(s): 15 06 04

PENALTY SCHEDULE	Penalty/Interest	<u>Amount</u>	Total Due
Due By: 01/31/2017	0.00	2,095.51	2,095.51
02/28/2017	20.96	2,095.51	2,116.47
03/31/2017	41.91	2,095.51	2,137.42

TOTAL TAXES DUE

\$2,095.51

Apply For Third Party Notification By: 12/15/2017

CHECK BOX [] AND RETURN ENTIRE BILL FOR RECEIPT

2017 TOWN & COUNTY TAXES RECEIVER'S STUB Town of: Freedom School: Yorkshire/pioneer

Property Address: 11691 Brown School House Rd Pay By: 01/31/2017 02/28/2017 03/31/2017

0.00 2.095.51 20.96 2,095.51 41.91 2,095.51

2.095.51 2,116.47 2,137.42

Bill No. 000679 044200 5.004-1-24.1

Bank Code

TOTAL TAXES DUE

\$2,095.51

KING ELDON M., III KING TRACEY L. 1978 Clear Meadow Dr Freedom, NY 14065



* For Fiscal Year 01/01/2017 to 12/31/2017

* Warrant Date 01/01/2017

Bill No. Sequence No.

000680 694 1 of 1

Roll Sect. 1

Page No.

MAKE CHECKS PAYABLE TO:

Freedom Tax Collector 1188 Eagle Street POB 89 Sandusky, NY 14133

716-492-0961 ext 1

TO PAY IN PERSON

1188 Eagle St Mon 9:00AM-1PM Wed noon-3PM (Jan only) Thurs 12-3PM (Jan only) & 6-8

Fri 9:00AM-1PM Sat 9:00AM - Noon

KING ELDON M., JR. KING MARY JANE 2083 Clear Meadow Dr Freedom, NY 14065

SWIS S/B/L ADDRESS & LEGAL DESCRIPTION & CK DIGIT

5.004-1-24.3 044200

Address: Brown School House Rd

Town of: Freedom

Yorkshire/pioneer School:

NYS Tax & Finance School District Code:

322 - Rural vac>10

43,000

Parcel Acreage: 54.95

Account No. **Bank Code**

Estimated State Aid:

CNTY 21,300,484

TOWN 92,000

PROPERTY TAXPAYER'S BILL OF RIGHTS

The Total Assessed Value of this property is:

The Uniform Percentage of Value used to establish assessments in your municipality was: 100.00 The assessor estimates the Full Market Value of this property as of July 1, 2015 was: 43,000

If you feel your assessment is too high, you have the right to seek a reduction in the future. For further information, please talk to your assessor or go to www.cattco.org/real_property. Please note that the period for filing complaints on the above assessment has passed.

For more information, call your assessor at 716/492-0961

Value Tax Purpose Full Value Estimate Value Exemption Exemption Tax Purpose Full Value Estimate

PROPERTY TAX Taxing Purpose	KES	Total Tax Levy	% Change From <u>Prior Year</u>	Taxable Assessed Value or Units	Rates per \$1000 or per Unit	Tax Amount
County Tax - 2017	,	54,596,538	2.2	43,000.00	12.854959	552.76
Town Tax - 2017		486,474	0.5	43,000.00	4.152014	178.54
Arcade Fire	TOTAL	45,669	-13.8	43,000.00	.542396	23.32
If 65 or over, and t	his is your prima	ry residence, you may be				
eligible for a Sr. C	itizen exemption	You must apply by 3/1.				

Property description(s): 15 06 04

Penaity/Interest	Amount	<u> 1 otal Due</u>
0.00	754.62	754.62
7.55	754.62	762.17
15.09	754.62	769.71
	0.00 7.55	7.55 754.62

TOTAL TAXES DUE

\$754.62

Apply For Third Party Notification By: 12/15/2017

CHECK BOX [] AND RETURN ENTIRE BILL FOR RECEIPT

Bill No. 000680 2017 TOWN & COUNTY TAXES 044200 5.004-1-24.3 RECEIVER'S STUB Town of: Freedom 754.62 Bank Code Pay By: 01/31/2017 0.00 754.62 School: Yorkshire/pioneer 02/28/2017 7.55 754.62 762.17 Property Address: TOTAL TAXES DUE Brown School House Rd 03/31/2017 15.09 754.62 769.71 \$754.62

KING ELDON M., JR. KING MARY JANE 2083 Clear Meadow Dr Freedom, NY 14065



* For Fiscal Year 01/01/2017 to 12/31/2017

* Warrant Date 01/01/2017

Bill No. Sequence No. Page No.

000681 695

1 of 1

MAKE CHECKS PAYABLE TO:

Freedom Tax Collector 1188 Eagle Street POB 89 Sandusky, NY 14133

716-492-0961 ext 1

1188 Eagle St Mon 9:00AM-1PM Wed noon-3PM (Jan only) Thurs 12-3PM (Jan only) & 6-8 Fri 9:00AM-1PM

TO PAY IN PERSON

Sat 9:00AM - Noon

KING MARY JANE 2083 Clear Meadow Dr Freedom, NY 14065

SWIS S/B/L ADDRESS & LEGAL DESCRIPTION & CK DIGIT

5.004-1-15.22 044200

Address: 1889 Clear Meadow Dr

Town of: Freedom

Yorkshire/pioneer School:

NYS Tax & Finance School District Code:

155,400

100.00

155,400

210 - 1 Family Res Roll Sect. 1

5.01

Parcel Acreage:

Account No.

Estimated State Aid:

Bank Code

CNTY 21,300,484

TOWN 92,000

PROPERTY TAXPAYER'S BILL OF RIGHTS

The Total Assessed Value of this property is:

The Uniform Percentage of Value used to establish assessments in your municipality was: The assessor estimates the Full Market Value of this property as of July 1, 2015 was:

If you feel your assessment is too high, you have the right to seek a reduction in the future. For further information, please talk to your assessor or go to www.cattco.org/real_property. Please note that the period for filing complaints

on the above assessment has passed.

Exemption	Value Tax Purpose	Full Value Estimate	Exemption	<u>Value</u> <u>Tax Purpose</u>	Full Value Estimate
------------------	-------------------	---------------------	------------------	---------------------------------	---------------------

PROPERTY TAXE	E <u>S</u>		% Change From	Taxable Assessed Value or Units	Rates per \$1000	
Taxing Purpose		Total Tax Levy	Prior Year	Tunusci i zisesseu Vuitue or einius	or per Unit	Tax Amount
County Tax - 2017		54,596,538	2.2	155,400.00	12.854959	1,997.66
Town Tax - 2017		486,474	0.5	155,400.00	4.152014	645.22
Arcade Fire	TOTAL	45,669	-13.8	155,400.00	.542396	84.29
If 65 or over, and this is your primary residence, you may be						
eligible for a Sr. Citizen exemption. You must apply by 3/1.						
For more information	n, call your asso	essor at 716/492-0961				

Property description(s): 15 06 04

PENALTY SCHEDULE	renaity/interest	Amount	Total Due
Due By: 01/31/2017	0.00	2,727.17	2,727.17
02/28/2017	27.27	2,727.17	2,754.44
03/31/2017	54.54	2,727.17	2,781.71

TOTAL TAXES DUE

\$2,727.17

Apply For Third Party Notification By: 12/15/2017

CHECK BOX [] AND RETURN ENTIRE BILL FOR RECEIPT

Bill No. 000681 2017 TOWN & COUNTY TAXES 044200 5.004-1-15.22 RECEIVER'S STUB Freedom Town of: Pay By: 01/31/2017 **Bank Code** 0.00 2,727.17 2,727.17 School: Yorkshire/pioneer 02/28/2017 27.27 2,727.17 2,754.44 Property Address: TOTAL TAXES DUE 1889 Clear Meadow Dr 03/31/2017 54.54 2,781.71 2,727,17 \$2,727.17

KING MARY JANE 2083 Clear Meadow Dr Freedom, NY 14065



* For Fiscal Year 01/01/2017 to 12/31/2017

* Warrant Date 01/01/2017

Bill No. Sequence No.

000682

Page No.

696 1 of 1

MAKE CHECKS PAYABLE TO:

Freedom Tax Collector 1188 Eagle Street POB 89 Sandusky, NY 14133

716-492-0961 ext 1

TO PAY IN PERSON

Sat 9:00AM - Noon

1188 Eagle St Mon 9:00AM-1PM Wed noon-3PM (Jan only) Thurs 12-3PM (Jan only) & 6-8 Fri 9:00AM-1PM

King Michelle R 3707 Roszyk Hill Rd Machias, NY 14101

SWIS S/B/L ADDRESS & LEGAL DESCRIPTION & CK DIGIT

14.005-1-56 044200

Address: 11471 Mutton Hollow Rd

Town of: Freedom

School: Yorkshire/pioneer

NYS Tax & Finance School District Code:

21.300

100.00

21.300

270 - Mfg housing Roll Sect. 1 **Parcel Dimensions:** 100.00 X 200.00

Account No.

Bank Code

Estimated State Aid:

CNTY 21,300,484

TOWN 92,000

PROPERTY TAXPAYER'S BILL OF RIGHTS

For more information, call your assessor at 716/492-0961

The Total Assessed Value of this property is:

The Uniform Percentage of Value used to establish assessments in your municipality was: The assessor estimates the Full Market Value of this property as of July 1, 2015 was:

If you feel your assessment is too high, you have the right to seek a reduction in the future. For further information, please talk to your assessor or go to www.cattco.org/real_property. Please note that the period for filing complaints on the above assessment has passed.

Value Tax Purpose Full Value Estimate Value Exemption Exemption Tax Purpose Full Value Estimate

PROPERTY TAXI	<u>ES</u>	Total Tax Levy	% Change From <u>Prior Year</u>	Taxable Assessed Value or Units	Rates per \$1000 or per Unit	Tax Amount
County Tax - 2017		54,596,538	2.2	21,300.00	12.854959	273.81
Town Tax - 2017		486,474	0.5	21,300.00	4.152014	88.44
School Relevy						5.42
Arcade Fire	TOTAL	45,669	-13.8	21,300.00	.542396	11.55
If 65 or over, and this is your primary residence, you may be						
eligible for a Sr. Citizen exemption. You must apply by 3/1.						

Property description(s): 38 06 03

renaity/interest	Amount	Total Due
0.00	379.22	379.22
3.79	379.22	383.01
7.58	379.22	386.80
	0.00 3.79	0.00 379.22 3.79 379.22

TOTAL TAXES DUE

\$379.22

Apply For Third Party Notification By: 12/15/2017

CHECK BOX [] AND RETURN ENTIRE BILL FOR RECEIPT

Bill No. 000682 2017 TOWN & COUNTY TAXES 044200 14.005-1-56 RECEIVER'S STUB Town of: Freedom Pay By: 01/31/2017 **Bank Code** 0.00 379.22 379.22 School: Yorkshire/pioneer 02/28/2017 3.79 379.22 383.01 Property Address: TOTAL TAXES DUE 11471 Mutton Hollow Rd 03/31/2017 7.58 379.22 386.80 \$379.22

King Michelle R 3707 Roszyk Hill Rd Machias, NY 14101



* For Fiscal Year 01/01/2017 to 12/31/2017

* Warrant Date 01/01/2017

Bill No. Sequence No.

000683 697

Page No.

1 of 1

MAKE CHECKS PAYABLE TO:

Freedom Tax Collector 1188 Eagle Street POB 89 Sandusky, NY 14133

716-492-0961 ext 1

TO PAY IN PERSON

1188 Eagle St Mon 9:00AM-1PM Wed noon-3PM (Jan only) Thurs 12-3PM (Jan only) & 6-8

Fri 9:00AM-1PM Sat 9:00AM - Noon

King Michelle R 3707 Roszyk Hill Rd Machias, NY 14101

SWIS S/B/L ADDRESS & LEGAL DESCRIPTION & CK DIGIT

22.002-1-15 044200

Address: 10311 Marble Springs Rd

Town of: Freedom

School: Yorkshire/pioneer

NYS Tax & Finance School District Code:

64,000

100.00

64,000

210 - 1 Family Res Roll Sect. 1 **Parcel Dimensions:**

Account No.

72.60 X 203.00

Bank Code

Estimated State Aid:

CNTY 21,300,484

TOWN 92,000

PROPERTY TAXPAYER'S BILL OF RIGHTS

The Total Assessed Value of this property is:

For more information, call your assessor at 716/492-0961

The Uniform Percentage of Value used to establish assessments in your municipality was:

The assessor estimates the Full Market Value of this property as of July 1, 2015 was: If you feel your assessment is too high, you have the right to seek a reduction in the future. For further information,

please talk to your assessor or go to www.cattco.org/real_property. Please note that the period for filing complaints on the above assessment has passed.

Value Tax Purpose Full Value Estimate Value Exemption Exemption Tax Purpose Full Value Estimate

PROPERTY TAXE Taxing Purpose	<u> </u>	Total Tax Levy	% Change From <u>Prior Year</u>	Taxable Assessed Value or Units	Rates per \$1000 or per Unit	Tax Amount
County Tax - 2017		54,596,538	2.2	64,000.00	12.854959	822.72
Town Tax - 2017		486,474	0.5	64,000.00	4.152014	265.73
School Relevy						951.24
Delevan Fire	TOTAL	10,000	0.0	64,000.00	.422232	27.02
If 65 or over, and this is your primary residence, you may be						
eligible for a Sr. Citizen exemption. You must apply by 3/1.						

Property description(s): 18 06 04

Penaity/Interest	Amount 1 otal Due	
0.00	2,066.71	2,066.71
20.67	2,066.71	2,087.38
41.33	2,066.71	2,108.04
	0.00 20.67	0.00 2,066.71 20.67 2,066.71

TOTAL TAXES DUE

\$2,066.71

Apply For Third Party Notification By: 12/15/2017

10311 Marble Springs Rd

CHECK BOX [] AND RETURN ENTIRE BILL FOR RECEIPT

2017 TOWN & COUNTY TAXES RECEIVER'S STUB Town of: Freedom School: Yorkshire/pioneer

Pay By: 01/31/2017 0.00 2.066.71 02/28/2017 20.67 2,066.71

2,066,71 2,087.38 03/31/2017 41.33 2,066.71 2,108.04

TOTAL TAXES DUE

Bill No.

044200

Bank Code

\$2,066.71

000683

22.002-1-15

King Michelle R 3707 Roszyk Hill Rd Machias, NY 14101

Property Address:



* For Fiscal Year 01/01/2017 to 12/31/2017

* Warrant Date 01/01/2017

Bill No. Sequence No.

000684 698

Page No. 1 of 1

MAKE CHECKS PAYABLE TO:

Freedom Tax Collector 1188 Eagle Street POB 89 Sandusky, NY 14133

716-492-0961 ext 1

TO PAY IN PERSON

1188 Eagle St Mon 9:00AM-1PM Wed noon-3PM (Jan only) Thurs 12-3PM (Jan only) & 6-8

Fri 9:00AM-1PM Sat 9:00AM - Noon

King Tadd M King Shannon P

11822 Brown School House Rd

Freedom, NY 14065

SWIS S/B/L ADDRESS & LEGAL DESCRIPTION & CK DIGIT

6.003-1-32 044200

Address: 11822 Brown School House Rd

Town of: Freedom

School: Yorkshire/pioneer

NYS Tax & Finance School District Code:

240 - Rural res Roll Sect. 1

Parcel Acreage: 11.17

186,600

100.00

186,600

Account No. 0149 **Bank Code** 017

Estimated State Aid:

CNTY 21,300,484

TOWN 92,000

PROPERTY TAXPAYER'S BILL OF RIGHTS

The Total Assessed Value of this property is:

The Uniform Percentage of Value used to establish assessments in your municipality was: The assessor estimates the Full Market Value of this property as of July 1, 2015 was:

If you feel your assessment is too high, you have the right to seek a reduction in the future. For further information, please talk to your assessor or go to www.cattco.org/real_property. Please note that the period for filing complaints

on the above assessment has passed.

For more information, call your assessor at 716/492-0961

Value Tax Purpose Full Value Estimate Value Exemption Exemption Tax Purpose Full Value Estimate

PROPERTY TAX Taxing Purpose		Total Tax Levy	% Change From <u>Prior Year</u>	Taxable Assessed Value or Units	Rates per \$1000 or per Unit	Tax Amount
County Tax - 201	7	54,596,538	2.2	186,600.00	12.854959	2,398.74
Town Tax - 2017		486,474	0.5	186,600.00	4.152014	774.77
Arcade Fire	TOTAL	45,669	-13.8	186,600.00	.542396	101.21
If 65 or over, and	this is your prima	ry residence, you may be				
eligible for a Sr. C	Citizen exemption	You must apply by 3/1.				

Property description(s): 07 06 04

PENALTY SCHEDULE	renaity/interest	Amount	Total Due
Due By: 01/31/2017	0.00	3,274.72	3,274.72
02/28/2017	32.75	3,274.72	3,307.47
03/31/2017	65.49	3,274.72	3,340.21

TOTAL TAXES DUE

\$3,274.72

Apply For Third Party Notification By: 12/15/2017

CHECK BOX [] AND RETURN ENTIRE BILL FOR RECEIPT

Bill No. 000684 2017 TOWN & COUNTY TAXES 044200 RECEIVER'S STUB 6.003-1-32 Town of: Freedom Pay By: 01/31/2017 Bank Code 017 0.00 3,274,72 3,274,72 School: Yorkshire/pioneer 02/28/2017 32.75 3,274.72 3,307.47 Property Address: 11822 Brown School House Rd TOTAL TAXES DUE 03/31/2017 65.49 3,274.72 3,340.21 \$3,274.72

King Tadd M King Shannon P 11822 Brown School House Rd Freedom, NY 14065



* For Fiscal Year 01/01/2017 to 12/31/2017

* Warrant Date 01/01/2017

Bill No. Sequence No.

000685

699

Page No. 1 of 1

MAKE CHECKS PAYABLE TO:

Freedom Tax Collector 1188 Eagle Street POB 89 Sandusky, NY 14133

716-492-0961 ext 1

TO PAY IN PERSON

1188 Eagle St Mon 9:00AM-1PM Wed noon-3PM (Jan only) Thurs 12-3PM (Jan only) & 6-8

Fri 9:00AM-1PM Sat 9:00AM - Noon

Kinney Linda PO Box 34 Sandusky, NY 14133

SWIS S/B/L ADDRESS & LEGAL DESCRIPTION & CK DIGIT

14.001-2-1.1 044200

Address: 11531 Mutton Hollow Rd

Town of: Freedom

School: Yorkshire/pioneer

NYS Tax & Finance School District Code:

145,000

100.00

145,000

210 - 1 Family Res Roll Sect. 1 9.20

Parcel Acreage: Account No.

Bank Code

Estimated State Aid:

CNTY 21,300,484

TOWN 92,000

PROPERTY TAXPAYER'S BILL OF RIGHTS

The Total Assessed Value of this property is:

The Uniform Percentage of Value used to establish assessments in your municipality was: The assessor estimates the Full Market Value of this property as of July 1, 2015 was:

If you feel your assessment is too high, you have the right to seek a reduction in the future. For further information, please talk to your assessor or go to www.cattco.org/real_property. Please note that the period for filing complaints on the above assessment has passed.

Exemption	Value	Tax Purpose	Full Value Estimate	Exemption	Value	Tax Purpose	Full Value Estimate
Exchiption	v aruc	Tux Turpose	I dii value Estillate	Excliption	v aruc	Tax Turpose	Tull value Estillate

PROPERTY TAX	<u>ES</u>		% Change From	Taxable Assessed Value or Units	Rates per \$1000			
Taxing Purpose		Total Tax Levy	Prior Year		or per Unit	Tax Amount		
County Tax - 2017		54,596,538	2.2	145,000.00	12.854959	1,863.97		
Town Tax - 2017		486,474	0.5	145,000.00	4.152014	602.04		
Arcade Fire	TOTAL	45,669	-13.8	145,000.00	.542396	78.65		
If 65 or over, and th	If 65 or over, and this is your primary residence, you may be							
eligible for a Sr. Cit	eligible for a Sr. Citizen exemption. You must apply by 3/1.							
For more information	on, call your asse	ssor at 716/492-0961						

Property description(s): 38 06 03

renaity/interest	Amount	1 otal Due	,
0.00	2,544.66	2,544.66	
25.45	2,544.66	2,570.11	
50.89	2,544.66	2,595.55	
	0.00 25.45	0.00 2,544.66 25.45 2,544.66	0.00 2,544.66 2,544.66 25.45 2,544.66 2,570.11

TOTAL TAXES DUE

\$2,544.66

Apply For Third Party Notification By: 12/15/2017

CHECK BOX [] AND RETURN ENTIRE BILL FOR RECEIPT

Bill No. 000685 2017 TOWN & COUNTY TAXES 044200 14.001-2-1.1 RECEIVER'S STUB Town of: Freedom Pay By: 01/31/2017 **Bank Code** 0.00 2,544.66 2,544.66 School: Yorkshire/pioneer 02/28/2017 25.45 2,544.66 2,570.11 Property Address: 11531 Mutton Hollow Rd TOTAL TAXES DUE 03/31/2017 50.89 2,544.66 2,595.55 \$2,544.66

Kinney Linda PO Box 34 Sandusky, NY 14133



* For Fiscal Year 01/01/2017 to 12/31/2017

* Warrant Date 01/01/2017

Bill No. Sequence No. Page No.

000686 700

1 of 1

MAKE CHECKS PAYABLE TO:

Freedom Tax Collector 1188 Eagle Street POB 89 Sandusky, NY 14133

716-492-0961 ext 1

TO PAY IN PERSON

1188 Eagle St Mon 9:00AM-1PM Wed noon-3PM (Jan only) Thurs 12-3PM (Jan only) & 6-8

Fri 9:00AM-1PM Sat 9:00AM - Noon

Kirkby Gerald 8122 Ölean Rd Holland, NY 14080 SWIS S/B/L ADDRESS & LEGAL DESCRIPTION & CK DIGIT

22.002-2-11 044200

Address: 10064 Pigeon Hill Rd

Town of: Freedom

School: Yorkshire/pioneer

NYS Tax & Finance School District Code:

331 - Com vac w/im Roll Sect. 1 145.00 X 195.00

Parcel Dimensions:

10.300

100.00

Account No. 0319

Bank Code

Estimated State Aid:

CNTY 21,300,484

TOWN 92,000

PROPERTY TAXPAYER'S BILL OF RIGHTS

The Total Assessed Value of this property is:

The Uniform Percentage of Value used to establish assessments in your municipality was: The assessor estimates the Full Market Value of this property as of July 1, 2015 was:

10.300 If you feel your assessment is too high, you have the right to seek a reduction in the future. For further information, please talk to your assessor or go to www.cattco.org/real_property. Please note that the period for filing complaints on the above assessment has passed.

Value Tax Purpose Full Value Estimate Value Exemption Exemption Tax Purpose Full Value Estimate

PROPERTY TAXE	<u>S</u>		% Change From	Taxable Assessed Value or Units	Rates per \$1000		
Taxing Purpose		Total Tax Levy	Prior Year		or per Unit	Tax Amount	
County Tax - 2017		54,596,538	2.2	10,300.00	12.854959	132.41	
Town Tax - 2017		486,474	0.5	10,300.00	4.152014	42.77	
Delevan Fire	TOTAL	10,000	0.0	10,300.00	.422232	4.35	
If 65 or over, and this	If 65 or over, and this is your primary residence, you may be						
eligible for a Sr. Citiz	eligible for a Sr. Citizen exemption. You must apply by 3/1.						
For more information	n, call your ass	essor at 716/492-0961					

Property description(s): 17 06 04

PENALTY SCHEDULE	Penaity/Interest	<u>Amount</u>	Total Due
Due By: 01/31/2017	0.00	179.53	179.53
02/28/2017	1.80	179.53	181.33
03/31/2017	3.59	179.53	183.12

TOTAL TAXES DUE

\$179.53

Apply For Third Party Notification By: 12/15/2017

CHECK BOX [] AND RETURN ENTIRE BILL FOR RECEIPT

Bill No. 2017 TOWN & COUNTY TAXES 000686 044200 RECEIVER'S STUB 22.002-2-11 Freedom Town of: 179.53 Bank Code Pay By: 01/31/2017 0.00 179.53 School: Yorkshire/pioneer 02/28/2017 1.80 179.53 181.33 Property Address: 10064 Pigeon Hill Rd TOTAL TAXES DUE 03/31/2017 3.59 179.53 183.12 \$179.53

Kirkby Gerald 8122 Olean Rd Holland, NY 14080



* For Fiscal Year 01/01/2017 to 12/31/2017

* Warrant Date 01/01/2017

Bill No. Sequence No.

4.90

000687 701

1 of 1

Page No.

MAKE CHECKS PAYABLE TO:

Freedom Tax Collector 1188 Eagle Street POB 89 Sandusky, NY 14133

716-492-0961 ext 1

TO PAY IN PERSON

1188 Eagle St Mon 9:00AM-1PM Wed noon-3PM (Jan only) Thurs 12-3PM (Jan only) & 6-8 Fri 9:00AM-1PM

Kist Raymond H Kist Michael J 11096 Sandbank Rd Freedom, NY 14065

SWIS S/B/L ADDRESS & LEGAL DESCRIPTION & CK DIGIT

14.003-1-5.2 044200

Address: 11096 Sandbank Rd

Town of: Freedom

School: Yorkshire/pioneer

NYS Tax & Finance School District Code:

210 - 1 Family Res Roll Sect. 1

Parcel Acreage:

Account No.

Bank Code

CNTY 21,300,484 **Estimated State Aid:**

102,500

100.00

102,500

TOWN 92,000

Sat 9:00AM - Noon

PROPERTY TAXPAYER'S BILL OF RIGHTS

The Total Assessed Value of this property is:

The Uniform Percentage of Value used to establish assessments in your municipality was: The assessor estimates the Full Market Value of this property as of July 1, 2015 was:

If you feel your assessment is too high, you have the right to seek a reduction in the future. For further information, please talk to your assessor or go to www.cattco.org/real_property. Please note that the period for filing complaints on the above assessment has passed.

Value Tax Purpose Full Value Estimate Value Exemption Exemption Tax Purpose Full Value Estimate 12,000 CO/TOWN/SCH Vetwar Cts 12,000

PROPERTY TAXES			% Change From	Taxable Assessed Value or Units	Rates per \$1000	
Taxing Purpose		Total Tax Levy	Prior Year		or per Unit	Tax Amount
County Tax - 2017		54,596,538	2.2	90,500.00	12.854959	1,163.37
Town Tax - 2017		486,474	0.5	90,500.00	4.152014	375.76
Famersville Fire	TOTAL	18,920	-6.8	102,500.00	.922197	94.53
If 65 or over, and this i	is your prima	ry residence, you may be				
eligible for a Sr. Citizen exemption. You must apply by 3/1.						
For more information,	call your ass	essor at 716/492-0961				

Property description(s): 36 06 03

PENALTY SCHEDULE	Penaity/Interest	<u>Amount</u>	<u> 1 otai Due</u>
Due By: 01/31/2017	0.00	1,633.66	1,633.66
02/28/2017	16.34	1,633.66	1,650.00
03/31/2017	32.67	1,633.66	1,666.33

TOTAL TAXES DUE

\$1,633.66

Apply For Third Party Notification By: 12/15/2017

CHECK BOX [] AND RETURN ENTIRE BILL FOR RECEIPT

Bill No. 000687 2017 TOWN & COUNTY TAXES 044200 14.003-1-5.2 RECEIVER'S STUB Town of: Freedom Pay By: 01/31/2017 **Bank Code** 0.00 1.633.66 1,633,66 School: Yorkshire/pioneer 02/28/2017 16.34 1,633.66 1,650.00 Property Address: TOTAL TAXES DUE 11096 Sandbank Rd 03/31/2017 1,633.66 1,666.33 32.67 \$1,633.66

Kist Raymond H Kist Michael J 11096 Sandbank Rd Freedom, NY 14065



* For Fiscal Year 01/01/2017 to 12/31/2017

* Warrant Date 01/01/2017

Bill No. Sequence No.

Page No.

MAKE CHECKS PAYABLE TO:

Freedom Tax Collector 1188 Eagle Street POB 89 Sandusky, NY 14133

716-492-0961 ext 1

TO PAY IN PERSON

1188 Eagle St Mon 9:00AM-1PM Wed noon-3PM (Jan only) Thurs 12-3PM (Jan only) & 6-8 Fri 9:00AM-1PM

Klee Edward S. 73 Dow Rd Freedom, NY 14065 Sat 9:00AM - Noon

SWIS S/B/L ADDRESS & LEGAL DESCRIPTION & CK DIGIT

14.002-2-6.3 044200 Address: 73 Dow Rd Town of: Freedom

Yorkshire/pioneer School:

NYS Tax & Finance School District Code: 210 - 1 Family Res Roll Sect. 1

132,600

100.00

132,600

Parcel Dimensions: 207.43 X 185.00

Account No. 1049 **Bank Code** 017

Estimated State Aid:

CNTY 21,300,484

TOWN 92,000

PROPERTY TAXPAYER'S BILL OF RIGHTS

The Total Assessed Value of this property is:

The Uniform Percentage of Value used to establish assessments in your municipality was: The assessor estimates the Full Market Value of this property as of July 1, 2015 was:

If you feel your assessment is too high, you have the right to seek a reduction in the future. For further information, please talk to your assessor or go to www.cattco.org/real_property. Please note that the period for filing complaints on the above assessment has passed.

For more information, call your assessor at 716/492-0961

Value Tax Purpose Full Value Estimate Value Exemption Exemption Tax Purpose Full Value Estimate

PROPERTY TAX Taxing Purpose	KES	Total Tax Levy	% Change From <u>Prior Year</u>	Taxable Assessed Value or Units	Rates per \$1000 or per Unit	Tax Amount		
County Tax - 2017	,	54,596,538	2.2	132,600.00	12.854959	1,704.57		
Town Tax - 2017		486,474	0.5	132,600.00	4.152014	550.56		
Arcade Fire	TOTAL	45,669	-13.8	132,600.00	.542396	71.92		
If 65 or over, and t	If 65 or over, and this is your primary residence, you may be							
eligible for a Sr. C	itizen exemption	You must apply by 3/1.						

Property description(s): 05 06 03

PENALI	Y SCHEDULE	Penaity/Interest	Amount	Total Due
Due By:	01/31/2017	0.00	2,327.05	2,327.05
	02/28/2017	23.27	2,327.05	2,350.32
	03/31/2017	46.54	2,327.05	2,373.59

TOTAL TAXES DUE

\$2,327.05

Apply For Third Party Notification By: 12/15/2017

CHECK BOX [] AND RETURN ENTIRE BILL FOR RECEIPT

Bill No. 000688 2017 TOWN & COUNTY TAXES 044200 14.002-2-6.3 RECEIVER'S STUB Town of: Freedom Pay By: 01/31/2017 Bank Code 017 0.00 2.327.05 2,327.05 School: Yorkshire/pioneer 02/28/2017 23.27 2,327.05 2,350.32 Property Address: 73 Dow Rd TOTAL TAXES DUE 03/31/2017 46.54 2,327.05 2,373.59 \$2,327.05

Klee Edward S. 73 Dow Rd Freedom, NY 14065



* For Fiscal Year 01/01/2017 to 12/31/2017

* Warrant Date 01/01/2017

Bill No. Sequence No. Page No.

000689 704

1 of 1

SWIS S/B/L ADDRESS & LEGAL DESCRIPTION & CK DIGIT

MAKE CHECKS PAYABLE TO:

Freedom Tax Collector 1188 Eagle Street POB 89 Sandusky, NY 14133

716-492-0961 ext 1

TO PAY IN PERSON

1188 Eagle St Mon 9:00AM-1PM Wed noon-3PM (Jan only) Thurs 12-3PM (Jan only) & 6-8

Fri 9:00AM-1PM Sat 9:00AM - Noon

Klein David J Klein Susan L 11652 Bixby Hill Rd Arcade, NY 14009

5.004-1-11.6 044200

Address: 11652 Bixby Hill Rd

Town of: Freedom

School: Yorkshire/pioneer

NYS Tax & Finance School District Code:

270 - Mfg housing

Roll Sect. 1

Parcel Acreage:

Account No.

4.90

31.600

Bank Code

Estimated State Aid:

CNTY 21,300,484

TOWN 92,000

PROPERTY TAXPAYER'S BILL OF RIGHTS

The Total Assessed Value of this property is:

The Uniform Percentage of Value used to establish assessments in your municipality was:

The assessor estimates the Full Market Value of this property as of July 1, 2015 was:

100.00 31.600 If you feel your assessment is too high, you have the right to seek a reduction in the future. For further information,

please talk to your assessor or go to www.cattco.org/real_property. Please note that the period for filing complaints on the above assessment has passed.

Value Tax Purpose Full Value Estimate Value Exemption Exemption Tax Purpose Full Value Estimate

PROPERTY TAXES		m-4-1m- T	% Change From	Taxable Assessed Value or Units	Rates per \$1000	70° A 4
Taxing Purpose		Total Tax Levy	<u>Prior Year</u>		<u>or per Unit</u>	Tax Amount
County Tax - 2017		54,596,538	2.2	31,600.00	12.854959	406.22
Town Tax - 2017		486,474	0.5	31,600.00	4.152014	131.20
Arcade Fire	TOTAL	45,669	-13.8	31,600.00	.542396	17.14
If 65 or over, and this i	is your primar	y residence, you may be				
eligible for a Sr. Citizen exemption. You must apply by 3/1.						
For more information,	call your asses	ssor at 716/492-0961				

Property description(s): 23 06 04

Penaity/Interest	<u>Amount</u>	<u> 1 otai Due</u>
0.00	554.56	554.56
5.55	554.56	560.11
11.09	554.56	565.65
	0.00 5.55	0.00 554.56 5.55 554.56

TOTAL TAXES DUE

\$554.56

Apply For Third Party Notification By: 12/15/2017

CHECK BOX [] AND RETURN ENTIRE BILL FOR RECEIPT

Bill No. 000689 2017 TOWN & COUNTY TAXES 044200 5.004-1-11.6 RECEIVER'S STUB Freedom Town of: Pay By: 01/31/2017 **Bank Code** 0.00 554.56 554.56 School: Yorkshire/pioneer 02/28/2017 5.55 554.56 560.11 Property Address: 11652 Bixby Hill Rd TOTAL TAXES DUE 03/31/2017 11.09 554.56 565.65 \$554.56

Klein David J Klein Susan L 11652 Bixby Hill Rd Arcade, NY 14009



* For Fiscal Year 01/01/2017 to 12/31/2017

* Warrant Date 01/01/2017

Bill No. Sequence No.

000690 705

Page No. 1 of 1

MAKE CHECKS PAYABLE TO:

Freedom Tax Collector 1188 Eagle Street POB 89 Sandusky, NY 14133

716-492-0961 ext 1

TO PAY IN PERSON

1188 Eagle St Mon 9:00AM-1PM Wed noon-3PM (Jan only) Thurs 12-3PM (Jan only) & 6-8

Fri 9:00AM-1PM Sat 9:00AM - Noon

Klein Patricia K 11171 Maple Grove Rd Freedom, NY 14065

SWIS S/B/L ADDRESS & LEGAL DESCRIPTION & CK DIGIT

14.001-1-20.2 044200

Address: 11171 Maple Grove Rd

Town of: Freedom

School: Yorkshire/pioneer

NYS Tax & Finance School District Code:

111,400

100.00

111,400

210 - 1 Family Res Roll Sect. 1 **Parcel Dimensions:** 190.00 X 175.25

Account No.

Bank Code

Estimated State Aid:

CNTY 21,300,484

TOWN 92,000

PROPERTY TAXPAYER'S BILL OF RIGHTS

The Total Assessed Value of this property is:

The Uniform Percentage of Value used to establish assessments in your municipality was: The assessor estimates the Full Market Value of this property as of July 1, 2015 was:

If you feel your assessment is too high, you have the right to seek a reduction in the future. For further information, please talk to your assessor or go to www.cattco.org/real_property. Please note that the period for filing complaints on the above assessment has passed.

Value Tax Purpose Full Value Estimate Value Exemption Exemption Tax Purpose Full Value Estimate

PROPERTY TAX	<u>ES</u>		% Change From	Taxable Assessed Value or Units	Rates per \$1000		
Taxing Purpose		Total Tax Levy	Prior Year		or per Unit	Tax Amount	
County Tax - 2017		54,596,538	2.2	111,400.00	12.854959	1,432.04	
Town Tax - 2017		486,474	0.5	111,400.00	4.152014	462.53	
Arcade Fire	TOTAL	45,669	-13.8	111,400.00	.542396	60.42	
If 65 or over, and th	nis is your prima	ry residence, you may be					
eligible for a Sr. Cit	eligible for a Sr. Citizen exemption. You must apply by 3/1.						
For more information	on, call your asso	essor at 716/492-0961					

Property description(s): 37 06 03

PENALTY SCHEDULE	renaity/interest	Amount	10tai Due
Due By: 01/31/2017	0.00	1,954.99	1,954.99
02/28/2017	19.55	1,954.99	1,974.54
03/31/2017	39.10	1,954.99	1,994.09

TOTAL TAXES DUE

\$1,954.99

Apply For Third Party Notification By: 12/15/2017

CHECK BOX [] AND RETURN ENTIRE BILL FOR RECEIPT

Bill No. 000690 2017 TOWN & COUNTY TAXES 044200 14.001-1-20.2 RECEIVER'S STUB Town of: Freedom Pay By: 01/31/2017 **Bank Code** 0.00 1,954,99 1.954.99 School: Yorkshire/pioneer 02/28/2017 19.55 1,954.99 1,974.54 Property Address: TOTAL TAXES DUE 11171 Maple Grove Rd 03/31/2017 39.10 1,954.99 1,994.09 \$1,954.99

Klein Patricia K 11171 Maple Grove Rd Freedom, NY 14065



* For Fiscal Year 01/01/2017 to 12/31/2017

* Warrant Date 01/01/2017

Bill No. Sequence No.

000691

Page No.

706 1 of 1

MAKE CHECKS PAYABLE TO:

Freedom Tax Collector 1188 Eagle Street POB 89 Sandusky, NY 14133

716-492-0961 ext 1

TO PAY IN PERSON

1188 Eagle St Mon 9:00AM-1PM Wed noon-3PM (Jan only) Thurs 12-3PM (Jan only) & 6-8

Fri 9:00AM-1PM Sat 9:00AM - Noon

Klever Geraldine 11045 Marble Springs Rd Delevan, NY 14042

SWIS S/B/L ADDRESS & LEGAL DESCRIPTION & CK DIGIT

13.002-1-24.7 044200

Address: 11045 Marble Springs Rd

Town of: Freedom

School: Yorkshire/pioneer

NYS Tax & Finance School District Code:

270 - Mfg housing Roll Sect. 1 1.85

Parcel Acreage: Account No.

Estimated State Aid:

63.500

100.00

63.500

Bank Code

CNTY 21,300,484

TOWN 92,000

PROPERTY TAXPAYER'S BILL OF RIGHTS

The Total Assessed Value of this property is:

The Uniform Percentage of Value used to establish assessments in your municipality was:

The assessor estimates the Full Market Value of this property as of July 1, 2015 was:

If you feel your assessment is too high, you have the right to seek a reduction in the future. For further information, please talk to your assessor or go to www.cattco.org/real_property. Please note that the period for filing complaints on the above assessment has passed.

<u>Exemption</u>	<u>Value</u> <u>Tax Purpose</u>	Full Value Estimate	<u>Exemption</u>	<u>Value</u> <u>Tax Purpose</u>	Full Value Estimate
Aged C/t	28,575 COUNTY	28,575	Aged C/t	28,575 TOWN	28,575

PROPERTY TAXES		% Change From	Taxable Assessed Value or Units	Rates per \$1000	
Taxing Purpose	Total Tax Levy	Prior Year		or per Unit	Tax Amount
County Tax - 2017	54,596,538	2.2	34,925.00	12.854959	448.96
Town Tax - 2017	486,474	0.5	34,925.00	4.152014	145.01
Delevan Fire TOTAL	10,000	0.0	63,500.00	.422232	26.81
If 65 or over, and this is your prin	mary residence, you may be				
eligible for a Sr. Citizen exemption	on. You must apply by 3/1.				
For more information, call your a	ssessor at 716/492-0961				

Property description(s): 29 06 04

PENALTY SCHEDULE	renaity/interest	Amount	1 otal Due
Due By: 01/31/2017	0.00	620.78	620.78
02/28/2017	6.21	620.78	626.99
03/31/2017	12.42	620.78	633.20

TOTAL TAXES DUE

\$620.78

Apply For Third Party Notification By: 12/15/2017



CHECK BOX [] AND RETURN ENTIRE BILL FOR RECEIPT

Bill No. 000691 2017 TOWN & COUNTY TAXES 044200 13.002-1-24.7 RECEIVER'S STUB Freedom Town of: Pay By: 01/31/2017 **Bank Code** 0.00 620.78 620.78 School: Yorkshire/pioneer 02/28/2017 6.21 620.78 626.99 Property Address: TOTAL TAXES DUE 11045 Marble Springs Rd 620.78 633.20 03/31/2017 12.42 \$620.78

Klever Geraldine 11045 Marble Springs Rd Delevan, NY 14042



* For Fiscal Year 01/01/2017 to 12/31/2017

* Warrant Date 01/01/2017

Bill No. Sequence No.

000692

Page No.

707 1 of 1

MAKE CHECKS PAYABLE TO:

Freedom Tax Collector 1188 Eagle Street POB 89 Sandusky, NY 14133

716-492-0961 ext 1

TO PAY IN PERSON

Sat 9:00AM - Noon

1188 Eagle St Mon 9:00AM-1PM Wed noon-3PM (Jan only) Thurs 12-3PM (Jan only) & 6-8 Fri 9:00AM-1PM

Klice Melanie M 11727 Route 98 Freedom, NY 14065

SWIS S/B/L ADDRESS & LEGAL DESCRIPTION & CK DIGIT

6.003-2-2 044200 Address: 11727 Rte 98 Town of: Freedom

Yorkshire/pioneer School:

NYS Tax & Finance School District Code:

95,200

100.00

95,200

210 - 1 Family Res Roll Sect. 1 Parcel Acreage: 3.40

Account No.

Bank Code

Estimated State Aid:

CNTY 21,300,484

TOWN 92,000

PROPERTY TAXPAYER'S BILL OF RIGHTS

The Total Assessed Value of this property is:

The Uniform Percentage of Value used to establish assessments in your municipality was: The assessor estimates the Full Market Value of this property as of July 1, 2015 was:

If you feel your assessment is too high, you have the right to seek a reduction in the future. For further information, please talk to your assessor or go to www.cattco.org/real_property. Please note that the period for filing complaints on the above assessment has passed.

Value Tax Purpose Full Value Estimate Value Exemption Exemption Tax Purpose Full Value Estimate

PROPERTY TAX	ES	Total Tax Levy	% Change From Prior Year	Taxable Assessed Value or Units	Rates per \$1000 or per Unit	Tax Amount
Taxing Turposc		Total Tax Levy	Titor Tear		or per cint	Tax Amount
County Tax - 2017		54,596,538	2.2	95,200.00	12.854959	1,223.79
Town Tax - 2017		486,474	0.5	95,200.00	4.152014	395.27
Arcade Fire	TOTAL	45,669	-13.8	95,200.00	.542396	51.64
If 65 or over, and th	nis is your prima	ry residence, you may be				
eligible for a Sr. Cit	tizen exemption.	You must apply by 3/1.				
For more information	on, call your asso	essor at 716/492-0961				

Property description(s): 07 06 04

Penaity/Interest	<u>Amount</u>	<u> 1 otai Due</u>
0.00	1,670.70	1,670.70
16.71	1,670.70	1,687.41
33.41	1,670.70	1,704.11
	16.71	0.00 1,670.70 16.71 1,670.70

TOTAL TAXES DUE

\$1,670.70

Apply For Third Party Notification By: 12/15/2017

CHECK BOX [] AND RETURN ENTIRE BILL FOR RECEIPT

Bill No. 000692 2017 TOWN & COUNTY TAXES RECEIVER'S STUB 044200 6.003-2-2 Town of: Freedom Pay By: 01/31/2017 **Bank Code** 0.00 1,670,70 1,670.70 School: Yorkshire/pioneer 02/28/2017 16.71 1,670.70 1,687.41 Property Address: 11727 Rte 98 TOTAL TAXES DUE 03/31/2017 1,670.70 1,704.11 33.41 \$1,670.70

Klice Melanie M 11727 Route 98 Freedom, NY 14065



* For Fiscal Year 01/01/2017 to 12/31/2017

* Warrant Date 01/01/2017

Bill No. Sequence No.

000693 708

Page No.

1 of 1

MAKE CHECKS PAYABLE TO:

Freedom Tax Collector 1188 Eagle Street POB 89 Sandusky, NY 14133

TO PAY IN PERSON 1188 Eagle St Mon 9:00AM-1PM Wed noon-3PM (Jan only) Thurs 12-3PM (Jan only) & 6-8

Fri 9:00AM-1PM Sat 9:00AM - Noon

716-492-0961 ext 1

Klimeck Barney S Klimeck Janet K 379 Baird Rd

Farmersville Sta, NY 14060

SWIS S/B/L ADDRESS & LEGAL DESCRIPTION & CK DIGIT

14.004-1-20.1 044200 Address: 379 Baird Rd Town of: Freedom

Yorkshire/pioneer School:

NYS Tax & Finance School District Code:

65,000

100.00

65,000

210 - 1 Family Res Roll Sect. 1

Parcel Acreage: 1.15 Account No. 0030 **Bank Code** 017

Estimated State Aid:

CNTY 21,300,484

TOWN 92,000

PROPERTY TAXPAYER'S BILL OF RIGHTS

The Total Assessed Value of this property is:

For more information, call your assessor at 716/492-0961

The Uniform Percentage of Value used to establish assessments in your municipality was: The assessor estimates the Full Market Value of this property as of July 1, 2015 was:

If you feel your assessment is too high, you have the right to seek a reduction in the future. For further information, please talk to your assessor or go to www.cattco.org/real_property. Please note that the period for filing complaints on the above assessment has passed.

Value Tax Purpose Full Value Estimate Value Exemption Exemption Tax Purpose Full Value Estimate

PROPERTY TAX Taxing Purpose		Total Tax Levy	% Change From <u>Prior Year</u>	Taxable Assessed Value or Units	Rates per \$1000 or per Unit	Tax Amount
County Tax - 2017	7	54,596,538	2.2	65,000.00	12.854959	835.57
Town Tax - 2017		486,474	0.5	65,000.00	4.152014	269.88
Arcade Fire	TOTAL	45,669	-13.8	65,000.00	.542396	35.26
If 65 or over, and t	this is your prima	ry residence, you may be				
eligible for a Sr. C	itizen exemption	You must apply by 3/1				

Property description(s): 11 06 03

Penalty/Interest	<u>Amount</u>	Total Due
0.00	1,140.71	1,140.71
11.41	1,140.71	1,152.12
22.81	1,140.71	1,163.52
	0.00 11.41	0.00 1,140.71 11.41 1,140.71

TOTAL TAXES DUE

\$1,140.71

Apply For Third Party Notification By: 12/15/2017

CHECK BOX [] AND RETURN ENTIRE BILL FOR RECEIPT

Bill No. 000693 2017 TOWN & COUNTY TAXES 044200 14.004-1-20.1 RECEIVER'S STUB Town of: Freedom Pay By: 01/31/2017 Bank Code 017 0.00 1.140.71 1.140.71 School: Yorkshire/pioneer 02/28/2017 11.41 1,140.71 1,152.12 379 Baird Rd Property Address: TOTAL TAXES DUE 03/31/2017 22.81 1,140.71 1,163.52 \$1,140.71

Klimeck Barney S Klimeck Janet K 379 Baird Rd Farmersville Sta, NY 14060



* For Fiscal Year 01/01/2017 to 12/31/2017

* Warrant Date 01/01/2017

Bill No. Sequence No.

000694 709

o. 709 o. 1 of 1

Page No.

MAKE CHECKS PAYABLE TO:

Freedom Tax Collector 1188 Eagle Street POB 89 Sandusky, NY 14133

716-492-0961 ext 1

TO PAY IN PERSON

Sat 9:00AM - Noon

1188 Eagle St Mon 9:00AM-1PM Wed noon-3PM (Jan only) Thurs 12-3PM (Jan only) & 6-8 Fri 9:00AM-1PM

Klink Christian 11344 Rte 98 Freedom, NY 14065

SWIS S/B/L ADDRESS & LEGAL DESCRIPTION & CK DIGIT

044200 14.001-3-2.1 Address: 11344 Rte 98 **Freedom**

School: Yorkshire/pioneer

NYS Tax & Finance School District Code:

12,200

100.00

12,200

270 - Mfg housing Roll Sect. 1
Parcel Acreage: 1.00

Parcel Acreage: Account No. 0619

Bank Code

Estimated State Aid:

CNTY 21,300,484

TOWN 92,000

PROPERTY TAXPAYER'S BILL OF RIGHTS

The Total Assessed Value of this property is:

For more information, call your assessor at 716/492-0961

The **Uniform Percentage of Value** used to establish assessments in your municipality was:

The assessor estimates the **Full Market Value** of this property **as of July 1, 2015 was:**

If you feel your assessment is too high, you have the right to seek a reduction in the future. For further information, please talk to your assessor or go to www.cattco.org/real_property. Please note that the period for filing complaints on the above assessment has passed.

<u>Exemption</u> <u>Value</u> <u>Tax Purpose</u> <u>Full Value Estimate</u> <u>Exemption</u> <u>Value</u> <u>Tax Purpose</u> <u>Full Value Estimate</u>

PROPERTY TAX Taxing Purpose	<u>ES</u>	Total Tax Levy	% Change From <u>Prior Year</u>	Taxable Assessed Value or Units	Rates per \$1000 or per Unit	Tax Amount
County Tax - 2017		54,596,538	2.2	12,200.00	12.854959	156.83
Town Tax - 2017		486,474	0.5	12,200.00	4.152014	50.65
Arcade Fire	TOTAL	45,669	-13.8	12,200.00	.542396	6.62
Light	TOTAL	2,500	0.0	12,200.00	.249813	3.05
If 65 or over, and th	nis is your prima	ry residence, you may be				
eligible for a Sr. Cit	tizen exemption	You must apply by 3/1.				

Property description(s): 37 06 03

Penalty/Interest	<u>Amount</u>	Total Due
0.00	217.15	217.15
2.17	217.15	219.32
4.34	217.15	221.49
	0.00 2.17	0.00 217.15 2.17 217.15

TOTAL TAXES DUE

\$217.15

Apply For Third Party Notification By: 12/15/2017

Taxes paid by _____CA CH

CHECK BOX [] AND RETURN ENTIRE BILL FOR RECEIPT

Bill No. 000694 2017 TOWN & COUNTY TAXES 044200 14.001-3-2.1 RECEIVER'S STUB Town of: Freedom Pay By: 01/31/2017 Bank Code 0.00 217.15 217.15 School: Yorkshire/pioneer 02/28/2017 2.17 217.15 219.32 Property Address: 11344 Rte 98 TOTAL TAXES DUE 03/31/2017 217.15 221.49 4.34 \$217.15

Klink Christian 11344 Rte 98 Freedom, NY 14065



* For Fiscal Year 01/01/2017 to 12/31/2017

* Warrant Date 01/01/2017

Bill No. Sequence No.

000695 710

Page No. 1 of 1

MAKE CHECKS PAYABLE TO:

Freedom Tax Collector 1188 Eagle Street POB 89 Sandusky, NY 14133

716-492-0961 ext 1

TO PAY IN PERSON

Sat 9:00AM - Noon

1188 Eagle St Mon 9:00AM-1PM Wed noon-3PM (Jan only) Thurs 12-3PM (Jan only) & 6-8 Fri 9:00AM-1PM

Klink Dale Klink Kimberly 10833 E County Line Rd Freedom, NY 14065

SWIS S/B/L ADDRESS & LEGAL DESCRIPTION & CK DIGIT

14.004-1-14.3 044200

Address: 10833 E County Line/Tower Rd

Town of: Freedom

School: Yorkshire/pioneer

NYS Tax & Finance School District Code:

210 - 1 Family Res Roll Sect. 1 14.85

Parcel Acreage: Account No.

Bank Code

CNTY 21,300,484

Estimated State Aid:

TOWN 92,000 93,100

The Total Assessed Value of this property is: The Uniform Percentage of Value used to establish assessments in your municipality was: 100.00 The assessor estimates the Full Market Value of this property as of July 1, 2015 was: 93,100

If you feel your assessment is too high, you have the right to seek a reduction in the future. For further information, please talk to your assessor or go to www.cattco.org/real_property. Please note that the period for filing complaints on the above assessment has passed.

PROPERTY TAXPAYER'S BILL OF RIGHTS

Value Tax Purpose Full Value Estimate Value Exemption Exemption Tax Purpose Full Value Estimate

PROPERTY TAXES Taxing Purpose	Total Tax Levy	% Change From <u>Prior Year</u>	Taxable Assessed Value or Units	Rates per \$1000 or per Unit	Tax Amount
County Tax - 2017	54,596,538	2.2	93,100.00	12.854959	1,196.80
Town Tax - 2017	486,474	0.5	93,100.00	4.152014	386.55
School Relevy					945.51
Arcade Fire TOTAL	45,669	-13.8	93,100.00	.542396	50.50
If 65 or over, and this is your p	rimary residence, you may be				
eligible for a Sr. Citizen exemp	otion. You must apply by 3/1.				
For more information, call you	r assessor at 716/492-0961				

Property description(s): 04 06 03

Freedom

Yorkshire/pioneer

Ff 240.00

PENALTY SCHEDULE	Penalty/Interest	Amount	Total Due
Due By: 01/31/2017	0.00	2,579.36	2,579.36
02/28/2017	25.79	2,579.36	2,605.15
03/31/2017	51.59	2,579.36	2,630.95

TOTAL TAXES DUE

0.00

25.79

51.59

\$2,579.36

Apply For Third Party Notification By: 12/15/2017

2,579.36

2,579.36

2,579.36

10833 E County Line/ Tower Rd

CHECK BOX [] AND RETURN ENTIRE BILL FOR RECEIPT

2017 TOWN & COUNTY TAXES RECEIVER'S STUB Pay By: 01/31/2017

02/28/2017

03/31/2017

2,579.36 2,605.15

2,630.95

000695 044200 14.004-1-14.3

Bank Code

Bill No.

TOTAL TAXES DUE

\$2,579.36

Klink Dale Klink Kimberly 10833 E County Line Rd Freedom, NY 14065

Town of:

School:

Property Address:



* For Fiscal Year 01/01/2017 to 12/31/2017

* Warrant Date 01/01/2017

Bill No. Sequence No.

000696 711

Page No.

1 of 1

MAKE CHECKS PAYABLE TO:

Freedom Tax Collector 1188 Eagle Street POB 89 Sandusky, NY 14133

716-492-0961 ext 1

TO PAY IN PERSON

1188 Eagle St Mon 9:00AM-1PM Wed noon-3PM (Jan only) Thurs 12-3PM (Jan only) & 6-8

Fri 9:00AM-1PM Sat 9:00AM - Noon

Klink David Klink Laura 2179 Elton Rd Delevan, NY 14042 SWIS S/B/L ADDRESS & LEGAL DESCRIPTION & CK DIGIT

22.002-1-36 044200 Address: 2179 Elton Rd Town of: Freedom

Yorkshire/pioneer School:

NYS Tax & Finance School District Code: 210 - 1 Family Res Roll Sect. 1

Parcel Dimensions: 91.50 X 94.00

88,900

100.00

88,900

Account No.

Bank Code

Estimated State Aid:

CNTY 21,300,484

TOWN 92,000

PROPERTY TAXPAYER'S BILL OF RIGHTS

The Total Assessed Value of this property is:

The Uniform Percentage of Value used to establish assessments in your municipality was: The assessor estimates the Full Market Value of this property as of July 1, 2015 was:

If you feel your assessment is too high, you have the right to seek a reduction in the future. For further information, please talk to your assessor or go to www.cattco.org/real_property. Please note that the period for filing complaints

on the above assessment has passed.

For more information, call your assessor at 716/492-0961

Value Tax Purpose Full Value Estimate Value Exemption Exemption Tax Purpose Full Value Estimate

PROPERTY TAXES		% Change From Taxable Assessed Value or Units	Rates per \$1000			
Taxing Purpose		Total Tax Levy	Prior Year		or per Unit	Tax Amount
County Tax - 2017		54,596,538	2.2	88,900.00	12.854959	1,142.81
Town Tax - 2017		486,474	0.5	88,900.00	4.152014	369.11
Delevan Fire	TOTAL	10,000	0.0	88,900.00	.422232	37.54
If 65 or over, and this is your primary residence, you may be						
eligible for a Sr. Citizen exemption. You must apply by 3/1.						

Property description(s): 26 06 04 Mortgage Deed 921-741

PENALTY SCHEDULE	Penalty/Interest	Amount	Total Due
Due By: 01/31/2017	0.00	1,549.46	1,549.46
02/28/2017	15.49	1,549.46	1,564.95
03/31/2017	30.99	1,549.46	1,580.45

TOTAL TAXES DUE

\$1,549.46

Apply For Third Party Notification By: 12/15/2017

CHECK BOX [] AND RETURN ENTIRE BILL FOR RECEIPT

Bill No. 000696 2017 TOWN & COUNTY TAXES 044200 RECEIVER'S STUB 22.002-1-36 Town of: Freedom Pay By: 01/31/2017 **Bank Code** 0.00 1.549.46 1,549,46 School: Yorkshire/pioneer 02/28/2017 15.49 1,549.46 1,564.95 Property Address: 2179 Elton Rd TOTAL TAXES DUE 03/31/2017 30.99 1,549.46 1,580.45 \$1,549.46

Klink David Klink Laura 2179 Elton Rd Delevan, NY 14042



* For Fiscal Year 01/01/2017 to 12/31/2017

* Warrant Date 01/01/2017

Bill No. Sequence No. Page No.

000697 712

1 of 1

MAKE CHECKS PAYABLE TO:

Freedom Tax Collector 1188 Eagle Street POB 89 Sandusky, NY 14133

716-492-0961 ext 1

TO PAY IN PERSON

1188 Eagle St Mon 9:00AM-1PM Wed noon-3PM (Jan only) Thurs 12-3PM (Jan only) & 6-8

Fri 9:00AM-1PM Sat 9:00AM - Noon

Klink William H Klink Nancy L

10479 Elton-Delevan Rd Delevan, NY 14042

SWIS S/B/L ADDRESS & LEGAL DESCRIPTION & CK DIGIT

22.002-1-29.3 044200

Address: Elton-Delevan Rd

Town of: Freedom

School: Yorkshire/pioneer

NYS Tax & Finance School District Code:

314 - Rural vac<10 Roll Sect. 1

1.90

Parcel Acreage:

Account No.

Bank Code

CNTY 21,300,484 **Estimated State Aid:**

9,500

9,500

100.00

TOWN 92,000

PROPERTY TAXPAYER'S BILL OF RIGHTS

The Total Assessed Value of this property is:

The Uniform Percentage of Value used to establish assessments in your municipality was: The assessor estimates the Full Market Value of this property as of July 1, 2015 was:

If you feel your assessment is too high, you have the right to seek a reduction in the future. For further information, please talk to your assessor or go to www.cattco.org/real_property. Please note that the period for filing complaints

on the above assessment has passed.

For more information, call your assessor at 716/492-0961

Value Tax Purpose Full Value Estimate Value Exemption Exemption Tax Purpose Full Value Estimate

PROPERTY TAXES <u>Taxing Purpose</u>	<u> </u>	Total Tax Levy	% Change From <u>Prior Year</u>	Taxable Assessed Value or Units	Rates per \$1000 or per Unit	Tax Amount
County Tax - 2017		54,596,538	2.2	9,500.00	12.854959	122.12
Town Tax - 2017		486,474	0.5	9,500.00	4.152014	39.44
Delevan Fire	TOTAL	10,000	0.0	9,500.00	.422232	4.01
If 65 or over, and this is your primary residence, you may be eligible for a Sr. Citizen exemption. You must apply by 3/1.						

Property description(s): 26/27 06 04

Penaity/Interest	<u>Amount</u>	<u> 1 otai Due</u>
0.00	165.57	165.57
1.66	165.57	167.23
3.31	165.57	168.88
	0.00 1.66	0.00 165.57 1.66 165.57

TOTAL TAXES DUE

\$165.57

Apply For Third Party Notification By: 12/15/2017

CHECK BOX [] AND RETURN ENTIRE BILL FOR RECEIPT

Bill No. 2017 TOWN & COUNTY TAXES 000697 044200 22.002-1-29.3 RECEIVER'S STUB Town of: Freedom Pay By: 01/31/2017 **Bank Code** 0.00 165.57 165.57 School: Yorkshire/pioneer 02/28/2017 1.66 165.57 167.23 Property Address: Elton-Delevan Rd TOTAL TAXES DUE 03/31/2017 165.57 168.88 3.31 \$165.57

Klink William H Klink Nancy L 10479 Elton-Delevan Rd Delevan, NY 14042



* For Fiscal Year 01/01/2017 to 12/31/2017

* Warrant Date 01/01/2017

Bill No. Sequence No.

000698

713

Page No. 1 of 1

MAKE CHECKS PAYABLE TO:

Freedom Tax Collector 1188 Eagle Street POB 89 Sandusky, NY 14133

716-492-0961 ext 1

TO PAY IN PERSON

1188 Eagle St Mon 9:00AM-1PM Wed noon-3PM (Jan only) Thurs 12-3PM (Jan only) & 6-8 Fri 9:00AM-1PM

Sat 9:00AM - Noon

Klink William H Klink Nancy

10479 Elton-Delevan Rd Delevan, NY 14042

SWIS S/B/L ADDRESS & LEGAL DESCRIPTION & CK DIGIT

22.002-1-34 044200

Address: 10479 Elton-Delevan Rd

Town of: Freedom

School: Yorkshire/pioneer

NYS Tax & Finance School District Code:

210 - 1 Family Res Roll Sect. 1 **Parcel Dimensions:** 134.00 X 327.00

Account No.

Bank Code

Estimated State Aid:

CNTY 21,300,484

TOWN 92,000

PROPERTY TAXPAYER'S BILL OF RIGHTS

The Total Assessed Value of this property is:

The Uniform Percentage of Value used to establish assessments in your municipality was:

The assessor estimates the Full Market Value of this property as of July 1, 2015 was:

If you feel your assessment is too high, you have the right to seek a reduction in the future. For further information, please talk to your assessor or go to www.cattco.org/real_property. Please note that the period for filing complaints on the above assessment has passed.

Value Tax Purpose Full Value Estimate Exemption 17,000 CO/TOWN/SCH Vetcom Cts 17,000

Value Exemption Tax Purpose Full Value Estimate

68,000

100.00

68,000

PROPERTY TAXES	<u>S</u>		% Change From	Taxable Assessed Value or Units	Rates per \$1000	
Taxing Purpose		Total Tax Levy	Prior Year		or per Unit	Tax Amount
County Tax - 2017		54,596,538	2.2	51,000.00	12.854959	655.60
Town Tax - 2017		486,474	0.5	51,000.00	4.152014	211.75
Delevan Fire	TOTAL	10,000	0.0	68,000.00	.422232	28.71
If 65 or over, and this	is your prima	ry residence, you may be				

eligible for a Sr. Citizen exemption. You must apply by 3/1. For more information, call your assessor at 716/492-0961

Property description(s): 26 06 04

PENALTY SCHEDULE	Penalty/Interest	Amount	Total Due	r
Due By: 01/31/2017	0.00	896.06	896.06	-
02/28/2017	8.96	896.06	905.02	
03/31/2017	17.92	896.06	913.98	

TOTAL TAXES DUE

8.96

17.92

\$896.06

Apply For Third Party Notification By: 12/15/2017

Yorkshire/pioneer

10479 Elton-Delevan Rd

CHECK BOX [] AND RETURN ENTIRE BILL FOR RECEIPT

2017 TOWN & COUNTY TAXES RECEIVER'S STUB Freedom Town of: 0.00

Pay By: 01/31/2017 02/28/2017

03/31/2017

896.06 896.06 896.06

896.06 905.02 913.98

Bill No. 000698 044200 22.002-1-34

Bank Code

TOTAL TAXES DUE

\$896.06

Klink William H Klink Nancy 10479 Elton-Delevan Rd Delevan, NY 14042

School:

Property Address:



* For Fiscal Year 01/01/2017 to 12/31/2017

* Warrant Date 01/01/2017

Bill No. Sequence No.

000699 714

Page No.

1 of 1

MAKE CHECKS PAYABLE TO:

Freedom Tax Collector 1188 Eagle Street POB 89 Sandusky, NY 14133

716-492-0961 ext 1

TO PAY IN PERSON

1188 Eagle St Mon 9:00AM-1PM Wed noon-3PM (Jan only) Thurs 12-3PM (Jan only) & 6-8

Fri 9:00AM-1PM Sat 9:00AM - Noon

Knight Daniel K Knight Barbara A 10903 Marble Springs Rd Delevan, NY 14042

10,350 CO/TOWN/SCH

SWIS S/B/L ADDRESS & LEGAL DESCRIPTION & CK DIGIT

13.004-1-1.4 044200 Address: 10903 Co Rd 73 Town of: Freedom

School: Yorkshire/pioneer

NYS Tax & Finance School District Code:

91,100

240 - Rural res Roll Sect. 1

20.00

Parcel Acreage: Account No. 5043

Bank Code

Estimated State Aid:

CNTY 21,300,484

TOWN 92,000

PROPERTY TAXPAYER'S BILL OF RIGHTS

The Total Assessed Value of this property is:

The Uniform Percentage of Value used to establish assessments in your municipality was: 100.00 The assessor estimates the Full Market Value of this property as of July 1, 2015 was: 91,100

10,350

If you feel your assessment is too high, you have the right to seek a reduction in the future. For further information, please talk to your assessor or go to www.cattco.org/real_property. Please note that the period for filing complaints on the above assessment has passed.

Value Tax Purpose Full Value Estimate Value Exemption Exemption Tax Purpose Full Value Estimate Ag Dist

PROPERTY TAX Taxing Purpose	ŒS	Total Tax Levy	% Change From <u>Prior Year</u>	Taxable Assessed Value or Units	Rates per \$1000 or per Unit	Tax Amount
County Tax - 2017		54,596,538	2.2	80,750.00	12.854959	1,038.04
Town Tax - 2017		486,474	0.5	80,750.00	4.152014	335.28
Delevan Fire	TOTAL	10,000	0.0	91,100.00	.422232	38.47
If 65 or over, and this is your primary residence, you may be						
eligible for a Sr. Ci	tizen exemption	You must apply by 3/1.				

MAY BE SUBJECT TO PAYMENT UNDER AG DIST LAW UNTIL 2020

For more information, call your assessor at 716/492-0961

Property description(s): 28/29 06 04

PENALTY SCHEDULE	Penaity/Interest	Amount	<u> 1 otal Due</u>	TO
Due By: 01/31/2017	0.00	1,411.79	1,411.79	TO
02/28/2017	14.12	1,411.79	1,425.91	
03/31/2017	28.24	1,411.79	1,440.03	
		,	,	

OTAL TAXES DUE

\$1,411.79

Apply For Third Party Notification By: 12/15/2017

CHECK BOX [] AND RETURN ENTIRE BILL FOR RECEIPT

Bill No. 000699 2017 TOWN & COUNTY TAXES 044200 13.004-1-1.4 RECEIVER'S STUB Town of: Freedom Pay By: 01/31/2017 **Bank Code** 0.00 1.411.79 1.411.79 School: Yorkshire/pioneer 02/28/2017 14.12 1,411.79 1,425.91 Property Address: 10903 Co Rd 73 TOTAL TAXES DUE 03/31/2017 28.24 1,411.79 1,440.03 \$1,411.79

Knight Daniel K Knight Barbara A 10903 Marble Springs Rd Delevan, NY 14042



* For Fiscal Year 01/01/2017 to 12/31/2017

* Warrant Date 01/01/2017

Bill No. Sequence No.

000700 715

Page No.

1 of 1

MAKE CHECKS PAYABLE TO:

Freedom Tax Collector 1188 Eagle Street POB 89 Sandusky, NY 14133

TO PAY IN PERSON 1188 Eagle St Mon 9:00AM-1PM Wed noon-3PM (Jan only) Thurs 12-3PM (Jan only) & 6-8 Fri 9:00AM-1PM

716-492-0961 ext 1 Sat 9:00AM - Noon

> Knople Jeffrey Knople Phyllis 59 Pierpont Ave Williamsville, NY 14221

Address: 6 Freedom Rd Town of: Freedom School:

Yorkshire/pioneer

14.002-2-7.1

NYS Tax & Finance School District Code: 260 - Seasonal res Roll Sect. 1

SWIS S/B/L ADDRESS & LEGAL DESCRIPTION & CK DIGIT

Parcel Acreage: 31.55

117,700

Account No.

Bank Code

044200

Estimated State Aid:

CNTY 21,300,484

TOWN 92,000

PROPERTY TAXPAYER'S BILL OF RIGHTS

The Total Assessed Value of this property is:

The Uniform Percentage of Value used to establish assessments in your municipality was: 100.00 The assessor estimates the Full Market Value of this property as of July 1, 2015 was: 117,700

If you feel your assessment is too high, you have the right to seek a reduction in the future. For further information, please talk to your assessor or go to www.cattco.org/real_property. Please note that the period for filing complaints on the above assessment has passed.

Value Tax Purpose Full Value Estimate Value Exemption Exemption Tax Purpose Full Value Estimate

PROPERTY TAXE	<u> </u>		% Change From	Taxable Assessed Value or Units	Rates per \$1000	
Taxing Purpose		Total Tax Levy	Prior Year		or per Unit	Tax Amount
County Tax - 2017		54,596,538	2.2	117,700.00	12.854959	1,513.03
Town Tax - 2017		486,474	0.5	117,700.00	4.152014	488.69
Arcade Fire	TOTAL	45,669	-13.8	117,700.00	.542396	63.84
If 65 or over, and this is your primary residence, you may be						
eligible for a Sr. Citizen exemption. You must apply by 3/1.						
For more information, call your assessor at 716/492-0961						

Property description(s): 05 06 03

Penalty/Interest	<u>Amount</u>	Total Due
0.00	2,065.56	2,065.56
20.66	2,065.56	2,086.22
41.31	2,065.56	2,106.87
	0.00 20.66	0.00 2,065.56 20.66 2,065.56

TOTAL TAXES DUE

\$2,065.56

Apply For Third Party Notification By: 12/15/2017

CHECK BOX [] AND RETURN ENTIRE BILL FOR RECEIPT

Bill No. 000700 2017 TOWN & COUNTY TAXES 044200 14.002-2-7.1 RECEIVER'S STUB Town of: Freedom Pay By: 01/31/2017 **Bank Code** 0.00 2.065.56 2.065.56 School: Yorkshire/pioneer 02/28/2017 20.66 2,065.56 2,086.22 Property Address: 6 Freedom Rd TOTAL TAXES DUE 03/31/2017 41.31 2,065.56 2,106.87 \$2,065.56

Knople Jeffrey Knople Phyllis 59 Pierpont Ave Williamsville, NY 14221



* For Fiscal Year 01/01/2017 to 12/31/2017

* Warrant Date 01/01/2017

Bill No. Sequence No.

000701

Page No.

716 1 of 1

MAKE CHECKS PAYABLE TO:

Freedom Tax Collector 1188 Eagle Street POB 89 Sandusky, NY 14133

716-492-0961 ext 1

TO PAY IN PERSON

1188 Eagle St Mon 9:00AM-1PM Wed noon-3PM (Jan only) Thurs 12-3PM (Jan only) & 6-8 Fri 9:00AM-1PM

Sat 9:00AM - Noon

Koch Christian D Koch Beth M 11281 Nys Rte 98 Freedom, NY 14065

SWIS S/B/L ADDRESS & LEGAL DESCRIPTION & CK DIGIT

14.001-3-28 044200 Address: 11281 Rte 98 Town of: Freedom

School: Yorkshire/pioneer

NYS Tax & Finance School District Code:

77,500

100.00

77,500

210 - 1 Family Res Roll Sect. 1 **Parcel Dimensions:** 287.00 X 155.72

Account No.

Bank Code

Estimated State Aid:

CNTY 21,300,484

TOWN 92,000

PROPERTY TAXPAYER'S BILL OF RIGHTS

The Total Assessed Value of this property is:

The Uniform Percentage of Value used to establish assessments in your municipality was: The assessor estimates the Full Market Value of this property as of July 1, 2015 was:

If you feel your assessment is too high, you have the right to seek a reduction in the future. For further information, please talk to your assessor or go to www.cattco.org/real_property. Please note that the period for filing complaints on the above assessment has passed.

Value Tax Purpose Full Value Estimate Value Exemption Exemption Tax Purpose Full Value Estimate

PROPERTY TAXE	<u>S</u>		% Change From	Taxable Assessed Value or Units	Rates per \$1000		
Taxing Purpose		Total Tax Levy	Prior Year		or per Unit	Tax Amount	
County Tax - 2017		54,596,538	2.2	77,500.00	12.854959	996.26	
Town Tax - 2017		486,474	0.5	77,500.00	4.152014	321.78	
School Relevy						713.64	
Arcade Fire	TOTAL	45,669	-13.8	77,500.00	.542396	42.04	
If 65 or over, and this is your primary residence, you may be							
eligible for a Sr. Citizen exemption. You must apply by 3/1.							
For more information, call your assessor at 716/492-0961							

Property description(s): 37 06 03

E <u>Penaity/Interest</u>	<u>Amount</u>	<u> 1 otal Due</u>
0.00	2,073.72	2,073.72
20.74	2,073.72	2,094.46
41.47	2,073.72	2,115.19
	0.00 20.74	0.00 2,073.72 20.74 2,073.72

TOTAL TAXES DUE

\$2,073.72

Apply For Third Party Notification By: 12/15/2017

CHECK BOX [] AND RETURN ENTIRE BILL FOR RECEIPT

Bill No. 000701 2017 TOWN & COUNTY TAXES 044200 RECEIVER'S STUB 14.001-3-28 Town of: Freedom Pay By: 01/31/2017 **Bank Code** 0.00 2,073,72 2,073,72 School: Yorkshire/pioneer 02/28/2017 20.74 2,073.72 2,094.46 Property Address: 11281 Rte 98 TOTAL TAXES DUE 03/31/2017 41.47 2,073.72 2,115.19 \$2,073.72

Koch Christian D Koch Beth M 11281 Nys Rte 98 Freedom, NY 14065



* For Fiscal Year 01/01/2017 to 12/31/2017

* Warrant Date 01/01/2017

Bill No. Sequence No.

000702

Page No.

717 1 of 1

MAKE CHECKS PAYABLE TO:

Freedom Tax Collector 1188 Eagle Street POB 89 Sandusky, NY 14133

716-492-0961 ext 1

TO PAY IN PERSON

1188 Eagle St Mon 9:00AM-1PM Wed noon-3PM (Jan only) Thurs 12-3PM (Jan only) & 6-8

Fri 9:00AM-1PM Sat 9:00AM - Noon

Komoroski Frank Komoroski Karen R 1314 98th St

Niagara Falls, NY 14304

SWIS S/B/L ADDRESS & LEGAL DESCRIPTION & CK DIGIT

13.002-1-20.3 044200

Address: Brown School House Rd

Town of: Freedom

School: Yorkshire/pioneer

NYS Tax & Finance School District Code:

322 - Rural vac>10 Roll Sect. 1

21.95

Parcel Acreage:

Account No. 1392

Bank Code

CNTY 21,300,484 **Estimated State Aid:**

30,200

TOWN 92,000

PROPERTY TAXPAYER'S BILL OF RIGHTS

The Total Assessed Value of this property is:

The Uniform Percentage of Value used to establish assessments in your municipality was: 100.00 The assessor estimates the Full Market Value of this property as of July 1, 2015 was: 30,200

If you feel your assessment is too high, you have the right to seek a reduction in the future. For further information, please talk to your assessor or go to www.cattco.org/real_property. Please note that the period for filing complaints on the above assessment has passed.

Value Tax Purpose Full Value Estimate Value Exemption Exemption Tax Purpose Full Value Estimate

PROPERTY TAXI	E <u>S</u>		% Change From	Taxable Assessed Value or Units	Rates per \$1000		
Taxing Purpose		Total Tax Levy	Prior Year		or per Unit	Tax Amount	
County Tax - 2017		54,596,538	2.2	30,200.00	12.854959	388.22	
Town Tax - 2017		486,474	0.5	30,200.00	4.152014	125.39	
Arcade Fire	TOTAL	45,669	-13.8	30,200.00	.542396	16.38	
If 65 or over, and th	If 65 or over, and this is your primary residence, you may be						
eligible for a Sr. Citizen exemption. You must apply by 3/1.							
For more information, call your assessor at 716/492-0961							

Property description(s): 13 06 04 Ff 20.00

PENALTY SCHEDULE	Penaity/Interest	<u>Amount</u>	Total Due
Due By: 01/31/2017	0.00	529.99	529.99
02/28/2017	5.30	529.99	535.29
03/31/2017	10.60	529.99	540.59

TOTAL TAXES DUE

\$529.99

Apply For Third Party Notification By: 12/15/2017

CHECK BOX [] AND RETURN ENTIRE BILL FOR RECEIPT

Bill No. 000702 2017 TOWN & COUNTY TAXES 044200 13.002-1-20.3 RECEIVER'S STUB Town of: Freedom Pay By: 01/31/2017 **Bank Code** 0.00 529.99 529.99 School: Yorkshire/pioneer 02/28/2017 5.30 529.99 535.29 Property Address: Brown School House Rd TOTAL TAXES DUE 03/31/2017 10.60 529.99 540.59 \$529.99

Komoroski Frank Komoroski Karen R 1314 98th St Niagara Falls, NY 14304



* For Fiscal Year 01/01/2017 to 12/31/2017

* Warrant Date 01/01/2017

Bill No. Sequence No.

000703

Page No.

718 1 of 1

MAKE CHECKS PAYABLE TO:

Freedom Tax Collector 1188 Eagle Street POB 89 Sandusky, NY 14133

716-492-0961 ext 1

TO PAY IN PERSON

1188 Eagle St Mon 9:00AM-1PM Wed noon-3PM (Jan only) Thurs 12-3PM (Jan only) & 6-8 Fri 9:00AM-1PM

Sat 9:00AM - Noon

Kotrys Joseph M Kotrys Gladys M 11896 North Rd Freedom, NY 14065

SWIS S/B/L ADDRESS & LEGAL DESCRIPTION & CK DIGIT

6.004-1-4.15 044200 Address: 11896 North Rd Town of: Freedom

Yorkshire/pioneer School:

NYS Tax & Finance School District Code:

149,300

100.00

149,300

210 - 1 Family Res Roll Sect. 1 4.90

Parcel Acreage: Account No.

Bank Code

Estimated State Aid:

CNTY 21,300,484

TOWN 92,000

PROPERTY TAXPAYER'S BILL OF RIGHTS

The Total Assessed Value of this property is:

For more information, call your assessor at 716/492-0961

The Uniform Percentage of Value used to establish assessments in your municipality was: The assessor estimates the Full Market Value of this property as of July 1, 2015 was:

If you feel your assessment is too high, you have the right to seek a reduction in the future. For further information, please talk to your assessor or go to www.cattco.org/real_property. Please note that the period for filing complaints on the above assessment has passed.

Value Tax Purpose Full Value Estimate Value Exemption Exemption Tax Purpose Full Value Estimate

PROPERTY TAXES Taxing Purpose		Total Tax Levy	% Change From <u>Prior Year</u>	Taxable Assessed Value or Units	Rates per \$1000 or per Unit	Tax Amount
County Tax - 2017		54,596,538	2.2	149,300.00	12.854959	1,919.25
Town Tax - 2017		486,474	0.5	149,300.00	4.152014	619.90
Arcade Fire	TOTAL	45,669	-13.8	149,300.00	.542396	80.98
If 65 or over, and this is your primary residence, you may be						
eligible for a Sr. Citizen exemption. You must apply by 3/1.						

Property description(s): 16 06 03

PENALTY SCHEDULE	Penaity/Interest	<u>Amount</u>	Total Due
Due By: 01/31/2017	0.00	2,620.13	2,620.13
02/28/2017	26.20	2,620.13	2,646.33
03/31/2017	52.40	2,620.13	2,672.53

TOTAL TAXES DUE

\$2,620.13

Apply For Third Party Notification By: 12/15/2017

CHECK BOX [] AND RETURN ENTIRE BILL FOR RECEIPT

Bill No. 000703 2017 TOWN & COUNTY TAXES 044200 6.004-1-4.15 RECEIVER'S STUB Town of: Freedom Pay By: 01/31/2017 **Bank Code** 0.00 2,620.13 2,620.13 School: Yorkshire/pioneer 02/28/2017 26.20 2,620.13 2,646.33 Property Address: 11896 North Rd TOTAL TAXES DUE 03/31/2017 52.40 2,620.13 2,672.53 \$2,620.13

Kotrys Joseph M Kotrys Gladys M 11896 North Rd Freedom, NY 14065



* For Fiscal Year 01/01/2017 to 12/31/2017

* Warrant Date 01/01/2017

Bill No. Sequence No.

Page No.

000704 719

1 of 1

MAKE CHECKS PAYABLE TO:

Freedom Tax Collector 1188 Eagle Street POB 89 Sandusky, NY 14133

716-492-0961 ext 1

TO PAY IN PERSON

Sat 9:00AM - Noon

1188 Eagle St Mon 9:00AM-1PM Wed noon-3PM (Jan only) Thurs 12-3PM (Jan only) & 6-8 Fri 9:00AM-1PM

Kozak John III Kozak Lisa K 11826 Bixby Hill Rd Arcade, NY 14009

SWIS S/B/L ADDRESS & LEGAL DESCRIPTION & CK DIGIT

5.004-1-11.12 044200

Address: 11826 Bixby Hill Rd

Town of: Freedom

School: Yorkshire/pioneer

NYS Tax & Finance School District Code:

200,000

100.00

200,000

210 - 1 Family Res Roll Sect. 1

Parcel Acreage: Account No.

2.75

Bank Code

Estimated State Aid:

CNTY 21,300,484

TOWN 92,000

PROPERTY TAXPAYER'S BILL OF RIGHTS

The Total Assessed Value of this property is: The Uniform Percentage of Value used to establish assessments in your municipality was:

For more information, call your assessor at 716/492-0961

The assessor estimates the Full Market Value of this property as of July 1, 2015 was:

If you feel your assessment is too high, you have the right to seek a reduction in the future. For further information, please talk to your assessor or go to www.cattco.org/real_property. Please note that the period for filing complaints on the above assessment has passed.

Value Tax Purpose Full Value Estimate Value Exemption Exemption Tax Purpose Full Value Estimate Cw_15_vet/ 12,000 COUNTY/TOWN 12,000

PROPERTY TAX Taxing Purpose		Total Tax Levy	% Change From <u>Prior Year</u>	Taxable Assessed Value or Units	Rates per \$1000 or per Unit	Tax Amount
County Tax - 201	7	54,596,538	2.2	188,000.00	12.854959	2,416.73
Town Tax - 2017		486,474	0.5	188,000.00	4.152014	780.58
Arcade Fire	TOTAL	45,669	-13.8	200,000.00	.542396	108.48
If 65 or over, and	this is your prima	ary residence, you may be				
eligible for a Sr. C	Citizen exemption	. You must apply by 3/1.				

Property description(s): 24 06 04

PENALTY SCHEDULE	renaity/interest	Amount	10tai Due
Due By: 01/31/2017	0.00	3,305.79	3,305.79
02/28/2017	33.06	3,305.79	3,338.85
03/31/2017	66.12	3,305.79	3,371.91

TOTAL TAXES DUE

\$3,305.79

Apply For Third Party Notification By: 12/15/2017

CHECK BOX [] AND RETURN ENTIRE BILL FOR RECEIPT

Bill No. 000704 2017 TOWN & COUNTY TAXES 044200 5.004-1-11.12 RECEIVER'S STUB Town of: Freedom Pay By: 01/31/2017 **Bank Code** 0.00 3.305.79 3,305.79 School: Yorkshire/pioneer 02/28/2017 33.06 3,305.79 3,338.85 Property Address: 11826 Bixby Hill Rd TOTAL TAXES DUE 03/31/2017 66.12 3,305.79 3,371.91 \$3,305.79

Kozak John III Kozak Lisa K 11826 Bixby Hill Rd Arcade, NY 14009



* For Fiscal Year 01/01/2017 to 12/31/2017

* Warrant Date 01/01/2017

Bill No. Sequence No.

Page No.

000705 720

1 of 1

MAKE CHECKS PAYABLE TO:

Freedom Tax Collector 1188 Eagle Street POB 89 Sandusky, NY 14133

716-492-0961 ext 1

TO PAY IN PERSON

Sat 9:00AM - Noon

1188 Eagle St Mon 9:00AM-1PM Wed noon-3PM (Jan only) Thurs 12-3PM (Jan only) & 6-8 Fri 9:00AM-1PM

Kraft Brenda 11648 Rte 98 Freedom, NY 14065

SWIS S/B/L ADDRESS & LEGAL DESCRIPTION & CK DIGIT

6.003-2-15 044200 Address: 11648 Rte 98 Town of: Freedom

School: Yorkshire/pioneer

NYS Tax & Finance School District Code:

112,800

100.00

112,800

210 - 1 Family Res Roll Sect. 1 **Parcel Dimensions:** 149.50 X 200.00

Account No. 0067 **Bank Code** 017

Estimated State Aid:

CNTY 21,300,484

TOWN 92,000

PROPERTY TAXPAYER'S BILL OF RIGHTS

The Total Assessed Value of this property is:

The Uniform Percentage of Value used to establish assessments in your municipality was: The assessor estimates the Full Market Value of this property as of July 1, 2015 was:

If you feel your assessment is too high, you have the right to seek a reduction in the future. For further information, please talk to your assessor or go to www.cattco.org/real_property. Please note that the period for filing complaints on the above assessment has passed.

For more information, call your assessor at 716/492-0961

Value Tax Purpose Full Value Estimate Value Exemption Exemption Tax Purpose Full Value Estimate

PROPERTY TAX	<u>ES</u>		% Change From	Taxable Assessed Value or Units	Rates per \$1000	
Taxing Purpose		Total Tax Levy	Prior Year		or per Unit	Tax Amount
County Tax - 2017		54,596,538	2.2	112,800.00	12.854959	1,450.04
Town Tax - 2017		486,474	0.5	112,800.00	4.152014	468.35
Arcade Fire	TOTAL	45,669	-13.8	112,800.00	.542396	61.18
Light	TOTAL	2,500	0.0	112,800.00	.249813	28.18
If 65 or over, and this is your primary residence, you may be						
eligible for a Sr. Citizen exemption. You must apply by 3/1.						

Property description(s): 07 06 04

PENALTY S	CHEDULE	Penaity/Interest	Amount	Total Due
Due By: 01/3	31/2017	0.00	2,007.75	2,007.75
02/2	28/2017	20.08	2,007.75	2,027.83
03/3	31/2017	40.16	2,007.75	2,047.91

TOTAL TAXES DUE

\$2,007.75

Apply For Third Party Notification By: 12/15/2017

CHECK BOX [] AND RETURN ENTIRE BILL FOR RECEIPT

Bill No. 000705 2017 TOWN & COUNTY TAXES 044200 RECEIVER'S STUB 6.003-2-15 Town of: Freedom Pay By: 01/31/2017 Bank Code 017 0.00 2,007.75 2,007.75 School: Yorkshire/pioneer 02/28/2017 20.08 2,007.75 2,027.83 Property Address: 11648 Rte 98 TOTAL TAXES DUE 03/31/2017 40.16 2,007.75 2,047.91 \$2,007.75

Kraft Brenda 11648 Rte 98 Freedom, NY 14065



* For Fiscal Year 01/01/2017 to 12/31/2017

* Warrant Date 01/01/2017

Bill No. Sequence No.

000706 721

Page No. 1 of 1

MAKE CHECKS PAYABLE TO:

Freedom Tax Collector 1188 Eagle Street POB 89 Sandusky, NY 14133

716-492-0961 ext 1

TO PAY IN PERSON

1188 Eagle St Mon 9:00AM-1PM Wed noon-3PM (Jan only) Thurs 12-3PM (Jan only) & 6-8

Fri 9:00AM-1PM Sat 9:00AM - Noon

Kraft Robert W Kraft Mary V 11231 Maple Grove Rd Freedom, NY 14065

SWIS S/B/L ADDRESS & LEGAL DESCRIPTION & CK DIGIT

14.001-1-19.1 044200

Address: 11231 Maple Grove Rd

Town of: Freedom

School: Yorkshire/pioneer

NYS Tax & Finance School District Code:

68,500

100.00

68,500

210 - 1 Family Res Roll Sect. 1 3.95

Parcel Acreage: Account No.

Bank Code

Estimated State Aid:

CNTY 21,300,484

TOWN 92,000

PROPERTY TAXPAYER'S BILL OF RIGHTS

The Total Assessed Value of this property is:

The Uniform Percentage of Value used to establish assessments in your municipality was: The assessor estimates the Full Market Value of this property as of July 1, 2015 was:

If you feel your assessment is too high, you have the right to seek a reduction in the future. For further information, please talk to your assessor or go to www.cattco.org/real_property. Please note that the period for filing complaints

on the above assessment has passed.

For more information, call your assessor at 716/492-0961

Exemption	<u>Value</u> <u>Tax Purpose</u> <u>Full Value Estimate</u>	Exemption	<u>Value</u> <u>Tax Purpose</u>	Full Value Estimate
Vetwar Cts	10,275 CO/TOWN/SCH 10,275	Aged C/t	29,113 COUNTY	29,113
Aged C/t	29,113 TOWN 29,113			

PROPERTY TAXES Taxing Purpose	<u> </u>	Total Tax Levy	% Change From <u>Prior Year</u>	Taxable Assessed Value or Units	Rates per \$1000 or per Unit	Tax Amount
County Tax - 2017		54,596,538	2.2	29,112.00	12.854959	374.23
Town Tax - 2017		486,474	0.5	29,112.00	4.152014	120.87
Arcade Fire	TOTAL	45,669	-13.8	68,500.00	.542396	37.15
If 65 or over, and this is your primary residence, you may be						
eligible for a Sr. Citizen exemption. You must apply by 3/1.						

Property description(s): 37 06 03

PENALTY SCHEDULE	Penalty/Interest	Amount	Total Due	
Due By: 01/31/2017	0.00	532.25	532.25	
02/28/2017	5.32	532.25	537.57	
03/31/2017	10.65	532.25	542.90	

TOTAL TAXES DUE

\$532.25

Apply For Third Party Notification By: 12/15/2017

CHECK BOX [] AND RETURN ENTIRE BILL FOR RECEIPT

Bill No. 000706 2017 TOWN & COUNTY TAXES 044200 14.001-1-19.1 RECEIVER'S STUB Town of: Freedom Pay By: 01/31/2017 **Bank Code** 0.00 532.25 532.25 School: Yorkshire/pioneer 02/28/2017 5.32 532.25 537.57 Property Address: 11231 Maple Grove Rd TOTAL TAXES DUE 03/31/2017 10.65 542.90 532.25 \$532.25

Kraft Robert W Kraft Mary V 11231 Maple Grove Rd Freedom, NY 14065



* For Fiscal Year 01/01/2017 to 12/31/2017

* Warrant Date 01/01/2017

Bill No. Sequence No.

000707 722

Page No. 1 of 1

MAKE CHECKS PAYABLE TO:

Freedom Tax Collector 1188 Eagle Street POB 89 Sandusky, NY 14133

716-492-0961 ext 1

TO PAY IN PERSON

1188 Eagle St Mon 9:00AM-1PM Wed noon-3PM (Jan only) Thurs 12-3PM (Jan only) & 6-8 Fri 9:00AM-1PM

Sat 9:00AM - Noon

Kraft Roger 1418 Eagle St Arcade, NY 14009

SWIS S/B/L ADDRESS & LEGAL DESCRIPTION & CK DIGIT

14.005-1-37 044200 Address: 1418 Eagle St Town of: Freedom

School: Yorkshire/pioneer

NYS Tax & Finance School District Code:

79,200

100.00

210 - 1 Family Res Roll Sect. 1 **Parcel Dimensions:** 80.20 X 265.00

Account No.

Bank Code

Estimated State Aid:

CNTY 21,300,484

TOWN 92,000

PROPERTY TAXPAYER'S BILL OF RIGHTS

The Total Assessed Value of this property is:

The Uniform Percentage of Value used to establish assessments in your municipality was: The assessor estimates the Full Market Value of this property as of July 1, 2015 was:

79,200 If you feel your assessment is too high, you have the right to seek a reduction in the future. For further information, please talk to your assessor or go to www.cattco.org/real_property. Please note that the period for filing complaints

on the above assessment has passed.

For more information, call your assessor at 716/492-0961

Value Tax Purpose Full Value Estimate Value Exemption Exemption Tax Purpose Full Value Estimate

PROPERTY TAX	<u>ES</u>		% Change From	Taxable Assessed Value or Units	Rates per \$1000	
Taxing Purpose		Total Tax Levy	Prior Year		or per Unit	Tax Amount
County Tax - 2017		54,596,538	2.2	79,200.00	12.854959	1,018.11
Town Tax - 2017		486,474	0.5	79,200.00	4.152014	328.84
Arcade Fire	TOTAL	45,669	-13.8	79,200.00	.542396	42.96
Light	TOTAL	2,500	0.0	79,200.00	.249813	19.79
If 65 or over, and this is your primary residence, you may be						
eligible for a Sr. Citizen exemption. You must apply by 3/1.						

Property description(s): 38 06 03

Penalty/Interest	Amount	<u> 1 otal Due</u>
0.00	1,409.70	1,409.70
14.10	1,409.70	1,423.80
28.19	1,409.70	1,437.89
	0.00 14.10	0.00 1,409.70 14.10 1,409.70

TOTAL TAXES DUE

\$1,409.70

Apply For Third Party Notification By: 12/15/2017

CHECK BOX [] AND RETURN ENTIRE BILL FOR RECEIPT

Bill No. 2017 TOWN & COUNTY TAXES 000707 044200 RECEIVER'S STUB 14.005-1-37 Freedom Town of: Pay By: 01/31/2017 **Bank Code** 0.00 1,409.70 1,409.70 School: Yorkshire/pioneer 02/28/2017 14.10 1,409.70 1,423.80 Property Address: 1418 Eagle St TOTAL TAXES DUE 03/31/2017 28.19 1,409.70 1,437.89 \$1,409.70

Kraft Roger 1418 Eagle St Arcade, NY 14009



* For Fiscal Year 01/01/2017 to 12/31/2017

* Warrant Date 01/01/2017

Bill No. Sequence No.

000708 723

Page No.

1 of 1

MAKE CHECKS PAYABLE TO:

Freedom Tax Collector 1188 Eagle Street POB 89

716-492-0961 ext 1

Sandusky, NY 14133

TO PAY IN PERSON

1188 Eagle St Mon 9:00AM-1PM Wed noon-3PM (Jan only) Thurs 12-3PM (Jan only) & 6-8

Fri 9:00AM-1PM Sat 9:00AM - Noon

Kriger Timothy P Kriger Kari L 11785 Sparks Rd Freedom, NY 14065 SWIS S/B/L ADDRESS & LEGAL DESCRIPTION & CK DIGIT

6.003-1-9.2 044200 Address: Sparks Rd Town of: Freedom

School: Yorkshire/pioneer

NYS Tax & Finance School District Code: 314 - Rural vac<10 Roll Sect. 1

Parcel Acreage: 5.88

Account No.

Bank Code

CNTY 21,300,484 **Estimated State Aid:** 16,300

100.00

TOWN 92,000

PROPERTY TAXPAYER'S BILL OF RIGHTS

The Total Assessed Value of this property is:

The Uniform Percentage of Value used to establish assessments in your municipality was: The assessor estimates the Full Market Value of this property as of July 1, 2015 was:

16,300 If you feel your assessment is too high, you have the right to seek a reduction in the future. For further information, please talk to your assessor or go to www.cattco.org/real_property. Please note that the period for filing complaints

on the above assessment has passed.

For more information, call your assessor at 716/492-0961

Value Tax Purpose Full Value Estimate Value Exemption Exemption Tax Purpose Full Value Estimate

PROPERTY TAX	<u>ŒS</u>		% Change From	Taxable Assessed Value or Units	Rates per \$1000	
Taxing Purpose		Total Tax Levy	Prior Year		or per Unit	Tax Amount
County Tax - 2017		54,596,538	2.2	16,300.00	12.854959	209.54
Town Tax - 2017		486,474	0.5	16,300.00	4.152014	67.68
Arcade Fire	TOTAL	45,669	-13.8	16,300.00	.542396	8.84
If 65 or over, and this is your primary residence, you may be						
eligible for a Sr. Citizen exemption. You must apply by 3/1.						

Property description(s): 07 06 04

Penalty/Interest	<u>Amount</u>	Total Due
0.00	286.06	286.06
2.86	286.06	288.92
5.72	286.06	291.78
	0.00 2.86	0.00 286.06 2.86 286.06

TOTAL TAXES DUE

\$286.06

Apply For Third Party Notification By: 12/15/2017

CHECK BOX [] AND RETURN ENTIRE BILL FOR RECEIPT

Bill No. 000708 2017 TOWN & COUNTY TAXES 044200 RECEIVER'S STUB 6.003-1-9.2 Town of: Freedom Pay By: 01/31/2017 **Bank Code** 0.00 286.06 286.06 School: Yorkshire/pioneer 02/28/2017 2.86 286.06 288.92 Property Address: TOTAL TAXES DUE Sparks Rd 03/31/2017 5.72 286.06 291.78 \$286.06

Kriger Timothy P Kriger Kari L 11785 Sparks Rd Freedom, NY 14065



* For Fiscal Year 01/01/2017 to 12/31/2017

* Warrant Date 01/01/2017

Bill No. Sequence No.

5.86

000709

Page No.

724 1 of 1

MAKE CHECKS PAYABLE TO:

Freedom Tax Collector 1188 Eagle Street POB 89 Sandusky, NY 14133

716-492-0961 ext 1

TO PAY IN PERSON

1188 Eagle St Mon 9:00AM-1PM Wed noon-3PM (Jan only) Thurs 12-3PM (Jan only) & 6-8

Fri 9:00AM-1PM Sat 9:00AM - Noon

Kriger Timothy P Kriger Kari L 11785 Sparks Rd Freedom, NY 14065

SWIS S/B/L ADDRESS & LEGAL DESCRIPTION & CK DIGIT

6.003-1-9.3 044200

Address: 11785 Sparks Rd

Town of: Freedom

School: Yorkshire/pioneer

NYS Tax & Finance School District Code:

210 - 1 Family Res Roll Sect. 1

Parcel Acreage: Account No.

Bank Code

Estimated State Aid:

CNTY 21,300,484 TOWN 92,000

113,400

100.00

The Uniform Percentage of Value used to establish assessments in your municipality was: The assessor estimates the Full Market Value of this property as of July 1, 2015 was: 113,400

If you feel your assessment is too high, you have the right to seek a reduction in the future. For further information, please talk to your assessor or go to www.cattco.org/real_property. Please note that the period for filing complaints on the above assessment has passed.

For more information, call your assessor at 716/492-0961

PROPERTY TAXPAYER'S BILL OF RIGHTS

The Total Assessed Value of this property is:

Value Tax Purpose Full Value Estimate Value Exemption Exemption Tax Purpose Full Value Estimate

PROPERTY TAX Taxing Purpose	<u>ES</u>	Total Tax Levy	% Change From <u>Prior Year</u>	Taxable Assessed Value or Units	Rates per \$1000 or per Unit	Tax Amount
County Tax - 2017		54,596,538	2.2	113,400.00	12.854959	1,457.75
Town Tax - 2017		486,474	0.5	113,400.00	4.152014	470.84
Arcade Fire	TOTAL	45,669	-13.8	113,400.00	.542396	61.51
If 65 or over, and this is your primary residence, you may be						
eligible for a Sr. Citizen exemption. You must apply by 3/1.						

Property description(s): 07 06 04

CHEDULE <u>F</u>	enaity/interest	Amount	Total Due
31/2017	0.00	1,990.10	1,990.10
/28/2017	19.90	1,990.10	2,010.00
/31/2017	39.80	1,990.10	2,029.90
	31/2017 28/2017	31/2017 0.00 28/2017 19.90	0.00 1,990.10 1,990.10 1,990.10 1,990.10

TOTAL TAXES DUE

\$1,990.10

Apply For Third Party Notification By: 12/15/2017

CHECK BOX [] AND RETURN ENTIRE BILL FOR RECEIPT

Bill No. 000709 2017 TOWN & COUNTY TAXES 044200 RECEIVER'S STUB 6.003-1-9.3 Town of: Freedom Pay By: 01/31/2017 **Bank Code** 0.00 1,990.10 1,990.10 School: Yorkshire/pioneer 02/28/2017 19.90 1,990.10 2,010.00 Property Address: TOTAL TAXES DUE 11785 Sparks Rd 03/31/2017 39.80 1,990.10 2,029.90 \$1,990.10

Kriger Timothy P Kriger Kari L 11785 Sparks Rd Freedom, NY 14065



* For Fiscal Year 01/01/2017 to 12/31/2017

* Warrant Date 01/01/2017

Bill No. Sequence No. Page No. 000710 725

725 1 of 1

MAKE CHECKS PAYABLE TO:

Freedom Tax Collector 1188 Eagle Street POB 89 Sandusky, NY 14133

716-492-0961 ext 1

TO PAY IN PERSON

Sat 9:00AM - Noon

1188 Eagle St Mon 9:00AM-1PM Wed noon-3PM (Jan only) Thurs 12-3PM (Jan only) & 6-8 Fri 9:00AM-1PM

Kropczynski Michael 11406 Bixby Hill Rd Delevan, NY 14042

SWIS S/B/L ADDRESS & LEGAL DESCRIPTION & CK DIGIT

044200 13.002-1-2.1

Address: 11406 Bixby Hill Rd

Town of: Freedom

School: Yorkshire/pioneer

NYS Tax & Finance School District Code:

139,000

240 - Rural res Roll Sect. 1

Parcel Acreage: 14.00 Account No. 0021 Bank Code 017

Estimated State Aid:

CNTY 21,300,484

TOWN 92,000

PROPERTY TAXPAYER'S BILL OF RIGHTS

The Total Assessed Value of this property is:

The **Uniform Percentage of Value** used to establish assessments in your municipality was: 100.00

The assessor estimates the **Full Market Value** of this property **as of July 1, 2015 was:** 139,000

If you feel your assessment is too high, you have the right to seek a reduction in the future. For further information, please talk to your assessor or go to www.cattco.org/real_property. Please note that the period for filing complaints on the above assessment has passed.

Exemption Value Tax Purpose Full Value Estimate Exemption Value Tax Purpose Full Value Estimate

PROPERTY TAXES		% Change From	Taxable Assessed Value or Units	Rates per \$1000	
Taxing Purpose	Total Tax Levy	Prior Year		or per Unit	Tax Amount
County Tax - 2017	54,596,538	2.2	139,000.00	12.854959	1,786.84
Town Tax - 2017	486,474	0.5	139,000.00	4.152014	577.13
Delevan Fire TOTA	L 10,000	0.0	139,000.00	.422232	58.69
If 65 or over, and this is your primary residence, you may be					
eligible for a Sr. Citizen exemption. You must apply by 3/1.					
For more information, call you	r assessor at 716/492-0961				

Property description(s): 22/30 06 04

PENALTY SCHEDULE	Penaity/Interest	Amount	Total Due
Due By: 01/31/2017	0.00	2,422.66	2,422.66
02/28/2017	24.23	2,422.66	2,446.89
03/31/2017	48.45	2,422.66	2,471.11

TOTAL TAXES DUE

\$2,422.66

Apply For Third Party Notification By: 12/15/2017

Taxes paid by _____CA CH

CHECK BOX [] AND RETURN ENTIRE BILL FOR RECEIPT

Bill No. 000710 2017 TOWN & COUNTY TAXES 044200 13.002-1-2.1 RECEIVER'S STUB Freedom Town of: Pay By: 01/31/2017 Bank Code 017 0.00 2,422,66 2,422.66 School: Yorkshire/pioneer 02/28/2017 24.23 2,422.66 2,446.89 Property Address: TOTAL TAXES DUE 11406 Bixby Hill Rd 03/31/2017 48.45 2,422.66 2,471.11 \$2,422.66

Kropczynski Michael 11406 Bixby Hill Rd Delevan, NY 14042



* For Fiscal Year 01/01/2017 to 12/31/2017

* Warrant Date 01/01/2017

Bill No. Sequence No.

000711 726

Page No. 1 of 1

MAKE CHECKS PAYABLE TO:

Freedom Tax Collector 1188 Eagle Street POB 89 Sandusky, NY 14133

716-492-0961 ext 1

TO PAY IN PERSON

1188 Eagle St Mon 9:00AM-1PM Wed noon-3PM (Jan only) Thurs 12-3PM (Jan only) & 6-8 Fri 9:00AM-1PM

Sat 9:00AM - Noon

Krotie John 1456 Cross Rd Freedom, NY 14065

SWIS S/B/L ADDRESS & LEGAL DESCRIPTION & CK DIGIT

23.001-1-3.4 044200 Address: 1456 Cross Rd Town of: Freedom

Yorkshire/pioneer School:

NYS Tax & Finance School District Code:

80,000

100.00

80,000

210 - 1 Family Res Roll Sect. 1 3.65

Parcel Acreage: Account No.

Bank Code

Estimated State Aid:

CNTY 21,300,484

TOWN 92,000

PROPERTY TAXPAYER'S BILL OF RIGHTS

The Total Assessed Value of this property is:

The Uniform Percentage of Value used to establish assessments in your municipality was: The assessor estimates the Full Market Value of this property as of July 1, 2015 was:

If you feel your assessment is too high, you have the right to seek a reduction in the future. For further information, please talk to your assessor or go to www.cattco.org/real_property. Please note that the period for filing complaints

on the above assessment has passed.

For more information, call your assessor at 716/492-0961

Value Tax Purpose Full Value Estimate Value Exemption Exemption Tax Purpose Full Value Estimate

PROPERTY TAXE	<u>S</u>	Total Tay Law	% Change From	Taxable Assessed Value or Units	Rates per \$1000	Tor Amount
Taxing Purpose		Total Tax Levy	Prior Year		<u>or per Unit</u>	Tax Amount
County Tax - 2017		54,596,538	2.2	80,000.00	12.854959	1,028.40
Town Tax - 2017		486,474	0.5	80,000.00	4.152014	332.16
Famersville Fire	TOTAL	18,920	-6.8	80,000.00	.922197	73.78
If 65 or over, and this is your primary residence, you may be						
eligible for a Sr. Citizen exemption. You must apply by 3/1.						

Property description(s): 34 06 03

E <u>Penaity/Interest</u>	Amount	<u> 1 otal Due</u>
0.00	1,434.34	1,434.34
14.34	1,434.34	1,448.68
28.69	1,434.34	1,463.03
	0.00 14.34	0.00 1,434.34 14.34 1,434.34

TOTAL TAXES DUE

\$1,434.34

Apply For Third Party Notification By: 12/15/2017

CHECK BOX [] AND RETURN ENTIRE BILL FOR RECEIPT

Bill No. 000711 2017 TOWN & COUNTY TAXES 044200 23.001-1-3.4 RECEIVER'S STUB Town of: Freedom Pay By: 01/31/2017 **Bank Code** 0.00 1,434,34 1,434,34 School: Yorkshire/pioneer 02/28/2017 14.34 1,434.34 1,448.68 Property Address: 1456 Cross Rd TOTAL TAXES DUE 03/31/2017 28.69 1,434.34 1,463.03 \$1,434.34

Krotje John 1456 Cross Rd Freedom, NY 14065



* For Fiscal Year 01/01/2017 to 12/31/2017

* Warrant Date 01/01/2017

Bill No. Sequence No.

000712 727

Page No. 1 of 1

MAKE CHECKS PAYABLE TO:

Freedom Tax Collector 1188 Eagle Street POB 89 Sandusky, NY 14133

716-492-0961 ext 1

TO PAY IN PERSON

Sat 9:00AM - Noon

1188 Eagle St Mon 9:00AM-1PM Wed noon-3PM (Jan only) Thurs 12-3PM (Jan only) & 6-8 Fri 9:00AM-1PM

Kuczvnski Robert P

Kuczynski Linda 10310 Rte. 98

Farmersville Station.NY 14060

SWIS S/B/L ADDRESS & LEGAL DESCRIPTION & CK DIGIT

23.002-2-3.1 044200 Address: 10310 Rte 98 Town of: Freedom

School: Yorkshire/pioneer

NYS Tax & Finance School District Code:

76,900

100.00

76,900

210 - 1 Family Res Roll Sect. 1

Parcel Acreage: 1.10 Account No. 0310 **Bank Code** 014

Estimated State Aid:

CNTY 21,300,484

TOWN 92,000

PROPERTY TAXPAYER'S BILL OF RIGHTS

The Total Assessed Value of this property is:

The Uniform Percentage of Value used to establish assessments in your municipality was: The assessor estimates the Full Market Value of this property as of July 1, 2015 was:

If you feel your assessment is too high, you have the right to seek a reduction in the future. For further information, please talk to your assessor or go to www.cattco.org/real_property. Please note that the period for filing complaints

on the above assessment has passed.

For more information, call your assessor at 716/492-0961

Value Tax Purpose Full Value Estimate Value Exemption Exemption Tax Purpose Full Value Estimate

PROPERTY TAXE Taxing Purpose	<u>S</u>	Total Tax Levy	% Change From <u>Prior Year</u>	Taxable Assessed Value or Units	Rates per \$1000 or per Unit	Tax Amount
County Tax - 2017		54,596,538	2.2	76,900.00	12.854959	988.55
Town Tax - 2017		486,474	0.5	76,900.00	4.152014	319.29
Famersville Fire	TOTAL	18,920	-6.8	76,900.00	.922197	70.92
If 65 or over, and this is your primary residence, you may be						
eligible for a Sr. Citizen exemption. You must apply by 3/1.						

Property description(s): 17/18 06 03

Penalty/Interest	<u>Amount</u>	Total Due
0.00	1,378.76	1,378.76
13.79	1,378.76	1,392.55
27.58	1,378.76	1,406.34
	0.00 13.79	0.00 1,378.76 13.79 1,378.76

TOTAL TAXES DUE

\$1,378.76

000712

\$1,378.76

044200 23.002-2-3.1

Bill No.

Apply For Third Party Notification By: 12/15/2017

CHECK BOX [] AND RETURN ENTIRE BILL FOR RECEIPT

2017 TOWN & COUNTY TAXES RECEIVER'S STUB Town of: Freedom Pay By: 01/31/2017 0.00 1.378.76 1,378,76 School: Yorkshire/pioneer Property Address: 10310 Rte 98

Bank Code 014 02/28/2017 13.79 1,378.76 1,392.55 TOTAL TAXES DUE 03/31/2017 27.58 1,378.76 1,406.34

Kuczynski Linda 10310 Rte. 98

Kuczynski Robert P Farmersville Station, NY 14060

* For Fiscal Year 01/01/2017 to 12/31/2017

* Warrant Date 01/01/2017

Bill No. Sequence No.

000713 728

Page No. 1 of 1

MAKE CHECKS PAYABLE TO:

TO PAY IN PERSON

Sat 9:00AM - Noon

Freedom Tax Collector 1188 Eagle Street POB 89 Sandusky, NY 14133

1188 Eagle St Mon 9:00AM-1PM Wed noon-3PM (Jan only) Thurs 12-3PM (Jan only) & 6-8 Fri 9:00AM-1PM

716-492-0961 ext 1

Kursten Angela V Attn: Connery 7214 Erica Ln

North Tonawanda, NY 14120

SWIS S/B/L ADDRESS & LEGAL DESCRIPTION & CK DIGIT

6.004-1-37.8 044200 Address: Hagerdon Rd Town of: Freedom

School: Yorkshire/pioneer

NYS Tax & Finance School District Code:

322 - Rural vac>10 Roll Sect. 1 Parcel Acreage: 15.25

Account No.

Bank Code

CNTY 21,300,484 **Estimated State Aid:**

25,500

TOWN 92,000

PROPERTY TAXPAYER'S BILL OF RIGHTS

The Total Assessed Value of this property is:

The Uniform Percentage of Value used to establish assessments in your municipality was: 100.00 The assessor estimates the Full Market Value of this property as of July 1, 2015 was: 25,500

If you feel your assessment is too high, you have the right to seek a reduction in the future. For further information, please talk to your assessor or go to www.cattco.org/real_property. Please note that the period for filing complaints on the above assessment has passed.

For more information, call your assessor at 716/492-0961

Value Tax Purpose Full Value Estimate Value Exemption Exemption Tax Purpose Full Value Estimate

PROPERTY TAX Taxing Purpose	<u>ES</u>	Total Tax Levy	% Change From <u>Prior Year</u>	Taxable Assessed Value or Units	Rates per \$1000 or per Unit	Tax Amount
County Tax - 2017		54,596,538	2.2	25,500.00	12.854959	327.80
Town Tax - 2017		486,474	0.5	25,500.00	4.152014	105.88
School Relevy						379.02
Arcade Fire	TOTAL	45,669	-13.8	25,500.00	.542396	13.83
If 65 or over, and this is your primary residence, you may be						
eligible for a Sr. Citizen exemption. You must apply by 3/1.						

Property description(s): 07 06 03 Ff 390.00

PENALTY SCHEDULE	Penaity/Interest	<u>Amount</u>	Total Due
Due By: 01/31/2017	0.00	826.53	826.53
02/28/2017	8.27	826.53	834.80
03/31/2017	16.53	826.53	843.06

TOTAL TAXES DUE

\$826.53

Apply For Third Party Notification By: 12/15/2017

CHECK BOX [] AND RETURN ENTIRE BILL FOR RECEIPT

Bill No. 000713 2017 TOWN & COUNTY TAXES 044200 6.004-1-37.8 RECEIVER'S STUB Town of: Freedom Pay By: 01/31/2017 **Bank Code** 0.00 826.53 826.53 School: Yorkshire/pioneer 02/28/2017 8.27 826.53 834.80 Property Address: TOTAL TAXES DUE Hagerdon Rd 03/31/2017 826.53 843.06 16.53 \$826.53

Kursten Angela V Attn: Connery 7214 Erica Ln North Tonawanda, NY 14120



* For Fiscal Year 01/01/2017 to 12/31/2017

* Warrant Date 01/01/2017

Bill No. Sequence No.

000714 729

Page No.

1 of 1

MAKE CHECKS PAYABLE TO:

Freedom Tax Collector 1188 Eagle Street POB 89 Sandusky, NY 14133

716-492-0961 ext 1

TO PAY IN PERSON

1188 Eagle St Mon 9:00AM-1PM Wed noon-3PM (Jan only) Thurs 12-3PM (Jan only) & 6-8 Fri 9:00AM-1PM

Sat 9:00AM - Noon

Kutzuba Robert H Kutzuba Deborah 11275 Nys Rte 98 Freedom, NY 14065

SWIS S/B/L ADDRESS & LEGAL DESCRIPTION & CK DIGIT

14.001-3-27 044200 Address: 11275 Rte 98 Town of: Freedom

School: Yorkshire/pioneer

NYS Tax & Finance School District Code:

121,600

100.00

121,600

210 - 1 Family Res Roll Sect. 1 Parcel Acreage: 8.05

Account No.

Bank Code

Estimated State Aid:

CNTY 21,300,484

TOWN 92,000

PROPERTY TAXPAYER'S BILL OF RIGHTS

The Total Assessed Value of this property is:

The Uniform Percentage of Value used to establish assessments in your municipality was: The assessor estimates the Full Market Value of this property as of July 1, 2015 was:

If you feel your assessment is too high, you have the right to seek a reduction in the future. For further information, please talk to your assessor or go to www.cattco.org/real_property. Please note that the period for filing complaints on the above assessment has passed.

Value Tax Purpose Full Value Estimate Value Exemption Exemption Tax Purpose Full Value Estimate

PROPERTY TAXE Taxing Purpose	ES	Total Tax Levy	% Change From <u>Prior Year</u>	Taxable Assessed Value or Units	Rates per \$1000 or per Unit	Tax Amount
County Tax - 2017		54,596,538	2.2	121,600.00	12.854959	1,563.16
Town Tax - 2017		486,474	0.5	121,600.00	4.152014	504.88
Arcade Fire	TOTAL	45,669	-13.8	121,600.00	.542396	65.96
If 65 or over, and this is your primary residence, you may be						
eligible for a Sr. Citizen exemption. You must apply by 3/1.						
For more information, call your assessor at 716/492-0961						

Property description(s): 37 06 03

PENALTY	SCHEDULE	Penalty/Interest	Amount	Total Due
Due By: 01	/31/2017	0.00	2,134.00	2,134.00
02	2/28/2017	21.34	2,134.00	2,155.34
03	/31/2017	42.68	2,134.00	2,176.68

TOTAL TAXES DUE

\$2,134.00

Apply For Third Party Notification By: 12/15/2017

CHECK BOX [] AND RETURN ENTIRE BILL FOR RECEIPT

Bill No. 000714 2017 TOWN & COUNTY TAXES 044200 RECEIVER'S STUB 14.001-3-27 Town of: Freedom Pay By: 01/31/2017 **Bank Code** 0.00 2.134.00 2.134.00 School: Yorkshire/pioneer 02/28/2017 21.34 2,134.00 2,155.34 Property Address: 11275 Rte 98 TOTAL TAXES DUE 03/31/2017 42.68 2,134.00 2,176.68 \$2,134.00

Kutzuba Robert H Kutzuba Deborah 11275 Nvs Rte 98 Freedom, NY 14065



* For Fiscal Year 01/01/2017 to 12/31/2017

* Warrant Date 01/01/2017

Bill No. Sequence No.

000715 730

Page No.

1 of 1

MAKE CHECKS PAYABLE TO:

Freedom Tax Collector 1188 Eagle Street POB 89 Sandusky, NY 14133

716-492-0961 ext 1

TO PAY IN PERSON

1188 Eagle St Mon 9:00AM-1PM Wed noon-3PM (Jan only) Thurs 12-3PM (Jan only) & 6-8

Fri 9:00AM-1PM Sat 9:00AM - Noon

L & R Roll-Off, Inc. 11081 Galen Hill Rd Freedom, NY 14065

SWIS S/B/L ADDRESS & LEGAL DESCRIPTION & CK DIGIT

6.003-5-13.5 044200 Address: 1027 Eagle St Town of: Freedom

School: Yorkshire/pioneer

NYS Tax & Finance School District Code:

90,700

100.00

90,700

210 - 1 Family Res Roll Sect. 1 **Parcel Dimensions:** 200.00 X 0.00

Account No.

Bank Code

Estimated State Aid:

CNTY 21,300,484

TOWN 92,000

PROPERTY TAXPAYER'S BILL OF RIGHTS

The Total Assessed Value of this property is:

The Uniform Percentage of Value used to establish assessments in your municipality was: The assessor estimates the Full Market Value of this property as of July 1, 2015 was:

If you feel your assessment is too high, you have the right to seek a reduction in the future. For further information, please talk to your assessor or go to www.cattco.org/real_property. Please note that the period for filing complaints on the above assessment has passed.

Value Tax Purpose Full Value Estimate Value Exemption Exemption Tax Purpose Full Value Estimate

PROPERTY TAX Taxing Purpose	<u>ES</u>	Total Tax Levy	% Change From <u>Prior Year</u>	Taxable Assessed Value or Units	Rates per \$1000 or per Unit	Tax Amount
County Tax - 2017		54,596,538	2.2	90,700.00	12.854959	1,165.94
Town Tax - 2017		486,474	0.5	90,700.00	4.152014	376.59
Arcade Fire	TOTAL	45,669	-13.8	90,700.00	.542396	49.20
If 65 or over, and this is your primary residence, you may be						
eligible for a Sr. Citizen exemption. You must apply by 3/1.						
For more information, call your assessor at 716/492-0961						

Property description(s): 31 06 03

PENALTY SCHEDULE	renaity/interest	Amount	Total Due
Due By: 01/31/2017	0.00	1,591.73	1,591.73
02/28/2017	15.92	1,591.73	1,607.65
03/31/2017	31.83	1,591.73	1,623.56

TOTAL TAXES DUE

\$1,591.73

Apply For Third Party Notification By: 12/15/2017

CHECK BOX [] AND RETURN ENTIRE BILL FOR RECEIPT

Bill No. 000715 2017 TOWN & COUNTY TAXES 044200 6.003-5-13.5 RECEIVER'S STUB Town of: Freedom Pay By: 01/31/2017 **Bank Code** 0.00 1.591.73 1.591.73 School: Yorkshire/pioneer 02/28/2017 15.92 1,591.73 1,607.65 Property Address: TOTAL TAXES DUE 1027 Eagle St 03/31/2017 31.83 1,591.73 1,623.56 \$1,591.73

L & R Roll-Off, Inc. 11081 Galen Hill Rd Freedom, NY 14065



* For Fiscal Year 01/01/2017 to 12/31/2017

* Warrant Date 01/01/2017

Bill No. Sequence No.

000716 731

Page No.

1 of 1

MAKE CHECKS PAYABLE TO:

Freedom Tax Collector 1188 Eagle Street POB 89 Sandusky, NY 14133

716-492-0961 ext 1

TO PAY IN PERSON

1188 Eagle St Mon 9:00AM-1PM Wed noon-3PM (Jan only) Thurs 12-3PM (Jan only) & 6-8

Fri 9:00AM-1PM Sat 9:00AM - Noon

La Farge North America Land Department North Tower

8700 W Bryn Mawr Ave Ste 300

Chicago, IL 60631

PROPERTY TAXPAYER'S BILL OF RIGHTS

SWIS S/B/L ADDRESS & LEGAL DESCRIPTION & CK DIGIT

22.002-1-29.4 044200

Address: 11652 Lime Lake-Elton Rd

Town of: Freedom

School: Yorkshire/pioneer

NYS Tax & Finance School District Code:

240 - Rural res Roll Sect. 1 Parcel Acreage: 140.70

Account No.

Bank Code

CNTY 21,300,484 **Estimated State Aid:** 191,200

Tax Purpose

TOWN 92,000

Full Value Estimate

The Total Assessed Value of this property is: The Uniform Percentage of Value used to establish assessments in your municipality was:

100.00 The assessor estimates the Full Market Value of this property as of July 1, 2015 was: 191,200

If you feel your assessment is too high, you have the right to seek a reduction in the future. For further information, please talk to your assessor or go to www.cattco.org/real_property. Please note that the period for filing complaints on the above assessment has passed.

Value Tax Purpose Full Value Estimate Value Exemption Exemption

PROPERTY TAXE Taxing Purpose	<u>ES</u>	Total Tax Levy	% Change From <u>Prior Year</u>	Taxable Assessed Value or Units	Rates per \$1000 or per Unit	Tax Amount
County Tax - 2017		54,596,538	2.2	191,200.00	12.854959	2,457.87
Town Tax - 2017		486,474	0.5	191,200.00	4.152014	793.87
Delevan Fire	TOTAL	10,000	0.0	191,200.00	.422232	80.73
If 65 or over and the	is is vour nrima	ry residence, you may be				

If 65 or over, and this is your primary residence, you may be eligible for a Sr. Citizen exemption. You must apply by 3/1. For more information, call your assessor at 716/492-0961

Property description(s): 25/26 06 04 Ff 1985.00

PENALTY SCHEDULE	Penalty/Interest	Amount	Total Due
Due By: 01/31/2017	0.00	3,332.47	3,332.47
02/28/2017	33.32	3,332.47	3,365.79
03/31/2017	66.65	3,332.47	3,399.12

TOTAL TAXES DUE

\$3,332.47

000716

\$3,332.47

044200 22.002-1-29.4

TOTAL TAXES DUE

Bill No.

Bank Code

Apply For Third Party Notification By: 12/15/2017

CHECK BOX [] AND RETURN ENTIRE BILL FOR RECEIPT

2017 TOWN & COUNTY TAXES RECEIVER'S STUB

Pay By: 01/31/2017 0.00 3.332.47 3,332,47 02/28/2017 33.32 3,332.47 3,365.79 03/31/2017 66.65 3,399.12 3.332.47

La Farge North America Land Department North Tower 8700 W Bryn Mawr Ave Ste 300 Chicago, IL 60631

Freedom

Yorkshire/pioneer

11652 Lime Lake-Elton Rd

Town of:

School:

Property Address:



* For Fiscal Year 01/01/2017 to 12/31/2017

* Warrant Date 01/01/2017

Bill No. Sequence No.

000717 732

Page No. 1 of 1

MAKE CHECKS PAYABLE TO:

Freedom Tax Collector 1188 Eagle Street POB 89 Sandusky, NY 14133

716-492-0961 ext 1

TO PAY IN PERSON

1188 Eagle St Mon 9:00AM-1PM Wed noon-3PM (Jan only) Thurs 12-3PM (Jan only) & 6-8

Fri 9:00AM-1PM Sat 9:00AM - Noon

Lachut Adam Lachut Ashley 892 Hughes Řd Arcade, NY 14065

SWIS S/B/L ADDRESS & LEGAL DESCRIPTION & CK DIGIT

6.003-5-8 044200 Address: 892 Hughes Rd Town of: Freedom

School: Yorkshire/pioneer

NYS Tax & Finance School District Code:

149,000

100.00

149,000

240 - Rural res Roll Sect. 1 Parcel Acreage: 10.63

Account No. 0232 **Bank Code** 032

Estimated State Aid:

CNTY 21,300,484

TOWN 92,000

PROPERTY TAXPAYER'S BILL OF RIGHTS

The Total Assessed Value of this property is:

For more information, call your assessor at 716/492-0961

The Uniform Percentage of Value used to establish assessments in your municipality was: The assessor estimates the Full Market Value of this property as of July 1, 2015 was:

If you feel your assessment is too high, you have the right to seek a reduction in the future. For further information, please talk to your assessor or go to www.cattco.org/real_property. Please note that the period for filing complaints on the above assessment has passed.

Value Tax Purpose Full Value Estimate Value Exemption Exemption Tax Purpose Full Value Estimate

PROPERTY TAXE <u>Taxing Purpose</u>	<u>S</u>	Total Tax Levy	% Change From <u>Prior Year</u>	Taxable Assessed Value or Units	Rates per \$1000 or per Unit	Tax Amount
County Tax - 2017		54,596,538	2.2	149,000.00	12.854959	1,915.39
Town Tax - 2017		486,474	0.5	149,000.00	4.152014	618.65
Arcade Fire	TOTAL	45,669	-13.8	149,000.00	.542396	80.82
If 65 or over, and this is your primary residence, you may be						
eligible for a Sr. Citizen exemption. You must apply by 3/1.						

Property description(s): 31 06 03

Penaity/Interest	<u>Amount</u>	<u> 1 otai Due</u>
0.00	2,614.86	2,614.86
26.15	2,614.86	2,641.01
52.30	2,614.86	2,667.16
	0.00 26.15	0.00 2,614.86 26.15 2,614.86

TOTAL TAXES DUE

\$2,614.86

Apply For Third Party Notification By: 12/15/2017

CHECK BOX [] AND RETURN ENTIRE BILL FOR RECEIPT

Bill No. 000717 2017 TOWN & COUNTY TAXES RECEIVER'S STUB 044200 6.003-5-8 Town of: Freedom Pay By: 01/31/2017 Bank Code 032 0.00 2,614.86 2,614.86 School: Yorkshire/pioneer 02/28/2017 26.15 2,614.86 2,641.01 Property Address: TOTAL TAXES DUE 892 Hughes Rd 03/31/2017 52.30 2,614.86 2,667.16 \$2,614.86

Lachut Adam Lachut Ashley 892 Hughes Rd Arcade, NY 14065



* For Fiscal Year 01/01/2017 to 12/31/2017

MAKE CHECKS PAYABLE TO:

Freedom Tax Collector

Sandusky, NY 14133

716-492-0961 ext 1

1188 Eagle Street POB 89

* Warrant Date 01/01/2017

Bill No. Sequence No. Page No.

000718

733 1 of 1

SWIS S/B/L ADDRESS & LEGAL DESCRIPTION & CK DIGIT

TO PAY IN PERSON

1188 Eagle St Mon 9:00AM-1PM Wed noon-3PM (Jan only) Thurs 12-3PM (Jan only) & 6-8

Fri 9:00AM-1PM

Sat 9:00AM - Noon

Lafarge North America Land Department North Tower

8700 W Bryn Mawr Ave Ste 300

Chicago, IL 630631

PROPERTY TAXPAYER'S BILL OF RIGHTS

13.004-1-18.1 044200

Address: Co Rd 73 Town of: Freedom

Yorkshire/pioneer School:

NYS Tax & Finance School District Code:

40,800

322 - Rural vac>10 Roll Sect. 1

16.94

Parcel Acreage:

Account No.

Bank Code

CNTY 21,300,484

TOWN 92,000

Estimated State Aid:

The Total Assessed Value of this property is: The Uniform Percentage of Value used to establish assessments in your municipality was:

100.00 The assessor estimates the Full Market Value of this property as of July 1, 2015 was: 40,800

If you feel your assessment is too high, you have the right to seek a reduction in the future. For further information, please talk to your assessor or go to www.cattco.org/real_property. Please note that the period for filing complaints

on the above assessment has passed. Value Tax Purnose

on the above assessin	iciit iias	passeu.					
Exemption	Value	Tax Purpose	Full Value Estimate	Exemption	<u>Value</u>	Tax Purpose	Full Value Estimate

PROPERTY TAXE	<u>S</u>		% Change From	Taxable Assessed Value or Units	Rates per \$1000	
Taxing Purpose		Total Tax Levy	Prior Year		or per Unit	Tax Amount
County Tax - 2017		54,596,538	2.2	40,800.00	12.854959	524.48
Town Tax - 2017		486,474	0.5	40,800.00	4.152014	169.40
Delevan Fire	TOTAL	10,000	0.0	40,800.00	.422232	17.23
If 65 or over, and this is your primary residence, you may be						
eligible for a Sr. Citizen exemption. You must apply by 3/1.						
For more information, call your assessor at 716/492-0961						

Property description(s): 27 06 04

PENALTY SCHEDULE	renaity/interest	Amount	10tal Due
Due By: 01/31/2017	0.00	711.11	711.11
02/28/2017	7.11	711.11	718.22
03/31/2017	14.22	711.11	725.33

TOTAL TAXES DUE

\$711.11

Apply For Third Party Notification By: 12/15/2017

CHECK BOX [] AND RETURN ENTIRE BILL FOR RECEIPT

Bill No. 2017 TOWN & COUNTY TAXES 000718 044200 13.004-1-18.1 RECEIVER'S STUB Town of: Freedom 711.11 Bank Code Pay By: 01/31/2017 0.00 711.11 School: Yorkshire/pioneer 02/28/2017 7.11 711.11 718.22 Property Address: Co Rd 73 TOTAL TAXES DUE 03/31/2017 14.22 725.33 711.11 \$711.11

Lafarge North America Land Department North Tower 8700 W Bryn Mawr Ave Ste 300 Chicago, IL 630631



* For Fiscal Year 01/01/2017 to 12/31/2017

* Warrant Date 01/01/2017

Bill No. Sequence No.

000719 734

Page No.

734 1 of 1

MAKE CHECKS PAYABLE TO:

Freedom Tax Collector 1188 Eagle Street POB 89 Sandusky, NY 14133

716-492-0961 ext 1

TO PAY IN PERSON

Sat 9:00AM - Noon

1188 Eagle St Mon 9:00AM-1PM Wed noon-3PM (Jan only) Thurs 12-3PM (Jan only) & 6-8 Fri 9:00AM-1PM

Lafarge North America Land Department North Tower

8700 W Bryn Mawr Ave Ste 300

Chicago, IL 60631

SWIS S/B/L ADDRESS & LEGAL DESCRIPTION & CK DIGIT

044200 13.004-1-18.3 Address: Co Rd 73 **Town of:** Freedom

School: Yorkshire/pioneer

NYS Tax & Finance School District Code:

720 - Mine/quarry Roll Sect. 1 Parcel Acreage: 30.00

71,600

Account No. 0856

Bank Code

Estimated State Aid: CNTY 21,300,484

TOWN 92,000

PROPERTY TAXPAYER'S BILL OF RIGHTS

The Total Assessed Value of this property is:

The **Uniform Percentage of Value** used to establish assessments in your municipality was: 100.00
The assessor estimates the **Full Market Value** of this property **as of July 1, 2015 was:** 71,600

If you feel your assessment is too high, you have the right to seek a reduction in the future. For further information, please talk to your assessor or go to www.cattco.org/real_property. Please note that the period for filing complaints

on the above assessment has passed.

For more information, call your assessor at 716/492-0961

<u>Exemption</u> <u>Value Tax Purpose</u> <u>Full Value Estimate</u> <u>Exemption</u> <u>Value Tax Purpose</u> <u>Full Value Estimate</u>

PROPERTY TAXE Taxing Purpose	<u>S</u>	Total Tax Levy	% Change From <u>Prior Year</u>	Taxable Assessed Value or Units	Rates per \$1000 or per Unit	Tax Amount
County Tax - 2017		54,596,538	2.2	71,600.00	12.854959	920.42
Town Tax - 2017		486,474	0.5	71,600.00	4.152014	297.28
Delevan Fire	TOTAL	10,000	0.0	71,600.00	.422232	30.23
If 65 or over, and this	s is your prima	ry residence, you may be				
eligible for a Sr. Citiz	zen exemption	You must apply by 3/1				

Property description(s): 27 06 04

Penalty/Interest	Amount	<u> 1 otal Due</u>
0.00	1,247.93	1,247.93
12.48	1,247.93	1,260.41
24.96	1,247.93	1,272.89
	12.48	0.00 1,247.93 12.48 1,247.93

TOTAL TAXES DUE

\$1,247.93

Apply For Third Party Notification By: 12/15/2017

Taxes paid by _____CA CH

CHECK BOX [] AND RETURN ENTIRE BILL FOR RECEIPT

Bill No. 2017 TOWN & COUNTY TAXES 000719 044200 13.004-1-18.3 RECEIVER'S STUB Town of: Freedom Pay By: 01/31/2017 **Bank Code** 0.00 1.247.93 1,247.93 School: Yorkshire/pioneer 02/28/2017 12.48 1,247.93 1,260.41 Property Address: Co Rd 73 TOTAL TAXES DUE 03/31/2017 24.96 1,247.93 1,272.89 \$1,247.93

Lafarge North America Land Department North Tower 8700 W Bryn Mawr Ave Ste 300 Chicago, IL 60631



* For Fiscal Year 01/01/2017 to 12/31/2017

* Warrant Date 01/01/2017

Bill No. Sequence No.

57.60

000720 735

Page No. 1 of 1

MAKE CHECKS PAYABLE TO:

Freedom Tax Collector 1188 Eagle Street POB 89 Sandusky, NY 14133

716-492-0961 ext 1

TO PAY IN PERSON

Sat 9:00AM - Noon

1188 Eagle St Mon 9:00AM-1PM Wed noon-3PM (Jan only) Thurs 12-3PM (Jan only) & 6-8 Fri 9:00AM-1PM

Lafarge North America

Land Department North Tower

8700 W Bryn Mawr Ave Ste 300

Chicago, IL 60631

SWIS S/B/L ADDRESS & LEGAL DESCRIPTION & CK DIGIT

22.002-1-4 044200

Address: Delevan-Elton Rd

Town of: Freedom

Yorkshire/pioneer School:

NYS Tax & Finance School District Code:

720 - Mine/quarry Roll Sect. 1

Parcel Acreage:

Account No.

Bank Code

CNTY 21,300,484 **Estimated State Aid:**

184,900

100.00

184,900

TOWN 92,000

PROPERTY TAXPAYER'S BILL OF RIGHTS

The Total Assessed Value of this property is:

For more information, call your assessor at 716/492-0961

The Uniform Percentage of Value used to establish assessments in your municipality was:

The assessor estimates the Full Market Value of this property as of July 1, 2015 was:

If you feel your assessment is too high, you have the right to seek a reduction in the future. For further information, please talk to your assessor or go to www.cattco.org/real_property. Please note that the period for filing complaints

on the above assessment has passed.

Value Tax Purpose Full Value Estimate Value Exemption Exemption Tax Purpose Full Value Estimate

PROPERTY TAX Taxing Purpose	<u>ES</u>	Total Tax Levy	% Change From <u>Prior Year</u>	Taxable Assessed Value or Units	Rates per \$1000 or per Unit	Tax Amount
County Tax - 2017		54,596,538	2.2	184,900.00	12.854959	2,376.88
Town Tax - 2017		486,474	0.5	184,900.00	4.152014	767.71
Delevan Fire	TOTAL	10,000	0.0	184,900.00	.422232	78.07
If 65 or over, and this is your primary residence, you may be						
eligible for a Sr. Citizen exemption. You must apply by 3/1.						

Property description(s): 26 06 04

PENALTY SCHEDULE	renaity/interest	Amount	Total Due
Due By: 01/31/2017	0.00	3,222.66	3,222.66
02/28/2017	32.23	3,222.66	3,254.89
03/31/2017	64.45	3,222.66	3,287.11

TOTAL TAXES DUE

64.45

\$3,222.66

000720

22.002-1-4

\$3,222.66

Apply For Third Party Notification By: 12/15/2017

3,287.11

CHECK BOX [] AND RETURN ENTIRE BILL FOR RECEIPT

Bill No. 2017 TOWN & COUNTY TAXES 044200 RECEIVER'S STUB Town of: Freedom Pay By: 01/31/2017 **Bank Code** 0.00 3,222,66 3,222,66 School: Yorkshire/pioneer 02/28/2017 32.23 3,222.66 3,254.89 Property Address: Delevan-Elton Rd TOTAL TAXES DUE

03/31/2017

Lafarge North America Land Department North Tower 8700 W Bryn Mawr Ave Ste 300 Chicago, IL 60631



3,222.66

* For Fiscal Year 01/01/2017 to 12/31/2017

* Warrant Date 01/01/2017

Bill No. Sequence No.

000721 736

Page No.

1 of 1

MAKE CHECKS PAYABLE TO:

Freedom Tax Collector 1188 Eagle Street POB 89 Sandusky, NY 14133

716-492-0961 ext 1

TO PAY IN PERSON

1188 Eagle St Mon 9:00AM-1PM Wed noon-3PM (Jan only) Thurs 12-3PM (Jan only) & 6-8 Fri 9:00AM-1PM

Sat 9:00AM - Noon

Lafarge North America Land Department North Tower

8700 W Bryn Mawr Ave Ste 300

Chicago, IL 60631

SWIS S/B/L ADDRESS & LEGAL DESCRIPTION & CK DIGIT

22.002-1-7 044200 Address: Co Rd 73 Town of: Freedom

Yorkshire/pioneer School:

NYS Tax & Finance School District Code:

720 - Mine/quarry Roll Sect. 1 Parcel Acreage: 46.25

91,400

100.00

91,400

Account No.

Bank Code

Estimated State Aid:

CNTY 21,300,484

TOWN 92,000

PROPERTY TAXPAYER'S BILL OF RIGHTS

The Total Assessed Value of this property is:

The Uniform Percentage of Value used to establish assessments in your municipality was: The assessor estimates the Full Market Value of this property as of July 1, 2015 was:

If you feel your assessment is too high, you have the right to seek a reduction in the future. For further information, please talk to your assessor or go to www.cattco.org/real_property. Please note that the period for filing complaints

on the above assessment has passed.

For more information, call your assessor at 716/492-0961

Value Tax Purpose Full Value Estimate Value Exemption Exemption Tax Purpose Full Value Estimate

PROPERTY TAXES Taxing Purpose	<u>S</u>	Total Tax Levy	% Change From Prior Year	Taxable Assessed Value or Units	Rates per \$1000 or per Unit	Tax Amount
Taxing Turpose		Total Tax Ecvy	THOI Tear		or per cint	1 ax / tinount
County Tax - 2017		54,596,538	2.2	91,400.00	12.854959	1,174.94
Town Tax - 2017		486,474	0.5	91,400.00	4.152014	379.49
Delevan Fire	TOTAL	10,000	0.0	91,400.00	.422232	38.59
If 65 or over, and this is your primary residence, you may be						
eligible for a Sr. Citizen exemption. You must apply by 3/1.						

Property description(s): 18/26 06 04

Penaity/Interest	<u>Amount</u>	<u> 1 otai Due</u>
0.00	1,593.02	1,593.02
15.93	1,593.02	1,608.95
31.86	1,593.02	1,624.88
	0.00 15.93	0.00 1,593.02 15.93 1,593.02

TOTAL TAXES DUE

\$1,593.02

Apply For Third Party Notification By: 12/15/2017

CHECK BOX [] AND RETURN ENTIRE BILL FOR RECEIPT

Bill No. 000721 2017 TOWN & COUNTY TAXES 044200 RECEIVER'S STUB 22.002-1-7 Town of: Freedom Pay By: 01/31/2017 **Bank Code** 0.00 1,593.02 1,593.02 School: Yorkshire/pioneer 02/28/2017 15.93 1,593.02 1,608.95 Property Address: TOTAL TAXES DUE Co Rd 73 03/31/2017 31.86 1,593.02 1,624.88 \$1,593.02



* For Fiscal Year 01/01/2017 to 12/31/2017

* Warrant Date 01/01/2017

Bill No. Sequence No.

000722

737

Page No. 1 of 1

MAKE CHECKS PAYABLE TO:

Freedom Tax Collector 1188 Eagle Street POB 89 Sandusky, NY 14133

716-492-0961 ext 1

TO PAY IN PERSON

1188 Eagle St Mon 9:00AM-1PM Wed noon-3PM (Jan only) Thurs 12-3PM (Jan only) & 6-8

Fri 9:00AM-1PM Sat 9:00AM - Noon

Lafarge North America Land Department North Tower

8700 W Bryn Mawr Ave Ste 300

Chicago, IL 60631

SWIS S/B/L ADDRESS & LEGAL DESCRIPTION & CK DIGIT

22.002-1-13.1 044200

Address: Lime Lake-Elton Rd

Town of: Freedom

Yorkshire/pioneer School:

NYS Tax & Finance School District Code:

312 - Vac w/imprv Roll Sect. 1

Parcel Acreage:

1.85

Account No.

Bank Code

CNTY 21,300,484 **Estimated State Aid:**

20,300

TOWN 92,000

PROPERTY TAXPAYER'S BILL OF RIGHTS The Total Assessed Value of this property is:

The Uniform Percentage of Value used to establish assessments in your municipality was: 100.00 The assessor estimates the Full Market Value of this property as of July 1, 2015 was: 20,300

If you feel your assessment is too high, you have the right to seek a reduction in the future. For further information, please talk to your assessor or go to www.cattco.org/real_property. Please note that the period for filing complaints

on the above assessment has passed.

For more information, call your assessor at 716/492-0961

Value Tax Purpose Full Value Estimate Value Exemption Exemption Tax Purpose Full Value Estimate

PROPERTY TAXE	<u>S</u>		% Change From	Taxable Assessed Value or Units	Rates per \$1000	
Taxing Purpose		Total Tax Levy	Prior Year		or per Unit	Tax Amount
County Tax - 2017		54,596,538	2.2	20,300.00	12.854959	260.96
Town Tax - 2017		486,474	0.5	20,300.00	4.152014	84.29
Delevan Fire	TOTAL	10,000	0.0	20,300.00	.422232	8.57
If 65 or over, and this is your primary residence, you may be						
eligible for a Sr. Citizen exemption. You must apply by 3/1.						

Property description(s): 18 06 04

PENALTY SCHEDULE	Penalty/Interest	<u>Amount</u>	Total Due	
Due By: 01/31/2017	0.00	353.82	353.82	
02/28/2017	3.54	353.82	357.36	
03/31/2017	7.08	353.82	360.90	

TOTAL TAXES DUE

\$353.82

Apply For Third Party Notification By: 12/15/2017

CHECK BOX [] AND RETURN ENTIRE BILL FOR RECEIPT

Bill No. 2017 TOWN & COUNTY TAXES 000722 044200 22.002-1-13.1 RECEIVER'S STUB Freedom Town of: Pay By: 01/31/2017 **Bank Code** 0.00 353.82 353.82 School: Yorkshire/pioneer 02/28/2017 3.54 353.82 357.36 Property Address: Lime Lake-Elton Rd TOTAL TAXES DUE 360.90 03/31/2017 7.08 353.82 \$353.82



* For Fiscal Year 01/01/2017 to 12/31/2017

* Warrant Date 01/01/2017

Bill No. Sequence No.

000723 738

Page No. 1 of 1

MAKE CHECKS PAYABLE TO:

Freedom Tax Collector 1188 Eagle Street POB 89 Sandusky, NY 14133

TO PAY IN PERSON

1188 Eagle St Mon 9:00AM-1PM Wed noon-3PM (Jan only) Thurs 12-3PM (Jan only) & 6-8

Fri 9:00AM-1PM Sat 9:00AM - Noon

716-492-0961 ext 1

Lafarge North America Land Department North Tower

8700 W Bryn Mawr Ave Ste 300

Chicago, IL 60631

SWIS S/B/L ADDRESS & LEGAL DESCRIPTION & CK DIGIT

22.002-1-29.1 044200

Address: Lime Lake-Elton Rd

Town of: Freedom

School: Yorkshire/pioneer

NYS Tax & Finance School District Code:

218,000

100.00

218,000

720 - Mine/quarry Roll Sect. 1

103.40

Parcel Acreage:

Account No.

Bank Code

Estimated State Aid:

CNTY 21,300,484

TOWN 92,000

PROPERTY TAXPAYER'S BILL OF RIGHTS

The Total Assessed Value of this property is:

The Uniform Percentage of Value used to establish assessments in your municipality was: The assessor estimates the Full Market Value of this property as of July 1, 2015 was:

If you feel your assessment is too high, you have the right to seek a reduction in the future. For further information, please talk to your assessor or go to www.cattco.org/real_property. Please note that the period for filing complaints

on the above assessment has passed.

For more information, call your assessor at 716/492-0961

Value Tax Purpose Full Value Estimate Value Exemption Exemption Tax Purpose Full Value Estimate

PROPERTY TAXE	<u>S</u>		% Change From	Taxable Assessed Value or Units	Rates per \$1000	
Taxing Purpose		Total Tax Levy	Prior Year		or per Unit	Tax Amount
County Tax - 2017		54,596,538	2.2	218,000.00	12.854959	2,802.38
Town Tax - 2017		486,474	0.5	218,000.00	4.152014	905.14
Delevan Fire	TOTAL	10,000	0.0	218,000.00	.422232	92.05
If 65 or over, and this is your primary residence, you may be						
eligible for a Sr. Citizen exemption. You must apply by 3/1.						

Property description(s): 26/27 06 04

PENALTY SCHEDULE	Penalty/Interest	Amount	Total Due	
Due By: 01/31/2017	0.00	3,799.57	3,799.57	
02/28/2017	38.00	3,799.57	3,837.57	
03/31/2017	75.99	3,799.57	3,875.56	

TOTAL TAXES DUE

\$3,799.57

000723

Apply For Third Party Notification By: 12/15/2017

CHECK BOX [] AND RETURN ENTIRE BILL FOR RECEIPT

2017 TOWN & COUNTY TAXES RECEIVER'S STUB Freedom Town of: Pay By: 01/31/2017 0.00 3,799.57 School: Yorkshire/pioneer Property Address: Lime Lake-Elton Rd

Bank Code 3,799,57 02/28/2017 38.00 3,799.57 3,837.57 03/31/2017 75.99 3,799.57 3,875.56

TOTAL TAXES DUE \$3,799.57

044200 22.002-1-29.1

Bill No.



* For Fiscal Year 01/01/2017 to 12/31/2017

* Warrant Date 01/01/2017

Bill No. Sequence No.

12.35

000724 739

Page No. 1 of 1

MAKE CHECKS PAYABLE TO:

Freedom Tax Collector 1188 Eagle Street POB 89 Sandusky, NY 14133

716-492-0961 ext 1

TO PAY IN PERSON

1188 Eagle St Mon 9:00AM-1PM Wed noon-3PM (Jan only) Thurs 12-3PM (Jan only) & 6-8

Fri 9:00AM-1PM Sat 9:00AM - Noon

Lafarge North America

Land Department North Tower

8700 W Bryn Mawr Ave Ste 300

Chicago, IL 60631

SWIS S/B/L ADDRESS & LEGAL DESCRIPTION & CK DIGIT

044200 22.002-1-31.1

Address: Delevan-Elton Rd

Town of: Freedom

School: Yorkshire/pioneer

NYS Tax & Finance School District Code:

46,800

720 - Mine/quarry Roll Sect. 1

Parcel Acreage:

Account No. 0457

Bank Code

Estimated State Aid:

CNTY 21,300,484

TOWN 92,000

PROPERTY TAXPAYER'S BILL OF RIGHTS

The Total Assessed Value of this property is:

The **Uniform Percentage of Value** used to establish assessments in your municipality was: 100.00

The assessor estimates the **Full Market Value** of this property **as of July 1, 2015 was:** 46,800

If you feel your assessment is too high, you have the right to seek a reduction in the future. For further information, please talk to your assessor or go to www.cattco.org/real_property. Please note that the period for filing complaints

on the above assessment has passed.

For more information, call your assessor at 716/492-0961

<u>Exemption</u> <u>Value Tax Purpose</u> <u>Full Value Estimate</u> <u>Exemption</u> <u>Value Tax Purpose</u> <u>Full Value Estimate</u>

PROPERTY TAXES <u>Taxing Purpose</u>	_	Total Tax Levy	% Change From <u>Prior Year</u>	Taxable Assessed Value or Units	Rates per \$1000 or per Unit	Tax Amount
County Tax - 2017		54,596,538	2.2	46,800.00	12.854959	601.61
Town Tax - 2017		486,474	0.5	46,800.00	4.152014	194.31
Delevan Fire	TOTAL	10,000	0.0	46,800.00	.422232	19.76
If 65 or over, and this is your primary residence, you may be						
eligible for a Sr. Citizen exemption. You must apply by 3/1.						

Property description(s): 26 06 04

PENALTY SCHEDULE	Penalty/Interest	Amount	Total Due	
Due By: 01/31/2017	0.00	815.68	815.68	
02/28/2017	8.16	815.68	823.84	
03/31/2017	16.31	815.68	831.99	

TOTAL TAXES DUE

\$815.68

Apply For Third Party Notification By: 12/15/2017

Taxes paid by _____CA CH

CHECK BOX [] AND RETURN ENTIRE BILL FOR RECEIPT

Bill No. 2017 TOWN & COUNTY TAXES 000724 044200 22.002-1-31.1 RECEIVER'S STUB Town of: Freedom Pay By: 01/31/2017 **Bank Code** 0.00 815.68 815.68 School: Yorkshire/pioneer 02/28/2017 8.16 815.68 823.84 Property Address: Delevan-Elton Rd TOTAL TAXES DUE 831.99 03/31/2017 16.31 815.68 \$815.68



* For Fiscal Year 01/01/2017 to 12/31/2017

* Warrant Date 01/01/2017

Bill No. Sequence No. Page No.

28.00

000725 740

1 of 1

MAKE CHECKS PAYABLE TO:

Freedom Tax Collector 1188 Eagle Street POB 89 Sandusky, NY 14133

TO PAY IN PERSON

1188 Eagle St Mon 9:00AM-1PM Wed noon-3PM (Jan only) Thurs 12-3PM (Jan only) & 6-8

Fri 9:00AM-1PM

716-492-0961 ext 1

Sat 9:00AM - Noon

Lafarge North America Inc Land Deparatment North Tower

8700 W Bryn Mawr Ave Ste 300

Chicago, IL 60631

SWIS S/B/L ADDRESS & LEGAL DESCRIPTION & CK DIGIT

22.002-1-3.1 044200

Address: Delevan-Elton Rd

Town of: Freedom

Yorkshire/pioneer School:

NYS Tax & Finance School District Code:

68,800

100.00

68,800

720 - Mine/quarry Roll Sect. 1

Parcel Acreage:

Account No.

Bank Code

Estimated State Aid:

CNTY 21,300,484

TOWN 92,000

PROPERTY TAXPAYER'S BILL OF RIGHTS

The Total Assessed Value of this property is:

The Uniform Percentage of Value used to establish assessments in your municipality was: The assessor estimates the Full Market Value of this property as of July 1, 2015 was:

If you feel your assessment is too high, you have the right to seek a reduction in the future. For further information, please talk to your assessor or go to www.cattco.org/real_property. Please note that the period for filing complaints

on the above assessment has passed.

For more information, call your assessor at 716/492-0961

Value Tax Purpose Full Value Estimate Value Exemption Exemption Tax Purpose Full Value Estimate

PROPERTY TAXI	<u>ES</u>	Total Tax Levy	% Change From <u>Prior Year</u>	Taxable Assessed Value or Units	Rates per \$1000 or per Unit	Tax Amount
County Tax - 2017		54,596,538	2.2	68,800.00	12.854959	884.42
Town Tax - 2017		486,474	0.5	68,800.00	4.152014	285.66
Delevan Fire	TOTAL	10,000	0.0	68,800.00	.422232	29.05
If 65 or over, and this is your primary residence, you may be						
eligible for a Sr. Cit	izen exemption.	You must apply by 3/1.				

Property description(s): 26 06 04

PENALTY SCHEDULE	Penalty/Interest	Amount	Total Due	
Due By: 01/31/2017	0.00	1,199.13	1,199.13	
02/28/2017	11.99	1,199.13	1,211.12	
03/31/2017	23.98	1.199.13	1.223.11	

TOTAL TAXES DUE

\$1,199.13

\$1,199.13

Apply For Third Party Notification By: 12/15/2017

CHECK BOX [] AND RETURN ENTIRE BILL FOR RECEIPT

Bill No. 2017 TOWN & COUNTY TAXES 000725 044200 22.002-1-3.1 RECEIVER'S STUB Town of: Freedom Pay By: 01/31/2017 **Bank Code** 0.00 1.199.13 1.199.13 School: Yorkshire/pioneer 02/28/2017 11.99 1,199.13 1,211.12 Property Address: Delevan-Elton Rd TOTAL TAXES DUE 1,199.13 03/31/2017 23.98 1,223.11



* For Fiscal Year 01/01/2017 to 12/31/2017

* Warrant Date 01/01/2017

Bill No. Sequence No.

000726 741

Page No. 1 of 1

MAKE CHECKS PAYABLE TO:

Freedom Tax Collector 1188 Eagle Street POB 89 Sandusky, NY 14133

716-492-0961 ext 1

TO PAY IN PERSON

1188 Eagle St Mon 9:00AM-1PM Wed noon-3PM (Jan only) Thurs 12-3PM (Jan only) & 6-8

Fri 9:00AM-1PM Sat 9:00AM - Noon

Laird Donald Laird Mary

2014 Cheeseman Hill Rd Delevan, NY 14042

SWIS S/B/L ADDRESS & LEGAL DESCRIPTION & CK DIGIT

22.002-2-8.6 044200

Address: 2014 Cheeseman Hill Rd

Town of: Freedom

School: Yorkshire/pioneer

NYS Tax & Finance School District Code:

240 - Rural res Roll Sect. 1

35.00

Parcel Acreage:

Account No.

Bank Code

CNTY 21,300,484 **Estimated State Aid:**

325.500

100.00

325.500

TOWN 92,000

PROPERTY TAXPAYER'S BILL OF RIGHTS

The Total Assessed Value of this property is:

The Uniform Percentage of Value used to establish assessments in your municipality was: The assessor estimates the Full Market Value of this property as of July 1, 2015 was:

If you feel your assessment is too high, you have the right to seek a reduction in the future. For further information, please talk to your assessor or go to www.cattco.org/real_property. Please note that the period for filing complaints on the above assessment has passed.

For more information, call your assessor at 716/492-0961

Value Tax Purpose Full Value Estimate Value Exemption Exemption Tax Purpose Full Value Estimate

PROPERTY TAXE	E <u>S</u>		% Change From	Taxable Assessed Value or Units	Rates per \$1000	
Taxing Purpose		Total Tax Levy	Prior Year	Tunusci i zisesseu Vuitue or einius	or per Unit	Tax Amount
County Tax - 2017		54,596,538	2.2	325,500.00	12.854959	4,184.29
Town Tax - 2017		486,474	0.5	325,500.00	4.152014	1,351.48
Delevan Fire	TOTAL	10,000	0.0	325,500.00	.422232	137.44
If 65 or over, and this is your primary residence, you may be						
eligible for a Sr. Citizen exemption. You must apply by 3/1.						

Property description(s): 10 6 4

PENALTY SCHEDULE	Penalty/Interest	Amount	Total Due	
Due By: 01/31/2017	0.00	5,673.21	5,673.21	
02/28/2017	56.73	5,673.21	5,729.94	
03/31/2017	113.46	5,673.21	5,786.67	

TOTAL TAXES DUE

\$5,673.21

Apply For Third Party Notification By: 12/15/2017

CHECK BOX [] AND RETURN ENTIRE BILL FOR RECEIPT

2017 TOWN & COUNTY TAXES RECEIVER'S STUB

Pay By: 01/31/2017 0.00 5.673.21 5.673.21 02/28/2017 56.73 5,673.21 03/31/2017 5,673.21 113.46

5,729.94 5,786.67

Bill No. 000726 044200 22.002-2-8.6

Bank Code

TOTAL TAXES DUE

\$5,673.21

Laird Donald Laird Mary 2014 Cheeseman Hill Rd Delevan, NY 14042

Town of:

School:

Property Address:

Freedom

Yorkshire/pioneer

2014 Cheeseman Hill Rd



* For Fiscal Year 01/01/2017 to 12/31/2017

* Warrant Date 01/01/2017

Bill No. Sequence No. Page No.

000727 742

1 of 1

MAKE CHECKS PAYABLE TO:

Freedom Tax Collector 1188 Eagle Street POB 89 Sandusky, NY 14133

716-492-0961 ext 1

TO PAY IN PERSON

1188 Eagle St Mon 9:00AM-1PM Wed noon-3PM (Jan only) Thurs 12-3PM (Jan only) & 6-8

Fri 9:00AM-1PM Sat 9:00AM - Noon

Lambert Brian PO Box 921 Arcade, NY 14009

SWIS S/B/L ADDRESS & LEGAL DESCRIPTION & CK DIGIT

5.004-1-15.2 044200 Address: 11983 Rte 98 Town of: Freedom

Yorkshire/pioneer School:

NYS Tax & Finance School District Code:

83,000

100.00

83,000

210 - 1 Family Res Roll Sect. 1 Parcel Acreage: 1.80

Account No.

Bank Code

Estimated State Aid:

CNTY 21,300,484

TOWN 92,000

PROPERTY TAXPAYER'S BILL OF RIGHTS

The Total Assessed Value of this property is:

The Uniform Percentage of Value used to establish assessments in your municipality was: The assessor estimates the Full Market Value of this property as of July 1, 2015 was:

If you feel your assessment is too high, you have the right to seek a reduction in the future. For further information, please talk to your assessor or go to www.cattco.org/real_property. Please note that the period for filing complaints on the above assessment has passed.

Value Tax Purpose Full Value Estimate Value Exemption Exemption Tax Purpose Full Value Estimate

PROPERTY TAXE	<u> </u>		% Change From	Taxable Assessed Value or Units	Rates per \$1000	
Taxing Purpose		Total Tax Levy	Prior Year		or per Unit	Tax Amount
County Tax - 2017		54,596,538	2.2	83,000.00	12.854959	1,066.96
Town Tax - 2017		486,474	0.5	83,000.00	4.152014	344.62
Arcade Fire	TOTAL	45,669	-13.8	83,000.00	.542396	45.02
If 65 or over, and this is your primary residence, you may be						
eligible for a Sr. Citizen exemption. You must apply by 3/1.						
For more information, call your assessor at 716/492-0961						

Property description(s): 16 06 04

PENALTY S	CHEDULE	Penaity/Interest	<u>Amount</u>	Total Due
Due By: 01/3	31/2017	0.00	1,456.60	1,456.60
02/2	28/2017	14.57	1,456.60	1,471.17
03/3	31/2017	29.13	1,456.60	1,485.73

TOTAL TAXES DUE

\$1,456.60

Apply For Third Party Notification By: 12/15/2017

CHECK BOX [] AND RETURN ENTIRE BILL FOR RECEIPT

Bill No. 2017 TOWN & COUNTY TAXES 000727 044200 5.004-1-15.2 RECEIVER'S STUB Freedom Town of: Pay By: 01/31/2017 **Bank Code** 0.00 1,456.60 1.456.60 School: Yorkshire/pioneer 02/28/2017 14.57 1,456.60 1,471.17 Property Address: 11983 Rte 98 TOTAL TAXES DUE 03/31/2017 29.13 1,456.60 1,485.73 \$1,456.60

Lambert Brian PO Box 921 Arcade, NY 14009



* For Fiscal Year 01/01/2017 to 12/31/2017

* Warrant Date 01/01/2017

Bill No. Sequence No.

000728

Roll Sect. 1

Page No.

743 1 of 1

MAKE CHECKS PAYABLE TO:

Freedom Tax Collector

Sandusky, NY 14133

716-492-0961 ext 1

1188 Eagle Street POB 89

Fri 9:00AM-1PM

Sat 9:00AM - Noon

TO PAY IN PERSON 1188 Eagle St Mon 9:00AM-1PM

Wed noon-3PM (Jan only)

Thurs 12-3PM (Jan only) & 6-8

SWIS S/B/L ADDRESS & LEGAL DESCRIPTION & CK DIGIT

6.003-4-21 044200 Address: Sunset Ln Town of: Freedom

Yorkshire/pioneer School:

314 - Rural vac<10

NYS Tax & Finance School District Code:

7,500

7,500

100.00

Parcel Acreage: 1.87

Account No.

Bank Code

CNTY 21,300,484 **Estimated State Aid:**

TOWN 92,000

PROPERTY TAXPAYER'S BILL OF RIGHTS

Lamp Michael

Lamp Michelle 27 Johnson Street

Tonawanda, NY 14150

The Total Assessed Value of this property is:

The Uniform Percentage of Value used to establish assessments in your municipality was: The assessor estimates the Full Market Value of this property as of July 1, 2015 was:

If you feel your assessment is too high, you have the right to seek a reduction in the future. For further information, please talk to your assessor or go to www.cattco.org/real_property. Please note that the period for filing complaints on the above assessment has passed.

Value Tax Purpose Full Value Estimate Value Exemption Exemption Tax Purpose Full Value Estimate

PROPERTY TAXI	<u>ES</u>	Total Tax Levy	% Change From <u>Prior Year</u>	Taxable Assessed Value or Units	Rates per \$1000 or per Unit	Tax Amount
County Tax - 2017		54,596,538	2.2	7,500.00	12.854959	96.41
Town Tax - 2017		486,474	0.5	7,500.00	4.152014	31.14
Arcade Fire	TOTAL	45,669	-13.8	7,500.00	.542396	4.07
If 65 or over, and this is your primary residence, you may be						
eligible for a Sr. Citizen exemption. You must apply by 3/1.						

Property description(s): 32 06 03 Roger Abell Sub Div

For more information, call your assessor at 716/492-0961

PENALTY SCHEDULE	Penalty/Interest	<u>Amount</u>	Total Due
Due By: 01/31/2017	0.00	131.62	131.62
02/28/2017	1.32	131.62	132.94
03/31/2017	2.63	131.62	134.25

TOTAL TAXES DUE

\$131.62

Apply For Third Party Notification By: 12/15/2017

CHECK BOX [] AND RETURN ENTIRE BILL FOR RECEIPT

Bill No. 2017 TOWN & COUNTY TAXES 000728 044200 RECEIVER'S STUB 6.003-4-21 Town of: Freedom Pay By: 01/31/2017 **Bank Code** 0.00 131.62 131.62 School: Yorkshire/pioneer 02/28/2017 1.32 131.62 132.94 Property Address: TOTAL TAXES DUE Sunset Ln 131.62 134.25 03/31/2017 2.63 \$131.62

Lamp Michael Lamp Michelle 27 Johnson Street Tonawanda, NY 14150



* For Fiscal Year 01/01/2017 to 12/31/2017

* Warrant Date 01/01/2017

Bill No. Sequence No.

000729 744

Page No.

1 of 1

MAKE CHECKS PAYABLE TO:

Freedom Tax Collector 1188 Eagle Street POB 89 Sandusky, NY 14133

716-492-0961 ext 1

TO PAY IN PERSON

Sat 9:00AM - Noon

1188 Eagle St Mon 9:00AM-1PM Wed noon-3PM (Jan only) Thurs 12-3PM (Jan only) & 6-8 Fri 9:00AM-1PM

Lamp Michael Lamp Michelle 27 Johnson Street Tonawanda, NY 14150

SWIS S/B/L ADDRESS & LEGAL DESCRIPTION & CK DIGIT

6.003-4-23 044200 Address: 1035 Sunset Ln Town of: Freedom

Yorkshire/pioneer School:

NYS Tax & Finance School District Code:

314 - Rural vac<10 Roll Sect. 1

2.09

Parcel Acreage: Account No.

Bank Code

CNTY 21,300,484 **Estimated State Aid:** 7,900

100.00

7,900

TOWN 92,000

Full Value Estimate

PROPERTY TAXPAYER'S BILL OF RIGHTS

The Total Assessed Value of this property is:

The Uniform Percentage of Value used to establish assessments in your municipality was: The assessor estimates the Full Market Value of this property as of July 1, 2015 was:

If you feel your assessment is too high, you have the right to seek a reduction in the future. For further information, please talk to your assessor or go to www.cattco.org/real_property. Please note that the period for filing complaints on the above assessment has passed.

Value Tax Purpose Full Value Estimate Value Exemption Exemption Tax Purpose

PROPERTY TAXES <u>Taxing Purpose</u>		Total Tax Levy	% Change From <u>Prior Year</u>	Taxable Assessed Value or Units	Rates per \$1000 or per Unit	Tax Amount
County Tax - 2017		54,596,538	2.2	7,900.00	12.854959	101.55
Town Tax - 2017		486,474	0.5	7,900.00	4.152014	32.80
Arcade Fire	TOTAL	45,669	-13.8	7,900.00	.542396	4.28
If 65 or over, and this is your primary residence, you may be						
eligible for a Sr. Citizen exemption. You must apply by 3/1.						

Property description(s): 32 06 03 Roger Abell Sd Lot 15

For more information, call your assessor at 716/492-0961

Penalty/Interest	Amount	<u> 1 otal Due</u>
0.00	138.63	138.63
1.39	138.63	140.02
2.77	138.63	141.40
	0.00 1.39	0.00 138.63 1.39 138.63

TOTAL TAXES DUE

\$138.63

Apply For Third Party Notification By: 12/15/2017

CHECK BOX [] AND RETURN ENTIRE BILL FOR RECEIPT

Bill No. 2017 TOWN & COUNTY TAXES 000729 044200 RECEIVER'S STUB 6.003-4-23 Town of: Freedom Pay By: 01/31/2017 **Bank Code** 0.00 138.63 138.63 School: Yorkshire/pioneer 02/28/2017 1.39 138.63 140.02 Property Address: 1035 Sunset Ln TOTAL TAXES DUE 03/31/2017 2.77 138.63 141.40 \$138.63

Lamp Michael Lamp Michelle 27 Johnson Street Tonawanda, NY 14150



* For Fiscal Year 01/01/2017 to 12/31/2017

* Warrant Date 01/01/2017

Bill No. Sequence No.

000730 745

Roll Sect. 1

Page No.

1 of 1

MAKE CHECKS PAYABLE TO:

Freedom Tax Collector 1188 Eagle Street POB 89 Sandusky, NY 14133

716-492-0961 ext 1

TO PAY IN PERSON

Sat 9:00AM - Noon

1188 Eagle St Mon 9:00AM-1PM Wed noon-3PM (Jan only) Thurs 12-3PM (Jan only) & 6-8 Fri 9:00AM-1PM

Lamp Michael J. Lamp Michelle 27 Johnson St

Tonawanda, NY 14150

SWIS S/B/L ADDRESS & LEGAL DESCRIPTION & CK DIGIT

6.003-4-39 044200

Address: 11836 Sunset Ln

Town of: Freedom

School: Yorkshire/pioneer

NYS Tax & Finance School District Code:

312 - Vac w/imprv 6.14

38,300

100.00

38,300

Parcel Acreage:

Account No.

Bank Code

Estimated State Aid:

CNTY 21,300,484

TOWN 92,000

PROPERTY TAXPAYER'S BILL OF RIGHTS

The Total Assessed Value of this property is:

The Uniform Percentage of Value used to establish assessments in your municipality was:

The assessor estimates the Full Market Value of this property as of July 1, 2015 was:

If you feel your assessment is too high, you have the right to seek a reduction in the future. For further information, please talk to your assessor or go to www.cattco.org/real_property. Please note that the period for filing complaints on the above assessment has passed.

For more information, call your assessor at 716/492-0961

Value Tax Purpose Full Value Estimate Value Exemption Exemption Tax Purpose Full Value Estimate

PROPERTY TAX Taxing Purpose	ŒS	Total Tax Levy	% Change From <u>Prior Year</u>	Taxable Assessed Value or Units	Rates per \$1000 or per Unit	Tax Amount
County Tax - 2017		54,596,538	2.2	38,300.00	12.854959	492.34
Town Tax - 2017		486,474	0.5	38,300.00	4.152014	159.02
Arcade Fire	TOTAL	45,669	-13.8	38,300.00	.542396	20.77
If 65 or over, and this is your primary residence, you may be						
eligible for a Sr. Ci	tizen exemption	. You must apply by 3/1.				

Property description(s): 32 06 03 Roger Abell Sub Div

PENALTY SCHEDULE	Penalty/Interest	<u>Amount</u>	Total Due	
Due By: 01/31/2017	0.00	672.13	672.13	
02/28/2017	6.72	672.13	678.85	
03/31/2017	13.44	672.13	685.57	

TOTAL TAXES DUE

\$672.13

Apply For Third Party Notification By: 12/15/2017

CHECK BOX [] AND RETURN ENTIRE BILL FOR RECEIPT

Bill No. 000730 2017 TOWN & COUNTY TAXES 044200 RECEIVER'S STUB 6.003-4-39 Town of: Freedom Pay By: 01/31/2017 **Bank Code** 0.00 672.13 672.13 School: Yorkshire/pioneer 02/28/2017 6.72 672.13 678.85 Property Address: TOTAL TAXES DUE 11836 Sunset Ln 03/31/2017 672.13 685.57 13.44 \$672.13

Lamp Michael J. Lamp Michelle 27 Johnson St Tonawanda, NY 14150



* For Fiscal Year 01/01/2017 to 12/31/2017

* Warrant Date 01/01/2017

Bill No. Sequence No. Page No.

000731 746

1 of 1

SWIS S/B/L ADDRESS & LEGAL DESCRIPTION & CK DIGIT

MAKE CHECKS PAYABLE TO:

Freedom Tax Collector 1188 Eagle Street POB 89 Sandusky, NY 14133

1188 Eagle St Mon 9:00AM-1PM Wed noon-3PM (Jan only) Thurs 12-3PM (Jan only) & 6-8 Fri 9:00AM-1PM

716-492-0961 ext 1

Landahl James W Landahl Jana A 10617 Marble Springs Rd Delevan, NY 14042

TO PAY IN PERSON

13.004-1-16 044200

Address: 10617 Marble Springs Rd

Town of: Freedom

School: Yorkshire/pioneer

NYS Tax & Finance School District Code:

81.000

100.00

81.000

210 - 1 Family Res Roll Sect. 1 2.95

Parcel Acreage:

Account No.

Bank Code

Estimated State Aid:

CNTY 21,300,484

TOWN 92,000

PROPERTY TAXPAYER'S BILL OF RIGHTS

For more information, call your assessor at 716/492-0961

The Total Assessed Value of this property is: The Uniform Percentage of Value used to establish assessments in your municipality was: The assessor estimates the Full Market Value of this property as of July 1, 2015 was:

Sat 9:00AM - Noon

If you feel your assessment is too high, you have the right to seek a reduction in the future. For further information, please talk to your assessor or go to www.cattco.org/real_property. Please note that the period for filing complaints on the above assessment has passed.

Value Tax Purpose Full Value Estimate Value Exemption Exemption Tax Purpose Full Value Estimate

PROPERTY TAXI	E <u>S</u>		% Change From	Taxable Assessed Value or Units	Rates per \$1000	
Taxing Purpose		Total Tax Levy	Prior Year		or per Unit	Tax Amount
County Tax - 2017		54,596,538	2.2	81,000.00	12.854959	1,041.25
Town Tax - 2017		486,474	0.5	81,000.00	4.152014	336.31
Delevan Fire	TOTAL	10,000	0.0	81,000.00	.422232	34.20
If 65 or over, and this is your primary residence, you may be						
eligible for a Sr. Cit	izen exemption	You must apply by 3/1.				

Property description(s): 19/27 06 04

PENALTY SCHEDULE	Penaity/Interest	<u>Amount</u>	Total Due
Due By: 01/31/2017	0.00	1,411.76	1,411.76
02/28/2017	14.12	1,411.76	1,425.88
03/31/2017	28.24	1,411.76	1,440.00

TOTAL TAXES DUE

\$1,411.76

Apply For Third Party Notification By: 12/15/2017

CHECK BOX [] AND RETURN ENTIRE BILL FOR RECEIPT

Bill No. 000731 2017 TOWN & COUNTY TAXES 044200 RECEIVER'S STUB 13.004-1-16 Freedom Town of: Pay By: 01/31/2017 **Bank Code** 0.00 1.411.76 1,411.76 School: Yorkshire/pioneer 02/28/2017 14.12 1,411.76 1,425.88 Property Address: 10617 Marble Springs Rd TOTAL TAXES DUE 03/31/2017 28.24 1,411.76 1,440.00 \$1,411.76

Landahl James W Landahl Jana A 10617 Marble Springs Rd Delevan, NY 14042



* For Fiscal Year 01/01/2017 to 12/31/2017

* Warrant Date 01/01/2017

Bill No. Sequence No.

4.90

000732 747

Page No. 1 of 1

MAKE CHECKS PAYABLE TO:

Freedom Tax Collector

1188 Eagle Street POB 89 Sandusky, NY 14133

716-492-0961 ext 1

TO PAY IN PERSON

1188 Eagle St Mon 9:00AM-1PM Wed noon-3PM (Jan only) Thurs 12-3PM (Jan only) & 6-8

Fri 9:00AM-1PM Sat 9:00AM - Noon

Landis Scott A Fitzpatrick Tania 11680 Bixby Hill Rd Arcade, NY 14009

PROPERTY TAXPAYER'S BILL OF RIGHTS

SWIS S/B/L ADDRESS & LEGAL DESCRIPTION & CK DIGIT

5.004-1-11.3 044200

Address: 11680 Bixby Hill Rd

Town of: Freedom

School: Yorkshire/pioneer

NYS Tax & Finance School District Code:

104.500

210 - 1 Family Res Roll Sect. 1

Parcel Acreage: Account No.

Bank Code

Estimated State Aid:

CNTY 21,300,484 TOWN 92,000

The Total Assessed Value of this property is: The Uniform Percentage of Value used to establish assessments in your municipality was:

100.00 The assessor estimates the Full Market Value of this property as of July 1, 2015 was: 104,500

If you feel your assessment is too high, you have the right to seek a reduction in the future. For further information, please talk to your assessor or go to www.cattco.org/real_property. Please note that the period for filing complaints on the above assessment has passed.

Value Tax Purpose Full Value Estimate Value Exemption Exemption Tax Purpose Full Value Estimate

PROPERTY TAXE	E <u>S</u>		% Change From	Taxable Assessed Value or Units	Rates per \$1000	
Taxing Purpose		Total Tax Levy	Prior Year	Tunusci i zisesseu Vuitue or einius	or per Unit	Tax Amount
County Tax - 2017		54,596,538	2.2	104,500.00	12.854959	1,343.34
Town Tax - 2017		486,474	0.5	104,500.00	4.152014	433.89
Arcade Fire	TOTAL	45,669	-13.8	104,500.00	.542396	56.68
If 65 or over, and this is your primary residence, you may be						
eligible for a Sr. Citizen exemption. You must apply by 3/1.						
For more information, call your assessor at 716/492-0961						

Property description(s): 23 06 04

PENALTY SCHEDULE	renaity/interest	Amount	1 otai Due
Due By: 01/31/2017	0.00	1,833.91	1,833.91
02/28/2017	18.34	1,833.91	1,852.25
03/31/2017	36.68	1,833.91	1,870.59

TOTAL TAXES DUE

\$1,833.91

Apply For Third Party Notification By: 12/15/2017

CHECK BOX [] AND RETURN ENTIRE BILL FOR RECEIPT

Bill No. 000732 2017 TOWN & COUNTY TAXES 044200 5.004-1-11.3 RECEIVER'S STUB Town of: Freedom Pay By: 01/31/2017 **Bank Code** 0.00 1.833.91 1.833.91 School: Yorkshire/pioneer 02/28/2017 18.34 1,833.91 1,852.25 Property Address: 11680 Bixby Hill Rd TOTAL TAXES DUE 03/31/2017 1,833.91 1,870.59 36.68 \$1,833.91

Landis Scott A Fitzpatrick Tania 11680 Bixby Hill Rd Arcade, NY 14009



* For Fiscal Year 01/01/2017 to 12/31/2017

* Warrant Date 01/01/2017

Bill No. Sequence No.

000733 748

Page No. 1 of 1

MAKE CHECKS PAYABLE TO:

Freedom Tax Collector 1188 Eagle Street POB 89 Sandusky, NY 14133

716-492-0961 ext 1

TO PAY IN PERSON

Sat 9:00AM - Noon

1188 Eagle St Mon 9:00AM-1PM Wed noon-3PM (Jan only) Thurs 12-3PM (Jan only) & 6-8 Fri 9:00AM-1PM

Langer James J Langer Candy H PO Box 176 Delevan, NY 14042

SWIS S/B/L ADDRESS & LEGAL DESCRIPTION & CK DIGIT

13.002-1-24.15 044200

Address: 11221 Marble Springs Rd

Town of: Freedom

School: Yorkshire/pioneer

NYS Tax & Finance School District Code:

74,500

100.00

74,500

210 - 1 Family Res Roll Sect. 1 4.80

Parcel Acreage: Account No. 1106 **Bank Code** 032

Estimated State Aid:

CNTY 21,300,484

TOWN 92,000

PROPERTY TAXPAYER'S BILL OF RIGHTS

The Total Assessed Value of this property is:

The Uniform Percentage of Value used to establish assessments in your municipality was: The assessor estimates the Full Market Value of this property as of July 1, 2015 was:

If you feel your assessment is too high, you have the right to seek a reduction in the future. For further information, please talk to your assessor or go to www.cattco.org/real_property. Please note that the period for filing complaints on the above assessment has passed.

For more information, call your assessor at 716/492-0961

Value Tax Purpose Full Value Estimate Value Exemption Exemption Tax Purpose Full Value Estimate

PROPERTY TAXE	<u>S</u>		% Change From	Taxable Assessed Value or Units	Rates per \$1000	
Taxing Purpose		Total Tax Levy	Prior Year	Tunusci i zisesseu Vuitue or einius	or per Unit	Tax Amount
County Tax - 2017		54,596,538	2.2	74,500.00	12.854959	957.69
Town Tax - 2017		486,474	0.5	74,500.00	4.152014	309.33
Delevan Fire	TOTAL	10,000	0.0	74,500.00	.422232	31.46
If 65 or over, and this is your primary residence, you may be						
eligible for a Sr. Citiz	zen exemption.	You must apply by 3/1.				

Property description(s): 29 06 04

Penalty/Interest	Amount	Total Due
0.00	1,298.48	1,298.48
12.98	1,298.48	1,311.46
25.97	1,298.48	1,324.45
	0.00 12.98	0.00 1,298.48 12.98 1,298.48

TOTAL TAXES DUE

\$1,298.48

Apply For Third Party Notification By: 12/15/2017

11221 Marble Springs Rd

CHECK BOX [] AND RETURN ENTIRE BILL FOR RECEIPT

2017 TOWN & COUNTY TAXES RECEIVER'S STUB Freedom Town of: School: Yorkshire/pioneer

Pay By: 01/31/2017 0.00 1.298.48 1,298,48 02/28/2017 12.98 1,298.48 1,311.46 03/31/2017 25.97 1,298.48 1,324.45

Bank Code 032 TOTAL TAXES DUE

044200 13.002-1-24.15

Bill No.

\$1,298.48

000733

Langer James J Langer Candy H PO Box 176 Delevan, NY 14042

Property Address:



* For Fiscal Year 01/01/2017 to 12/31/2017

* Warrant Date 01/01/2017

Bill No. Sequence No.

000734 749

Page No. 1 of 1

MAKE CHECKS PAYABLE TO:

Freedom Tax Collector 1188 Eagle Street POB 89 Sandusky, NY 14133

716-492-0961 ext 1

TO PAY IN PERSON

1188 Eagle St Mon 9:00AM-1PM Wed noon-3PM (Jan only) Thurs 12-3PM (Jan only) & 6-8

Fri 9:00AM-1PM Sat 9:00AM - Noon

Langley Thomas L Jr 1379 Eagle St Arcade, NY 14009

SWIS S/B/L ADDRESS & LEGAL DESCRIPTION & CK DIGIT

044200 14.005-2-33 Address: 1379 Eagle St Town of: Freedom

School: Yorkshire/pioneer

NYS Tax & Finance School District Code:

88,900

100.00

88,900

220 - 2 Family Res Roll Sect. 1 **Parcel Dimensions:** 71.50 X 173.00

Account No. 0249 **Bank Code** 017

Estimated State Aid:

CNTY 21,300,484

TOWN 92,000

PROPERTY TAXPAYER'S BILL OF RIGHTS

The Total Assessed Value of this property is:

The Uniform Percentage of Value used to establish assessments in your municipality was: The assessor estimates the Full Market Value of this property as of July 1, 2015 was:

If you feel your assessment is too high, you have the right to seek a reduction in the future. For further information, please talk to your assessor or go to www.cattco.org/real_property. Please note that the period for filing complaints on the above assessment has passed.

For more information, call your assessor at 716/492-0961

Value Tax Purpose Full Value Estimate Value Exemption Exemption Tax Purpose Full Value Estimate

PROPERTY TAX	<u>ES</u>		% Change From	Taxable Assessed Value or Units	Rates per \$1000			
Taxing Purpose		Total Tax Levy	Prior Year		or per Unit	Tax Amount		
County Tax - 2017		54,596,538	2.2	88,900.00	12.854959	1,142.81		
Town Tax - 2017		486,474	0.5	88,900.00	4.152014	369.11		
Arcade Fire	TOTAL	45,669	-13.8	88,900.00	.542396	48.22		
Light	TOTAL	2,500	0.0	88,900.00	.249813	22.21		
If 65 or over, and this is your primary residence, you may be								
eligible for a Sr. Cit	eligible for a Sr. Citizen exemption. You must apply by 3/1.							

Property description(s): 38 06 03

PENALTY SCHEDULE	renaity/interest	Amount	Total Due
Due By: 01/31/2017	0.00	1,582.35	1,582.35
02/28/2017	15.82	1,582.35	1,598.17
03/31/2017	31.65	1,582.35	1,614.00

TOTAL TAXES DUE

\$1,582.35

Apply For Third Party Notification By: 12/15/2017

CHECK BOX [] AND RETURN ENTIRE BILL FOR RECEIPT

Bill No. 000734 2017 TOWN & COUNTY TAXES 044200 14.005-2-33 RECEIVER'S STUB Freedom Town of: Pay By: 01/31/2017 Bank Code 017 0.00 1.582.35 1.582.35 School: Yorkshire/pioneer 02/28/2017 15.82 1,582.35 1,598.17 Property Address: TOTAL TAXES DUE 1379 Eagle St 03/31/2017 31.65 1,582.35 1,614.00 \$1,582.35

Langley Thomas L Jr 1379 Eagle St Arcade, NY 14009



* For Fiscal Year 01/01/2017 to 12/31/2017

MAKE CHECKS PAYABLE TO:

* Warrant Date 01/01/2017

Bill No. Sequence No.

000735 750

Page No. 1 of 1

SWIS S/B/L ADDRESS & LEGAL DESCRIPTION & CK DIGIT

TO PAY IN PERSON

Freedom Tax Collector 1188 Eagle Street POB 89 Sandusky, NY 14133

716-492-0961 ext 1

1188 Eagle St Mon 9:00AM-1PM Wed noon-3PM (Jan only) Thurs 12-3PM (Jan only) & 6-8

Fri 9:00AM-1PM Sat 9:00AM - Noon

LANGLEY WILLIAM L. LANGLEY PATRICIA E. 11060 SANDBANK ROAD FREEDOM, NY 14065

044200 14.003-1-5.4

Address: 11060 Sandbank Rd

Town of: Freedom

Yorkshire/pioneer School:

NYS Tax & Finance School District Code:

Roll Sect. 1 271 - Mfg housings

Parcel Acreage:

4.90

Account No.

Estimated State Aid:

Bank Code

CNTY 21,300,484 TOWN 92,000

PROPERTY TAXPAYER'S BILL OF RIGHTS

The Total Assessed Value of this property is:

25,000 The Uniform Percentage of Value used to establish assessments in your municipality was: 100.00 The assessor estimates the Full Market Value of this property as of July 1, 2015 was: 25,000

If you feel your assessment is too high, you have the right to seek a reduction in the future. For further information, please talk to your assessor or go to www.cattco.org/real_property. Please note that the period for filing complaints

on the above assessment has passed.

Exemption	Value	Tax Purpose	Full Value Estimate	<u>Exemption</u>	Value	Tax Purpose	Full Value Estimate
-----------	-------	-------------	---------------------	------------------	-------	-------------	---------------------

PROPERTY TAXE	<u>s</u>		% Change From	Taxable Assessed Value or Units	Rates per \$1000	
Taxing Purpose		Total Tax Levy	Prior Year	1 mm 20 1155 e55 e 0 1 mm 0 1 e 1115	or per Unit	Tax Amount
County Tax - 2017		54,596,538	2.2	25,000.00	12.854959	321.37
Town Tax - 2017		486,474	0.5	25,000.00	4.152014	103.80
Famersville Fire	TOTAL	18,920	-6.8	25,000.00	.922197	23.05
If 65 or over, and this	s is your primar	y residence, you may be				
eligible for a Sr. Citiz	zen exemption.	You must apply by 3/1.				
For more information	call vour acce	ssor at 716/492-0961				

Property description(s): 37 06 03

Penalty/Interest	Amount	Total Due
0.00	448.22	448.22
4.48	448.22	452.70
8.96	448.22	457.18
	0.00 4.48	0.00 448.22 4.48 448.22

TOTAL TAXES DUE \$448.22

Apply For Third Party Notification By: 12/15/2017

CHECK BOX [] AND RETURN ENTIRE BILL FOR RECEIPT

		20	017 TOWN & 0		XES		Bill No.	000735
Town of:	Freedom	Doy Dyy	RECEIVER'S	~ ~ ~ ~	440.22	440.22	044200 Bank Code	14.003-1-5.4
School: Property Address:	Yorkshire/pioneer 11060 Sandbank Rd	гау бу:	01/31/2017 02/28/2017	0.00 4.48	448.22 448.22	448.22 452.70		TAXES DUE
1	11000 Buildouini 11u		03/31/2017	8.96	448.22	457.18	101112	\$448.22

LANGLEY WILLIAM L. LANGLEY PATRICIA E. 11060 SANDBANK ROAD FREEDOM, NY 14065



* For Fiscal Year 01/01/2017 to 12/31/2017

* Warrant Date 01/01/2017

Bill No. Sequence No.

000736 751 1 of 1

Page No.

MAKE CHECKS PAYABLE TO:

Freedom Tax Collector 1188 Eagle Street POB 89 Sandusky, NY 14133

716-492-0961 ext 1

TO PAY IN PERSON

1188 Eagle St Mon 9:00AM-1PM Wed noon-3PM (Jan only) Thurs 12-3PM (Jan only) & 6-8

Fri 9:00AM-1PM Sat 9:00AM - Noon

Laroche Germain J Laroche Mary Jane 11509 Rte 98 Freedom, NY 14065 SWIS S/B/L ADDRESS & LEGAL DESCRIPTION & CK DIGIT

044200 14.005-1-9.2

Address: Rte 98 Town of: Freedom

Yorkshire/pioneer School:

NYS Tax & Finance School District Code:

314 - Rural vac<10 Roll Sect. 1 **Parcel Dimensions:** 12.00 X 190.00

100

100.00

Account No.

Estimated State Aid:

Bank Code

CNTY 21,300,484

TOWN 92,000

PROPERTY TAXPAYER'S BILL OF RIGHTS

The Total Assessed Value of this property is:

The Uniform Percentage of Value used to establish assessments in your municipality was:

The assessor estimates the Full Market Value of this property as of July 1, 2015 was:

100 If you feel your assessment is too high, you have the right to seek a reduction in the future. For further information, please talk to your assessor or go to www.cattco.org/real_property. Please note that the period for filing complaints

on the above assessment has passed.

For more information, call your assessor at 716/492-0961

Value Tax Purpose Full Value Estimate Value Exemption Exemption Tax Purpose Full Value Estimate

PROPERTY TAX	ES		% Change From	Taxable Assessed Value or Units	Rates per \$1000			
Taxing Purpose		Total Tax Levy	Prior Year		or per Unit	Tax Amount		
County Tax - 2017		54,596,538	2.2	100.00	12.854959	1.29		
Town Tax - 2017		486,474	0.5	100.00	4.152014	0.42		
Arcade Fire	TOTAL	45,669	-13.8	100.00	.542396	0.05		
Light	TOTAL	2,500	0.0	100.00	.249813	0.02		
If 65 or over, and th	If 65 or over, and this is your primary residence, you may be							
eligible for a Sr. Cit	izen exemption.	You must apply by 3/1.						

Property description(s): 38 06 03

Penaity/Interest	Amount	<u> 1 otai Due</u>
0.00	1.78	1.78
0.02	1.78	1.80
0.04	1.78	1.82
	0.00 0.02	0.00 1.78 0.02 1.78

TOTAL TAXES DUE

\$1.78

Apply For Third Party Notification By: 12/15/2017

CHECK BOX [] AND RETURN ENTIRE BILL FOR RECEIPT

		2017 TOWN & (COUNTY TAX	XES		Bill No. 000736
Town of:	Freedom	RECEIVER'S	STUB			044200 14.005-1-9.2
School:	Yorkshire/pioneer	Pay By: 01/31/2017	0.00	1.78	1.78	Bank Code
Property Address:	Rte 98	02/28/2017	0.02	1.78	1.80	TOTAL TAXES DUE
		03/31/2017	0.04	1.78	1.82	\$1.78

Laroche Germain J Laroche Mary Jane 11509 Rte 98 Freedom, NY 14065



* For Fiscal Year 01/01/2017 to 12/31/2017

Bill No. Sequence No.

000737 752

1 of 1

Page No.

MAKE CHECKS PAYABLE TO:

* Warrant Date 01/01/2017

Freedom Tax Collector 1188 Eagle Street POB 89 Sandusky, NY 14133

TO PAY IN PERSON 1188 Eagle St Mon 9:00AM-1PM Wed noon-3PM (Jan only) Thurs 12-3PM (Jan only) & 6-8

Fri 9:00AM-1PM Sat 9:00AM - Noon

716-492-0961 ext 1

Laroche Germain J Laroche Mary J PO Box 65

Freedom, NY 14065-0065

SWIS S/B/L ADDRESS & LEGAL DESCRIPTION & CK DIGIT

14.005-1-10 044200 Address: 11509 Rte 98 Town of: Freedom

Yorkshire/pioneer School:

NYS Tax & Finance School District Code:

81,400

210 - 1 Family Res Roll Sect. 1 **Parcel Dimensions:** 56.60 X 190.00

Account No.

Bank Code

Estimated State Aid:

CNTY 21,300,484

TOWN 92,000

PROPERTY TAXPAYER'S BILL OF RIGHTS

The Total Assessed Value of this property is:

The Uniform Percentage of Value used to establish assessments in your municipality was: 100.00 The assessor estimates the Full Market Value of this property as of July 1, 2015 was: 81,400

If you feel your assessment is too high, you have the right to seek a reduction in the future. For further information, please talk to your assessor or go to www.cattco.org/real_property. Please note that the period for filing complaints

on the above assessment has passed.

For more information, call your assessor at 716/492-0961

Value Tax Purpose Full Value Estimate Value Exemption Exemption Tax Purpose Full Value Estimate

PROPERTY TAXE Taxing Purpose	<u>es</u>	Total Tax Levy	% Change From Prior Year	Taxable Assessed Value or Units	Rates per \$1000 or per Unit	Tax Amount			
Ct T 2017		£4.50¢.529	2.2	21 400 00	12.05.4050	1.046.20			
County Tax - 2017		54,596,538	2.2	81,400.00	12.854959	1,046.39			
Town Tax - 2017		486,474	0.5	81,400.00	4.152014	337.97			
Arcade Fire	TOTAL	45,669	-13.8	81,400.00	.542396	44.15			
Light	TOTAL	2,500	0.0	81,400.00	.249813	20.33			
If 65 or over, and thi	If 65 or over, and this is your primary residence, you may be								
eligible for a Sr. Citizen exemption. You must apply by 3/1.									

Property description(s): 38 06 03

PENALTY SCHEDULE	Penalty/Interest	<u>Amount</u>	Total Due
Due By: 01/31/2017	0.00	1,448.84	1,448.84
02/28/2017	14.49	1,448.84	1,463.33
03/31/2017	28.98	1,448.84	1,477.82

TOTAL TAXES DUE

\$1,448.84

Apply For Third Party Notification By: 12/15/2017

CHECK BOX [] AND RETURN ENTIRE BILL FOR RECEIPT

Bill No. 2017 TOWN & COUNTY TAXES 000737 044200 RECEIVER'S STUB 14.005-1-10 Town of: Freedom Pay By: 01/31/2017 **Bank Code** 0.00 1,448.84 1,448.84 School: Yorkshire/pioneer 02/28/2017 14.49 1,448.84 1,463.33 Property Address: 11509 Rte 98 TOTAL TAXES DUE 1,477.82 1.448.84 03/31/2017 28.98 \$1,448.84

Laroche Germain J Laroche Mary J PO Box 65 Freedom, NY 14065-0065



* For Fiscal Year 01/01/2017 to 12/31/2017

* Warrant Date 01/01/2017

Bill No. Sequence No.

1.07

000738 753

Page No.

1 of 1

MAKE CHECKS PAYABLE TO:

Freedom Tax Collector 1188 Eagle Street POB 89 Sandusky, NY 14133

716-492-0961 ext 1

TO PAY IN PERSON

1188 Eagle St Mon 9:00AM-1PM Wed noon-3PM (Jan only) Thurs 12-3PM (Jan only) & 6-8

Fri 9:00AM-1PM Sat 9:00AM - Noon

Lauerman David Lauerman Kathleen 25 Woodward Ave Buffalo, NY 14214

SWIS S/B/L ADDRESS & LEGAL DESCRIPTION & CK DIGIT

6.004-1-34 044200

Address: Scotch/Blooming Hill Rd

Town of: Freedom

School: Yorkshire/pioneer

NYS Tax & Finance School District Code:

59,000

100.00

59,000

260 - Seasonal res Roll Sect. 1

Parcel Acreage: Account No.

Bank Code

Estimated State Aid:

CNTY 21,300,484

TOWN 92,000

PROPERTY TAXPAYER'S BILL OF RIGHTS

The Total Assessed Value of this property is:

The Uniform Percentage of Value used to establish assessments in your municipality was: The assessor estimates the Full Market Value of this property as of July 1, 2015 was:

If you feel your assessment is too high, you have the right to seek a reduction in the future. For further information, please talk to your assessor or go to www.cattco.org/real_property. Please note that the period for filing complaints on the above assessment has passed.

For more information, call your assessor at 716/492-0961

Value Tax Purpose Full Value Estimate Value Exemption Exemption Tax Purpose Full Value Estimate

PROPERTY TAXES <u>Taxing Purpose</u>	_	Total Tax Levy	% Change From <u>Prior Year</u>	Taxable Assessed Value or Units	Rates per \$1000 or per Unit	Tax Amount
County Tax - 2017		54,596,538	2.2	59,000.00	12.854959	758.44
Town Tax - 2017		486,474	0.5	59,000.00	4.152014	244.97
Arcade Fire	TOTAL	45,669	-13.8	59,000.00	.542396	32.00
If 65 or over, and this is your primary residence, you may be						
eligible for a Sr. Citize	en exemption.	You must apply by 3/1.				

Property description(s): 07 06 03 Blooming Hill Sd Lot 3

1,035.41
1,045.76
1,056.12

TOTAL TAXES DUE

\$1,035.41

Apply For Third Party Notification By: 12/15/2017

CHECK BOX [] AND RETURN ENTIRE BILL FOR RECEIPT

Bill No. 000738 2017 TOWN & COUNTY TAXES 044200 RECEIVER'S STUB 6.004-1-34 Town of: Freedom Pay By: 01/31/2017 **Bank Code** 0.00 1.035.41 1.035.41 School: Yorkshire/pioneer 02/28/2017 10.35 1,035.41 1,045.76 Property Address: Scotch/Blooming Hill Rd TOTAL TAXES DUE 03/31/2017 20.71 1,035.41 1,056.12 \$1,035.41

Lauerman David Lauerman Kathleen 25 Woodward Ave Buffalo, NY 14214



* For Fiscal Year 01/01/2017 to 12/31/2017

* Warrant Date 01/01/2017

Bill No. Sequence No.

000739

Page No. 1 of 1

754

MAKE CHECKS PAYABLE TO:

Freedom Tax Collector 1188 Eagle Street POB 89 Sandusky, NY 14133

716-492-0961 ext 1

Exemption

TO PAY IN PERSON

1188 Eagle St Mon 9:00AM-1PM Wed noon-3PM (Jan only) Thurs 12-3PM (Jan only) & 6-8

Fri 9:00AM-1PM Sat 9:00AM - Noon

Lauerman Patrick D Staten Jane M 162 Depew Ave Buffalo, NY 14214

SWIS S/B/L ADDRESS & LEGAL DESCRIPTION & CK DIGIT

6.004-1-35 044200

Address: Scotch/Blooming Hill Rd

Town of: Freedom

School: Yorkshire/pioneer

NYS Tax & Finance School District Code:

6,100

6,100

100.00

314 - Rural vac<10 Roll Sect. 1 **Parcel Dimensions:** 150.00 X 300.00

Account No.

Bank Code

Estimated State Aid:

CNTY 21,300,484

TOWN 92,000

PROPERTY TAXPAYER'S BILL OF RIGHTS

The Total Assessed Value of this property is:

The Uniform Percentage of Value used to establish assessments in your municipality was:

Value

The assessor estimates the Full Market Value of this property as of July 1, 2015 was:

If you feel your assessment is too high, you have the right to seek a reduction in the future. For further information, please talk to your assessor or go to www.cattco.org/real_property. Please note that the period for filing complaints

Full Value Estimate

on the above assessment has passed.

Tax Purpose

Value Exemption Tax Purpose Full Value Estimate

PROPERTY TAX	<u>ES</u>		% Change From	Taxable Assessed Value or Units	Rates per \$1000	
Taxing Purpose		Total Tax Levy	Prior Year		or per Unit	Tax Amount
County Tax - 2017		54,596,538	2.2	6,100.00	12.854959	78.42
Town Tax - 2017		486,474	0.5	6,100.00	4.152014	25.33
Arcade Fire	TOTAL	45,669	-13.8	6,100.00	.542396	3.31
If 65 or over, and this is your primary residence, you may be						
eligible for a Sr. Cit	izen exemption	You must apply by 3/1.				

Property description(s): 07 06 03 Blooming Hill Sd Lot 2

For more information, call your assessor at 716/492-0961

Penalty/Interest	Amount	<u> 1 otal Due</u>
0.00	107.06	107.06
1.07	107.06	108.13
2.14	107.06	109.20
	0.00 1.07	0.00 107.06 1.07 107.06

TOTAL TAXES DUE

2.14

\$107.06

000739

\$107.06

6.004-1-35

Apply For Third Party Notification By: 12/15/2017

109.20

CHECK BOX [] AND RETURN ENTIRE BILL FOR RECEIPT

Bill No. 2017 TOWN & COUNTY TAXES RECEIVER'S STUB 044200 Town of: Freedom Pay By: 01/31/2017 **Bank Code** 0.00 107.06 107.06 School: Yorkshire/pioneer 02/28/2017 1.07 107.06 108.13 Property Address: Scotch/Blooming Hill Rd TOTAL TAXES DUE

03/31/2017

Lauerman Patrick D Staten Jane M 162 Depew Ave Buffalo, NY 14214

107.06

* For Fiscal Year 01/01/2017 to 12/31/2017

* Warrant Date 01/01/2017

Bill No. Sequence No. Page No.

000740 755

1 of 1

MAKE CHECKS PAYABLE TO:

Freedom Tax Collector 1188 Eagle Street POB 89 Sandusky, NY 14133

716-492-0961 ext 1

TO PAY IN PERSON

1188 Eagle St Mon 9:00AM-1PM Wed noon-3PM (Jan only) Thurs 12-3PM (Jan only) & 6-8

Fri 9:00AM-1PM Sat 9:00AM - Noon

Lavelle Joseph M Lavelle Kristina A 1993 Clear Meadow Dr Freedom, NY 14065

SWIS S/B/L ADDRESS & LEGAL DESCRIPTION & CK DIGIT

5.004-1-15.15 044200

Address: 1993 Clear Meadow Dr

Town of: Freedom

School: Yorkshire/pioneer

NYS Tax & Finance School District Code:

130,600

210 - 1 Family Res Roll Sect. 1 5.01

Parcel Acreage: Account No. 1215 **Bank Code** 017

Estimated State Aid:

CNTY 21,300,484

TOWN 92,000

PROPERTY TAXPAYER'S BILL OF RIGHTS

The Total Assessed Value of this property is: The Uniform Percentage of Value used to establish assessments in your municipality was:

100.00 The assessor estimates the Full Market Value of this property as of July 1, 2015 was: 130,600

If you feel your assessment is too high, you have the right to seek a reduction in the future. For further information, please talk to your assessor or go to www.cattco.org/real_property. Please note that the period for filing complaints on the above assessment has passed.

For more information, call your assessor at 716/492-0961

Value Tax Purpose Full Value Estimate Value Exemption Exemption Tax Purpose Full Value Estimate

PROPERTY TAXES Taxing Purpose	<u>S</u>	Total Tax Levy	% Change From <u>Prior Year</u>	Taxable Assessed Value or Units	Rates per \$1000 or per Unit	Tax Amount
County Tax - 2017		54,596,538	2.2	130,600.00	12.854959	1,678.86
Town Tax - 2017		486,474	0.5	130,600.00	4.152014	542.25
Arcade Fire	TOTAL	45,669	-13.8	130,600.00	.542396	70.84
If 65 or over, and this is your primary residence, you may be eligible for a Sr. Citizen exemption. You must apply by 3/1.						

Property description(s): 15 06 04

PENALT	Y SCHEDULE	Penaity/Interest	<u>Amount</u>	Total Due
Due By:	01/31/2017	0.00	2,291.95	2,291.95
	02/28/2017	22.92	2,291.95	2,314.87
	03/31/2017	45.84	2,291.95	2,337.79

TOTAL TAXES DUE

\$2,291.95

Apply For Third Party Notification By: 12/15/2017

CHECK BOX [] AND RETURN ENTIRE BILL FOR RECEIPT

Bill No. 000740 2017 TOWN & COUNTY TAXES 044200 5.004-1-15.15 RECEIVER'S STUB Town of: Freedom Pay By: 01/31/2017 Bank Code 017 0.00 2.291.95 2,291,95 School: Yorkshire/pioneer 02/28/2017 22.92 2,291.95 2,314.87 Property Address: 1993 Clear Meadow Dr TOTAL TAXES DUE 03/31/2017 45.84 2,291.95 2,337.79 \$2,291.95

Lavelle Joseph M Lavelle Kristina A 1993 Clear Meadow Dr Freedom, NY 14065



* For Fiscal Year 01/01/2017 to 12/31/2017

* Warrant Date 01/01/2017

Bill No. Sequence No.

000741 756

Page No.

756 1 of 1

MAKE CHECKS PAYABLE TO:

Freedom Tax Collector 1188 Eagle Street POB 89 Sandusky, NY 14133

716-492-0961 ext 1

TO PAY IN PERSON

1188 Eagle St Mon 9:00AM-1PM Wed noon-3PM (Jan only) Thurs 12-3PM (Jan only) & 6-8 Fri 9:00AM-1PM

Fri 9:00AM-1PM Sat 9:00AM - Noon

Law Terry M Law Jaclyne L 1569 Green Rd Freedom, NY 14065

SWIS S/B/L ADDRESS & LEGAL DESCRIPTION & CK DIGIT

044200 14.001-1-5.4 Address: 1569 Green Rd **Town of:** Freedom

School: Yorkshire/pioneer

NYS Tax & Finance School District Code:

129,700

100.00

129,700

210 - 1 Family Res Roll Sect. 1
Parcel Acreage: 4.93

Parcel Acreage: Account No. 0897

Bank Code

Estimated State Aid:

CNTY 21,300,484

TOWN 92,000

PROPERTY TAXPAYER'S BILL OF RIGHTS

The Total Assessed Value of this property is:

The **Uniform Percentage of Value** used to establish assessments in your municipality was:

The assessor estimates the **Full Market Value** of this property **as of July 1, 2015 was:**

If you feel your assessment is too high, you have the right to seek a reduction in the future. For further information, please talk to your assessor or go to www.cattco.org/real_property. Please note that the period for filing complaints on the charge agreement has pessed.

on the above assessment has passed.

Exemption	Value Tax Purpose	Full Value Estimate	Exemption	Value	Tax Purpose	Full Value Estimate
------------------	-------------------	---------------------	------------------	-------	-------------	---------------------

PROPERTY TAXI Taxing Purpose	<u>ES</u>	Total Tax Levy	% Change From <u>Prior Year</u>	Taxable Assessed Value or Units	Rates per \$1000 or per Unit	Tax Amount
County Tax - 2017		54,596,538	2.2	129,700.00	12.854959	1,667.29
Town Tax - 2017		486,474	0.5	129,700.00	4.152014	538.52
Arcade Fire	TOTAL	45,669	-13.8	129,700.00	.542396	70.35
If 65 or over, and this is your primary residence, you may be						
eligible for a Sr. Citizen exemption. You must apply by 3/1.						
For more informatio	n, call your asse	essor at 716/492-0961				

Property description(s): 06 06 03

PENALTY SCH	EDULE <u>Penaity/</u>	Interest Am	iount 10	tal Due
Due By: 01/31/2	017	0.00	2,276.16	2,276.16
02/28/2	2017	22.76 2	2,276.16	2,298.92
03/31/2	2017	45.52 2	2,276.16	2,321.68

TOTAL TAXES DUE

\$2,276.16

Apply For Third Party Notification By: 12/15/2017

Taxes paid by _____CA CF

CHECK BOX [] AND RETURN ENTIRE BILL FOR RECEIPT

Bill No. 000741 2017 TOWN & COUNTY TAXES 044200 14.001-1-5.4 RECEIVER'S STUB Town of: Freedom Pay By: 01/31/2017 **Bank Code** 0.00 2,276,16 2,276,16 School: Yorkshire/pioneer 02/28/2017 22.76 2,276.16 2,298.92 Property Address: 1569 Green Rd TOTAL TAXES DUE 03/31/2017 45.52 2,321.68 2,276.16 \$2,276.16

Law Terry M Law Jaclyne L 1569 Green Rd Freedom, NY 14065



* For Fiscal Year 01/01/2017 to 12/31/2017

* Warrant Date 01/01/2017

Bill No. Sequence No.

000742 757

1 of 1

Page No.

MAKE CHECKS PAYABLE TO:

Freedom Tax Collector 1188 Eagle Street POB 89 Sandusky, NY 14133

716-492-0961 ext 1

TO PAY IN PERSON

Sat 9:00AM - Noon

1188 Eagle St Mon 9:00AM-1PM Wed noon-3PM (Jan only) Thurs 12-3PM (Jan only) & 6-8 Fri 9:00AM-1PM

Law Terry M Law Jaclyne L 1569 Green Rd Freedom, NY 14065

SWIS S/B/L ADDRESS & LEGAL DESCRIPTION & CK DIGIT

14.001-1-5.6 044200 Address: Green Rd Town of: Freedom

Yorkshire/pioneer School:

NYS Tax & Finance School District Code:

15,100

100.00

15,100

314 - Rural vac<10 Roll Sect. 1 Parcel Acreage: 5.20

Account No.

Bank Code

Estimated State Aid:

CNTY 21,300,484

TOWN 92,000

PROPERTY TAXPAYER'S BILL OF RIGHTS

The Total Assessed Value of this property is:

For more information, call your assessor at 716/492-0961

The Uniform Percentage of Value used to establish assessments in your municipality was: The assessor estimates the Full Market Value of this property as of July 1, 2015 was:

If you feel your assessment is too high, you have the right to seek a reduction in the future. For further information, please talk to your assessor or go to www.cattco.org/real_property. Please note that the period for filing complaints on the above assessment has passed.

Value Tax Purpose Full Value Estimate Value Exemption Exemption Tax Purpose Full Value Estimate

PROPERTY TAXI	E <u>S</u>		% Change From	Taxable Assessed Value or Units	Rates per \$1000	
Taxing Purpose		Total Tax Levy	Prior Year		or per Unit	Tax Amount
County Tax - 2017		54,596,538	2.2	15,100.00	12.854959	194.11
Town Tax - 2017		486,474	0.5	15,100.00	4.152014	62.70
Arcade Fire	TOTAL	45,669	-13.8	15,100.00	.542396	8.19
If 65 or over, and this is your primary residence, you may be						
eligible for a Sr. Cit	izen exemption.	You must apply by 3/1.				

Property description(s): 06 06 03

PENALTY SCHEDULE	Penaity/Interest	<u>Amount</u>	Total Due
Due By: 01/31/2017	0.00	265.00	265.00
02/28/2017	2.65	265.00	267.65
03/31/2017	5.30	265.00	270.30

TOTAL TAXES DUE

\$265.00

Apply For Third Party Notification By: 12/15/2017

CHECK BOX [] AND RETURN ENTIRE BILL FOR RECEIPT

Bill No. 000742 2017 TOWN & COUNTY TAXES 044200 14.001-1-5.6 RECEIVER'S STUB Town of: Freedom Pay By: 01/31/2017 **Bank Code** 0.00 265.00 265.00 School: Yorkshire/pioneer 02/28/2017 2.65 265.00 267.65 Property Address: TOTAL TAXES DUE Green Rd 03/31/2017 265.00 270.30 5.30 \$265.00

Law Terry M Law Jaclyne L 1569 Green Rd Freedom, NY 14065



* For Fiscal Year 01/01/2017 to 12/31/2017

MAKE CHECKS PAYABLE TO:

Freedom Tax Collector

Sandusky, NY 14133

716-492-0961 ext 1

1188 Eagle Street POB 89

* Warrant Date 01/01/2017

TO PAY IN PERSON

Wed noon-3PM (Jan only)

Fri 9:00AM-1PM

Sat 9:00AM - Noon

1188 Eagle St Mon 9:00AM-1PM

Thurs 12-3PM (Jan only) & 6-8

Bill No. Sequence No.

000743

Page No.

758 1 of 1

SWIS S/B/L ADDRESS & LEGAL DESCRIPTION & CK DIGIT

14.001-2-14.1 044200

Address: 11405 Roberts Rd (Off Eagle St)

Town of: Freedom

School: Yorkshire/pioneer

NYS Tax & Finance School District Code:

240 - Rural res Roll Sect. 1

Parcel Acreage: Account No. 0740 35.75

145,300

100.00

145,300

Bank Code

Estimated State Aid:

CNTY 21,300,484

TOWN 92,000

PROPERTY TAXPAYER'S BILL OF RIGHTS

Lawrence Lois P. PO Box 67

Yorkshire, NY 14173

Lawrence Jack aka Donald Jac

The Total Assessed Value of this property is:

The Uniform Percentage of Value used to establish assessments in your municipality was:

The assessor estimates the Full Market Value of this property as of July 1, 2015 was:

If you feel your assessment is too high, you have the right to seek a reduction in the future. For further information, please talk to your assessor or go to www.cattco.org/real_property. Please note that the period for filing complaints on the above assessment has passed.

Value Tax Purpose Full Value Estimate Value Exemption Exemption Tax Purpose Full Value Estimate 12,000 CO/TOWN/SCH Vetwar Cts 12,000

PROPERTY TAXE	E <u>S</u>		% Change From	Taxable Assessed Value or Units	Rates per \$1000	
Taxing Purpose		Total Tax Levy	Prior Year	Tunuse Tablessed Value of Chills	or per Unit	Tax Amount
County Tax - 2017		54,596,538	2.2	133,300.00	12.854959	1,713.57
Town Tax - 2017		486,474	0.5	133,300.00	4.152014	553.46
Arcade Fire	TOTAL	45,669	-13.8	145,300.00	.542396	78.81
If 65 or over, and the	is is your prima	ry residence, you may be				
eligible for a Sr. Citizen exemption. You must apply by 3/1.						
For more informatio	n, call your asse	essor at 716/492-0961				

Property description(s): 38 06 03 Ff 1300.00

PENALTY SCHEDULE	Penalty/Interest	Amount	Total Due	
Due By: 01/31/2017	0.00	2,345.84	2,345.84	
02/28/2017	23.46	2,345.84	2,369.30	
03/31/2017	46.92	2,345.84	2,392.76	

TOTAL TAXES DUE

\$2,345.84

Apply For Third Party Notification By: 12/15/2017

11405 Roberts Rd (Off Eagle St)

CHECK BOX [] AND RETURN ENTIRE BILL FOR RECEIPT

2017 TOWN & COUNTY TAXES RECEIVER'S STUB

02/28/2017

03/31/2017

Pay By: 01/31/2017

0.00 2,345.84 23.46 2,345.84

46.92

2,345.84 2,369.30

2,392.76

000743 044200 14.001-2-14.1

Bank Code

Bill No.

TOTAL TAXES DUE

\$2,345.84

Lawrence Jack aka Donald Jac Lawrence Lois P.

Freedom

Yorkshire/pioneer

PO Box 67

Property Address:

Town of:

School:

Yorkshire, NY 14173



2,345.84

* For Fiscal Year 01/01/2017 to 12/31/2017

* Warrant Date 01/01/2017

Bill No. Sequence No.

000744 759

Page No. 1 of 1

Roll Sect. 1

MAKE CHECKS PAYABLE TO:

Freedom Tax Collector 1188 Eagle Street POB 89 Sandusky, NY 14133

716-492-0961 ext 1

TO PAY IN PERSON

1188 Eagle St Mon 9:00AM-1PM Wed noon-3PM (Jan only) Thurs 12-3PM (Jan only) & 6-8 Fri 9:00AM-1PM

Sat 9:00AM - Noon

Lawrence Steven Lawrence Doreen 11240 Rte 98 Freedom, NY 14065

SWIS S/B/L ADDRESS & LEGAL DESCRIPTION & CK DIGIT

14.001-3-5.3 044200 Address: 11240 Rte 98 Town of: Freedom

School: Yorkshire/pioneer

NYS Tax & Finance School District Code:

175,000

100.00

175,000

280 - Res Multiple Parcel Acreage: 4.85 Account No. 0905

Bank Code 017

Estimated State Aid:

CNTY 21,300,484

TOWN 92,000

PROPERTY TAXPAYER'S BILL OF RIGHTS

The Total Assessed Value of this property is:

The Uniform Percentage of Value used to establish assessments in your municipality was: The assessor estimates the Full Market Value of this property as of July 1, 2015 was:

If you feel your assessment is too high, you have the right to seek a reduction in the future. For further information, please talk to your assessor or go to www.cattco.org/real_property. Please note that the period for filing complaints on the above assessment has passed.

For more information, call your assessor at 716/492-0961

Value Tax Purpose Full Value Estimate Value Exemption Exemption Tax Purpose Full Value Estimate Cw_15_vet/ 12,000 COUNTY 12,000

PROPERTY TAX Taxing Purpose	ES	Total Tax Levy	% Change From <u>Prior Year</u>	Taxable Assessed Value or Units	Rates per \$1000 or per Unit	Tax Amount	
County Tax - 2017		54,596,538	2.2	163,000.00	12.854959	2,095.36	
Town Tax - 2017		486,474	0.5	175,000.00	4.152014	726.60	
Arcade Fire	TOTAL	45,669	-13.8	175,000.00	.542396	94.92	
If 65 or over, and this is your primary residence, you may be							
eligible for a Sr. Cit	eligible for a Sr. Citizen exemption. You must apply by 3/1.						

Property description(s): 37		00 03	3 117	aners	L/p 899-272	
PENALTY SCHEDULE		Penalty/Interest		Amount	Total Due	
Due By:	01/31/2017	(0.00	2,916.88	2,916	.88
	02/28/2017	29	9.17	2,916.88	2,946	.05
	03/31/2017	58	3.34	2,916.88	2,975	.22

TOTAL TAXES DUE

58.34

\$2,916.88

000744

\$2,916.88

Apply For Third Party Notification By: 12/15/2017

2,975.22

CHECK BOX [] AND RETURN ENTIRE BILL FOR RECEIPT

Bill No. 2017 TOWN & COUNTY TAXES 044200 14.001-3-5.3 RECEIVER'S STUB Town of: Freedom Pay By: 01/31/2017 Bank Code 017 0.00 2,916.88 2.916.88 School: Yorkshire/pioneer 02/28/2017 29.17 2,916.88 2,946.05 Property Address: 11240 Rte 98 TOTAL TAXES DUE

03/31/2017

Lawrence Steven Lawrence Doreen 11240 Rte 98 Freedom, NY 14065



2,916.88

* For Fiscal Year 01/01/2017 to 12/31/2017

* Warrant Date 01/01/2017

Bill No. Sequence No.

Page No.

000745 760

1 of 1

SWIS S/B/L ADDRESS & LEGAL DESCRIPTION & CK DIGIT

MAKE CHECKS PAYABLE TO:

Freedom Tax Collector 1188 Eagle Street POB 89 Sandusky, NY 14133

716-492-0961 ext 1

TO PAY IN PERSON 1188 Eagle St Mon 9:00AM-1PM

Wed noon-3PM (Jan only) Thurs 12-3PM (Jan only) & 6-8

Fri 9:00AM-1PM Sat 9:00AM - Noon

Layman Christopher M Layman Rececca L 11664 North RD Freedom, NY 14065

6.004-1-44.4 044200

Address: 11664 North Rd Town of: Freedom

Yorkshire/pioneer School:

NYS Tax & Finance School District Code:

72,200

100.00

72,200

210 - 1 Family Res Roll Sect. 1

Parcel Acreage: 2.00 Account No. 1262 **Bank Code** 032

Estimated State Aid:

CNTY 21,300,484

TOWN 92,000

PROPERTY TAXPAYER'S BILL OF RIGHTS

The Total Assessed Value of this property is:

For more information, call your assessor at 716/492-0961

The Uniform Percentage of Value used to establish assessments in your municipality was:

The assessor estimates the Full Market Value of this property as of July 1, 2015 was:

If you feel your assessment is too high, you have the right to seek a reduction in the future. For further information, please talk to your assessor or go to www.cattco.org/real_property. Please note that the period for filing complaints on the above assessment has passed.

Value Tax Purpose Full Value Estimate Value Exemption Exemption Tax Purpose Full Value Estimate

PROPERTY TAXES Taxing Purpose		Total Tax Levy	% Change From <u>Prior Year</u>	Taxable Assessed Value or Units	Rates per \$1000 or per Unit	Tax Amount
County Tax - 2017		54,596,538	2.2	72,200.00	12.854959	928.13
Town Tax - 2017		486,474	0.5	72,200.00	4.152014	299.78
Arcade Fire	TOTAL	45,669	-13.8	72,200.00	.542396	39.16
If 65 or over, and this is your primary residence, you may be						
eligible for a Sr. Citizen exemption. You must apply by 3/1.						

Property description(s): 15 06 03

PENALTY SCHEDULE	renaity/interest	Amount	Total Due
Due By: 01/31/2017	0.00	1,267.07	1,267.07
02/28/2017	12.67	1,267.07	1,279.74
03/31/2017	25.34	1,267.07	1,292.41

TOTAL TAXES DUE

\$1,267.07

Apply For Third Party Notification By: 12/15/2017

CHECK BOX [] AND RETURN ENTIRE BILL FOR RECEIPT

Bill No. 000745 2017 TOWN & COUNTY TAXES 044200 6.004-1-44.4 RECEIVER'S STUB Town of: Freedom Pay By: 01/31/2017 Bank Code 032 0.00 1.267.07 1,267.07 School: Yorkshire/pioneer 02/28/2017 12.67 1,267.07 1,279.74 Property Address: 11664 North Rd TOTAL TAXES DUE 03/31/2017 25.34 1,267.07 1,292.41 \$1,267.07

Layman Christopher M Lavman Rececca L 11664 North RD Freedom, NY 14065



* For Fiscal Year 01/01/2017 to 12/31/2017

* Warrant Date 01/01/2017

Bill No. Sequence No.

000746 761 1 of 1

Page No.

MAKE CHECKS PAYABLE TO:

Freedom Tax Collector 1188 Eagle Street POB 89 Sandusky, NY 14133

716-492-0961 ext 1

TO PAY IN PERSON

1188 Eagle St Mon 9:00AM-1PM Wed noon-3PM (Jan only) Thurs 12-3PM (Jan only) & 6-8 Fri 9:00AM-1PM

Sat 9:00AM - Noon

Leandri Joan Woytak Leandri John I 441 Bray Rd Arcade, NY 14009

SWIS S/B/L ADDRESS & LEGAL DESCRIPTION & CK DIGIT

6.004-1-4.11 044200 Address: 441 Bray Rd Town of: Freedom

School: Yorkshire/pioneer

NYS Tax & Finance School District Code:

84,300

210 - 1 Family Res Roll Sect. 1 Parcel Acreage: 1.95

Account No.

Bank Code

Estimated State Aid:

CNTY 21,300,484

TOWN 92,000

PROPERTY TAXPAYER'S BILL OF RIGHTS

The Total Assessed Value of this property is:

The Uniform Percentage of Value used to establish assessments in your municipality was: 100.00 The assessor estimates the Full Market Value of this property as of July 1, 2015 was: 84,300

If you feel your assessment is too high, you have the right to seek a reduction in the future. For further information, please talk to your assessor or go to www.cattco.org/real_property. Please note that the period for filing complaints on the above assessment has passed.

Exemption	Value <u>Tax Purpose</u>	Full Value Estimate	Exemption	Value	Tax Purpose	Full Value Estimate
Vetcom Cts	20,000 CO/TOWN/SCH	20,000	Vetdis Cts	37,935	5 CO/TOWN/SCH	I 37,935

PROPERTY TAXE Taxing Purpose	<u>SS</u>	Total Tax Levy	% Change From <u>Prior Year</u>	Taxable Assessed Value or Units	Rates per \$1000 or per Unit	Tax Amount	
County Tax - 2017		54,596,538	2.2	26,365.00	12.854959	338.92	
Town Tax - 2017		486,474	0.5	26,365.00	4.152014	109.47	
Arcade Fire	TOTAL	45,669	-13.8	84,300.00	.542396	45.72	
If 65 or over, and thi	s is your prima	ry residence, you may be					
eligible for a Sr. Citi	eligible for a Sr. Citizen exemption. You must apply by 3/1.						
For more information	n, call your asse	essor at 716/492-0961					

Property description(s): 16 06 03

PENALTY SCHEDULE	renaity/interest	Amount	1 otal Due
Due By: 01/31/2017	0.00	494.11	494.11
02/28/2017	4.94	494.11	499.05
03/31/2017	9.88	494.11	503.99

TOTAL TAXES DUE

\$494.11

Apply For Third Party Notification By: 12/15/2017

CHECK BOX [] AND RETURN ENTIRE BILL FOR RECEIPT

Bill No. 000746 2017 TOWN & COUNTY TAXES 044200 6.004-1-4.11 RECEIVER'S STUB Freedom Town of: Pay By: 01/31/2017 **Bank Code** 0.00 494.11 494.11 School: Yorkshire/pioneer 02/28/2017 4.94 494.11 499.05 Property Address: TOTAL TAXES DUE 441 Bray Rd 03/31/2017 9.88 494.11 503.99 \$494.11

Leandri Joan Woytak Leandri John I 441 Bray Rd Arcade, NY 14009



* For Fiscal Year 01/01/2017 to 12/31/2017

* Warrant Date 01/01/2017

Bill No. Sequence No.

000747 762

Page No. 1 of 1

MAKE CHECKS PAYABLE TO:

Freedom Tax Collector 1188 Eagle Street POB 89 Sandusky, NY 14133

716-492-0961 ext 1

TO PAY IN PERSON

1188 Eagle St Mon 9:00AM-1PM Wed noon-3PM (Jan only) Thurs 12-3PM (Jan only) & 6-8 Fri 9:00AM-1PM

Sat 9:00AM - Noon

Leatherbarrow Joseph Jr. Leatherbarrow Rachael J. 56 CR 953

Mountain Home, AZ 72653

SWIS S/B/L ADDRESS & LEGAL DESCRIPTION & CK DIGIT

044200 13.004-1-23

Address: 2539 Stone Quarry Rd

Town of: Freedom

Yorkshire/pioneer School:

NYS Tax & Finance School District Code:

60,400

210 - 1 Family Res Roll Sect. 1 **Parcel Dimensions:** 90.00 X 420.00

Account No. 0588 **Bank Code** 017

Estimated State Aid:

CNTY 21,300,484

TOWN 92,000

PROPERTY TAXPAYER'S BILL OF RIGHTS

The Total Assessed Value of this property is:

For more information, call your assessor at 716/492-0961

The Uniform Percentage of Value used to establish assessments in your municipality was: 100.00 The assessor estimates the Full Market Value of this property as of July 1, 2015 was: 60,400

If you feel your assessment is too high, you have the right to seek a reduction in the future. For further information, please talk to your assessor or go to www.cattco.org/real_property. Please note that the period for filing complaints on the above assessment has passed.

Value Tax Purpose Full Value Estimate Value Tax Purpose Full Value Estimate Exemption Exemption

PROPERTY TAXES <u>Taxing Purpose</u>		Total Tax Levy	% Change From <u>Prior Year</u>	Taxable Assessed Value or Units	Rates per \$1000 or per Unit	Tax Amount
County Tax - 2017		54,596,538	2.2	60,400.00	12.854959	776.44
Town Tax - 2017		486,474	0.5	60,400.00	4.152014	250.78
Delevan Fire	TOTAL	10,000	0.0	60,400.00	.422232	25.50
If 65 or over, and this i	is your prima	ry residence, you may be				
eligible for a Sr. Citizen exemption. You must apply by 3/1.						

Property description(s): 27 06 07

052.72
063.25
073.77

TOTAL TAXES DUE

\$1,052.72

Apply For Third Party Notification By: 12/15/2017

CHECK BOX [] AND RETURN ENTIRE BILL FOR RECEIPT

		2017 TOWN &	COUNTY TA	AXES		Bill No.	000747
Town of:	Freedom	RECEIVER	'S STUB			044200	13.004-1-23
School:	Yorkshire/pioneer	Pay By: 01/31/2017	0.00	1,052.72	1,052.72	Bank Code	· 017
Property Address:	2539 Stone Quarry Rd	02/28/2017	10.53	1,052.72	1,063.25	TOTAL 7	TAXES DUE
	- •	03/31/2017	21.05	1,052.72	1,073.77		\$1,052.72

Leatherbarrow Joseph Jr. Leatherbarrow Rachael J. 56 CR 953 Mountain Home, AZ 72653



* For Fiscal Year 01/01/2017 to 12/31/2017

* Warrant Date 01/01/2017

Bill No. Sequence No.

000748

763

Page No. 1 of 1

MAKE CHECKS PAYABLE TO:

Freedom Tax Collector 1188 Eagle Street POB 89 Sandusky, NY 14133

716-492-0961 ext 1

TO PAY IN PERSON

1188 Eagle St Mon 9:00AM-1PM Wed noon-3PM (Jan only) Thurs 12-3PM (Jan only) & 6-8 Fri 9:00AM-1PM

Sat 9:00AM - Noon

Lefort Donald J Lefort Deborah A 11776 Sparks Rd Freedom, NY 14065

SWIS S/B/L ADDRESS & LEGAL DESCRIPTION & CK DIGIT

6.003-2-9.5 044200 Address: 11683 Rte 98 Town of: Freedom

Yorkshire/pioneer School:

NYS Tax & Finance School District Code:

25,500

100.00

25,500

270 - Mfg housing Roll Sect. 1 **Parcel Dimensions:** 100.00 X 200.00

Account No.

Bank Code

Estimated State Aid:

CNTY 21,300,484

TOWN 92,000

PROPERTY TAXPAYER'S BILL OF RIGHTS

The Total Assessed Value of this property is:

For more information, call your assessor at 716/492-0961

The Uniform Percentage of Value used to establish assessments in your municipality was:

The assessor estimates the Full Market Value of this property as of July 1, 2015 was:

If you feel your assessment is too high, you have the right to seek a reduction in the future. For further information, please talk to your assessor or go to www.cattco.org/real_property. Please note that the period for filing complaints on the above assessment has passed.

Value Tax Purpose Full Value Estimate Value Exemption Exemption Tax Purpose Full Value Estimate

PROPERTY TAXE	E <u>S</u>		% Change From	Taxable Assessed Value or Units	Rates per \$1000		
Taxing Purpose		Total Tax Levy	Prior Year		or per Unit	Tax Amount	
County Tax - 2017		54,596,538	2.2	25,500.00	12.854959	327.80	
Town Tax - 2017		486,474	0.5	25,500.00	4.152014	105.88	
Arcade Fire	TOTAL	45,669	-13.8	25,500.00	.542396	13.83	
Light	TOTAL	2,500	0.0	25,500.00	.249813	6.37	
If 65 or over, and this is your primary residence, you may be							
eligible for a Sr. Citizen exemption. You must apply by 3/1.							

Property description(s): 07 06 04

PENALTY SCHEDULE	Penaity/Interest	<u>Amount</u>	Total Due
Due By: 01/31/2017	0.00	453.88	453.88
02/28/2017	4.54	453.88	458.42
03/31/2017	9.08	453.88	462.96

TOTAL TAXES DUE

\$453.88

Apply For Third Party Notification By: 12/15/2017

CHECK BOX [] AND RETURN ENTIRE BILL FOR RECEIPT

Bill No. 2017 TOWN & COUNTY TAXES 000748 044200 RECEIVER'S STUB 6.003-2-9.5 Town of: Freedom Pay By: 01/31/2017 **Bank Code** 0.00 453.88 453.88 School: Yorkshire/pioneer 02/28/2017 4.54 453.88 458.42 Property Address: 11683 Rte 98 TOTAL TAXES DUE 03/31/2017 9.08 453.88 462.96 \$453.88

Lefort Donald J Lefort Deborah A 11776 Sparks Rd Freedom, NY 14065



* For Fiscal Year 01/01/2017 to 12/31/2017

* Warrant Date 01/01/2017

Bill No. Sequence No.

12.28

000749

Page No.

764 1 of 1

MAKE CHECKS PAYABLE TO:

Freedom Tax Collector 1188 Eagle Street POB 89 Sandusky, NY 14133

716-492-0961 ext 1

TO PAY IN PERSON

Sat 9:00AM - Noon

1188 Eagle St Mon 9:00AM-1PM Wed noon-3PM (Jan only) Thurs 12-3PM (Jan only) & 6-8 Fri 9:00AM-1PM

Lefort Donald J Lefort Deborah 11776 Sparks Rd Freedom, NY 14065

SWIS S/B/L ADDRESS & LEGAL DESCRIPTION & CK DIGIT

6.003-3-15 044200

Address: 11776 Sparks Rd

Town of: Freedom

School: Yorkshire/pioneer

NYS Tax & Finance School District Code:

138.500

100.00

138,500

240 - Rural res Roll Sect. 1

Parcel Acreage: Account No. 0693

Bank Code

Estimated State Aid:

CNTY 21,300,484

TOWN 92,000

PROPERTY TAXPAYER'S BILL OF RIGHTS

The Total Assessed Value of this property is:

The Uniform Percentage of Value used to establish assessments in your municipality was: The assessor estimates the Full Market Value of this property as of July 1, 2015 was:

If you feel your assessment is too high, you have the right to seek a reduction in the future. For further information, please talk to your assessor or go to www.cattco.org/real_property. Please note that the period for filing complaints

on the above assessment has passed.

Value Tax Purpose Full Value Estimate Value Exemption Exemption Tax Purpose Full Value Estimate

PROPERTY TAXE	<u>S</u>		% Change From	Taxable Assessed Value or Units	Rates per \$1000		
Taxing Purpose		Total Tax Levy	Prior Year		or per Unit	Tax Amount	
County Tax - 2017		54,596,538	2.2	138,500.00	12.854959	1,780.41	
Town Tax - 2017		486,474	0.5	138,500.00	4.152014	575.05	
Arcade Fire	TOTAL	45,669	-13.8	138,500.00	.542396	75.12	
If 65 or over, and thi	s is your prima	ry residence, you may be					
eligible for a Sr. Citi	eligible for a Sr. Citizen exemption. You must apply by 3/1.						
For more information	n, call your asse	essor at 716/492-0961					

Property description(s): 39 06 03

PENALTY SCHEDULE	renaity/interest	Amount	1 otal Due
Due By: 01/31/2017	0.00	2,430.58	2,430.58
02/28/2017	24.31	2,430.58	2,454.89
03/31/2017	48.61	2,430.58	2,479.19

TOTAL TAXES DUE

\$2,430.58

Apply For Third Party Notification By: 12/15/2017

CHECK BOX [] AND RETURN ENTIRE BILL FOR RECEIPT

Bill No. 000749 2017 TOWN & COUNTY TAXES RECEIVER'S STUB 044200 6.003-3-15 Town of: Freedom Pay By: 01/31/2017 **Bank Code** 0.00 2,430.58 2,430.58 School: Yorkshire/pioneer 02/28/2017 24.31 2,430.58 2,454.89 Property Address: TOTAL TAXES DUE 11776 Sparks Rd 03/31/2017 48.61 2,430.58 2,479.19 \$2,430.58

Lefort Donald J Lefort Deborah 11776 Sparks Rd Freedom, NY 14065



* For Fiscal Year 01/01/2017 to 12/31/2017

* Warrant Date 01/01/2017

Bill No. Sequence No.

000750

Page No.

765 1 of 1

MAKE CHECKS PAYABLE TO:

Freedom Tax Collector 1188 Eagle Street POB 89 Sandusky, NY 14133

716-492-0961 ext 1

TO PAY IN PERSON

1188 Eagle St Mon 9:00AM-1PM Wed noon-3PM (Jan only) Thurs 12-3PM (Jan only) & 6-8

Fri 9:00AM-1PM Sat 9:00AM - Noon

Leidenfrost Gerald Leidenfrost Connie 1750 Clear Meadow Dr Freedom, NY 14065

SWIS S/B/L ADDRESS & LEGAL DESCRIPTION & CK DIGIT

5.004-1-15.13 044200

Address: 1750 Clear Meadow Dr

Town of: Freedom

School: Yorkshire/pioneer

NYS Tax & Finance School District Code:

210 - 1 Family Res Roll Sect. 1

Parcel Acreage: 5.01

Account No.

Bank Code

CNTY 21,300,484 **Estimated State Aid:** 116,600

100.00

116,600

TOWN 92,000

PROPERTY TAXPAYER'S BILL OF RIGHTS

The Total Assessed Value of this property is:

The Uniform Percentage of Value used to establish assessments in your municipality was: The assessor estimates the Full Market Value of this property as of July 1, 2015 was:

If you feel your assessment is too high, you have the right to seek a reduction in the future. For further information, please talk to your assessor or go to www.cattco.org/real_property. Please note that the period for filing complaints on the above assessment has passed.

Value Tax Purpose Full Value Estimate Value Exemption Exemption Tax Purpose Full Value Estimate

PROPERTY TAXE	<u>ES</u>		% Change From	Taxable Assessed Value or Units	Rates per \$1000		
Taxing Purpose		Total Tax Levy	Prior Year		or per Unit	Tax Amount	
County Tax - 2017		54,596,538	2.2	116,600.00	12.854959	1,498.89	
Town Tax - 2017		486,474	0.5	116,600.00	4.152014	484.12	
Arcade Fire	TOTAL	45,669	-13.8	116,600.00	.542396	63.24	
If 65 or over, and thi	If 65 or over, and this is your primary residence, you may be						
eligible for a Sr. Citizen exemption. You must apply by 3/1.							
For more information	n, call your asse	essor at 716/492-0961					

Property description(s): 15 06 04

ity/Interest	Amount	Total Due
0.00	2,046.25	2,046.25
20.46	2,046.25	2,066.71
40.93	2,046.25	2,087.18
	0.00 20.46	20.46 2,046.25

TOTAL TAXES DUE

\$2,046.25

Apply For Third Party Notification By: 12/15/2017

1750 Clear Meadow Dr

CHECK BOX [] AND RETURN ENTIRE BILL FOR RECEIPT

2017 TOWN & COUNTY TAXES RECEIVER'S STUB Town of: Freedom Pay By: 01/31/2017 0.00 2,046.25 2,046.25 School: Yorkshire/pioneer

02/28/2017 20.46 2,046.25 2,066.71 03/31/2017 40.93 2,046.25 2,087.18

TOTAL TAXES DUE \$2,046.25

044200 5.004-1-15.13

000750

Bill No.

Bank Code

Leidenfrost Gerald Leidenfrost Connie 1750 Clear Meadow Dr Freedom, NY 14065

Property Address:



* For Fiscal Year 01/01/2017 to 12/31/2017

* Warrant Date 01/01/2017

Bill No. Sequence No.

000751 766

Page No. 1 of 1

MAKE CHECKS PAYABLE TO:

Freedom Tax Collector 1188 Eagle Street POB 89 Sandusky, NY 14133

716-492-0961 ext 1

TO PAY IN PERSON

1188 Eagle St Mon 9:00AM-1PM Wed noon-3PM (Jan only) Thurs 12-3PM (Jan only) & 6-8

Fri 9:00AM-1PM Sat 9:00AM - Noon

Leiffer Ronald C 164 Edison St

Lackawanna, NY 14218

SWIS S/B/L ADDRESS & LEGAL DESCRIPTION & CK DIGIT

14.004-1-18.13 044200 Address: East County Line Rd

Town of: Freedom Cuba-Rush Cent School:

NYS Tax & Finance School District Code:

322 - Rural vac>10 Roll Sect. 1

Parcel Acreage: 13.90 Account No. 1486

Bank Code

CNTY 21,300,484 **Estimated State Aid:**

20,500

TOWN 92,000

PROPERTY TAXPAYER'S BILL OF RIGHTS The Total Assessed Value of this property is:

The Uniform Percentage of Value used to establish assessments in your municipality was: 100.00 The assessor estimates the Full Market Value of this property as of July 1, 2015 was: 20,500

If you feel your assessment is too high, you have the right to seek a reduction in the future. For further information, please talk to your assessor or go to www.cattco.org/real_property. Please note that the period for filing complaints

on the above assessment has passed.

For more information, call your assessor at 716/492-0961

Value Tax Purpose Full Value Estimate Value Exemption Exemption Tax Purpose Full Value Estimate

PROPERTY TAX	<u>ŒS</u>		% Change From	Taxable Assessed Value or Units	Rates per \$1000		
Taxing Purpose		Total Tax Levy	Prior Year		or per Unit	Tax Amount	
County Tax - 2017		54,596,538	2.2	20,500.00	12.854959	263.53	
Town Tax - 2017		486,474	0.5	20,500.00	4.152014	85.12	
Arcade Fire	TOTAL	45,669	-13.8	20,500.00	.542396	11.12	
If 65 or over, and the	If 65 or over, and this is your primary residence, you may be						
eligible for a Sr. Ci	eligible for a Sr. Citizen exemption. You must apply by 3/1.						

PENALTY SCHEDULE	Penalty/Interest	Amount	Total Due	TOTAL TAVECDIE
Due By: 01/31/2017	0.00	359.77	359.77	TOTAL TAXES DUE
02/28/2017	3.60	359.77	363.37	
03/31/2017	7.20	359.77	366.97	

\$359.77

Apply For Third Party Notification By: 12/15/2017

CHECK BOX [] AND RETURN ENTIRE BILL FOR RECEIPT

Bill No. 000751 2017 TOWN & COUNTY TAXES 044200 14.004-1-18.13 RECEIVER'S STUB Freedom Town of: Pay By: 01/31/2017 **Bank Code** 0.00 359.77 359.77 School: Cuba-Rush Cent 02/28/2017 3.60 359.77 363.37 Property Address: East County Line Rd TOTAL TAXES DUE 03/31/2017 7.20 359.77 366.97 \$359.77

Leiffer Ronald C 164 Edison St Lackawanna, NY 14218



* For Fiscal Year 01/01/2017 to 12/31/2017

* Warrant Date 01/01/2017

Bill No. Sequence No.

000752 767

Page No. 1 of 1

MAKE CHECKS PAYABLE TO:

Freedom Tax Collector 1188 Eagle Street POB 89 Sandusky, NY 14133

716-492-0961 ext 1

TO PAY IN PERSON

1188 Eagle St Mon 9:00AM-1PM Wed noon-3PM (Jan only) Thurs 12-3PM (Jan only) & 6-8

Fri 9:00AM-1PM Sat 9:00AM - Noon

Leonard Robert 7026 187th Ave SW Rochester, WA 98579

SWIS S/B/L ADDRESS & LEGAL DESCRIPTION & CK DIGIT

6.004-1-48.4 044200 Address: 832 Hughes Rd Town of: Freedom

School: Yorkshire/pioneer

NYS Tax & Finance School District Code:

210 - 1 Family Res Roll Sect. 1 Parcel Acreage: 4.15

Account No.

Bank Code

CNTY 21,300,484 **Estimated State Aid:**

134.000

100.00

134,000

TOWN 92,000

PROPERTY TAXPAYER'S BILL OF RIGHTS

The Total Assessed Value of this property is:

The Uniform Percentage of Value used to establish assessments in your municipality was:

The assessor estimates the Full Market Value of this property as of July 1, 2015 was:

If you feel your assessment is too high, you have the right to seek a reduction in the future. For further information, please talk to your assessor or go to www.cattco.org/real_property. Please note that the period for filing complaints on the above assessment has passed.

Exemption	<u>Value</u>	Tax Purpose	Full Value Estimate	Exemption	Value	Tax Purpose	Full Value Estimate
------------------	--------------	-------------	---------------------	------------------	-------	-------------	---------------------

PROPERTY TAXES Taxing Purpose	Total Tax Levy	% Change From <u>Prior Year</u>	Taxable Assessed Value or Units	Rates per \$1000 or per Unit	Tax Amount	
County Tax - 2017	54,596,538	2.2	134,000.00	12.854959	1,722.56	
Town Tax - 2017	486,474	0.5	134,000.00	4.152014	556.37	
Arcade Fire TOTAI	45,669	-13.8	134,000.00	.542396	72.68	
If 65 or over, and this is your p	If 65 or over, and this is your primary residence, you may be					
eligible for a Sr. Citizen exemp	tion. You must apply by 3/1.					
For more information, call you	r assessor at 716/492-0961					

Property description(s): 23 06 03

PENALTY SCHEDULE	Penaity/Interest	<u>Amount</u>	Total Due
Due By: 01/31/2017	0.00	2,351.61	2,351.61
02/28/2017	23.52	2,351.61	2,375.13
03/31/2017	47.03	2,351.61	2,398.64

TOTAL TAXES DUE

\$2,351.61

Apply For Third Party Notification By: 12/15/2017

CHECK BOX [] AND RETURN ENTIRE BILL FOR RECEIPT

Bill No. 000752 2017 TOWN & COUNTY TAXES 044200 6.004-1-48.4 RECEIVER'S STUB Freedom Town of: Pay By: 01/31/2017 **Bank Code** 0.00 2.351.61 2,351.61 School: Yorkshire/pioneer 02/28/2017 23.52 2,351.61 2,375.13 Property Address: 832 Hughes Rd TOTAL TAXES DUE 03/31/2017 47.03 2,351.61 2,398.64 \$2,351.61

Leonard Robert 7026 187th Ave SW Rochester, WA 98579



* For Fiscal Year 01/01/2017 to 12/31/2017

* Warrant Date 01/01/2017

Bill No. Sequence No.

2.32

000753

Page No.

768 1 of 1

MAKE CHECKS PAYABLE TO:

Freedom Tax Collector 1188 Eagle Street POB 89 Sandusky, NY 14133

1188 Eagle St Mon 9:00AM-1PM Wed noon-3PM (Jan only) Thurs 12-3PM (Jan only) & 6-8 Fri 9:00AM-1PM 716-492-0961 ext 1 Sat 9:00AM - Noon

> Lester Randy & Susan Patricia Lester 645 Freedom Rd Freedom, NY 14065

SWIS S/B/L ADDRESS & LEGAL DESCRIPTION & CK DIGIT

14.002-3-12.2 044200 Address: 645 Freedom Rd Town of: Freedom

Yorkshire/pioneer School:

NYS Tax & Finance School District Code:

210 - 1 Family Res Roll Sect. 1

Parcel Acreage: Account No.

Bank Code

Estimated State Aid:

CNTY 21,300,484

TOWN 92,000

PROPERTY TAXPAYER'S BILL OF RIGHTS The Total Assessed Value of this property is:

107,200 The Uniform Percentage of Value used to establish assessments in your municipality was: 100.00 The assessor estimates the Full Market Value of this property as of July 1, 2015 was: 107,200

TO PAY IN PERSON

If you feel your assessment is too high, you have the right to seek a reduction in the future. For further information, please talk to your assessor or go to www.cattco.org/real_property. Please note that the period for filing complaints on the above assessment has passed.

For more information, call your assessor at 716/492-0961

Value Tax Purpose Full Value Estimate Value Exemption Exemption Tax Purpose Full Value Estimate

PROPERTY TAX	<u>ES</u>		% Change From	Taxable Assessed Value or Units	Rates per \$1000		
Taxing Purpose		Total Tax Levy	Prior Year		or per Unit	Tax Amount	
County Tax - 2017		54,596,538	2.2	107,200.00	12.854959	1,378.05	
Town Tax - 2017		486,474	0.5	107,200.00	4.152014	445.10	
Arcade Fire	TOTAL	45,669	-13.8	107,200.00	.542396	58.14	
If 65 or over, and th	If 65 or over, and this is your primary residence, you may be						
eligible for a Sr. Cit	tizen exemption.	You must apply by 3/1.					

Property description(s): 21 06 03

PENALTY SCHEDULE	renaity/interest	Amount	1 otai Due
Due By: 01/31/2017	0.00	1,881.29	1,881.29
02/28/2017	18.81	1,881.29	1,900.10
03/31/2017	37.63	1,881.29	1,918.92

TOTAL TAXES DUE

\$1,881.29

Apply For Third Party Notification By: 12/15/2017

CHECK BOX [] AND RETURN ENTIRE BILL FOR RECEIPT

Bill No. 000753 2017 TOWN & COUNTY TAXES 044200 14.002-3-12.2 RECEIVER'S STUB Town of: Freedom Pay By: 01/31/2017 **Bank Code** 0.00 1.881.29 1.881.29 School: Yorkshire/pioneer 02/28/2017 18.81 1,881.29 1,900.10 Property Address: TOTAL TAXES DUE 645 Freedom Rd 03/31/2017 37.63 1.881.29 1,918.92 \$1,881.29

Lester Randy & Susan Patricia Lester 645 Freedom Rd Freedom, NY 14065



* For Fiscal Year 01/01/2017 to 12/31/2017

* Warrant Date 01/01/2017

Bill No. Sequence No.

97.30

000754 769

Page No.

1 of 1

MAKE CHECKS PAYABLE TO:

Freedom Tax Collector 1188 Eagle Street POB 89 Sandusky, NY 14133

716-492-0961 ext 1

TO PAY IN PERSON

1188 Eagle St Mon 9:00AM-1PM Wed noon-3PM (Jan only) Thurs 12-3PM (Jan only) & 6-8

Fri 9:00AM-1PM Sat 9:00AM - Noon

Lewis Living Trust, Mary T

Sanio Paul H

10777 Maple Grove Rd Freedom, NY 14065

SWIS S/B/L ADDRESS & LEGAL DESCRIPTION & CK DIGIT

14.003-1-37.1 044200

Address: Maple Grove Rd

Town of: Freedom

School: Yorkshire/pioneer

NYS Tax & Finance School District Code:

71,700

100.00

322 - Rural vac>10 Roll Sect. 1

Parcel Acreage:

Account No. 0396

Estimated State Aid:

Bank Code

CNTY 21,300,484

TOWN 92,000

PROPERTY TAXPAYER'S BILL OF RIGHTS

The Total Assessed Value of this property is:

on the above assessment has passed.

The Uniform Percentage of Value used to establish assessments in your municipality was:

The assessor estimates the Full Market Value of this property as of July 1, 2015 was: 71,700 If you feel your assessment is too high, you have the right to seek a reduction in the future. For further information, please talk to your assessor or go to www.cattco.org/real_property. Please note that the period for filing complaints

Value Tax Purpose Full Value Estimate Value Exemption Exemption Tax Purpose Full Value Estimate

PROPERTY TAXE	E <u>S</u>		% Change From	Taxable Assessed Value or Units	Rates per \$1000	
Taxing Purpose		Total Tax Levy	Prior Year	Tunuse Tablessed Value of Chills	or per Unit	Tax Amount
County Tax - 2017		54,596,538	2.2	71,700.00	12.854959	921.70
Town Tax - 2017		486,474	0.5	71,700.00	4.152014	297.70
Arcade Fire	TOTAL	45,669	-13.8	71,700.00	.542396	38.89
If 65 or over, and this is your primary residence, you may be						
eligible for a Sr. Citizen exemption. You must apply by 3/1.						
For more information, call your assessor at 716/492-0961						

Property description(s): 04/36 06 04

Penaity/Interest	<u>Amount</u>	<u> 1 otai Due</u>
0.00	1,258.29	1,258.29
12.58	1,258.29	1,270.87
25.17	1,258.29	1,283.46
	0.00 12.58	0.00 1,258.29 12.58 1,258.29

TOTAL TAXES DUE

\$1,258.29

Apply For Third Party Notification By: 12/15/2017

Maple Grove Rd

CHECK BOX [] AND RETURN ENTIRE BILL FOR RECEIPT

2017 TOWN & COUNTY TAXES RECEIVER'S STUB Town of: Freedom Pay By: 01/31/2017 School: Yorkshire/pioneer

02/28/2017 03/31/2017

0.00 1.258.29 12.58 1,258.29 25.17 1,258.29 1,258,29 1,270.87 1,283.46

044200 14.003-1-37.1

000754


Bank Code

Bill No.

TOTAL TAXES DUE \$1,258.29

Lewis Living Trust, Mary T Sanio Paul H 10777 Maple Grove Rd Freedom, NY 14065

Property Address:



* For Fiscal Year 01/01/2017 to 12/31/2017

* Warrant Date 01/01/2017

Bill No. Sequence No.

000755 770

Page No. 1 of 1

MAKE CHECKS PAYABLE TO:

Freedom Tax Collector 1188 Eagle Street POB 89 Sandusky, NY 14133

716-492-0961 ext 1

TO PAY IN PERSON

1188 Eagle St Mon 9:00AM-1PM Wed noon-3PM (Jan only) Thurs 12-3PM (Jan only) & 6-8

Fri 9:00AM-1PM Sat 9:00AM - Noon

Lillenstein Mark A Lillenstein Heinke P PO Box 399 Delevan, NY 14042

SWIS S/B/L ADDRESS & LEGAL DESCRIPTION & CK DIGIT

13.004-1-17.4 044200

Address: 10561 Marble Springs Rd

Town of: Freedom

School: Yorkshire/pioneer

NYS Tax & Finance School District Code:

210 - 1 Family Res Roll Sect. 1 6.60

Parcel Acreage: Account No.

Bank Code

CNTY 21,300,484 **Estimated State Aid:** 112,800

100.00

112,800

TOWN 92,000

PROPERTY TAXPAYER'S BILL OF RIGHTS

The Total Assessed Value of this property is:

The Uniform Percentage of Value used to establish assessments in your municipality was: The assessor estimates the Full Market Value of this property as of July 1, 2015 was:

If you feel your assessment is too high, you have the right to seek a reduction in the future. For further information, please talk to your assessor or go to www.cattco.org/real_property. Please note that the period for filing complaints on the above assessment has passed.

Value Tax Purpose Full Value Estimate Value Exemption Exemption Tax Purpose Full Value Estimate

PROPERTY TAXE Taxing Purpose	<u>S</u>	Total Tax Levy	% Change From Prior Year	Taxable Assessed Value or Units	Rates per \$1000 or per Unit	Tax Amount
Tuxing Turpose		Total Tax Devy	<u> 11101 1 Cu1</u>		or per eme	1 dx / Milount
County Tax - 2017		54,596,538	2.2	112,800.00	12.854959	1,450.04
Town Tax - 2017		486,474	0.5	112,800.00	4.152014	468.35
Delevan Fire	TOTAL	10,000	0.0	112,800.00	.422232	47.63
If 65 or over, and this is your primary residence, you may be						
eligible for a Sr. Citizen exemption. You must apply by 3/1.						
For more information, call your assessor at 716/492-0961						

Property description(s): 27 06 04

PENALT	Y SCHEDULE	Penalty/Interest	<u>Amount</u>	Total Due
Due By:	01/31/2017	0.00	1,966.02	1,966.02
	02/28/2017	19.66	1,966.02	1,985.68
	03/31/2017	39.32	1,966.02	2,005.34

TOTAL TAXES DUE

\$1,966.02

Apply For Third Party Notification By: 12/15/2017

CHECK BOX [] AND RETURN ENTIRE BILL FOR RECEIPT

Bill No. 000755 2017 TOWN & COUNTY TAXES 044200 13.004-1-17.4 RECEIVER'S STUB Freedom Town of: Pay By: 01/31/2017 **Bank Code** 0.00 1,966.02 1,966.02 School: Yorkshire/pioneer 02/28/2017 19.66 1,966.02 1,985.68 Property Address: TOTAL TAXES DUE 10561 Marble Springs Rd 03/31/2017 39.32 1,966.02 2,005.34 \$1,966.02

Lillenstein Mark A Lillenstein Heinke P PO Box 399 Delevan, NY 14042



* For Fiscal Year 01/01/2017 to 12/31/2017

* Warrant Date 01/01/2017

Bill No. Sequence No.

000756 771

ience No. 771 Page No. 1 of 1

MAKE CHECKS PAYABLE TO:

Freedom Tax Collector 1188 Eagle Street POB 89 Sandusky, NY 14133

716-492-0961 ext 1

TO PAY IN PERSON

1188 Eagle St Mon 9:00AM-1PM Wed noon-3PM (Jan only) Thurs 12-3PM (Jan only) & 6-8

Fri 9:00AM-1PM Sat 9:00AM - Noon

Limburg Scott L Limburg Sue A 43 Sadie Lane

Hendersonville, NC 28792

SWIS S/B/L ADDRESS & LEGAL DESCRIPTION & CK DIGIT

044200 14.004-1-14.1

Address: 10843 East County Line Rd

Town of: Freedom

School: Yorkshire/pioneer

NYS Tax & Finance School District Code:

270 - Mfg housing Roll Sect. 1

5.30

Parcel Acreage: Account No. 0441

Account No. 0441

Bank Code

Estimated State Aid: CNTY 21,300,484

24,500

100.00

24,500

TOWN 92,000

PROPERTY TAXPAYER'S BILL OF RIGHTS

The Total Assessed Value of this property is:

The **Uniform Percentage of Value** used to establish assessments in your municipality was:

The assessor estimates the **Full Market Value** of this property **as of July 1, 2015 was:**

If you feel your assessment is too high, you have the right to seek a reduction in the future. For further information, please talk to your assessor or go to www.cattco.org/real_property. Please note that the period for filing complaints

on the above assessment has passed.

For more information, call your assessor at 716/492-0961

Exemption Value Tax Purpose Full Value Estimate **Exemption** Value Tax Purpose Full Value Estimate

PROPERTY TAX Taxing Purpose	<u>ES</u>	Total Tax Levy	% Change From <u>Prior Year</u>	Taxable Assessed Value or Units	Rates per \$1000 or per Unit	Tax Amount
County Tax - 2017		54,596,538	2.2	24,500.00	12.854959	314.95
Town Tax - 2017		486,474	0.5	24,500.00	4.152014	101.72
Arcade Fire	TOTAL	45,669	-13.8	24,500.00	.542396	13.29
If 65 or over, and th	nis is your prima	ary residence, you may be				
eligible for a Sr. Cit	tizen exemption	. You must apply by 3/1.				

Property description(s): 04 06 03

PENALTY SCHEDULE	Penaity/Interest	<u>Amount</u>	Total Due
Due By: 01/31/2017	0.00	429.96	429.96
02/28/2017	4.30	429.96	434.26
03/31/2017	8.60	429.96	438.56

TOTAL TAXES DUE

\$429.96

Apply For Third Party Notification By: 12/15/2017

Taxes paid by _____CA CH

CHECK BOX [] AND RETURN ENTIRE BILL FOR RECEIPT

Bill No. 000756 2017 TOWN & COUNTY TAXES 044200 14.004-1-14.1 RECEIVER'S STUB Town of: Freedom Pay By: 01/31/2017 **Bank Code** 0.00 429.96 429.96 School: Yorkshire/pioneer 02/28/2017 4.30 429.96 434.26 Property Address: 10843 East County Line Rd TOTAL TAXES DUE 03/31/2017 8.60 429.96 438.56 \$429.96

Limburg Scott L Limburg Sue A 43 Sadie Lane Hendersonville, NC 28792



* For Fiscal Year 01/01/2017 to 12/31/2017

* Warrant Date 01/01/2017

Bill No. Sequence No. Page No.

000757 773

1 of 1

MAKE CHECKS PAYABLE TO:

Freedom Tax Collector 1188 Eagle Street POB 89 Sandusky, NY 14133

716-492-0961 ext 1

TO PAY IN PERSON

1188 Eagle St Mon 9:00AM-1PM Wed noon-3PM (Jan only) Thurs 12-3PM (Jan only) & 6-8 Fri 9:00AM-1PM

Sat 9:00AM - Noon

Lindberg Patricia L/U Lindberg Einar Richard 11478 Rte 98 PO Box 133 Sandusky, NY 14133

SWIS S/B/L ADDRESS & LEGAL DESCRIPTION & CK DIGIT

14.005-1-31.1 044200 Address: 11478 Rte 98 Town of: Freedom School:

Yorkshire/pioneer NYS Tax & Finance School District Code:

137,300

100.00

137,300

210 - 1 Family Res Roll Sect. 1 3.64

Parcel Acreage: Account No.

Bank Code

Estimated State Aid:

CNTY 21,300,484

TOWN 92,000

PROPERTY TAXPAYER'S BILL OF RIGHTS

The Total Assessed Value of this property is:

For more information, call your assessor at 716/492-0961

The Uniform Percentage of Value used to establish assessments in your municipality was: The assessor estimates the Full Market Value of this property as of July 1, 2015 was:

If you feel your assessment is too high, you have the right to seek a reduction in the future. For further information, please talk to your assessor or go to www.cattco.org/real_property. Please note that the period for filing complaints on the above assessment has passed.

Value Tax Purpose Exemption Value Tax Purpose Full Value Estimate Exemption Full Value Estimate 20,000 CO/TOWN/SCH Vetcom Cts 20,000 Aged C/t 58.650 COUNTY 58,650 58,650 TOWN 58,650 Aged C/t

PROPERTY TAX	<u>ES</u>		% Change From	Taxable Assessed Value or Units	Rates per \$1000		
Taxing Purpose		Total Tax Levy	Prior Year	Tunuse Tablessed Value of Chills	or per Unit	Tax Amount	
County Tax - 2017		54,596,538	2.2	58,650.00	12.854959	753.94	
Town Tax - 2017		486,474	0.5	58,650.00	4.152014	243.52	
Arcade Fire	TOTAL	45,669	-13.8	137,300.00	.542396	74.47	
Light	TOTAL	2,500	0.0	137,300.00	.249813	34.30	
If 65 or over, and this is your primary residence, you may be							
eligible for a Sr. Citizen exemption. You must apply by 3/1.							

Property description(s): 38 06 03

Penalty/Interest	Amount	<u> 1 otal Due</u>
0.00	1,106.23	1,106.23
11.06	1,106.23	1,117.29
22.12	1,106.23	1,128.35
	0.00 11.06	0.00 1,106.23 11.06 1,106.23

TOTAL TAXES DUE

\$1,106.23

Apply For Third Party Notification By: 12/15/2017

CHECK BOX [] AND RETURN ENTIRE BILL FOR RECEIPT

Bill No. 000757 2017 TOWN & COUNTY TAXES 044200 14.005-1-31.1 RECEIVER'S STUB Town of: Freedom Pay By: 01/31/2017 **Bank Code** 0.00 1.106.23 1.106.23 School: Yorkshire/pioneer 02/28/2017 11.06 1,106.23 1,117.29 Property Address: 11478 Rte 98 TOTAL TAXES DUE 03/31/2017 22.12 1,106.23 1,128.35 \$1,106.23

Lindberg Patricia L/U Lindberg Einar Richard 11478 Rte 98 PO Box 133 Sandusky, NY 14133



* For Fiscal Year 01/01/2017 to 12/31/2017

* Warrant Date 01/01/2017

Bill No. Sequence No.

000758 774

Page No. 1 of 1

MAKE CHECKS PAYABLE TO:

Freedom Tax Collector 1188 Eagle Street POB 89 Sandusky, NY 14133

716-492-0961 ext 1

TO PAY IN PERSON

1188 Eagle St Mon 9:00AM-1PM Wed noon-3PM (Jan only) Thurs 12-3PM (Jan only) & 6-8

Fri 9:00AM-1PM Sat 9:00AM - Noon

Lingenfelter Millie 11300 Maple Grove Rd Freedom, NY 14065

SWIS S/B/L ADDRESS & LEGAL DESCRIPTION & CK DIGIT

14.001-3-31.2 044200

Address: 11300 Maple Grove Rd

Town of: Freedom

School: Yorkshire/pioneer

NYS Tax & Finance School District Code:

99,800

100.00

99,800

210 - 1 Family Res Roll Sect. 1 **Parcel Dimensions:** 170.00 X 200.00

Account No. 0762 **Bank Code** 005

Estimated State Aid:

CNTY 21,300,484

TOWN 92,000

PROPERTY TAXPAYER'S BILL OF RIGHTS

The Total Assessed Value of this property is:

The Uniform Percentage of Value used to establish assessments in your municipality was: The assessor estimates the Full Market Value of this property as of July 1, 2015 was:

If you feel your assessment is too high, you have the right to seek a reduction in the future. For further information, please talk to your assessor or go to www.cattco.org/real_property. Please note that the period for filing complaints on the above assessment has passed.

Exemption	Value	Tax Purpose	Full Value Estimate	Exemption	Value	Tax Purpose	Full Value Estimate
Exchiption	v aruc	Tux Turpose	I dii value Estillate	Excliption	v aruc	Tax Turpose	Tull value Estillate

PROPERTY TAXE	<u>s</u>		% Change From	Taxable Assessed Value or Units	Rates per \$1000	
Taxing Purpose		Total Tax Levy	Prior Year		or per Unit	Tax Amount
County Tax - 2017		54,596,538	2.2	99,800.00	12.854959	1,282.92
Town Tax - 2017		486,474	0.5	99,800.00	4.152014	414.37
Arcade Fire	TOTAL	45,669	-13.8	99,800.00	.542396	54.13
If 65 or over, and this is your primary residence, you may be						
eligible for a Sr. Citi:	zen exemption.	You must apply by 3/1.				
For more information	n call vour asse	essor at 716/492-0961				

Property description(s): 37 06 03

Penaity/Interest	<u>Amount</u>	<u> 1 otai Due</u>
0.00	1,751.42	1,751.42
17.51	1,751.42	1,768.93
35.03	1,751.42	1,786.45
	0.00 17.51	0.00 1,751.42 17.51 1,751.42

TOTAL TAXES DUE

\$1,751.42

Apply For Third Party Notification By: 12/15/2017

CHECK BOX [] AND RETURN ENTIRE BILL FOR RECEIPT

Bill No. 000758 2017 TOWN & COUNTY TAXES 044200 14.001-3-31.2 RECEIVER'S STUB Town of: Freedom Pay By: 01/31/2017 Bank Code 005 0.00 1.751.42 1.751.42 School: Yorkshire/pioneer 02/28/2017 17.51 1,751.42 1,768.93 Property Address: TOTAL TAXES DUE 11300 Maple Grove Rd 35.03 03/31/2017 1,751.42 1,786.45 \$1,751.42

Lingenfelter Millie 11300 Maple Grove Rd Freedom, NY 14065



* For Fiscal Year 01/01/2017 to 12/31/2017

* Warrant Date 01/01/2017

Bill No. Sequence No.

000759 775

Page No.

1 of 1

MAKE CHECKS PAYABLE TO:

Freedom Tax Collector 1188 Eagle Street POB 89 Sandusky, NY 14133

716-492-0961 ext 1

TO PAY IN PERSON

1188 Eagle St Mon 9:00AM-1PM Wed noon-3PM (Jan only) Thurs 12-3PM (Jan only) & 6-8

Fri 9:00AM-1PM Sat 9:00AM - Noon

Lipzin Marvin 2434 Bloomfield Rd Sabastopol, CA 95472

SWIS S/B/L ADDRESS & LEGAL DESCRIPTION & CK DIGIT

6.004-1-17 044200

Address: Scotch/Blooming Hill Rd

Town of: Freedom

School: Yorkshire/pioneer

NYS Tax & Finance School District Code:

6,000

6,000

100.00

314 - Rural vac<10 Roll Sect. 1

Parcel Acreage:

1.00

Account No. 0466

Estimated State Aid:

Bank Code

CNTY 21,300,484

TOWN 92,000

PROPERTY TAXPAYER'S BILL OF RIGHTS

The Total Assessed Value of this property is:

For more information, call your assessor at 716/492-0961

The Uniform Percentage of Value used to establish assessments in your municipality was:

The assessor estimates the Full Market Value of this property as of July 1, 2015 was:

If you feel your assessment is too high, you have the right to seek a reduction in the future. For further information, please talk to your assessor or go to www.cattco.org/real_property. Please note that the period for filing complaints on the above assessment has passed.

Value Tax Purpose Full Value Estimate Value Exemption Exemption Tax Purpose Full Value Estimate

PROPERTY TAXE	<u>S</u>		% Change From	Taxable Assessed Value or Units	Rates per \$1000	
Taxing Purpose		Total Tax Levy	Prior Year		or per Unit	Tax Amount
County Tax - 2017		54,596,538	2.2	6,000.00	12.854959	77.13
Town Tax - 2017		486,474	0.5	6,000.00	4.152014	24.91
Arcade Fire	TOTAL	45,669	-13.8	6,000.00	.542396	3.25
If 65 or over, and this	s is your prima	ry residence, you may be				
eligible for a Sr. Citiz	zen exemption.	You must apply by 3/1.				

Property description(s): 07 06 03 Blooming Hill Sd Lot-12

PENALTY SCHEDULE	renaity/interest	Amount	Total Due
Due By: 01/31/2017	0.00	105.29	105.29
02/28/2017	1.05	105.29	106.34
03/31/2017	2.11	105.29	107.40

TOTAL TAXES DUE

\$105.29

Apply For Third Party Notification By: 12/15/2017

CHECK BOX [] AND RETURN ENTIRE BILL FOR RECEIPT

Bill No. 000759 2017 TOWN & COUNTY TAXES RECEIVER'S STUB 044200 6.004-1-17 Freedom Town of: Pay By: 01/31/2017 **Bank Code** 0.00 105.29 105.29 School: Yorkshire/pioneer 02/28/2017 1.05 105.29 106.34 Property Address: Scotch/Blooming Hill Rd TOTAL TAXES DUE 03/31/2017 105.29 107.40 2.11 \$105.29

Lipzin Marvin 2434 Bloomfield Rd Sabastopol, CA 95472



* For Fiscal Year 01/01/2017 to 12/31/2017

* Warrant Date 01/01/2017

Bill No. Sequence No.

000760

Page No.

776 1 of 1

MAKE CHECKS PAYABLE TO:

Freedom Tax Collector 1188 Eagle Street POB 89 Sandusky, NY 14133

716-492-0961 ext 1

TO PAY IN PERSON 1188 Eagle St Mon 9:00AM-1PM

Wed noon-3PM (Jan only) Thurs 12-3PM (Jan only) & 6-8

Fri 9:00AM-1PM Sat 9:00AM - Noon

Little Jonathan S Little Barbara

37 Diller Dr Orchard Park, NY 14127 SWIS S/B/L ADDRESS & LEGAL DESCRIPTION & CK DIGIT

14.002-1-3.2 044200 Address: North Rd Town of: Freedom

Yorkshire/pioneer School:

NYS Tax & Finance School District Code:

32,100

100.00

32,100

322 - Rural vac>10 Roll Sect. 1

24.75

Parcel Acreage:

Account No. 0750

Estimated State Aid:

Bank Code

CNTY 21,300,484

TOWN 92,000

PROPERTY TAXPAYER'S BILL OF RIGHTS

The Total Assessed Value of this property is:

The Uniform Percentage of Value used to establish assessments in your municipality was:

The assessor estimates the Full Market Value of this property as of July 1, 2015 was:

If you feel your assessment is too high, you have the right to seek a reduction in the future. For further information, please talk to your assessor or go to www.cattco.org/real_property. Please note that the period for filing complaints on the above assessment has passed.

Value Tax Purpose Full Value Estimate Value Exemption Exemption Tax Purpose Full Value Estimate

PROPERTY TAXE	E <u>S</u>		% Change From	Taxable Assessed Value or Units	Rates per \$1000	
Taxing Purpose		Total Tax Levy	Prior Year	Tunus Tabbesseu Vunue of China	or per Unit	Tax Amount
County Tax - 2017		54,596,538	2.2	32,100.00	12.854959	412.64
Town Tax - 2017		486,474	0.5	32,100.00	4.152014	133.28
Arcade Fire	TOTAL	45,669	-13.8	32,100.00	.542396	17.41
If 65 or over, and this is your primary residence, you may be						
eligible for a Sr. Citizen exemption. You must apply by 3/1.						
For more informatio	n, call your asso	essor at 716/492-0961				

Property description(s): 14 06 03

Penalty/Interest	Amount	<u> 1 otal Due</u>
0.00	563.33	563.33
5.63	563.33	568.96
11.27	563.33	574.60
	0.00 5.63	0.00 563.33 5.63 563.33

TOTAL TAXES DUE

\$563.33

Apply For Third Party Notification By: 12/15/2017

CHECK BOX [] AND RETURN ENTIRE BILL FOR RECEIPT

Bill No. 000760 2017 TOWN & COUNTY TAXES 044200 14.002-1-3.2 RECEIVER'S STUB Town of: Freedom Pay By: 01/31/2017 **Bank Code** 0.00 563.33 563.33 School: Yorkshire/pioneer 02/28/2017 5.63 563.33 568.96 Property Address: TOTAL TAXES DUE North Rd 03/31/2017 11.27 574.60 563.33 \$563.33

Little Jonathan S Little Barbara 37 Diller Dr Orchard Park, NY 14127



* For Fiscal Year 01/01/2017 to 12/31/2017

* Warrant Date 01/01/2017

Bill No. Sequence No.

000761 777

1 of 1

Page No.

MAKE CHECKS PAYABLE TO:

Freedom Tax Collector 1188 Eagle Street POB 89 Sandusky, NY 14133

716-492-0961 ext 1

TO PAY IN PERSON

1188 Eagle St Mon 9:00AM-1PM Wed noon-3PM (Jan only) Thurs 12-3PM (Jan only) & 6-8 Fri 9:00AM-1PM

Sat 9:00AM - Noon

Loder William C 11629 North Rd Freedom, NY 14065

SWIS S/B/L ADDRESS & LEGAL DESCRIPTION & CK DIGIT

6.004-1-44.6 044200 Address: 11629 North Rd Town of: Freedom

School: Yorkshire/pioneer

NYS Tax & Finance School District Code:

240 - Rural res Roll Sect. 1

Parcel Acreage: 102.40 Account No. 1484

Bank Code

Estimated State Aid:

CNTY 21,300,484

TOWN 92,000

PROPERTY TAXPAYER'S BILL OF RIGHTS

The Total Assessed Value of this property is:

For more information, call your assessor at 716/492-0961

The Uniform Percentage of Value used to establish assessments in your municipality was: The assessor estimates the Full Market Value of this property as of July 1, 2015 was:

If you feel your assessment is too high, you have the right to seek a reduction in the future. For further information, please talk to your assessor or go to www.cattco.org/real_property. Please note that the period for filing complaints on the above assessment has passed.

Value Tax Purpose Full Value Estimate Exemption

Value Exemption Tax Purpose Full Value Estimate

209,000

100.00

209,000

PROPERTY TAX	<u>ŒS</u>		% Change From	Taxable Assessed Value or Units	Rates per \$1000	
Taxing Purpose		Total Tax Levy	Prior Year		or per Unit	Tax Amount
County Tax - 2017	,	54,596,538	2.2	209,000.00	12.854959	2,686.69
Town Tax - 2017		486,474	0.5	209,000.00	4.152014	867.77
Arcade Fire	TOTAL	45,669	-13.8	209,000.00	.542396	113.36
If 65 or over, and t	his is your prima	ry residence, you may be				
eligible for a Sr. C	itizen exemption	You must apply by 3/1.				

PENALTY SCHEDULE		Penalty/Interest	Amount	Total Due
Due By:	01/31/2017	0.00	3,667.82	3,667.82
	02/28/2017	36.68	3,667.82	3,704.50
	03/31/2017	73.36	3,667.82	3,741.18

TOTAL TAXES DUE

73.36

\$3,667.82

000761

Apply For Third Party Notification By: 12/15/2017

3,741.18

CHECK BOX [] AND RETURN ENTIRE BILL FOR RECEIPT

Bill No. 2017 TOWN & COUNTY TAXES 044200 6.004-1-44.6 RECEIVER'S STUB Town of: Freedom Pay By: 01/31/2017 **Bank Code** 0.00 3,667.82 3,667.82 School: Yorkshire/pioneer 02/28/2017 36.68 3,667.82 3,704.50 Property Address: 11629 North Rd

03/31/2017

Loder William C 11629 North Rd Freedom, NY 14065

3,667.82

TOTAL TAXES DUE \$3,667.82

* For Fiscal Year 01/01/2017 to 12/31/2017

* Warrant Date 01/01/2017

Bill No. Sequence No.

000762

Page No.

778 1 of 1

MAKE CHECKS PAYABLE TO:

Freedom Tax Collector 1188 Eagle Street POB 89 Sandusky, NY 14133

716-492-0961 ext 1

TO PAY IN PERSON

Sat 9:00AM - Noon

1188 Eagle St Mon 9:00AM-1PM Wed noon-3PM (Jan only) Thurs 12-3PM (Jan only) & 6-8 Fri 9:00AM-1PM

Long Joseph D 7 North Shore Dr

SWIS S/B/L ADDRESS & LEGAL DESCRIPTION & CK DIGIT

6.004-1-37.6 044200 Address: Scotch Rd Town of: Freedom

Yorkshire/pioneer School:

NYS Tax & Finance School District Code: 312 - Vac w/imprv Roll Sect. 1

34,200

100.00

34,200

Parcel Dimensions: 530.90 X 0.00

Account No. 1307

Bank Code

Estimated State Aid:

CNTY 21,300,484

TOWN 92,000

PROPERTY TAXPAYER'S BILL OF RIGHTS

Alden, NY 14004

The Total Assessed Value of this property is:

The Uniform Percentage of Value used to establish assessments in your municipality was: The assessor estimates the Full Market Value of this property as of July 1, 2015 was:

If you feel your assessment is too high, you have the right to seek a reduction in the future. For further information, please talk to your assessor or go to www.cattco.org/real_property. Please note that the period for filing complaints

on the above assessment has passed.

Exemption	Value Tax Purpose	Full Value Estimate	Exemption	Value	Tax Purpose	Full Value Estimate
-----------	-------------------	---------------------	-----------	-------	-------------	---------------------

PROPERTY TAXES <u>Taxing Purpose</u>	Total Tax Levy	% Change From <u>Prior Year</u>	Taxable Assessed Value or Units	Rates per \$1000 or per Unit	Tax Amount	
County Tax - 2017	54,596,538	2.2	34,200.00	12.854959	439.64	
Town Tax - 2017	486,474	0.5	34,200.00	4.152014	142.00	
Arcade Fire TOTAL	45,669	-13.8	34,200.00	.542396	18.55	
If 65 or over, and this is your primary residence, you may be						
eligible for a Sr. Citizen exemption. You must apply by 3/1.						
For more information, call your assessor at 716/492-0961						

Property description(s): 06 06 03

Penalty/Interest	<u>Amount</u>	<u> 1 otai Due</u>
0.00	600.19	600.19
6.00	600.19	606.19
12.00	600.19	612.19
	0.00 6.00	0.00 600.19 6.00 600.19

TOTAL TAXES DUE

\$600.19

Apply For Third Party Notification By: 12/15/2017

CHECK BOX [] AND RETURN ENTIRE BILL FOR RECEIPT

Bill No. 000762 2017 TOWN & COUNTY TAXES 044200 6.004-1-37.6 RECEIVER'S STUB Town of: Freedom Pay By: 01/31/2017 **Bank Code** 0.00 600.19 600.19 School: Yorkshire/pioneer 02/28/2017 6.00 600.19 606.19 Property Address: Scotch Rd TOTAL TAXES DUE 03/31/2017 12.00 600.19 612.19 \$600.19

Long Joseph D 7 North Shore Dr Alden, NY 14004



* For Fiscal Year 01/01/2017 to 12/31/2017

* Warrant Date 01/01/2017

Bill No. Sequence No.

000763 779

Page No. 1 of 1

MAKE CHECKS PAYABLE TO:

Freedom Tax Collector 1188 Eagle Street POB 89 Sandusky, NY 14133

716-492-0961 ext 1

TO PAY IN PERSON

1188 Eagle St Mon 9:00AM-1PM Wed noon-3PM (Jan only) Thurs 12-3PM (Jan only) & 6-8

Fri 9:00AM-1PM Sat 9:00AM - Noon

Long Thomas W Long Sandra A 11110 Sandbank Rd Freedom, NY 14065

SWIS S/B/L ADDRESS & LEGAL DESCRIPTION & CK DIGIT

044200 14.001-3-24

Address: 11110 Sandbank Rd

Town of: Freedom

School: Yorkshire/pioneer

NYS Tax & Finance School District Code:

165,500

100.00

165,500

240 - Rural res Roll Sect. 1

Parcel Acreage: 49.66 Account No. 0114 **Bank Code** 017

Estimated State Aid:

CNTY 21,300,484

TOWN 92,000

PROPERTY TAXPAYER'S BILL OF RIGHTS

The Total Assessed Value of this property is:

The Uniform Percentage of Value used to establish assessments in your municipality was: The assessor estimates the Full Market Value of this property as of July 1, 2015 was:

If you feel your assessment is too high, you have the right to seek a reduction in the future. For further information, please talk to your assessor or go to www.cattco.org/real_property. Please note that the period for filing complaints on the above assessment has passed.

Value Tax Purpose Full Value Estimate Value Exemption Exemption Tax Purpose Full Value Estimate

PROPERTY TAXES		% Change From	Taxable Assessed Value or Units	Rates per \$1000	
Taxing Purpose	Total Tax Levy	Prior Year		or per Unit	Tax Amount
County Tax - 2017	54,596,538	2.2	165,500.00	12.854959	2,127.50
Town Tax - 2017	486,474	0.5	165,500.00	4.152014	687.16
Famersville Fire TOTAL	18,920	-6.8	165,500.00	.922197	152.62
If 65 or over, and this is your primary residence, you may be					
eligible for a Sr. Citizen exemption	n. You must apply by 3/1.				
For more information, call your ass	sessor at 716/492-0961				

Property description(s): 29/37 06 03

PENALTY SCHEDULE	Penaity/Interest	<u>Amount</u>	Total Due
Due By: 01/31/2017	0.00	2,967.28	2,967.28
02/28/2017	29.67	2,967.28	2,996.95
03/31/2017	59.35	2,967.28	3,026.63

TOTAL TAXES DUE

\$2,967.28

Apply For Third Party Notification By: 12/15/2017

CHECK BOX [] AND RETURN ENTIRE BILL FOR RECEIPT

Bill No. 000763 2017 TOWN & COUNTY TAXES 044200 RECEIVER'S STUB 14.001-3-24 Town of: Freedom Pay By: 01/31/2017 Bank Code 017 0.00 2,967,28 2,967.28 School: Yorkshire/pioneer 02/28/2017 29.67 2,967.28 2,996.95 Property Address: TOTAL TAXES DUE 11110 Sandbank Rd 03/31/2017 59.35 2,967.28 3,026.63 \$2,967.28

Long Thomas W Long Sandra A 11110 Sandbank Rd Freedom, NY 14065



* For Fiscal Year 01/01/2017 to 12/31/2017

* Warrant Date 01/01/2017

Bill No. Sequence No.

000764

780

Page No. 1 of 1

MAKE CHECKS PAYABLE TO:

Freedom Tax Collector 1188 Eagle Street POB 89 Sandusky, NY 14133

716-492-0961 ext 1

TO PAY IN PERSON

Sat 9:00AM - Noon

1188 Eagle St Mon 9:00AM-1PM Wed noon-3PM (Jan only) Thurs 12-3PM (Jan only) & 6-8 Fri 9:00AM-1PM

Lons, Martha Lons Roy & Rodney 11516 Route 98 Freedom, NY 14065

SWIS S/B/L ADDRESS & LEGAL DESCRIPTION & CK DIGIT

14.005-1-25 044200 Address: 11516 Rte 98 Town of: Freedom

Yorkshire/pioneer School:

NYS Tax & Finance School District Code:

84.500

100.00

84.500

210 - 1 Family Res Roll Sect. 1 **Parcel Dimensions:** 100.00 X 205.00

Account No.

Bank Code

Estimated State Aid:

CNTY 21,300,484

TOWN 92,000

PROPERTY TAXPAYER'S BILL OF RIGHTS

The Total Assessed Value of this property is:

The Uniform Percentage of Value used to establish assessments in your municipality was: The assessor estimates the Full Market Value of this property as of July 1, 2015 was:

If you feel your assessment is too high, you have the right to seek a reduction in the future. For further information, please talk to your assessor or go to www.cattco.org/real_property. Please note that the period for filing complaints on the above assessment has passed.

For more information, call your assessor at 716/492-0961

Exemption	<u>Value</u> <u>Tax Purpose</u>	Full Value Estimate	Exemption	Value	Tax Purpose	Full Value Estimate
Aged C/t/s	42,250 COUNTY	42,250	Aged C/t/s	42,250	O TOWN	42,250

PROPERTY TAXES		% Change From Taxable Assess	Taxable Assessed Value or Units	Rates per \$1000		
Taxing Purpose		Total Tax Levy	Prior Year		or per Unit	Tax Amount
County Tax - 2017		54,596,538	2.2	42,250.00	12.854959	543.12
Town Tax - 2017		486,474	0.5	42,250.00	4.152014	175.42
Arcade Fire	TOTAL	45,669	-13.8	84,500.00	.542396	45.83
Light	TOTAL	2,500	0.0	84,500.00	.249813	21.11
If 65 or over, and this is your primary residence, you may be						
eligible for a Sr. Citizen exemption. You must apply by 3/1.						

Property description(s): 38 06 03

PENALTY SCHEDULE	Penalty/Interest	<u>Amount</u>	Total Due
Due By: 01/31/2017	0.00	785.48	785.48
02/28/2017	7.85	785.48	793.33
03/31/2017	15.71	785.48	801.19

TOTAL TAXES DUE

\$785.48

Apply For Third Party Notification By: 12/15/2017

CHECK BOX [] AND RETURN ENTIRE BILL FOR RECEIPT

Bill No. 000764 2017 TOWN & COUNTY TAXES 044200 14.005-1-25 RECEIVER'S STUB Town of: Freedom Pay By: 01/31/2017 **Bank Code** 0.00 785.48 785.48 School: Yorkshire/pioneer 02/28/2017 7.85 785.48 793.33 Property Address: 11516 Rte 98 TOTAL TAXES DUE 15.71 03/31/2017 785.48 801.19 \$785.48

Lons, Martha Lons Roy & Rodney 11516 Route 98 Freedom, NY 14065



* For Fiscal Year 01/01/2017 to 12/31/2017

* Warrant Date 01/01/2017

Bill No. Sequence No.

000765 781

1 of 1

Page No.

MAKE CHECKS PAYABLE TO:

Freedom Tax Collector 1188 Eagle Street POB 89 Sandusky, NY 14133

716-492-0961 ext 1

TO PAY IN PERSON

1188 Eagle St Mon 9:00AM-1PM Wed noon-3PM (Jan only) Thurs 12-3PM (Jan only) & 6-8

Fri 9:00AM-1PM Sat 9:00AM - Noon

Lounsbury Jeanne V 11355 Rte 98 Freedom, NY 14065 SWIS S/B/L ADDRESS & LEGAL DESCRIPTION & CK DIGIT

14.001-1-17 044200 Address: 11355 Rte 98 Town of: Freedom

School: Yorkshire/pioneer

NYS Tax & Finance School District Code:

95,800

100.00

95,800

210 - 1 Family Res Roll Sect. 1 Parcel Acreage: 8.85

Account No.

Bank Code

Estimated State Aid:

CNTY 21,300,484

TOWN 92,000

PROPERTY TAXPAYER'S BILL OF RIGHTS

The Total Assessed Value of this property is:

For more information, call your assessor at 716/492-0961

The Uniform Percentage of Value used to establish assessments in your municipality was: The assessor estimates the Full Market Value of this property as of July 1, 2015 was:

If you feel your assessment is too high, you have the right to seek a reduction in the future. For further information, please talk to your assessor or go to www.cattco.org/real_property. Please note that the period for filing complaints on the above assessment has passed.

Value Tax Purpose Full Value Estimate Value Tax Purpose Exemption Exemption Full Value Estimate Aged C/t 47,900 COUNTY 47,900 TOWN 47,900 Aged C/t 47,900

PROPERTY TAX	<u>ES</u>		% Change From	Taxable Assessed Value or Units	Rates per \$1000	
Taxing Purpose		Total Tax Levy	Prior Year		<u>or per Unit</u>	Tax Amount
County Tax - 2017		54,596,538	2.2	47,900.00	12.854959	615.75
Town Tax - 2017		486,474	0.5	47,900.00	4.152014	198.88
Arcade Fire	TOTAL	45,669	-13.8	95,800.00	.542396	51.96
Light	TOTAL	2,500	0.0	95,800.00	.249813	23.93
If 65 or over, and this is your primary residence, you may be						
eligible for a Sr. Citizen exemption. You must apply by 3/1.						

Property description(s): 37/38 06 03

PENALTY SCHEDULE	Penaity/Interest	<u>Amount</u>	Total Due
Due By: 01/31/2017	0.00	890.52	890.52
02/28/2017	8.91	890.52	899.43
03/31/2017	17.81	890.52	908.33

TOTAL TAXES DUE

\$890.52

Apply For Third Party Notification By: 12/15/2017

CHECK BOX [] AND RETURN ENTIRE BILL FOR RECEIPT

Bill No. 2017 TOWN & COUNTY TAXES 000765 044200 RECEIVER'S STUB 14.001-1-17 Freedom Town of: 890.52 Bank Code Pay By: 01/31/2017 0.00 890.52 School: Yorkshire/pioneer 02/28/2017 8.91 890.52 899.43 Property Address: 11355 Rte 98 TOTAL TAXES DUE 890.52 908.33 03/31/2017 17.81 \$890.52

Lounsbury Jeanne V 11355 Rte 98 Freedom, NY 14065



* For Fiscal Year 01/01/2017 to 12/31/2017

* Warrant Date 01/01/2017

Bill No. Sequence No.

Page No.

000766

782 1 of 1

MAKE CHECKS PAYABLE TO:

Freedom Tax Collector 1188 Eagle Street POB 89 Sandusky, NY 14133

716-492-0961 ext 1

Exemption

TO PAY IN PERSON

1188 Eagle St Mon 9:00AM-1PM Wed noon-3PM (Jan only) Thurs 12-3PM (Jan only) & 6-8 Fri 9:00AM-1PM

Sat 9:00AM - Noon

Lounsbury Jeanne V Lounsbury James B 11355 Rte 98 Freedom, NY 14065 SWIS S/B/L ADDRESS & LEGAL DESCRIPTION & CK DIGIT

14.005-2-15 044200

Address: Rte 98 Town of: Freedom

School: Yorkshire/pioneer

NYS Tax & Finance School District Code:

314 - Rural vac<10 Roll Sect. 1 **Parcel Dimensions:** 47.00 X 82.00

Account No.

Bank Code

Value

CNTY 21,300,484

Full Value Estimate

TOWN 92,000

Estimated State Aid:

PROPERTY TAXPAYER'S BILL OF RIGHTS The Total Assessed Value of this property is:

The Uniform Percentage of Value used to establish assessments in your municipality was: The assessor estimates the Full Market Value of this property as of July 1, 2015 was:

Tax Purpose

If you feel your assessment is too high, you have the right to seek a reduction in the future. For further information, please talk to your assessor or go to www.cattco.org/real_property. Please note that the period for filing complaints

Full Value Estimate

on the above assessment has passed.

Value

200 100.00

200

Tax Purpose

.249813

PROPERTY TAX Taxing Purpose	<u>ES</u>	Total Tax Levy	% Change From <u>Prior Year</u>	Taxable Assessed Value or Units	Rates per \$1000 or per Unit	Tax Amount
County Tax - 2017		54,596,538	2.2	200.00	12.854959	2.57
Town Tax - 2017		486,474	0.5	200.00	4.152014	0.83
Arcade Fire	TOTAL	45,669	-13.8	200.00	.542396	0.11

0.0

TOTAL Arcade Fire 45,669 TOTAL Light 2,500 If 65 or over, and this is your primary residence, you may be eligible for a Sr. Citizen exemption. You must apply by 3/1. For more information, call your assessor at 716/492-0961

Property description(s): 37 06 03

Penalty/Interest	<u>Amount</u>	Total Due
0.00	3.56	3.56
0.04	3.56	3.60
0.07	3.56	3.63
	0.00 0.04	0.00 3.56 0.04 3.56

TOTAL TAXES DUE

Exemption

200.00

\$3.56

000766

\$3.56

14.005-2-15

0.05

Apply For Third Party Notification By: 12/15/2017

Freedom

Rte 98

Yorkshire/pioneer

CHECK BOX [] AND RETURN ENTIRE BILL FOR RECEIPT

2017 TOWN & COUNTY TAXES RECEIVER'S STUB

Pay By: 01/31/2017 0.00 3.56 3.56 02/28/2017 0.04 3.56 3.60 03/31/2017 0.07 3.56 3.63

Lounsbury Jeanne V Lounsbury James B 11355 Rte 98 Freedom, NY 14065

Town of:

School:

Property Address:

TOTAL TAXES DUE

Bill No.

044200

Bank Code

* For Fiscal Year 01/01/2017 to 12/31/2017

* Warrant Date 01/01/2017

Bill No. Sequence No.

000767

Page No. 1 of 1

783

MAKE CHECKS PAYABLE TO:

Freedom Tax Collector 1188 Eagle Street POB 89 Sandusky, NY 14133

716-492-0961 ext 1

TO PAY IN PERSON

1188 Eagle St Mon 9:00AM-1PM Wed noon-3PM (Jan only) Thurs 12-3PM (Jan only) & 6-8 Fri 9:00AM-1PM

Sat 9:00AM - Noon

Lounsbury Russell Lounsbury Lisa 1412 Eagle St Arcade, NY 14009

SWIS S/B/L ADDRESS & LEGAL DESCRIPTION & CK DIGIT

14.005-1-38 044200 Address: 1412 Eagle St Town of: Freedom

School: Yorkshire/pioneer

NYS Tax & Finance School District Code:

81.300

210 - 1 Family Res Roll Sect. 1 **Parcel Dimensions:** 52.00 X 260.00

Account No.

Bank Code

Estimated State Aid:

CNTY 21,300,484

TOWN 92,000

PROPERTY TAXPAYER'S BILL OF RIGHTS

The Total Assessed Value of this property is:

For more information, call your assessor at 716/492-0961

The Uniform Percentage of Value used to establish assessments in your municipality was: 100.00 The assessor estimates the Full Market Value of this property as of July 1, 2015 was: 81.300

If you feel your assessment is too high, you have the right to seek a reduction in the future. For further information, please talk to your assessor or go to www.cattco.org/real_property. Please note that the period for filing complaints on the above assessment has passed.

Value Tax Purpose Full Value Estimate Value Exemption Exemption Tax Purpose Full Value Estimate

PROPERTY TAX	ES		% Change From	Taxable Assessed Value or Units	Rates per \$1000	
Taxing Purpose		Total Tax Levy	Prior Year		<u>or per Unit</u>	Tax Amount
County Tax - 2017		54,596,538	2.2	81,300.00	12.854959	1,045.11
Town Tax - 2017		486,474	0.5	81,300.00	4.152014	337.56
Arcade Fire	TOTAL	45,669	-13.8	81,300.00	.542396	44.10
Light	TOTAL	2,500	0.0	81,300.00	.249813	20.31
If 65 or over, and this is your primary residence, you may be						
eligible for a Sr. Citizen exemption. You must apply by 3/1.						

Property description(s): 38 06 03

PENALTY	SCHEDULE	Penaity/Interest	<u>Amount</u>	Total Due
Due By: 0	01/31/2017	0.00	1,447.08	1,447.08
C	02/28/2017	14.47	1,447.08	1,461.55
C	03/31/2017	28.94	1,447.08	1,476.02

TOTAL TAXES DUE

\$1,447.08

Apply For Third Party Notification By: 12/15/2017

CHECK BOX [] AND RETURN ENTIRE BILL FOR RECEIPT

Bill No. 2017 TOWN & COUNTY TAXES 000767 044200 RECEIVER'S STUB 14.005-1-38 Freedom Town of: Pay By: 01/31/2017 **Bank Code** 0.00 1,447.08 1,447.08 School: Yorkshire/pioneer 02/28/2017 14.47 1,447.08 1,461.55 Property Address: TOTAL TAXES DUE 1412 Eagle St 03/31/2017 28.94 1.447.08 1,476.02 \$1,447.08

Lounsbury Russell Lounsbury Lisa 1412 Eagle St Arcade, NY 14009



* For Fiscal Year 01/01/2017 to 12/31/2017

MAKE CHECKS PAYABLE TO:

* Warrant Date 01/01/2017

Bill No. Sequence No.

000768

784

Page No. 1 of 1

TO PAY IN PERSON

Sat 9:00AM - Noon

Freedom Tax Collector 1188 Eagle Street POB 89 Sandusky, NY 14133

716-492-0961 ext 1

1188 Eagle St Mon 9:00AM-1PM Wed noon-3PM (Jan only) Thurs 12-3PM (Jan only) & 6-8 Fri 9:00AM-1PM

Town of: Freedom

044200

Address:

School: Yorkshire/pioneer

14.003-1-12.3

NYS Tax & Finance School District Code: Roll Sect. 1

SWIS S/B/L ADDRESS & LEGAL DESCRIPTION & CK DIGIT

10630 Galen Hill Rd

312 - Vac w/imprv Parcel Acreage: 8.74

25,400

100.00

25,400

Account No.

Estimated State Aid:

Bank Code

CNTY 21,300,484 TOWN 92,000

34 Bittersweet Ln Orchard Park, NY 14217

PROPERTY TAXPAYER'S BILL OF RIGHTS

Lubstorf Diana J

The Total Assessed Value of this property is:

The Uniform Percentage of Value used to establish assessments in your municipality was: The assessor estimates the Full Market Value of this property as of July 1, 2015 was:

If you feel your assessment is too high, you have the right to seek a reduction in the future. For further information, please talk to your assessor or go to www.cattco.org/real_property. Please note that the period for filing complaints on the above assessment has passed.

Value Tax Purpose Full Value Estimate Value Exemption Exemption Tax Purpose Full Value Estimate

PROPERTY TAXES	<u>S</u>		% Change From	Taxable Assessed Value or Units	Rates per \$1000	
Taxing Purpose		Total Tax Levy	Prior Year		or per Unit	Tax Amount
County Tax - 2017		54,596,538	2.2	25,400.00	12.854959	326.52
Town Tax - 2017		486,474	0.5	25,400.00	4.152014	105.46
Famersville Fire	TOTAL	18,920	-6.8	25,400.00	.922197	23.42
If 65 or over, and this is your primary residence, you may be						
eligible for a Sr. Citizen exemption. You must apply by 3/1.						
For more information, call your assessor at 716/492-0961						

Property description(s): 27 06 03

Penalty/Interest	<u>Amount</u>	Total Due
0.00	455.40	455.40
4.55	455.40	459.95
9.11	455.40	464.51
	0.00 4.55	0.00 455.40 4.55 455.40

TOTAL TAXES DUE

\$455,40

Apply For Third Party Notification By: 12/15/2017

CHECK BOX [] AND RETURN ENTIRE BILL FOR RECEIPT

Bill No. 2017 TOWN & COUNTY TAXES 000768 044200 14.003-1-12.3 RECEIVER'S STUB Freedom Town of: Pay By: 01/31/2017 **Bank Code** 0.00 455.40 455.40 School: Yorkshire/pioneer 02/28/2017 4.55 455.40 459.95 Property Address: 10630 Galen Hill Rd TOTAL TAXES DUE 03/31/2017 9.11 455.40 464.51 \$455.40

Lubstorf Diana J 34 Bittersweet Ln Orchard Park, NY 14217



* For Fiscal Year 01/01/2017 to 12/31/2017

* Warrant Date 01/01/2017

Bill No. Sequence No.

000769

Page No.

785

1 of 1

MAKE CHECKS PAYABLE TO:

Freedom Tax Collector 1188 Eagle Street POB 89

716-492-0961 ext 1

Sandusky, NY 14133

TO PAY IN PERSON

1188 Eagle St Mon 9:00AM-1PM Wed noon-3PM (Jan only) Thurs 12-3PM (Jan only) & 6-8 Fri 9:00AM-1PM

Sat 9:00AM - Noon

Lubstorf Garv W Lubstorf Diana J 34 Bittersweet Ln Orchard Park, NY 14127

SWIS S/B/L ADDRESS & LEGAL DESCRIPTION & CK DIGIT

14.003-1-12.4 044200 Address: Galen Hill Rd Town of: Freedom

Yorkshire/pioneer School:

NYS Tax & Finance School District Code:

314 - Rural vac<10 Roll Sect. 1 Parcel Acreage: 2.91

Account No.

Bank Code

Estimated State Aid:

CNTY 21,300,484

TOWN 92,000

PROPERTY TAXPAYER'S BILL OF RIGHTS The Total Assessed Value of this property is:

For more information, call your assessor at 716/492-0961

11,200 The Uniform Percentage of Value used to establish assessments in your municipality was: 100.00 The assessor estimates the Full Market Value of this property as of July 1, 2015 was: 11,200

If you feel your assessment is too high, you have the right to seek a reduction in the future. For further information, please talk to your assessor or go to www.cattco.org/real_property. Please note that the period for filing complaints on the above assessment has passed.

Value Tax Purpose Full Value Estimate Value Exemption Exemption Tax Purpose Full Value Estimate

PROPERTY TAXES Taxing Purpose	<u> </u>	Total Tax Levy	% Change From <u>Prior Year</u>	Taxable Assessed Value or Units	Rates per \$1000 or per Unit	Tax Amount
County Tax - 2017		54,596,538	2.2	11,200.00	12.854959	143.98
Town Tax - 2017		486,474	0.5	11,200.00	4.152014	46.50
Famersville Fire	TOTAL	18,920	-6.8	11,200.00	.922197	10.33
If 65 or over, and this is your primary residence, you may be						
eligible for a Sr. Citizen exemption. You must apply by 3/1.						

Property description(s): 27 06 03

PENALI	Y SCHEDULE	Penalty/Interest	<u>Amount</u>	Total Due
Due By:	01/31/2017	0.00	200.81	200.81
	02/28/2017	2.01	200.81	202.82
	03/31/2017	4.02	200.81	204.83

TOTAL TAXES DUE

\$200.81

Apply For Third Party Notification By: 12/15/2017

CHECK BOX [] AND RETURN ENTIRE BILL FOR RECEIPT

Bill No. 000769 2017 TOWN & COUNTY TAXES 044200 14.003-1-12.4 RECEIVER'S STUB Town of: Freedom Pay By: 01/31/2017 **Bank Code** 0.00 200.81 200.81 School: Yorkshire/pioneer 02/28/2017 2.01 200.81 202.82 Property Address: Galen Hill Rd TOTAL TAXES DUE 03/31/2017 4.02 200.81 204.83 \$200.81

Lubstorf Gary W Lubstorf Diana J 34 Bittersweet Ln Orchard Park, NY 14127



* For Fiscal Year 01/01/2017 to 12/31/2017

* Warrant Date 01/01/2017

Bill No. Sequence No.

000770 786

Page No. 1 of 1

MAKE CHECKS PAYABLE TO:

Freedom Tax Collector 1188 Eagle Street POB 89 Sandusky, NY 14133

716-492-0961 ext 1

TO PAY IN PERSON

1188 Eagle St Mon 9:00AM-1PM Wed noon-3PM (Jan only) Thurs 12-3PM (Jan only) & 6-8

Fri 9:00AM-1PM Sat 9:00AM - Noon

Ludwig Daniel P. Miller Jessica 1559 Green Rd Freedom, NY 14065 SWIS S/B/L ADDRESS & LEGAL DESCRIPTION & CK DIGIT

14.001-1-5.2 044200 Address: 1559 Green Rd Town of: Freedom

Yorkshire/pioneer School:

NYS Tax & Finance School District Code:

131.900

100.00

131.900

210 - 1 Family Res Roll Sect. 1 4.98

Parcel Acreage: Account No.

Bank Code

Estimated State Aid:

CNTY 21,300,484

TOWN 92,000

PROPERTY TAXPAYER'S BILL OF RIGHTS

The Total Assessed Value of this property is:

The Uniform Percentage of Value used to establish assessments in your municipality was: The assessor estimates the Full Market Value of this property as of July 1, 2015 was:

If you feel your assessment is too high, you have the right to seek a reduction in the future. For further information, please talk to your assessor or go to www.cattco.org/real_property. Please note that the period for filing complaints on the above assessment has passed.

Value Tax Purpose Full Value Estimate Value Exemption Exemption Tax Purpose Full Value Estimate

PROPERTY TAXE Taxing Purpose	<u>ES</u>	Total Tax Levy	% Change From Prior Year	Taxable Assessed Value or Units	Rates per \$1000 or per Unit	Tax Amount
Ct T 2017		54 50C 529	2.2	121 000 00	12.054050	1.605.57
County Tax - 2017		54,596,538	2.2	131,900.00	12.854959	1,695.57
Town Tax - 2017		486,474	0.5	131,900.00	4.152014	547.65
Arcade Fire	TOTAL	45,669	-13.8	131,900.00	.542396	71.54
If 65 or over, and this is your primary residence, you may be						
eligible for a Sr. Citizen exemption. You must apply by 3/1.						
For more information, call your assessor at 716/492-0961						

Property description(s): 06 06 03

renaity/interest	Amount	1 otal Due
0.00	2,314.76	2,314.76
23.15	2,314.76	2,337.91
46.30	2,314.76	2,361.06
	23.15	0.00 2,314.76 23.15 2,314.76

TOTAL TAXES DUE

\$2,314.76

Apply For Third Party Notification By: 12/15/2017

CHECK BOX [] AND RETURN ENTIRE BILL FOR RECEIPT

Bill No. 2017 TOWN & COUNTY TAXES 000770 044200 14.001-1-5.2 RECEIVER'S STUB Town of: Freedom Pay By: 01/31/2017 **Bank Code** 0.00 2,314,76 2,314,76 School: Yorkshire/pioneer 02/28/2017 23.15 2,314.76 2,337.91 Property Address: 1559 Green Rd TOTAL TAXES DUE 03/31/2017 46.30 2,314.76 2,361.06 \$2,314.76

Ludwig Daniel P. Miller Jessica 1559 Green Rd Freedom, NY 14065



* For Fiscal Year 01/01/2017 to 12/31/2017

* Warrant Date 01/01/2017

Bill No. Sequence No.

000771 787

Page No.

1 of 1

MAKE CHECKS PAYABLE TO:

Freedom Tax Collector 1188 Eagle Street POB 89 Sandusky, NY 14133

716-492-0961 ext 1

TO PAY IN PERSON

Sat 9:00AM - Noon

1188 Eagle St Mon 9:00AM-1PM Wed noon-3PM (Jan only) Thurs 12-3PM (Jan only) & 6-8 Fri 9:00AM-1PM

Lund Clifford D Lund Stacey R PO Box 204 Sandusky, NY 14133 SWIS S/B/L ADDRESS & LEGAL DESCRIPTION & CK DIGIT

14.005-1-55 044200

Address: 11461 Mutton Hollow Rd

Town of: Freedom

School: Yorkshire/pioneer

NYS Tax & Finance School District Code:

103,100

100.00

103,100

210 - 1 Family Res Roll Sect. 1 **Parcel Dimensions:** 155.00 X 270.00

Account No. 0355 017 **Bank Code**

Estimated State Aid:

CNTY 21,300,484

TOWN 92,000

PROPERTY TAXPAYER'S BILL OF RIGHTS

The Total Assessed Value of this property is:

The Uniform Percentage of Value used to establish assessments in your municipality was: The assessor estimates the Full Market Value of this property as of July 1, 2015 was:

If you feel your assessment is too high, you have the right to seek a reduction in the future. For further information, please talk to your assessor or go to www.cattco.org/real_property. Please note that the period for filing complaints on the above assessment has passed.

For more information, call your assessor at 716/492-0961

Value Tax Purpose Full Value Estimate Value Exemption Exemption Tax Purpose Full Value Estimate

PROPERTY TAXES		% Change From Taxable Assessed Value or Units		Rates per \$1000		
Taxing Purpose		Total Tax Levy	Prior Year		or per Unit	Tax Amount
County Tax - 2017		54,596,538	2.2	103,100.00	12.854959	1,325.35
Town Tax - 2017		486,474	0.5	103,100.00	4.152014	428.07
Arcade Fire	TOTAL	45,669	-13.8	103,100.00	.542396	55.92
If 65 or over, and this is your primary residence, you may be						
eligible for a Sr. Citizen exemption. You must apply by 3/1.						

Property description(s): 38 06 03

PENALTY SCHEDULE	Penaity/Interest	<u>Amount</u>	Total Due
Due By: 01/31/2017	0.00	1,809.34	1,809.34
02/28/2017	18.09	1,809.34	1,827.43
03/31/2017	36.19	1,809.34	1,845.53

TOTAL TAXES DUE


\$1,809.34

Apply For Third Party Notification By: 12/15/2017

CHECK BOX [] AND RETURN ENTIRE BILL FOR RECEIPT

Bill No. 000771 2017 TOWN & COUNTY TAXES 044200 14.005-1-55 RECEIVER'S STUB Town of: Freedom Pay By: 01/31/2017 Bank Code 017 0.00 1.809.34 1.809.34 School: Yorkshire/pioneer 02/28/2017 18.09 1,809.34 1,827.43 Property Address: TOTAL TAXES DUE 11461 Mutton Hollow Rd 03/31/2017 1,809.34 1,845.53 36.19 \$1,809.34

Lund Clifford D Lund Stacev R PO Box 204 Sandusky, NY 14133



* For Fiscal Year 01/01/2017 to 12/31/2017

* Warrant Date 01/01/2017

Bill No. Sequence No.

000772

Page No.

788

1 of 1

MAKE CHECKS PAYABLE TO:

Freedom Tax Collector 1188 Eagle Street POB 89 Sandusky, NY 14133

716-492-0961 ext 1

TO PAY IN PERSON

Sat 9:00AM - Noon

1188 Eagle St Mon 9:00AM-1PM Wed noon-3PM (Jan only) Thurs 12-3PM (Jan only) & 6-8 Fri 9:00AM-1PM

Lunz Jaqueline R 11247 Scotch Rd Freedom, NY 14065

SWIS S/B/L ADDRESS & LEGAL DESCRIPTION & CK DIGIT

14.002-2-37.2 044200 Address: 11247 Scotch Rd Town of: Freedom

Yorkshire/pioneer School:

NYS Tax & Finance School District Code: 210 - 1 Family Res Roll Sect. 1

Parcel Acreage: 3.20

92,000

100.00

92,000

Account No.

Bank Code

Estimated State Aid:

CNTY 21,300,484

TOWN 92,000

PROPERTY TAXPAYER'S BILL OF RIGHTS

The Total Assessed Value of this property is:

For more information, call your assessor at 716/492-0961

The Uniform Percentage of Value used to establish assessments in your municipality was: The assessor estimates the Full Market Value of this property as of July 1, 2015 was:

If you feel your assessment is too high, you have the right to seek a reduction in the future. For further information, please talk to your assessor or go to www.cattco.org/real_property. Please note that the period for filing complaints on the above assessment has passed.

Value Tax Purpose Full Value Estimate Value Tax Purpose Exemption Exemption Full Value Estimate Aged C/t/s 46,000 COUNTY 46,000 TOWN 46,000 Aged C/t/s 46,000

PROPERTY TAX Taxing Purpose	<u>XES</u>	Total Tax Levy	% Change From <u>Prior Year</u>	Taxable Assessed Value or Units	Rates per \$1000 or per Unit	Tax Amount
County Tax - 2017	7	54,596,538	2.2	46,000.00	12.854959	591.33
Town Tax - 2017		486,474	0.5	46,000.00	4.152014	190.99
Arcade Fire	TOTAL	45,669	-13.8	92,000.00	.542396	49.90
If 65 or over, and this is your primary residence, you may be						
eligible for a Sr. Citizen exemption. You must apply by 3/1.						

Property description(s): 05 06 03 Ff 217.60

Penaity/Interest	Amount	<u> 1 otai Due</u>
0.00	832.22	832.22
8.32	832.22	840.54
16.64	832.22	848.86
	0.00 8.32	0.00 832.22 8.32 832.22

TOTAL TAXES DUE

\$832.22

Apply For Third Party Notification By: 12/15/2017

CHECK BOX [] AND RETURN ENTIRE BILL FOR RECEIPT

Bill No. 000772 2017 TOWN & COUNTY TAXES 044200 14.002-2-37.2 RECEIVER'S STUB Town of: Freedom Pay By: 01/31/2017 **Bank Code** 0.00 832.22 832.22 School: Yorkshire/pioneer 02/28/2017 8.32 832.22 840.54 Property Address: 11247 Scotch Rd TOTAL TAXES DUE 848.86 03/31/2017 832.22 16.64 \$832.22

Lunz Jaqueline R 11247 Scotch Rd Freedom, NY 14065



* For Fiscal Year 01/01/2017 to 12/31/2017

* Warrant Date 01/01/2017

Bill No. Sequence No.

000773 789

Page No. 1 of 1

MAKE CHECKS PAYABLE TO:

Freedom Tax Collector 1188 Eagle Street POB 89 Sandusky, NY 14133

716-492-0961 ext 1

TO PAY IN PERSON

Sat 9:00AM - Noon

1188 Eagle St Mon 9:00AM-1PM Wed noon-3PM (Jan only) Thurs 12-3PM (Jan only) & 6-8 Fri 9:00AM-1PM

Lyday Flora Lyday John 11181 Scotch Rd Freedom, NY 14065

SWIS S/B/L ADDRESS & LEGAL DESCRIPTION & CK DIGIT

044200 14.002-2-34 Address: 11181 Scotch Rd Town of: Freedom

School: Yorkshire/pioneer

NYS Tax & Finance School District Code:

113,700

100.00

113,700

283 - Res w/Comuse Roll Sect. 1 4.95

Parcel Acreage: Account No.

Bank Code

Estimated State Aid:

CNTY 21,300,484

TOWN 92,000

PROPERTY TAXPAYER'S BILL OF RIGHTS

The Total Assessed Value of this property is:

The Uniform Percentage of Value used to establish assessments in your municipality was: The assessor estimates the Full Market Value of this property as of July 1, 2015 was:

If you feel your assessment is too high, you have the right to seek a reduction in the future. For further information, please talk to your assessor or go to www.cattco.org/real_property. Please note that the period for filing complaints on the above assessment has passed.

Value Tax Purpose Full Value Estimate Value Exemption Exemption Tax Purpose Full Value Estimate

PROPERTY TAXES		% Change From	Taxable Assessed Value or Units	Rates per \$1000	
Taxing Purpose	Total Tax Levy	Prior Year		or per Unit	Tax Amount
County Tax - 2017	54,596,538	2.2	113,700.00	12.854959	1,461.61
Town Tax - 2017	486,474	0.5	113,700.00	4.152014	472.08
Arcade Fire TOTAL	45,669	-13.8	113,700.00	.542396	61.67
If 65 or over, and this is your primary residence, you may be					
eligible for a Sr. Citizen exemption	n. You must apply by 3/1.				
For more information, call your as	sessor at 716/492-0961				

Property description(s): 05 06 03

Penalty/Interest	Amount	<u> 1 otal Due</u>
0.00	1,995.36	1,995.36
19.95	1,995.36	2,015.31
39.91	1,995.36	2,035.27
	19.95	0.00 1,995.36 19.95 1,995.36

TOTAL TAXES DUE

\$1,995.36

Apply For Third Party Notification By: 12/15/2017

CHECK BOX [] AND RETURN ENTIRE BILL FOR RECEIPT

Bill No. 2017 TOWN & COUNTY TAXES 000773 044200 RECEIVER'S STUB 14.002-2-34 Town of: Freedom Pay By: 01/31/2017 **Bank Code** 0.00 1.995.36 1.995.36 School: Yorkshire/pioneer 02/28/2017 19.95 1,995.36 2,015.31 Property Address: 11181 Scotch Rd TOTAL TAXES DUE 03/31/2017 39.91 1,995.36 2,035.27 \$1,995.36

Lyday Flora Lyday John 11181 Scotch Rd Freedom, NY 14065



* For Fiscal Year 01/01/2017 to 12/31/2017

* Warrant Date 01/01/2017

Bill No. Sequence No. Page No. 000774 790

790 1 of 1

MAKE CHECKS PAYABLE TO:

Freedom Tax Collector 1188 Eagle Street POB 89 Sandusky, NY 14133

716-492-0961 ext 1

TO PAY IN PERSON

1188 Eagle St Mon 9:00AM-1PM Wed noon-3PM (Jan only) Thurs 12-3PM (Jan only) & 6-8 Fri 9:00AM-1PM

Sat 9:00AM - Noon

Lyday John P. Lyday Sheri L. 11877 Cadwell Rd Bliss, NY 14024

SWIS S/B/L ADDRESS & LEGAL DESCRIPTION & CK DIGIT

044200 6.004-1-4.21 Address: 433 Bray Rd Freedom

School: Yorkshire/pioneer

NYS Tax & Finance School District Code:

23,400

100.00

23,400

270 - Mfg housing Roll Sect. 1
Parcel Acreage: 1.70

Account No. 1257

Bank Code

Estimated State Aid:

CNTY 21,300,484

TOWN 92,000

PROPERTY TAXPAYER'S BILL OF RIGHTS

The Total Assessed Value of this property is:
The **Uniform Percentage of Value** used to establish assessments in your municipality was:

The assessor estimates the **Full Market Value** of this property **as of July 1, 2015 was:**

If you feel your assessment is too high, you have the right to seek a reduction in the future. For further information, please talk to your assessor or go to www.cattco.org/real_property. Please note that the period for filing complaints on the above assessment has passed.

Exemption Value Tax Purpose Full Value Estimate Exemption Value Tax Purpose Full Value Estimate

PROPERTY TAX	ES		% Change From	Taxable Assessed Value or Units	Rates per \$1000	
Taxing Purpose		Total Tax Levy	Prior Year		<u>or per Unit</u>	Tax Amount
County Tax - 2017		54,596,538	2.2	23,400.00	12.854959	300.81
Town Tax - 2017		486,474	0.5	23,400.00	4.152014	97.16
School Relevy						347.80
Arcade Fire	TOTAL	45,669	-13.8	23,400.00	.542396	12.69
If 65 or over, and this is your primary residence, you may be						
eligible for a Sr. Citizen exemption. You must apply by 3/1.						
For more information, call your assessor at 716/492-0961						

Property description(s): 16 06 03

PENALTY SCHEDULE	Penalty/Interest	<u>Amount</u>	Total Due
Due By: 01/31/2017	0.00	758.46	758.46
02/28/2017	7.58	758.46	766.04
03/31/2017	15.17	758.46	773.63

TOTAL TAXES DUE

\$758.46

Apply For Third Party Notification By: 12/15/2017

Taxes paid by _____CA CH

CHECK BOX [] AND RETURN ENTIRE BILL FOR RECEIPT

Bill No. 000774 2017 TOWN & COUNTY TAXES 044200 6.004-1-4.21 RECEIVER'S STUB Freedom Town of: Pay By: 01/31/2017 **Bank Code** 0.00 758.46 758.46 School: Yorkshire/pioneer 02/28/2017 7.58 758.46 766.04 Property Address: 433 Bray Rd TOTAL TAXES DUE 03/31/2017 15.17 758.46 773.63 \$758.46

Lyday John P. Lyday Sheri L. 11877 Cadwell Rd Bliss, NY 14024



* For Fiscal Year 01/01/2017 to 12/31/2017

* Warrant Date 01/01/2017

Bill No. Sequence No.

000775 791

Page No. 1 of 1

MAKE CHECKS PAYABLE TO:

Freedom Tax Collector 1188 Eagle Street POB 89 Sandusky, NY 14133

716-492-0961 ext 1

TO PAY IN PERSON

1188 Eagle St Mon 9:00AM-1PM Wed noon-3PM (Jan only) Thurs 12-3PM (Jan only) & 6-8

Fri 9:00AM-1PM Sat 9:00AM - Noon

Lvon Mark W Lyon Donna M 10662 Crystal Lake Rd Farmersville Sta, NY 14060

SWIS S/B/L ADDRESS & LEGAL DESCRIPTION & CK DIGIT

14.019-1-4 044200

Address: 10662 Crystal Lake Rd

Town of: Freedom

School: Yorkshire/pioneer

NYS Tax & Finance School District Code:

58,000

210 - 1 Family Res Roll Sect. 1 **Parcel Dimensions:**

Account No.

33.00 X 220.00

Bank Code

Estimated State Aid:

CNTY 21,300,484

TOWN 92,000

PROPERTY TAXPAYER'S BILL OF RIGHTS

The Total Assessed Value of this property is:

The Uniform Percentage of Value used to establish assessments in your municipality was: 100.00 The assessor estimates the Full Market Value of this property as of July 1, 2015 was: 58,000

If you feel your assessment is too high, you have the right to seek a reduction in the future. For further information, please talk to your assessor or go to www.cattco.org/real_property. Please note that the period for filing complaints on the above assessment has passed.

Exemption	<u>Value</u>	Tax Purpose	Full Value Estimate	Exemption	<u>Value</u>	Tax Purpose	Full Value Estimate
-----------	--------------	-------------	---------------------	------------------	--------------	-------------	---------------------

PROPERTY TAXES	<u>S</u>		% Change From	Taxable Assessed Value or Units	Rates per \$1000		
Taxing Purpose		Total Tax Levy	Prior Year		or per Unit	Tax Amount	
County Tax - 2017		54,596,538	2.2	58,000.00	12.854959	745.59	
Town Tax - 2017		486,474	0.5	58,000.00	4.152014	240.82	
School Relevy						423.81	
Famersville Fire	TOTAL	18,920	-6.8	58,000.00	.922197	53.49	
If 65 or over, and this is your primary residence, you may be							
eligible for a Sr. Citizen exemption. You must apply by 3/1.							
For more information	For more information, call your assessor at 716/492-0961						

Taxes from one or more prior levies remain due and owing. For payment information contact the County Treasurers

Office at 716/701-3296 or 716/938-2290.

CONTINUED FAILURE TO PAY ALL OF THE TAXES LEVIED AGAINST THE

PROPERTY WILL RESULT IN THE LOSS OF YOUR PROPERTY.

Property description(s): 19 06 03

PENALTY SCHEDULE	Penalty/Interest	Amount	Total Due	TOTAL TAVECDUE
Due By: 01/31/2017	0.00	1,463.71	1,463.71	TOTAL TAXES DUE
02/28/2017	14.64	1,463.71	1,478.35	
03/31/2017	29.27	1,463.71	1,492.98	

\$1,463.71

000775

Bill No.

** Prior Taxes Due **

Apply For Third Party Notification By: 12/15/2017



CHECK BOX [] AND RETURN ENTIRE BILL FOR RECEIPT

2017 TOWN & COUNTY TAXES 044200 RECEIVER'S STUB 14.019-1-4 Town of: Freedom Pay By: 01/31/2017 **Bank Code** 0.00 1,463,71 1,463.71 School: Yorkshire/pioneer 02/28/2017 14.64 1,463.71 1,478.35 Property Address: 10662 Crystal Lake Rd TOTAL TAXES DUE 03/31/2017 29.27 1,463.71 1,492.98 \$1,463.71

Lyon Mark W Lyon Donna M 10662 Crystal Lake Rd Farmersville Sta, NY 14060



* For Fiscal Year 01/01/2017 to 12/31/2017

* Warrant Date 01/01/2017

Bill No. Sequence No.

Page No.

000776

792

1 of 1

SWIS S/B/L ADDRESS & LEGAL DESCRIPTION & CK DIGIT

MAKE CHECKS PAYABLE TO:

Freedom Tax Collector 1188 Eagle Street POB 89 Sandusky, NY 14133

716-492-0961 ext 1

TO PAY IN PERSON

1188 Eagle St Mon 9:00AM-1PM Wed noon-3PM (Jan only) Thurs 12-3PM (Jan only) & 6-8

Fri 9:00AM-1PM Sat 9:00AM - Noon

Lvon Thomas R 28 Carla Ln

West Seneca, NY 14224

044200 14.002-1-2.1 Address: 11515 North Rd Town of: Freedom

Yorkshire/pioneer School:

NYS Tax & Finance School District Code:

270 - Mfg housing Roll Sect. 1

36.15

Parcel Acreage:

Account No.

Bank Code

CNTY 21,300,484 **Estimated State Aid:** 40,000

100.00

40,000

TOWN 92,000

PROPERTY TAXPAYER'S BILL OF RIGHTS

The Total Assessed Value of this property is:

The Uniform Percentage of Value used to establish assessments in your municipality was: The assessor estimates the Full Market Value of this property as of July 1, 2015 was:

If you feel your assessment is too high, you have the right to seek a reduction in the future. For further information, please talk to your assessor or go to www.cattco.org/real_property. Please note that the period for filing complaints on the above assessment has passed.

Value Tax Purpose Full Value Estimate Value Exemption Exemption Tax Purpose Full Value Estimate

PROPERTY TAXE	E <u>S</u>		% Change From	Taxable Assessed Value or Units	Rates per \$1000	
Taxing Purpose		Total Tax Levy	Prior Year	Tunuse Tablessed Value of Chills	or per Unit	Tax Amount
County Tax - 2017		54,596,538	2.2	40,000.00	12.854959	514.20
Town Tax - 2017		486,474	0.5	40,000.00	4.152014	166.08
Arcade Fire	TOTAL	45,669	-13.8	40,000.00	.542396	21.70
If 65 or over, and this is your primary residence, you may be						
eligible for a Sr. Citizen exemption. You must apply by 3/1.						
For more information, call your assessor at 716/492-0961						

Property description(s): 14 06 03

PENALTY SCHEDU	LE <u>Penaity/Interest</u>	<u>Amount</u>	Total Due
Due By: 01/31/2017	0.00	701.98	701.98
02/28/2017	7.02	701.98	709.00
03/31/2017	14.04	701.98	716.02

TOTAL TAXES DUE

\$701.98

Apply For Third Party Notification By: 12/15/2017

CHECK BOX [] AND RETURN ENTIRE BILL FOR RECEIPT

Bill No. 2017 TOWN & COUNTY TAXES 000776 044200 14.002-1-2.1 RECEIVER'S STUB Town of: Freedom Pay By: 01/31/2017 Bank Code 0.00 701.98 701.98 School: Yorkshire/pioneer 02/28/2017 7.02 701.98 709.00 Property Address: 11515 North Rd TOTAL TAXES DUE 03/31/2017 14.04 701.98 716.02 \$701.98

Lyon Thomas R 28 Carla Ln West Seneca, NY 14224

* For Fiscal Year 01/01/2017 to 12/31/2017

* Warrant Date 01/01/2017

Bill No. Sequence No.

2.30

000777 793 1 of 1

Page No.

MAKE CHECKS PAYABLE TO:

Freedom Tax Collector 1188 Eagle Street POB 89 Sandusky, NY 14133

716-492-0961 ext 1

TO PAY IN PERSON

Sat 9:00AM - Noon

1188 Eagle St Mon 9:00AM-1PM Wed noon-3PM (Jan only) Thurs 12-3PM (Jan only) & 6-8 Fri 9:00AM-1PM

Macri Nicholas D Lawrence (L/U) Jack 5 Dallas Rd Buffalo, NY 14220 SWIS S/B/L ADDRESS & LEGAL DESCRIPTION & CK DIGIT

044200 14.001-2-16

Address: 1269 Eagle St (Off)

Town of: Freedom

School: Yorkshire/pioneer

NYS Tax & Finance School District Code:

260 - Seasonal res Roll Sect. 1

Parcel Acreage:

Account No. 0524

Bank Code

Estimated State Aid: CNTY 21,300,484

66,300

100.00

66,300

TOWN 92,000

PROPERTY TAXPAYER'S BILL OF RIGHTS

The Total Assessed Value of this property is:

For more information, call your assessor at 716/492-0961

The Uniform Percentage of Value used to establish assessments in your municipality was:

The assessor estimates the Full Market Value of this property as of July 1, 2015 was:

If you feel your assessment is too high, you have the right to seek a reduction in the future. For further information, please talk to your assessor or go to www.cattco.org/real_property. Please note that the period for filing complaints on the above assessment has passed.

Exemption Value Tax Purpose Full Value Estimate Exemption Value Tax Purpose Full Value Estimate

PROPERTY TAX Taxing Purpose	<u>XES</u>	Total Tax Levy	% Change From <u>Prior Year</u>	Taxable Assessed Value or Units	Rates per \$1000 or per Unit	Tax Amount
County Tax - 2017	7	54,596,538	2.2	66,300.00	12.854959	852.28
Town Tax - 2017		486,474	0.5	66,300.00	4.152014	275.28
Arcade Fire	TOTAL	45,669	-13.8	66,300.00	.542396	35.96
If 65 or over, and this is your primary residence, you may be						
eligible for a Sr. C	Citizen exemption	You must apply by 3/1.				

Property description(s): 38 06 03

PENALTY SCHEDULE	renaity/interest	Amount	Total Due
Due By: 01/31/2017	0.00	1,163.52	1,163.52
02/28/2017	11.64	1,163.52	1,175.16
03/31/2017	23.27	1,163.52	1,186.79

TOTAL TAXES DUE

\$1,163.52

Apply For Third Party Notification By: 12/15/2017

Taxes paid by _____CA CH

CHECK BOX [] AND RETURN ENTIRE BILL FOR RECEIPT

Bill No. 000777 2017 TOWN & COUNTY TAXES 044200 RECEIVER'S STUB 14.001-2-16 Town of: Freedom Pay By: 01/31/2017 **Bank Code** 0.00 1.163.52 1.163.52 School: Yorkshire/pioneer 02/28/2017 11.64 1,163.52 1,175.16 Property Address: 1269 Eagle St (Off) TOTAL TAXES DUE 03/31/2017 1,163.52 1,186.79 23.27 \$1,163.52

Macri Nicholas D Lawrence (L/U) Jack 5 Dallas Rd Buffalo, NY 14220



* For Fiscal Year 01/01/2017 to 12/31/2017

* Warrant Date 01/01/2017

Bill No. Sequence No.

000778

Page No. 1 of 1

794

MAKE CHECKS PAYABLE TO:

Freedom Tax Collector 1188 Eagle Street POB 89 Sandusky, NY 14133

716-492-0961 ext 1

TO PAY IN PERSON

Sat 9:00AM - Noon

1188 Eagle St Mon 9:00AM-1PM Wed noon-3PM (Jan only) Thurs 12-3PM (Jan only) & 6-8 Fri 9:00AM-1PM

Macri Nicholas D. Macri Judith A. Jack Lawrence PO Box 67

Yorkshire, NY 14173

SWIS S/B/L ADDRESS & LEGAL DESCRIPTION & CK DIGIT

044200 14.001-2-17 Address: Eagle St Town of: Freedom

School: Yorkshire/pioneer

NYS Tax & Finance School District Code:

322 - Rural vac>10 Roll Sect. 1 Parcel Acreage: 57.07

51.500

100.00

51.500

Account No.

Bank Code

Estimated State Aid:

CNTY 21,300,484

TOWN 92,000

PROPERTY TAXPAYER'S BILL OF RIGHTS

The Total Assessed Value of this property is: The Uniform Percentage of Value used to establish assessments in your municipality was:

For more information, call your assessor at 716/492-0961

The assessor estimates the Full Market Value of this property as of July 1, 2015 was:

If you feel your assessment is too high, you have the right to seek a reduction in the future. For further information, please talk to your assessor or go to www.cattco.org/real_property. Please note that the period for filing complaints on the above assessment has passed.

Value Tax Purpose Full Value Estimate Value Exemption Exemption Tax Purpose Full Value Estimate

PROPERTY TAX Taxing Purpose	<u>ES</u>	Total Tax Levy	% Change From <u>Prior Year</u>	Taxable Assessed Value or Units	Rates per \$1000 or per Unit	Tax Amount
County Tax - 2017		54,596,538	2.2	51,500.00	12.854959	662.03
Town Tax - 2017		486,474	0.5	51,500.00	4.152014	213.83
Arcade Fire	TOTAL	45,669	-13.8	51,500.00	.542396	27.93
If 65 or over, and this is your primary residence, you may be						
eligible for a Sr. Cit	tizen exemption	. You must apply by 3/1.				

Property description(s): 38 06 03

E <u>Penaity/Interest</u>	Amount	<u> 1 otai Due</u>
0.00	903.79	903.79
9.04	903.79	912.83
18.08	903.79	921.87
	0.00 9.04	0.00 903.79 9.04 903.79

TOTAL TAXES DUE

\$903.79

CHECK BOX [] AND RETURN ENTIRE BILL FOR RECEIPT

Bill No. 2017 TOWN & COUNTY TAXES 000778 044200 14.001-2-17 RECEIVER'S STUB Town of: Freedom Pay By: 01/31/2017 **Bank Code** 0.00 903.79 903.79 School: Yorkshire/pioneer 02/28/2017 9.04 903.79 912.83 Property Address: TOTAL TAXES DUE Eagle St 03/31/2017 18.08 903.79 921.87 \$903.79

Macri Nicholas D. Macri Judith A. Jack Lawrence PO Box 67 Yorkshire, NY 14173



Apply For Third Party Notification By: 12/15/2017

* For Fiscal Year 01/01/2017 to 12/31/2017

* Warrant Date 01/01/2017

Bill No. Sequence No.

000779 795

nence No. 795 Page No. 1 of 1

MAKE CHECKS PAYABLE TO:

Freedom Tax Collector 1188 Eagle Street POB 89 Sandusky, NY 14133

716-492-0961 ext 1

TO PAY IN PERSON

Sat 9:00AM - Noon

1188 Eagle St Mon 9:00AM-1PM Wed noon-3PM (Jan only) Thurs 12-3PM (Jan only) & 6-8 Fri 9:00AM-1PM

Magdic Gordimir L 2056 Edmunds Rd Freedom, NY 14065

SWIS S/B/L ADDRESS & LEGAL DESCRIPTION & CK DIGIT

044200 13.004-1-5.2 Address: 2056 Edmunds Rd

Town of: Freedom

School: Yorkshire/pioneer

NYS Tax & Finance School District Code:

195,000

100.00

195,000

240 - Rural res Roll Sect. 1

Parcel Acreage: 49.45

Account No. 0047

Bank Code

Estimated State Aid:

CNTY 21,300,484

TOWN 92,000

PROPERTY TAXPAYER'S BILL OF RIGHTS

The Total Assessed Value of this property is:

For more information, call your assessor at 716/492-0961

The **Uniform Percentage of Value** used to establish assessments in your municipality was:

The assessor estimates the **Full Market Value** of this property **as of July 1, 2015 was:**

If you feel your assessment is too high, you have the right to seek a reduction in the future. For further information, please talk to your assessor or go to www.cattco.org/real_property. Please note that the period for filing complaints on the above assessment has passed.

<u>Exemption</u> <u>Value</u> <u>Tax Purpose</u> <u>Full Value Estimate</u> <u>Exemption</u> <u>Value</u> <u>Tax Purpose</u> <u>Full Value Estimate</u>

PROPERTY TAXES Taxing Purpose		Total Tax Levy	% Change From <u>Prior Year</u>	Taxable Assessed Value or Units	Rates per \$1000 or per Unit	Tax Amount
County Tax - 2017		54,596,538	2.2	195,000.00	12.854959	2,506.72
Town Tax - 2017		486,474	0.5	195,000.00	4.152014	809.64
Arcade Fire	TOTAL	45,669	-13.8	195,000.00	.542396	105.77
If 65 or over, and this is your primary residence, you may be						
eligible for a Sr. Citizen exemption. You must apply by 3/1.						

Property description(s): 12 06 04

PENALTY SCHEDULE	renaity/interest	Amount	1 otal Due
Due By: 01/31/2017	0.00	3,422.13	3,422.13
02/28/2017	34.22	3,422.13	3,456.35
03/31/2017	68.44	3,422.13	3,490.57

TOTAL TAXES DUE

\$3,422.13

Apply For Third Party Notification By: 12/15/2017

Taxes paid by _____CA CI

CHECK BOX [] AND RETURN ENTIRE BILL FOR RECEIPT

Bill No. 000779 2017 TOWN & COUNTY TAXES 044200 13.004-1-5.2 RECEIVER'S STUB Town of: Freedom Pay By: 01/31/2017 **Bank Code** 0.00 3,422,13 3,422,13 School: Yorkshire/pioneer 02/28/2017 34.22 3,422.13 3,456.35 Property Address: 2056 Edmunds Rd TOTAL TAXES DUE 03/31/2017 68.44 3,422.13 3,490.57 \$3,422.13

Magdic Gordimir L 2056 Edmunds Rd Freedom, NY 14065



* For Fiscal Year 01/01/2017 to 12/31/2017

* Warrant Date 01/01/2017

Bill No. Sequence No.

Page No.

000780

796 1 of 1

MAKE CHECKS PAYABLE TO:

Freedom Tax Collector 1188 Eagle Street POB 89 Sandusky, NY 14133

716-492-0961 ext 1

TO PAY IN PERSON

1188 Eagle St Mon 9:00AM-1PM Wed noon-3PM (Jan only) Thurs 12-3PM (Jan only) & 6-8

Fri 9:00AM-1PM Sat 9:00AM - Noon

Mahiques Diane M 11676 Sparks Rd Freedom, NY 14065 SWIS S/B/L ADDRESS & LEGAL DESCRIPTION & CK DIGIT

23.002-1-2 044200

Address: 10396 Osmun Rd

Town of: Freedom

School: Yorkshire/pioneer

NYS Tax & Finance School District Code:

46,600

100.00

46,600

210 - 1 Family Res Roll Sect. 1

Parcel Acreage: 4.85 Account No. 0448 **Bank Code** 017

Estimated State Aid:

CNTY 21,300,484

TOWN 92,000

PROPERTY TAXPAYER'S BILL OF RIGHTS

The Total Assessed Value of this property is:

The Uniform Percentage of Value used to establish assessments in your municipality was: The assessor estimates the Full Market Value of this property as of July 1, 2015 was:

If you feel your assessment is too high, you have the right to seek a reduction in the future. For further information, please talk to your assessor or go to www.cattco.org/real_property. Please note that the period for filing complaints on the above assessment has passed.

For more information, call your assessor at 716/492-0961

Value Tax Purpose Full Value Estimate Value Exemption Exemption Tax Purpose Full Value Estimate

PROPERTY TAXES Taxing Purpose	Total '	Tax Levv	% Change From Prior Year	Taxable Assessed Value or Units	Rates per \$1000 or per Unit	Tax Amount
County Tax - 2017	5	54,596,538	2.2	46,600.00	12.854959	599.04
Town Tax - 2017		486,474	0.5	46,600.00	4.152014	193.48
Famersville Fire T	TOTAL	18,920	-6.8	46,600.00	.922197	42.97
If 65 or over, and this is your primary residence, you may be						
eligible for a Sr. Citizen exemption. You must apply by 3/1.						

Property description(s): 10 06 03

PENALTY SCHEDULE	Penalty/Interest	Amount	Total Due
Due By: 01/31/2017	0.00	835.49	835.49
02/28/2017	8.35	835.49	843.84
03/31/2017	16.71	835.49	852.20

TOTAL TAXES DUE

\$835,49

Apply For Third Party Notification By: 12/15/2017

CHECK BOX [] AND RETURN ENTIRE BILL FOR RECEIPT

Bill No. 000780 2017 TOWN & COUNTY TAXES 044200 RECEIVER'S STUB 23.002-1-2 Town of: Freedom Pay By: 01/31/2017 Bank Code 017 0.00 835.49 835.49 School: Yorkshire/pioneer 02/28/2017 8.35 835.49 843.84 Property Address: 10396 Osmun Rd TOTAL TAXES DUE 03/31/2017 16.71 835.49 852.20 \$835.49

Mahiques Diane M 11676 Sparks Rd Freedom, NY 14065



* For Fiscal Year 01/01/2017 to 12/31/2017

* Warrant Date 01/01/2017

Bill No. Sequence No.

000781 797

Page No.

1 of 1

MAKE CHECKS PAYABLE TO:

Freedom Tax Collector 1188 Eagle Street POB 89 Sandusky, NY 14133

716-492-0961 ext 1

TO PAY IN PERSON

Sat 9:00AM - Noon

1188 Eagle St Mon 9:00AM-1PM Wed noon-3PM (Jan only) Thurs 12-3PM (Jan only) & 6-8 Fri 9:00AM-1PM

Mahiques Joseph Martin M Ellis PO Box 224 Sandusky, NY 14133

SWIS S/B/L ADDRESS & LEGAL DESCRIPTION & CK DIGIT

6.003-2-7 044200 Address: 11693 Rte 98 Town of: Freedom

Yorkshire/pioneer School:

NYS Tax & Finance School District Code:

19,000

100.00

270 - Mfg housing Roll Sect. 1 **Parcel Dimensions:** 100.00 X 431.70

Account No.

Bank Code

Estimated State Aid:

CNTY 21,300,484

TOWN 92,000

PROPERTY TAXPAYER'S BILL OF RIGHTS

The Total Assessed Value of this property is:

The Uniform Percentage of Value used to establish assessments in your municipality was:

The assessor estimates the Full Market Value of this property as of July 1, 2015 was: 19,000 If you feel your assessment is too high, you have the right to seek a reduction in the future. For further information, please talk to your assessor or go to www.cattco.org/real_property. Please note that the period for filing complaints

on the above assessment has passed.

Value Tax Purpose Full Value Estimate Value Exemption Exemption Tax Purpose Full Value Estimate

PROPERTY TAXES Taxing Purpose	Total Tax Levy	% Change From <u>Prior Year</u>	Taxable Assessed Value or Units	Rates per \$1000 or per Unit	Tax Amount	
County Tax - 2017	54,596,538	2.2	19,000.00	12.854959	244.24	
Town Tax - 2017	486,474	0.5	19,000.00	4.152014	78.89	
School Relevy					4.84	
Arcade Fire TOTAL	45,669	-13.8	19,000.00	.542396	10.31	
If 65 or over, and this is your primary residence, you may be						

eligible for a Sr. Citizen exemption. You must apply by 3/1. For more information, call your assessor at 716/492-0961 Taxes from one or more prior levies remain due and owing. For payment information contact the County Treasurers

Office at 716/701-3296 or 716/938-2290.

CONTINUED FAILURE TO PAY ALL OF THE TAXES LEVIED AGAINST THE

PROPERTY WILL RESULT IN THE LOSS OF YOUR PROPERTY.

Property description(s): 07 06 04

PENALTY SCHEDULE	Penaity/Interest	<u>Amount</u>	Total Due
Due By: 01/31/2017	0.00	338.28	338.28
02/28/2017	3.38	338.28	341.66
03/31/2017	6.77	338.28	345.05

TOTAL TAXES DUE

\$338.28

Apply For Third Party Notification By: 12/15/2017

CHECK BOX [] AND RETURN ENTIRE BILL FOR RECEIPT

2017 TOWN & COUNTY TAXES RECEIVER'S STUB 044200 Town of: Freedom Pay By: 01/31/2017 **Bank Code** 0.00 338.28 338.28 School: Yorkshire/pioneer 02/28/2017 3.38 338.28 341.66 Property Address: 11693 Rte 98 03/31/2017 6.77 338.28 345.05

Mahiques Joseph Martin M Ellis PO Box 224 Sandusky, NY 14133



Bill No. 000781 6.003-2-7

TOTAL TAXES DUE \$338.28

** Prior Taxes Due **

* For Fiscal Year 01/01/2017 to 12/31/2017

* Warrant Date 01/01/2017

Bill No. Sequence No.

000782

Page No. 1 of 1

798

MAKE CHECKS PAYABLE TO:

Freedom Tax Collector 1188 Eagle Street POB 89 Sandusky, NY 14133

716-492-0961 ext 1

TO PAY IN PERSON

1188 Eagle St Mon 9:00AM-1PM Wed noon-3PM (Jan only) Thurs 12-3PM (Jan only) & 6-8

Fri 9:00AM-1PM Sat 9:00AM - Noon

Mahigues Robert 11676 Sparks Rd Freedom, NY 14065 SWIS S/B/L ADDRESS & LEGAL DESCRIPTION & CK DIGIT

044200 6.003-3-11.1 Address: Sparks Rd Town of: Freedom

School: Yorkshire/pioneer

NYS Tax & Finance School District Code:

10,200

100.00

10,200

314 - Rural vac<10 Roll Sect. 1 Parcel Acreage: 2.30

Account No.

Bank Code

Estimated State Aid:

CNTY 21,300,484

TOWN 92,000

PROPERTY TAXPAYER'S BILL OF RIGHTS

The Total Assessed Value of this property is:

The Uniform Percentage of Value used to establish assessments in your municipality was: The assessor estimates the Full Market Value of this property as of July 1, 2015 was:

If you feel your assessment is too high, you have the right to seek a reduction in the future. For further information, please talk to your assessor or go to www.cattco.org/real_property. Please note that the period for filing complaints on the above assessment has passed.

Value Tax Purpose Full Value Estimate Value Exemption Exemption Tax Purpose Full Value Estimate

PROPERTY TAXES Taxing Purpose	<u>S</u>	Total Tax Levy	% Change From <u>Prior Year</u>	Taxable Assessed Value or Units	Rates per \$1000 or per Unit	Tax Amount
County Tax - 2017		54,596,538	2.2	10,200.00	12.854959	131.12
Town Tax - 2017		486,474	0.5	10,200.00	4.152014	42.35
Arcade Fire	TOTAL	45,669	-13.8	10,200.00	.542396	5.53
If 65 or over, and this is your primary residence, you may be						
eligible for a Sr. Citizen exemption. You must apply by 3/1.						
For more information, call your assessor at 716/492-0961						

Property description(s): 39 06 03

PENALTY SCHEDULE	Penaity/Interest	<u>Amount</u>	Total Due
Due By: 01/31/2017	0.00	179.00	179.00
02/28/2017	1.79	179.00	180.79
03/31/2017	3.58	179.00	182.58

TOTAL TAXES DUE

\$179.00

Apply For Third Party Notification By: 12/15/2017

CHECK BOX [] AND RETURN ENTIRE BILL FOR RECEIPT

Bill No. 000782 2017 TOWN & COUNTY TAXES 044200 6.003-3-11.1 RECEIVER'S STUB Town of: Freedom Pay By: 01/31/2017 **Bank Code** 0.00 179.00 179.00 School: Yorkshire/pioneer 02/28/2017 1.79 179.00 180.79 Property Address: TOTAL TAXES DUE Sparks Rd 03/31/2017 3.58 179.00 182.58 \$179.00

Mahiques Robert 11676 Sparks Rd Freedom, NY 14065



* For Fiscal Year 01/01/2017 to 12/31/2017

* Warrant Date 01/01/2017

Bill No. Sequence No.

000783 799

nence No. 799
Page No. 1 of 1

MAKE CHECKS PAYABLE TO:

Freedom Tax Collector 1188 Eagle Street POB 89 Sandusky, NY 14133

716-492-0961 ext 1

TO PAY IN PERSON

Sat 9:00AM - Noon

1188 Eagle St Mon 9:00AM-1PM Wed noon-3PM (Jan only) Thurs 12-3PM (Jan only) & 6-8 Fri 9:00AM-1PM

Mahiques Robert E Mahiques Diane M 11676 Sparks Rd Freedom, NY 14065

SWIS S/B/L ADDRESS & LEGAL DESCRIPTION & CK DIGIT

044200 6.003-3-11.7 Address: 11676 Sparks Rd **Town of:** Freedom

School: Yorkshire/pioneer

NYS Tax & Finance School District Code:

270 - Mfg housing Roll Sect. 1

90,000

100.00

90,000

Parcel Acreage: 18.75

Account No. 1393

Bank Code

Estimated State Aid: CNTY 21,300,484

TOWN 92,000

PROPERTY TAXPAYER'S BILL OF RIGHTS

The Total Assessed Value of this property is:

For more information, call your assessor at 716/492-0961

The Uniform Percentage of Value used to establish assessments in your municipality was:
The assessor estimates the Full Market Value of this property as of July 1, 2015 was:

If you feel your assessment is too high, you have the right to seek a reduction in the future. For further information, please talk to your assessor or go to www.cattco.org/real_property. Please note that the period for filing complaints on the above assessment has passed.

Exemption Value Tax Purpose Full Value Estimate Exemption Value Tax Purpose Full Value Estimate

PROPERTY TAXES Taxing Purpose	<u> </u>	Total Tax Levy	% Change From <u>Prior Year</u>	Taxable Assessed Value or Units	Rates per \$1000 or per Unit	Tax Amount
County Tax - 2017		54,596,538	2.2	90,000.00	12.854959	1,156.95
Town Tax - 2017		486,474	0.5	90,000.00	4.152014	373.68
Arcade Fire	TOTAL	45,669	-13.8	90,000.00	.542396	48.82
If 65 or over, and this is your primary residence, you may be						
eligible for a Sr. Citizen exemption. You must apply by 3/1.						

Property description(s): 39 6 3

Penalty/Interest	<u>Amount</u>	Total Due
0.00	1,579.45	1,579.45
15.79	1,579.45	1,595.24
31.59	1,579.45	1,611.04
	0.00 15.79	0.00 1,579.45 15.79 1,579.45

TOTAL TAXES DUE

\$1,579.45

Apply For Third Party Notification By: 12/15/2017

Taxes paid by _____CA CH

CHECK BOX [] AND RETURN ENTIRE BILL FOR RECEIPT

Bill No. 000783 2017 TOWN & COUNTY TAXES 044200 6.003-3-11.7 RECEIVER'S STUB Town of: Freedom Pay By: 01/31/2017 **Bank Code** 0.00 1.579.45 1,579.45 School: Yorkshire/pioneer 02/28/2017 15.79 1,579.45 1,595.24 Property Address: TOTAL TAXES DUE 11676 Sparks Rd 03/31/2017 31.59 1,579.45 1,611.04 \$1,579.45

Mahiques Robert E Mahiques Diane M 11676 Sparks Rd Freedom, NY 14065



* For Fiscal Year 01/01/2017 to 12/31/2017

* Warrant Date 01/01/2017

Bill No. Sequence No.

000784 800

Roll Sect. 1

nence No. 800 Page No. 1 of 1

MAKE CHECKS PAYABLE TO:

Freedom Tax Collector 1188 Eagle Street POB 89 Sandusky, NY 14133

716-492-0961 ext 1

TO PAY IN PERSON

1188 Eagle St Mon 9:00AM-1PM Wed noon-3PM (Jan only) Thurs 12-3PM (Jan only) & 6-8 Fri 9:00AM-1PM

Fri 9:00AM-1PM Sat 9:00AM - Noon

Makowski David J Makowski Nancy A 708 Eagle St Arcade, NY 14009

SWIS S/B/L ADDRESS & LEGAL DESCRIPTION & CK DIGIT

044200 6.004-1-1.2 Address: 708 Eagle St Freedom

School: Yorkshire/pioneer

NYS Tax & Finance School District Code:

145,000

100.00

145,000

210 - 1 Family Res
Parcel Acreage: 2.10
Account No. 1216
Bank Code 014

Estimated State Aid:

CNTY 21,300,484

TOWN 92,000

PROPERTY TAXPAYER'S BILL OF RIGHTS

The Total Assessed Value of this property is:

The **Uniform Percentage of Value** used to establish assessments in your municipality was:

The assessor estimates the **Full Market Value** of this property **as of July 1, 2015 was:**

If you feel your assessment is too high, you have the right to seek a reduction in the future. For further information, please talk to your assessor or go to www.cattco.org/real_property. Please note that the period for filing complaints

on the above assessment has passed.

For more information, call your assessor at 716/492-0961

Exemption Value Tax Purpose Full Value Estimate **Exemption** Value Tax Purpose Full Value Estimate

PROPERTY TAX Taxing Purpose	<u>ŒS</u>	Total Tax Levy	% Change From <u>Prior Year</u>	Taxable Assessed Value or Units	Rates per \$1000 or per Unit	Tax Amount
County Tax - 2017		54,596,538	2.2	145,000.00	12.854959	1,863.97
Town Tax - 2017		486,474	0.5	145,000.00	4.152014	602.04
Arcade Fire	TOTAL	45,669	-13.8	145,000.00	.542396	78.65
If 65 or over, and this is your primary residence, you may be						
eligible for a Sr. Ci	itizen exemption	You must apply by 3/1.				

Property description(s): 24 06 03

PENALTY SCHEDULE		Penalty/Interest	<u>Amount</u>	Total Due
Due By: 01/31	/2017	0.00	2,544.66	2,544.66
02/28	3/2017	25.45	2,544.66	2,570.11
03/31	/2017	50.89	2,544.66	2,595.55

TOTAL TAXES DUE

\$2,544.66

Apply For Third Party Notification By: 12/15/2017

Taxes paid by _____CA CH

CHECK BOX [] AND RETURN ENTIRE BILL FOR RECEIPT

Bill No. 000784 2017 TOWN & COUNTY TAXES 044200 RECEIVER'S STUB 6.004-1-1.2 Town of: Freedom Pay By: 01/31/2017 Bank Code 014 0.00 2,544.66 2,544.66 School: Yorkshire/pioneer 02/28/2017 25.45 2,544.66 2,570.11 Property Address: TOTAL TAXES DUE 708 Eagle St 03/31/2017 50.89 2,544.66 2,595.55 \$2,544.66

Makowski David J Makowski Nancy A 708 Eagle St Arcade, NY 14009



* For Fiscal Year 01/01/2017 to 12/31/2017

* Warrant Date 01/01/2017

Bill No. Sequence No.

Page No.

000785 801

1 of 1

MAKE CHECKS PAYABLE TO:

Freedom Tax Collector 1188 Eagle Street POB 89 Sandusky, NY 14133

716-492-0961 ext 1

TO PAY IN PERSON

1188 Eagle St Mon 9:00AM-1PM Wed noon-3PM (Jan only) Thurs 12-3PM (Jan only) & 6-8 Fri 9:00AM-1PM

Sat 9:00AM - Noon

Manthey Robert W Manthey Loretta 11786 Řte 98 Freedom, NY 14065 SWIS S/B/L ADDRESS & LEGAL DESCRIPTION & CK DIGIT

6.003-1-16 044200 Address: 11786 Rte 98 Town of: Freedom

School: Yorkshire/pioneer

NYS Tax & Finance School District Code:

107,300

280 - Res Multiple Roll Sect. 1 Parcel Acreage: 1.14

Account No.

Bank Code

Estimated State Aid:

CNTY 21,300,484

TOWN 92,000

PROPERTY TAXPAYER'S BILL OF RIGHTS

The Total Assessed Value of this property is:

For more information, call your assessor at 716/492-0961

The Uniform Percentage of Value used to establish assessments in your municipality was: 100.00 The assessor estimates the Full Market Value of this property as of July 1, 2015 was: 107,300

If you feel your assessment is too high, you have the right to seek a reduction in the future. For further information, please talk to your assessor or go to www.cattco.org/real_property. Please note that the period for filing complaints on the above assessment has passed.

Value Tax Purpose Full Value Estimate Value Exemption Exemption Tax Purpose Full Value Estimate

PROPERTY TAXE	<u>S</u>		% Change From	Taxable Assessed Value or Units	Rates per \$1000			
Taxing Purpose		Total Tax Levy	Prior Year		or per Unit	Tax Amount		
County Tax - 2017		54,596,538	2.2	107,300.00	12.854959	1,379.34		
Town Tax - 2017		486,474	0.5	107,300.00	4.152014	445.51		
Arcade Fire	TOTAL	45,669	-13.8	107,300.00	.542396	58.20		
If 65 or over, and this is your primary residence, you may be								
eligible for a Sr. Citiz	eligible for a Sr. Citizen exemption. You must apply by 3/1.							

Property description(s): 07 06 04

PENALT	Y SCHEDULE	Penalty/Interest	<u>Amount</u>	Total Due
Due By:	01/31/2017	0.00	1,883.05	1,883.05
	02/28/2017	18.83	1,883.05	1,901.88
	03/31/2017	37.66	1,883.05	1,920.71
	03/31/2017	37.00	1,005.05	1,920.

TOTAL TAXES DUE

\$1,883.05

Apply For Third Party Notification By: 12/15/2017

CHECK BOX [] AND RETURN ENTIRE BILL FOR RECEIPT

Bill No. 000785 2017 TOWN & COUNTY TAXES RECEIVER'S STUB 044200 6.003-1-16 Town of: Freedom Pay By: 01/31/2017 **Bank Code** 0.00 1.883.05 1.883.05 School: Yorkshire/pioneer 02/28/2017 18.83 1,883.05 1,901.88 Property Address: TOTAL TAXES DUE 11786 Rte 98 03/31/2017 37.66 1,883.05 1,920.71 \$1,883.05

Manthey Robert W Manthey Loretta 11786 Rte 98 Freedom, NY 14065



* For Fiscal Year 01/01/2017 to 12/31/2017

* Warrant Date 01/01/2017

Bill No. Sequence No.

000786 802 1 of 1

Page No.

MAKE CHECKS PAYABLE TO:

Freedom Tax Collector 1188 Eagle Street POB 89 Sandusky, NY 14133

716-492-0961 ext 1

Exemption

TO PAY IN PERSON

Sat 9:00AM - Noon

1188 Eagle St Mon 9:00AM-1PM Wed noon-3PM (Jan only) Thurs 12-3PM (Jan only) & 6-8 Fri 9:00AM-1PM

Mapes Rex A Mapes Elaine L PO Box 226

Franklinville, NY 14737

SWIS S/B/L ADDRESS & LEGAL DESCRIPTION & CK DIGIT

14.003-1-14.2 044200 Address: Cross Rd Town of: Freedom

Yorkshire/pioneer School:

NYS Tax & Finance School District Code:

314 - Rural vac<10 Roll Sect. 1 1.25

Parcel Acreage: Account No.

Value

Bank Code

CNTY 21,300,484 **Estimated State Aid:**

TOWN 92,000

Full Value Estimate

PROPERTY TAXPAYER'S BILL OF RIGHTS

The Total Assessed Value of this property is:

The Uniform Percentage of Value used to establish assessments in your municipality was: The assessor estimates the Full Market Value of this property as of July 1, 2015 was:

If you feel your assessment is too high, you have the right to seek a reduction in the future. For further information, please talk to your assessor or go to www.cattco.org/real_property. Please note that the period for filing complaints

Full Value Estimate

on the above assessment has passed.

For more information, call your assessor at 716/492-0961

Value

Tax Purpose

8,400

8,400 100.00

Tax Purpose

PROPERTY TAXE Taxing Purpose	<u>S</u>	<u>Total Tax Levy</u>	% Change From <u>Prior Year</u>	Taxable Assessed Value or Units	Rates per \$1000 or per Unit	<u>Tax Amount</u>	
County Tax - 2017		54,596,538	2.2	8,400.00	12.854959	107.98	
Town Tax - 2017		486,474	0.5	8,400.00	4.152014	34.88	
Famersville Fire	TOTAL	18,920	-6.8	8,400.00	.922197	7.75	
If 65 or over, and this is your primary residence, you may be							
eligible for a Sr. Citizen exemption. You must apply by 3/1.							

Property description(s): 27 06 03

PENALTY SCHEDULE		Penalty/Interest	Amount	Total Due
Due By: 0	1/31/2017	0.00	150.61	150.61
0	2/28/2017	1.51	150.61	152.12
0	3/31/2017	3.01	150.61	153.62

TOTAL TAXES DUE

Exemption

\$150.61

Apply For Third Party Notification By: 12/15/2017

CHECK BOX [] AND RETURN ENTIRE BILL FOR RECEIPT

Bill No. 000786 2017 TOWN & COUNTY TAXES 044200 14.003-1-14.2 RECEIVER'S STUB Town of: Freedom Pay By: 01/31/2017 **Bank Code** 0.00 150.61 150.61 School: Yorkshire/pioneer 02/28/2017 1.51 150.61 152.12 Property Address: TOTAL TAXES DUE Cross Rd 03/31/2017 3.01 150.61 153.62 \$150.61

Mapes Rex A Mapes Elaine L PO Box 226 Franklinville, NY 14737



* For Fiscal Year 01/01/2017 to 12/31/2017

* Warrant Date 01/01/2017

Bill No. Sequence No.

000787 803

Page No. 1 of 1

MAKE CHECKS PAYABLE TO:

Freedom Tax Collector 1188 Eagle Street POB 89 Sandusky, NY 14133

716-492-0961 ext 1

TO PAY IN PERSON

Sat 9:00AM - Noon

1188 Eagle St Mon 9:00AM-1PM Wed noon-3PM (Jan only) Thurs 12-3PM (Jan only) & 6-8 Fri 9:00AM-1PM

Marble Darin L May Bonnie 2382 Strong Rd Delevan, NY 14042 SWIS S/B/L ADDRESS & LEGAL DESCRIPTION & CK DIGIT

22.002-1-35 044200 Address: 2382 Strong Rd Town of: Freedom

School: Yorkshire/pioneer

NYS Tax & Finance School District Code:

84,100

100.00

84,100

210 - 1 Family Res Roll Sect. 1 Parcel Acreage: 1.85

Account No.

Bank Code

Estimated State Aid:

CNTY 21,300,484

TOWN 92,000

PROPERTY TAXPAYER'S BILL OF RIGHTS

The Total Assessed Value of this property is:

The Uniform Percentage of Value used to establish assessments in your municipality was: The assessor estimates the Full Market Value of this property as of July 1, 2015 was:

If you feel your assessment is too high, you have the right to seek a reduction in the future. For further information, please talk to your assessor or go to www.cattco.org/real_property. Please note that the period for filing complaints on the above assessment has passed.

For more information, call your assessor at 716/492-0961

Value Tax Purpose Full Value Estimate Value Exemption Exemption Tax Purpose Full Value Estimate

PROPERTY TAXES	<u>S</u>		% Change From	Taxable Assessed Value or Units	Rates per \$1000			
Taxing Purpose		Total Tax Levy	Prior Year		or per Unit	Tax Amount		
County Tax - 2017		54,596,538	2.2	84,100.00	12.854959	1,081.10		
Town Tax - 2017		486,474	0.5	84,100.00	4.152014	349.18		
Delevan Fire	TOTAL	10,000	0.0	84,100.00	.422232	35.51		
If 65 or over, and this is your primary residence, you may be								
eligible for a Sr. Citiz	eligible for a Sr. Citizen exemption. You must apply by 3/1.							

Property description(s): 25 06 04

Penalty/Interest	Amount	<u> 1 otal Due</u>
0.00	1,465.79	1,465.79
14.66	1,465.79	1,480.45
29.32	1,465.79	1,495.11
	0.00 14.66	0.00 1,465.79 14.66 1,465.79

TOTAL TAXES DUE

\$1,465.79

Apply For Third Party Notification By: 12/15/2017

CHECK BOX [] AND RETURN ENTIRE BILL FOR RECEIPT

Bill No. 000787 2017 TOWN & COUNTY TAXES 044200 RECEIVER'S STUB 22.002-1-35 Town of: Freedom Pay By: 01/31/2017 **Bank Code** 0.00 1,465.79 1,465.79 School: Yorkshire/pioneer 02/28/2017 14.66 1,465.79 1,480.45 Property Address: 2382 Strong Rd TOTAL TAXES DUE 03/31/2017 29.32 1,465.79 1,495.11 \$1,465.79

Marble Darin L May Bonnie 2382 Strong Rd Delevan, NY 14042



* For Fiscal Year 01/01/2017 to 12/31/2017

MAKE CHECKS PAYABLE TO:

* Warrant Date 01/01/2017

Bill No. Sequence No.

Page No.

000788 804

1 of 1

Freedom Tax Collector 1188 Eagle Street POB 89 Sandusky, NY 14133

716-492-0961 ext 1

TO PAY IN PERSON

Sat 9:00AM - Noon

1188 Eagle St Mon 9:00AM-1PM Wed noon-3PM (Jan only) Thurs 12-3PM (Jan only) & 6-8 Fri 9:00AM-1PM

Marble David M Marble Bonnie A 1245 Cross Rd Freedom, NY 14065 SWIS S/B/L ADDRESS & LEGAL DESCRIPTION & CK DIGIT

23.001-1-4.6 044200 Address: 1245 Cross Rd Town of: Freedom

School: Yorkshire/pioneer

NYS Tax & Finance School District Code: 210 - 1 Family Res Roll Sect. 1

Parcel Acreage: 2.15 Account No. 1298 **Bank Code** 032

Estimated State Aid:

CNTY 21,300,484

TOWN 92,000

PROPERTY TAXPAYER'S BILL OF RIGHTS The Total Assessed Value of this property is:

111.600 The Uniform Percentage of Value used to establish assessments in your municipality was: 100.00 The assessor estimates the Full Market Value of this property as of July 1, 2015 was: 111,600

If you feel your assessment is too high, you have the right to seek a reduction in the future. For further information, please talk to your assessor or go to www.cattco.org/real_property. Please note that the period for filing complaints on the above assessment has passed.

Value Tax Purpose Full Value Estimate Value Exemption Exemption Tax Purpose Full Value Estimate

PROPERTY TAXE	<u>S</u>	m . 1m . r	% Change From	Taxable Assessed Value or Units	Rates per \$1000	T	
Taxing Purpose		Total Tax Levy	Prior Year		<u>or per Unit</u>	Tax Amount	
County Tax - 2017		54,596,538	2.2	111,600.00	12.854959	1,434.61	
Town Tax - 2017		486,474	0.5	111,600.00	4.152014	463.36	
Famersville Fire	TOTAL	18,920	-6.8	111,600.00	.922197	102.92	
If 65 or over, and this is your primary residence, you may be							
eligible for a Sr. Citizen exemption. You must apply by 3/1.							

Property description(s): 34 06 03

Freedom

Yorkshire/pioneer

1245 Cross Rd

For more information, call your assessor at 716/492-0961

Ff 325 Ft

PENALTY SCHEDULE Penalty/Interest Amount **Total Due** Due By: 01/31/2017 2,000.89 2,000.89 0.00 02/28/2017 20.01 2,000.89 2,020.90 03/31/2017 40.02 2,000.89 2,040.91

TOTAL TAXES DUE

\$2,000.89

000788

\$2,000.89

044200 23.001-1-4.6

Bill No.

Apply For Third Party Notification By: 12/15/2017

CHECK BOX [] AND RETURN ENTIRE BILL FOR RECEIPT

2017 TOWN & COUNTY TAXES RECEIVER'S STUB

Pay By: 01/31/2017 0.00 2,000.89

Bank Code 032 2,000.89 02/28/2017 20.01 2,000.89 2,020.90 TOTAL TAXES DUE 03/31/2017 40.02 2,000.89 2,040.91

Marble David M Marble Bonnie A 1245 Cross Rd Freedom, NY 14065

Town of:

School:

Property Address:



* For Fiscal Year 01/01/2017 to 12/31/2017

* Warrant Date 01/01/2017

Bill No. Sequence No.

Page No.

MAKE CHECKS PAYABLE TO:

Freedom Tax Collector 1188 Eagle Street POB 89 Sandusky, NY 14133

716-492-0961 ext 1

County Tax - 2017

Town Tax - 2017

TO PAY IN PERSON

1188 Eagle St Mon 9:00AM-1PM Wed noon-3PM (Jan only) Thurs 12-3PM (Jan only) & 6-8

Fri 9:00AM-1PM Sat 9:00AM - Noon

Marble Martha 11331 Rte 98 Freedom, NY 14065 SWIS S/B/L ADDRESS & LEGAL DESCRIPTION & CK DIGIT

14.001-3-29.2 044200 Address: 11331 Rte 98 Town of: Freedom School:

Yorkshire/pioneer NYS Tax & Finance School District Code:

23,200

100.00

23,200

12.854959

4.152014

.542396

270 - Mfg housing Roll Sect. 1 **Parcel Dimensions:** 210.00 X 169.00

Account No.

Bank Code

Estimated State Aid:

CNTY 21,300,484

TOWN 92,000

Full Value Estimate

11,600

149.12

48.16

12.58

PROPERTY TAXPAYER'S BILL OF RIGHTS

The Total Assessed Value of this property is:

The Uniform Percentage of Value used to establish assessments in your municipality was: The assessor estimates the Full Market Value of this property as of July 1, 2015 was:

54,596,538

486,474

If you feel your assessment is too high, you have the right to seek a reduction in the future. For further information, please talk to your assessor or go to www.cattco.org/real_property. Please note that the period for filing complaints on the above assessment has passed.

Full Value Estimate Value Tax Purpose Exemption Value Tax Purpose Exemption Aged C/t/s 11,600 COUNTY 11,600 Aged C/t/s 11.600 TOWN

PROPERTY TAXES Taxing Purpose	Total Tax Levy	% Change From <u>Prior Year</u>	Taxable Assessed Value or Units	Rates per \$1000 or per Unit	Tax Amount

2.2

0.5

-13.8

Arcade Fire TOTAL 45,669 If 65 or over, and this is your primary residence, you may be eligible for a Sr. Citizen exemption. You must apply by 3/1. For more information, call your assessor at 716/492-0961

Property description(s): 37 06 03

PENALTY SCHEDULE	Penalty/Interest	Amount	Total Due
Due By: 01/31/2017	0.00	209.86	209.86
02/28/2017	2.10	209.86	211.96
03/31/2017	4.20	209.86	214.06

TOTAL TAXES DUE

11,600.00

11,600.00

23,200.00

\$209.86

Apply For Third Party Notification By: 12/15/2017

Freedom

Yorkshire/pioneer

11331 Rte 98

CHECK BOX [] AND RETURN ENTIRE BILL FOR RECEIPT

2017 TOWN & COUNTY TAXES

RECEIVER'S STUB

Pay By: 01/31/2017 0.00 209.86 02/28/2017 2.10 209.86 03/31/2017

209.86 211.96 4.20 209.86 214.06

Bill No. 000789 044200 14.001-3-29.2

Bank Code

TOTAL TAXES DUE

\$209.86

Marble Martha 11331 Rte 98 Freedom, NY 14065

Town of:

School:

Property Address:



* For Fiscal Year 01/01/2017 to 12/31/2017

* Warrant Date 01/01/2017

Bill No. Sequence No.

000790

Page No.

806 1 of 1

MAKE CHECKS PAYABLE TO:

Freedom Tax Collector 1188 Eagle Street POB 89 Sandusky, NY 14133

716-492-0961 ext 1

TO PAY IN PERSON

1188 Eagle St Mon 9:00AM-1PM Wed noon-3PM (Jan only) Thurs 12-3PM (Jan only) & 6-8

Fri 9:00AM-1PM Sat 9:00AM - Noon

Marek Joseph S Jr PO Box 945 Arcade, NY 14009 SWIS S/B/L ADDRESS & LEGAL DESCRIPTION & CK DIGIT

13.002-1-2.3 044200

Address: 11412 Bixby Hill Rd

Town of: Freedom

School: Yorkshire/pioneer

NYS Tax & Finance School District Code:

240 - Rural res Roll Sect. 1

Parcel Acreage: 53.40

Account No. 1308

Bank Code

CNTY 21,300,484 **Estimated State Aid:**

161,400

100.00

161,400

TOWN 92,000

PROPERTY TAXPAYER'S BILL OF RIGHTS

The Total Assessed Value of this property is:

The Uniform Percentage of Value used to establish assessments in your municipality was: The assessor estimates the Full Market Value of this property as of July 1, 2015 was:

If you feel your assessment is too high, you have the right to seek a reduction in the future. For further information, please talk to your assessor or go to www.cattco.org/real_property. Please note that the period for filing complaints

on the above assessment has passed.

For more information, call your assessor at 716/492-0961

Value Tax Purpose Full Value Estimate Value Exemption Exemption Tax Purpose Full Value Estimate

PROPERTY TAXES Taxing Purpose	<u> </u>	Total Tax Levy	% Change From Prior Year	Taxable Assessed Value or Units	Rates per \$1000 or per Unit	Tax Amount	
Taxing I ut pose		Total Tax Levy	11101 Tear		or per cint	Tax Amount	
County Tax - 2017		54,596,538	2.2	161,400.00	12.854959	2,074.79	
Town Tax - 2017		486,474	0.5	161,400.00	4.152014	670.14	
Delevan Fire	TOTAL	10,000	0.0	161,400.00	.422232	68.15	
If 65 or over, and this is your primary residence, you may be							
eligible for a Sr. Citizen exemption. You must apply by 3/1.							

Property description(s): 22 06 04

Penalty/Interest	Amount	<u> 1 otal Due</u>
0.00	2,813.08	2,813.08
28.13	2,813.08	2,841.21
56.26	2,813.08	2,869.34
	0.00 28.13	28.13 2,813.08

TOTAL TAXES DUE

\$2,813.08

Apply For Third Party Notification By: 12/15/2017

CHECK BOX [] AND RETURN ENTIRE BILL FOR RECEIPT

Bill No. 000790 2017 TOWN & COUNTY TAXES 044200 13.002-1-2.3 RECEIVER'S STUB Town of: Freedom Pay By: 01/31/2017 **Bank Code** 0.00 2.813.08 2.813.08 School: Yorkshire/pioneer 02/28/2017 28.13 2,813.08 2,841.21 Property Address: 11412 Bixby Hill Rd TOTAL TAXES DUE 03/31/2017 2,813.08 2,869.34 56.26 \$2,813.08

Marek Joseph S Jr PO Box 945 Arcade, NY 14009



* For Fiscal Year 01/01/2017 to 12/31/2017

* Warrant Date 01/01/2017

Bill No. Sequence No. Page No.

000791

807 1 of 1

MAKE CHECKS PAYABLE TO:

Freedom Tax Collector 1188 Eagle Street POB 89 Sandusky, NY 14133

716-492-0961 ext 1

1188 Eagle St Mon 9:00AM-1PM Wed noon-3PM (Jan only) Thurs 12-3PM (Jan only) & 6-8 Fri 9:00AM-1PM

Sat 9:00AM - Noon

TO PAY IN PERSON

Town of: Freedom

044200

Address:

School: Yorkshire/pioneer

NYS Tax & Finance School District Code: 322 - Rural vac>10 Roll Sect. 1

SWIS S/B/L ADDRESS & LEGAL DESCRIPTION & CK DIGIT

Co Rd 73 (California Rd)

13.002-1-25.2

Parcel Acreage: 35.60

39,300

Account No.

Estimated State Aid:

Bank Code

CNTY 21,300,484

TOWN 92,000

Marinelli Donald D Marinelli Lucilyn 79 Goodrich Rď

Lackawanna, NY 14218

PROPERTY TAXPAYER'S BILL OF RIGHTS

The Total Assessed Value of this property is:

39,300 The Uniform Percentage of Value used to establish assessments in your municipality was: 100.00 The assessor estimates the Full Market Value of this property as of July 1, 2015 was:

If you feel your assessment is too high, you have the right to seek a reduction in the future. For further information, please talk to your assessor or go to www.cattco.org/real_property. Please note that the period for filing complaints on the above assessment has passed.

Value Tax Purpose Full Value Estimate Value Exemption Exemption Tax Purpose Full Value Estimate

PROPERTY TAXE	<u>ES</u>		% Change From	Taxable Assessed Value or Units	Rates per \$1000		
Taxing Purpose		Total Tax Levy	Prior Year	Tunuse Tablessed Value of Chills	or per Unit	Tax Amount	
County Tax - 2017		54,596,538	2.2	39,300.00	12.854959	505.20	
Town Tax - 2017		486,474	0.5	39,300.00	4.152014	163.17	
Delevan Fire	TOTAL	10,000	0.0	39,300.00	.422232	16.59	
If 65 or over, and thi	If 65 or over, and this is your primary residence, you may be						
eligible for a Sr. Citizen exemption. You must apply by 3/1.							
For more information	For more information, call your assessor at 716/492-0961						

Property description(s): 29 6 4

Penalty/Interest	<u>Amount</u>	Total Due	
0.00	684.96	684.96	
6.85	684.96	691.81	
13.70	684.96	698.66	
	0.00 6.85	0.00 684.96 6.85 684.96	

TOTAL TAXES DUE

\$684.96

Apply For Third Party Notification By: 12/15/2017

CHECK BOX [] AND RETURN ENTIRE BILL FOR RECEIPT

Bill No. 000791 2017 TOWN & COUNTY TAXES 044200 13.002-1-25.2 RECEIVER'S STUB Town of: Freedom Pay By: 01/31/2017 **Bank Code** 0.00 684.96 684.96 School: Yorkshire/pioneer 02/28/2017 6.85 684.96 691.81 Property Address: Co Rd 73 (California Rd) TOTAL TAXES DUE 03/31/2017 13.70 684.96 698.66 \$684.96

Marinelli Donald D Marinelli Lucilvn 79 Goodrich Rd Lackawanna, NY 14218



* For Fiscal Year 01/01/2017 to 12/31/2017

* Warrant Date 01/01/2017

Bill No. Sequence No.

Page No.

000792

808 1 of 1

MAKE CHECKS PAYABLE TO:

Freedom Tax Collector 1188 Eagle Street POB 89 Sandusky, NY 14133

716-492-0961 ext 1

TO PAY IN PERSON

1188 Eagle St Mon 9:00AM-1PM Wed noon-3PM (Jan only) Thurs 12-3PM (Jan only) & 6-8 Fri 9:00AM-1PM

Sat 9:00AM - Noon

Martin Robert A Martin Donna J 11826 Sparks Rd Bx 173 Freedom, NY 14065

SWIS S/B/L ADDRESS & LEGAL DESCRIPTION & CK DIGIT

6.003-3-3.2 044200 Address: 11826 Sparks Rd

Town of: Freedom

School: Yorkshire/pioneer

NYS Tax & Finance School District Code:

130,000

100.00

130,000

210 - 1 Family Res Roll Sect. 1

Parcel Acreage: 4.88 Account No. 0755 **Bank Code** 017

Estimated State Aid:

CNTY 21,300,484

TOWN 92,000

PROPERTY TAXPAYER'S BILL OF RIGHTS

The Total Assessed Value of this property is:

The Uniform Percentage of Value used to establish assessments in your municipality was: The assessor estimates the Full Market Value of this property as of July 1, 2015 was:

If you feel your assessment is too high, you have the right to seek a reduction in the future. For further information, please talk to your assessor or go to www.cattco.org/real_property. Please note that the period for filing complaints on the above assessment has passed.

For more information, call your assessor at 716/492-0961

Value Tax Purpose Full Value Estimate Value Exemption Exemption Tax Purpose Full Value Estimate

PROPERTY TAXES		% Change From	Taxable Assessed Value or Units	Rates per \$1000			
Taxing Purpose		Total Tax Levy	Prior Year		or per Unit	Tax Amount	
County Tax - 2017		54,596,538	2.2	130,000.00	12.854959	1,671.14	
Town Tax - 2017		486,474	0.5	130,000.00	4.152014	539.76	
Arcade Fire	TOTAL	45,669	-13.8	130,000.00	.542396	70.51	
If 65 or over, and this is your primary residence, you may be							
eligible for a Sr. Citizen exemption. You must apply by 3/1.							

Property description(s): 40 06 03

renaity/interest	Amount	<u> 1 otai Due</u>
0.00	2,281.41	2,281.41
22.81	2,281.41	2,304.22
45.63	2,281.41	2,327.04
	0.00 22.81	22.81 2,281.41

TOTAL TAXES DUE

\$2,281.41

Apply For Third Party Notification By: 12/15/2017

CHECK BOX [] AND RETURN ENTIRE BILL FOR RECEIPT

Bill No. 000792 2017 TOWN & COUNTY TAXES 044200 RECEIVER'S STUB 6.003-3-3.2 Town of: Freedom Pay By: 01/31/2017 Bank Code 017 0.00 2,281,41 2,281,41 School: Yorkshire/pioneer 02/28/2017 22.81 2,281.41 2,304.22 Property Address: TOTAL TAXES DUE 11826 Sparks Rd 03/31/2017 45.63 2,281.41 2,327.04 \$2,281.41

Martin Robert A Martin Donna J 11826 Sparks Rd Bx 173 Freedom, NY 14065



* For Fiscal Year 01/01/2017 to 12/31/2017

* Warrant Date 01/01/2017

Bill No. Sequence No.

Page No.

000793 809 1 of 1

MAKE CHECKS PAYABLE TO:

Freedom Tax Collector 1188 Eagle Street POB 89 Sandusky, NY 14133

716-492-0961 ext 1

TO PAY IN PERSON

1188 Eagle St Mon 9:00AM-1PM Wed noon-3PM (Jan only) Thurs 12-3PM (Jan only) & 6-8 Fri 9:00AM-1PM

Sat 9:00AM - Noon

Martin Robert A Martin Donna J 173 Sparks Rd Freedom, NY 14065

SWIS S/B/L ADDRESS & LEGAL DESCRIPTION & CK DIGIT

6.003-3-3.6 044200 Address: Sparks Rd (Off)

Town of: Freedom

School: Yorkshire/pioneer

NYS Tax & Finance School District Code:

10,700

314 - Rural vac<10 Roll Sect. 1

Parcel Acreage: 6.44 Account No. 1112 **Bank Code** 017

Estimated State Aid:

CNTY 21,300,484

TOWN 92,000

PROPERTY TAXPAYER'S BILL OF RIGHTS

The Total Assessed Value of this property is:

The Uniform Percentage of Value used to establish assessments in your municipality was: 100.00 The assessor estimates the Full Market Value of this property as of July 1, 2015 was: 10,700

If you feel your assessment is too high, you have the right to seek a reduction in the future. For further information, please talk to your assessor or go to www.cattco.org/real_property. Please note that the period for filing complaints on the above assessment has passed.

Value Tax Purpose Full Value Estimate Value Exemption Exemption Tax Purpose Full Value Estimate

PROPERTY TAX	<u>ES</u>		% Change From	Taxable Assessed Value or Units	Rates per \$1000		
Taxing Purpose		Total Tax Levy	Prior Year	Tunus Tissessed (und of cinis	or per Unit	Tax Amount	
County Tax - 2017		54,596,538	2.2	10,700.00	12.854959	137.55	
Town Tax - 2017		486,474	0.5	10,700.00	4.152014	44.43	
Arcade Fire	TOTAL	45,669	-13.8	10,700.00	.542396	5.80	
If 65 or over, and th	If 65 or over, and this is your primary residence, you may be						
eligible for a Sr. Cit	eligible for a Sr. Citizen exemption. You must apply by 3/1.						
For more information	For more information, call your assessor at 716/492-0961						

Property description(s): 40 06 03

Penaity/Interest	<u>Amount</u>	<u> 1 otai Due</u>
0.00	187.78	187.78
1.88	187.78	189.66
3.76	187.78	191.54
	0.00 1.88	0.00 187.78 1.88 187.78

TOTAL TAXES DUE

\$187.78

Apply For Third Party Notification By: 12/15/2017

CHECK BOX [] AND RETURN ENTIRE BILL FOR RECEIPT

Bill No. 000793 2017 TOWN & COUNTY TAXES 044200 RECEIVER'S STUB 6.003-3-3.6 Freedom Town of: Pay By: 01/31/2017 Bank Code 017 0.00 187.78 187.78 School: Yorkshire/pioneer 02/28/2017 1.88 187.78 189.66 Property Address: Sparks Rd (Off) TOTAL TAXES DUE 03/31/2017 3.76 187.78 191.54 \$187.78

Martin Robert A Martin Donna J 173 Sparks Rd Freedom, NY 14065



* For Fiscal Year 01/01/2017 to 12/31/2017

* Warrant Date 01/01/2017

Bill No. Sequence No.

000794 810

ience No. 810 Page No. 1 of 1

MAKE CHECKS PAYABLE TO:

Freedom Tax Collector 1188 Eagle Street POB 89 Sandusky, NY 14133

716-492-0961 ext 1

TO PAY IN PERSON

Sat 9:00AM - Noon

1188 Eagle St Mon 9:00AM-1PM Wed noon-3PM (Jan only) Thurs 12-3PM (Jan only) & 6-8 Fri 9:00AM-1PM

Martin Roger A Martin Marie 408 Osmun Rd

Farmersville, NY 14060

SWIS S/B/L ADDRESS & LEGAL DESCRIPTION & CK DIGIT

044200 23.002-2-5 Address: 408 Osmun Rd **Town of:** Freedom

School: Yorkshire/pioneer

NYS Tax & Finance School District Code:

141.000

100.00

141.000

280 - Res Multiple Roll Sect. 1
Parcel Acreage: 2.16

Account No. 0368

Bank Code

Estimated State Aid: CNTY 21,300,484

TOWN 92,000

PROPERTY TAXPAYER'S BILL OF RIGHTS

The Total Assessed Value of this property is:

The **Uniform Percentage of Value** used to establish assessments in your municipality was:

The assessor estimates the **Full Market Value** of this property **as of July 1, 2015 was:**

If you feel your assessment is too high, you have the right to seek a reduction in the future. For further information, please talk to your assessor or go to www.cattco.org/real_property. Please note that the period for filing complaints

on the above assessment has passed.

Exemption	<u>Value</u>	Tax Purpose	Full Value Estimate	Exemption	Value	Tax Purpose	Full Value Estimate
------------------	--------------	-------------	---------------------	------------------	-------	-------------	---------------------

PROPERTY TAXE	<u>S</u>		% Change From	Taxable Assessed Value or Units	Rates per \$1000		
Taxing Purpose		Total Tax Levy	Prior Year		or per Unit	Tax Amount	
County Tax - 2017		54,596,538	2.2	141,000.00	12.854959	1,812.55	
Town Tax - 2017		486,474	0.5	141,000.00	4.152014	585.43	
Famersville Fire	TOTAL	18,920	-6.8	141,000.00	.922197	130.03	
If 65 or over, and this	If 65 or over, and this is your primary residence, you may be						
eligible for a Sr. Citiz	eligible for a Sr. Citizen exemption. You must apply by 3/1.						
For more information	ı, call vour asse	essor at 716/492-0961					

Property description(s): 09/17 06 03

PENALTY SCHEDULE	renaity/interest	Amount	Total Due
Due By: 01/31/2017	0.00	2,528.01	2,528.01
02/28/2017	25.28	2,528.01	2,553.29
03/31/2017	50.56	2,528.01	2,578.57

TOTAL TAXES DUE

\$2,528.01

\$2,528.01

Apply For Third Party Notification By: 12/15/2017

Taxes paid by _____CA CH

CHECK BOX [] AND RETURN ENTIRE BILL FOR RECEIPT

Bill No. 000794 2017 TOWN & COUNTY TAXES 044200 RECEIVER'S STUB 23.002-2-5 Town of: Freedom Pay By: 01/31/2017 **Bank Code** 0.00 2.528.01 2,528.01 School: Yorkshire/pioneer 02/28/2017 25.28 2,528.01 2,553.29 Property Address: 408 Osmun Rd TOTAL TAXES DUE 03/31/2017 50.56 2,528.01 2,578.57

Martin Roger A Martin Marie 408 Osmun Rd Farmersville, NY 14060



* For Fiscal Year 01/01/2017 to 12/31/2017

* Warrant Date 01/01/2017

Bill No. Sequence No. Page No.

000795 811

1 of 1

MAKE CHECKS PAYABLE TO:

Freedom Tax Collector 1188 Eagle Street POB 89 Sandusky, NY 14133

716-492-0961 ext 1

TO PAY IN PERSON

1188 Eagle St Mon 9:00AM-1PM Wed noon-3PM (Jan only) Thurs 12-3PM (Jan only) & 6-8 Fri 9:00AM-1PM

Sat 9:00AM - Noon

Martzolf Mark Martzolf Tracey 5305 William Št Lancaster, NY 14086

SWIS S/B/L ADDRESS & LEGAL DESCRIPTION & CK DIGIT

6.004-1-45 044200 Address: Hughes Rd Town of: Freedom

School: Yorkshire/pioneer

NYS Tax & Finance School District Code:

312 - Vac w/imprv Roll Sect. 1 Parcel Acreage: 91.43

69,200

100.00

69,200

Account No.

Bank Code

Estimated State Aid:

CNTY 21,300,484

TOWN 92,000

PROPERTY TAXPAYER'S BILL OF RIGHTS

The Total Assessed Value of this property is:

The Uniform Percentage of Value used to establish assessments in your municipality was: The assessor estimates the Full Market Value of this property as of July 1, 2015 was:

If you feel your assessment is too high, you have the right to seek a reduction in the future. For further information, please talk to your assessor or go to www.cattco.org/real_property. Please note that the period for filing complaints on the above assessment has passed.

Exemption	Value Tax Purpose	Full Value Estimate	Exemption	<u>Value</u> <u>Tax Purpose</u>	Full Value Estimate
------------------	-------------------	---------------------	------------------	---------------------------------	---------------------

PROPERTY TAXES	<u>s</u>		% Change From	Taxable Assessed Value or Units	Rates per \$1000		
Taxing Purpose		Total Tax Levy	Prior Year		or per Unit	Tax Amount	
County Tax - 2017		54,596,538	2.2	69,200.00	12.854959	889.56	
Town Tax - 2017		486,474	0.5	69,200.00	4.152014	287.32	
Arcade Fire	TOTAL	45,669	-13.8	69,200.00	.542396	37.53	
If 65 or over, and this	is your primar	y residence, you may be					
eligible for a Sr. Citiz	eligible for a Sr. Citizen exemption. You must apply by 3/1.						
For more information	, call your asse	ssor at 716/492-0961					

Property description(s): 22/23 06 03

renaity/interest	Amount	1 otal Due
0.00	1,214.41	1,214.41
12.14	1,214.41	1,226.55
24.29	1,214.41	1,238.70
	0.00 12.14	0.00 1,214.41 12.14 1,214.41

TOTAL TAXES DUE

\$1,214.41

Apply For Third Party Notification By: 12/15/2017

CHECK BOX [] AND RETURN ENTIRE BILL FOR RECEIPT

Bill No. 000795 2017 TOWN & COUNTY TAXES 044200 RECEIVER'S STUB 6.004-1-45 Town of: Freedom Pay By: 01/31/2017 **Bank Code** 0.00 1.214.41 1.214.41 School: Yorkshire/pioneer 02/28/2017 12.14 1,214.41 1,226.55 Property Address: TOTAL TAXES DUE Hughes Rd 03/31/2017 24.29 1,214.41 1,238.70 \$1,214.41

Martzolf Mark Martzolf Tracey 5305 William St Lancaster, NY 14086



* For Fiscal Year 01/01/2017 to 12/31/2017

* Warrant Date 01/01/2017

Bill No. Sequence No.

9.10

000796 812

Page No. 1 of 1

MAKE CHECKS PAYABLE TO:

Freedom Tax Collector 1188 Eagle Street POB 89 Sandusky, NY 14133

716-492-0961 ext 1

PROPERTY TAXES

TO PAY IN PERSON

1188 Eagle St Mon 9:00AM-1PM Wed noon-3PM (Jan only) Thurs 12-3PM (Jan only) & 6-8

Fri 9:00AM-1PM Sat 9:00AM - Noon

Mason Daniel 1824 Edmunds Rd Freedom, NY 14065

SWIS S/B/L ADDRESS & LEGAL DESCRIPTION & CK DIGIT

13.004-1-6.5 044200

Address: 1824 Edmunds Rd

Town of: Freedom

Yorkshire/pioneer School:

NYS Tax & Finance School District Code:

200,800

100.00

200,800

210 - 1 Family Res Roll Sect. 1

Parcel Acreage: Account No.

Bank Code

Estimated State Aid:

CNTY 21,300,484

TOWN 92,000

PROPERTY TAXPAYER'S BILL OF RIGHTS

The Total Assessed Value of this property is:

The Uniform Percentage of Value used to establish assessments in your municipality was:

The assessor estimates the Full Market Value of this property as of July 1, 2015 was:

If you feel your assessment is too high, you have the right to seek a reduction in the future. For further information, please talk to your assessor or go to www.cattco.org/real_property. Please note that the period for filing complaints on the above assessment has passed.

Exemption	Value Tax Purpose	Full Value Estimate	Exemption	<u>Value</u> <u>Tax Purpose</u>	Full Value Estimate
------------------	-------------------	---------------------	------------------	---------------------------------	---------------------

Taxing Purpose	<u></u>	Total Tax Levy	Prior Year	Taxable Assessed value of Ullits	or per Unit	Tax Amount
County Tax - 2017		54,596,538	2.2	200,800.00	12.854959	2,581.28
Town Tax - 2017		486,474	0.5	200,800.00	4.152014	833.72
School Relevy						2,546.27
Arcade Fire	TOTAL	45,669	-13.8	200,800.00	.542396	108.91
If 65 or over, and th	is is your primary	residence, you may be				
eligible for a Sr. Cit	izen exemption. Y	You must apply by 3/1.				
For more information	on, call your assess	or at 716/492-0961				
m c						

Taxes from one or more prior levies remain due and owing. For payment information contact the County Treasurers

Office at 716/701-3296 or 716/938-2290.

CONTINUED FAILURE TO PAY ALL OF THE TAXES LEVIED AGAINST THE

PROPERTY WILL RESULT IN THE LOSS OF YOUR PROPERTY.

Property description(s): 12/13 06 04

PENALTY SCHEDULE	Penalty/Interest	Amount	Total Due	TOTAL
Due By: 01/31/2017	0.00	6,070.18	6,070.18	TOTAL
02/28/2017	60.70	6,070.18	6,130.88	
03/31/2017	121.40	6,070.18	6,191.58	

L TAXES DUE

Tayabla Accessed Value or Unite

\$6,070.18

000796

Apply For Third Party Notification By: 12/15/2017

Freedom

Yorkshire/pioneer

1824 Edmunds Rd

CHECK BOX [] AND RETURN ENTIRE BILL FOR RECEIPT

2017 TOWN & COUNTY TAXES RECEIVER'S STUB

6,070.18 Bank Code Pay By: 01/31/2017 0.00 6.070.18 02/28/2017 60.70 6,070.18 6,130.88 03/31/2017 121.40 6.070.18 6,191.58

TOTAL TAXES DUE \$6,070.18

044200 13.004-1-6.5

** Prior Taxes Due **

Bill No.

Mason Daniel 1824 Edmunds Rd Freedom, NY 14065

Town of:

School:

Property Address:



* For Fiscal Year 01/01/2017 to 12/31/2017

* Warrant Date 01/01/2017

Bill No. Sequence No.

000797 813

Page No. 1 of 1

MAKE CHECKS PAYABLE TO:

Freedom Tax Collector 1188 Eagle Street POB 89 Sandusky, NY 14133

716-492-0961 ext 1

TO PAY IN PERSON

1188 Eagle St Mon 9:00AM-1PM Wed noon-3PM (Jan only) Thurs 12-3PM (Jan only) & 6-8

Fri 9:00AM-1PM Sat 9:00AM - Noon

Mason Milton and Audrey

Tingue Susan E 453 Bray Rd Arcade, NY 14009

SWIS S/B/L ADDRESS & LEGAL DESCRIPTION & CK DIGIT

6.004-1-4.23 044200 Address: 453 Bray Rd Town of: Freedom

School: Yorkshire/pioneer

NYS Tax & Finance School District Code:

119,500

210 - 1 Family Res Roll Sect. 1 Parcel Acreage: 1.95

Account No.

Bank Code

Estimated State Aid:

CNTY 21,300,484

TOWN 92,000

PROPERTY TAXPAYER'S BILL OF RIGHTS

The Total Assessed Value of this property is:

The Uniform Percentage of Value used to establish assessments in your municipality was: 100.00 The assessor estimates the Full Market Value of this property as of July 1, 2015 was: 119,500

If you feel your assessment is too high, you have the right to seek a reduction in the future. For further information, please talk to your assessor or go to www.cattco.org/real_property. Please note that the period for filing complaints

on the above assessment has passed.

For more information, call your assessor at 716/492-0961

Exemption	<u>Value Tax Purpose</u> <u>Full Value Estimate</u>	<u>Exemption</u>	Value Tax Purpose	Full Value Estimate
Vetcom Cts	20,000 CO/TOWN/SCH 20,000	Aged C/t	19,900 COUNTY	19,900
Aged C/t	19 900 TOWN 19 900			

PROPERTY TAX Taxing Purpose	<u>ES</u>	Total Tax Levy	% Change From <u>Prior Year</u>	Taxable Assessed Value or Units	Rates per \$1000 or per Unit	Tax Amount
County Tax - 2017		54,596,538	2.2	79,600.00	12.854959	1,023.25
Town Tax - 2017		486,474	0.5	79,600.00	4.152014	330.50
Arcade Fire	TOTAL	45,669	-13.8	119,500.00	.542396	64.82
If 65 or over, and this is your primary residence, you may be eligible for a Sr. Citizen exemption. You must apply by 3/1.						

Property description(s): 16 06 03

PENALTY SCHEDULE	renaity/interest	Amount	Total Due
Due By: 01/31/2017	0.00	1,418.57	1,418.57
02/28/2017	14.19	1,418.57	1,432.76
03/31/2017	28.37	1,418.57	1,446.94

TOTAL TAXES DUE

\$1,418.57

Apply For Third Party Notification By: 12/15/2017

CHECK BOX [] AND RETURN ENTIRE BILL FOR RECEIPT

Bill No. 000797 2017 TOWN & COUNTY TAXES 044200 6.004-1-4.23 RECEIVER'S STUB Freedom Town of: Pay By: 01/31/2017 **Bank Code** 0.00 1.418.57 1,418.57 School: Yorkshire/pioneer 02/28/2017 14.19 1,418.57 1,432.76 Property Address: TOTAL TAXES DUE 453 Bray Rd 03/31/2017 28.37 1,418.57 1,446.94 \$1,418.57

Mason Milton and Audrey Tingue Susan E 453 Bray Rd Arcade, NY 14009



* For Fiscal Year 01/01/2017 to 12/31/2017

* Warrant Date 01/01/2017

Bill No. Sequence No. Page No.

000798 814

1 of 1

MAKE CHECKS PAYABLE TO:

Freedom Tax Collector 1188 Eagle Street POB 89 Sandusky, NY 14133

716-492-0961 ext 1

TO PAY IN PERSON

1188 Eagle St Mon 9:00AM-1PM Wed noon-3PM (Jan only) Thurs 12-3PM (Jan only) & 6-8 Fri 9:00AM-1PM

Sat 9:00AM - Noon

Mason Steven A 1832 Edmunds Rd Freedom, NY 14065 SWIS S/B/L ADDRESS & LEGAL DESCRIPTION & CK DIGIT

13.004-1-6.6 044200

Address: 1832 Edmunds Rd

Town of: Freedom

School: Yorkshire/pioneer

NYS Tax & Finance School District Code:

129,600

100.00

129,600

210 - 1 Family Res Roll Sect. 1

Parcel Acreage: 7.85

Account No.

Bank Code

Estimated State Aid:

CNTY 21,300,484

TOWN 92,000

PROPERTY TAXPAYER'S BILL OF RIGHTS

The Total Assessed Value of this property is:

For more information, call your assessor at 716/492-0961

The Uniform Percentage of Value used to establish assessments in your municipality was: The assessor estimates the Full Market Value of this property as of July 1, 2015 was:

If you feel your assessment is too high, you have the right to seek a reduction in the future. For further information, please talk to your assessor or go to www.cattco.org/real_property. Please note that the period for filing complaints on the above assessment has passed.

Value Tax Purpose Full Value Estimate Value Exemption Exemption Tax Purpose Full Value Estimate

PROPERTY TAX Taxing Purpose	<u>ES</u>	Total Tax Levy	% Change From <u>Prior Year</u>	Taxable Assessed Value or Units	Rates per \$1000 or per Unit	Tax Amount
County Tax - 2017		54,596,538	2.2	129,600.00	12.854959	1,666.00
Town Tax - 2017		486,474	0.5	129,600.00	4.152014	538.10
Arcade Fire	TOTAL	45,669	-13.8	129,600.00	.542396	70.29
If 65 or over, and this is your primary residence, you may be						
eligible for a Sr. Citizen exemption. You must apply by 3/1.						

Property description(s): 12/13 06 04

Total Due	
2,274.39	
2,297.13	
2,319.88	

TOTAL TAXES DUE

\$2,274.39

Apply For Third Party Notification By: 12/15/2017

CHECK BOX [] AND RETURN ENTIRE BILL FOR RECEIPT

Bill No. 000798 2017 TOWN & COUNTY TAXES 044200 13.004-1-6.6 RECEIVER'S STUB Town of: Freedom Pay By: 01/31/2017 **Bank Code** 0.00 2,274,39 2,274,39 School: Yorkshire/pioneer 02/28/2017 22.74 2,274.39 2,297.13 Property Address: 1832 Edmunds Rd TOTAL TAXES DUE 03/31/2017 45.49 2,274.39 2,319.88 \$2,274.39

Mason Steven A 1832 Edmunds Rd Freedom, NY 14065



* For Fiscal Year 01/01/2017 to 12/31/2017

* Warrant Date 01/01/2017

Bill No. Sequence No.

000799

Page No.

815 1 of 1

MAKE CHECKS PAYABLE TO:

Freedom Tax Collector 1188 Eagle Street POB 89 Sandusky, NY 14133

716-492-0961 ext 1

TO PAY IN PERSON

Sat 9:00AM - Noon

1188 Eagle St Mon 9:00AM-1PM Wed noon-3PM (Jan only) Thurs 12-3PM (Jan only) & 6-8 Fri 9:00AM-1PM

Mason Steven A 1832 Edmonds Rd Freedom, NY 14065

SWIS S/B/L ADDRESS & LEGAL DESCRIPTION & CK DIGIT

22.002-1-6.1 044200

Address: 10507 Marble Springs Rd

Town of: Freedom

School: Yorkshire/pioneer

NYS Tax & Finance School District Code:

19,800

100.00

19,800

270 - Mfg housing Roll Sect. 1 5.60

Parcel Acreage: Account No.

Bank Code

Estimated State Aid:

CNTY 21,300,484

TOWN 92,000

PROPERTY TAXPAYER'S BILL OF RIGHTS

The Total Assessed Value of this property is:

The Uniform Percentage of Value used to establish assessments in your municipality was:

The assessor estimates the Full Market Value of this property as of July 1, 2015 was:

If you feel your assessment is too high, you have the right to seek a reduction in the future. For further information, please talk to your assessor or go to www.cattco.org/real_property. Please note that the period for filing complaints on the above assessment has passed.

Exemption	Value	Tax Purpose	Full Value Estimate	Exemption	Value	Tax Purpose	Full Value Estimate
Exchiption	v aruc	Tux Turpose	I dii value Estillate	Excliption	v aruc	Tax Turpose	Tull value Estillate

PROPERTY TAXE Taxing Purpose	<u>SS</u>	<u>Total Tax Levy</u>	% Change From <u>Prior Year</u>	Taxable Assessed Value or Units	Rates per \$1000 or per Unit	<u>Tax Amount</u>	
County Tax - 2017		54,596,538	2.2	19,800.00	12.854959	254.53	
Town Tax - 2017		486,474	0.5	19,800.00	4.152014	82.21	
Delevan Fire	TOTAL	10,000	0.0	19,800.00	.422232	8.36	
If 65 or over, and this is your primary residence, you may be							
eligible for a Sr. Citizen exemption. You must apply by 3/1.							
For more information	n, call your ass	essor at 716/492-0961					

Property description(s): 19 06 04

PENALTY SCHEDULE	Penalty/Interest	Amount	Total Due
Due By: 01/31/2017	0.00	345.10	345.10
02/28/2017	3.45	345.10	348.55
03/31/2017	6.90	345.10	352.00

TOTAL TAXES DUE

\$345.10

Apply For Third Party Notification By: 12/15/2017

CHECK BOX [] AND RETURN ENTIRE BILL FOR RECEIPT

Bill No. 000799 2017 TOWN & COUNTY TAXES 044200 22.002-1-6.1 RECEIVER'S STUB Freedom Town of: 345.10 Bank Code Pay By: 01/31/2017 0.00 345.10 School: Yorkshire/pioneer 02/28/2017 3.45 345.10 348.55 Property Address: 10507 Marble Springs Rd TOTAL TAXES DUE 03/31/2017 6.90 345.10 352.00 \$345.10

Mason Steven A 1832 Edmonds Rd Freedom, NY 14065



* For Fiscal Year 01/01/2017 to 12/31/2017

* Warrant Date 01/01/2017

Bill No. Sequence No.

000800

Page No.

816 1 of 1

MAKE CHECKS PAYABLE TO:

Freedom Tax Collector 1188 Eagle Street POB 89

716-492-0961 ext 1

Exemption

Sandusky, NY 14133

TO PAY IN PERSON

1188 Eagle St Mon 9:00AM-1PM Wed noon-3PM (Jan only) Thurs 12-3PM (Jan only) & 6-8

Fri 9:00AM-1PM Sat 9:00AM - Noon

Mattox Connie 10302 Osmun Rd Farmersville, NY 14060

SWIS S/B/L ADDRESS & LEGAL DESCRIPTION & CK DIGIT

23.002-1-1.2 044200 Address: 10301 Osmun Rd Town of: Freedom

Yorkshire/pioneer School:

NYS Tax & Finance School District Code: 270 - Mfg housing Roll Sect. 1

14,400

100.00

14,400

Parcel Dimensions: 82.00 X 107.00

Account No.

Bank Code

Estimated State Aid:

CNTY 21,300,484

TOWN 92,000

PROPERTY TAXPAYER'S BILL OF RIGHTS

The Total Assessed Value of this property is:

The Uniform Percentage of Value used to establish assessments in your municipality was: The assessor estimates the Full Market Value of this property as of July 1, 2015 was:

If you feel your assessment is too high, you have the right to seek a reduction in the future. For further information, please talk to your assessor or go to www.cattco.org/real_property. Please note that the period for filing complaints

on the above assessment has passed.

For more information, call your assessor at 716/492-0961

Value

Tax Purpose Full Value Estimate Value Exemption Tax Purpose Full Value Estimate

PROPERTY TAXE Taxing Purpose	<u>S</u>	Total Tax Levy	% Change From <u>Prior Year</u>	Taxable Assessed Value or Units	Rates per \$1000 or per Unit	Tax Amount		
County Tax - 2017		54,596,538	2.2	14,400.00	12.854959	185.11		
Town Tax - 2017		486,474	0.5	14,400.00	4.152014	59.79		
Famersville Fire	TOTAL	18,920	-6.8	14,400.00	.922197	13.28		
If 65 or over, and this is your primary residence, you may be								
eligible for a Sr. Citiz	eligible for a Sr. Citizen exemption. You must apply by 3/1.							

Property description(s): 18 06 03

Penaity/Interest	Amount	<u> 1 otal Due</u>
0.00	258.18	258.18
2.58	258.18	260.76
5.16	258.18	263.34
	0.00 2.58	0.00 258.18 2.58 258.18

TOTAL TAXES DUE

\$258.18

CHECK BOX [] AND RETURN ENTIRE BILL FOR RECEIPT

Bill No. 000800 2017 TOWN & COUNTY TAXES 044200 23.002-1-1.2 RECEIVER'S STUB Town of: Freedom Pay By: 01/31/2017 **Bank Code** 0.00 258.18 258.18 School: Yorkshire/pioneer 02/28/2017 2.58 258.18 260.76 Property Address: 10301 Osmun Rd TOTAL TAXES DUE 03/31/2017 258.18 263.34 5.16 \$258.18

Mattox Connie 10302 Osmun Rd Farmersville, NY 14060



Apply For Third Party Notification By: 12/15/2017

* For Fiscal Year 01/01/2017 to 12/31/2017

* Warrant Date 01/01/2017

Bill No. Sequence No.

000801

Page No.

817 1 of 1

MAKE CHECKS PAYABLE TO:

Freedom Tax Collector 1188 Eagle Street POB 89 Sandusky, NY 14133

716-492-0961 ext 1

TO PAY IN PERSON

1188 Eagle St Mon 9:00AM-1PM Wed noon-3PM (Jan only) Thurs 12-3PM (Jan only) & 6-8

Fri 9:00AM-1PM Sat 9:00AM - Noon

Matuszak Harold Jr Matuszak Karen

11487 Brown School House Freedom, NY 14065

SWIS S/B/L ADDRESS & LEGAL DESCRIPTION & CK DIGIT

13.002-1-9.2 044200

11487 Brown School House Rd Address:

Town of: Freedom

School: Yorkshire/pioneer

NYS Tax & Finance School District Code:

156,100

100.00

156,100

240 - Rural res Roll Sect. 1

14.30

Parcel Acreage:

Account No. 0800

Bank Code

Estimated State Aid:

CNTY 21,300,484

TOWN 92,000

PROPERTY TAXPAYER'S BILL OF RIGHTS

The Total Assessed Value of this property is:

The Uniform Percentage of Value used to establish assessments in your municipality was:

The assessor estimates the Full Market Value of this property as of July 1, 2015 was:

If you feel your assessment is too high, you have the right to seek a reduction in the future. For further information, please talk to your assessor or go to www.cattco.org/real_property. Please note that the period for filing complaints on the above assessment has passed.

Value Tax Purpose Full Value Estimate Value Exemption Exemption Tax Purpose Full Value Estimate

PROPERTY TAXES			% Change From	Taxable Assessed Value or Units	Rates per \$1000	
Taxing Purpose		Total Tax Levy	Prior Year		or per Unit	Tax Amount
County Tax - 2017		54,596,538	2.2	156,100.00	12.854959	2,006.66
Town Tax - 2017		486,474	0.5	156,100.00	4.152014	648.13
Arcade Fire	TOTAL	45,669	-13.8	156,100.00	.542396	84.67
If 65 or over, and this i	is your primar	y residence, you may be				
eligible for a Sr. Citizen exemption. You must apply by 3/1.						
For more information,	call your asses	ssor at 716/492-0961				

Property of	description(s): 14	06 04	L/p 9	30-1003	Ff 747.00	
PENALT	Y SCHEDULE	Penalty/Ir	<u>iterest</u>	Amount	Total 1	Due
Due By:	01/31/2017	0	.00	2,739.46	2,73	39.46
	02/28/2017	27	.39	2,739.46	2,76	66.85
	03/31/2017	54	.79	2,739.46	2,79	94.25

TOTAL TAXES DUE

\$2,739.46

000801

Apply For Third Party Notification By: 12/15/2017

CHECK BOX [] AND RETURN ENTIRE BILL FOR RECEIPT

Bill No. 2017 TOWN & COUNTY TAXES 044200 13.002-1-9.2 RECEIVER'S STUB Freedom Town of: Pay By: 01/31/2017 **Bank Code** 0.00 2,739,46 2,739,46 School: Yorkshire/pioneer

02/28/2017 27.39 2,739.46 2,766.85 Property Address: 11487 Brown School House Rd TOTAL TAXES DUE 03/31/2017 54.79 2,739.46 2,794.25 \$2,739.46

Matuszak Harold Jr Matuszak Karen 11487 Brown School House Freedom, NY 14065



* For Fiscal Year 01/01/2017 to 12/31/2017

* Warrant Date 01/01/2017

Bill No. Sequence No.

000802 818

Page No.

1 of 1

MAKE CHECKS PAYABLE TO:

Freedom Tax Collector 1188 Eagle Street POB 89 Sandusky, NY 14133

716-492-0961 ext 1

TO PAY IN PERSON

1188 Eagle St Mon 9:00AM-1PM Wed noon-3PM (Jan only) Thurs 12-3PM (Jan only) & 6-8

Fri 9:00AM-1PM Sat 9:00AM - Noon

MATUSZAK JOHN MATUSZAK LOIS 12461 Timeless View Dr. Chaffee, NY 14030

SWIS S/B/L ADDRESS & LEGAL DESCRIPTION & CK DIGIT

6.003-4-4 044200 Address: 977 Bray Rd Town of: Freedom

School: Yorkshire/pioneer

NYS Tax & Finance School District Code:

10.800

314 - Rural vac<10 Roll Sect. 1 2.67

Parcel Acreage: Account No.

Bank Code

Estimated State Aid:

CNTY 21,300,484

TOWN 92,000

PROPERTY TAXPAYER'S BILL OF RIGHTS

The Total Assessed Value of this property is:

The Uniform Percentage of Value used to establish assessments in your municipality was: 100.00 The assessor estimates the Full Market Value of this property as of July 1, 2015 was: 10.800

If you feel your assessment is too high, you have the right to seek a reduction in the future. For further information, please talk to your assessor or go to www.cattco.org/real_property. Please note that the period for filing complaints on the above assessment has passed.

Value Tax Purpose Full Value Estimate Value Exemption Exemption Tax Purpose Full Value Estimate

PROPERTY TAXE	<u>ES</u>		% Change From	Taxable Assessed Value or Units	Rates per \$1000	
Taxing Purpose		Total Tax Levy	Prior Year		or per Unit	Tax Amount
County Tax - 2017		54,596,538	2.2	10,800.00	12.854959	138.83
Town Tax - 2017		486,474	0.5	10,800.00	4.152014	44.84
Arcade Fire	TOTAL	45,669	-13.8	10,800.00	.542396	5.86
If 65 or over, and this is your primary residence, you may be						
eligible for a Sr. Citizen exemption. You must apply by 3/1.						
For more information	n, call your asse	essor at 716/492-0961				

Property description(s): 32 06 03 Roger Abell Sub Div Lot 2

Penaity/Interest	Amount	<u> 1 otai Due</u>
0.00	189.53	189.53
1.90	189.53	191.43
3.79	189.53	193.32
	0.00 1.90	0.00 189.53 1.90 189.53

TOTAL TAXES DUE

\$189.53

Apply For Third Party Notification By: 12/15/2017

CHECK BOX [] AND RETURN ENTIRE BILL FOR RECEIPT

Bill No. 000802 2017 TOWN & COUNTY TAXES RECEIVER'S STUB 044200 6.003-4-4 Freedom Town of: Pay By: 01/31/2017 **Bank Code** 0.00 189.53 189.53 School: Yorkshire/pioneer 02/28/2017 1.90 189.53 191.43 Property Address: 977 Bray Rd TOTAL TAXES DUE 03/31/2017 3.79 189.53 193.32 \$189.53

MATUSZAK JOHN MATUSZAK LOIS 12461 Timeless View Dr. Chaffee, NY 14030



* For Fiscal Year 01/01/2017 to 12/31/2017

* Warrant Date 01/01/2017

Bill No. Sequence No.

Page No.

000803 819

1 of 1

MAKE CHECKS PAYABLE TO:

Freedom Tax Collector 1188 Eagle Street POB 89 Sandusky, NY 14133

716-492-0961 ext 1

TO PAY IN PERSON

Sat 9:00AM - Noon

1188 Eagle St Mon 9:00AM-1PM Wed noon-3PM (Jan only) Thurs 12-3PM (Jan only) & 6-8 Fri 9:00AM-1PM

May Raymond F May Cynthia J 193 Freedom Rd Freedom, NY 14065

SWIS S/B/L ADDRESS & LEGAL DESCRIPTION & CK DIGIT

14.002-2-12.5 044200 Address: 193 Freedom Rd Town of: Freedom

Yorkshire/pioneer School:

NYS Tax & Finance School District Code:

94,900

100.00

94,900

210 - 1 Family Res Roll Sect. 1

Parcel Acreage:

1.15

Account No.

Bank Code

Estimated State Aid:

CNTY 21,300,484

TOWN 92,000

PROPERTY TAXPAYER'S BILL OF RIGHTS

The Total Assessed Value of this property is:

For more information, call your assessor at 716/492-0961

The Uniform Percentage of Value used to establish assessments in your municipality was: The assessor estimates the Full Market Value of this property as of July 1, 2015 was:

If you feel your assessment is too high, you have the right to seek a reduction in the future. For further information, please talk to your assessor or go to www.cattco.org/real_property. Please note that the period for filing complaints on the above assessment has passed.

Value Tax Purpose Full Value Estimate Value Exemption Exemption Tax Purpose Full Value Estimate

PROPERTY TAXES <u>Taxing Purpose</u>	Total Tax Levy	% Change From <u>Prior Year</u>	Taxable Assessed Value or Units	Rates per \$1000 or per Unit	Tax Amount
County Tax - 2017	54,596,538	2.2	94,900.00	12.854959	1,219.94
Town Tax - 2017	486,474	0.5	94,900.00	4.152014	394.03
School Relevy					972.26
Arcade Fire To	OTAL 45,669	-13.8	94,900.00	.542396	51.47
If 65 or over, and this is your primary residence, you may be					
eligible for a Sr. Citizen e	exemption. You must apply by 3/1				

Property description(s): 05 06 03

PENALTY SCHEDULE	renaity/interest	Amount	Total Due
Due By: 01/31/2017	0.00	2,637.70	2,637.70
02/28/2017	26.38	2,637.70	2,664.08
03/31/2017	52.75	2,637.70	2,690.45

TOTAL TAXES DUE

\$2,637.70

Apply For Third Party Notification By: 12/15/2017

CHECK BOX [] AND RETURN ENTIRE BILL FOR RECEIPT

Bill No. 000803 2017 TOWN & COUNTY TAXES 044200 14.002-2-12.5 RECEIVER'S STUB Town of: Freedom Pay By: 01/31/2017 **Bank Code** 0.00 2,637,70 2,637.70 School: Yorkshire/pioneer 02/28/2017 26.38 2,637.70 2,664.08 Property Address: 193 Freedom Rd TOTAL TAXES DUE 03/31/2017 52.75 2,637.70 2,690.45 \$2,637.70

May Raymond F May Cynthia J 193 Freedom Rd Freedom, NY 14065



* For Fiscal Year 01/01/2017 to 12/31/2017

* Warrant Date 01/01/2017

Bill No. Sequence No.

000804 820

Page No. 1 of 1

MAKE CHECKS PAYABLE TO:

Freedom Tax Collector 1188 Eagle Street POB 89 Sandusky, NY 14133

716-492-0961 ext 1

TO PAY IN PERSON

1188 Eagle St Mon 9:00AM-1PM Wed noon-3PM (Jan only) Thurs 12-3PM (Jan only) & 6-8

Fri 9:00AM-1PM Sat 9:00AM - Noon

Mazurchuk-Borth Karen A

7553 Scotland Rd Akron, NY 14001

SWIS S/B/L ADDRESS & LEGAL DESCRIPTION & CK DIGIT

13.002-1-3.8 044200

Address: 11310 Bixby Hill Rd

Town of: Freedom

School: Yorkshire/pioneer

NYS Tax & Finance School District Code:

59,000

100.00

59,000

260 - Seasonal res Roll Sect. 1

27.75

Parcel Acreage:

Account No. 1103

Estimated State Aid:

Bank Code

CNTY 21,300,484

TOWN 92,000

PROPERTY TAXPAYER'S BILL OF RIGHTS

The Total Assessed Value of this property is:

The Uniform Percentage of Value used to establish assessments in your municipality was: The assessor estimates the Full Market Value of this property as of July 1, 2015 was:

If you feel your assessment is too high, you have the right to seek a reduction in the future. For further information, please talk to your assessor or go to www.cattco.org/real_property. Please note that the period for filing complaints

on the above assessment has passed.

Exemption	Value	Tax Purpose	Full Value Estimate	Exemption	Value	Tax Purpose	Full Value Estimate

PROPERTY TAXE Taxing Purpose	<u>S</u>	Total Tax Levy	% Change From <u>Prior Year</u>	Taxable Assessed Value or Units	Rates per \$1000 or per Unit	Tax Amount
County Tax - 2017		54,596,538	2.2	59,000.00	12.854959	758.44
Town Tax - 2017		486,474	0.5	59,000.00	4.152014	244.97
School Relevy						876.93
Delevan Fire	TOTAL	10,000	0.0	59,000.00	.422232	24.91
If 65 or over, and this is your primary residence, you may be						
eligible for a Sr. Citizen exemption. You must apply by 3/1.						
For more information	, call your asse	ssor at 716/492-0961				

Property description(s): 22 06 04

Penaity/Interest	Amount	<u> 1 otai Due</u>
0.00	1,905.25	1,905.25
19.05	1,905.25	1,924.30
38.11	1,905.25	1,943.36
	0.00 19.05	0.00 1,905.25 19.05 1,905.25

TOTAL TAXES DUE

\$1,905.25

Apply For Third Party Notification By: 12/15/2017

11310 Bixby Hill Rd

CHECK BOX [] AND RETURN ENTIRE BILL FOR RECEIPT

2017 TOWN & COUNTY TAXES RECEIVER'S STUB Freedom Town of: Pay By: 01/31/2017 0.00 1,905.25 School: Yorkshire/pioneer

1.905.25 02/28/2017 19.05 1,905.25 1,924.30 03/31/2017 38.11 1,905.25 1,943.36

TOTAL TAXES DUE \$1,905.25

044200 13.002-1-3.8

000804

Bill No.

Bank Code

Mazurchuk-Borth Karen A 7553 Scotland Rd Akron, NY 14001

Property Address:



* For Fiscal Year 01/01/2017 to 12/31/2017

* Warrant Date 01/01/2017

Bill No. Sequence No.

000805 821

Page No. 1 of 1

MAKE CHECKS PAYABLE TO:

Freedom Tax Collector 1188 Eagle Street POB 89 Sandusky, NY 14133

716-492-0961 ext 1

TO PAY IN PERSON

1188 Eagle St Mon 9:00AM-1PM Wed noon-3PM (Jan only) Thurs 12-3PM (Jan only) & 6-8 Fri 9:00AM-1PM

Sat 9:00AM - Noon

Mc Cue Terrence M 10326 Blue St Delevan, NY 14042

SWIS S/B/L ADDRESS & LEGAL DESCRIPTION & CK DIGIT

23.001-1-20.5 044200 Address: 10326 Blue St Town of: Freedom

Yorkshire/pioneer School: NYS Tax & Finance School District Code:

> 210 - 1 Family Res Roll Sect. 1

Parcel Acreage: 4.85 Account No.

133,200

Bank Code

Estimated State Aid:

CNTY 21,300,484

TOWN 92,000

PROPERTY TAXPAYER'S BILL OF RIGHTS

The Total Assessed Value of this property is:

For more information, call your assessor at 716/492-0961

The Uniform Percentage of Value used to establish assessments in your municipality was: 100.00 The assessor estimates the Full Market Value of this property as of July 1, 2015 was: 133,200

If you feel your assessment is too high, you have the right to seek a reduction in the future. For further information, please talk to your assessor or go to www.cattco.org/real_property. Please note that the period for filing complaints on the above assessment has passed.

Value Tax Purpose Full Value Estimate Value Exemption Exemption Tax Purpose Full Value Estimate

PROPERTY TAXES <u>Taxing Purpose</u>	Total Tax Levy	% Change From <u>Prior Year</u>	Taxable Assessed Value or Units	Rates per \$1000 or per Unit	Tax Amount
County Tax - 2017	54,596,538	2.2	133,200.00	12.854959	1,712.28
Town Tax - 2017	486,474	0.5	133,200.00	4.152014	553.05
School Relevy					1,541.51
Famersville Fire TOTAL	18,920	-6.8	133,200.00	.922197	122.84
If 65 or over, and this is your p	rimary residence, you may be				
eligible for a Sr. Citizen exemp	tion. You must apply by 3/1.				

Property description(s): 34 6 3

Penalty/Interest	<u>Amount</u>	Total Due
0.00	3,929.68	3,929.68
39.30	3,929.68	3,968.98
78.59	3,929.68	4,008.27
	0.00 39.30	0.00 3,929.68 39.30 3,929.68

TOTAL TAXES DUE

\$3,929.68

Apply For Third Party Notification By: 12/15/2017

CHECK BOX [] AND RETURN ENTIRE BILL FOR RECEIPT

Bill No. 000805 2017 TOWN & COUNTY TAXES 044200 23.001-1-20.5 RECEIVER'S STUB Town of: Freedom Pay By: 01/31/2017 **Bank Code** 0.00 3,929.68 3,929.68 School: Yorkshire/pioneer 02/28/2017 39.30 3,929.68 3,968.98 Property Address: 10326 Blue St TOTAL TAXES DUE 03/31/2017 78.59 3,929.68 4,008.27 \$3,929.68

Mc Cue Terrence M 10326 Blue St Delevan, NY 14042



* For Fiscal Year 01/01/2017 to 12/31/2017

* Warrant Date 01/01/2017

Bill No. Sequence No. Page No.

000806 822

1 of 1

MAKE CHECKS PAYABLE TO:

Freedom Tax Collector 1188 Eagle Street POB 89 Sandusky, NY 14133

716-492-0961 ext 1

TO PAY IN PERSON 1188 Eagle St Mon 9:00AM-1PM Wed noon-3PM (Jan only) Thurs 12-3PM (Jan only) & 6-8

Fri 9:00AM-1PM Sat 9:00AM - Noon

Mc Kuhn Jack M 10330 Osmun Rd

Farmersville Station, NY 14060

SWIS S/B/L ADDRESS & LEGAL DESCRIPTION & CK DIGIT

23.002-1-6.2 044200 Address: 10318 Osmun Rd

Town of: Freedom

School: Yorkshire/pioneer

NYS Tax & Finance School District Code:

270 - Mfg housing Roll Sect. 1

1.15

Parcel Acreage:

Account No.

Bank Code

CNTY 21,300,484 **Estimated State Aid:** 33,600

100.00

33,600

TOWN 92,000

PROPERTY TAXPAYER'S BILL OF RIGHTS

The Total Assessed Value of this property is:

The Uniform Percentage of Value used to establish assessments in your municipality was: The assessor estimates the Full Market Value of this property as of July 1, 2015 was:

If you feel your assessment is too high, you have the right to seek a reduction in the future. For further information, please talk to your assessor or go to www.cattco.org/real_property. Please note that the period for filing complaints

on the above assessment has passed.

For more information, call your assessor at 716/492-0961

Value Tax Purpose Full Value Estimate Value Exemption Exemption Tax Purpose Full Value Estimate

PROPERTY TAXES Taxing Purpose	<u>S</u>	Total Tax Levy	% Change From <u>Prior Year</u>	Taxable Assessed Value or Units	Rates per \$1000 or per Unit	Tax Amount
County Tax - 2017		54,596,538	2.2	33,600.00	12.854959	431.93
Town Tax - 2017		486,474	0.5	33,600.00	4.152014	139.51
Famersville Fire	TOTAL	18,920	-6.8	33,600.00	.922197	30.99
If 65 or over, and this	s is your prima	ary residence, you may be				
eligible for a Sr. Citizen exemption. You must apply by 3/1.						

Property description(s): 10 06 03

PENALTY SCHEDULE	Penaity/Interest	<u>Amount</u>	Total Due
Due By: 01/31/2017	0.00	602.43	602.43
02/28/2017	6.02	602.43	608.45
03/31/2017	12.05	602.43	614.48

TOTAL TAXES DUE

\$602.43

Apply For Third Party Notification By: 12/15/2017

CHECK BOX [] AND RETURN ENTIRE BILL FOR RECEIPT

Bill No. 000806 2017 TOWN & COUNTY TAXES 044200 23.002-1-6.2 RECEIVER'S STUB Town of: Freedom Pay By: 01/31/2017 **Bank Code** 0.00 602.43 602.43 School: Yorkshire/pioneer 02/28/2017 6.02 602.43 608.45 Property Address: 10318 Osmun Rd TOTAL TAXES DUE 03/31/2017 602.43 614.48 12.05 \$602.43

Mc Kuhn Jack M 10330 Osmun Rd

Farmersville Station.NY 14060



* For Fiscal Year 01/01/2017 to 12/31/2017

Bill No. Sequence No.

14.30

000807

Page No. 1 of 1

823

* Warrant Date 01/01/2017

MAKE CHECKS PAYABLE TO:

Freedom Tax Collector 1188 Eagle Street POB 89 Sandusky, NY 14133

716-492-0961 ext 1

TO PAY IN PERSON 1188 Eagle St Mon 9:00AM-1PM

Wed noon-3PM (Jan only) Thurs 12-3PM (Jan only) & 6-8

Fri 9:00AM-1PM Sat 9:00AM - Noon

McAndrew Jr. Jerome McAndrew Suzanne M.

72 Freedom Rd Freedom, NY 14065

SWIS S/B/L ADDRESS & LEGAL DESCRIPTION & CK DIGIT

14.002-2-7.4 044200 Address: 70 Freedom Rd

Town of: Freedom

Yorkshire/pioneer School:

NYS Tax & Finance School District Code:

123,100

280 - Res Multiple Roll Sect. 1

Parcel Acreage:

Account No.

Bank Code

Estimated State Aid:

CNTY 21,300,484

TOWN 92,000

PROPERTY TAXPAYER'S BILL OF RIGHTS

The Total Assessed Value of this property is:

The Uniform Percentage of Value used to establish assessments in your municipality was: 100.00 The assessor estimates the Full Market Value of this property as of July 1, 2015 was: 123,100

If you feel your assessment is too high, you have the right to seek a reduction in the future. For further information, please talk to your assessor or go to www.cattco.org/real_property. Please note that the period for filing complaints

on the above assessment has passed.

For more information, call your assessor at 716/492-0961

Value Tax Purpose Full Value Estimate Value Exemption Exemption Tax Purpose Full Value Estimate

PROPERTY TAXI	<u>ES</u>		% Change From	Taxable Assessed Value or Units	Rates per \$1000	
Taxing Purpose		Total Tax Levy	Prior Year		<u>or per Unit</u>	Tax Amount
County Tax - 2017		54,596,538	2.2	123,100.00	12.854959	1,582.45
Town Tax - 2017		486,474	0.5	123,100.00	4.152014	511.11
School Relevy						1,829.66
Arcade Fire	TOTAL	45,669	-13.8	123,100.00	.542396	66.77
If 65 or over, and th	is is your prima	ry residence, you may be				
eligible for a Sr. Cit	izen exemption.	You must apply by 3/1.				

Property description(s): 05 06 03

Penalty/Interest	Amount	<u> 1 otal Due</u>
0.00	3,989.99	3,989.99
39.90	3,989.99	4,029.89
79.80	3,989.99	4,069.79
	0.00 39.90	0.00 3,989.99 39.90 3,989.99

TOTAL TAXES DUE

\$3,989.99

Apply For Third Party Notification By: 12/15/2017

CHECK BOX [] AND RETURN ENTIRE BILL FOR RECEIPT

Bill No. 000807 2017 TOWN & COUNTY TAXES 044200 14.002-2-7.4 RECEIVER'S STUB Town of: Freedom Pay By: 01/31/2017 **Bank Code** 0.00 3,989,99 3,989,99 School: Yorkshire/pioneer 02/28/2017 39.90 3,989.99 4,029.89 Property Address: 70 Freedom Rd TOTAL TAXES DUE 79.80 03/31/2017 3,989.99 4,069.79 \$3,989.99

McAndrew Jr. Jerome McAndrew Suzanne M. 72 Freedom Rd Freedom, NY 14065



* For Fiscal Year 01/01/2017 to 12/31/2017

* Warrant Date 01/01/2017

Bill No. Sequence No.

7.35

000808 824

Page No.

824 1 of 1

MAKE CHECKS PAYABLE TO:

Freedom Tax Collector 1188 Eagle Street POB 89 Sandusky, NY 14133

716-492-0961 ext 1

TO PAY IN PERSON

1188 Eagle St Mon 9:00AM-1PM Wed noon-3PM (Jan only) Thurs 12-3PM (Jan only) & 6-8

Fri 9:00AM-1PM Sat 9:00AM - Noon

McCarthy Edward M Sr McCarthy Beverly 2126 Cheeseman Hill Rd Delevan, NY 14042

SWIS S/B/L ADDRESS & LEGAL DESCRIPTION & CK DIGIT

044200 22.002-2-8.3

Address: 2126 Cheeseman Hill Rd

Town of: Freedom

School: Yorkshire/pioneer

NYS Tax & Finance School District Code:

153,200

100.00

153,200

280 - Res Multiple Roll Sect. 1

Parcel Acreage:

Account No. 0918

Estimated State Aid:

Bank Code

CNTY 21,300,484

TOWN 92,000

PROPERTY TAXPAYER'S BILL OF RIGHTS

The Total Assessed Value of this property is:

The **Uniform Percentage of Value** used to establish assessments in your municipality was:

The assessor estimates the **Full Market Value** of this property **as of July 1, 2015 was:**

If you feel your assessment is too high, you have the right to seek a reduction in the future. For further information, please talk to your assessor or go to www.cattco.org/real_property. Please note that the period for filing complaints

on the above assessment has passed.

Exemption	<u>Value</u> <u>Tax Purpose</u>	Full Value Estimate	<u>Exemption</u>	<u>Value</u>	Tax Purpose	Full Value Estimate
Vetwar Cts	12,000 CO/TOWN/SCH	12,000				

PROPERTY TAXE	<u>S</u>		% Change From	Taxable Assessed Value or Units	Rates per \$1000		
Taxing Purpose		Total Tax Levy	<u>Prior Year</u>		<u>or per Unit</u>	Tax Amount	
County Tax - 2017		54,596,538	2.2	141,200.00	12.854959	1,815.12	
Town Tax - 2017		486,474	0.5	141,200.00	4.152014	586.26	
Delevan Fire	TOTAL	10,000	0.0	153,200.00	.422232	64.69	
If 65 or over, and this	s is your prima	ry residence, you may be					
eligible for a Sr. Citiz	eligible for a Sr. Citizen exemption. You must apply by 3/1.						
For more information	n, call your ass	essor at 716/492-0961					

Property description(s): 10 06 04

PENALTY SCHEDULE	Penalty/Interest	Amount	<u> 1 otal Due</u>	П
Due By: 01/31/2017	0.00	2,466.07	2,466.07	T
02/28/2017	24.66	2,466.07	2,490.73	
03/31/2017	49.32	2,466.07	2,515.39	

TOTAL TAXES DUE

\$2,466.07

Apply For Third Party Notification By: 12/15/2017

Taxes paid by _____CA CH

CHECK BOX [] AND RETURN ENTIRE BILL FOR RECEIPT

Bill No. 000808 2017 TOWN & COUNTY TAXES 044200 22.002-2-8.3 RECEIVER'S STUB Town of: Freedom Pay By: 01/31/2017 **Bank Code** 0.00 2,466.07 2,466.07 School: Yorkshire/pioneer 02/28/2017 24.66 2,466.07 2,490.73 Property Address: 2126 Cheeseman Hill Rd TOTAL TAXES DUE 03/31/2017 49.32 2,466.07 2,515.39 \$2,466.07

McCarthy Edward M Sr McCarthy Beverly 2126 Cheeseman Hill Rd Delevan, NY 14042



* For Fiscal Year 01/01/2017 to 12/31/2017

* Warrant Date 01/01/2017

Bill No. Sequence No.

000809

825

Page No. 1 of 1

MAKE CHECKS PAYABLE TO:

Freedom Tax Collector 1188 Eagle Street POB 89 Sandusky, NY 14133

716-492-0961 ext 1

TO PAY IN PERSON

Sat 9:00AM - Noon

1188 Eagle St Mon 9:00AM-1PM Wed noon-3PM (Jan only) Thurs 12-3PM (Jan only) & 6-8 Fri 9:00AM-1PM

McElhenv Michael J Elizabeth Bigelow 11668 Rt 98 Freedom, NY 14065

SWIS S/B/L ADDRESS & LEGAL DESCRIPTION & CK DIGIT

6.003-2-20 044200 Address: 11668 Rte 98 Town of: Freedom

School: Yorkshire/pioneer

NYS Tax & Finance School District Code: 210 - 1 Family Res Roll Sect. 1

120,300

100.00

120,300

Parcel Dimensions: 200.00 X 320.00

Account No. 0557 **Bank Code** 017

Estimated State Aid:

CNTY 21,300,484

TOWN 92,000

PROPERTY TAXPAYER'S BILL OF RIGHTS

The Total Assessed Value of this property is:

The Uniform Percentage of Value used to establish assessments in your municipality was: The assessor estimates the Full Market Value of this property as of July 1, 2015 was:

If you feel your assessment is too high, you have the right to seek a reduction in the future. For further information, please talk to your assessor or go to www.cattco.org/real_property. Please note that the period for filing complaints on the above assessment has passed.

Exemption	Value	Tax Purpose	Full Value Estimate	Exemption	Value	Tax Purpose	Full Value Estimate
------------------	-------	-------------	---------------------	------------------	-------	-------------	---------------------

PROPERTY TAX	<u>KES</u>		% Change From	Taxable Assessed Value or Units	Rates per \$1000			
Taxing Purpose		Total Tax Levy	Prior Year		or per Unit	Tax Amount		
County Tax - 2017	7	54,596,538	2.2	120,300.00	12.854959	1,546.45		
Town Tax - 2017		486,474	0.5	120,300.00	4.152014	499.49		
Arcade Fire	TOTAL	45,669	-13.8	120,300.00	.542396	65.25		
Light	TOTAL	2,500	0.0	120,300.00	.249813	30.05		
If 65 or over, and t	his is your primar	y residence, you may be						
eligible for a Sr. Citizen exemption. You must apply by 3/1.								
For more informat	For more information, call your assessor at 716/492-0961							

Property description(s): 07 06 04

renaity/interest	Amount	Total Due
0.00	2,141.24	2,141.24
21.41	2,141.24	2,162.65
42.82	2,141.24	2,184.06
	21.41	0.00 2,141.24 21.41 2,141.24

TOTAL TAXES DUE

\$2,141.24

Apply For Third Party Notification By: 12/15/2017

CHECK BOX [] AND RETURN ENTIRE BILL FOR RECEIPT

Bill No. 000809 2017 TOWN & COUNTY TAXES 044200 RECEIVER'S STUB 6.003-2-20 Town of: Freedom Pay By: 01/31/2017 Bank Code 017 0.00 2.141.24 2.141.24 School: Yorkshire/pioneer 02/28/2017 21.41 2,141.24 2,162.65 Property Address: 11668 Rte 98 TOTAL TAXES DUE 03/31/2017 42.82 2,141.24 2,184.06 \$2,141.24

McElheny Michael J Elizabeth Bigelow 11668 Rt 98 Freedom, NY 14065



* For Fiscal Year 01/01/2017 to 12/31/2017

* Warrant Date 01/01/2017

Bill No. Sequence No.

000810 826

nence No. 826 Page No. 1 of 1

MAKE CHECKS PAYABLE TO:

Freedom Tax Collector 1188 Eagle Street POB 89 Sandusky, NY 14133

716-492-0961 ext 1

TO PAY IN PERSON

1188 Eagle St Mon 9:00AM-1PM Wed noon-3PM (Jan only) Thurs 12-3PM (Jan only) & 6-8 Fri 9:00AM-1PM

Sat 9:00AM - Noon
Mcfarland Robert M
11535 Hughes Rd

SWIS S/B/L ADDRESS & LEGAL DESCRIPTION & CK DIGIT

044200 6.004-1-46.3 Address: 11535 Hughes Rd

Town of: Freedom

School: Yorkshire/pioneer

NYS Tax & Finance School District Code:

142,000

100.00

142,000

210 - 1 Family Res Roll Sect. 1 Parcel Acreage: 2.60

Account No. 0963

Bank Code 017

Estimated State Aid:

CNTY 21,300,484

TOWN 92,000

PROPERTY TAXPAYER'S BILL OF RIGHTS

Arcade, NY 14009

The Total Assessed Value of this property is:

The **Uniform Percentage of Value** used to establish assessments in your municipality was: The assessor estimates the **Full Market Value** of this property **as of July 1, 2015 was:**

If you feel your assessment is too high, you have the right to seek a reduction in the future. For further information, please talk to your assessor or go to www.cattco.org/real_property. Please note that the period for filing complaints

on the above assessment has passed.

For more information, call your assessor at 716/492-0961

 Exemption
 Value
 Tax Purpose
 Full Value Estimate
 Exemption
 Value
 Tax Purpose
 Full Value Estimate

 Vetcom Cts
 20,000 CO/TOWN/SCH
 20,000
 Exemption
 Value
 Tax Purpose
 Full Value Estimate

PROPERTY TAXES Taxing Purpose	Total Tax Levy	% Change From <u>Prior Year</u>	Taxable Assessed Value or Units	Rates per \$1000 or per Unit	Tax Amount	
County Tax - 2017	54,596,538	2.2	122,000.00	12.854959	1,568.31	
Town Tax - 2017	486,474	0.5	122,000.00	4.152014	506.55	
Arcade Fire TO	TAL 45,669	-13.8	142,000.00	.542396	77.02	
If 65 or over, and this is your primary residence, you may be						
eligible for a Sr. Citizen exemption. You must apply by 3/1.						

Property description(s): 22 06 03

PENALTY SCHEDULE	Penalty/Interest	<u>Amount</u>	Total Due
Due By: 01/31/2017	0.00	2,151.88	2,151.88
02/28/2017	21.52	2,151.88	2,173.40
03/31/2017	43.04	2,151.88	2,194.92

TOTAL TAXES DUE

\$2,151.88

Apply For Third Party Notification By: 12/15/2017

Taxes paid by _____CA CH

CHECK BOX [] AND RETURN ENTIRE BILL FOR RECEIPT

Bill No. 000810 2017 TOWN & COUNTY TAXES 044200 6.004-1-46.3 RECEIVER'S STUB Freedom Town of: Pay By: 01/31/2017 Bank Code 017 0.00 2.151.88 2.151.88 School: Yorkshire/pioneer 02/28/2017 21.52 2,151.88 2,173.40 Property Address: TOTAL TAXES DUE 11535 Hughes Rd 03/31/2017 43.04 2,151.88 2,194.92 \$2,151.88

Mcfarland Robert M 11535 Hughes Rd Arcade, NY 14009



* For Fiscal Year 01/01/2017 to 12/31/2017

* Warrant Date 01/01/2017

Bill No. Sequence No.

000811 827

Page No.

827 1 of 1

MAKE CHECKS PAYABLE TO:

Freedom Tax Collector 1188 Eagle Street POB 89 Sandusky, NY 14133

716-492-0961 ext 1

TO PAY IN PERSON

1188 Eagle St Mon 9:00AM-1PM Wed noon-3PM (Jan only) Thurs 12-3PM (Jan only) & 6-8 Fri 9:00AM-1PM

Fri 9:00AM-1PM Sat 9:00AM - Noon

McKay Susan E 2119 Elton Rd Delevan, NY 14042

SWIS S/B/L ADDRESS & LEGAL DESCRIPTION & CK DIGIT

 044200
 22.002-2-7.1

 Address:
 Elton Rd

 Town of:
 Freedom

School: Yorkshire/pioneer

NYS Tax & Finance School District Code: 170 - Nursery Roll Sect. 1

170 - Nursery Rol Parcel Acreage: 32.40

252,600

100.00

252,600

Account No. 0611

Bank Code

Estimated State Aid:

CNTY 21,300,484

TOWN 92,000

PROPERTY TAXPAYER'S BILL OF RIGHTS

The Total Assessed Value of this property is:

The **Uniform Percentage of Value** used to establish assessments in your municipality was:

The assessor estimates the **Full Market Value** of this property **as of July 1, 2015 was:**

If you feel your assessment is too high, you have the right to seek a reduction in the future. For further information, please talk to your assessor or go to www.cattco.org/real_property. Please note that the period for filing complaints on the above assessment has passed.

ExemptionValueTax PurposeFull Value EstimateExemptionValueTax PurposeFull Value EstimateAg Dist11,770CO/TOWN/SCH11,770Tmp Ghouse153,000CO/TOWN/SCH153,000

PROPERTY TAXE	<u>S</u>		% Change From	Taxable Assessed Value or Units	Rates per \$1000	
Taxing Purpose		Total Tax Levy	Prior Year		or per Unit	Tax Amount
County Tax - 2017		54,596,538	2.2	87,830.00	12.854959	1,129.05
Town Tax - 2017		486,474	0.5	87,830.00	4.152014	364.67
School Relevy						1,305.44
Delevan Fire	TOTAL	10,000	0.0	252,600.00	.422232	106.66
If 65 or over, and this is your primary residence, you may be						
eligible for a Sr. Citiz	zen exemption	You must apply by 3/1.				

MAY BE SUBJECT TO PAYMENT UNDER AG DIST LAW UNTIL 2020

For more information, call your assessor at 716/492-0961

Property description(s): 09 06 04 Ff 1740.00

PENALTY SCHEDULE	Penaity/Interest	Amount	<u> 1 otai Due</u>
Due By: 01/31/2017	0.00	2,905.82	2,905.82
02/28/2017	29.06	2,905.82	2,934.88
03/31/2017	58.12	2,905.82	2,963.94

TOTAL TAXES DUE

\$2,905.82

Apply For Third Party Notification By: 12/15/2017

Taxes paid by _____CA CI

CHECK BOX [] AND RETURN ENTIRE BILL FOR RECEIPT

Bill No. 000811 2017 TOWN & COUNTY TAXES 044200 22.002-2-7.1 RECEIVER'S STUB Town of: Freedom Pay By: 01/31/2017 **Bank Code** 0.00 2,905.82 2,905.82 School: Yorkshire/pioneer 02/28/2017 29.06 2,905.82 2,934.88 Property Address: Elton Rd TOTAL TAXES DUE 03/31/2017 58.12 2,905.82 2,963.94 \$2,905.82

McKay Susan E 2119 Elton Rd Delevan, NY 14042



* For Fiscal Year 01/01/2017 to 12/31/2017

* Warrant Date 01/01/2017

Bill No. Sequence No. Page No.

000812 828

1 of 1

MAKE CHECKS PAYABLE TO:

Freedom Tax Collector 1188 Eagle Street POB 89 Sandusky, NY 14133

716-492-0961 ext 1

TO PAY IN PERSON

Sat 9:00AM - Noon

1188 Eagle St Mon 9:00AM-1PM Wed noon-3PM (Jan only) Thurs 12-3PM (Jan only) & 6-8 Fri 9:00AM-1PM

McKay Susan E 2119 Elton Rd Delevan, NY 14042

SWIS S/B/L ADDRESS & LEGAL DESCRIPTION & CK DIGIT

22.002-2-7.3 044200 Address: 2119 Elton Rd Town of: Freedom

Yorkshire/pioneer School:

NYS Tax & Finance School District Code:

140,000

100.00

140,000

210 - 1 Family Res Roll Sect. 1 Parcel Acreage: 4.65

Account No.

Bank Code

Estimated State Aid:

CNTY 21,300,484

TOWN 92,000

PROPERTY TAXPAYER'S BILL OF RIGHTS

The Total Assessed Value of this property is:

The Uniform Percentage of Value used to establish assessments in your municipality was: The assessor estimates the Full Market Value of this property as of July 1, 2015 was:

If you feel your assessment is too high, you have the right to seek a reduction in the future. For further information, please talk to your assessor or go to www.cattco.org/real_property. Please note that the period for filing complaints on the above assessment has passed.

For more information, call your assessor at 716/492-0961

Value Tax Purpose Full Value Estimate Value Exemption Exemption Tax Purpose Full Value Estimate

PROPERTY TAX Taxing Purpose	<u>ES</u>	Total Tax Levy	% Change From <u>Prior Year</u>	Taxable Assessed Value or Units	Rates per \$1000 or per Unit	Tax Amount
County Tax - 2017		54,596,538	2.2	140,000.00	12.854959	1,799.69
Town Tax - 2017		486,474	0.5	140,000.00	4.152014	581.28
Delevan Fire	TOTAL	10,000	0.0	140,000.00	.422232	59.11
If 65 or over, and th	nis is your prima	ry residence, you may be				
eligible for a Sr. Ci	tizen exemption	You must apply by 3/1.				

Property description(s): 09 06 04

Ff 1740.00

PENALTY SCHEDULE		Penalty/Interest	Amount	Total Due	
Due By:	01/31/2017	0.00	2,440.08	2,440.08	
	02/28/2017	24.40	2,440.08	2,464.48	
	03/31/2017	48.80	2,440.08	2,488.88	

TOTAL TAXES DUE

\$2,440.08

Apply For Third Party Notification By: 12/15/2017

Freedom

Yorkshire/pioneer

2119 Elton Rd

CHECK BOX [] AND RETURN ENTIRE BILL FOR RECEIPT

2017 TOWN & COUNTY TAXES RECEIVER'S STUB

Pay By: 01/31/2017 0.00 2,440.08 2,440.08 02/28/2017 24.40 2,440.08 2,440.08 03/31/2017 48.80 2,488.88

2,464.48

Bill No.

044200 22.002-2-7.3 **Bank Code**

000812

TOTAL TAXES DUE \$2,440.08

McKay Susan E 2119 Elton Rd Delevan, NY 14042

Town of:

School:

Property Address:



* For Fiscal Year 01/01/2017 to 12/31/2017

* Warrant Date 01/01/2017

Bill No. Sequence No.

000813 829

1 of 1

Page No.

MAKE CHECKS PAYABLE TO:

Freedom Tax Collector 1188 Eagle Street POB 89 Sandusky, NY 14133

716-492-0961 ext 1

TO PAY IN PERSON

Sat 9:00AM - Noon

1188 Eagle St Mon 9:00AM-1PM Wed noon-3PM (Jan only) Thurs 12-3PM (Jan only) & 6-8 Fri 9:00AM-1PM

McKee Michael R Sr. PO Box 92598 Lakeland, FL 33804

SWIS S/B/L ADDRESS & LEGAL DESCRIPTION & CK DIGIT

6.004-1-47 044200 Address: 758 Hughes Rd Town of: Freedom

School: Yorkshire/pioneer

NYS Tax & Finance School District Code:

65,200

100.00

65,200

210 - 1 Family Res Roll Sect. 1 4.87

Parcel Acreage: Account No.

Bank Code

Estimated State Aid:

CNTY 21,300,484

TOWN 92,000

PROPERTY TAXPAYER'S BILL OF RIGHTS

The Total Assessed Value of this property is:

For more information, call your assessor at 716/492-0961

The Uniform Percentage of Value used to establish assessments in your municipality was: The assessor estimates the Full Market Value of this property as of July 1, 2015 was:

If you feel your assessment is too high, you have the right to seek a reduction in the future. For further information, please talk to your assessor or go to www.cattco.org/real_property. Please note that the period for filing complaints on the above assessment has passed.

Value Tax Purpose Full Value Estimate Value Exemption Exemption Tax Purpose Full Value Estimate

PROPERTY TAXI	E <u>S</u>		% Change From	Taxable Assessed Value or Units	Rates per \$1000	
Taxing Purpose		Total Tax Levy	Prior Year		or per Unit	Tax Amount
County Tax - 2017		54,596,538	2.2	65,200.00	12.854959	838.14
Town Tax - 2017		486,474	0.5	65,200.00	4.152014	270.71
Arcade Fire	TOTAL	45,669	-13.8	65,200.00	.542396	35.36
If 65 or over, and this is your primary residence, you may be						
eligible for a Sr. Cit	izen exemption.	You must apply by 3/1.				

Property description(s): 23 06 03

renaity/interest	Amount	1 otal Due
0.00	1,144.21	1,144.21
11.44	1,144.21	1,155.65
22.88	1,144.21	1,167.09
	0.00 11.44	0.00 1,144.21 11.44 1,144.21

TOTAL TAXES DUE

\$1,144.21

Apply For Third Party Notification By: 12/15/2017

CHECK BOX [] AND RETURN ENTIRE BILL FOR RECEIPT

Bill No. 000813 2017 TOWN & COUNTY TAXES 044200 RECEIVER'S STUB 6.004-1-47 Freedom Town of: Pay By: 01/31/2017 **Bank Code** 0.00 1.144.21 1.144.21 School: Yorkshire/pioneer 02/28/2017 11.44 1,144.21 1,155.65 Property Address: 758 Hughes Rd TOTAL TAXES DUE 1,167.09 03/31/2017 22.88 1,144.21 \$1,144.21

McKee Michael R Sr. PO Box 92598 Lakeland, FL 33804



* For Fiscal Year 01/01/2017 to 12/31/2017

* Warrant Date 01/01/2017

Bill No. Sequence No.

000814 830

Page No. 1 of 1

MAKE CHECKS PAYABLE TO:

Freedom Tax Collector 1188 Eagle Street POB 89 Sandusky, NY 14133

TO PAY IN PERSON

Sat 9:00AM - Noon

1188 Eagle St Mon 9:00AM-1PM Wed noon-3PM (Jan only) Thurs 12-3PM (Jan only) & 6-8 Fri 9:00AM-1PM

716-492-0961 ext 1

McKerrow Bob & Sons Inc PO Box 125

Sandusky, NY 14133

SWIS S/B/L ADDRESS & LEGAL DESCRIPTION & CK DIGIT

14.005-2-19 044200 Address: 11450 Rte 98 Town of: Freedom

School: Yorkshire/pioneer

NYS Tax & Finance School District Code:

50,900

100.00

50,900

483 - Converted Re Roll Sect. 1 **Parcel Dimensions:** 51.80 X 177.00

Account No.

Bank Code

Estimated State Aid:

CNTY 21,300,484

TOWN 92,000

PROPERTY TAXPAYER'S BILL OF RIGHTS

The Total Assessed Value of this property is:

The Uniform Percentage of Value used to establish assessments in your municipality was: The assessor estimates the Full Market Value of this property as of July 1, 2015 was:

If you feel your assessment is too high, you have the right to seek a reduction in the future. For further information, please talk to your assessor or go to www.cattco.org/real_property. Please note that the period for filing complaints

on the above assessment has passed.

eligible for a Sr. Citizen exemption. You must apply by 3/1. For more information, call your assessor at 716/492-0961

Value Tax Purpose Full Value Estimate Value Exemption Exemption Tax Purpose Full Value Estimate

PROPERTY TAXE Taxing Purpose	<u>S</u>	Total Tax Levy	% Change From <u>Prior Year</u>	Taxable Assessed Value or Units	Rates per \$1000 or per Unit	Tax Amount
County Tax - 2017		54,596,538	2.2	50,900.00	12.854959	654.32
Town Tax - 2017		486,474	0.5	50,900.00	4.152014	211.34
Arcade Fire	TOTAL	45,669	-13.8	50,900.00	.542396	27.61
Light	TOTAL	2,500	0.0	50,900.00	.249813	12.72
If 65 or over, and this is your primary residence, you may be						

Property description(s): 38 06 03

PENALTY SCHEDULE	Penaity/Interest	<u>Amount</u>	Total Due
Due By: 01/31/2017	0.00	905.99	905.99
02/28/2017	9.06	905.99	915.05
03/31/2017	18.12	905.99	924.11

TOTAL TAXES DUE

\$905.99

Apply For Third Party Notification By: 12/15/2017

CHECK BOX [] AND RETURN ENTIRE BILL FOR RECEIPT

Bill No. 000814 2017 TOWN & COUNTY TAXES 044200 RECEIVER'S STUB 14.005-2-19 Town of: Freedom Pay By: 01/31/2017 **Bank Code** 0.00 905.99 905.99 School: Yorkshire/pioneer 02/28/2017 9.06 905.99 915.05 Property Address: 11450 Rte 98 TOTAL TAXES DUE 03/31/2017 18.12 905.99 924.11 \$905.99

McKerrow Bob & Sons Inc

PO Box 125

Sandusky, NY 14133



* For Fiscal Year 01/01/2017 to 12/31/2017

* Warrant Date 01/01/2017

Bill No. Sequence No.

Page No.

000815 831

1 of 1

MAKE CHECKS PAYABLE TO:

Freedom Tax Collector 1188 Eagle Street POB 89 Sandusky, NY 14133

716-492-0961 ext 1

Ag Dist

TO PAY IN PERSON

1188 Eagle St Mon 9:00AM-1PM Wed noon-3PM (Jan only) Thurs 12-3PM (Jan only) & 6-8

Fri 9:00AM-1PM Sat 9:00AM - Noon

McKerrow Dale R McKerrow Susan N 9956 Dow Rd Freedom, NY 14065 SWIS S/B/L ADDRESS & LEGAL DESCRIPTION & CK DIGIT

14.002-2-4 044200 Address: 9956 Dow Rd Town of: Freedom

School: Yorkshire/pioneer

NYS Tax & Finance School District Code:

240,600

100.00

240,600

312 - Vac w/imprv Roll Sect. 1 Parcel Acreage: 154.85

Account No.

Bank Code

Estimated State Aid:

CNTY 21,300,484

TOWN 92,000

PROPERTY TAXPAYER'S BILL OF RIGHTS

The Total Assessed Value of this property is:

The Uniform Percentage of Value used to establish assessments in your municipality was:

CO/TOWN/SCH

The assessor estimates the Full Market Value of this property as of July 1, 2015 was:

If you feel your assessment is too high, you have the right to seek a reduction in the future. For further information, please talk to your assessor or go to www.cattco.org/real_property. Please note that the period for filing complaints on the above assessment has passed.

Full Value Estimate

Value Tax Purpose Exemption

Value Exemption Tax Purpose Full Value Estimate

PROPERTY TAX Taxing Purpose		Total Tax Levy	% Change From <u>Prior Year</u>	Taxable Assessed Value or Units	Rates per \$1000 or per Unit	Tax Amount
County Tax - 2017	7	54,596,538	2.2	240,600.00	12.854959	3,092.90
Town Tax - 2017		486,474	0.5	240,600.00	4.152014	998.97
Arcade Fire	TOTAL	45,669	-13.8	240,600.00	.542396	130.50
If 65 or over and t	thic ic vour prima	ry residence, you may be				

If 65 or over, and this is your primary residence, you may be eligible for a Sr. Citizen exemption. You must apply by 3/1. For more information, call your assessor at 716/492-0961

MAY BE SUBJECT TO PAYMENT UNDER AG DIST LAW UNTIL 2020

Property description(s): 06 06 03

Penalty/Interest	<u>Amount</u>	Total Due
0.00	4,222.37	4,222.37
42.22	4,222.37	4,264.59
84.45	4,222.37	4,306.82
	0.00 42.22	0.00 4,222.37 42.22 4,222.37

TOTAL TAXES DUE

\$4,222.37

Apply For Third Party Notification By: 12/15/2017

Freedom

Yorkshire/pioneer

9956 Dow Rd

CHECK BOX [] AND RETURN ENTIRE BILL FOR RECEIPT

2017 TOWN & COUNTY TAXES RECEIVER'S STUB

Pay By: 01/31/2017 0.00

02/28/2017 03/31/2017

4,222,37 42.22 4,222.37 84.45 4,222.37

4,222,37 4,264.59

4,306.82

Bill No. 000815 044200 14.002-2-4

Bank Code

TOTAL TAXES DUE

\$4,222.37

McKerrow Dale R McKerrow Susan N 9956 Dow Rd Freedom, NY 14065

Town of:

School:

Property Address:



* For Fiscal Year 01/01/2017 to 12/31/2017

* Warrant Date 01/01/2017

Bill No. Sequence No.

000816

Page No.

832 1 of 1

MAKE CHECKS PAYABLE TO:

Freedom Tax Collector 1188 Eagle Street POB 89 Sandusky, NY 14133

716-492-0961 ext 1

TO PAY IN PERSON

1188 Eagle St Mon 9:00AM-1PM Wed noon-3PM (Jan only) Thurs 12-3PM (Jan only) & 6-8

Fri 9:00AM-1PM Sat 9:00AM - Noon

McKerrow Jerry McKerrow Cheryl 70 Dow Rd Freedom, NY 14065 SWIS S/B/L ADDRESS & LEGAL DESCRIPTION & CK DIGIT

14.002-2-6.4 044200 Address: Dow Rd Town of: Freedom

School: Yorkshire/pioneer

NYS Tax & Finance School District Code: Roll Sect. 1

322 - Rural vac>10 Parcel Acreage: 23.10

31.000

100.00

31.000

Account No.

Bank Code

Estimated State Aid:

CNTY 21,300,484

TOWN 92,000

PROPERTY TAXPAYER'S BILL OF RIGHTS

The Total Assessed Value of this property is:

The Uniform Percentage of Value used to establish assessments in your municipality was: The assessor estimates the Full Market Value of this property as of July 1, 2015 was:

If you feel your assessment is too high, you have the right to seek a reduction in the future. For further information, please talk to your assessor or go to www.cattco.org/real_property. Please note that the period for filing complaints on the above assessment has passed.

Value Tax Purpose Full Value Estimate Value Exemption Exemption Tax Purpose Full Value Estimate

PROPERTY TAX Taxing Purpose	ŒS	Total Tax Levy	% Change From <u>Prior Year</u>	Taxable Assessed Value or Units	Rates per \$1000 or per Unit	Tax Amount
County Tax - 2017		54,596,538	2.2	31,000.00	12.854959	398.50
Town Tax - 2017		486,474	0.5	31,000.00	4.152014	128.71
School Relevy						387.04
Arcade Fire	TOTAL	45,669	-13.8	31,000.00	.542396	16.81
If 65 or over, and t	his is your prima	ry residence, you may be				
eligible for a Sr. Ci	itizen exemption.	You must apply by 3/1.				
For more informati	on, call your ass	essor at 716/492-0961				

Property description(s): 05 06 03

Penaity/Interest Amount		<u> 1 otai Due</u>	
0.00	931.06	931.06	
9.31	931.06	940.37	
18.62	931.06	949.68	
	9.31	0.00 931.06 9.31 931.06	

TOTAL TAXES DUE

\$931.06

Apply For Third Party Notification By: 12/15/2017

CHECK BOX [] AND RETURN ENTIRE BILL FOR RECEIPT

Bill No. 000816 2017 TOWN & COUNTY TAXES 044200 14.002-2-6.4 RECEIVER'S STUB Town of: Freedom Pay By: 01/31/2017 Bank Code 0.00 931.06 931.06 School: Yorkshire/pioneer 02/28/2017 9.31 931.06 940.37 Property Address: TOTAL TAXES DUE Dow Rd 03/31/2017 18.62 931.06 949.68 \$931.06

McKerrow Jerry McKerrow Cheryl 70 Dow Rd Freedom, NY 14065



* For Fiscal Year 01/01/2017 to 12/31/2017

* Warrant Date 01/01/2017

Bill No. Sequence No.

000817

833

Page No. 1 of 1

MAKE CHECKS PAYABLE TO:

Freedom Tax Collector 1188 Eagle Street POB 89 Sandusky, NY 14133

716-492-0961 ext 1

TO PAY IN PERSON

1188 Eagle St Mon 9:00AM-1PM Wed noon-3PM (Jan only) Thurs 12-3PM (Jan only) & 6-8

Fri 9:00AM-1PM Sat 9:00AM - Noon

McKerrow Jerry A. McKerrow Cheryl 7 Dow Rd Freedom, NY 14065 SWIS S/B/L ADDRESS & LEGAL DESCRIPTION & CK DIGIT

044200 14.002-2-6.1 Address: Dow Rd Town of: Freedom

School: Yorkshire/pioneer

NYS Tax & Finance School District Code: 322 - Rural vac>10 Roll Sect. 1

Parcel Acreage: 23.00

30,900

100.00

Account No. 0369

Bank Code

Estimated State Aid:

CNTY 21,300,484

TOWN 92,000

PROPERTY TAXPAYER'S BILL OF RIGHTS

The Total Assessed Value of this property is:

The Uniform Percentage of Value used to establish assessments in your municipality was:

The assessor estimates the Full Market Value of this property as of July 1, 2015 was: 30,900 If you feel your assessment is too high, you have the right to seek a reduction in the future. For further information, please talk to your assessor or go to www.cattco.org/real_property. Please note that the period for filing complaints

on the above assessment has passed.

For more information, call your assessor at 716/492-0961

Value Tax Purpose Full Value Estimate Value Exemption Exemption Tax Purpose Full Value Estimate

PROPERTY TAXES Taxing Purpose	<u>S</u>	Total Tax Levy	% Change From <u>Prior Year</u>	Taxable Assessed Value or Units	Rates per \$1000 or per Unit	Tax Amount
County Tax - 2017		54,596,538	2.2	30,900.00	12.854959	397.22
Town Tax - 2017		486,474	0.5	30,900.00	4.152014	128.30
Arcade Fire	TOTAL	45,669	-13.8	30,900.00	.542396	16.76
If 65 or over, and this is your primary residence, you may be eligible for a Sr. Citizen exemption. You must apply by 3/1.						

Property description(s): 05 06 03 Ff 524.47

PENALTY SCHEDULE	Penalty/Interest	Amount	Total Due
Due By: 01/31/2017	0.00	542.28	542.28
02/28/2017	5.42	542.28	547.70
03/31/2017	10.85	542.28	553.13

TOTAL TAXES DUE

\$542.28

Apply For Third Party Notification By: 12/15/2017

CHECK BOX [] AND RETURN ENTIRE BILL FOR RECEIPT

Bill No. 000817 2017 TOWN & COUNTY TAXES 044200 14.002-2-6.1 RECEIVER'S STUB Freedom Town of: Pay By: 01/31/2017 **Bank Code** 0.00 542.28 542.28 School: Yorkshire/pioneer 02/28/2017 5.42 542.28 547.70 Property Address: TOTAL TAXES DUE Dow Rd 03/31/2017 10.85 542.28 553.13 \$542.28

McKerrow Jerry A. McKerrow Cheryl 7 Dow Rd Freedom, NY 14065



* For Fiscal Year 01/01/2017 to 12/31/2017

* Warrant Date 01/01/2017

Bill No. Sequence No.

000818 834 1 of 1

Page No.

MAKE CHECKS PAYABLE TO:

Freedom Tax Collector 1188 Eagle Street POB 89 Sandusky, NY 14133

716-492-0961 ext 1

TO PAY IN PERSON

Sat 9:00AM - Noon

1188 Eagle St Mon 9:00AM-1PM Wed noon-3PM (Jan only) Thurs 12-3PM (Jan only) & 6-8 Fri 9:00AM-1PM

McKerrow Jerry A. McKerrow Cheryl 7 Dow Rd

Freedom, NY 14065

SWIS S/B/L ADDRESS & LEGAL DESCRIPTION & CK DIGIT

 044200
 14.002-2-6.2

 Address:
 7 Dow Rd

 Town of:
 Freedom

School: Yorkshire/pioneer

NYS Tax & Finance School District Code:

140,000

210 - 1 Family Res **Roll Sect.** 1 **Parcel Dimensions:** 208.73 X 183.98

Account No. 0883

Bank Code

Estimated State Aid:

CNTY 21,300,484

TOWN 92,000

PROPERTY TAXPAYER'S BILL OF RIGHTS

The Total Assessed Value of this property is:

The **Uniform Percentage of Value** used to establish assessments in your municipality was: 100.00

The assessor estimates the **Full Market Value** of this property **as of July 1, 2015 was:** 140,000

If you feel your assessment is too high, you have the right to seek a reduction in the future. For further information, please talk to your assessor or go to www.cattco.org/real_property. Please note that the period for filing complaints

on the above assessment has passed.

For more information, call your assessor at 716/492-0961

<u>Exemption</u> <u>Value</u> <u>Tax Purpose</u> <u>Full Value Estimate</u> <u>Exemption</u> <u>Value</u> <u>Tax Purpose</u> <u>Full Value Estimate</u>

PROPERTY TAXE	<u>S</u>		% Change From	Taxable Assessed Value or Units	Rates per \$1000	
Taxing Purpose		Total Tax Levy	Prior Year		or per Unit	Tax Amount
County Tax - 2017		54,596,538	2.2	140,000.00	12.854959	1,799.69
Town Tax - 2017		486,474	0.5	140,000.00	4.152014	581.28
Arcade Fire	TOTAL	45,669	-13.8	140,000.00	.542396	75.94
If 65 or over, and this is your primary residence, you may be						
eligible for a Sr. Citizen exemption. You must apply by 3/1.						

Property description(s): 05 06 03

Penalty/Interest	Amount	<u> 1 otal Due</u>
0.00	2,456.91	2,456.91
24.57	2,456.91	2,481.48
49.14	2,456.91	2,506.05
	0.00 24.57	0.00 2,456.91 24.57 2,456.91

TOTAL TAXES DUE

\$2,456.91

\$2,456.91

Apply For Third Party Notification By: 12/15/2017

Taxes paid by _____CA CH

CHECK BOX [] AND RETURN ENTIRE BILL FOR RECEIPT

Bill No. 000818 2017 TOWN & COUNTY TAXES 044200 14.002-2-6.2 RECEIVER'S STUB Town of: Freedom Pay By: 01/31/2017 **Bank Code** 0.00 2,456,91 2,456,91 School: Yorkshire/pioneer 02/28/2017 24.57 2,456.91 2,481.48 Property Address: TOTAL TAXES DUE 7 Dow Rd 03/31/2017 49.14 2,456.91 2,506.05

McKerrow Jerry A. McKerrow Cheryl 7 Dow Rd Freedom, NY 14065



* For Fiscal Year 01/01/2017 to 12/31/2017

* Warrant Date 01/01/2017

Bill No. Sequence No.

000819 835

Page No. 1 of 1

MAKE CHECKS PAYABLE TO:

Freedom Tax Collector 1188 Eagle Street POB 89 Sandusky, NY 14133

716-492-0961 ext 1

TO PAY IN PERSON

1188 Eagle St Mon 9:00AM-1PM Wed noon-3PM (Jan only) Thurs 12-3PM (Jan only) & 6-8

Fri 9:00AM-1PM Sat 9:00AM - Noon

McKerrow Leon McKerrow Sally

339 Freedom Rd Freedom, NY 14065-9730 SWIS S/B/L ADDRESS & LEGAL DESCRIPTION & CK DIGIT

14.002-2-22 044200

Address: 339 Freedom Rd

Town of: Freedom

Yorkshire/pioneer School:

NYS Tax & Finance School District Code: 210 - 1 Family Res Roll Sect. 1

Parcel Acreage: 1.17

105,700

100.00

105,700

Account No.

Bank Code

CNTY 21,300,484 **Estimated State Aid:**

TOWN 92,000

PROPERTY TAXPAYER'S BILL OF RIGHTS

The Total Assessed Value of this property is:

For more information, call your assessor at 716/492-0961

The Uniform Percentage of Value used to establish assessments in your municipality was: The assessor estimates the Full Market Value of this property as of July 1, 2015 was:

If you feel your assessment is too high, you have the right to seek a reduction in the future. For further information, please talk to your assessor or go to www.cattco.org/real_property. Please note that the period for filing complaints on the above assessment has passed.

Value Tax Purpose Full Value Estimate Value Exemption Exemption Tax Purpose Full Value Estimate

PROPERTY TAXES Taxing Purpose	Total Tax Levy	% Change From <u>Prior Year</u>	Taxable Assessed Value or Units	Rates per \$1000 or per Unit	Tax Amount	
County Tax - 2017	54,596,538	2.2	105,700.00	12.854959	1,358.77	
Town Tax - 2017	486,474	0.5	105,700.00	4.152014	438.87	
Arcade Fire TO	OTAL 45,669	-13.8	105,700.00	.542396	57.33	
If 65 or over, and this is your primary residence, you may be						
eligible for a Sr. Citizen exemption. You must apply by 3/1.						

Property description(s): 13 06 03

PENALTY SCHEDULE	Penaity/Interest	<u>Amount</u>	Total Due
Due By: 01/31/2017	0.00	1,854.97	1,854.97
02/28/2017	18.55	1,854.97	1,873.52
03/31/2017	37.10	1,854.97	1,892.07

TOTAL TAXES DUE

\$1,854.97

Apply For Third Party Notification By: 12/15/2017

CHECK BOX [] AND RETURN ENTIRE BILL FOR RECEIPT

Bill No. 000819 2017 TOWN & COUNTY TAXES 044200 RECEIVER'S STUB 14.002-2-22 Town of: Freedom Pay By: 01/31/2017 **Bank Code** 0.00 1.854.97 1.854.97 School: Yorkshire/pioneer 02/28/2017 18.55 1,854.97 1,873.52 Property Address: 339 Freedom Rd TOTAL TAXES DUE 03/31/2017 37.10 1,854.97 1,892.07 \$1,854.97

McKerrow Leon McKerrow Sally 339 Freedom Rd Freedom, NY 14065-9730



* For Fiscal Year 01/01/2017 to 12/31/2017

* Warrant Date 01/01/2017

Bill No. Sequence No.

000820 836

Page No. 1 of 1

MAKE CHECKS PAYABLE TO:

Freedom Tax Collector 1188 Eagle Street POB 89

716-492-0961 ext 1

Sandusky, NY 14133

TO PAY IN PERSON

1188 Eagle St Mon 9:00AM-1PM Wed noon-3PM (Jan only) Thurs 12-3PM (Jan only) & 6-8

Fri 9:00AM-1PM Sat 9:00AM - Noon

McKerrow Robert D

PO Box 125 Sandusky, NY 14133 SWIS S/B/L ADDRESS & LEGAL DESCRIPTION & CK DIGIT

6.003-1-35 044200 Address: Rte 98 Town of: Freedom

School: Yorkshire/pioneer

NYS Tax & Finance School District Code:

16,900

100.00

16,900

330 - Vacant comm Roll Sect. 1

1.55

Parcel Acreage: Account No.

Bank Code

Estimated State Aid:

CNTY 21,300,484

TOWN 92,000

PROPERTY TAXPAYER'S BILL OF RIGHTS

The Total Assessed Value of this property is:

The Uniform Percentage of Value used to establish assessments in your municipality was: The assessor estimates the Full Market Value of this property as of July 1, 2015 was:

If you feel your assessment is too high, you have the right to seek a reduction in the future. For further information, please talk to your assessor or go to www.cattco.org/real_property. Please note that the period for filing complaints on the above assessment has passed.

Value Tax Purpose Full Value Estimate Value Exemption Exemption Tax Purpose Full Value Estimate

PROPERTY TAX	<u>ŒS</u>		% Change From	Taxable Assessed Value or Units	Rates per \$1000	
Taxing Purpose		Total Tax Levy	Prior Year		or per Unit	Tax Amount
County Tax - 2017		54,596,538	2.2	16,900.00	12.854959	217.25
Town Tax - 2017		486,474	0.5	16,900.00	4.152014	70.17
Arcade Fire	TOTAL	45,669	-13.8	16,900.00	.542396	9.17
If 65 or over, and this is your primary residence, you may be						
eligible for a Sr. Citizen exemption. You must apply by 3/1.						
For more informati	on call your asse	essor at 716/492-0961				

Property description(s): 08 06 04

Penalty/Interest	<u>Amount</u>	Total Due
0.00	296.59	296.59
2.97	296.59	299.56
5.93	296.59	302.52
	0.00 2.97	0.00 296.59 2.97 296.59

TOTAL TAXES DUE

\$296.59

Apply For Third Party Notification By: 12/15/2017

CHECK BOX [] AND RETURN ENTIRE BILL FOR RECEIPT

Bill No. 000820 2017 TOWN & COUNTY TAXES RECEIVER'S STUB 044200 6.003-1-35 Town of: Freedom Pay By: 01/31/2017 **Bank Code** 0.00 296.59 296.59 School: Yorkshire/pioneer 02/28/2017 2.97 296.59 299.56 Property Address: TOTAL TAXES DUE Rte 98 03/31/2017 5.93 296.59 302.52 \$296.59

McKerrow Robert D PO Box 125 Sandusky, NY 14133



* For Fiscal Year 01/01/2017 to 12/31/2017

* Warrant Date 01/01/2017

Bill No. Sequence No.

Page No.

000821

837 1 of 1

SWIS S/B/L ADDRESS & LEGAL DESCRIPTION & CK DIGIT

MAKE CHECKS PAYABLE TO:

Freedom Tax Collector 1188 Eagle Street POB 89 Sandusky, NY 14133

716-492-0961 ext 1

TO PAY IN PERSON 1188 Eagle St Mon 9:00AM-1PM

Wed noon-3PM (Jan only) Thurs 12-3PM (Jan only) & 6-8

Fri 9:00AM-1PM Sat 9:00AM - Noon

PO Box 125

McKerrow Robert D Sandusky, NY 14133

14.005-2-16 044200

Address: Eagle St Town of: Freedom

School: Yorkshire/pioneer

NYS Tax & Finance School District Code:

217,300

100.00

217,300

431 - Auto dealer Roll Sect. 1 **Parcel Dimensions:** 227.30 X 188.00

Account No.

Bank Code

Estimated State Aid:

CNTY 21,300,484

TOWN 92,000

PROPERTY TAXPAYER'S BILL OF RIGHTS

The Total Assessed Value of this property is:

The Uniform Percentage of Value used to establish assessments in your municipality was:

The assessor estimates the Full Market Value of this property as of July 1, 2015 was: If you feel your assessment is too high, you have the right to seek a reduction in the future. For further information,

please talk to your assessor or go to www.cattco.org/real_property. Please note that the period for filing complaints on the above assessment has passed.

For more information, call your assessor at 716/492-0961

Value Tax Purpose Full Value Estimate Value Exemption Exemption Tax Purpose Full Value Estimate

PROPERTY TAXE Taxing Purpose	<u>S</u>	Total Tax Levy	% Change From <u>Prior Year</u>	Taxable Assessed Value or Units	Rates per \$1000 or per Unit	Tax Amount
County Tax - 2017		54,596,538	2.2	217,300.00	12.854959	2,793.38
Town Tax - 2017		486,474	0.5	217,300.00	4.152014	902.23
Arcade Fire	TOTAL	45,669	-13.8	217,300.00	.542396	117.86
Light	TOTAL	2,500	0.0	217,300.00	.249813	54.28
If 65 or over, and this is your primary residence, you may be						
eligible for a Sr. Citizen exemption. You must apply by 3/1.						

Property description(s): 38 06 03 L/p 768-588, 793-554

PENALTY SCHEDULE Penalty/Interest Amount **Total Due** Due By: 01/31/2017 0.00 3,867.75 3.867.75 02/28/2017 3,867.75 3,906.43 38.68 03/31/2017 77.36 3,867.75 3,945.11

TOTAL TAXES DUE

\$3,867.75

000821

14.005-2-16

Apply For Third Party Notification By: 12/15/2017

Freedom

Eagle St

Yorkshire/pioneer

CHECK BOX [] AND RETURN ENTIRE BILL FOR RECEIPT

2017 TOWN & COUNTY TAXES RECEIVER'S STUB

Pay By: 01/31/2017 0.00 3.867.75 3.867.75 02/28/2017 38.68 3,867.75 3,906.43 03/31/2017 77.36 3,867.75 3,945.11

TOTAL TAXES DUE \$3,867.75

Bill No.

044200

Bank Code

McKerrow Robert D PO Box 125 Sandusky, NY 14133

Town of:

School:

Property Address:



* For Fiscal Year 01/01/2017 to 12/31/2017

* Warrant Date 01/01/2017

Bill No. Sequence No. Page No.

000822 838

1 of 1

SWIS S/B/L ADDRESS & LEGAL DESCRIPTION & CK DIGIT

MAKE CHECKS PAYABLE TO:

Freedom Tax Collector 1188 Eagle Street POB 89 Sandusky, NY 14133

716-492-0961 ext 1

TO PAY IN PERSON 1188 Eagle St Mon 9:00AM-1PM Wed noon-3PM (Jan only) Thurs 12-3PM (Jan only) & 6-8

Fri 9:00AM-1PM Sat 9:00AM - Noon

McKuhn Jack M 10330 Osmun Rd

Farmersville Station, NY 14060

23.002-1-6.1 044200

Address: 10330 Osmun Rd

Town of: Freedom

School: Yorkshire/pioneer

NYS Tax & Finance School District Code: Roll Sect. 1

195,500

100.00

195,500

280 - Res Multiple Parcel Acreage: 129.00

Account No.

Estimated State Aid:

Bank Code

CNTY 21,300,484

TOWN 92,000

PROPERTY TAXPAYER'S BILL OF RIGHTS

The Total Assessed Value of this property is:

The Uniform Percentage of Value used to establish assessments in your municipality was: The assessor estimates the Full Market Value of this property as of July 1, 2015 was:

If you feel your assessment is too high, you have the right to seek a reduction in the future. For further information, please talk to your assessor or go to www.cattco.org/real_property. Please note that the period for filing complaints on the above assessment has passed.

Value Tax Purpose Exemption <u>Value</u> <u>Tax Purpose</u> Full Value Estimate Exemption Full Value Estimate Ag Dist 20,070 CO/TOWN/SCH 20,070 Aged C/t 87.715 COUNTY 87,715 87,715 TOWN 87,715 Aged C/t

PROPERTY TAXE Taxing Purpose	E <u>S</u>	Total Tax Levy	% Change From <u>Prior Year</u>	Taxable Assessed Value or Units	Rates per \$1000 or per Unit	Tax Amount
County Tax - 2017		54,596,538	2.2	87,715.00	12.854959	1,127.57
Town Tax - 2017		486,474	0.5	87,715.00	4.152014	364.19
Famersville Fire	TOTAL	18,920	-6.8	195,500.00	.922197	180.29
If 65 or over, and this is your primary residence, you may be						
eligible for a Sr. Citi	zen exemption	You must apply by 3/1.				

MAY BE SUBJECT TO PAYMENT UNDER AG DIST LAW UNTIL 2020

For more information, call your assessor at 716/492-0961

Property description(s): 10 06 03

PENALTY SCI	IEDULE <u>Pena</u>	aity/interest	<u>Amount</u>	Total Due
Due By: 01/31/2	2017	0.00	1,672.05	1,672.05
02/28/	2017	16.72	1,672.05	1,688.77
03/31/	2017	33.44	1,672.05	1,705.49

TOTAL TAXES DUE

\$1,672.05

Apply For Third Party Notification By: 12/15/2017

CHECK BOX [] AND RETURN ENTIRE BILL FOR RECEIPT

2017 TOWN & COUNTY TAXES RECEIVER'S STUB

03/31/2017

Pay By: 01/31/2017 0.00 1,672.05 02/28/2017 16.72 1,672.05

33.44

1,672.05 1,688.77 1,705.49

Bill No. 000822 044200 23.002-1-6.1

Bank Code

TOTAL TAXES DUE \$1,672.05

McKuhn Jack M 10330 Osmun Rd Farmersville Station.NY 14060

Freedom

Yorkshire/pioneer

10330 Osmun Rd

Town of:

School:

Property Address:



1,672.05

* For Fiscal Year 01/01/2017 to 12/31/2017

* Warrant Date 01/01/2017

Bill No. Sequence No.

000823

Page No.

839 1 of 1

MAKE CHECKS PAYABLE TO:

Freedom Tax Collector 1188 Eagle Street POB 89 Sandusky, NY 14133

716-492-0961 ext 1

TO PAY IN PERSON

1188 Eagle St Mon 9:00AM-1PM Wed noon-3PM (Jan only) Thurs 12-3PM (Jan only) & 6-8

Fri 9:00AM-1PM Sat 9:00AM - Noon

McKune William G McKune Linda S 10307 Marble Spring Rd Delevan, NY 14042

SWIS S/B/L ADDRESS & LEGAL DESCRIPTION & CK DIGIT

22.002-1-16 044200

Address: 10307 Marble Springs Rd

Town of: Freedom

School: Yorkshire/pioneer

NYS Tax & Finance School District Code:

60,800

100.00

60,800

210 - 1 Family Res Roll Sect. 1 **Parcel Dimensions:** 275.00 X 55.00

Account No.

Estimated State Aid:

Bank Code

CNTY 21,300,484

TOWN 92,000

PROPERTY TAXPAYER'S BILL OF RIGHTS

The Total Assessed Value of this property is:

The Uniform Percentage of Value used to establish assessments in your municipality was: The assessor estimates the Full Market Value of this property as of July 1, 2015 was:

If you feel your assessment is too high, you have the right to seek a reduction in the future. For further information, please talk to your assessor or go to www.cattco.org/real_property. Please note that the period for filing complaints

on the above assessment has passed.

Exemption	Value Tax Purpose	Full Value Estimate	Exemption	<u>Value</u> <u>Tax Purpose</u>	Full Value Estimate
------------------	-------------------	---------------------	------------------	---------------------------------	---------------------

PROPERTY TAXE	<u>S</u>		% Change From	Taxable Assessed Value or Units	Rates per \$1000	
Taxing Purpose		Total Tax Levy	Prior Year		or per Unit	Tax Amount
County Tax - 2017		54,596,538	2.2	60,800.00	12.854959	781.58
Town Tax - 2017		486,474	0.5	60,800.00	4.152014	252.44
Delevan Fire	TOTAL	10,000	0.0	60,800.00	.422232	25.67
If 65 or over, and this is your primary residence, you may be						
eligible for a Sr. Citizen exemption. You must apply by 3/1.						
For more information	. call your asse	essor at 716/492-0961				

Property description(s): 18 06 03

PENALTY SCHEDULE	Penaity/Interest	<u>Amount</u>	<u> 1 otai Due</u>
Due By: 01/31/2017	0.00	1,059.69	1,059.69
02/28/2017	10.60	1,059.69	1,070.29
03/31/2017	21.19	1,059.69	1,080.88

TOTAL TAXES DUE

\$1,059.69

Apply For Third Party Notification By: 12/15/2017

Yorkshire/pioneer

10307 Marble Springs Rd

CHECK BOX [] AND RETURN ENTIRE BILL FOR RECEIPT

2017 TOWN & COUNTY TAXES RECEIVER'S STUB Freedom Town of:

Pay By: 01/31/2017 0.00 1.059.69 02/28/2017 10.60 1,059.69

1.059.69 1,070.29 03/31/2017 21.19 1,059.69 1,080.88

044200 22.002-1-16 **Bank Code**

Bill No.

TOTAL TAXES DUE

\$1,059.69

000823

McKune William G McKune Linda S 10307 Marble Spring Rd Delevan, NY 14042

School:

Property Address:



* For Fiscal Year 01/01/2017 to 12/31/2017

* Warrant Date 01/01/2017

Bill No. Sequence No. Page No.

000824 840

1 of 1

MAKE CHECKS PAYABLE TO:

Freedom Tax Collector 1188 Eagle Street POB 89 Sandusky, NY 14133

716-492-0961 ext 1

TO PAY IN PERSON

1188 Eagle St Mon 9:00AM-1PM Wed noon-3PM (Jan only) Thurs 12-3PM (Jan only) & 6-8

Fri 9:00AM-1PM Sat 9:00AM - Noon

McKune William G McKune Linda

10307 Marble Springs Rd Delevan, NY 14042

SWIS S/B/L ADDRESS & LEGAL DESCRIPTION & CK DIGIT

22.002-1-18 044200

Address: 10307 Marble Springs Rd

Town of: Freedom

School: Yorkshire/pioneer

NYS Tax & Finance School District Code:

7,500

100.00

312 - Vac w/imprv Roll Sect. 1 **Parcel Dimensions:** 124.00 X 138.00

Account No.

Bank Code

Estimated State Aid:

CNTY 21,300,484

TOWN 92,000

PROPERTY TAXPAYER'S BILL OF RIGHTS

The Total Assessed Value of this property is:

The Uniform Percentage of Value used to establish assessments in your municipality was: The assessor estimates the Full Market Value of this property as of July 1, 2015 was:

7,500 If you feel your assessment is too high, you have the right to seek a reduction in the future. For further information, please talk to your assessor or go to www.cattco.org/real_property. Please note that the period for filing complaints

on the above assessment has passed.

For more information, call your assessor at 716/492-0961

Value Tax Purpose Full Value Estimate Value Exemption Exemption Tax Purpose Full Value Estimate

PROPERTY TAXES Taxing Purpose	<u> </u>	Total Tax Levy	% Change From <u>Prior Year</u>	Taxable Assessed Value or Units	Rates per \$1000 or per Unit	Tax Amount
County Tax - 2017		54,596,538	2.2	7,500.00	12.854959	96.41
Town Tax - 2017		486,474	0.5	7,500.00	4.152014	31.14
Delevan Fire	TOTAL	10,000	0.0	7,500.00	.422232	3.17
If 65 or over, and this is your primary residence, you may be						
eligible for a Sr. Citizen exemption. You must apply by 3/1.						

Property description(s): 18 06 04

PENALTY SCHEDULE	Penalty/Interest	<u>Amount</u>	Total Due
Due By: 01/31/2017	0.00	130.72	130.72
02/28/2017	1.31	130.72	132.03
03/31/2017	2.61	130.72	133.33

TOTAL TAXES DUE

\$130.72

Apply For Third Party Notification By: 12/15/2017

CHECK BOX [] AND RETURN ENTIRE BILL FOR RECEIPT

Bill No. 000824 2017 TOWN & COUNTY TAXES 044200 22.002-1-18 RECEIVER'S STUB Freedom Town of: 130.72 Bank Code Pay By: 01/31/2017 0.00 130.72 School: Yorkshire/pioneer 02/28/2017 1.31 130.72 132.03 Property Address: 10307 Marble Springs Rd TOTAL TAXES DUE 03/31/2017 130.72 133.33 2.61 \$130.72

McKune William G McKune Linda 10307 Marble Springs Rd Delevan, NY 14042



* For Fiscal Year 01/01/2017 to 12/31/2017

* Warrant Date 01/01/2017

Bill No. Sequence No.

000825 841

Page No.

1 of 1

MAKE CHECKS PAYABLE TO:

Freedom Tax Collector 1188 Eagle Street POB 89 Sandusky, NY 14133

716-492-0961 ext 1

TO PAY IN PERSON

1188 Eagle St Mon 9:00AM-1PM Wed noon-3PM (Jan only) Thurs 12-3PM (Jan only) & 6-8 Fri 9:00AM-1PM

Sat 9:00AM - Noon

Mcvav Edward T Mcvay Beverly R 10998 Osmun Rd Freedom, NY 14065

SWIS S/B/L ADDRESS & LEGAL DESCRIPTION & CK DIGIT

14.002-3-8 044200 Address: 10998 Osmun Rd

Town of: Freedom

School: Yorkshire/pioneer

NYS Tax & Finance School District Code:

210 - 1 Family Res Roll Sect. 1 Parcel Acreage: 1.67

Account No.

Bank Code

Estimated State Aid:

CNTY 21,300,484

TOWN 92,000

PROPERTY TAXPAYER'S BILL OF RIGHTS

The Total Assessed Value of this property is:

The Uniform Percentage of Value used to establish assessments in your municipality was: The assessor estimates the Full Market Value of this property as of July 1, 2015 was:

If you feel your assessment is too high, you have the right to seek a reduction in the future. For further information, please talk to your assessor or go to www.cattco.org/real_property. Please note that the period for filing complaints on the above assessment has passed.

Value Tax Purpose Full Value Estimate Exemption

Value Exemption Tax Purpose Full Value Estimate

98,300

100.00

98,300

PROPERTY TAXES <u>Taxing Purpose</u>	Total Tax Levy	% Change From <u>Prior Year</u>	Taxable Assessed Value or Units	Rates per \$1000 or per Unit	Tax Amount
County Tax - 2017	54,596,538	2.2	98,300.00	12.854959	1,263.64
Town Tax - 2017	486,474	0.5	98,300.00	4.152014	408.14
School Relevy					1,022.79
Arcade Fire TOTA	AL 45,669	-13.8	98,300.00	.542396	53.32
If 65 or over, and this is your	primary residence, you may be				

eligible for a Sr. Citizen exemption. You must apply by 3/1. For more information, call your assessor at 716/492-0961 Taxes from one or more prior levies remain due and owing. For payment information contact the County Treasurers Office at 716/701-3296 or 716/938-2290.

CONTINUED FAILURE TO PAY ALL OF THE TAXES LEVIED AGAINST THE

PROPERTY WILL RESULT IN THE LOSS OF YOUR PROPERTY.

Property description(s): 13 06 03

PENALTY SCHEDULE	Penalty/Interest	Amount	Total Due	TOTA
Due By: 01/31/2017	0.00	2,747.89	2,747.89	TOTA
02/28/2017	27.48	2,747.89	2,775.37	
03/31/2017	54.96	2,747.89	2,802.85	

AL TAXES DUE

\$2,747.89

000825

14.002-3-8

Apply For Third Party Notification By: 12/15/2017

CHECK BOX [] AND RETURN ENTIRE BILL FOR RECEIPT

2017 TOWN & COUNTY TAXES RECEIVER'S STUB Town of: Freedom Pay By: 01/31/2017 0.00 2,747.89 School: Yorkshire/pioneer Property Address: 10998 Osmun Rd

2,747.89 02/28/2017 27.48 2,747.89 2,775.37 03/31/2017 54.96 2.747.89 2,802.85

TOTAL TAXES DUE \$2,747.89 ** Prior Taxes Due **

Bill No.

044200

Bank Code

Mcvay Edward T Mcvay Beverly R 10998 Osmun Rd Freedom, NY 14065



* For Fiscal Year 01/01/2017 to 12/31/2017

* Warrant Date 01/01/2017

Bill No. Sequence No.

000826 842 1 of 1

Roll Sect. 1

Page No.

MAKE CHECKS PAYABLE TO:

Freedom Tax Collector 1188 Eagle Street POB 89 Sandusky, NY 14133

716-492-0961 ext 1

TO PAY IN PERSON

Sat 9:00AM - Noon

1188 Eagle St Mon 9:00AM-1PM Wed noon-3PM (Jan only) Thurs 12-3PM (Jan only) & 6-8 Fri 9:00AM-1PM

Melrose Brian P Melrose Tonya 25 County Creek Lane Hilton, NY 14468

SWIS S/B/L ADDRESS & LEGAL DESCRIPTION & CK DIGIT

6.004-1-22 044200

Address: Scotch/Blooming Hill Rd

Town of: Freedom

School: Yorkshire/pioneer

NYS Tax & Finance School District Code:

24,400

100.00

24,400

260 - Seasonal res Parcel Acreage: 1.02

Account No.

Bank Code

Estimated State Aid:

CNTY 21,300,484

TOWN 92,000

PROPERTY TAXPAYER'S BILL OF RIGHTS

The Total Assessed Value of this property is: The Uniform Percentage of Value used to establish assessments in your municipality was:

The assessor estimates the Full Market Value of this property as of July 1, 2015 was:

If you feel your assessment is too high, you have the right to seek a reduction in the future. For further information, please talk to your assessor or go to www.cattco.org/real_property. Please note that the period for filing complaints on the above assessment has passed.

For more information, call your assessor at 716/492-0961

Value Tax Purpose Full Value Estimate Value Exemption Exemption Tax Purpose Full Value Estimate

PROPERTY TAX Taxing Purpose		Total Tax Levy	% Change From <u>Prior Year</u>	Taxable Assessed Value or Units	Rates per \$1000 or per Unit	Tax Amount
County Tax - 2017	7	54,596,538	2.2	24,400.00	12.854959	313.66
Town Tax - 2017		486,474	0.5	24,400.00	4.152014	101.31
Arcade Fire	TOTAL	45,669	-13.8	24,400.00	.542396	13.23
If 65 or over, and	this is your prima	ry residence, you may be				
eligible for a Sr. C	itizen exemption	You must apply by 3/1				

Property description(s): 07 06 03 Blooming Hill Sd Lot 16

PENALTY SCHEDULE	Penaity/Interest	<u>Amount</u>	Total Due
Due By: 01/31/2017	0.00	428.20	428.20
02/28/2017	4.28	428.20	432.48
03/31/2017	8.56	428.20	436.76

TOTAL TAXES DUE

\$428.20

Apply For Third Party Notification By: 12/15/2017

CHECK BOX [] AND RETURN ENTIRE BILL FOR RECEIPT

Bill No. 000826 2017 TOWN & COUNTY TAXES RECEIVER'S STUB 044200 6.004-1-22 Town of: Freedom Pay By: 01/31/2017 **Bank Code** 0.00 428.20 428.20 School: Yorkshire/pioneer 02/28/2017 4.28 428.20 432.48 Property Address: Scotch/Blooming Hill Rd TOTAL TAXES DUE 03/31/2017 428.20 436.76 8.56 \$428.20

Melrose Brian P Melrose Tonva 25 County Creek Lane Hilton, NY 14468



* For Fiscal Year 01/01/2017 to 12/31/2017

* Warrant Date 01/01/2017

Bill No. Sequence No.

000827

Page No. 1 of 1

843

MAKE CHECKS PAYABLE TO:

Freedom Tax Collector 1188 Eagle Street POB 89 Sandusky, NY 14133

716-492-0961 ext 1

TO PAY IN PERSON

Sat 9:00AM - Noon

1188 Eagle St Mon 9:00AM-1PM Wed noon-3PM (Jan only) Thurs 12-3PM (Jan only) & 6-8 Fri 9:00AM-1PM

Mesiah Frank Mesiah Ulrica A 78 Crescent Ave Buffalo, NY 14214

SWIS S/B/L ADDRESS & LEGAL DESCRIPTION & CK DIGIT

6.004-1-18 044200 Address: Scotch Rd Town of: Freedom

Yorkshire/pioneer School:

NYS Tax & Finance School District Code:

13,400

100.00

270 - Mfg housing Roll Sect. 1 1.02

Parcel Acreage: Account No.

Bank Code

Estimated State Aid:

CNTY 21,300,484

TOWN 92,000

PROPERTY TAXPAYER'S BILL OF RIGHTS

The Total Assessed Value of this property is: The Uniform Percentage of Value used to establish assessments in your municipality was:

The assessor estimates the Full Market Value of this property as of July 1, 2015 was: 13,400 If you feel your assessment is too high, you have the right to seek a reduction in the future. For further information,

please talk to your assessor or go to www.cattco.org/real_property. Please note that the period for filing complaints on the above assessment has passed.

Value Tax Purpose Full Value Estimate Value Exemption Exemption Tax Purpose Full Value Estimate

PROPERTY TAXES			% Change From	Taxable Assessed Value or Units	Rates per \$1000	
Taxing Purpose	<u>r</u>	<u> Fotal Tax Levy</u>	Prior Year		or per Unit	Tax Amount
County Tax - 2017		54,596,538	2.2	13,400.00	12.854959	172.26
Town Tax - 2017		486,474	0.5	13,400.00	4.152014	55.64
Arcade Fire	TOTAL	45,669	-13.8	13,400.00	.542396	7.27
If 65 or over, and this is your primary residence, you may be						
eligible for a Sr. Citizen exemption. You must apply by 3/1.						
For more information, call your assessor at 716/492-0961						

Property description(s): 07 06 03 Blooming Hill Sd Lot 13

renaity/interest	Amount	Total Due
0.00	235.17	235.17
2.35	235.17	237.52
4.70	235.17	239.87
	0.00 2.35	0.00 235.17 2.35 235.17

TOTAL TAXES DUE

\$235.17

Apply For Third Party Notification By: 12/15/2017

CHECK BOX [] AND RETURN ENTIRE BILL FOR RECEIPT

Bill No. 000827 2017 TOWN & COUNTY TAXES RECEIVER'S STUB 044200 6.004-1-18 Town of: Freedom Pay By: 01/31/2017 **Bank Code** 0.00 235.17 235.17 School: Yorkshire/pioneer 02/28/2017 2.35 235.17 237.52 Property Address: TOTAL TAXES DUE Scotch Rd 03/31/2017 4.70 235.17 239.87 \$235.17

Mesiah Frank Mesiah Ulrica A 78 Crescent Ave Buffalo, NY 14214



* For Fiscal Year 01/01/2017 to 12/31/2017

* Warrant Date 01/01/2017

Bill No. Sequence No.

000828 844

Page No.

1 of 1

MAKE CHECKS PAYABLE TO:

Freedom Tax Collector 1188 Eagle Street POB 89 Sandusky, NY 14133

716-492-0961 ext 1

TO PAY IN PERSON

Sat 9:00AM - Noon

1188 Eagle St Mon 9:00AM-1PM Wed noon-3PM (Jan only) Thurs 12-3PM (Jan only) & 6-8 Fri 9:00AM-1PM

Metz Charles L Jr Metz Dawn M 29 Dow Rd Freedom, NY 14065

SWIS S/B/L ADDRESS & LEGAL DESCRIPTION & CK DIGIT

14.002-2-5 044200 Address: 29 Dow Rd Town of: Freedom

Yorkshire/pioneer School:

NYS Tax & Finance School District Code: 210 - 1 Family Res Roll Sect. 1

108,800

100.00

108,800

Parcel Dimensions: 210.00 X 185.00

Account No. 0233 **Bank Code** 017

Estimated State Aid:

CNTY 21,300,484

TOWN 92,000

PROPERTY TAXPAYER'S BILL OF RIGHTS

The Total Assessed Value of this property is:

For more information, call your assessor at 716/492-0961

The Uniform Percentage of Value used to establish assessments in your municipality was: The assessor estimates the Full Market Value of this property as of July 1, 2015 was:

If you feel your assessment is too high, you have the right to seek a reduction in the future. For further information, please talk to your assessor or go to www.cattco.org/real_property. Please note that the period for filing complaints on the above assessment has passed.

Value Tax Purpose Full Value Estimate Value Exemption Exemption Tax Purpose Full Value Estimate

PROPERTY TAX	<u>ES</u>		% Change From	Taxable Assessed Value or Units	Rates per \$1000	
Taxing Purpose		Total Tax Levy	Prior Year		or per Unit	Tax Amount
County Tax - 2017		54,596,538	2.2	108,800.00	12.854959	1,398.62
Town Tax - 2017		486,474	0.5	108,800.00	4.152014	451.74
Arcade Fire	TOTAL	45,669	-13.8	108,800.00	.542396	59.01
If 65 or over, and th	nis is your prima	ry residence, you may be				
eligible for a Sr. Cit	tizen exemption.	You must apply by 3/1.				

Property description(s): 05 06 03

PENALTY SCHEDULE	Penaity/Interest	<u>Amount</u>	Total Due
Due By: 01/31/2017	0.00	1,909.37	1,909.37
02/28/2017	19.09	1,909.37	1,928.46
03/31/2017	38.19	1,909.37	1,947.56

TOTAL TAXES DUE

\$1,909.37

Apply For Third Party Notification By: 12/15/2017

CHECK BOX [] AND RETURN ENTIRE BILL FOR RECEIPT

Bill No. 000828 2017 TOWN & COUNTY TAXES 044200 RECEIVER'S STUB 14.002-2-5 Town of: Freedom Pay By: 01/31/2017 Bank Code 017 0.00 1,909.37 1.909.37 School: Yorkshire/pioneer 02/28/2017 19.09 1,909.37 1,928.46 Property Address: TOTAL TAXES DUE 29 Dow Rd 03/31/2017 38.19 1,909.37 1,947.56 \$1,909.37

Metz Charles L Jr Metz Dawn M 29 Dow Rd Freedom, NY 14065



* For Fiscal Year 01/01/2017 to 12/31/2017

* Warrant Date 01/01/2017

Bill No. Sequence No.

000829

845 Page No. 1 of 1

MAKE CHECKS PAYABLE TO:

Freedom Tax Collector 1188 Eagle Street POB 89 Sandusky, NY 14133

716-492-0961 ext 1

TO PAY IN PERSON

1188 Eagle St Mon 9:00AM-1PM Wed noon-3PM (Jan only) Thurs 12-3PM (Jan only) & 6-8 Fri 9:00AM-1PM

Sat 9:00AM - Noon

Meyer Richard R Meyer Robin C 1035 Bray Rd Arcade, NY 14009

SWIS S/B/L ADDRESS & LEGAL DESCRIPTION & CK DIGIT

6.003-5-1.2 044200 Address: 1035 Bray Rd Town of: Freedom

School: Yorkshire/pioneer

NYS Tax & Finance School District Code: 210 - 1 Family Res Roll Sect. 1

140,000

100.00

140,000

Parcel Acreage: 4.05 Account No.

Bank Code

CNTY 21,300,484 **Estimated State Aid:**

TOWN 92,000

PROPERTY TAXPAYER'S BILL OF RIGHTS

The Total Assessed Value of this property is:

The Uniform Percentage of Value used to establish assessments in your municipality was: The assessor estimates the Full Market Value of this property as of July 1, 2015 was:

If you feel your assessment is too high, you have the right to seek a reduction in the future. For further information, please talk to your assessor or go to www.cattco.org/real_property. Please note that the period for filing complaints on the above assessment has passed.

Value Tax Purpose Full Value Estimate Value Exemption Exemption Tax Purpose Full Value Estimate

PROPERTY TAXI	E <u>S</u>		% Change From	Taxable Assessed Value or Units	Rates per \$1000		
Taxing Purpose		Total Tax Levy	Prior Year		or per Unit	Tax Amount	
County Tax - 2017		54,596,538	2.2	140,000.00	12.854959	1,799.69	
Town Tax - 2017		486,474	0.5	140,000.00	4.152014	581.28	
Arcade Fire	TOTAL	45,669	-13.8	140,000.00	.542396	75.94	
If 65 or over, and th	If 65 or over, and this is your primary residence, you may be						
eligible for a Sr. Citizen exemption. You must apply by 3/1.							
For more information	on, call your ass	essor at 716/492-0961					

Property description(s): 32 06 03

Penaity/Interest	Amount	<u> 1 otai Due</u>	
0.00	2,456.91	2,456.91	T
24.57	2,456.91	2,481.48	
49.14	2,456.91	2,506.05	
	0.00 24.57	0.00 2,456.91 24.57 2,456.91	0.00 2,456.91 2,456.91 24.57 2,456.91 2,481.48

OTAL TAXES DUE

\$2,456.91

Apply For Third Party Notification By: 12/15/2017

CHECK BOX [] AND RETURN ENTIRE BILL FOR RECEIPT

Bill No. 000829 2017 TOWN & COUNTY TAXES 044200 RECEIVER'S STUB 6.003-5-1.2 Town of: Freedom Pay By: 01/31/2017 **Bank Code** 0.00 2,456,91 2,456,91 School: Yorkshire/pioneer 02/28/2017 24.57 2,456.91 2,481.48 Property Address: 1035 Bray Rd TOTAL TAXES DUE 03/31/2017 49.14 2,456.91 2,506.05 \$2,456.91

Meyer Richard R Meyer Robin C 1035 Bray Rd Arcade, NY 14009



* For Fiscal Year 01/01/2017 to 12/31/2017

* Warrant Date 01/01/2017

Bill No. Sequence No.

000830 846

Page No. 1 of 1

MAKE CHECKS PAYABLE TO:

Freedom Tax Collector 1188 Eagle Street POB 89 Sandusky, NY 14133

716-492-0961 ext 1

TO PAY IN PERSON

Sat 9:00AM - Noon

1188 Eagle St Mon 9:00AM-1PM Wed noon-3PM (Jan only) Thurs 12-3PM (Jan only) & 6-8 Fri 9:00AM-1PM

Mevers Daniel J 2343 Fisher Blake Rd Freedom, NY 14065

SWIS S/B/L ADDRESS & LEGAL DESCRIPTION & CK DIGIT

13.004-1-28 044200

Address: 2343 Fisher Blake Rd

Town of: Freedom

School: Yorkshire/pioneer

NYS Tax & Finance School District Code:

108,000

100.00

108,000

210 - 1 Family Res Roll Sect. 1

Parcel Acreage: 6.89 Account No. 0731 **Bank Code** 017

Estimated State Aid:

CNTY 21,300,484

TOWN 92,000

PROPERTY TAXPAYER'S BILL OF RIGHTS

The Total Assessed Value of this property is:

The Uniform Percentage of Value used to establish assessments in your municipality was: The assessor estimates the Full Market Value of this property as of July 1, 2015 was:

If you feel your assessment is too high, you have the right to seek a reduction in the future. For further information, please talk to your assessor or go to www.cattco.org/real_property. Please note that the period for filing complaints

on the above assessment has passed.

Exemption	<u>Value</u> <u>Tax Purpose</u>	Full Value Estimate	<u>Exemption</u>	Value	Tax Purpose	Full Value Estimate
Cw_15_vet/	12,000 COUNTY/TOWI	N 12,000				

PROPERTY TAXE	<u>s</u>		% Change From	Taxable Assessed Value or Units	Rates per \$1000		
Taxing Purpose		Total Tax Levy	Prior Year		or per Unit	Tax Amount	
County Tax - 2017		54,596,538	2.2	96,000.00	12.854959	1,234.08	
Town Tax - 2017		486,474	0.5	96,000.00	4.152014	398.59	
Delevan Fire	TOTAL	10,000	0.0	108,000.00	.422232	45.60	
If 65 or over, and this	s is your prima	ary residence, you may be					
eligible for a Sr. Citiz	eligible for a Sr. Citizen exemption. You must apply by 3/1.						
For more information	, call your ass	sessor at 716/492-0961					

Property description(s): 20 06 04

PENALTY SCHEDULE	Penaity/Interest Amount		<u> 1 otai Due</u>	TOTA
Due By: 01/31/2017	0.00	1,678.27	1,678.27	TOTA
02/28/2017	16.78	1,678.27	1,695.05	
03/31/2017	33.57	1,678.27	1,711.84	
		,	,	

AL TAXES DUE

\$1,678.27

Apply For Third Party Notification By: 12/15/2017

CHECK BOX [] AND RETURN ENTIRE BILL FOR RECEIPT

Bill No. 000830 2017 TOWN & COUNTY TAXES 044200 13.004-1-28 RECEIVER'S STUB Town of: Freedom Pay By: 01/31/2017 Bank Code 017 0.00 1.678.27 1,678.27 School: Yorkshire/pioneer 02/28/2017 16.78 1,678.27 1,695.05 Property Address: 2343 Fisher Blake Rd TOTAL TAXES DUE 03/31/2017 1,678.27 1,711.84 33.57 \$1,678.27

Meyers Daniel J 2343 Fisher Blake Rd Freedom, NY 14065



* For Fiscal Year 01/01/2017 to 12/31/2017

* Warrant Date 01/01/2017

Bill No. Sequence No.

000831 847

Page No. 1 of 1

MAKE CHECKS PAYABLE TO:

Freedom Tax Collector 1188 Eagle Street POB 89 Sandusky, NY 14133

716-492-0961 ext 1

TO PAY IN PERSON

1188 Eagle St Mon 9:00AM-1PM Wed noon-3PM (Jan only) Thurs 12-3PM (Jan only) & 6-8 Fri 9:00AM-1PM

Sat 9:00AM - Noon

Mevers Donald W 11515 Rte 98 Freedom, NY 14065

SWIS S/B/L ADDRESS & LEGAL DESCRIPTION & CK DIGIT

14.005-1-9.1 044200 Address: 11515 Rte 98 Town of: Freedom

School: Yorkshire/pioneer

NYS Tax & Finance School District Code:

105,000

100.00

105,000

210 - 1 Family Res Roll Sect. 1 **Parcel Dimensions:** 133.80 X 195.00

Account No. 0120 **Bank Code** 032

Estimated State Aid:

CNTY 21,300,484

TOWN 92,000

PROPERTY TAXPAYER'S BILL OF RIGHTS

The Total Assessed Value of this property is:

The Uniform Percentage of Value used to establish assessments in your municipality was: The assessor estimates the Full Market Value of this property as of July 1, 2015 was:

If you feel your assessment is too high, you have the right to seek a reduction in the future. For further information, please talk to your assessor or go to www.cattco.org/real_property. Please note that the period for filing complaints on the above assessment has passed.

For more information, call your assessor at 716/492-0961

Value Tax Purpose Full Value Estimate Value Exemption Exemption Tax Purpose Full Value Estimate Vetwar Cts 12,000 CO/TOWN/SCH 12,000

PROPERTY TAX	<u>ES</u>		% Change From	Taxable Assessed Value or Units	Rates per \$1000					
Taxing Purpose		Total Tax Levy	Prior Year		or per Unit	Tax Amount				
County Tax - 2017		54,596,538	2.2	93,000.00	12.854959	1,195.51				
Town Tax - 2017		486,474	0.5	93,000.00	4.152014	386.14				
Arcade Fire	TOTAL	45,669	-13.8	105,000.00	.542396	56.95				
Light	TOTAL	2,500	0.0	105,000.00	.249813	26.23				
If 65 or over, and this is your primary residence, you may be										
eligible for a Sr. Cit	izen exemption	eligible for a Sr. Citizen exemption. You must apply by 3/1.								

Property description(s): 38 06 03

PENALTY SCHEDULE	Penaity/Interest	Amount	<u> 1 otal Due</u>
Due By: 01/31/2017	0.00	1,664.83	1,664.83
02/28/2017	16.65	1,664.83	1,681.48
03/31/2017	33.30	1,664.83	1,698.13

TOTAL TAXES DUE

\$1,664.83

Apply For Third Party Notification By: 12/15/2017

CHECK BOX [] AND RETURN ENTIRE BILL FOR RECEIPT

Bill No. 000831 2017 TOWN & COUNTY TAXES 044200 14.005-1-9.1 RECEIVER'S STUB Town of: Freedom Pay By: 01/31/2017 Bank Code 032 0.00 1.664.83 1,664.83 School: Yorkshire/pioneer 02/28/2017 16.65 1,664.83 1,681.48 Property Address: 11515 Rte 98 TOTAL TAXES DUE 03/31/2017 33.30 1,664.83 1,698.13 \$1,664.83

Meyers Donald W 11515 Rte 98 Freedom, NY 14065



* For Fiscal Year 01/01/2017 to 12/31/2017

* Warrant Date 01/01/2017

Bill No. Sequence No. Page No.

000832

848 1 of 1

MAKE CHECKS PAYABLE TO:

Freedom Tax Collector 1188 Eagle Street POB 89 Sandusky, NY 14133

716-492-0961 ext 1

TO PAY IN PERSON

1188 Eagle St Mon 9:00AM-1PM Wed noon-3PM (Jan only) Thurs 12-3PM (Jan only) & 6-8

Fri 9:00AM-1PM Sat 9:00AM - Noon

Miles Michael E

10728 Marble Springs Rd Delevan, NY 14042

SWIS S/B/L ADDRESS & LEGAL DESCRIPTION & CK DIGIT

13.004-1-12 044200

Address: 10728 Marble Springs Rd

Town of: Freedom

School: Yorkshire/pioneer

NYS Tax & Finance School District Code:

210,000

100.00

210,000

240 - Rural res Roll Sect. 1

Parcel Acreage: 10.00 Account No. 0480 **Bank Code** 017

Estimated State Aid:

CNTY 21,300,484

TOWN 92,000

PROPERTY TAXPAYER'S BILL OF RIGHTS

The Total Assessed Value of this property is:

The Uniform Percentage of Value used to establish assessments in your municipality was:

The assessor estimates the Full Market Value of this property as of July 1, 2015 was:

If you feel your assessment is too high, you have the right to seek a reduction in the future. For further information,

please talk to your assessor or go to www.cattco.org/real_property. Please note that the period for filing complaints on the above assessment has passed.

Value Tax Purpose Full Value Estimate Value Exemption Exemption Tax Purpose Full Value Estimate

PROPERTY TAXE	E <u>S</u>		% Change From	Taxable Assessed Value or Units	Rates per \$1000		
Taxing Purpose		Total Tax Levy	Prior Year		or per Unit	Tax Amount	
County Tax - 2017		54,596,538	2.2	210,000.00	12.854959	2,699.54	
Town Tax - 2017		486,474	0.5	210,000.00	4.152014	871.92	
Delevan Fire	TOTAL	10,000	0.0	210,000.00	.422232	88.67	
If 65 or over, and thi	s is your prima	ary residence, you may be					
eligible for a Sr. Citi	eligible for a Sr. Citizen exemption. You must apply by 3/1.						
For more information	n, call your ass	sessor at 716/492-0961					

Property description(s): 19 06 03

Penalty/Interest	<u>Amount</u>	Total Due
0.00	3,660.13	3,660.13
36.60	3,660.13	3,696.73
73.20	3,660.13	3,733.33
	0.00 36.60	0.00 3,660.13 36.60 3,660.13

TOTAL TAXES DUE

\$3,660.13

Apply For Third Party Notification By: 12/15/2017

CHECK BOX [] AND RETURN ENTIRE BILL FOR RECEIPT

Bill No. 000832 2017 TOWN & COUNTY TAXES 044200 13.004-1-12 RECEIVER'S STUB Freedom Town of: Pay By: 01/31/2017 Bank Code 017 0.00 3,660.13 3,660.13 School: Yorkshire/pioneer 02/28/2017 36.60 3,660.13 3,696.73 Property Address: TOTAL TAXES DUE 10728 Marble Springs Rd 03/31/2017 3,660.13 3,733.33 73.20 \$3,660.13

Miles Michael E 10728 Marble Springs Rd Delevan, NY 14042



* For Fiscal Year 01/01/2017 to 12/31/2017

* Warrant Date 01/01/2017

Bill No. Sequence No.

000833 849

Page No. 1 of 1

MAKE CHECKS PAYABLE TO:

Freedom Tax Collector 1188 Eagle Street POB 89 Sandusky, NY 14133

716-492-0961 ext 1

DDODEDTV TAYES

TO PAY IN PERSON

Sat 9:00AM - Noon

1188 Eagle St Mon 9:00AM-1PM Wed noon-3PM (Jan only) Thurs 12-3PM (Jan only) & 6-8 Fri 9:00AM-1PM

Milks Bryan PO Box 249 Delevan, NY 14042 SWIS S/B/L ADDRESS & LEGAL DESCRIPTION & CK DIGIT

044200 22.002-1-19

Address: Lime Lake-Elton Rd

Town of: Freedom

Yorkshire/pioneer School:

NYS Tax & Finance School District Code:

7,100

7,100

100.00

314 - Rural vac<10 Roll Sect. 1 **Parcel Dimensions:** 106.00 X 126.25

Account No. 0267

Bank Code

Estimated State Aid:

CNTY 21,300,484

TOWN 92,000

PROPERTY TAXPAYER'S BILL OF RIGHTS

The Total Assessed Value of this property is:

The Uniform Percentage of Value used to establish assessments in your municipality was:

The assessor estimates the Full Market Value of this property as of July 1, 2015 was:

If you feel your assessment is too high, you have the right to seek a reduction in the future. For further information, please talk to your assessor or go to www.cattco.org/real_property. Please note that the period for filing complaints on the above assessment has passed.

Exemption	<u>Value</u>	Tax Purpose	Full Value Estimate	Exemption	<u>Value</u>	Tax Purpose	Full Value Estimate
------------------	--------------	-------------	---------------------	------------------	--------------	-------------	---------------------

Taxing Purpose	Total Tax Levy	% Change From <u>Prior Year</u>	Taxable Assessed Value or Units	Rates per \$1000 or per Unit	Tax Amount
County Tax - 2017	54,596,538	2.2	7,100.00	12.854959	91.27
Town Tax - 2017	486,474	0.5	7,100.00	4.152014	29.48
School Relevy					105.52
Delevan Fire TOTAL	10,000	0.0	7,100.00	.422232	3.00
If 65 or over, and this is your prin	nary residence, you may be				
eligible for a Sr. Citizen exemption	on. You must apply by 3/1.				
For more information, sall your a	ssassar at 716/402 0061				

For more information, call your assessor at 716/492-0961 Taxes from one or more prior levies remain due and owing. For payment information contact the County Treasurers

Office at 716/701-3296 or 716/938-2290.

CONTINUED FAILURE TO PAY ALL OF THE TAXES LEVIED AGAINST THE

PROPERTY WILL RESULT IN THE LOSS OF YOUR PROPERTY.

Property description(s): 18 06 04

PO Box 249 Delevan, NY 14042

PENALTY SCHEDULE	Penalty/Interest	Amount	Total Due	TOTAL TAXECDIE	\$22
Due By: 01/31/2017	0.00	229.27	229.27	TOTAL TAXES DUE	\$229
02/28/2017	2.29	229.27	231.56		
03/31/2017	4.59	229.27	233.86		

29.27

Apply For Third Party Notification By: 12/15/2017

CHECK BOX [] AND RETURN ENTIRE BILL FOR RECEIPT

		2017 TOWN & (COUNTY TA	XES		Bill No. 000833
Town of:	Freedom	RECEIVER'S	S STUB			044200 22.002-1-19
School:	Yorkshire/pioneer	Pay By: 01/31/2017	0.00	229.27	229.27	Bank Code
Property Address:	Lime Lake-Elton Rd	02/28/2017	2.29	229.27	231.56	TOTAL TAXES DUE
1 7	Emic Euro Enon Rd	03/31/2017	4.59	229.27	233.86	\$229.27
Milks Bryan						** Prior Taxes Due **



* For Fiscal Year 01/01/2017 to 12/31/2017

* Warrant Date 01/01/2017

Bill No. Sequence No.

000834 850

Page No.

1 of 1

MAKE CHECKS PAYABLE TO:

Freedom Tax Collector 1188 Eagle Street POB 89 Sandusky, NY 14133

716-492-0961 ext 1

DDODEDTV TAVES

TO PAY IN PERSON

Sat 9:00AM - Noon

1188 Eagle St Mon 9:00AM-1PM Wed noon-3PM (Jan only) Thurs 12-3PM (Jan only) & 6-8 Fri 9:00AM-1PM

Milks Brvan R 36 N Main St Delevan, NY 14042

SWIS S/B/L ADDRESS & LEGAL DESCRIPTION & CK DIGIT

044200 14.002-1-7.1 Address: 468 Freedom Rd Town of: Freedom

School: Yorkshire/pioneer **NYS Tax & Finance School District Code:**

210 - 1 Family Res Roll Sect. 1 **Parcel Dimensions:** 300.00 X 166.00

Account No.

Bank Code

CNTY 21,300,484 **Estimated State Aid:**

72,200

TOWN 92,000

PROPERTY TAXPAYER'S BILL OF RIGHTS

The Total Assessed Value of this property is:

The Uniform Percentage of Value used to establish assessments in your municipality was: 100.00 The assessor estimates the Full Market Value of this property as of July 1, 2015 was: 72,200

If you feel your assessment is too high, you have the right to seek a reduction in the future. For further information, please talk to your assessor or go to www.cattco.org/real_property. Please note that the period for filing complaints

on the above assessment has passed. Value Tax Purnose

on the above assessment has passed.							
Exemption	<u>Value</u> <u>T</u>	Tax Purpose	Full Value Estimate	Exemption	<u>Value</u>	Tax Purpose	Full Value Estimate

Taxing Purpose	Total Tax Levy	% Change From <u>Prior Year</u>	Taxable Assessed Value or Units	Rates per \$1000 or per Unit	Tax Amount		
County Tax - 2017	54,596,538	2.2	72,200.00	12.854959	928.13		
Town Tax - 2017	486,474	0.5	72,200.00	4.152014	299.78		
School Relevy					1,073.11		
Arcade Fire TOTAL	45,669	-13.8	72,200.00	.542396	39.16		
If 65 or over, and this is your primary residence, you may be							
eligible for a Sr. Citizen exemption. You must apply by 3/1.							

For more information, call your assessor at 716/492-0961 Taxes from one or more prior levies remain due and owing. For payment information contact the County Treasurers

Office at 716/701-3296 or 716/938-2290.

CONTINUED FAILURE TO PAY ALL OF THE TAXES LEVIED AGAINST THE

PROPERTY WILL RESULT IN THE LOSS OF YOUR PROPERTY.

Property description(s): 13 06 03

PENALTY SCHEDULE	Penalty/Interest	<u>Amount</u>	Total Due	TOTAL TAXES
Due By: 01/31/2017	0.00	2,340.18	2,340.18	TOTAL TAXES
02/28/2017	23.40	2,340.18	2,363.58	
03/31/2017	46.80	2,340.18	2,386.98	

DUE

\$2,340.18

000834

Apply For Third Party Notification By: 12/15/2017

CHECK BOX [] AND RETURN ENTIRE BILL FOR RECEIPT

2017 TOWN & COUNTY TAXES 044200 14.002-1-7.1 RECEIVER'S STUB Town of: Freedom Pay By: 01/31/2017 **Bank Code** 0.00 2,340.18 2.340.18 School: Yorkshire/pioneer 02/28/2017 23.40 2,340.18 2,363.58 Property Address: 468 Freedom Rd TOTAL TAXES DUE

Milks Bryan R 36 N Main St Delevan, NY 14042

46.80 2,340.18 03/31/2017 2,386.98

\$2,340.18

Bill No.

** Prior Taxes Due **



* For Fiscal Year 01/01/2017 to 12/31/2017

* Warrant Date 01/01/2017

Bill No. Sequence No.

000835 851

Page No.

1 of 1

MAKE CHECKS PAYABLE TO:

Freedom Tax Collector 1188 Eagle Street POB 89 Sandusky, NY 14133

716-492-0961 ext 1

TO PAY IN PERSON

1188 Eagle St Mon 9:00AM-1PM Wed noon-3PM (Jan only) Thurs 12-3PM (Jan only) & 6-8

Fri 9:00AM-1PM Sat 9:00AM - Noon

Milks Brvan R 36 N Main St Delevan, NY 14042

SWIS S/B/L ADDRESS & LEGAL DESCRIPTION & CK DIGIT

22.002-1-17 044200

Address: 10265 Marble Springs Rd

Town of: Freedom

School: Yorkshire/pioneer

NYS Tax & Finance School District Code:

103,400

100.00

103,400

220 - 2 Family Res Roll Sect. 1 **Parcel Dimensions:** 124.80 X 129.37

Account No.

Bank Code

Estimated State Aid:

CNTY 21,300,484

TOWN 92,000

PROPERTY TAXPAYER'S BILL OF RIGHTS

The Total Assessed Value of this property is:

The Uniform Percentage of Value used to establish assessments in your municipality was:

The assessor estimates the Full Market Value of this property as of July 1, 2015 was:

If you feel your assessment is too high, you have the right to seek a reduction in the future. For further information, please talk to your assessor or go to www.cattco.org/real_property. Please note that the period for filing complaints on the above assessment has passed.

Value Tax Purpose Full Value Estimate Value Exemption Exemption Tax Purpose Full Value Estimate

PROPERTY TAXES		% Change From	Taxable Assessed Value or Units	Rates per \$1000				
Taxing Purpose	Total Tax Levy	Prior Year		or per Unit	Tax Amount			
County Tax - 2017	54,596,538	2.2	103,400.00	12.854959	1,329.20			
Town Tax - 2017	486,474	0.5	103,400.00	4.152014	429.32			
Delevan Fire TOTA	L 10,000	0.0	103,400.00	.422232	43.66			
If 65 or over and this is your primary residence, you may be								

If 65 or over, and this is your primary residence, you may be eligible for a Sr. Citizen exemption. You must apply by 3/1.

For more information, call your assessor at 716/492-0961 Taxes from one or more prior levies remain due and owing.

For payment information contact the County Treasurers

Office at 716/701-3296 or 716/938-2290.

CONTINUED FAILURE TO PAY ALL OF THE TAXES LEVIED AGAINST THE

PROPERTY WILL RESULT IN THE LOSS OF YOUR PROPERTY.

Property description(s): 18 06 04

PENALTY SCHEDULE	Penalty/Interest	Amount	Total Due	
Due By: 01/31/2017	0.00	1,802.18	1,802.18	
02/28/2017	18.02	1,802.18	1,820.20	
03/31/2017	36.04	1,802.18	1,838.22	

TOTAL TAXES DUE

\$1,802.18

000835

22.002-1-17

Apply For Third Party Notification By: 12/15/2017

Freedom

Yorkshire/pioneer

10265 Marble Springs Rd

CHECK BOX [] AND RETURN ENTIRE BILL FOR RECEIPT

2017 TOWN & COUNTY TAXES RECEIVER'S STUB

Pay By: 01/31/2017 0.00

1.802.18 1.802.18 02/28/2017 18.02 1,802.18 1,820.20 03/31/2017 1,802.18 1,838.22 36.04

TOTAL TAXES DUE \$1,802.18

Bill No.

044200

Bank Code

** Prior Taxes Due **

Milks Bryan R 36 N Main St Delevan, NY 14042

Town of:

School:

Property Address:



* For Fiscal Year 01/01/2017 to 12/31/2017

* Warrant Date 01/01/2017

Bill No. Sequence No.

000836 852

Page No.

1 of 1

MAKE CHECKS PAYABLE TO:

Freedom Tax Collector 1188 Eagle Street POB 89 Sandusky, NY 14133

716-492-0961 ext 1

TO PAY IN PERSON

Sat 9:00AM - Noon

1188 Eagle St Mon 9:00AM-1PM Wed noon-3PM (Jan only) Thurs 12-3PM (Jan only) & 6-8 Fri 9:00AM-1PM

Milks Geoffrey G Milks Stephanie L 1715 Green Rd Freedom, NY 14065

SWIS S/B/L ADDRESS & LEGAL DESCRIPTION & CK DIGIT

13.002-1-27.10 044200 Address: 1715 Green Rd Town of: Freedom

Yorkshire/pioneer School:

NYS Tax & Finance School District Code:

101.900

100.00

101.900

210 - 1 Family Res Roll Sect. 1 Parcel Acreage: 9.75

Account No. 1146 **Bank Code** 005

Estimated State Aid:

CNTY 21,300,484

TOWN 92,000

PROPERTY TAXPAYER'S BILL OF RIGHTS

The Total Assessed Value of this property is:

The Uniform Percentage of Value used to establish assessments in your municipality was: The assessor estimates the Full Market Value of this property as of July 1, 2015 was:

If you feel your assessment is too high, you have the right to seek a reduction in the future. For further information, please talk to your assessor or go to www.cattco.org/real_property. Please note that the period for filing complaints on the above assessment has passed.

For more information, call your assessor at 716/492-0961

Value Tax Purpose Full Value Estimate Value Exemption Exemption Tax Purpose Full Value Estimate

PROPERTY TAX Taxing Purpose	<u>KES</u>	Total Tax Levy	% Change From <u>Prior Year</u>	Taxable Assessed Value or Units	Rates per \$1000 or per Unit	Tax Amount	
County Tax - 2017	7	54,596,538	2.2	101,900.00	12.854959	1,309.92	
Town Tax - 2017		486,474	0.5	101,900.00	4.152014	423.09	
Arcade Fire	TOTAL	45,669	-13.8	101,900.00	.542396	55.27	
If 65 or over, and this is your primary residence, you may be							
eligible for a Sr. Citizen exemption. You must apply by 3/1.							

Property description(s): 06/14 06 04

PENALTY SCHEDULE	Penaity/Interest	<u>Amount</u>	Total Due
Due By: 01/31/2017	0.00	1,788.28	1,788.28
02/28/2017	17.88	1,788.28	1,806.16
03/31/2017	35.77	1,788.28	1,824.05

TOTAL TAXES DUE

\$1,788.28

Apply For Third Party Notification By: 12/15/2017

CHECK BOX [] AND RETURN ENTIRE BILL FOR RECEIPT

Bill No. 000836 2017 TOWN & COUNTY TAXES 044200 13.002-1-27.10 RECEIVER'S STUB Town of: Freedom Pay By: 01/31/2017 Bank Code 005 0.00 1.788.28 1.788.28 School: Yorkshire/pioneer 02/28/2017 17.88 1,788.28 1,806.16 Property Address: 1715 Green Rd TOTAL TAXES DUE 03/31/2017 35.77 1,788.28 1,824.05 \$1,788.28

Milks Geoffrey G Milks Stephanie L 1715 Green Rd Freedom, NY 14065



* For Fiscal Year 01/01/2017 to 12/31/2017

* Warrant Date 01/01/2017

Bill No. Sequence No.

1.00

000837

Page No. 1 of 1

853

MAKE CHECKS PAYABLE TO:

Freedom Tax Collector 1188 Eagle Street POB 89 Sandusky, NY 14133

716-492-0961 ext 1

TO PAY IN PERSON

Sat 9:00AM - Noon

1188 Eagle St Mon 9:00AM-1PM Wed noon-3PM (Jan only) Thurs 12-3PM (Jan only) & 6-8 Fri 9:00AM-1PM

Miller Alice A Miller Frank A Sr 10348 Ashcraft Rd Delevan, NY 14042

SWIS S/B/L ADDRESS & LEGAL DESCRIPTION & CK DIGIT

22.002-2-2.2 044200

Address: 10348 Ashcraft Rd

Town of: Freedom

Yorkshire/pioneer School:

NYS Tax & Finance School District Code:

210 - 1 Family Res Roll Sect. 1

Parcel Acreage: Account No.

Bank Code

CNTY 21,300,484 **Estimated State Aid:**

80,100

100.00

80,100

TOWN 92,000

PROPERTY TAXPAYER'S BILL OF RIGHTS

The Total Assessed Value of this property is:

The Uniform Percentage of Value used to establish assessments in your municipality was: The assessor estimates the Full Market Value of this property as of July 1, 2015 was:

If you feel your assessment is too high, you have the right to seek a reduction in the future. For further information, please talk to your assessor or go to www.cattco.org/real_property. Please note that the period for filing complaints on the above assessment has passed.

For more information, call your assessor at 716/492-0961

Value Tax Purpose Full Value Estimate Value Exemption Exemption Tax Purpose Full Value Estimate

PROPERTY TAXES		% Change From	Taxable Assessed Value or Units	Rates per \$1000		
Taxing Purpose		Total Tax Levy	Prior Year		or per Unit	Tax Amount
County Tax - 2017		54,596,538	2.2	80,100.00	12.854959	1,029.68
Town Tax - 2017		486,474	0.5	80,100.00	4.152014	332.58
Delevan Fire	TOTAL	10,000	0.0	80,100.00	.422232	33.82
If 65 or over, and this is your primary residence, you may be						
eligible for a Sr. Citizen exemption. You must apply by 3/1.						

Property description(s): 10 06 04

Penalty/Interest	<u>Amount</u>	Total Due
0.00	1,396.08	1,396.08
13.96	1,396.08	1,410.04
27.92	1,396.08	1,424.00
	0.00 13.96	0.00 1,396.08 13.96 1,396.08

TOTAL TAXES DUE

\$1,396.08

Apply For Third Party Notification By: 12/15/2017

CHECK BOX [] AND RETURN ENTIRE BILL FOR RECEIPT

Bill No. 000837 2017 TOWN & COUNTY TAXES 044200 22.002-2-2.2 RECEIVER'S STUB Town of: Freedom Pay By: 01/31/2017 **Bank Code** 0.00 1.396.08 1,396.08 School: Yorkshire/pioneer 02/28/2017 13.96 1,396.08 1,410.04 Property Address: 10348 Ashcraft Rd TOTAL TAXES DUE 03/31/2017 27.92 1,396.08 1,424.00 \$1,396.08

Miller Alice A Miller Frank A Sr 10348 Ashcraft Rd Delevan, NY 14042



* For Fiscal Year 01/01/2017 to 12/31/2017

* Warrant Date 01/01/2017

Bill No. Sequence No.

000838 854

1 of 1

Page No.

MAKE CHECKS PAYABLE TO:

Freedom Tax Collector 1188 Eagle Street POB 89 Sandusky, NY 14133

716-492-0961 ext 1

TO PAY IN PERSON

1188 Eagle St Mon 9:00AM-1PM Wed noon-3PM (Jan only) Thurs 12-3PM (Jan only) & 6-8

Fri 9:00AM-1PM Sat 9:00AM - Noon

Miller Alice A Miller Frank A Sr 10348 Ashcraft Rd Delevan, NY 14042 SWIS S/B/L ADDRESS & LEGAL DESCRIPTION & CK DIGIT

22.002-2-2.2/1 044200 Address: 10348 Ashcraft Rd

Town of: Freedom

School: Yorkshire/pioneer

NYS Tax & Finance School District Code:

70,700

100.00

70,700

270 - Mfg housing Roll Sect. 1

51.12

Parcel Acreage: Account No. 5036

Bank Code

Estimated State Aid:

CNTY 21,300,484

TOWN 92,000

PROPERTY TAXPAYER'S BILL OF RIGHTS

The Total Assessed Value of this property is:

The Uniform Percentage of Value used to establish assessments in your municipality was: The assessor estimates the Full Market Value of this property as of July 1, 2015 was:

If you feel your assessment is too high, you have the right to seek a reduction in the future. For further information, please talk to your assessor or go to www.cattco.org/real_property. Please note that the period for filing complaints

on the above assessment has passed.

For more information, call your assessor at 716/492-0961

Value Tax Purpose Full Value Estimate Value Exemption Exemption Tax Purpose Full Value Estimate

PROPERTY TAXE	<u>S</u>		% Change From	Taxable Assessed Value or Units	Rates per \$1000		
Taxing Purpose		Total Tax Levy	Prior Year		or per Unit	Tax Amount	
County Tax - 2017		54,596,538	2.2	70,700.00	12.854959	908.85	
Town Tax - 2017		486,474	0.5	70,700.00	4.152014	293.55	
Delevan Fire	TOTAL	10,000	0.0	70,700.00	.422232	29.85	
If 65 or over, and this is your primary residence, you may be							
eligible for a Sr. Citizen exemption. You must apply by 3/1.							

Property description(s): 10 06 04

Penaity/Interest	<u>Amount</u>	<u> 1 otai Due</u>
0.00	1,232.25	1,232.25
12.32	1,232.25	1,244.57
24.65	1,232.25	1,256.90
	0.00 12.32	0.00 1,232.25 12.32 1,232.25

TOTAL TAXES DUE

\$1,232.25

Apply For Third Party Notification By: 12/15/2017

CHECK BOX [] AND RETURN ENTIRE BILL FOR RECEIPT

Bill No. 000838 2017 TOWN & COUNTY TAXES 044200 22.002-2-2.2/1 RECEIVER'S STUB Town of: Freedom Pay By: 01/31/2017 **Bank Code** 0.00 1.232.25 1.232.25 School: Yorkshire/pioneer 02/28/2017 12.32 1,232.25 1,244.57 Property Address: 10348 Ashcraft Rd TOTAL TAXES DUE 03/31/2017 24.65 1,232.25 1,256.90 \$1,232.25

Miller Alice A Miller Frank A Sr 10348 Ashcraft Rd Delevan, NY 14042



* For Fiscal Year 01/01/2017 to 12/31/2017

* Warrant Date 01/01/2017

Bill No. Sequence No. Page No.

000839 855

1 of 1

MAKE CHECKS PAYABLE TO:

Freedom Tax Collector 1188 Eagle Street POB 89 Sandusky, NY 14133

716-492-0961 ext 1

TO PAY IN PERSON

1188 Eagle St Mon 9:00AM-1PM Wed noon-3PM (Jan only) Thurs 12-3PM (Jan only) & 6-8

Fri 9:00AM-1PM Sat 9:00AM - Noon

Miller Azalia Miller Roger

11053 Depot St Freedom, NY 14065-9797 Town of: Freedom School: Yorkshire/pioneer

14.002-2-28

NYS Tax & Finance School District Code:

86,700

100.00

86,700

11053 Depot St

SWIS S/B/L ADDRESS & LEGAL DESCRIPTION & CK DIGIT

210 - 1 Family Res Roll Sect. 1 **Parcel Dimensions:**

Account No.

Estimated State Aid:

82.50 X 296.42

CNTY 21,300,484

TOWN 92,000

Bank Code

044200

Address:

PROPERTY TAXPAYER'S BILL OF RIGHTS

The Total Assessed Value of this property is:

The Uniform Percentage of Value used to establish assessments in your municipality was:

The assessor estimates the Full Market Value of this property as of July 1, 2015 was:

If you feel your assessment is too high, you have the right to seek a reduction in the future. For further information, please talk to your assessor or go to www.cattco.org/real_property. Please note that the period for filing complaints

on the above assessment has passed.

For more information, call your assessor at 716/492-0961

Value Tax Purpose Full Value Estimate Value Exemption Exemption Tax Purpose Full Value Estimate

PROPERTY TAX Taxing Purpose	<u>ES</u>	Total Tax Levy	% Change From <u>Prior Year</u>	Taxable Assessed Value or Units	Rates per \$1000 or per Unit	Tax Amount
County Tax - 2017		54,596,538	2.2	86,700.00	12.854959	1,114.52
Town Tax - 2017		486,474	0.5	86,700.00	4.152014	359.98
Arcade Fire	TOTAL	45,669	-13.8	86,700.00	.542396	47.03
If 65 or over, and this is your primary residence, you may be						
eligible for a Sr. Citizen exemption. You must apply by 3/1.						

Property description(s): 13 06 03

PENALTY SCHEDULE	Penaity/Interest	<u>Amount</u>	Total Due
Due By: 01/31/2017	0.00	1,521.53	1,521.53
02/28/2017	15.22	1,521.53	1,536.75
03/31/2017	30.43	1,521.53	1,551.96

TOTAL TAXES DUE

30.43

\$1,521.53

000839

\$1,521.53

14.002-2-28

Apply For Third Party Notification By: 12/15/2017

1,551.96

CHECK BOX [] AND RETURN ENTIRE BILL FOR RECEIPT

Bill No. 2017 TOWN & COUNTY TAXES 044200 RECEIVER'S STUB Freedom Pay By: 01/31/2017 **Bank Code** 0.00 1.521.53 1,521.53 Yorkshire/pioneer 02/28/2017 15.22 1,521.53 1,536.75 Property Address: TOTAL TAXES DUE 11053 Depot St

03/31/2017

Miller Azalia Miller Roger 11053 Depot St Freedom, NY 14065-9797

Town of:

School:



1,521.53

* For Fiscal Year 01/01/2017 to 12/31/2017

* Warrant Date 01/01/2017

Bill No. Sequence No.

000840 856

Page No. 1 of 1

MAKE CHECKS PAYABLE TO:

Freedom Tax Collector 1188 Eagle Street POB 89 Sandusky, NY 14133

716-492-0961 ext 1

TO PAY IN PERSON

1188 Eagle St Mon 9:00AM-1PM Wed noon-3PM (Jan only) Thurs 12-3PM (Jan only) & 6-8

Fri 9:00AM-1PM Sat 9:00AM - Noon

Miller Henry A Miller Kathy L 11622 NYS Rte 16 Delevan, NY 14042 SWIS S/B/L ADDRESS & LEGAL DESCRIPTION & CK DIGIT

13.004-1-21 044200

Address: 10513 Delevan-Elton Rd

Town of: Freedom

School: Yorkshire/pioneer

NYS Tax & Finance School District Code:

27,000

100.00

27,000

210 - 1 Family Res Roll Sect. 1

1.79

Parcel Acreage: Account No.

Bank Code

Estimated State Aid:

CNTY 21,300,484

TOWN 92,000

PROPERTY TAXPAYER'S BILL OF RIGHTS

The Total Assessed Value of this property is:

The Uniform Percentage of Value used to establish assessments in your municipality was: The assessor estimates the Full Market Value of this property as of July 1, 2015 was:

If you feel your assessment is too high, you have the right to seek a reduction in the future. For further information, please talk to your assessor or go to www.cattco.org/real_property. Please note that the period for filing complaints on the above assessment has passed.

Value Tax Purpose Full Value Estimate Value Exemption Exemption Tax Purpose Full Value Estimate

PROPERTY TAXE Taxing Purpose	E <u>S</u>	<u>Total Tax Levy</u>	% Change From <u>Prior Year</u>	Taxable Assessed Value or Units	Rates per \$1000 or per Unit	Tax Amount
County Tax - 2017		54,596,538	2.2	27,000.00	12.854959	347.08
Town Tax - 2017		486,474	0.5	27,000.00	4.152014	112.10
Delevan Fire	TOTAL	10,000	0.0	27,000.00	.422232	11.40
If 65 or over, and this is your primary residence, you may be						
eligible for a Sr. Citizen exemption. You must apply by 3/1.						
For more informatio	n, call your ass	sessor at 716/492-0961				

Property description(s): 27 06 04

PENALTY SCHEDULE	Penalty/Interest	Amount	Total Due
Due By: 01/31/2017	0.00	470.58	470.58
02/28/2017	4.71	470.58	475.29
03/31/2017	9.41	470.58	479.99

TOTAL TAXES DUE

\$470.58

Apply For Third Party Notification By: 12/15/2017



CHECK BOX [] AND RETURN ENTIRE BILL FOR RECEIPT

Bill No. 000840 2017 TOWN & COUNTY TAXES 044200 RECEIVER'S STUB 13.004-1-21 Town of: Freedom Pay By: 01/31/2017 **Bank Code** 0.00 470.58 470.58 School: Yorkshire/pioneer 02/28/2017 4.71 470.58 475.29 Property Address: 10513 Delevan-Elton Rd TOTAL TAXES DUE 479.99 03/31/2017 9.41 470.58 \$470.58

Miller Henry A Miller Kathy L 11622 NYS Rte 16 Delevan, NY 14042



* For Fiscal Year 01/01/2017 to 12/31/2017

* Warrant Date 01/01/2017

Bill No. Sequence No.

000841

857

Page No. 1 of 1

MAKE CHECKS PAYABLE TO:

Freedom Tax Collector 1188 Eagle Street POB 89 Sandusky, NY 14133

716-492-0961 ext 1

TO PAY IN PERSON

Sat 9:00AM - Noon

1188 Eagle St Mon 9:00AM-1PM Wed noon-3PM (Jan only) Thurs 12-3PM (Jan only) & 6-8 Fri 9:00AM-1PM

Miller Robert J Nye Lindsey M 10784 Maple Grove Rd Freedom, NY 14065

SWIS S/B/L ADDRESS & LEGAL DESCRIPTION & CK DIGIT

14.003-1-20.4 044200

Address: 10784 Maple Grove Rd

Town of: Freedom

School: Yorkshire/pioneer

NYS Tax & Finance School District Code:

120,000

100.00

120,000

210 - 1 Family Res Roll Sect. 1

Parcel Acreage: Account No.

6.35

Bank Code

Estimated State Aid:

CNTY 21,300,484

TOWN 92,000

PROPERTY TAXPAYER'S BILL OF RIGHTS

The Total Assessed Value of this property is:

The Uniform Percentage of Value used to establish assessments in your municipality was: The assessor estimates the Full Market Value of this property as of July 1, 2015 was:

If you feel your assessment is too high, you have the right to seek a reduction in the future. For further information, please talk to your assessor or go to www.cattco.org/real_property. Please note that the period for filing complaints on the above assessment has passed.

For more information, call your assessor at 716/492-0961

Value Tax Purpose Full Value Estimate Value Exemption Exemption Tax Purpose Full Value Estimate

PROPERTY TAXES Taxing Purpose	_	Total Tax Levy	% Change From <u>Prior Year</u>	Taxable Assessed Value or Units	Rates per \$1000 or per Unit	Tax Amount
County Tax - 2017		54,596,538	2.2	120,000.00	12.854959	1,542.60
Town Tax - 2017		486,474	0.5	120,000.00	4.152014	498.24
Arcade Fire	TOTAL	45,669	-13.8	120,000.00	.542396	65.09
If 65 or over, and this is your primary residence, you may be						
eligible for a Sr. Citizen exemption. You must apply by 3/1.						

Property description(s): 36 06 03

Ff 1080.00

PENALTY SCHEDULE	Penalty/Interest	Amount	Total Due	
Due By: 01/31/2017	0.00	2,105.93	2,105.93	
02/28/2017	21.06	2,105.93	2,126.99	
03/31/2017	42.12	2,105.93	2,148.05	

TOTAL TAXES DUE

\$2,105.93

Apply For Third Party Notification By: 12/15/2017

CHECK BOX [] AND RETURN ENTIRE BILL FOR RECEIPT

2017 TOWN & COUNTY TAXES RECEIVER'S STUB

Pay By: 01/31/2017

2.105.93 2,105.93 Bill No.

000841 044200 14.003-1-20.4

Bank Code 0.00 2.105.93

02/28/2017 21.06 2,126.99 03/31/2017 42.12 2,105.93 2,148.05

TOTAL TAXES DUE

\$2,105.93

Miller Robert J Nye Lindsey M 10784 Maple Grove Rd Freedom, NY 14065

Town of:

School:

Property Address:

Freedom

Yorkshire/pioneer

10784 Maple Grove Rd



* For Fiscal Year 01/01/2017 to 12/31/2017

* Warrant Date 01/01/2017

Bill No. Sequence No. Page No.

000842

1 of 1

858

MAKE CHECKS PAYABLE TO:

Freedom Tax Collector 1188 Eagle Street POB 89 Sandusky, NY 14133

716-492-0961 ext 1

TO PAY IN PERSON

1188 Eagle St Mon 9:00AM-1PM Wed noon-3PM (Jan only) Thurs 12-3PM (Jan only) & 6-8 Fri 9:00AM-1PM

Sat 9:00AM - Noon

Miller Samuel J Jr Miller Bonnie 11457 Nys Rte 98 Freedom, NY 14065

SWIS S/B/L ADDRESS & LEGAL DESCRIPTION & CK DIGIT

14.005-2-1 044200 Address: 11457 Rte 98 Town of: Freedom

School: Yorkshire/pioneer

NYS Tax & Finance School District Code:

74,200

100.00

74,200

210 - 1 Family Res Roll Sect. 1 **Parcel Dimensions:** 119.00 X 202.00

Account No.

Bank Code

Estimated State Aid:

CNTY 21,300,484

TOWN 92,000

PROPERTY TAXPAYER'S BILL OF RIGHTS

The Total Assessed Value of this property is:

For more information, call your assessor at 716/492-0961

The Uniform Percentage of Value used to establish assessments in your municipality was:

The assessor estimates the Full Market Value of this property as of July 1, 2015 was:

If you feel your assessment is too high, you have the right to seek a reduction in the future. For further information, please talk to your assessor or go to www.cattco.org/real_property. Please note that the period for filing complaints on the above assessment has passed.

Value Tax Purpose Full Value Estimate Value Exemption Exemption Tax Purpose Full Value Estimate

PROPERTY TAXES		% Change From Tax	Taxable Assessed Value or Units	Rates per \$1000		
Taxing Purpose		Total Tax Levy	Prior Year		or per Unit	Tax Amount
County Tax - 2017		54,596,538	2.2	74,200.00	12.854959	953.84
Town Tax - 2017		486,474	0.5	74,200.00	4.152014	308.08
Arcade Fire	TOTAL	45,669	-13.8	74,200.00	.542396	40.25
Light	TOTAL	2,500	0.0	74,200.00	.249813	18.54
If 65 or over, and this is your primary residence, you may be						
eligible for a Sr. Citizen exemption. You must apply by 3/1.						

Property description(s): 38 06 03

<u>Penalty/Interest</u>	Amount	<u> 1 otal Due</u>
0.00	1,320.71	1,320.71
13.21	1,320.71	1,333.92
26.41	1,320.71	1,347.12
	0.00 13.21	0.00 1,320.71 13.21 1,320.71

TOTAL TAXES DUE

\$1,320.71

000842

Bill No.

Freedom

11457 Rte 98

CHECK BOX [] AND RETURN ENTIRE BILL FOR RECEIPT

2017 TOWN & COUNTY TAXES 044200 RECEIVER'S STUB 14.005-2-1 Pay By: 01/31/2017 **Bank Code** 0.00 1.320.71 1.320.71 Yorkshire/pioneer 02/28/2017 13.21 1,320.71 1,333.92 TOTAL TAXES DUE 03/31/2017 26.41 1,320.71 1,347.12 \$1,320.71

Miller Samuel J Jr Miller Bonnie 11457 Nys Rte 98 Freedom, NY 14065

Town of:

School:

Property Address:



Apply For Third Party Notification By: 12/15/2017

* For Fiscal Year 01/01/2017 to 12/31/2017

* Warrant Date 01/01/2017

Bill No. Sequence No.

000843

Page No.

859 1 of 1

MAKE CHECKS PAYABLE TO:

Freedom Tax Collector 1188 Eagle Street POB 89 Sandusky, NY 14133

716-492-0961 ext 1

TO PAY IN PERSON

1188 Eagle St Mon 9:00AM-1PM Wed noon-3PM (Jan only) Thurs 12-3PM (Jan only) & 6-8

Fri 9:00AM-1PM Sat 9:00AM - Noon

Miller Timothy J

Miller Debra Ľ 11071 Marble Springs Rd Delevan, NY 14042

SWIS S/B/L ADDRESS & LEGAL DESCRIPTION & CK DIGIT

13.002-1-24.16 044200

Address: 11071 Marble Springs Rd

Town of: Freedom

School: Yorkshire/pioneer

NYS Tax & Finance School District Code:

270 - Mfg housing Roll Sect. 1 1.10

Parcel Acreage: Account No.

Bank Code

CNTY 21,300,484 **Estimated State Aid:** 40,800

100.00

40,800

TOWN 92,000

PROPERTY TAXPAYER'S BILL OF RIGHTS

The Total Assessed Value of this property is:

The Uniform Percentage of Value used to establish assessments in your municipality was: The assessor estimates the Full Market Value of this property as of July 1, 2015 was:

If you feel your assessment is too high, you have the right to seek a reduction in the future. For further information, please talk to your assessor or go to www.cattco.org/real_property. Please note that the period for filing complaints

on the above assessment has passed.

For more information, call your assessor at 716/492-0961

Value Tax Purpose Full Value Estimate Value Exemption Exemption Tax Purpose Full Value Estimate

PROPERTY TAXE	<u>S</u>		% Change From	Taxable Assessed Value or Units	Rates per \$1000	
Taxing Purpose		Total Tax Levy	Prior Year		<u>or per Unit</u>	Tax Amount
County Tax - 2017		54,596,538	2.2	40,800.00	12.854959	524.48
Town Tax - 2017		486,474	0.5	40,800.00	4.152014	169.40
Delevan Fire	TOTAL	10,000	0.0	40,800.00	.422232	17.23
If 65 or over, and this is your primary residence, you may be						
eligible for a Sr. Citizen exemption. You must apply by 3/1.						

Property description(s): 29 6 4

PENALTY SCHEDULE	Penalty/Interest	Amount	Total Due	Т
Due By: 01/31/2017	0.00	711.11	711.11	I
02/28/2017	7.11	711.11	718.22	
03/31/2017	14.22	711.11	725.33	

ΓΟΤΑL TAXES DUE

\$711.11

Apply For Third Party Notification By: 12/15/2017

CHECK BOX [] AND RETURN ENTIRE BILL FOR RECEIPT

Bill No. 000843 2017 TOWN & COUNTY TAXES 044200 13.002-1-24.16 RECEIVER'S STUB Freedom Town of: Pay By: 01/31/2017 **Bank Code** 0.00 711.11 711.11 School: Yorkshire/pioneer 02/28/2017 7.11 711.11 718.22 Property Address: TOTAL TAXES DUE 11071 Marble Springs Rd 03/31/2017 14.22 725.33 711.11 \$711.11

Miller Timothy J Miller Debra L 11071 Marble Springs Rd Delevan, NY 14042



* For Fiscal Year 01/01/2017 to 12/31/2017

* Warrant Date 01/01/2017

Bill No. Sequence No.

000844 860

Page No.

1 of 1

MAKE CHECKS PAYABLE TO:

Freedom Tax Collector 1188 Eagle Street POB 89 Sandusky, NY 14133

716-492-0961 ext 1

TO PAY IN PERSON

1188 Eagle St Mon 9:00AM-1PM Wed noon-3PM (Jan only) Thurs 12-3PM (Jan only) & 6-8 Fri 9:00AM-1PM

Sat 9:00AM - Noon

Mingle Leah E 11191 Scotch Rd Freedom, NY 14065

SWIS S/B/L ADDRESS & LEGAL DESCRIPTION & CK DIGIT

14.002-2-35 044200 Address: 11191 Scotch Rd Town of:

Freedom

School: Yorkshire/pioneer

NYS Tax & Finance School District Code:

112,400

100.00

112,400

210 - 1 Family Res Roll Sect. 1

4.85

Parcel Acreage: Account No.

Bank Code

Estimated State Aid:

CNTY 21,300,484

TOWN 92,000

PROPERTY TAXPAYER'S BILL OF RIGHTS

The Total Assessed Value of this property is:

The Uniform Percentage of Value used to establish assessments in your municipality was: The assessor estimates the Full Market Value of this property as of July 1, 2015 was:

If you feel your assessment is too high, you have the right to seek a reduction in the future. For further information, please talk to your assessor or go to www.cattco.org/real_property. Please note that the period for filing complaints on the above assessment has passed.

Value Tax Purpose Full Value Estimate Value Tax Purpose Exemption Exemption Full Value Estimate Aged C/t 50,580 COUNTY 50,580 Aged C/t 50.580 TOWN 50,580

PROPERTY TAXE	E <u>S</u>		% Change From	Taxable Assessed Value or Units	Rates per \$1000	
Taxing Purpose		Total Tax Levy	Prior Year	Tunuse Tablessed Value of Chills	or per Unit	Tax Amount
County Tax - 2017		54,596,538	2.2	61,820.00	12.854959	794.69
Town Tax - 2017		486,474	0.5	61,820.00	4.152014	256.68
Arcade Fire	TOTAL	45,669	-13.8	112,400.00	.542396	60.97
If 65 or over, and this is your primary residence, you may be						
eligible for a Sr. Citizen exemption. You must apply by 3/1.						
For more information	For more information, call your assessor at 716/492-0961					

Property description(s): 05 06 03 Lot 4-Czesak Sub Div

renaity/interest	Amount	Total Due
0.00	1,112.34	1,112.34
11.12	1,112.34	1,123.46
22.25	1,112.34	1,134.59
	0.00 11.12	11.12 1,112.34

TOTAL TAXES DUE

\$1,112.34

Apply For Third Party Notification By: 12/15/2017

CHECK BOX [] AND RETURN ENTIRE BILL FOR RECEIPT

Bill No. 000844 2017 TOWN & COUNTY TAXES 044200 RECEIVER'S STUB 14.002-2-35 Town of: Freedom Pay By: 01/31/2017 **Bank Code** 0.00 1.112.34 1.112.34 School: Yorkshire/pioneer 02/28/2017 11.12 1,112.34 1,123.46 Property Address: 11191 Scotch Rd TOTAL TAXES DUE 03/31/2017 22.25 1,112.34 1,134.59 \$1,112.34

Mingle Leah E 11191 Scotch Rd Freedom, NY 14065



* For Fiscal Year 01/01/2017 to 12/31/2017

* Warrant Date 01/01/2017

Bill No. Sequence No.

000845 861 1 of 1

Page No.

MAKE CHECKS PAYABLE TO:

Freedom Tax Collector 1188 Eagle Street POB 89 Sandusky, NY 14133

716-492-0961 ext 1

TO PAY IN PERSON

Sat 9:00AM - Noon

1188 Eagle St Mon 9:00AM-1PM Wed noon-3PM (Jan only) Thurs 12-3PM (Jan only) & 6-8 Fri 9:00AM-1PM

Mitchell James 237 Freedom Rd Freedom, NY 14065

SWIS S/B/L ADDRESS & LEGAL DESCRIPTION & CK DIGIT

31.000

100.00

31.000

14.002-2-13.3 044200 Address: 237 Freedom Rd Town of: Freedom

Yorkshire/pioneer School:

NYS Tax & Finance School District Code: 270 - Mfg housing Roll Sect. 1 150.00 X 250.00

Parcel Dimensions: Account No.

Estimated State Aid:

Bank Code

CNTY 21,300,484

TOWN 92,000

PROPERTY TAXPAYER'S BILL OF RIGHTS

The Total Assessed Value of this property is:

For more information, call your assessor at 716/492-0961

The Uniform Percentage of Value used to establish assessments in your municipality was: The assessor estimates the Full Market Value of this property as of July 1, 2015 was:

If you feel your assessment is too high, you have the right to seek a reduction in the future. For further information, please talk to your assessor or go to www.cattco.org/real_property. Please note that the period for filing complaints on the above assessment has passed.

Value Tax Purpose Full Value Estimate Value Exemption Exemption Tax Purpose Full Value Estimate

PROPERTY TAX	<u>ES</u>		% Change From	Taxable Assessed Value or Units	Rates per \$1000	
Taxing Purpose		Total Tax Levy	Prior Year	Tunuse Tassessed Value of Chills	or per Unit	Tax Amount
County Tax - 2017		54,596,538	2.2	31,000.00	12.854959	398.50
Town Tax - 2017		486,474	0.5	31,000.00	4.152014	128.71
Arcade Fire	TOTAL	45,669	-13.8	31,000.00	.542396	16.81
If 65 or over, and this is your primary residence, you may be						
eligible for a Sr. Ci	tizen exemption.	You must apply by 3/1.				

Property description(s): 05 06 03

PENALTY SCHEDULE	Penalty/Interest	<u>Amount</u>	Total Due
Due By: 01/31/2017	0.00	544.02	544.02
02/28/2017	5.44	544.02	549.46
03/31/2017	10.88	544.02	554.90

TOTAL TAXES DUE

\$544.02

Apply For Third Party Notification By: 12/15/2017

CHECK BOX [] AND RETURN ENTIRE BILL FOR RECEIPT

Bill No. 000845 2017 TOWN & COUNTY TAXES 044200 14.002-2-13.3 RECEIVER'S STUB Town of: Freedom Pay By: 01/31/2017 **Bank Code** 0.00 544.02 544.02 School: Yorkshire/pioneer 02/28/2017 5.44 544.02 549.46 Property Address: 237 Freedom Rd TOTAL TAXES DUE 03/31/2017 10.88 544.02 554.90 \$544.02

Mitchell James 237 Freedom Rd Freedom, NY 14065



* For Fiscal Year 01/01/2017 to 12/31/2017

* Warrant Date 01/01/2017

Bill No. Sequence No.

000846 862

Page No. 1 of 1

MAKE CHECKS PAYABLE TO:

Freedom Tax Collector 1188 Eagle Street POB 89 Sandusky, NY 14133

716-492-0961 ext 1

TO PAY IN PERSON

1188 Eagle St Mon 9:00AM-1PM Wed noon-3PM (Jan only) Thurs 12-3PM (Jan only) & 6-8

Fri 9:00AM-1PM Sat 9:00AM - Noon

Mitchell Vanessa PO Box 94

Sandusky, NY 14133

SWIS S/B/L ADDRESS & LEGAL DESCRIPTION & CK DIGIT

14.005-1-60 044200

Address: 11458 Mutton Hollow Rd

Town of: Freedom

School: Yorkshire/pioneer

NYS Tax & Finance School District Code:

85,000

100.00

85,000

210 - 1 Family Res Roll Sect. 1 **Parcel Dimensions:** 200.00 X 170.00

Account No.

Bank Code

Estimated State Aid:

CNTY 21,300,484

TOWN 92,000

PROPERTY TAXPAYER'S BILL OF RIGHTS

The Total Assessed Value of this property is:

The Uniform Percentage of Value used to establish assessments in your municipality was:

The assessor estimates the Full Market Value of this property as of July 1, 2015 was:

If you feel your assessment is too high, you have the right to seek a reduction in the future. For further information, please talk to your assessor or go to www.cattco.org/real_property. Please note that the period for filing complaints

on the above assessment has passed.

For more information, call your assessor at 716/492-0961

Value Tax Purpose Full Value Estimate Value Exemption Exemption Tax Purpose Full Value Estimate

PROPERTY TAXES <u>Taxing Purpose</u>	Total Tax Levy	% Change From <u>Prior Year</u>	Taxable Assessed Value or Units	Rates per \$1000 or per Unit	Tax Amount		
County Tax - 2017	54,596,538	2.2	85,000.00	12.854959	1,092.67		
Town Tax - 2017	486,474	0.5	85,000.00	4.152014	352.92		
School Relevy					825.11		
Arcade Fire TOTAL	45,669	-13.8	85,000.00	.542396	46.10		
If 65 or over, and this is your primary residence, you may be							
eligible for a Sr. Citizen exemption. You must apply by 3/1.							

Property description(s): 38 06 03

PENALTY SCHEDULE	Penaity/Interest	<u>Amount</u>	Total Due
Due By: 01/31/2017	0.00	2,316.80	2,316.80
02/28/2017	23.17	2,316.80	2,339.97
03/31/2017	46.34	2,316.80	2,363.14

TOTAL TAXES DUE

\$2,316.80

Apply For Third Party Notification By: 12/15/2017

Freedom

Yorkshire/pioneer

11458 Mutton Hollow Rd

CHECK BOX [] AND RETURN ENTIRE BILL FOR RECEIPT

2017 TOWN & COUNTY TAXES RECEIVER'S STUB

Pay By: 01/31/2017 0.00 2.316.80 2,316.80 02/28/2017 23.17 2,316.80 03/31/2017 46.34 2,316.80

2,339.97 TOTAL TAXES DUE 2,363.14

044200

Bank Code

Bill No.

\$2,316.80

000846

14.005-1-60

Mitchell Vanessa PO Box 94 Sandusky, NY 14133

Town of:

School:

Property Address:



* For Fiscal Year 01/01/2017 to 12/31/2017

* Warrant Date 01/01/2017

Bill No. Sequence No.

30.70

000847

Page No. 1 of 1

863

MAKE CHECKS PAYABLE TO:

Freedom Tax Collector 1188 Eagle Street POB 89 Sandusky, NY 14133

716-492-0961 ext 1

TO PAY IN PERSON

1188 Eagle St Mon 9:00AM-1PM Wed noon-3PM (Jan only) Thurs 12-3PM (Jan only) & 6-8

Fri 9:00AM-1PM Sat 9:00AM - Noon

Monette John M 83 Grove St Buffalo, NY 14207 SWIS S/B/L ADDRESS & LEGAL DESCRIPTION & CK DIGIT

13.002-1-24.11 044200

Address: Marble Springs Rd

Town of: Freedom

School: Yorkshire/pioneer

NYS Tax & Finance School District Code:

312 - Vac w/imprv Roll Sect. 1

Parcel Acreage: Account No.

Bank Code

CNTY 21,300,484 **Estimated State Aid:**

41,900

100.00

41.900

TOWN 92,000

PROPERTY TAXPAYER'S BILL OF RIGHTS

The Total Assessed Value of this property is:

The Uniform Percentage of Value used to establish assessments in your municipality was:

The assessor estimates the Full Market Value of this property as of July 1, 2015 was:

If you feel your assessment is too high, you have the right to seek a reduction in the future. For further information, please talk to your assessor or go to www.cattco.org/real_property. Please note that the period for filing complaints

on the above assessment has passed.

For more information, call your assessor at 716/492-0961

Value Tax Purpose Full Value Estimate Value Exemption Exemption Tax Purpose Full Value Estimate

PROPERTY TAXI	ES		% Change From	Taxable Assessed Value or Units	Rates per \$1000	
Taxing Purpose		Total Tax Levy	Prior Year	Tunus Tassessed Value of Chills	or per Unit	Tax Amount
County Tax - 2017		54,596,538	2.2	41,900.00	12.854959	538.62
Town Tax - 2017		486,474	0.5	41,900.00	4.152014	173.97
Delevan Fire	TOTAL	10,000	0.0	41,900.00	.422232	17.69
If 65 or over, and this is your primary residence, you may be						
eligible for a Sr. Cit	izen exemption	. You must apply by 3/1.				

Property description(s): 29 06 04

PENALTY SCHEDULE		Penaity/Interest	<u>Amount</u>	Total Due
Due By:	01/31/2017	0.00	730.28	730.28
	02/28/2017	7.30	730.28	737.58
	03/31/2017	14.61	730.28	744.89

TOTAL TAXES DUE

\$730.28

Apply For Third Party Notification By: 12/15/2017

CHECK BOX [] AND RETURN ENTIRE BILL FOR RECEIPT

Bill No. 000847 2017 TOWN & COUNTY TAXES 044200 13.002-1-24.11 RECEIVER'S STUB Freedom Town of: Pay By: 01/31/2017 **Bank Code** 0.00 730.28 730.28 School: Yorkshire/pioneer 02/28/2017 7.30 730.28 737.58 Property Address: TOTAL TAXES DUE Marble Springs Rd 03/31/2017 730.28 744.89 14.61 \$730.28

Monette John M 83 Grove St Buffalo, NY 14207



* For Fiscal Year 01/01/2017 to 12/31/2017

* Warrant Date 01/01/2017

Bill No. Sequence No.

000848

864

Page No. 1 of 1

MAKE CHECKS PAYABLE TO:

Freedom Tax Collector 1188 Eagle Street POB 89 Sandusky, NY 14133

716-492-0961 ext 1

1188 Eagle St Mon 9:00AM-1PM Wed noon-3PM (Jan only) Thurs 12-3PM (Jan only) & 6-8 Fri 9:00AM-1PM

TO PAY IN PERSON

Sat 9:00AM - Noon

Monin John & Kathleen Czelusta Daniel 11686 Cary Rd Alden, NY 14004

SWIS S/B/L ADDRESS & LEGAL DESCRIPTION & CK DIGIT

23.002-2-12.1 044200

Address: Rte 243 Town of: Freedom Cuba-Rush Cent School:

NYS Tax & Finance School District Code:

105 - Vac farmland Roll Sect. 1

Parcel Acreage: 164.39 0152

Account No.

Estimated State Aid:

Bank Code

CNTY 21,300,484

TOWN 92,000

PROPERTY TAXPAYER'S BILL OF RIGHTS

The Total Assessed Value of this property is:

154,400 The Uniform Percentage of Value used to establish assessments in your municipality was: 100.00 The assessor estimates the Full Market Value of this property as of July 1, 2015 was: 154,400

If you feel your assessment is too high, you have the right to seek a reduction in the future. For further information, please talk to your assessor or go to www.cattco.org/real_property. Please note that the period for filing complaints

on the above assessment has passed.

Value Tax Purpose Full Value Estimate Value Exemption Exemption Tax Purpose Full Value Estimate Ag Dist 23,930 CO/TOWN/SCH 23,930

PROPERTY TAXES <u>Taxing Purpose</u>	<u>S</u>	Total Tax Levy	% Change From <u>Prior Year</u>	Taxable Assessed Value or Units	Rates per \$1000 or per Unit	Tax Amount
County Tax - 2017		54,596,538	2.2	130,470.00	12.854959	1,677.19
Town Tax - 2017		486,474	0.5	130,470.00	4.152014	541.71
Famersville Fire	TOTAL	18,920	-6.8	154,400.00	.922197	142.39
If 65 or over, and this is your primary residence, you may be eligible for a Sr. Citizen exemption. You must apply by 3/1.						

MAY BE SUBJECT TO PAYMENT UNDER AG DIST LAW UNTIL 2020

L/p 678-392 Property description(s): 09 06 03

Freedom

Rte 243

Cuba-Rush Cent

For more information, call your assessor at 716/492-0961

Penalty/Interest	Amount	Total Due
0.00	2,361.29	2,361.29
23.61	2,361.29	2,384.90
47.23	2,361.29	2,408.52
	0.00 23.61	0.00 2,361.29 23.61 2,361.29

TOTAL TAXES DUE

\$2,361.29

000848

Apply For Third Party Notification By: 12/15/2017

2,408.52

CHECK BOX [] AND RETURN ENTIRE BILL FOR RECEIPT

2017 TOWN & COUNTY TAXES RECEIVER'S STUB

03/31/2017

Pay By: 01/31/2017 0.00 2.361.29 2,361,29 02/28/2017 23.61 2,361.29 2,384.90

47.23

TOTAL TAXES DUE \$2,361.29

044200 23.002-2-12.1

Bill No.

Bank Code

Monin John & Kathleen Czelusta Daniel 11686 Carv Rd Alden, NY 14004

Town of:

School:

Property Address:



2,361.29

* For Fiscal Year 01/01/2017 to 12/31/2017

* Warrant Date 01/01/2017

Bill No. Sequence No.

000849

Page No.

865 1 of 1

MAKE CHECKS PAYABLE TO:

Freedom Tax Collector 1188 Eagle Street POB 89 Sandusky, NY 14133

716-492-0961 ext 1

TO PAY IN PERSON

1188 Eagle St Mon 9:00AM-1PM Wed noon-3PM (Jan only) Thurs 12-3PM (Jan only) & 6-8 Fri 9:00AM-1PM

Sat 9:00AM - Noon

SWIS S/B/L ADDRESS & LEGAL DESCRIPTION & CK DIGIT 5.004-1-15.20 044200

Address: Rte 98 Town of: Freedom

School: Yorkshire/pioneer

NYS Tax & Finance School District Code:

314 - Rural vac<10 Roll Sect. 1

Parcel Acreage: 2.80 1254

Account No.

Bank Code

CNTY 21,300,484 **Estimated State Aid:**

11.100

100.00

11.100

TOWN 92,000

PROPERTY TAXPAYER'S BILL OF RIGHTS

Moore Bradley J

Arcade, NY 14009

Smith Lynn 1010 Genesee Rd

The Total Assessed Value of this property is:

The Uniform Percentage of Value used to establish assessments in your municipality was:

The assessor estimates the Full Market Value of this property as of July 1, 2015 was:

If you feel your assessment is too high, you have the right to seek a reduction in the future. For further information, please talk to your assessor or go to www.cattco.org/real_property. Please note that the period for filing complaints on the above assessment has passed.

Value Tax Purpose Full Value Estimate Value Exemption Exemption Tax Purpose Full Value Estimate

PROPERTY TAX	<u>ES</u>		% Change From	Taxable Assessed Value or Units	Rates per \$1000	
Taxing Purpose		Total Tax Levy	Prior Year		or per Unit	Tax Amount
County Tax - 2017		54,596,538	2.2	11,100.00	12.854959	142.69
Town Tax - 2017		486,474	0.5	11,100.00	4.152014	46.09
Arcade Fire	TOTAL	45,669	-13.8	11,100.00	.542396	6.02
If 65 or over, and this is your primary residence, you may be						
eligible for a Sr. Cit	izen exemption.	You must apply by 3/1.				
For more information	n call vour acce	esor at 716/492-0961				

Property description(s): 08/16 06 04

Penalty/Interest	<u>Amount</u>	Total Due
0.00	194.80	194.80
1.95	194.80	196.75
3.90	194.80	198.70
	0.00 1.95	0.00 194.80 1.95 194.80

TOTAL TAXES DUE

\$194.80

Apply For Third Party Notification By: 12/15/2017

CHECK BOX [] AND RETURN ENTIRE BILL FOR RECEIPT

Bill No. 000849 2017 TOWN & COUNTY TAXES 044200 5.004-1-15.20 RECEIVER'S STUB Town of: Freedom Pay By: 01/31/2017 **Bank Code** 0.00 194.80 194.80 School: Yorkshire/pioneer 02/28/2017 1.95 194.80 196.75 Property Address: TOTAL TAXES DUE Rte 98 03/31/2017 3.90 194.80 198.70 \$194.80

Moore Bradley J Smith Lynn 1010 Genesee Rd Arcade, NY 14009



* For Fiscal Year 01/01/2017 to 12/31/2017

* Warrant Date 01/01/2017

Bill No. Sequence No.

000850 867

Page No. 1 of 1

MAKE CHECKS PAYABLE TO:

Freedom Tax Collector 1188 Eagle Street POB 89 Sandusky, NY 14133

716-492-0961 ext 1

TO PAY IN PERSON

1188 Eagle St Mon 9:00AM-1PM Wed noon-3PM (Jan only) Thurs 12-3PM (Jan only) & 6-8

Fri 9:00AM-1PM Sat 9:00AM - Noon

Moore Timothy L Moore, Linda and Thomas 9373 Burlingham Holland, NY 14080

SWIS S/B/L ADDRESS & LEGAL DESCRIPTION & CK DIGIT

044200 23.002-1-13 Address: 10339 Rte 98 Town of: Freedom

School: Yorkshire/pioneer

NYS Tax & Finance School District Code: Roll Sect. 1

79,600

210 - 1 Family Res Parcel Acreage: 1.64

Account No.

Bank Code

Estimated State Aid:

CNTY 21,300,484

TOWN 92,000

PROPERTY TAXPAYER'S BILL OF RIGHTS

The Total Assessed Value of this property is:

The Uniform Percentage of Value used to establish assessments in your municipality was: 100.00 The assessor estimates the Full Market Value of this property as of July 1, 2015 was: 79,600

If you feel your assessment is too high, you have the right to seek a reduction in the future. For further information, please talk to your assessor or go to www.cattco.org/real_property. Please note that the period for filing complaints on the above assessment has passed.

Value Tax Purpose Full Value Estimate Value Exemption Exemption Tax Purpose Full Value Estimate

PROPERTY TAXES			% Change From	Taxable Assessed Value or Units	Rates per \$1000		
Taxing Purpose		Total Tax Levy	Prior Year		or per Unit	Tax Amount	
County Tax - 2017		54,596,538	2.2	79,600.00	12.854959	1,023.25	
Town Tax - 2017		486,474	0.5	79,600.00	4.152014	330.50	
School Relevy						744.85	
Famersville Fire	TOTAL	18,920	-6.8	79,600.00	.922197	73.41	
If 65 or over, and this is your primary residence, you may be							
alicible for a Ca Citizen aromation. Von must apply by 2/1							

eligible for a Sr. Citizen exemption. You must apply by 3/1. For more information, call your assessor at 716/492-0961 Taxes from one or more prior levies remain due and owing. For payment information contact the County Treasurers

Office at 716/701-3296 or 716/938-2290.

CONTINUED FAILURE TO PAY ALL OF THE TAXES LEVIED AGAINST THE

PROPERTY WILL RESULT IN THE LOSS OF YOUR PROPERTY.

Property description(s): 18 06 03 Life Use - Ruby Golley

PENALTY SCHEDULE	Penalty/Interest	<u>Amount</u>	Total Due	
Due By: 01/31/2017	0.00	2,172.01	2,172.01	
02/28/2017	21.72	2,172.01	2,193.73	
03/31/2017	43.44	2,172.01	2,215.45	

TOTAL TAXES DUE

\$2,172.01

Apply For Third Party Notification By: 12/15/2017



CHECK BOX [] AND RETURN ENTIRE BILL FOR RECEIPT

2017 TOWN & COUNTY TAXES 044200 RECEIVER'S STUB Town of: Freedom Pay By: 01/31/2017 **Bank Code** 0.00 2.172.01 2.172.01 School: Yorkshire/pioneer 02/28/2017 21.72 2,172.01 2,193.73 Property Address: 10339 Rte 98 03/31/2017 2,215.45 43.44 2,172.01

Moore Timothy L Moore, Linda and Thomas 9373 Burlingham Holland, NY 14080

Bill No. 000850 23.002-1-13

TOTAL TAXES DUE

\$2,172.01 ** Prior Taxes Due **

* For Fiscal Year 01/01/2017 to 12/31/2017

* Warrant Date 01/01/2017

Bill No. Sequence No.

Page No.

000851 868

1 of 1

MAKE CHECKS PAYABLE TO:

Freedom Tax Collector 1188 Eagle Street POB 89 Sandusky, NY 14133

716-492-0961 ext 1

TO PAY IN PERSON

Sat 9:00AM - Noon

1188 Eagle St Mon 9:00AM-1PM Wed noon-3PM (Jan only) Thurs 12-3PM (Jan only) & 6-8 Fri 9:00AM-1PM

Moore William B 10550 Galen Hill Rd Freedom, NY 14065

SWIS S/B/L ADDRESS & LEGAL DESCRIPTION & CK DIGIT

14.003-1-12.1 044200 Address: Galen Hill Rd Town of: Freedom

Yorkshire/pioneer School:

NYS Tax & Finance School District Code: Roll Sect. 1

322 - Rural vac>10 Parcel Acreage: 58.55

52,300

100.00

52,300

Account No.

Bank Code

Estimated State Aid:

CNTY 21,300,484

TOWN 92,000

PROPERTY TAXPAYER'S BILL OF RIGHTS

The Total Assessed Value of this property is:

The Uniform Percentage of Value used to establish assessments in your municipality was: The assessor estimates the Full Market Value of this property as of July 1, 2015 was:

If you feel your assessment is too high, you have the right to seek a reduction in the future. For further information, please talk to your assessor or go to www.cattco.org/real_property. Please note that the period for filing complaints on the above assessment has passed.

Value Tax Purpose Full Value Estimate Value Exemption Exemption Tax Purpose Full Value Estimate

PROPERTY TAXES Taxing Purpose	<u>S</u>	Total Tax Levy	% Change From Prior Year	Taxable Assessed Value or Units	Rates per \$1000 or per Unit	Tax Amount
I will be a second			11101 1011		or per cine	
County Tax - 2017		54,596,538	2.2	52,300.00	12.854959	672.31
Town Tax - 2017		486,474	0.5	52,300.00	4.152014	217.15
Famersville Fire	TOTAL	18,920	-6.8	52,300.00	.922197	48.23
If 65 or over, and this is your primary residence, you may be						
eligible for a Sr. Citizen exemption. You must apply by 3/1.						
For more information, call your assessor at 716/492-0961						

Property description(s): 27 06 03

PENALTY SCHEDULE	Penaity/Interest	<u>Amount</u>	Total Due
Due By: 01/31/2017	0.00	937.69	937.69
02/28/2017	9.38	937.69	947.07
03/31/2017	18.75	937.69	956.44

TOTAL TAXES DUE

\$937.69

Apply For Third Party Notification By: 12/15/2017

CHECK BOX [] AND RETURN ENTIRE BILL FOR RECEIPT

Bill No. 000851 2017 TOWN & COUNTY TAXES 044200 14.003-1-12.1 RECEIVER'S STUB Freedom Town of: Pay By: 01/31/2017 **Bank Code** 0.00 937.69 937.69 School: Yorkshire/pioneer 02/28/2017 9.38 937.69 947.07 Property Address: Galen Hill Rd TOTAL TAXES DUE 03/31/2017 18.75 937.69 956.44 \$937.69

Moore William B 10550 Galen Hill Rd Freedom, NY 14065



* For Fiscal Year 01/01/2017 to 12/31/2017

* Warrant Date 01/01/2017

Bill No. Sequence No. Page No.

000852 869

1 of 1

MAKE CHECKS PAYABLE TO:

Freedom Tax Collector 1188 Eagle Street POB 89 Sandusky, NY 14133

716-492-0961 ext 1

TO PAY IN PERSON

1188 Eagle St Mon 9:00AM-1PM Wed noon-3PM (Jan only) Thurs 12-3PM (Jan only) & 6-8

Fri 9:00AM-1PM Sat 9:00AM - Noon

Moore William B 10550 Galen Hill Rd Freedom, NY 14065

SWIS S/B/L ADDRESS & LEGAL DESCRIPTION & CK DIGIT

23.001-1-7.1 044200

Address: 10444 Galen Hill Rd

Town of: Freedom

School: Yorkshire/pioneer

NYS Tax & Finance School District Code:

169,700

100.00

169,700

422 - Diner/lunch Roll Sect. 1

Parcel Acreage:

92.20

Account No.

Bank Code

CNTY 21,300,484 **Estimated State Aid:**

TOWN 92,000

PROPERTY TAXPAYER'S BILL OF RIGHTS

The Total Assessed Value of this property is:

For more information, call your assessor at 716/492-0961

The Uniform Percentage of Value used to establish assessments in your municipality was:

The assessor estimates the Full Market Value of this property as of July 1, 2015 was:

If you feel your assessment is too high, you have the right to seek a reduction in the future. For further information, please talk to your assessor or go to www.cattco.org/real_property. Please note that the period for filing complaints on the above assessment has passed.

Value Tax Purpose Full Value Estimate Value Exemption Exemption Tax Purpose Full Value Estimate

PROPERTY TAXES <u>Taxing Purpose</u>	<u>S</u>	Total Tax Levy	% Change From <u>Prior Year</u>	Taxable Assessed Value or Units	Rates per \$1000 or per Unit	Tax Amount
County Tax - 2017		54,596,538	2.2	169,700.00	12.854959	2,181.49
Town Tax - 2017		486,474	0.5	169,700.00	4.152014	704.60
Famersville Fire	TOTAL	18,920	-6.8	169,700.00	.922197	156.50
If 65 or over, and this is your primary residence, you may be eligible for a Sr. Citizen exemption. You must apply by 3/1.						

Property description(s): 26 06 03

Penalty/Interest	<u>Amount</u>	Total Due	
0.00	3,042.59	3,042.59	
30.43	3,042.59	3,073.02	
60.85	3,042.59	3,103.44	
	0.00 30.43	0.00 3,042.59 30.43 3,042.59	

TOTAL TAXES DUE

\$3,042.59

000852

Apply For Third Party Notification By: 12/15/2017

10444 Galen Hill Rd

CHECK BOX [] AND RETURN ENTIRE BILL FOR RECEIPT

2017 TOWN & COUNTY TAXES RECEIVER'S STUB Town of: Freedom Pay By: 01/31/2017 0.00 3.042.59 School: Yorkshire/pioneer

3.042.59 02/28/2017 30.43 3,042.59 3,073.02 03/31/2017 60.85 3,042.59 3,103.44

TOTAL TAXES DUE \$3,042.59

044200 23.001-1-7.1

Bill No.

Bank Code

Moore William B 10550 Galen Hill Rd Freedom, NY 14065

Property Address:



* For Fiscal Year 01/01/2017 to 12/31/2017

* Warrant Date 01/01/2017

Bill No. Sequence No. Page No.

000853

1 of 1

870

MAKE CHECKS PAYABLE TO:

Freedom Tax Collector 1188 Eagle Street POB 89 Sandusky, NY 14133

716-492-0961 ext 1

TO PAY IN PERSON

1188 Eagle St Mon 9:00AM-1PM Wed noon-3PM (Jan only) Thurs 12-3PM (Jan only) & 6-8

Fri 9:00AM-1PM Sat 9:00AM - Noon

Moore William B 10550 Galen Hill Rd Freedom, NY 14065

SWIS S/B/L ADDRESS & LEGAL DESCRIPTION & CK DIGIT

23.001-1-7.2 044200

Address: 10550 Galen Hill Rd

Town of: Freedom

School: Yorkshire/pioneer

NYS Tax & Finance School District Code:

116,800

100.00

116,800

210 - 1 Family Res Roll Sect. 1 **Parcel Dimensions:** 150.00 X 265.00

Account No.

Bank Code

Estimated State Aid:

CNTY 21,300,484

TOWN 92,000

PROPERTY TAXPAYER'S BILL OF RIGHTS

The Total Assessed Value of this property is:

The Uniform Percentage of Value used to establish assessments in your municipality was:

The assessor estimates the Full Market Value of this property as of July 1, 2015 was:

If you feel your assessment is too high, you have the right to seek a reduction in the future. For further information, please talk to your assessor or go to www.cattco.org/real_property. Please note that the period for filing complaints on the above assessment has passed.

Value Tax Purpose Full Value Estimate Value Exemption Exemption Tax Purpose Full Value Estimate

PROPERTY TAXES	<u>s</u>		% Change From	Taxable Assessed Value or Units	Rates per \$1000	
Taxing Purpose		Total Tax Levy	Prior Year		or per Unit	Tax Amount
County Tax - 2017		54,596,538	2.2	116,800.00	12.854959	1,501.46
Town Tax - 2017		486,474	0.5	116,800.00	4.152014	484.96
Famersville Fire	TOTAL	18,920	-6.8	116,800.00	.922197	107.71
If 65 or over, and this is your primary residence, you may be						
eligible for a Sr. Citizen exemption. You must apply by 3/1.						
For more information, call your assessor at 716/492-0961						

Property description(s): 26 06 03

Penaity/Interest	Amount	<u> 1 otai Due</u>
0.00	2,094.13	2,094.13
20.94	2,094.13	2,115.07
41.88	2,094.13	2,136.01
	0.00 20.94	0.00 2,094.13 20.94 2,094.13

TOTAL TAXES DUE

\$2,094.13

Apply For Third Party Notification By: 12/15/2017

CHECK BOX [] AND RETURN ENTIRE BILL FOR RECEIPT

Bill No. 000853 2017 TOWN & COUNTY TAXES 044200 23.001-1-7.2 RECEIVER'S STUB Town of: Freedom Pay By: 01/31/2017 **Bank Code** 0.00 2.094.13 2.094.13 School: Yorkshire/pioneer 02/28/2017 20.94 2,094.13 2,115.07 Property Address: 10550 Galen Hill Rd TOTAL TAXES DUE 03/31/2017 41.88 2,094.13 2,136.01 \$2,094.13

Moore William B 10550 Galen Hill Rd Freedom, NY 14065



* For Fiscal Year 01/01/2017 to 12/31/2017

* Warrant Date 01/01/2017

Bill No. Sequence No.

000854 871

Page No.

1 of 1

MAKE CHECKS PAYABLE TO:

Freedom Tax Collector 1188 Eagle Street POB 89 Sandusky, NY 14133

716-492-0961 ext 1

TO PAY IN PERSON

1188 Eagle St Mon 9:00AM-1PM Wed noon-3PM (Jan only) Thurs 12-3PM (Jan only) & 6-8 Fri 9:00AM-1PM

Sat 9:00AM - Noon

Moore William B Moore Joan D 10550 Galen Hill Rd Freedom, NY 14065

SWIS S/B/L ADDRESS & LEGAL DESCRIPTION & CK DIGIT

23.001-1-8.4 044200 Address: Galen Hill Rd Town of: Freedom

School: Yorkshire/pioneer

NYS Tax & Finance School District Code:

322 - Rural vac>10 Roll Sect. 1 Parcel Acreage: 37.85

Account No. 1589

Bank Code

CNTY 21,300,484 **Estimated State Aid:**

35,800

TOWN 92,000

PROPERTY TAXPAYER'S BILL OF RIGHTS

The Total Assessed Value of this property is:

The Uniform Percentage of Value used to establish assessments in your municipality was: 100.00 The assessor estimates the Full Market Value of this property as of July 1, 2015 was: 35,800

If you feel your assessment is too high, you have the right to seek a reduction in the future. For further information, please talk to your assessor or go to www.cattco.org/real_property. Please note that the period for filing complaints on the above assessment has passed.

For more information, call your assessor at 716/492-0961

Value Tax Purpose Full Value Estimate Value Exemption Exemption Tax Purpose Full Value Estimate

PROPERTY TAXES Taxing Purpose	<u>S</u>	Total Tax Levy	% Change From <u>Prior Year</u>	Taxable Assessed Value or Units	Rates per \$1000 or per Unit	Tax Amount
County Tax - 2017		54,596,538	2.2	35,800.00	12.854959	460.21
Town Tax - 2017		486,474	0.5	35,800.00	4.152014	148.64
Famersville Fire	TOTAL	18,920	-6.8	35,800.00	.922197	33.01
If 65 or over, and this is your primary residence, you may be eligible for a Sr. Citizen exemption. You must apply by 3/1.						

Property description(s): 26 06 03

Penalty/Interest	<u>Amount</u>	Total Due
0.00	641.86	641.86
6.42	641.86	648.28
12.84	641.86	654.70
	0.00 6.42	0.00 641.86 6.42 641.86

TOTAL TAXES DUE

\$641.86

Apply For Third Party Notification By: 12/15/2017

CHECK BOX [] AND RETURN ENTIRE BILL FOR RECEIPT

Bill No. 000854 2017 TOWN & COUNTY TAXES 044200 23.001-1-8.4 RECEIVER'S STUB Town of: Freedom Pay By: 01/31/2017 **Bank Code** 0.00 641.86 641.86 School: Yorkshire/pioneer 02/28/2017 6.42 641.86 648.28 Property Address: Galen Hill Rd TOTAL TAXES DUE 03/31/2017 12.84 641.86 654.70 \$641.86

Moore William B Moore Joan D 10550 Galen Hill Rd Freedom, NY 14065



* For Fiscal Year 01/01/2017 to 12/31/2017

* Warrant Date 01/01/2017

Bill No. Sequence No.

000855 872

Page No. 1 of 1

MAKE CHECKS PAYABLE TO:

Freedom Tax Collector 1188 Eagle Street POB 89 Sandusky, NY 14133

716-492-0961 ext 1

TO PAY IN PERSON

Sat 9:00AM - Noon

1188 Eagle St Mon 9:00AM-1PM Wed noon-3PM (Jan only) Thurs 12-3PM (Jan only) & 6-8 Fri 9:00AM-1PM

Morales Kelly L 2495 California Hill Rd Delevan, NY 14065

SWIS S/B/L ADDRESS & LEGAL DESCRIPTION & CK DIGIT

13.002-1-24.4 044200

Address: 2495 California Hill Rd

Town of: Freedom

School: Yorkshire/pioneer

NYS Tax & Finance School District Code:

141.000

100.00

141,000

210 - 1 Family Res Roll Sect. 1

Parcel Acreage: 6.60 0749 Account No. **Bank Code** 017

Estimated State Aid:

CNTY 21,300,484

TOWN 92,000

PROPERTY TAXPAYER'S BILL OF RIGHTS

The Total Assessed Value of this property is:

The Uniform Percentage of Value used to establish assessments in your municipality was: The assessor estimates the Full Market Value of this property as of July 1, 2015 was:

If you feel your assessment is too high, you have the right to seek a reduction in the future. For further information, please talk to your assessor or go to www.cattco.org/real_property. Please note that the period for filing complaints on the above assessment has passed.

For more information, call your assessor at 716/492-0961

Value Tax Purpose Full Value Estimate Value Exemption Exemption Tax Purpose Full Value Estimate

PROPERTY TAXES	<u>s</u>		% Change From	Taxable Assessed Value or Units	Rates per \$1000	
Taxing Purpose		Total Tax Levy	Prior Year		or per Unit	Tax Amount
County Tax - 2017		54,596,538	2.2	141,000.00	12.854959	1,812.55
Town Tax - 2017		486,474	0.5	141,000.00	4.152014	585.43
Delevan Fire	TOTAL	10,000	0.0	141,000.00	.422232	59.53
If 65 or over, and this is your primary residence, you may be						
eligible for a Sr. Citizen exemption. You must apply by 3/1.						

Property description(s): 29 06 04

renaity/interest	Amount	Total Due
0.00	2,457.51	2,457.51
24.58	2,457.51	2,482.09
49.15	2,457.51	2,506.66
	0.00 24.58	0.00 2,457.51 24.58 2,457.51

TOTAL TAXES DUE

\$2,457.51

Apply For Third Party Notification By: 12/15/2017

CHECK BOX [] AND RETURN ENTIRE BILL FOR RECEIPT

Bill No. 000855 2017 TOWN & COUNTY TAXES 044200 13.002-1-24.4 RECEIVER'S STUB Town of: Freedom Pay By: 01/31/2017 Bank Code 017 0.00 2,457.51 2,457.51 School: Yorkshire/pioneer 02/28/2017 24.58 2,457.51 2,482.09 Property Address: 2495 California Hill Rd TOTAL TAXES DUE 03/31/2017 49.15 2,457.51 2,506.66 \$2,457.51

Morales Kelly L 2495 California Hill Rd Delevan, NY 14065



* For Fiscal Year 01/01/2017 to 12/31/2017

* Warrant Date 01/01/2017

Bill No. Sequence No.

000856

Page No.

873 1 of 1

MAKE CHECKS PAYABLE TO:

Freedom Tax Collector 1188 Eagle Street POB 89 Sandusky, NY 14133

716-492-0961 ext 1

TO PAY IN PERSON

Sat 9:00AM - Noon

1188 Eagle St Mon 9:00AM-1PM Wed noon-3PM (Jan only) Thurs 12-3PM (Jan only) & 6-8 Fri 9:00AM-1PM

Moran Deborah M 11074 Depot St Freedom, NY 14065

SWIS S/B/L ADDRESS & LEGAL DESCRIPTION & CK DIGIT

14.002-2-26 044200 Address: 11074 Depot St Town of: Freedom

School: Yorkshire/pioneer

NYS Tax & Finance School District Code: 210 - 1 Family Res Roll Sect. 1

41,000

100.00

41,000

Parcel Dimensions: 132.00 X 115.00

Account No.

Bank Code

Estimated State Aid:

CNTY 21,300,484

TOWN 92,000

PROPERTY TAXPAYER'S BILL OF RIGHTS

The Total Assessed Value of this property is:

The Uniform Percentage of Value used to establish assessments in your municipality was: The assessor estimates the Full Market Value of this property as of July 1, 2015 was:

If you feel your assessment is too high, you have the right to seek a reduction in the future. For further information, please talk to your assessor or go to www.cattco.org/real_property. Please note that the period for filing complaints on the above assessment has passed.

Value Tax Purpose Full Value Estimate Value Exemption Exemption Tax Purpose Full Value Estimate

PROPERTY TAXI	ES		% Change From	Taxable Assessed Value or Units	Rates per \$1000	
Taxing Purpose		Total Tax Levy	Prior Year		or per Unit	Tax Amount
County Tax - 2017		54,596,538	2.2	41,000.00	12.854959	527.05
Town Tax - 2017		486,474	0.5	41,000.00	4.152014	170.23
Arcade Fire	TOTAL	45,669	-13.8	41,000.00	.542396	22.24
If 65 or over, and this is your primary residence, you may be						
eligible for a Sr. Citizen exemption. You must apply by 3/1.						
For more information, call your assessor at 716/492-0961						

Property description(s): 13 06 03

PENALTY SCHEDULE	renaity/interest	Amount	1 otal Due
Due By: 01/31/2017	0.00	719.52	719.52
02/28/2017	7.20	719.52	726.72
03/31/2017	14.39	719.52	733.91

TOTAL TAXES DUE

\$719.52

Apply For Third Party Notification By: 12/15/2017

CHECK BOX [] AND RETURN ENTIRE BILL FOR RECEIPT

Bill No. 000856 2017 TOWN & COUNTY TAXES 044200 RECEIVER'S STUB 14.002-2-26 Town of: Freedom 719.52 Bank Code Pay By: 01/31/2017 0.00 719.52 School: Yorkshire/pioneer 02/28/2017 7.20 719.52 726.72 Property Address: 11074 Depot St TOTAL TAXES DUE 03/31/2017 14.39 719.52 733.91 \$719.52

Moran Deborah M 11074 Depot St Freedom, NY 14065



* For Fiscal Year 01/01/2017 to 12/31/2017

* Warrant Date 01/01/2017

Bill No. Sequence No.

000857 874

Page No. 1 of 1

MAKE CHECKS PAYABLE TO:

Freedom Tax Collector 1188 Eagle Street POB 89 Sandusky, NY 14133

716-492-0961 ext 1

TO PAY IN PERSON

1188 Eagle St Mon 9:00AM-1PM Wed noon-3PM (Jan only) Thurs 12-3PM (Jan only) & 6-8 Fri 9:00AM-1PM

Sat 9:00AM - Noon

Moran Michael Moran Christopher L 14 Regan St Delevan, NY 14042

SWIS S/B/L ADDRESS & LEGAL DESCRIPTION & CK DIGIT

5.004-1-2.2 044200

Address: Bixby Hill Rd (Off)

Town of: Freedom

School: Yorkshire/pioneer

NYS Tax & Finance School District Code:

22,600

100.00

22,600

322 - Rural vac>10 Roll Sect. 1

20.85

Parcel Acreage:

Estimated State Aid:

Account No.

Bank Code

CNTY 21,300,484

TOWN 92,000

PROPERTY TAXPAYER'S BILL OF RIGHTS

The Total Assessed Value of this property is:

The Uniform Percentage of Value used to establish assessments in your municipality was: The assessor estimates the Full Market Value of this property as of July 1, 2015 was:

If you feel your assessment is too high, you have the right to seek a reduction in the future. For further information, please talk to your assessor or go to www.cattco.org/real_property. Please note that the period for filing complaints

on the above assessment has passed.

For more information, call your assessor at 716/492-0961

Value Tax Purpose Full Value Estimate Value Exemption Exemption Tax Purpose Full Value Estimate

PROPERTY TAXI	E <u>S</u>		% Change From	Taxable Assessed Value or Units	Rates per \$1000		
Taxing Purpose		Total Tax Levy	Prior Year	Tunus Tassessed Value of Chills	or per Unit	Tax Amount	
County Tax - 2017		54,596,538	2.2	22,600.00	12.854959	290.52	
Town Tax - 2017		486,474	0.5	22,600.00	4.152014	93.84	
Arcade Fire	TOTAL	45,669	-13.8	22,600.00	.542396	12.26	
If 65 or over, and th	is is your prima	ry residence, you may be					
eligible for a Sr. Cit	eligible for a Sr. Citizen exemption. You must apply by 3/1.						

Property description(s): 32 06 04

Penalty/Interest	<u>Amount</u>	Total Due	
0.00	396.62	396.62	
3.97	396.62	400.59	
7.93	396.62	404.55	
	0.00 3.97	0.00 396.62 3.97 396.62	

TOTAL TAXES DUE

\$396.62

Apply For Third Party Notification By: 12/15/2017

CHECK BOX [] AND RETURN ENTIRE BILL FOR RECEIPT

Bill No. 000857 2017 TOWN & COUNTY TAXES 044200 RECEIVER'S STUB 5.004-1-2.2 Freedom Town of: Pay By: 01/31/2017 **Bank Code** 0.00 396.62 396.62 School: Yorkshire/pioneer 02/28/2017 3.97 396.62 400.59 Property Address: Bixby Hill Rd (Off) TOTAL TAXES DUE 03/31/2017 7.93 396.62 404.55 \$396.62

Moran Michael Moran Christopher L 14 Regan St Delevan, NY 14042



* For Fiscal Year 01/01/2017 to 12/31/2017

* Warrant Date 01/01/2017

Bill No. Sequence No.

1.82

000858 875

Page No.

1 of 1

MAKE CHECKS PAYABLE TO:

Freedom Tax Collector 1188 Eagle Street POB 89 Sandusky, NY 14133

716-492-0961 ext 1

TO PAY IN PERSON

1188 Eagle St Mon 9:00AM-1PM Wed noon-3PM (Jan only) Thurs 12-3PM (Jan only) & 6-8

Fri 9:00AM-1PM Sat 9:00AM - Noon

Morev Larry H.

10471 Delevan-Elton Road Delevan, NY 14042

SWIS S/B/L ADDRESS & LEGAL DESCRIPTION & CK DIGIT

22.002-1-33 044200

Address: 10471 Delevan-Elton Rd

Town of: Freedom

School: Yorkshire/pioneer

NYS Tax & Finance School District Code:

67,400

100.00

210 - 1 Family Res Roll Sect. 1

Parcel Acreage:

Account No.

Estimated State Aid:

Bank Code

CNTY 21,300,484

TOWN 92,000

PROPERTY TAXPAYER'S BILL OF RIGHTS

The Total Assessed Value of this property is:

The Uniform Percentage of Value used to establish assessments in your municipality was:

The assessor estimates the Full Market Value of this property as of July 1, 2015 was:

67,400 If you feel your assessment is too high, you have the right to seek a reduction in the future. For further information, please talk to your assessor or go to www.cattco.org/real_property. Please note that the period for filing complaints

on the above assessment has passed.

For more information, call your assessor at 716/492-0961

Value Tax Purpose Full Value Estimate Value Exemption Exemption Tax Purpose Full Value Estimate

PROPERTY TAXES Taxing Purpose	<u>3</u>	Total Tax Levy	% Change From <u>Prior Year</u>	Taxable Assessed Value or Units	Rates per \$1000 or per Unit	Tax Amount
County Tax - 2017		54,596,538	2.2	67,400.00	12.854959	866.42
Town Tax - 2017		486,474	0.5	67,400.00	4.152014	279.85
Delevan Fire	TOTAL	10,000	0.0	67,400.00	.422232	28.46
If 65 or over, and this is your primary residence, you may be						
eligible for a Sr. Citizen exemption. You must apply by 3/1.						

Property description(s): 26 06 04

Penalty/Interest	<u>Amount</u>	Total Due	
0.00	1,174.73	1,174.73	
11.75	1,174.73	1,186.48	
23.49	1,174.73	1,198.22	
	0.00 11.75	0.00 1,174.73 11.75 1,174.73	

TOTAL TAXES DUE

\$1,174.73

Apply For Third Party Notification By: 12/15/2017

CHECK BOX [] AND RETURN ENTIRE BILL FOR RECEIPT

Bill No. 000858 2017 TOWN & COUNTY TAXES 044200 RECEIVER'S STUB 22.002-1-33 Freedom Town of: Pay By: 01/31/2017 **Bank Code** 0.00 1.174.73 1.174.73 School: Yorkshire/pioneer 02/28/2017 11.75 1,174.73 1,186.48 Property Address: 10471 Delevan-Elton Rd TOTAL TAXES DUE 03/31/2017 1,174.73 1,198.22 23.49 \$1,174.73

Morey Larry H. 10471 Delevan-Elton Road Delevan, NY 14042



* For Fiscal Year 01/01/2017 to 12/31/2017

* Warrant Date 01/01/2017

Bill No. Sequence No.

4.63

000859 876

Page No. 1 of 1

MAKE CHECKS PAYABLE TO:

Freedom Tax Collector 1188 Eagle Street POB 89 Sandusky, NY 14133

716-492-0961 ext 1

TO PAY IN PERSON

Sat 9:00AM - Noon

1188 Eagle St Mon 9:00AM-1PM Wed noon-3PM (Jan only) Thurs 12-3PM (Jan only) & 6-8 Fri 9:00AM-1PM

Morgan Chris L Morgan Patricia 1785 Cheney Rd Freedom, NY 14065

SWIS S/B/L ADDRESS & LEGAL DESCRIPTION & CK DIGIT

13.002-1-18.2 044200 Address: 1785 Cheney Rd Town of: Freedom

School: Yorkshire/pioneer NYS Tax & Finance School District Code:

270 - Mfg housing Roll Sect. 1

31.300

100.00

31.300

Parcel Acreage: Account No.

Bank Code

Estimated State Aid:

CNTY 21,300,484

TOWN 92,000

PROPERTY TAXPAYER'S BILL OF RIGHTS

The Total Assessed Value of this property is:

For more information, call your assessor at 716/492-0961

The Uniform Percentage of Value used to establish assessments in your municipality was: The assessor estimates the Full Market Value of this property as of July 1, 2015 was:

If you feel your assessment is too high, you have the right to seek a reduction in the future. For further information, please talk to your assessor or go to www.cattco.org/real_property. Please note that the period for filing complaints on the above assessment has passed.

Value Tax Purpose Full Value Estimate Value Exemption Exemption Tax Purpose Full Value Estimate

PROPERTY TAXES Taxing Purpose	<u>S</u>	Total Tax Levy	% Change From <u>Prior Year</u>	Taxable Assessed Value or Units	Rates per \$1000 or per Unit	Tax Amount
County Tax - 2017		54,596,538	2.2	31,300.00	12.854959	402.36
Town Tax - 2017		486,474	0.5	31,300.00	4.152014	129.96
Arcade Fire	TOTAL	45,669	-13.8	31,300.00	.542396	16.98
If 65 or over, and this is your primary residence, you may be eligible for a Sr. Citizen exemption. You must apply by 3/1.						

Property description(s): 14 06 04

Penaity/Interest	<u>Amount</u>	<u> 1 otai Due</u>
0.00	549.30	549.30
5.49	549.30	554.79
10.99	549.30	560.29
	0.00 5.49	5.49 549.30

TOTAL TAXES DUE

\$549.30

Apply For Third Party Notification By: 12/15/2017

CHECK BOX [] AND RETURN ENTIRE BILL FOR RECEIPT

Bill No. 000859 2017 TOWN & COUNTY TAXES 044200 13.002-1-18.2 RECEIVER'S STUB Freedom Town of: Pay By: 01/31/2017 **Bank Code** 0.00 549.30 549.30 School: Yorkshire/pioneer 02/28/2017 5.49 549.30 554.79 Property Address: 1785 Cheney Rd TOTAL TAXES DUE 560.29 03/31/2017 10.99 549.30 \$549.30

Morgan Chris L Morgan Patricia 1785 Cheney Rd Freedom, NY 14065



* For Fiscal Year 01/01/2017 to 12/31/2017

* Warrant Date 01/01/2017

Bill No. Sequence No.

000860 877

Page No. 877

MAKE CHECKS PAYABLE TO:

Freedom Tax Collector 1188 Eagle Street POB 89 Sandusky, NY 14133

716-492-0961 ext 1

TO PAY IN PERSON

1188 Eagle St Mon 9:00AM-1PM Wed noon-3PM (Jan only) Thurs 12-3PM (Jan only) & 6-8 Fri 9:00AM-1PM

Sat 9:00AM - Noon

Morgan Donald Morgan Dalinda 1402 Cross Rd Freedom, NY 14065

SWIS S/B/L ADDRESS & LEGAL DESCRIPTION & CK DIGIT

044200 14.003-1-27.3 Address: 1402 Cross Rd **Town of:** Freedom

School: Yorkshire/pioneer

NYS Tax & Finance School District Code:

40,900

100.00

40,900

270 - Mfg housing Roll Sect. 1 Parcel Acreage: 2.90

Account No. 1038

Bank Code

Estimated State Aid:

CNTY 21,300,484

TOWN 92,000

PROPERTY TAXPAYER'S BILL OF RIGHTS

The Total Assessed Value of this property is:

The **Uniform Percentage of Value** used to establish assessments in your municipality was:

The assessor estimates the **Full Market Value** of this property **as of July 1, 2015 was:**

If you feel your assessment is too high, you have the right to seek a reduction in the future. For further information, please talk to your assessor or go to www.cattco.org/real_property. Please note that the period for filing complaints

on the above assessment has passed.

For more information, call your assessor at 716/492-0961

Exemption Value Tax Purpose Full Value Estimate **Exemption** Value Tax Purpose Full Value Estimate

PROPERTY TAXE Taxing Purpose	<u> </u>	Total Tax Levy	% Change From Prior Year	Taxable Assessed Value or Units	Rates per \$1000 or per Unit	Tax Amount
Taxing Turposc		Total Tax Levy	THUI Icai		or per cint	Tax Amount
County Tax - 2017		54,596,538	2.2	40,900.00	12.854959	525.77
Town Tax - 2017		486,474	0.5	40,900.00	4.152014	169.82
Famersville Fire	TOTAL	18,920	-6.8	40,900.00	.922197	37.72
If 65 or over, and this is your primary residence, you may be						
eligible for a Sr. Citi	zen exemption.	You must apply by 3/1.				

Property description(s): 35 06 03

PENALTY SCHEDULE	renaity/interest	Amount	1 otal Due
Due By: 01/31/2017	0.00	733.31	733.31
02/28/2017	7.33	733.31	740.64
03/31/2017	14.67	733.31	747.98

TOTAL TAXES DUE

\$733.31

Apply For Third Party Notification By: 12/15/2017

Taxes paid by _____CA CH

CHECK BOX [] AND RETURN ENTIRE BILL FOR RECEIPT

Bill No. 2017 TOWN & COUNTY TAXES 000860 044200 14.003-1-27.3 RECEIVER'S STUB Town of: Freedom Pay By: 01/31/2017 Bank Code 0.00 733.31 733.31 School: Yorkshire/pioneer 02/28/2017 7.33 733.31 740.64 Property Address: 1402 Cross Rd TOTAL TAXES DUE 747.98 03/31/2017 14.67 733.31 \$733.31

Morgan Donald Morgan Dalinda 1402 Cross Rd Freedom, NY 14065



* For Fiscal Year 01/01/2017 to 12/31/2017

* Warrant Date 01/01/2017

Bill No. Sequence No. Page No.

000861 878 1 of 1

MAKE CHECKS PAYABLE TO:

Freedom Tax Collector 1188 Eagle Street POB 89 Sandusky, NY 14133

716-492-0961 ext 1

TO PAY IN PERSON

Sat 9:00AM - Noon

1188 Eagle St Mon 9:00AM-1PM Wed noon-3PM (Jan only) Thurs 12-3PM (Jan only) & 6-8 Fri 9:00AM-1PM

Morgan Donald T Bown Bobbie Sue 1774 Green Rd Freedom, NY 14065

SWIS S/B/L ADDRESS & LEGAL DESCRIPTION & CK DIGIT

5.004-1-26.1 044200 Address: 1774 Green Rd Town of: Freedom

Yorkshire/pioneer School:

NYS Tax & Finance School District Code:

87.500

100.00

87.500

240 - Rural res Roll Sect. 1

12.85

Parcel Acreage: Account No.

Estimated State Aid:

Bank Code

CNTY 21,300,484

TOWN 92,000

PROPERTY TAXPAYER'S BILL OF RIGHTS

The Total Assessed Value of this property is:

The Uniform Percentage of Value used to establish assessments in your municipality was: The assessor estimates the Full Market Value of this property as of July 1, 2015 was:

If you feel your assessment is too high, you have the right to seek a reduction in the future. For further information, please talk to your assessor or go to www.cattco.org/real_property. Please note that the period for filing complaints on the above assessment has passed.

Value Tax Purpose Full Value Estimate Value Exemption Exemption Tax Purpose Full Value Estimate

PROPERTY TAX	ES	Total Tax Levy	% Change From Prior Year	Taxable Assessed Value or Units	Rates per \$1000 or per Unit	Tax Amount	
County Tax - 2017		54,596,538	2.2	87,500.00	12.854959	1,124.81	
County Tax - 2017		34,390,336	2.2	87,500.00	12.034939	*	
Town Tax - 2017		486,474	0.5	87,500.00	4.152014	363.30	
Arcade Fire	TOTAL	45,669	-13.8	87,500.00	.542396	47.46	
If 65 or over, and this is your primary residence, you may be							
eligible for a Sr. Citizen exemption. You must apply by 3/1.							
For more information	For more information, call your assessor at 716/492-0961						

Property description(s): 15 06 04

PENALTY SCHEDULE	renaity/interest	Amount	1 otal Due
Due By: 01/31/2017	0.00	1,535.57	1,535.57
02/28/2017	15.36	1,535.57	1,550.93
03/31/2017	30.71	1,535.57	1,566.28

TOTAL TAXES DUE

\$1,535.57

000861

\$1,535.57

044200 5.004-1-26.1

Bill No.

Apply For Third Party Notification By: 12/15/2017

CHECK BOX [] AND RETURN ENTIRE BILL FOR RECEIPT

2017 TOWN & COUNTY TAXES RECEIVER'S STUB Town of: Freedom Pay By: 01/31/2017 0.00 1.535.57 School: Yorkshire/pioneer Property Address: 1774 Green Rd

Bank Code 1.535.57 02/28/2017 15.36 1,535.57 1,550.93 TOTAL TAXES DUE 03/31/2017 30.71 1,535.57 1,566.28

Morgan Donald T Bown Bobbie Sue 1774 Green Rd Freedom, NY 14065



* For Fiscal Year 01/01/2017 to 12/31/2017

* Warrant Date 01/01/2017

Bill No. Sequence No.

000862

Page No.

880 1 of 1

MAKE CHECKS PAYABLE TO:

Freedom Tax Collector 1188 Eagle Street POB 89 Sandusky, NY 14133

716-492-0961 ext 1

TO PAY IN PERSON

1188 Eagle St Mon 9:00AM-1PM Wed noon-3PM (Jan only) Thurs 12-3PM (Jan only) & 6-8 Fri 9:00AM-1PM Sat 9:00AM - Noon

Morgan Gary L 1409 Eagle Street Sandusky, NY 14065

SWIS S/B/L ADDRESS & LEGAL DESCRIPTION & CK DIGIT

14.005-2-28 044200 Address: 1409 Eagle St Town of: Freedom

School: Yorkshire/pioneer

NYS Tax & Finance School District Code:

63,900

100.00

63,900

210 - 1 Family Res Roll Sect. 1 **Parcel Dimensions:** 100.00 X 142.00

Account No.

Bank Code

Estimated State Aid:

CNTY 21,300,484

TOWN 92,000

PROPERTY TAXPAYER'S BILL OF RIGHTS

The Total Assessed Value of this property is:

For more information, call your assessor at 716/492-0961

The Uniform Percentage of Value used to establish assessments in your municipality was:

The assessor estimates the Full Market Value of this property as of July 1, 2015 was:

If you feel your assessment is too high, you have the right to seek a reduction in the future. For further information, please talk to your assessor or go to www.cattco.org/real_property. Please note that the period for filing complaints on the above assessment has passed.

Value Tax Purpose Full Value Estimate Value Exemption Exemption Tax Purpose Full Value Estimate 9,585 CO/TOWN/SCH Vetwar Cts 9,585

PROPERTY TAX	<u>ŒS</u>		% Change From	Taxable Assessed Value or Units	Rates per \$1000	
Taxing Purpose		Total Tax Levy	Prior Year		or per Unit	Tax Amount
County Tax - 2017	,	54,596,538	2.2	54,315.00	12.854959	698.22
Town Tax - 2017		486,474	0.5	54,315.00	4.152014	225.52
Arcade Fire	TOTAL	45,669	-13.8	63,900.00	.542396	34.66
Light	TOTAL	2,500	0.0	63,900.00	.249813	15.96
If 65 or over, and this is your primary residence, you may be						
eligible for a Sr. Citizen exemption. You must apply by 3/1.						

Property description(s): 38 06 03

Penaity/Interest	<u>Amount</u>	<u> 1 otai Due</u>
0.00	974.36	974.36
9.74	974.36	984.10
19.49	974.36	993.85
	0.00 9.74	0.00 974.36 9.74 974.36

TOTAL TAXES DUE

\$974.36

Apply For Third Party Notification By: 12/15/2017

CHECK BOX [] AND RETURN ENTIRE BILL FOR RECEIPT

Bill No. 000862 2017 TOWN & COUNTY TAXES 044200 RECEIVER'S STUB 14.005-2-28 Town of: Freedom Pay By: 01/31/2017 **Bank Code** 0.00 974.36 974.36 School: Yorkshire/pioneer 02/28/2017 9.74 974.36 984.10 Property Address: 1409 Eagle St TOTAL TAXES DUE 03/31/2017 19.49 974.36 993.85 \$974.36

Morgan Gary L 1409 Eagle Street Sandusky, NY 14065



* For Fiscal Year 01/01/2017 to 12/31/2017

* Warrant Date 01/01/2017

Bill No. Sequence No.

000863 881

Page No. 1 of 1

MAKE CHECKS PAYABLE TO:

Freedom Tax Collector 1188 Eagle Street POB 89 Sandusky, NY 14133

716-492-0961 ext 1

TO PAY IN PERSON

1188 Eagle St Mon 9:00AM-1PM Wed noon-3PM (Jan only) Thurs 12-3PM (Jan only) & 6-8

Fri 9:00AM-1PM Sat 9:00AM - Noon

Morgan Helen M 11530 Mutton Hollow Rd Arcade, NY 14009

SWIS S/B/L ADDRESS & LEGAL DESCRIPTION & CK DIGIT

14.001-2-3 044200

Address: 11530 Mutton Hollow Rd

Town of: Freedom

School: Yorkshire/pioneer

NYS Tax & Finance School District Code:

117,600

100.00

117,600

210 - 1 Family Res Roll Sect. 1

1.60

Parcel Acreage: Account No.

Bank Code

Estimated State Aid:

CNTY 21,300,484

TOWN 92,000

PROPERTY TAXPAYER'S BILL OF RIGHTS

The Total Assessed Value of this property is:

The Uniform Percentage of Value used to establish assessments in your municipality was: The assessor estimates the Full Market Value of this property as of July 1, 2015 was:

If you feel your assessment is too high, you have the right to seek a reduction in the future. For further information, please talk to your assessor or go to www.cattco.org/real_property. Please note that the period for filing complaints on the above assessment has passed.

For more information, call your assessor at 716/492-0961

Value Tax Purpose Full Value Estimate Value Exemption Exemption Tax Purpose Full Value Estimate

PROPERTY TAXES <u>Taxing Purpose</u>		Total Tax Levy	% Change From <u>Prior Year</u>	Taxable Assessed Value or Units	Rates per \$1000 or per Unit	Tax Amount
County Tax - 2017		54,596,538	2.2	117,600.00	12.854959	1,511.74
Town Tax - 2017		486,474	0.5	117,600.00	4.152014	488.28
Arcade Fire	TOTAL	45,669	-13.8	117,600.00	.542396	63.79
If 65 or over, and this is your primary residence, you may be						
eligible for a Sr. Citizen exemption. You must apply by 3/1.						

Property description(s): 38 06 03

renaity/interest	Amount	<u> 1 otai Due</u>
0.00	2,063.81	2,063.81
20.64	2,063.81	2,084.45
41.28	2,063.81	2,105.09
	0.00 20.64	0.00 2,063.81 20.64 2,063.81

TOTAL TAXES DUE

\$2,063.81

Apply For Third Party Notification By: 12/15/2017

CHECK BOX [] AND RETURN ENTIRE BILL FOR RECEIPT

Bill No. 000863 2017 TOWN & COUNTY TAXES 044200 RECEIVER'S STUB 14.001-2-3 Town of: Freedom Pay By: 01/31/2017 **Bank Code** 0.00 2.063.81 2.063.81 School: Yorkshire/pioneer 02/28/2017 20.64 2,063.81 2,084.45 Property Address: TOTAL TAXES DUE 11530 Mutton Hollow Rd 03/31/2017 41.28 2,063.81 2,105.09 \$2,063.81

Morgan Helen M 11530 Mutton Hollow Rd Arcade, NY 14009



* For Fiscal Year 01/01/2017 to 12/31/2017

* Warrant Date 01/01/2017

Bill No. Sequence No. Page No.

000864 882

1 of 1

MAKE CHECKS PAYABLE TO:

Freedom Tax Collector 1188 Eagle Street POB 89 Sandusky, NY 14133

716-492-0961 ext 1

TO PAY IN PERSON

1188 Eagle St Mon 9:00AM-1PM Wed noon-3PM (Jan only) Thurs 12-3PM (Jan only) & 6-8

Fri 9:00AM-1PM Sat 9:00AM - Noon

Morgan Howard Morgan Ruth PO Box 92 Sandusky, NY 14133 SWIS S/B/L ADDRESS & LEGAL DESCRIPTION & CK DIGIT

14.001-2-1.3 044200 Address: Jones Rd Town of: Freedom

School: Yorkshire/pioneer

NYS Tax & Finance School District Code: 322 - Rural vac>10 Roll Sect. 1

15,700

100.00

15,700

Parcel Acreage: 12.25 Account No.

Bank Code

Estimated State Aid:

CNTY 21,300,484

TOWN 92,000

PROPERTY TAXPAYER'S BILL OF RIGHTS

The Total Assessed Value of this property is:

The Uniform Percentage of Value used to establish assessments in your municipality was: The assessor estimates the Full Market Value of this property as of July 1, 2015 was:

If you feel your assessment is too high, you have the right to seek a reduction in the future. For further information, please talk to your assessor or go to www.cattco.org/real_property. Please note that the period for filing complaints on the above assessment has passed.

Value Tax Purpose Full Value Estimate Value Exemption Exemption Tax Purpose Full Value Estimate Ag Distout 2,840 CO/TOWN/SCH 2,840

PROPERTY TAXE Taxing Purpose	<u>S</u>	Total Tax Levy	% Change From <u>Prior Year</u>	Taxable Assessed Value or Units	Rates per \$1000 or per Unit	Tax Amount
County Tax - 2017		54,596,538	2.2	12,860.00	12.854959	165.31
Town Tax - 2017		486,474	0.5	12,860.00	4.152014	53.39
Arcade Fire	TOTAL	45,669	-13.8	15,700.00	.542396	8.52
If 65 or over, and this is your primary residence, you may be						

eligible for a Sr. Citizen exemption. You must apply by 3/1. For more information, call your assessor at 716/492-0961

MAY BE SUBJECT TO PAYMENT UNDER AG DIST LAW UNTIL 2023

Property description(s): 38 06 03

Penaity/Interest	Amount	<u> 1 otai Due</u>
0.00	227.22	227.22
2.27	227.22	229.49
4.54	227.22	231.76
	0.00 2.27	0.00 227.22 2.27 227.22

TOTAL TAXES DUE

\$227.22

Apply For Third Party Notification By: 12/15/2017

CHECK BOX [] AND RETURN ENTIRE BILL FOR RECEIPT

Bill No. 000864 2017 TOWN & COUNTY TAXES 044200 14.001-2-1.3 RECEIVER'S STUB Town of: Freedom 227.22 Bank Code Pay By: 01/31/2017 0.00 227.22 School: Yorkshire/pioneer 02/28/2017 2.27 227.22 229.49 Property Address: TOTAL TAXES DUE Jones Rd 03/31/2017 4.54 227.22 231.76 \$227.22

Morgan Howard Morgan Ruth PO Box 92 Sandusky, NY 14133



* For Fiscal Year 01/01/2017 to 12/31/2017

* Warrant Date 01/01/2017

Bill No. Sequence No.

000865 883

Page No.

20.53

1 of 1

MAKE CHECKS PAYABLE TO:

Freedom Tax Collector 1188 Eagle Street POB 89 Sandusky, NY 14133

716-492-0961 ext 1

TO PAY IN PERSON

Sat 9:00AM - Noon

1188 Eagle St Mon 9:00AM-1PM Wed noon-3PM (Jan only) Thurs 12-3PM (Jan only) & 6-8 Fri 9:00AM-1PM

Morgan Howard Morgan Ruth PO Box 92 Sandusky, NY 14133

SWIS S/B/L ADDRESS & LEGAL DESCRIPTION & CK DIGIT

14.001-2-4 044200

Address: Mutton Hollow Rd

Town of: Freedom

School: Yorkshire/pioneer

NYS Tax & Finance School District Code:

31,200

100.00

31,200

Tax Purpose

322 - Rural vac>10 Roll Sect. 1

Parcel Acreage:

Account No.

Value

Bank Code

Estimated State Aid:

CNTY 21,300,484

TOWN 92,000

PROPERTY TAXPAYER'S BILL OF RIGHTS

The Total Assessed Value of this property is: The Uniform Percentage of Value used to establish assessments in your municipality was:

The assessor estimates the Full Market Value of this property as of July 1, 2015 was:

If you feel your assessment is too high, you have the right to seek a reduction in the future. For further information, please talk to your assessor or go to www.cattco.org/real_property. Please note that the period for filing complaints

on the above assessment has passed.

For more information, call your assessor at 716/492-0961

Full Value Estimate Exemption

Full Value Estimate

Value Tax Purpose Exemption Ag Dist 19,130 CO/TOWN/SCH 19,130

PROPERTY TAX Taxing Purpose	<u>KES</u>	Total Tax Levy	% Change From <u>Prior Year</u>	Taxable Assessed Value or Units	Rates per \$1000 or per Unit	Tax Amount
County Tax - 2017	7	54,596,538	2.2	12,070.00	12.854959	155.16
Town Tax - 2017		486,474	0.5	12,070.00	4.152014	50.11
Arcade Fire	TOTAL	45,669	-13.8	31,200.00	.542396	16.92
If 65 or over, and this is your primary residence, you may be						
eligible for a Sr. Citizen exemption. You must apply by 3/1.						

MAY BE SUBJECT TO PAYMENT UNDER AG DIST LAW UNTIL 2020

Property description(s): 38 06 03

Penalty/Interest	<u>Amount</u>	Total Due
0.00	222.19	222.19
2.22	222.19	224.41
4.44	222.19	226.63
	0.00 2.22	0.00 222.19 2.22 222.19

TOTAL TAXES DUE

\$222.19

Apply For Third Party Notification By: 12/15/2017

CHECK BOX [] AND RETURN ENTIRE BILL FOR RECEIPT

Bill No. 000865 2017 TOWN & COUNTY TAXES 044200 RECEIVER'S STUB 14.001-2-4 Town of: Freedom Pay By: 01/31/2017 **Bank Code** 0.00 222.19 222.19 School: Yorkshire/pioneer 02/28/2017 2.22 222.19 224.41 Property Address: Mutton Hollow Rd TOTAL TAXES DUE 03/31/2017 4.44 222.19 226.63 \$222.19



* For Fiscal Year 01/01/2017 to 12/31/2017

* Warrant Date 01/01/2017

Bill No. Sequence No.

000866 884 1 of 1

Page No.

MAKE CHECKS PAYABLE TO:

Freedom Tax Collector 1188 Eagle Street POB 89 Sandusky, NY 14133

716-492-0961 ext 1

TO PAY IN PERSON

Sat 9:00AM - Noon

1188 Eagle St Mon 9:00AM-1PM Wed noon-3PM (Jan only) Thurs 12-3PM (Jan only) & 6-8 Fri 9:00AM-1PM

Morgan Howard Morgan Ruth PO Box 92

Sandusky, NY 14133

SWIS S/B/L ADDRESS & LEGAL DESCRIPTION & CK DIGIT

14.001-2-18 044200 Address: 1325 Eagle St Town of: Freedom

School: Yorkshire/pioneer

NYS Tax & Finance School District Code:

149,800

100.00

149,800

112 - Dairy farm Roll Sect. 1 77.20

Parcel Acreage: Account No.

Bank Code

Estimated State Aid:

CNTY 21,300,484

TOWN 92,000

PROPERTY TAXPAYER'S BILL OF RIGHTS

The Total Assessed Value of this property is:

The Uniform Percentage of Value used to establish assessments in your municipality was: The assessor estimates the Full Market Value of this property as of July 1, 2015 was:

If you feel your assessment is too high, you have the right to seek a reduction in the future. For further information, please talk to your assessor or go to www.cattco.org/real_property. Please note that the period for filing complaints on the above assessment has passed.

Value Tax Purpose Value Exemption Full Value Estimate Exemption Tax Purpose Full Value Estimate Ag Dist 8,240 CO/TOWN/SCH 8,240

PROPERTY TAXI	ES		% Change From	Taxable Assessed Value or Units	Rates per \$1000		
Taxing Purpose		Total Tax Levy	Prior Year	Tunuse Tassessed Value of Chills	or per Unit	Tax Amount	
County Tax - 2017		54,596,538	2.2	141,560.00	12.854959	1,819.75	
Town Tax - 2017		486,474	0.5	141,560.00	4.152014	587.76	
Arcade Fire	TOTAL	45,669	-13.8	149,800.00	.542396	81.25	
Light	TOTAL	2,500	0.0	149,800.00	.249813	37.42	
If 65 or over, and this is your primary residence, you may be							
eligible for a Sr. Citizen exemption. You must apply by 3/1.							

MAY BE SUBJECT TO PAYMENT UNDER AG DIST LAW UNTIL 2020

For more information, call your assessor at 716/492-0961

Property description(s): 38 06 03

PENALTY SCHEDULE	Penalty/Interest	Amount	Total Due	TOTAL TAXES DIE
Due By: 01/31/2017	0.00	2,526.18	2,526.18	TOTAL TAXES DUE
02/28/2017	25.26	2,526.18	2,551.44	
03/31/2017	50.52	2,526.18	2,576.70	

\$2,526.18

Apply For Third Party Notification By: 12/15/2017

CHECK BOX [] AND RETURN ENTIRE BILL FOR RECEIPT

Bill No. 000866 2017 TOWN & COUNTY TAXES 044200 RECEIVER'S STUB 14.001-2-18 Freedom Town of: Pay By: 01/31/2017 **Bank Code** 0.00 2,526,18 2,526.18 School: Yorkshire/pioneer 02/28/2017 25.26 2,526.18 2,551.44 Property Address: TOTAL TAXES DUE 1325 Eagle St 03/31/2017 50.52 2,526.18 2,576.70 \$2,526.18



* For Fiscal Year 01/01/2017 to 12/31/2017

* Warrant Date 01/01/2017

Bill No. Sequence No.

000867 885

Page No.

1 of 1

MAKE CHECKS PAYABLE TO:

Freedom Tax Collector 1188 Eagle Street POB 89 Sandusky, NY 14133

716-492-0961 ext 1

TO PAY IN PERSON

1188 Eagle St Mon 9:00AM-1PM Wed noon-3PM (Jan only) Thurs 12-3PM (Jan only) & 6-8 Fri 9:00AM-1PM

Morgan Howard Morgan Ruth PO Box 92 Sandusky, NY 14133 Sat 9:00AM - Noon

SWIS S/B/L ADDRESS & LEGAL DESCRIPTION & CK DIGIT

14.002-1-15 044200 Address: 11053 Rte 98 Town of: Freedom

School: Yorkshire/pioneer

NYS Tax & Finance School District Code: 210 - 1 Family Res Roll Sect. 1 **Parcel Dimensions:** 140.00 X 425.00

Account No.

Bank Code

CNTY 21,300,484 **Estimated State Aid:**

74,200

100.00

74,200

TOWN 92,000

PROPERTY TAXPAYER'S BILL OF RIGHTS

The Total Assessed Value of this property is:

For more information, call your assessor at 716/492-0961

The Uniform Percentage of Value used to establish assessments in your municipality was: The assessor estimates the Full Market Value of this property as of July 1, 2015 was:

If you feel your assessment is too high, you have the right to seek a reduction in the future. For further information, please talk to your assessor or go to www.cattco.org/real_property. Please note that the period for filing complaints on the above assessment has passed.

Value Tax Purpose Full Value Estimate Value Exemption Exemption Tax Purpose Full Value Estimate

PROPERTY TAXE	<u>S</u>		% Change From	Taxable Assessed Value or Units	Rates per \$1000	
Taxing Purpose		Total Tax Levy	Prior Year		or per Unit	Tax Amount
County Tax - 2017		54,596,538	2.2	74,200.00	12.854959	953.84
Town Tax - 2017		486,474	0.5	74,200.00	4.152014	308.08
Arcade Fire	TOTAL	45,669	-13.8	74,200.00	.542396	40.25
If 65 or over, and this is your primary residence, you may be						
eligible for a Sr. Citizen exemption. You must apply by 3/1.						

Property description(s): 21 06 03

PENALTY SCHEDULE	renaity/interest	Amount	1 otal Due
Due By: 01/31/2017	0.00	1,302.17	1,302.17
02/28/2017	13.02	1,302.17	1,315.19
03/31/2017	26.04	1,302.17	1,328.21

TOTAL TAXES DUE

\$1,302.17

Apply For Third Party Notification By: 12/15/2017

CHECK BOX [] AND RETURN ENTIRE BILL FOR RECEIPT

Bill No. 000867 2017 TOWN & COUNTY TAXES 044200 RECEIVER'S STUB 14.002-1-15 Town of: Freedom Pay By: 01/31/2017 **Bank Code** 0.00 1.302.17 1.302.17 School: Yorkshire/pioneer 02/28/2017 13.02 1,302.17 1,315.19 Property Address: 11053 Rte 98 TOTAL TAXES DUE 03/31/2017 26.04 1,302.17 1,328.21 \$1,302.17



* For Fiscal Year 01/01/2017 to 12/31/2017

* Warrant Date 01/01/2017

Bill No. Sequence No.

SWIS S/B/L ADDRESS & LEGAL DESCRIPTION & CK DIGIT

14.005-1-26

Freedom

11512 Rte 98

Yorkshire/pioneer

NYS Tax & Finance School District Code:

000868

Roll Sect. 1

Full Value Estimate

Page No.

886 1 of 1

MAKE CHECKS PAYABLE TO:

Freedom Tax Collector 1188 Eagle Street POB 89 Sandusky, NY 14133

716-492-0961 ext 1

TO PAY IN PERSON

1188 Eagle St Mon 9:00AM-1PM Wed noon-3PM (Jan only) Thurs 12-3PM (Jan only) & 6-8 Fri 9:00AM-1PM

Morgan Howard PO Box 92 Sandusky, NY 14133 Sat 9:00AM - Noon

210 - 1 Family Res

Parcel Dimensions:

CNTY 21,300,484

171.00 X 205.00

Account No. **Bank Code**

044200

Address:

Town of:

School:

Estimated State Aid:

Value

TOWN 92,000 73,000

Tax Purpose

The Uniform Percentage of Value used to establish assessments in your municipality was: 100.00 The assessor estimates the Full Market Value of this property as of July 1, 2015 was: 73,000

If you feel your assessment is too high, you have the right to seek a reduction in the future. For further information, please talk to your assessor or go to www.cattco.org/real_property. Please note that the period for filing complaints on the above assessment has passed.

Value Tax Purpose Full Value Estimate Exemption

PROPERTY TAXPAYER'S BILL OF RIGHTS

The Total Assessed Value of this property is:

PROPERTY TAXES <u>Taxing Purpose</u>	<u>S</u>	Total Tax Levy	% Change From <u>Prior Year</u>	Taxable Assessed Value or Units	Rates per \$1000 or per Unit	Tax Amount	
County Tax - 2017		54,596,538	2.2	73,000.00	12.854959	938.41	
Town Tax - 2017		486,474	0.5	73,000.00	4.152014	303.10	
Arcade Fire	TOTAL	45,669	-13.8	73,000.00	.542396	39.59	
Light	TOTAL	2,500	0.0	73,000.00	.249813	18.24	
If 65 or over, and this is your primary residence, you may be							
eligible for a Sr. Citizen exemption. You must apply by 3/1.							
For more information, call your assessor at 716/492-0961							

Property description(s): 38 06 03

PENALTY SCHEDULE	Penaity/Interest	Amount	<u> 1 otal Due</u>
Due By: 01/31/2017	0.00	1,299.34	1,299.34
02/28/2017	12.99	1,299.34	1,312.33
03/31/2017	25.99	1,299.34	1,325.33

TOTAL TAXES DUE

Exemption

\$1,299.34

Apply For Third Party Notification By: 12/15/2017

CHECK BOX [] AND RETURN ENTIRE BILL FOR RECEIPT

Bill No. 000868 2017 TOWN & COUNTY TAXES 044200 RECEIVER'S STUB 14.005-1-26 Town of: Freedom Pay By: 01/31/2017 **Bank Code** 0.00 1.299.34 1,299,34 School: Yorkshire/pioneer 02/28/2017 12.99 1,299.34 1,312.33 Property Address: 11512 Rte 98 TOTAL TAXES DUE 1,299.34 03/31/2017 25.99 1,325.33 \$1,299.34

Morgan Howard PO Box 92 Sandusky, NY 14133



* For Fiscal Year 01/01/2017 to 12/31/2017

* Warrant Date 01/01/2017

Bill No. Sequence No.

000869

Page No.

887 1 of 1

MAKE CHECKS PAYABLE TO:

Freedom Tax Collector 1188 Eagle Street POB 89 Sandusky, NY 14133

716-492-0961 ext 1

TO PAY IN PERSON

Sat 9:00AM - Noon

1188 Eagle St Mon 9:00AM-1PM Wed noon-3PM (Jan only) Thurs 12-3PM (Jan only) & 6-8 Fri 9:00AM-1PM

Morgan Howard Morgan Ruth Sandusky, NY 14133

PO Box 92

SWIS S/B/L ADDRESS & LEGAL DESCRIPTION & CK DIGIT

14.005-1-48 044200 Address: 1332 Eagle St Town of: Freedom

School: Yorkshire/pioneer

NYS Tax & Finance School District Code:

61.600

100.00

61.600

210 - 1 Family Res Roll Sect. 1 Parcel Acreage: 2.60

Account No.

Bank Code

Estimated State Aid:

CNTY 21,300,484

TOWN 92,000

PROPERTY TAXPAYER'S BILL OF RIGHTS

The Total Assessed Value of this property is:

The Uniform Percentage of Value used to establish assessments in your municipality was: The assessor estimates the Full Market Value of this property as of July 1, 2015 was:

If you feel your assessment is too high, you have the right to seek a reduction in the future. For further information, please talk to your assessor or go to www.cattco.org/real_property. Please note that the period for filing complaints on the above assessment has passed.

Exemption	Value Tax Purpose	Full Value Estimate	<u>Exemption</u>	<u>Value</u> <u>Tax Purpose</u>	Full Value Estimate
Aged C/t	12,320 COUNTY	12,320	Aged C/t	12,320 TOWN	12,320

PROPERTY TAX	<u>ES</u>		% Change From	Taxable Assessed Value or Units	Rates per \$1000		
Taxing Purpose		Total Tax Levy	Prior Year	Tunus Tissessed (und of cinis	or per Unit	Tax Amount	
County Tax - 2017		54,596,538	2.2	49,280.00	12.854959	633.49	
Town Tax - 2017		486,474	0.5	49,280.00	4.152014	204.61	
Arcade Fire	TOTAL	45,669	-13.8	61,600.00	.542396	33.41	
Light	TOTAL	2,500	0.0	61,600.00	.249813	15.39	
If 65 or over, and this is your primary residence, you may be							
eligible for a Sr. Citizen exemption. You must apply by 3/1.							
For more information, call your assessor at 716/492-0961							

Property description(s): 38 06 03 Life Use

Penalty/Interest	Amount	<u> 1 otal Due</u>
0.00	886.90	886.90
8.87	886.90	895.77
17.74	886.90	904.64
	0.00 8.87	0.00 886.90 8.87 886.90

TOTAL TAXES DUE

\$886.90

Apply For Third Party Notification By: 12/15/2017

CHECK BOX [] AND RETURN ENTIRE BILL FOR RECEIPT

Bill No. 000869 2017 TOWN & COUNTY TAXES 044200 14.005-1-48 RECEIVER'S STUB Freedom Town of: Pay By: 01/31/2017 **Bank Code** 0.00 886.90 886.90 School: Yorkshire/pioneer 02/28/2017 8.87 886.90 895.77 Property Address: TOTAL TAXES DUE 1332 Eagle St 03/31/2017 17.74 886.90 904.64 \$886.90



* For Fiscal Year 01/01/2017 to 12/31/2017

* Warrant Date 01/01/2017

Bill No. Sequence No. Page No.

000870 888

1 of 1

MAKE CHECKS PAYABLE TO:

Freedom Tax Collector 1188 Eagle Street POB 89 Sandusky, NY 14133

716-492-0961 ext 1

TO PAY IN PERSON

1188 Eagle St Mon 9:00AM-1PM Wed noon-3PM (Jan only) Thurs 12-3PM (Jan only) & 6-8 Fri 9:00AM-1PM

Sat 9:00AM - Noon

Morgan Howard Morgan Ruth PO Box 92 Sandusky, NY 14133

Town of:

044200 14.005-2-37 Address: 1341 Eagle St Freedom

School: Yorkshire/pioneer

NYS Tax & Finance School District Code: 312 - Vac w/imprv Roll Sect. 1

30,900

100.00

30,900

SWIS S/B/L ADDRESS & LEGAL DESCRIPTION & CK DIGIT

Parcel Dimensions: 141.50 X 192.00

Account No.

Bank Code

Estimated State Aid:

CNTY 21,300,484

TOWN 92,000

PROPERTY TAXPAYER'S BILL OF RIGHTS

The Total Assessed Value of this property is:

The Uniform Percentage of Value used to establish assessments in your municipality was: The assessor estimates the Full Market Value of this property as of July 1, 2015 was:

If you feel your assessment is too high, you have the right to seek a reduction in the future. For further information, please talk to your assessor or go to www.cattco.org/real_property. Please note that the period for filing complaints on the above assessment has passed.

For more information, call your assessor at 716/492-0961

Value Tax Purpose Full Value Estimate Value Exemption Exemption Tax Purpose Full Value Estimate

PROPERTY TAXE	<u>ES</u>		% Change From	Taxable Assessed Value or Units	Rates per \$1000	
Taxing Purpose		Total Tax Levy	Prior Year		or per Unit	Tax Amount
County Tax - 2017		54,596,538	2.2	30,900.00	12.854959	397.22
Town Tax - 2017		486,474	0.5	30,900.00	4.152014	128.30
Arcade Fire	TOTAL	45,669	-13.8	30,900.00	.542396	16.76
Light	TOTAL	2,500	0.0	30,900.00	.249813	7.72
If 65 or over, and this is your primary residence, you may be						
eligible for a Sr. Citizen exemption. You must apply by 3/1.						

Property description(s): 38 06 03

Penaity/Interest	Amount	<u> 1 otai Due</u>
0.00	550.00	550.00
5.50	550.00	555.50
11.00	550.00	561.00
	0.00 5.50	0.00 550.00 5.50 550.00

TOTAL TAXES DUE

\$550.00

Apply For Third Party Notification By: 12/15/2017

CHECK BOX [] AND RETURN ENTIRE BILL FOR RECEIPT

Bill No. 000870 2017 TOWN & COUNTY TAXES 044200 RECEIVER'S STUB 14.005-2-37 Freedom Town of: Pay By: 01/31/2017 **Bank Code** 0.00 550.00 550.00 School: Yorkshire/pioneer 02/28/2017 5.50 550.00 555.50 Property Address: TOTAL TAXES DUE 1341 Eagle St 03/31/2017 11.00 550.00 561.00 \$550.00



* For Fiscal Year 01/01/2017 to 12/31/2017

* Warrant Date 01/01/2017

Bill No. Sequence No.

000871 889

Page No. 1 of 1

MAKE CHECKS PAYABLE TO:

Freedom Tax Collector 1188 Eagle Street POB 89 Sandusky, NY 14133

716-492-0961 ext 1

TO PAY IN PERSON

Sat 9:00AM - Noon

1188 Eagle St Mon 9:00AM-1PM Wed noon-3PM (Jan only) Thurs 12-3PM (Jan only) & 6-8 Fri 9:00AM-1PM

Morgan Howard T Morgan Ruth PO Box 92 Sandusky, NY 14133

SWIS S/B/L ADDRESS & LEGAL DESCRIPTION & CK DIGIT

14.001-2-8 044200 Address: 1152 Eagle St Town of: Freedom

School: Yorkshire/pioneer

NYS Tax & Finance School District Code:

210 - 1 Family Res Roll Sect. 1 1.75

92,800

100.00

92,800

Parcel Acreage: Account No.

Bank Code

Estimated State Aid:

CNTY 21,300,484

TOWN 92,000

PROPERTY TAXPAYER'S BILL OF RIGHTS The Total Assessed Value of this property is:

The Uniform Percentage of Value used to establish assessments in your municipality was:

The assessor estimates the Full Market Value of this property as of July 1, 2015 was:

If you feel your assessment is too high, you have the right to seek a reduction in the future. For further information, please talk to your assessor or go to www.cattco.org/real_property. Please note that the period for filing complaints on the above assessment has passed.

For more information, call your assessor at 716/492-0961

Value Tax Purpose Full Value Estimate Value Exemption Exemption Tax Purpose Full Value Estimate

PROPERTY TAX	<u>ES</u>		% Change From	Taxable Assessed Value or Units	Rates per \$1000	
Taxing Purpose		Total Tax Levy	Prior Year	Tunusci i zisesseu Vuitue or einius	or per Unit	Tax Amount
County Tax - 2017		54,596,538	2.2	92,800.00	12.854959	1,192.94
Town Tax - 2017		486,474	0.5	92,800.00	4.152014	385.31
Arcade Fire	TOTAL	45,669	-13.8	92,800.00	.542396	50.33
If 65 or over, and this is your primary residence, you may be						
eligible for a Sr. Citizen exemption. You must apply by 3/1.						

Property description(s): 38 06 03

PENALTY SCHED	ULE <u>Penalty/Interest</u>	<u>Amount</u>	Total Due
Due By: 01/31/2017	0.00	1,628.58	1,628.58
02/28/2017	16.29	1,628.58	1,644.87
03/31/2017	32.57	1,628.58	1,661.15

TOTAL TAXES DUE

\$1,628.58

Apply For Third Party Notification By: 12/15/2017

CHECK BOX [] AND RETURN ENTIRE BILL FOR RECEIPT

Bill No. 000871 2017 TOWN & COUNTY TAXES 044200 RECEIVER'S STUB 14.001-2-8 Freedom Town of: Pay By: 01/31/2017 **Bank Code** 0.00 1.628.58 1.628.58 School: Yorkshire/pioneer 02/28/2017 16.29 1,628.58 1,644.87 Property Address: TOTAL TAXES DUE 1152 Eagle St 03/31/2017 32.57 1,628.58 1,661.15 \$1,628.58



* For Fiscal Year 01/01/2017 to 12/31/2017

* Warrant Date 01/01/2017

Bill No. Sequence No.

000872

Page No.

890 1 of 1

MAKE CHECKS PAYABLE TO:

Freedom Tax Collector 1188 Eagle Street POB 89 Sandusky, NY 14133

716-492-0961 ext 1

TO PAY IN PERSON

1188 Eagle St Mon 9:00AM-1PM Wed noon-3PM (Jan only) Thurs 12-3PM (Jan only) & 6-8 Fri 9:00AM-1PM

Sat 9:00AM - Noon

Morgan James H Morgan Sharon C 1288 Eagle St Sandusky, NY 14133

SWIS S/B/L ADDRESS & LEGAL DESCRIPTION & CK DIGIT

14.005-1-53 044200 Address: 1288 Eagle St Town of: Freedom

School: Yorkshire/pioneer

NYS Tax & Finance School District Code:

72,200

100.00

210 - 1 Family Res Roll Sect. 1 Parcel Acreage: 1.00

Account No.

Bank Code

Estimated State Aid:

CNTY 21,300,484

TOWN 92,000

PROPERTY TAXPAYER'S BILL OF RIGHTS

The Total Assessed Value of this property is:

For more information, call your assessor at 716/492-0961

The Uniform Percentage of Value used to establish assessments in your municipality was: The assessor estimates the Full Market Value of this property as of July 1, 2015 was:

72,200 If you feel your assessment is too high, you have the right to seek a reduction in the future. For further information, please talk to your assessor or go to www.cattco.org/real_property. Please note that the period for filing complaints on the above assessment has passed.

Value Tax Purpose Full Value Estimate Value Exemption Exemption Tax Purpose Full Value Estimate

PROPERTY TAX	KES		% Change From	Taxable Assessed Value or Units	Rates per \$1000	
Taxing Purpose		Total Tax Levy	Prior Year		or per Unit	Tax Amount
County Tax - 2017	,	54,596,538	2.2	72,200.00	12.854959	928.13
Town Tax - 2017		486,474	0.5	72,200.00	4.152014	299.78
Arcade Fire	TOTAL	45,669	-13.8	72,200.00	.542396	39.16
Light	TOTAL	2,500	0.0	72,200.00	.249813	18.04
If 65 or over, and this is your primary residence, you may be						
eligible for a Sr. Citizen exemption. You must apply by 3/1.						

Property description(s): 38 06 03

PENALTY SCHEDULE	Penalty/Interest	Amount	Total Due	
Due By: 01/31/2017	0.00	1,285.11	1,285.11	
02/28/2017	12.85	1,285.11	1,297.96	
03/31/2017	25.70	1,285.11	1,310.81	

TOTAL TAXES DUE

\$1,285.11

Apply For Third Party Notification By: 12/15/2017

CHECK BOX [] AND RETURN ENTIRE BILL FOR RECEIPT

Bill No. 000872 2017 TOWN & COUNTY TAXES 044200 RECEIVER'S STUB 14.005-1-53 Town of: Freedom Pay By: 01/31/2017 **Bank Code** 0.00 1.285.11 1,285.11 School: Yorkshire/pioneer 02/28/2017 12.85 1,285.11 1,297.96 Property Address: TOTAL TAXES DUE 1288 Eagle St 03/31/2017 25.70 1,285.11 1,310.81 \$1,285.11

Morgan James H Morgan Sharon C 1288 Eagle St Sandusky, NY 14133



* For Fiscal Year 01/01/2017 to 12/31/2017

* Warrant Date 01/01/2017

Bill No. Sequence No.

Page No.

000873 891

1 of 1

MAKE CHECKS PAYABLE TO:

Freedom Tax Collector 1188 Eagle Street POB 89 Sandusky, NY 14133

716-492-0961 ext 1

TO PAY IN PERSON

1188 Eagle St Mon 9:00AM-1PM Wed noon-3PM (Jan only) Thurs 12-3PM (Jan only) & 6-8

Fri 9:00AM-1PM Sat 9:00AM - Noon

Morgan James H Morgan Sharon 1288 Eagle St PO Box 174 Sandusky, NY 14133 SWIS S/B/L ADDRESS & LEGAL DESCRIPTION & CK DIGIT

14.005-2-36 044200 Address: 1351 Eagle St Town of: Freedom

School: Yorkshire/pioneer

NYS Tax & Finance School District Code:

85,000

210 - 1 Family Res Roll Sect. 1 Parcel Acreage: 4.30

Account No.

Bank Code

Estimated State Aid:

CNTY 21,300,484

TOWN 92,000

PROPERTY TAXPAYER'S BILL OF RIGHTS

The Total Assessed Value of this property is:

The Uniform Percentage of Value used to establish assessments in your municipality was: 100.00 The assessor estimates the Full Market Value of this property as of July 1, 2015 was: 85,000

If you feel your assessment is too high, you have the right to seek a reduction in the future. For further information, please talk to your assessor or go to www.cattco.org/real_property. Please note that the period for filing complaints on the above assessment has passed.

For more information, call your assessor at 716/492-0961

Value Tax Purpose Full Value Estimate Value Exemption Exemption Tax Purpose Full Value Estimate

PROPERTY TAXE	<u>ES</u>		% Change From	Taxable Assessed Value or Units	Rates per \$1000	
Taxing Purpose		Total Tax Levy	Prior Year		or per Unit	Tax Amount
County Tax - 2017		54,596,538	2.2	85,000.00	12.854959	1,092.67
Town Tax - 2017		486,474	0.5	85,000.00	4.152014	352.92
Arcade Fire	TOTAL	45,669	-13.8	85,000.00	.542396	46.10
Light	TOTAL	2,500	0.0	85,000.00	.249813	21.23
If 65 or over, and this is your primary residence, you may be						
eligible for a Sr. Citizen exemption. You must apply by 3/1.						

Property description(s): 38 06 03

Penalty/Interest	Amount	<u> 1 otal Due</u>
0.00	1,512.92	1,512.92
15.13	1,512.92	1,528.05
30.26	1,512.92	1,543.18
	0.00 15.13	0.00 1,512.92 15.13 1,512.92

TOTAL TAXES DUE

\$1,512.92

Apply For Third Party Notification By: 12/15/2017

CHECK BOX [] AND RETURN ENTIRE BILL FOR RECEIPT

Bill No. 000873 2017 TOWN & COUNTY TAXES 044200 RECEIVER'S STUB 14.005-2-36 Town of: Freedom Pay By: 01/31/2017 Bank Code 0.00 1,512,92 1.512.92 School: Yorkshire/pioneer 02/28/2017 15.13 1,512.92 1,528.05 Property Address: TOTAL TAXES DUE 1351 Eagle St 03/31/2017 30.26 1,512.92 1,543.18 \$1,512.92

Morgan James H Morgan Sharon 1288 Eagle St PO Box 174 Sandusky, NY 14133



* For Fiscal Year 01/01/2017 to 12/31/2017

* Warrant Date 01/01/2017

Bill No. Sequence No.

000874 892

Page No.

1 of 1

MAKE CHECKS PAYABLE TO:

Freedom Tax Collector 1188 Eagle Street POB 89 Sandusky, NY 14133

716-492-0961 ext 1

TO PAY IN PERSON 1188 Eagle St Mon 9:00AM-1PM Wed noon-3PM (Jan only) Thurs 12-3PM (Jan only) & 6-8

Fri 9:00AM-1PM Sat 9:00AM - Noon

Morgan Lyle P Morgan Donnis I 11542 Mutton Hollow Rd Arcade, NY 14009

SWIS S/B/L ADDRESS & LEGAL DESCRIPTION & CK DIGIT

14.001-2-2 044200

Address: 11542 Mutton Hollow Rd

Town of: Freedom

School: Yorkshire/pioneer

NYS Tax & Finance School District Code:

121,200

100.00

121,200

210 - 1 Family Res Roll Sect. 1 **Parcel Dimensions:** 184.00 X 215.00

Account No.

Bank Code

CNTY 21,300,484 **Estimated State Aid:**

TOWN 92,000

PROPERTY TAXPAYER'S BILL OF RIGHTS

The Total Assessed Value of this property is:

The Uniform Percentage of Value used to establish assessments in your municipality was: The assessor estimates the Full Market Value of this property as of July 1, 2015 was:

If you feel your assessment is too high, you have the right to seek a reduction in the future. For further information, please talk to your assessor or go to www.cattco.org/real_property. Please note that the period for filing complaints

on the above assessment has passed.

For more information, call your assessor at 716/492-0961

Value Tax Purpose Full Value Estimate Value Exemption Exemption Tax Purpose Full Value Estimate

PROPERTY TAXES Taxing Purpose	_	Total Tax Levy	% Change From <u>Prior Year</u>	Taxable Assessed Value or Units	Rates per \$1000 or per Unit	Tax Amount
County Tax - 2017		54,596,538	2.2	121,200.00	12.854959	1,558.02
Town Tax - 2017		486,474	0.5	121,200.00	4.152014	503.22
Arcade Fire	TOTAL	45,669	-13.8	121,200.00	.542396	65.74
If 65 or over, and this is your primary residence, you may be						
eligible for a Sr. Citizen exemption. You must apply by 3/1.						

Property description(s): 38 06 03

PENALTY SCHED	ULE <u>Penaity/Interest</u>	<u>Amount</u>	Total Due
Due By: 01/31/2017	0.00	2,126.98	2,126.98
02/28/2017	21.27	2,126.98	2,148.25
03/31/2017	42.54	2,126.98	2,169.52

TOTAL TAXES DUE

\$2,126.98

Apply For Third Party Notification By: 12/15/2017

CHECK BOX [] AND RETURN ENTIRE BILL FOR RECEIPT

Bill No. 000874 2017 TOWN & COUNTY TAXES 044200 RECEIVER'S STUB 14.001-2-2 Town of: Freedom Pay By: 01/31/2017 **Bank Code** 0.00 2,126,98 2.126.98 School: Yorkshire/pioneer 02/28/2017 21.27 2,126.98 2,148.25 Property Address: 11542 Mutton Hollow Rd TOTAL TAXES DUE 03/31/2017 42.54 2,126.98 2,169.52 \$2,126.98

Morgan Lyle P Morgan Donnis I 11542 Mutton Hollow Rd Arcade, NY 14009



* For Fiscal Year 01/01/2017 to 12/31/2017

* Warrant Date 01/01/2017

Bill No. Sequence No.

000875 893

Page No.

1 of 1

MAKE CHECKS PAYABLE TO:

Freedom Tax Collector 1188 Eagle Street POB 89 Sandusky, NY 14133

716-492-0961 ext 1

TO PAY IN PERSON

1188 Eagle St Mon 9:00AM-1PM Wed noon-3PM (Jan only) Thurs 12-3PM (Jan only) & 6-8 Fri 9:00AM-1PM

Sat 9:00AM - Noon

Morgan Mark L Morgan Dawn M 11041 Witt Rd Freedom, NY 14065

SWIS S/B/L ADDRESS & LEGAL DESCRIPTION & CK DIGIT

14.002-2-20.2 044200 Address: 11041 Witt Rd Town of: Freedom

Yorkshire/pioneer School:

NYS Tax & Finance School District Code:

93,100

93,100

210 - 1 Family Res Roll Sect. 1 1.88

Parcel Acreage: Account No.

Bank Code

Estimated State Aid:

CNTY 21,300,484

TOWN 92,000

PROPERTY TAXPAYER'S BILL OF RIGHTS

The Total Assessed Value of this property is:

The Uniform Percentage of Value used to establish assessments in your municipality was: 100.00 The assessor estimates the Full Market Value of this property as of July 1, 2015 was:

If you feel your assessment is too high, you have the right to seek a reduction in the future. For further information, please talk to your assessor or go to www.cattco.org/real_property. Please note that the period for filing complaints on the above assessment has passed.

For more information, call your assessor at 716/492-0961

Value Tax Purpose Full Value Estimate Value Exemption Exemption Tax Purpose Full Value Estimate

PROPERTY TAX Taxing Purpose	<u>ES</u>	Total Tax Levy	% Change From <u>Prior Year</u>	Taxable Assessed Value or Units	Rates per \$1000 or per Unit	Tax Amount
County Tax - 2017		54,596,538	2.2	93,100.00	12.854959	1,196.80
Town Tax - 2017		486,474	0.5	93,100.00	4.152014	386.55
Arcade Fire	TOTAL	45,669	-13.8	93,100.00	.542396	50.50
If 65 or over, and this is your primary residence, you may be						
eligible for a Sr. Citizen exemption. You must apply by 3/1.						

Property description(s): 13 06 03

PENALTY SCHEDU	LE <u>Penalty/Interest</u>	Amount	Total Due
Due By: 01/31/2017	0.00	1,633.85	1,633.85
02/28/2017	16.34	1,633.85	1,650.19
03/31/2017	32.68	1,633.85	1,666.53

TOTAL TAXES DUE

\$1,633.85

Apply For Third Party Notification By: 12/15/2017

CHECK BOX [] AND RETURN ENTIRE BILL FOR RECEIPT

Bill No. 000875 2017 TOWN & COUNTY TAXES 044200 14.002-2-20.2 RECEIVER'S STUB Town of: Freedom Pay By: 01/31/2017 **Bank Code** 0.00 1.633.85 1,633.85 School: Yorkshire/pioneer 02/28/2017 16.34 1,633.85 1,650.19 Property Address: 11041 Witt Rd TOTAL TAXES DUE 03/31/2017 1,633.85 1,666.53 32.68 \$1,633.85

Morgan Mark L Morgan Dawn M 11041 Witt Rd Freedom, NY 14065



* For Fiscal Year 01/01/2017 to 12/31/2017

* Warrant Date 01/01/2017

Bill No. Sequence No.

000876

Page No.

894 1 of 1

MAKE CHECKS PAYABLE TO:

Freedom Tax Collector 1188 Eagle Street POB 89 Sandusky, NY 14133

716-492-0961 ext 1

TO PAY IN PERSON

1188 Eagle St Mon 9:00AM-1PM Wed noon-3PM (Jan only) Thurs 12-3PM (Jan only) & 6-8

Fri 9:00AM-1PM Sat 9:00AM - Noon

Morgan Richard T Morgan Beatrice 14023 Sandbank Freedom, NY 14065

SWIS S/B/L ADDRESS & LEGAL DESCRIPTION & CK DIGIT

23.001-1-4.8 044200

Address: 10423 Sandbank Rd

Town of: Freedom

Yorkshire/pioneer School:

NYS Tax & Finance School District Code:

122,500

100.00

122,500

210 - 1 Family Res Roll Sect. 1

Parcel Acreage: 1.90 Account No. 1389 **Bank Code** 012

Estimated State Aid:

CNTY 21,300,484

TOWN 92,000

PROPERTY TAXPAYER'S BILL OF RIGHTS

The Total Assessed Value of this property is:

The Uniform Percentage of Value used to establish assessments in your municipality was: The assessor estimates the Full Market Value of this property as of July 1, 2015 was:

If you feel your assessment is too high, you have the right to seek a reduction in the future. For further information, please talk to your assessor or go to www.cattco.org/real_property. Please note that the period for filing complaints on the above assessment has passed.

For more information, call your assessor at 716/492-0961

Value Tax Purpose Full Value Estimate Value Exemption Exemption Tax Purpose Full Value Estimate

PROPERTY TAXE Taxing Purpose	<u>CS</u>	Total Tax Levy	% Change From <u>Prior Year</u>	Taxable Assessed Value or Units	Rates per \$1000 or per Unit	Tax Amount
County Tax - 2017		54,596,538	2.2	122,500.00	12.854959	1,574.73
Town Tax - 2017		486,474	0.5	122,500.00	4.152014	508.62
Famersville Fire	TOTAL	18,920	-6.8	122,500.00	.922197	112.97
If 65 or over, and this is your primary residence, you may be						
eligible for a Sr. Citi	zen exemption	You must apply by 3/1				

Property description(s): 34 06 03 Ff 178.80

PENALTY SCHEDULE	Penalty/Interest	<u>Amount</u>	Total Due
Due By: 01/31/2017	0.00	2,196.32	2,196.32
02/28/2017	21.96	2,196.32	2,218.28
03/31/2017	43.93	2,196.32	2,240.25
V	13.75	2,170.32	2,2

TOTAL TAXES DUE

\$2,196.32

Apply For Third Party Notification By: 12/15/2017

CHECK BOX [] AND RETURN ENTIRE BILL FOR RECEIPT

Bill No. 000876 2017 TOWN & COUNTY TAXES 044200 23.001-1-4.8 RECEIVER'S STUB Town of: Freedom Pay By: 01/31/2017 Bank Code 012 0.00 2.196.32 2,196,32 School: Yorkshire/pioneer 02/28/2017 21.96 2,196.32 2,218.28 Property Address: 10423 Sandbank Rd TOTAL TAXES DUE 03/31/2017 43.93 2,196.32 2,240.25 \$2,196.32

Morgan Richard T Morgan Beatrice 14023 Sandbank Freedom, NY 14065



* For Fiscal Year 01/01/2017 to 12/31/2017

* Warrant Date 01/01/2017

Bill No. Sequence No.

Page No.

MAKE CHECKS PAYABLE TO:

Freedom Tax Collector 1188 Eagle Street POB 89 Sandusky, NY 14133

716-492-0961 ext 1

TO PAY IN PERSON

Sat 9:00AM - Noon

1188 Eagle St Mon 9:00AM-1PM Wed noon-3PM (Jan only) Thurs 12-3PM (Jan only) & 6-8 Fri 9:00AM-1PM

Morgan Richard T Morgan Beatrice 14023 Sandbank Rd Freedom, NY 14065

SWIS S/B/L ADDRESS & LEGAL DESCRIPTION & CK DIGIT

044200 23.001-1-4.9 Address: Sandbank Rd Town of: Freedom

Yorkshire/pioneer School:

NYS Tax & Finance School District Code: 312 - Vac w/imprv Roll Sect. 1

8,400

8,400

100.00

Parcel Acreage: 5.45

Account No.

Bank Code

Estimated State Aid:

CNTY 21,300,484

TOWN 92,000

PROPERTY TAXPAYER'S BILL OF RIGHTS

The Total Assessed Value of this property is:

The Uniform Percentage of Value used to establish assessments in your municipality was: The assessor estimates the Full Market Value of this property as of July 1, 2015 was:

If you feel your assessment is too high, you have the right to seek a reduction in the future. For further information, please talk to your assessor or go to www.cattco.org/real_property. Please note that the period for filing complaints on the above assessment has passed.

Value Tax Purpose Full Value Estimate Value Exemption Exemption Tax Purpose Full Value Estimate

PROPERTY TAXES	<u>S</u>		% Change From	Taxable Assessed Value or Units	Rates per \$1000	
Taxing Purpose		Total Tax Levy	<u>Prior Year</u>		<u>or per Unit</u>	Tax Amount
County Tax - 2017		54,596,538	2.2	8,400.00	12.854959	107.98
Town Tax - 2017		486,474	0.5	8,400.00	4.152014	34.88
Famersville Fire	TOTAL	18,920	-6.8	8,400.00	.922197	7.75
If 65 or over, and this is your primary residence, you may be						
eligible for a Sr. Citizen exemption. You must apply by 3/1.						
For more information	, call your ass	essor at 716/492-0961				

Property description(s): 34 06 03

PENALTY SCHEDULE	Penalty/Interest	Amount	Total Due	Т
Due By: 01/31/2017	0.00	150.61	150.61	I
02/28/2017	1.51	150.61	152.12	
03/31/2017	3.01	150.61	153.62	

ΓΟΤΑL TAXES DUE

\$150.61

Apply For Third Party Notification By: 12/15/2017

CHECK BOX [] AND RETURN ENTIRE BILL FOR RECEIPT

Bill No. 2017 TOWN & COUNTY TAXES 000877 044200 23.001-1-4.9 RECEIVER'S STUB Town of: Freedom Pay By: 01/31/2017 **Bank Code** 0.00 150.61 150.61 School: Yorkshire/pioneer 02/28/2017 1.51 150.61 152.12 Property Address: Sandbank Rd TOTAL TAXES DUE 03/31/2017 3.01 150.61 153.62 \$150.61

Morgan Richard T Morgan Beatrice 14023 Sandbank Rd Freedom, NY 14065



* For Fiscal Year 01/01/2017 to 12/31/2017

* Warrant Date 01/01/2017

Bill No. Sequence No. Page No.

1.00

000878 896 1 of 1

MAKE CHECKS PAYABLE TO:

Freedom Tax Collector 1188 Eagle Street POB 89 Sandusky, NY 14133

716-492-0961 ext 1

TO PAY IN PERSON

1188 Eagle St Mon 9:00AM-1PM Wed noon-3PM (Jan only) Thurs 12-3PM (Jan only) & 6-8

Fri 9:00AM-1PM Sat 9:00AM - Noon

Morgan Richard T Jr 10441 Sandbank Rd Freedom, NY 14065

SWIS S/B/L ADDRESS & LEGAL DESCRIPTION & CK DIGIT

23.001-1-4.10 044200 Address: 10441 Sandbank Rd

Town of: Freedom

School: Yorkshire/pioneer

NYS Tax & Finance School District Code:

210 - 1 Family Res Roll Sect. 1

Parcel Acreage:

Account No.

Bank Code

CNTY 21,300,484 **Estimated State Aid:**

82,500

100.00

82,500

TOWN 92,000

PROPERTY TAXPAYER'S BILL OF RIGHTS

The Total Assessed Value of this property is:

The Uniform Percentage of Value used to establish assessments in your municipality was:

The assessor estimates the Full Market Value of this property as of July 1, 2015 was: If you feel your assessment is too high, you have the right to seek a reduction in the future. For further information,

please talk to your assessor or go to www.cattco.org/real_property. Please note that the period for filing complaints on the above assessment has passed.

Value Tax Purpose Full Value Estimate Value Exemption Exemption Tax Purpose Full Value Estimate

PROPERTY TAXES		% Change From	Taxable Assessed Value or Units	Rates per \$1000		
Taxing Purpose	Total Tax Levy	Prior Year		or per Unit	Tax Amount	
County Tax - 2017	54,596,538	2.2	82,500.00	12.854959	1,060.53	
Town Tax - 2017	486,474	0.5	82,500.00	4.152014	342.54	
Famersville Fire TOTAL	18,920	-6.8	82,500.00	.922197	76.08	
If 65 or over, and this is your primary residence, you may be						
eligible for a Sr. Citizen exemption. You must apply by 3/1.						
For more information, call you	r assessor at 716/492-0961					

Property description(s): 34 06 03

<u>Penalty/Interest</u>	<u>Amount</u>	Total Due	
0.00	1,479.15	1,479.15	
14.79	1,479.15	1,493.94	
29.58	1,479.15	1,508.73	
	0.00 14.79	0.00 1,479.15 14.79 1,479.15	

TOTAL TAXES DUE

\$1,479.15

Apply For Third Party Notification By: 12/15/2017

CHECK BOX [] AND RETURN ENTIRE BILL FOR RECEIPT

Bill No. 000878 2017 TOWN & COUNTY TAXES 044200 23.001-1-4.10 RECEIVER'S STUB Town of: Freedom Pay By: 01/31/2017 **Bank Code** 0.00 1,479.15 1,479.15 School: Yorkshire/pioneer 02/28/2017 14.79 1,479.15 1,493.94 Property Address: TOTAL TAXES DUE 10441 Sandbank Rd 1,479.15 03/31/2017 29.58 1,508.73 \$1,479.15

Morgan Richard T Jr 10441 Sandbank Rd Freedom, NY 14065



* For Fiscal Year 01/01/2017 to 12/31/2017

* Warrant Date 01/01/2017

Bill No. Sequence No.

000879

Page No.

897 1 of 1

MAKE CHECKS PAYABLE TO:

Freedom Tax Collector 1188 Eagle Street POB 89 Sandusky, NY 14133

716-492-0961 ext 1

TO PAY IN PERSON

1188 Eagle St Mon 9:00AM-1PM Wed noon-3PM (Jan only) Thurs 12-3PM (Jan only) & 6-8

Fri 9:00AM-1PM Sat 9:00AM - Noon

Morgan Robert

1200 Mutton Hollow Rd Arcade, NY 14009

SWIS S/B/L ADDRESS & LEGAL DESCRIPTION & CK DIGIT

6.003-3-4.8 044200

Address: 12000 Mutton Hollow Rd (Off)

Town of: Freedom

School: Yorkshire/pioneer

NYS Tax & Finance School District Code:

137.500

240 - Rural res Roll Sect. 1

Parcel Acreage: 30.50 0925

Account No. **Bank Code** 017

Estimated State Aid:

CNTY 21,300,484

TOWN 92,000

PROPERTY TAXPAYER'S BILL OF RIGHTS

The Total Assessed Value of this property is:

The Uniform Percentage of Value used to establish assessments in your municipality was: 100.00 The assessor estimates the Full Market Value of this property as of July 1, 2015 was: 137.500

If you feel your assessment is too high, you have the right to seek a reduction in the future. For further information, please talk to your assessor or go to www.cattco.org/real_property. Please note that the period for filing complaints on the above assessment has passed.

Value Tax Purpose Full Value Estimate Value Exemption Exemption Tax Purpose Full Value Estimate

PROPERTY TAXE	<u>S</u>		% Change From	Taxable Assessed Value or Units	Rates per \$1000	
Taxing Purpose		Total Tax Levy	Prior Year		or per Unit	Tax Amount
County Tax - 2017		54,596,538	2.2	137,500.00	12.854959	1,767.56
Town Tax - 2017		486,474	0.5	137,500.00	4.152014	570.90
Arcade Fire	TOTAL	45,669	-13.8	137,500.00	.542396	74.58
If 65 or over, and this is your primary residence, you may be						
eligible for a Sr. Citizen exemption. You must apply by 3/1.						
For more information, call your assessor at 716/492-0961						

Property description(s): 39 06 03

Penaity/Interest	Amount	<u> 1 otal Due</u>
0.00	2,413.04	2,413.04
24.13	2,413.04	2,437.17
48.26	2,413.04	2,461.30
	0.00 24.13	0.00 2,413.04 24.13 2,413.04

TOTAL TAXES DUE

\$2,413.04

Apply For Third Party Notification By: 12/15/2017

CHECK BOX [] AND RETURN ENTIRE BILL FOR RECEIPT

Bill No. 000879 2017 TOWN & COUNTY TAXES 044200 RECEIVER'S STUB 6.003-3-4.8 Town of: Freedom Pay By: 01/31/2017 Bank Code 017 0.00 2,413.04 2,413.04 School: Yorkshire/pioneer 02/28/2017 24.13 2,413.04 2,437.17 Property Address: 12000 Mutton Hollow Rd (Off) TOTAL TAXES DUE 03/31/2017 48.26 2,413.04 2,461.30 \$2,413.04

Morgan Robert 1200 Mutton Hollow Rd Arcade, NY 14009



* For Fiscal Year 01/01/2017 to 12/31/2017

* Warrant Date 01/01/2017

Bill No. Sequence No.

000880 898

Page No.

1 of 1

MAKE CHECKS PAYABLE TO:

Freedom Tax Collector 1188 Eagle Street POB 89 Sandusky, NY 14133

716-492-0961 ext 1

TO PAY IN PERSON

1188 Eagle St Mon 9:00AM-1PM Wed noon-3PM (Jan only) Thurs 12-3PM (Jan only) & 6-8

Fri 9:00AM-1PM Sat 9:00AM - Noon

Morgan Roy Morgan Donna PO Box 94 Freedom, NY 14065 SWIS S/B/L ADDRESS & LEGAL DESCRIPTION & CK DIGIT

044200 14.004-1-16.3

Address: Baird Rd Town of: Freedom

Yorkshire/pioneer School:

NYS Tax & Finance School District Code:

314 - Rural vac<10 Roll Sect. 1

7.70

Parcel Acreage: Account No.

Bank Code

CNTY 21,300,484 **Estimated State Aid:** 18,500

100.00

18,500

TOWN 92,000

PROPERTY TAXPAYER'S BILL OF RIGHTS

The Total Assessed Value of this property is:

The Uniform Percentage of Value used to establish assessments in your municipality was: The assessor estimates the Full Market Value of this property as of July 1, 2015 was:

If you feel your assessment is too high, you have the right to seek a reduction in the future. For further information, please talk to your assessor or go to www.cattco.org/real_property. Please note that the period for filing complaints on the above assessment has passed.

For more information, call your assessor at 716/492-0961

Value Tax Purpose Full Value Estimate Value Exemption Exemption Tax Purpose Full Value Estimate

PROPERTY TAX Taxing Purpose	ŒS	Total Tax Levy	% Change From <u>Prior Year</u>	Taxable Assessed Value or Units	Rates per \$1000 or per Unit	Tax Amount
County Tax - 2017		54,596,538	2.2	18,500.00	12.854959	237.82
Town Tax - 2017		486,474	0.5	18,500.00	4.152014	76.81
Arcade Fire	TOTAL	45,669	-13.8	18,500.00	.542396	10.03
If 65 or over, and t	his is your prima	ry residence, you may be				
eligible for a Sr. Citizen exemption. You must apply by 3/1.						

Property description(s): 4 6 3

Penalty/Interest	<u>Amount</u>	Total Due
0.00	324.66	324.66
3.25	324.66	327.91
6.49	324.66	331.15
	0.00 3.25	0.00 324.66 3.25 324.66

TOTAL TAXES DUE

\$324.66

Apply For Third Party Notification By: 12/15/2017

CHECK BOX [] AND RETURN ENTIRE BILL FOR RECEIPT

Bill No. 000880 2017 TOWN & COUNTY TAXES 044200 14.004-1-16.3 RECEIVER'S STUB Town of: Freedom Pay By: 01/31/2017 **Bank Code** 0.00 324.66 324.66 School: Yorkshire/pioneer 02/28/2017 3.25 324.66 327.91 Property Address: Baird Rd TOTAL TAXES DUE 03/31/2017 6.49 324.66 331.15 \$324.66

Morgan Roy Morgan Donna PO Box 94 Freedom, NY 14065



* For Fiscal Year 01/01/2017 to 12/31/2017

* Warrant Date 01/01/2017

Bill No. Sequence No.

4.70

000881 899

899 1 of 1

Page No. 1

MAKE CHECKS PAYABLE TO:

Freedom Tax Collector 1188 Eagle Street POB 89

716-492-0961 ext 1

Sandusky, NY 14133

TO PAY IN PERSON

1188 Eagle St Mon 9:00AM-1PM Wed noon-3PM (Jan only) Thurs 12-3PM (Jan only) & 6-8

Fri 9:00AM-1PM Sat 9:00AM - Noon

Morgan Roy A Morgan Donna L PO Box 94 Freedom, NY 14065 SWIS S/B/L ADDRESS & LEGAL DESCRIPTION & CK DIGIT

044200 14.004-1-15.1

Address: 10797 East Co. Line Rd

Town of: Freedom

School: Yorkshire/pioneer

NYS Tax & Finance School District Code:

28,500

100.00

28,500

312 - Vac w/imprv Roll Sect. 1

Parcel Acreage: Account No. 0251

account No. 0231

Bank Code

Estimated State Aid:

CNTY 21,300,484

TOWN 92,000

PROPERTY TAXPAYER'S BILL OF RIGHTS

The Total Assessed Value of this property is:

The **Uniform Percentage of Value** used to establish assessments in your municipality was:

The assessor estimates the **Full Market Value** of this property **as of July 1, 2015 was:**

If you feel your assessment is too high, you have the right to seek a reduction in the future. For further information, please talk to your assessor or go to www.cattco.org/real_property. Please note that the period for filing complaints

on the above assessment has passed.

For more information, call your assessor at 716/492-0961

<u>Exemption</u> <u>Value Tax Purpose</u> <u>Full Value Estimate</u> <u>Exemption</u> <u>Value Tax Purpose</u> <u>Full Value Estimate</u>

PROPERTY TAXES Taxing Purpose	<u>1</u>	Total Tax Levy	% Change From <u>Prior Year</u>	Taxable Assessed Value or Units	Rates per \$1000 or per Unit	Tax Amount
County Tax - 2017		54,596,538	2.2	28,500.00	12.854959	366.37
Town Tax - 2017		486,474	0.5	28,500.00	4.152014	118.33
Arcade Fire	TOTAL	45,669	-13.8	28,500.00	.542396	15.46
If 65 or over, and this is your primary residence, you may be						
eligible for a Sr. Citizen exemption. You must apply by 3/1.						

Property description(s): 04 06 03

Penaity/Interest	<u>Amount</u>	<u> 1 otai Due</u>
0.00	500.16	500.16
5.00	500.16	505.16
10.00	500.16	510.16
	0.00 5.00	0.00 500.16 5.00 500.16

TOTAL TAXES DUE

\$500.16

Apply For Third Party Notification By: 12/15/2017

Taxes paid by _____CA CH

CHECK BOX [] AND RETURN ENTIRE BILL FOR RECEIPT

Bill No. 000881 2017 TOWN & COUNTY TAXES 044200 14.004-1-15.1 RECEIVER'S STUB Town of: Freedom Pay By: 01/31/2017 **Bank Code** 0.00 500.16 500.16 School: Yorkshire/pioneer 02/28/2017 5.00 500.16 505.16 Property Address: 10797 East Co. Line Rd TOTAL TAXES DUE 03/31/2017 10.00 500.16 510.16 \$500.16

Morgan Roy A Morgan Donna L PO Box 94 Freedom, NY 14065



* For Fiscal Year 01/01/2017 to 12/31/2017

* Warrant Date 01/01/2017

Bill No. Sequence No.

000882 900

Page No. 1 of 1

MAKE CHECKS PAYABLE TO:

Freedom Tax Collector 1188 Eagle Street POB 89 Sandusky, NY 14133

716-492-0961 ext 1

TO PAY IN PERSON

1188 Eagle St Mon 9:00AM-1PM Wed noon-3PM (Jan only) Thurs 12-3PM (Jan only) & 6-8 Fri 9:00AM-1PM

Sat 9:00AM - Noon

Morgan Roy A Morgan Donna L PO Box 94 Freedom, NY 14065 SWIS S/B/L ADDRESS & LEGAL DESCRIPTION & CK DIGIT

044200 14.004-1-15.3

Address: 10797 E County Line Rd

Town of: Freedom

School: Yorkshire/pioneer

NYS Tax & Finance School District Code:

322 - Rural vac>10 Roll Sect. 1

15.00

Parcel Acreage:

Account No.

Bank Code

Estimated State Aid:

18,000

100.00

18,000

CNTY 21,300,484 TOWN 92,000

\$315.89

PROPERTY TAXPAYER'S BILL OF RIGHTS

The Total Assessed Value of this property is:

The Uniform Percentage of Value used to establish assessments in your municipality was: The assessor estimates the Full Market Value of this property as of July 1, 2015 was:

If you feel your assessment is too high, you have the right to seek a reduction in the future. For further information, please talk to your assessor or go to www.cattco.org/real_property. Please note that the period for filing complaints on the above assessment has passed.

Value Tax Purpose Full Value Estimate Value Exemption Exemption Tax Purpose Full Value Estimate

PROPERTY TAXES	<u>}</u>		% Change From	Taxable Assessed Value or Units	Rates per \$1000		
Taxing Purpose		Total Tax Levy	<u>Prior Year</u>		<u>or per Unit</u>	Tax Amount	
County Tax - 2017		54,596,538	2.2	18,000.00	12.854959	231.39	
Town Tax - 2017		486,474	0.5	18,000.00	4.152014	74.74	
Arcade Fire	TOTAL	45,669	-13.8	18,000.00	.542396	9.76	
If 65 or over, and this is your primary residence, you may be							
eligible for a Sr. Citizen exemption. You must apply by 3/1.							
For more information,	For more information, call your assessor at 716/492-0961						

PENALTY SCHEDULE	Penalty/Interest	Amount	Total Due	TOTAL TAYES DIE
Due By: 01/31/2017	0.00	315.89	315.89	TOTAL TAXES DUE
02/28/2017	3.16	315.89	319.05	
03/31/2017	6.32	315.89	322 21	

Apply For Third Party Notification By: 12/15/2017

CHECK BOX [] AND RETURN ENTIRE BILL FOR RECEIPT

Bill No. 000882 2017 TOWN & COUNTY TAXES 044200 14.004-1-15.3 RECEIVER'S STUB Town of: Freedom Pay By: 01/31/2017 **Bank Code** 0.00 315.89 315.89 School: Yorkshire/pioneer 02/28/2017 3.16 315.89 319.05 Property Address: 10797 E County Line Rd TOTAL TAXES DUE 03/31/2017 315.89 322.21 6.32 \$315.89

Morgan Roy A Morgan Donna L PO Box 94 Freedom, NY 14065



* For Fiscal Year 01/01/2017 to 12/31/2017

* Warrant Date 01/01/2017

Bill No. Sequence No.

5.45

Page No.

MAKE CHECKS PAYABLE TO:

Freedom Tax Collector 1188 Eagle Street POB 89 Sandusky, NY 14133

716-492-0961 ext 1

TO PAY IN PERSON

1188 Eagle St Mon 9:00AM-1PM Wed noon-3PM (Jan only) Thurs 12-3PM (Jan only) & 6-8

Fri 9:00AM-1PM Sat 9:00AM - Noon

Morgan Roy A Morgan Donna L PO Box 94 Freedom, NY 14065 SWIS S/B/L ADDRESS & LEGAL DESCRIPTION & CK DIGIT

14.004-1-16.2 044200

Address: 10775 E Town Line Rd

Town of: Freedom

School: Yorkshire/pioneer

NYS Tax & Finance School District Code:

210 - 1 Family Res Roll Sect. 1

Parcel Acreage: Account No.

Bank Code

CNTY 21,300,484 **Estimated State Aid:**

164,800

100.00

164,800

TOWN 92,000

PROPERTY TAXPAYER'S BILL OF RIGHTS

The Total Assessed Value of this property is:

The Uniform Percentage of Value used to establish assessments in your municipality was: The assessor estimates the Full Market Value of this property as of July 1, 2015 was:

If you feel your assessment is too high, you have the right to seek a reduction in the future. For further information, please talk to your assessor or go to www.cattco.org/real_property. Please note that the period for filing complaints

on the above assessment has passed.

For more information, call your assessor at 716/492-0961

Value Tax Purpose Full Value Estimate Value Exemption Exemption Tax Purpose Full Value Estimate

PROPERTY TAX	<u>ES</u>		% Change From	Taxable Assessed Value or Units	Rates per \$1000	
Taxing Purpose		Total Tax Levy	Prior Year	Tunuse Tassessed Value of Chills	or per Unit	Tax Amount
County Tax - 2017		54,596,538	2.2	164,800.00	12.854959	2,118.50
Town Tax - 2017		486,474	0.5	164,800.00	4.152014	684.25
Arcade Fire	TOTAL	45,669	-13.8	164,800.00	.542396	89.39
If 65 or over, and this is your primary residence, you may be						
eligible for a Sr. Ci	tizen exemption	You must apply by 3/1.				

Property description(s): 04 06 03

Penaity/Interest	Amount	<u> 1 otai Due</u>
0.00	2,892.14	2,892.14
28.92	2,892.14	2,921.06
57.84	2,892.14	2,949.98
	28.92	0.00 2,892.14 28.92 2,892.14

TOTAL TAXES DUE

\$2,892.14

000883

\$2,892.14

044200 14.004-1-16.2

TOTAL TAXES DUE

Bill No.

Bank Code

Apply For Third Party Notification By: 12/15/2017

10775 E Town Line Rd

CHECK BOX [] AND RETURN ENTIRE BILL FOR RECEIPT

2017 TOWN & COUNTY TAXES RECEIVER'S STUB Town of: Freedom Pay By: 01/31/2017 0.00 2.892.14 2.892.14 School: Yorkshire/pioneer

02/28/2017 28.92 2,892.14 2,921.06 03/31/2017 57.84 2,892.14 2,949.98

Morgan Roy A Morgan Donna L PO Box 94 Freedom, NY 14065

Property Address:



* For Fiscal Year 01/01/2017 to 12/31/2017

* Warrant Date 01/01/2017

Bill No. Sequence No.

000884

902 1 of 1

Page No.

MAKE CHECKS PAYABLE TO:

Freedom Tax Collector 1188 Eagle Street POB 89 Sandusky, NY 14133

716-492-0961 ext 1

TO PAY IN PERSON

1188 Eagle St Mon 9:00AM-1PM Wed noon-3PM (Jan only) Thurs 12-3PM (Jan only) & 6-8

Fri 9:00AM-1PM Sat 9:00AM - Noon

Morgan Ryan 11371 Route 98 Freedom, NY 14065

SWIS S/B/L ADDRESS & LEGAL DESCRIPTION & CK DIGIT

14.005-2-14.1 044200 Address: 11371 Rte 98 Town of: Freedom

Yorkshire/pioneer School:

NYS Tax & Finance School District Code: 210 - 1 Family Res Roll Sect. 1

61.100

100.00

61.100

Parcel Dimensions: 151.05 X 175.00

Account No.

Bank Code

Estimated State Aid:

CNTY 21,300,484

TOWN 92,000

PROPERTY TAXPAYER'S BILL OF RIGHTS

The Total Assessed Value of this property is:

The Uniform Percentage of Value used to establish assessments in your municipality was: The assessor estimates the Full Market Value of this property as of July 1, 2015 was:

If you feel your assessment is too high, you have the right to seek a reduction in the future. For further information, please talk to your assessor or go to www.cattco.org/real_property. Please note that the period for filing complaints

on the above assessment has passed.

For more information, call your assessor at 716/492-0961

Exemption	Value	Tax Purpose	Full Value Estimate	Exemption	Value	Tax Purpose	Full Value Estimate
------------------	-------	-------------	---------------------	------------------	-------	-------------	---------------------

PROPERTY TAXE <u>Taxing Purpose</u>	E <u>S</u>	Total Tax Levy	% Change From <u>Prior Year</u>	Taxable Assessed Value or Units	Rates per \$1000 or per Unit	Tax Amount
County Tax - 2017		54,596,538	2.2	61,100.00	12.854959	785.44
Town Tax - 2017		486,474	0.5	61,100.00	4.152014	253.69
Arcade Fire	TOTAL	45,669	-13.8	61,100.00	.542396	33.14
Light	TOTAL	2,500	0.0	61,100.00	.249813	15.26
If 65 or over, and this is your primary residence, you may be						
eligible for a Sr. Citizen exemption. You must apply by 3/1.						

Property description(s): 37/38 06 03

Penaity/Interest	<u>Amount</u>	<u> 1 otai Due</u>
0.00	1,087.53	1,087.53
10.88	1,087.53	1,098.41
21.75	1,087.53	1,109.28
	0.00 10.88	10.88 1,087.53

TOTAL TAXES DUE

\$1,087.53

Apply For Third Party Notification By: 12/15/2017

CHECK BOX [] AND RETURN ENTIRE BILL FOR RECEIPT

Bill No. 000884 2017 TOWN & COUNTY TAXES 044200 14.005-2-14.1 RECEIVER'S STUB Town of: Freedom Pay By: 01/31/2017 **Bank Code** 0.00 1.087.53 1.087.53 School: Yorkshire/pioneer 02/28/2017 10.88 1,087.53 1,098.41 Property Address: 11371 Rte 98 TOTAL TAXES DUE 03/31/2017 21.75 1,087.53 1,109.28 \$1,087.53

Morgan Ryan 11371 Route 98 Freedom, NY 14065



* For Fiscal Year 01/01/2017 to 12/31/2017

* Warrant Date 01/01/2017

Bill No. Sequence No.

000885 903

Page No. 1 of 1

MAKE CHECKS PAYABLE TO:

Freedom Tax Collector 1188 Eagle Street POB 89 Sandusky, NY 14133

716-492-0961 ext 1

TO PAY IN PERSON

Sat 9:00AM - Noon

1188 Eagle St Mon 9:00AM-1PM Wed noon-3PM (Jan only) Thurs 12-3PM (Jan only) & 6-8 Fri 9:00AM-1PM

Moritz Larry Moritz Kathleen M 688 Moore Rd Freedom, NY 14065

SWIS S/B/L ADDRESS & LEGAL DESCRIPTION & CK DIGIT

14.002-3-18.5 044200 Address: 688 Moore Rd Town of: Freedom

Yorkshire/pioneer School:

NYS Tax & Finance School District Code:

280 - Res Multiple Roll Sect. 1 Parcel Acreage: 5.80

Account No.

Bank Code

CNTY 21,300,484 **Estimated State Aid:**

125,600

100.00

125,600

TOWN 92,000

PROPERTY TAXPAYER'S BILL OF RIGHTS

The Total Assessed Value of this property is:

The Uniform Percentage of Value used to establish assessments in your municipality was:

The assessor estimates the Full Market Value of this property as of July 1, 2015 was:

If you feel your assessment is too high, you have the right to seek a reduction in the future. For further information, please talk to your assessor or go to www.cattco.org/real_property. Please note that the period for filing complaints on the above assessment has passed.

Value Tax Purpose Full Value Estimate Value Exemption Exemption Tax Purpose Full Value Estimate

PROPERTY TAXE	E <u>S</u>		% Change From	Taxable Assessed Value or Units	Rates per \$1000	
Taxing Purpose		Total Tax Levy	Prior Year	Tunuse Tassessed Value of Chills	or per Unit	Tax Amount
County Tax - 2017		54,596,538	2.2	125,600.00	12.854959	1,614.58
Town Tax - 2017		486,474	0.5	125,600.00	4.152014	521.49
Arcade Fire	TOTAL	45,669	-13.8	125,600.00	.542396	68.12
If 65 or over, and this is your primary residence, you may be						
eligible for a Sr. Citizen exemption. You must apply by 3/1.						
For more information, call your assessor at 716/492-0961						

Ff 468.47 Property description(s): 21 06 03

PENALTY SCHEDULE	Penalty/Interest	Amount	Total Due	
Due By: 01/31/2017	0.00	2,204.19	2,204.19	
02/28/2017	22.04	2,204.19	2,226.23	
03/31/2017	44.08	2,204.19	2,248.27	

TOTAL TAXES DUE

\$2,204.19

Apply For Third Party Notification By: 12/15/2017

CHECK BOX [] AND RETURN ENTIRE BILL FOR RECEIPT

Bill No. 000885 2017 TOWN & COUNTY TAXES 044200 14.002-3-18.5 RECEIVER'S STUB Town of: Freedom Pay By: 01/31/2017 **Bank Code** 0.00 2,204,19 2,204,19 School: Yorkshire/pioneer 02/28/2017 22.04 2,204.19 2,226.23 688 Moore Rd Property Address: TOTAL TAXES DUE 03/31/2017 44.08 2,204.19 2,248.27 \$2,204.19

Moritz Larry Moritz Kathleen M 688 Moore Rd Freedom, NY 14065



* For Fiscal Year 01/01/2017 to 12/31/2017

* Warrant Date 01/01/2017

Bill No. Sequence No.

000886

904

Page No. 1 of 1

MAKE CHECKS PAYABLE TO:

Freedom Tax Collector 1188 Eagle Street POB 89 Sandusky, NY 14133

Wed noon-3PM (Jan only) Thurs 12-3PM (Jan only) & 6-8

Fri 9:00AM-1PM

TO PAY IN PERSON

1188 Eagle St Mon 9:00AM-1PM

716-492-0961 ext 1 Sat 9:00AM - Noon

> Morlock Charles W Morlock Kara L 2441 California Hill Rd Delevan, NY 14042

SWIS S/B/L ADDRESS & LEGAL DESCRIPTION & CK DIGIT

13.002-1-24.19 044200

Address: 2441 California Hill Rd

Town of: Freedom

School: Yorkshire/pioneer

NYS Tax & Finance School District Code:

53,600

100.00

53,600

270 - Mfg housing Roll Sect. 1

Parcel Acreage:

Account No.

Bank Code

CNTY 21,300,484 **Estimated State Aid:**

1.50

TOWN 92,000

PROPERTY TAXPAYER'S BILL OF RIGHTS

The Total Assessed Value of this property is:

The Uniform Percentage of Value used to establish assessments in your municipality was:

The assessor estimates the Full Market Value of this property as of July 1, 2015 was: If you feel your assessment is too high, you have the right to seek a reduction in the future. For further information,

please talk to your assessor or go to www.cattco.org/real_property. Please note that the period for filing complaints on the above assessment has passed.

Value Tax Purpose Full Value Estimate Value Exemption Exemption Tax Purpose Full Value Estimate

PROPERTY TAXE	<u>s</u>		% Change From	Taxable Assessed Value or Units	Rates per \$1000	
Taxing Purpose		Total Tax Levy	Prior Year		or per Unit	Tax Amount
County Tax - 2017		54,596,538	2.2	53,600.00	12.854959	689.03
Town Tax - 2017		486,474	0.5	53,600.00	4.152014	222.55
Delevan Fire	TOTAL	10,000	0.0	53,600.00	.422232	22.63
If 65 or over, and this is your primary residence, you may be						
eligible for a Sr. Citizen exemption. You must apply by 3/1.						
For more information, call your assessor at 716/492-0961						

Property description(s): 29 06 04

PENALTY SCHEDULE	renaity/interest	Amount	1 otal Due
Due By: 01/31/2017	0.00	934.21	934.21
02/28/2017	9.34	934.21	943.55
03/31/2017	18.68	934.21	952.89

TOTAL TAXES DUE

\$934.21

Apply For Third Party Notification By: 12/15/2017

CHECK BOX [] AND RETURN ENTIRE BILL FOR RECEIPT

Bill No. 000886 2017 TOWN & COUNTY TAXES 044200 13.002-1-24.19 RECEIVER'S STUB Town of: Freedom Pay By: 01/31/2017 **Bank Code** 0.00 934.21 934.21 School: Yorkshire/pioneer 02/28/2017 9.34 934.21 943.55 Property Address: 2441 California Hill Rd TOTAL TAXES DUE 03/31/2017 18.68 934.21 952.89 \$934.21

Morlock Charles W Morlock Kara L 2441 California Hill Rd Delevan, NY 14042



* For Fiscal Year 01/01/2017 to 12/31/2017

* Warrant Date 01/01/2017

Bill No. Sequence No.

Page No.

000887 905

1 of 1

MAKE CHECKS PAYABLE TO:

Freedom Tax Collector 1188 Eagle Street POB 89

716-492-0961 ext 1

Sandusky, NY 14133

TO PAY IN PERSON

1188 Eagle St Mon 9:00AM-1PM Wed noon-3PM (Jan only) Thurs 12-3PM (Jan only) & 6-8

Fri 9:00AM-1PM Sat 9:00AM - Noon

Morse Donald E Peggy Jean PO Box 143 Freedom, NY 14065 SWIS S/B/L ADDRESS & LEGAL DESCRIPTION & CK DIGIT

6.004-1-37.13 044200 Address: Hagerdon Rd Town of: Freedom

School: Yorkshire/pioneer NYS Tax & Finance School District Code:

322 - Rural vac>10 Roll Sect. 1

25,000

100.00

25,000

Parcel Acreage: 14.50 Account No.

Bank Code

Estimated State Aid:

CNTY 21,300,484

TOWN 92,000

PROPERTY TAXPAYER'S BILL OF RIGHTS

The Total Assessed Value of this property is:

The Uniform Percentage of Value used to establish assessments in your municipality was: The assessor estimates the Full Market Value of this property as of July 1, 2015 was:

If you feel your assessment is too high, you have the right to seek a reduction in the future. For further information, please talk to your assessor or go to www.cattco.org/real_property. Please note that the period for filing complaints on the above assessment has passed.

Value Tax Purpose Full Value Estimate Value Exemption Exemption Tax Purpose Full Value Estimate

PROPERTY TAXES Taxing Purpose	Total Tax Levy	% Change From <u>Prior Year</u>	Taxable Assessed Value or Units	Rates per \$1000 or per Unit	Tax Amount	
County Tax - 2017	54,596,538	2.2	25,000.00	12.854959	321.37	
Town Tax - 2017	486,474	0.5	25,000.00	4.152014	103.80	
School Relevy					371.58	
Arcade Fire TOTAL	45,669	-13.8	25,000.00	.542396	13.56	
If 65 or over, and this is your primary residence, you may be						
eligible for a Sr. Citizen exemption. You must apply by 3/1.						
For more information, call your assessor at 716/492-0961						

Ff 374.00 Property description(s): 07 06 03

Penaity/Interest	Amount	<u> 1 otal Due</u>
0.00	810.31	810.31
8.10	810.31	818.41
16.21	810.31	826.52
	0.00 8.10	0.00 810.31 8.10 810.31

TOTAL TAXES DUE

\$810.31

Apply For Third Party Notification By: 12/15/2017

CHECK BOX [] AND RETURN ENTIRE BILL FOR RECEIPT

Bill No. 000887 2017 TOWN & COUNTY TAXES 044200 6.004-1-37.13 RECEIVER'S STUB Town of: Freedom Pay By: 01/31/2017 **Bank Code** 0.00 810.31 810.31 School: Yorkshire/pioneer 02/28/2017 8.10 810.31 818.41 Property Address: TOTAL TAXES DUE Hagerdon Rd 03/31/2017 810.31 826.52 16.21 \$810.31

Morse Donald E Peggy Jean PO Box 143 Freedom, NY 14065



* For Fiscal Year 01/01/2017 to 12/31/2017

* Warrant Date 01/01/2017

Bill No. Sequence No.

000888 906

1 of 1

Page No.

MAKE CHECKS PAYABLE TO:

Freedom Tax Collector 1188 Eagle Street POB 89 Sandusky, NY 14133

716-492-0961 ext 1

TO PAY IN PERSON

1188 Eagle St Mon 9:00AM-1PM Wed noon-3PM (Jan only) Thurs 12-3PM (Jan only) & 6-8

Fri 9:00AM-1PM Sat 9:00AM - Noon

Morse Thomas J Morse Laurie A 210 Freedom Rd Freedom, NY 14065

SWIS S/B/L ADDRESS & LEGAL DESCRIPTION & CK DIGIT

14.002-2-15 044200 Address: 210 Freedom Rd

Town of: Freedom

School: Yorkshire/pioneer

NYS Tax & Finance School District Code:

94,500

100.00

94,500

210 - 1 Family Res Roll Sect. 1 **Parcel Dimensions:** 200.00 X 160.00

Account No. 0086 **Bank Code** 017

Estimated State Aid:

CNTY 21,300,484

TOWN 92,000

PROPERTY TAXPAYER'S BILL OF RIGHTS

The Total Assessed Value of this property is:

For more information, call your assessor at 716/492-0961

The Uniform Percentage of Value used to establish assessments in your municipality was: The assessor estimates the Full Market Value of this property as of July 1, 2015 was:

If you feel your assessment is too high, you have the right to seek a reduction in the future. For further information, please talk to your assessor or go to www.cattco.org/real_property. Please note that the period for filing complaints on the above assessment has passed.

Value Tax Purpose Full Value Estimate Value Exemption Exemption Tax Purpose Full Value Estimate

PROPERTY TAXE	E <u>S</u>		% Change From	Taxable Assessed Value or Units	Rates per \$1000				
Taxing Purpose		Total Tax Levy	Prior Year		or per Unit	Tax Amount			
County Tax - 2017		54,596,538	2.2	94,500.00	12.854959	1,214.79			
Town Tax - 2017		486,474	0.5	94,500.00	4.152014	392.37			
Arcade Fire	TOTAL	45,669	-13.8	94,500.00	.542396	51.26			
If 65 or over, and this is your primary residence, you may be									
eligible for a Sr. Citi	eligible for a Sr. Citizen exemption. You must apply by 3/1.								

Property description(s): 05 06 03

PENALTY SCHEDULE	renaity/interest	Amount	10tai Due
Due By: 01/31/2017	0.00	1,658.42	1,658.42
02/28/2017	16.58	1,658.42	1,675.00
03/31/2017	33.17	1,658.42	1,691.59

TOTAL TAXES DUE

\$1,658.42

Apply For Third Party Notification By: 12/15/2017

CHECK BOX [] AND RETURN ENTIRE BILL FOR RECEIPT

Bill No. 000888 2017 TOWN & COUNTY TAXES 044200 14.002-2-15 RECEIVER'S STUB Town of: Freedom Pay By: 01/31/2017 Bank Code 017 0.00 1.658.42 1,658,42 School: Yorkshire/pioneer 02/28/2017 16.58 1,658.42 1,675.00 Property Address: 210 Freedom Rd TOTAL TAXES DUE 03/31/2017 1,658.42 1,691.59 33.17 \$1,658.42

Morse Thomas J Morse Laurie A 210 Freedom Rd Freedom, NY 14065



* For Fiscal Year 01/01/2017 to 12/31/2017

* Warrant Date 01/01/2017

Bill No. Sequence No.

000889 907

1 of 1

Page No.

MAKE CHECKS PAYABLE TO:

Freedom Tax Collector 1188 Eagle Street POB 89

716-492-0961 ext 1

Sandusky, NY 14133

TO PAY IN PERSON

1188 Eagle St Mon 9:00AM-1PM Wed noon-3PM (Jan only) Thurs 12-3PM (Jan only) & 6-8

Fri 9:00AM-1PM Sat 9:00AM - Noon

Mosher Doris Mosher Robert PO Box 116

Yorkshire, NY 14173

SWIS S/B/L ADDRESS & LEGAL DESCRIPTION & CK DIGIT

6.003-1-20 044200 Address: 11756 Rte 98 Town of: Freedom

Yorkshire/pioneer School:

NYS Tax & Finance School District Code: 210 - 1 Family Res Roll Sect. 1

Parcel Dimensions: 110.00 X 317.00 Account No.

78,000

100.00

78,000

Bank Code

Estimated State Aid:

CNTY 21,300,484

TOWN 92,000

PROPERTY TAXPAYER'S BILL OF RIGHTS

The Total Assessed Value of this property is:

The Uniform Percentage of Value used to establish assessments in your municipality was:

The assessor estimates the Full Market Value of this property as of July 1, 2015 was: If you feel your assessment is too high, you have the right to seek a reduction in the future. For further information, please talk to your assessor or go to www.cattco.org/real_property. Please note that the period for filing complaints

on the above assessment has passed.

For more information, call your assessor at 716/492-0961

Value Tax Purpose Full Value Estimate Value Exemption Exemption Tax Purpose Full Value Estimate

PROPERTY TAX Taxing Purpose		Total Tax Levy	% Change From <u>Prior Year</u>	Taxable Assessed Value or Units	Rates per \$1000 or per Unit	Tax Amount	
County Tax - 2017	7	54,596,538	2.2	78,000.00	12.854959	1,002.69	
Town Tax - 2017		486,474	0.5	78,000.00	4.152014	323.86	
Arcade Fire	TOTAL	45,669	-13.8	78,000.00	.542396	42.31	
If 65 or over, and this is your primary residence, you may be							
eligible for a Sr. C	Citizen exemption	You must apply by 3/1.					

Property description(s): 07 06 04

Penalty/Interest	<u>Amount</u>	Total Due
0.00	1,368.86	1,368.86
13.69	1,368.86	1,382.55
27.38	1,368.86	1,396.24
	0.00 13.69	0.00 1,368.86 13.69 1,368.86

TOTAL TAXES DUE

\$1,368.86

Apply For Third Party Notification By: 12/15/2017

Freedom

Yorkshire/pioneer

11756 Rte 98

CHECK BOX [] AND RETURN ENTIRE BILL FOR RECEIPT

2017 TOWN & COUNTY TAXES RECEIVER'S STUB

Pay By: 01/31/2017 0.00 1.368.86 1,368.86 02/28/2017 13.69 1,368.86 1,382.55 03/31/2017 27.38 1,368.86 1,396.24

TOTAL TAXES DUE

Bill No.

Bank Code

044200

\$1,368.86

000889

6.003-1-20

Mosher Doris Mosher Robert PO Box 116 Yorkshire, NY 14173

Town of:

School:

Property Address:



* For Fiscal Year 01/01/2017 to 12/31/2017

* Warrant Date 01/01/2017

Bill No. Sequence No.

2.30

000890 908

Page No.

1 of 1

MAKE CHECKS PAYABLE TO:

Freedom Tax Collector 1188 Eagle Street POB 89 Sandusky, NY 14133

716-492-0961 ext 1

TO PAY IN PERSON

1188 Eagle St Mon 9:00AM-1PM Wed noon-3PM (Jan only) Thurs 12-3PM (Jan only) & 6-8

Fri 9:00AM-1PM Sat 9:00AM - Noon

Mosher Kevin L 10533 Galen Hill Rd Freedom, NY 14065

SWIS S/B/L ADDRESS & LEGAL DESCRIPTION & CK DIGIT

044200 14.003-1-14.3

Address: 10533 Galen Hill Rd

Town of: Freedom

Yorkshire/pioneer School:

NYS Tax & Finance School District Code:

85,200

100.00

85,200

210 - 1 Family Res Roll Sect. 1

Parcel Acreage:

Account No.

Estimated State Aid:

Bank Code

CNTY 21,300,484

TOWN 92,000

PROPERTY TAXPAYER'S BILL OF RIGHTS

The Total Assessed Value of this property is:

The Uniform Percentage of Value used to establish assessments in your municipality was: The assessor estimates the Full Market Value of this property as of July 1, 2015 was:

If you feel your assessment is too high, you have the right to seek a reduction in the future. For further information, please talk to your assessor or go to www.cattco.org/real_property. Please note that the period for filing complaints on the above assessment has passed.

Exemption	Value	Tax Purpose	Full Value Estimate	Exemption	Value	Tax Purpose	Full Value Estimate
Exchiption	v aruc	Tux Turpose	I dii value Estillate	Excliption	v aruc	Tax Turpose	Tull value Estillate

PROPERTY TAXES Taxing Purpose	<u>S</u>	Total Tax Levy	% Change From Prior Year	Taxable Assessed Value or Units	Rates per \$1000 or per Unit	Tax Amount		
								
County Tax - 2017		54,596,538	2.2	85,200.00	12.854959	1,095.24		
Town Tax - 2017		486,474	0.5	85,200.00	4.152014	353.75		
Famersville Fire	TOTAL	18,920	-6.8	85,200.00	.922197	78.57		
If 65 or over, and this is your primary residence, you may be								
eligible for a Sr. Citizen exemption. You must apply by 3/1.								
For more information	. call your ass	essor at 716/492-0961						

Property description(s): 27 06 03

PENALTY SCHEDULE	renaity/interest	Amount	Total Due
Due By: 01/31/2017	0.00	1,527.56	1,527.56
02/28/2017	15.28	1,527.56	1,542.84
03/31/2017	30.55	1,527.56	1,558.11

TOTAL TAXES DUE

\$1,527.56

Apply For Third Party Notification By: 12/15/2017

CHECK BOX [] AND RETURN ENTIRE BILL FOR RECEIPT

		2017 TOWN & COUNTY TAXES				Bill No.	000890
Town of:	Freedom	RECEIVER'	S STUB			044200	14.003-1-14.3
School:	Yorkshire/pioneer	Pay By: 01/31/2017	0.00	1,527.56	1,527.56	Bank Co	de
Property Address:	10533 Galen Hill Rd	02/28/2017	15.28	1,527.56	1,542.84	TOTAL	TAXES DUE
	10000 Guich Tim Ru	03/31/2017	30.55	1,527.56	1,558.11		\$1,527.56

Mosher Kevin L 10533 Galen Hill Rd Freedom, NY 14065



* For Fiscal Year 01/01/2017 to 12/31/2017

* Warrant Date 01/01/2017

Bill No. Sequence No.

000891

Page No.

909 1 of 1

MAKE CHECKS PAYABLE TO:

Freedom Tax Collector 1188 Eagle Street POB 89 Sandusky, NY 14133

716-492-0961 ext 1

TO PAY IN PERSON

1188 Eagle St Mon 9:00AM-1PM Wed noon-3PM (Jan only) Thurs 12-3PM (Jan only) & 6-8

Fri 9:00AM-1PM Sat 9:00AM - Noon

Mosher Vivian A 10527 Galen Hill Rd Freedom, NY 14065

SWIS S/B/L ADDRESS & LEGAL DESCRIPTION & CK DIGIT

14.003-1-14.1 044200

Address: 10527 Galen Hill Rd

Town of: Freedom

School: Yorkshire/pioneer

NYS Tax & Finance School District Code:

93,000

100.00

93,000

210 - 1 Family Res Roll Sect. 1

Parcel Acreage: 2.30

Account No.

Bank Code

CNTY 21,300,484 **Estimated State Aid:**

TOWN 92,000

PROPERTY TAXPAYER'S BILL OF RIGHTS

The Total Assessed Value of this property is:

The Uniform Percentage of Value used to establish assessments in your municipality was:

The assessor estimates the Full Market Value of this property as of July 1, 2015 was:

If you feel your assessment is too high, you have the right to seek a reduction in the future. For further information, please talk to your assessor or go to www.cattco.org/real_property. Please note that the period for filing complaints on the above assessment has passed.

For more information, call your assessor at 716/492-0961

Value Tax Purpose Full Value Estimate Value Exemption Exemption Tax Purpose Full Value Estimate 20,000 CO/TOWN/SCH Vetcom Cts 20,000

PROPERTY TAXE	<u>S</u>		% Change From	Taxable Assessed Value or Units	Rates per \$1000		
Taxing Purpose		Total Tax Levy	Prior Year		or per Unit	Tax Amount	
County Tax - 2017		54,596,538	2.2	73,000.00	12.854959	938.41	
Town Tax - 2017		486,474	0.5	73,000.00	4.152014	303.10	
Famersville Fire	TOTAL	18,920	-6.8	93,000.00	.922197	85.76	
If 65 or over, and this is your primary residence, you may be							
eligible for a Sr. Citiz	en exemption.	You must apply by 3/1.					

Property description(s): 27 06 03

EDULE <u>Penanty/in</u>	<u>Amoui</u>	<u>nt</u> <u>1 otai 1</u>	<u>Jue</u>
0.017	.00 1,32	7.27 1,32	7.27
017 13.	.27 1,32	7.27 1,34	0.54
26.	.55 1,32	7.27 1,35	3.82
	017 0 017 13	017 0.00 1,32 017 13.27 1,32	017 0.00 1,327.27 1,32 017 13.27 1,327.27 1,34

TOTAL TAXES DUE

\$1,327.27

Apply For Third Party Notification By: 12/15/2017

CHECK BOX [] AND RETURN ENTIRE BILL FOR RECEIPT

Bill No. 000891 2017 TOWN & COUNTY TAXES 044200 14.003-1-14.1 RECEIVER'S STUB Town of: Freedom Pay By: 01/31/2017 **Bank Code** 0.00 1.327.27 1,327,27 School: Yorkshire/pioneer 02/28/2017 13.27 1,327.27 1,340.54 Property Address: 10527 Galen Hill Rd TOTAL TAXES DUE 03/31/2017 26.55 1,327.27 1,353.82 \$1,327.27

Mosher Vivian A 10527 Galen Hill Rd Freedom, NY 14065



* For Fiscal Year 01/01/2017 to 12/31/2017

* Warrant Date 01/01/2017

Bill No. Sequence No.

000892 910

Page No.

1 of 1

MAKE CHECKS PAYABLE TO:

Freedom Tax Collector 1188 Eagle Street POB 89 Sandusky, NY 14133

716-492-0961 ext 1

TO PAY IN PERSON

Sat 9:00AM - Noon

1188 Eagle St Mon 9:00AM-1PM Wed noon-3PM (Jan only) Thurs 12-3PM (Jan only) & 6-8 Fri 9:00AM-1PM

Mummery James PO Box 254

Yorkshire, NY 14173

SWIS S/B/L ADDRESS & LEGAL DESCRIPTION & CK DIGIT

23.002-2-13.2 044200 Address: 10125 Osmum Rd

Town of: Freedom

Yorkshire/pioneer School:

NYS Tax & Finance School District Code:

30,000

100.00

30,000

210 - 1 Family Res Roll Sect. 1

1.61

Parcel Acreage: Account No.

Bank Code

Estimated State Aid:

CNTY 21,300,484

TOWN 92,000

PROPERTY TAXPAYER'S BILL OF RIGHTS

The Total Assessed Value of this property is:

The Uniform Percentage of Value used to establish assessments in your municipality was: The assessor estimates the Full Market Value of this property as of July 1, 2015 was:

If you feel your assessment is too high, you have the right to seek a reduction in the future. For further information, please talk to your assessor or go to www.cattco.org/real_property. Please note that the period for filing complaints on the above assessment has passed.

Value Tax Purpose Full Value Estimate Value Exemption Exemption Tax Purpose Full Value Estimate

PROPERTY TAXES	<u>s</u>		% Change From	Taxable Assessed Value or Units	Rates per \$1000		
Taxing Purpose		Total Tax Levy	Prior Year		or per Unit	Tax Amount	
County Tax - 2017		54,596,538	2.2	30,000.00	12.854959	385.65	
Town Tax - 2017		486,474	0.5	30,000.00	4.152014	124.56	
Famersville Fire	TOTAL	18,920	-6.8	30,000.00	.922197	27.67	
If 65 or over, and this is your primary residence, you may be							
eligible for a Sr. Citizen exemption. You must apply by 3/1.							
For more information	, call your ass	essor at 716/492-0961					

Property description(s): 17 06 03

PENALTY SCHEDULE	Penaity/Interest	<u>Amount</u>	Total Due
Due By: 01/31/2017	0.00	537.88	537.88
02/28/2017	5.38	537.88	543.26
03/31/2017	10.76	537.88	548.64

TOTAL TAXES DUE

\$537.88

Apply For Third Party Notification By: 12/15/2017

CHECK BOX [] AND RETURN ENTIRE BILL FOR RECEIPT

Bill No. 000892 2017 TOWN & COUNTY TAXES 044200 23.002-2-13.2 RECEIVER'S STUB Town of: Freedom Pay By: 01/31/2017 **Bank Code** 0.00 537.88 537.88 School: Yorkshire/pioneer 02/28/2017 5.38 537.88 543.26 Property Address: 10125 Osmum Rd TOTAL TAXES DUE 03/31/2017 10.76 537.88 548.64 \$537.88

Mummery James PO Box 254 Yorkshire, NY 14173



* For Fiscal Year 01/01/2017 to 12/31/2017

* Warrant Date 01/01/2017

Bill No. Sequence No.

000893 911

Page No.

911 1 of 1

MAKE CHECKS PAYABLE TO:

Freedom Tax Collector 1188 Eagle Street POB 89 Sandusky, NY 14133

716-492-0961 ext 1

TO PAY IN PERSON

1188 Eagle St Mon 9:00AM-1PM Wed noon-3PM (Jan only) Thurs 12-3PM (Jan only) & 6-8 Fri 9:00AM-1PM

Fri 9:00AM-1PM Sat 9:00AM - Noon

Murawski Thomas W Murawski Robin J 625 Freedom Rd Freedom, NY 14065

SWIS S/B/L ADDRESS & LEGAL DESCRIPTION & CK DIGIT

044200 14.002-3-12.1 Address: 625 Freedom Rd Freedom

School: Yorkshire/pioneer

NYS Tax & Finance School District Code:

104,600

100.00

104,600

210 - 1 Family Res Roll Sect. 1
Parcel Acreage: 1.74

Account No. 0342

Bank Code

Estimated State Aid:

CNTY 21,300,484

TOWN 92,000

PROPERTY TAXPAYER'S BILL OF RIGHTS

The Total Assessed Value of this property is:

The **Uniform Percentage of Value** used to establish assessments in your municipality was:

The assessor estimates the **Full Market Value** of this property **as of July 1, 2015 was:**

If you feel your assessment is too high, you have the right to seek a reduction in the future. For further information, please talk to your assessor or go to www.cattco.org/real_property. Please note that the period for filing complaints on the above assessment has passed.

Exemption Value Tax Purpose Full Value Estimate Exemption Value Tax Purpose Full Value Estimate

PROPERTY TAX	<u>ES</u>		% Change From	Taxable Assessed Value or Units	Rates per \$1000		
Taxing Purpose		Total Tax Levy	Prior Year		or per Unit	Tax Amount	
County Tax - 2017		54,596,538	2.2	104,600.00	12.854959	1,344.63	
Town Tax - 2017		486,474	0.5	104,600.00	4.152014	434.30	
Arcade Fire	TOTAL	45,669	-13.8	104,600.00	.542396	56.73	
If 65 or over, and this is your primary residence, you may be							
eligible for a Sr. Citizen exemption. You must apply by 3/1.							
For more information	For more information, call your assessor at 716/492-0961						

Property description(s): 21 06 03

PENALTY SCHEDULE		Penaity/Interest	<u>Amount</u>	Total Due	
Due By:	01/31/2017	0.00	1,835.66	1,835.66	
	02/28/2017	18.36	1,835.66	1,854.02	
	03/31/2017	36.71	1,835.66	1,872.37	

TOTAL TAXES DUE

\$1,835.66

Apply For Third Party Notification By: 12/15/2017

Taxes paid by _____CA CH

CHECK BOX [] AND RETURN ENTIRE BILL FOR RECEIPT

Bill No. 000893 2017 TOWN & COUNTY TAXES 044200 14.002-3-12.1 RECEIVER'S STUB Town of: Freedom Pay By: 01/31/2017 **Bank Code** 0.00 1.835.66 1.835.66 School: Yorkshire/pioneer 02/28/2017 18.36 1,835.66 1,854.02 Property Address: 625 Freedom Rd TOTAL TAXES DUE 03/31/2017 1,835.66 1,872.37 36.71 \$1,835.66

Murawski Thomas W Murawski Robin J 625 Freedom Rd Freedom, NY 14065



* For Fiscal Year 01/01/2017 to 12/31/2017

* Warrant Date 01/01/2017

Bill No. Sequence No.

000894

912

Page No. 1 of 1

MAKE CHECKS PAYABLE TO:

Freedom Tax Collector 1188 Eagle Street POB 89 Sandusky, NY 14133

716-492-0961 ext 1

TO PAY IN PERSON

1188 Eagle St Mon 9:00AM-1PM Wed noon-3PM (Jan only) Thurs 12-3PM (Jan only) & 6-8 Fri 9:00AM-1PM

Sat 9:00AM - Noon

Murphy Darrell Murphy Kelly 2228 Elton Rd Delevan, NY 14042

SWIS S/B/L ADDRESS & LEGAL DESCRIPTION & CK DIGIT

22.002-2-8.7 044200 Address: 2228 Elton Rd Town of: Freedom

Yorkshire/pioneer School:

NYS Tax & Finance School District Code:

109,700

100.00

109,700

210 - 1 Family Res Roll Sect. 1 Parcel Acreage: 1.05

Account No.

Bank Code

Estimated State Aid:

CNTY 21,300,484

TOWN 92,000

PROPERTY TAXPAYER'S BILL OF RIGHTS

The Total Assessed Value of this property is:

The Uniform Percentage of Value used to establish assessments in your municipality was: The assessor estimates the Full Market Value of this property as of July 1, 2015 was:

If you feel your assessment is too high, you have the right to seek a reduction in the future. For further information, please talk to your assessor or go to www.cattco.org/real_property. Please note that the period for filing complaints on the above assessment has passed.

For more information, call your assessor at 716/492-0961

Value Tax Purpose Full Value Estimate Value Exemption Exemption Tax Purpose Full Value Estimate

PROPERTY TAXE	<u>S</u>		% Change From	Taxable Assessed Value or Units	Rates per \$1000	
Taxing Purpose		Total Tax Levy	Prior Year	Tunusci i zisesseu Vuitue or einius	or per Unit	Tax Amount
County Tax - 2017		54,596,538	2.2	109,700.00	12.854959	1,410.19
Town Tax - 2017		486,474	0.5	109,700.00	4.152014	455.48
Delevan Fire	TOTAL	10,000	0.0	109,700.00	.422232	46.32
If 65 or over, and this is your primary residence, you may be						
eligible for a Sr. Citi	zen exemption.	You must apply by 3/1.				

Property description(s): 09/17 06 04

PENALTY SCH	EDULE <u>Penaity/Intere</u>	<u>Amount</u>	Total Due
Due By: 01/31/20	0.00	1,911.99	1,911.99
02/28/20	017 19.12	1,911.99	1,931.11
03/31/20	38.24	1,911.99	1,950.23

TOTAL TAXES DUE

\$1,911.99

Apply For Third Party Notification By: 12/15/2017

CHECK BOX [] AND RETURN ENTIRE BILL FOR RECEIPT

Bill No. 000894 2017 TOWN & COUNTY TAXES 044200 22.002-2-8.7 RECEIVER'S STUB Town of: Freedom Pay By: 01/31/2017 **Bank Code** 0.00 1.911.99 1.911.99 School: Yorkshire/pioneer 02/28/2017 19.12 1,911.99 1,931.11 Property Address: 2228 Elton Rd TOTAL TAXES DUE 03/31/2017 38.24 1,911.99 1,950.23 \$1,911.99

Murphy Darrell Murphy Kelly 2228 Elton Rd Delevan, NY 14042



* For Fiscal Year 01/01/2017 to 12/31/2017

* Warrant Date 01/01/2017

Bill No. Sequence No.

000895

Page No.

913 1 of 1

MAKE CHECKS PAYABLE TO:

Freedom Tax Collector 1188 Eagle Street POB 89 Sandusky, NY 14133

716-492-0961 ext 1

TO PAY IN PERSON

Sat 9:00AM - Noon

1188 Eagle St Mon 9:00AM-1PM Wed noon-3PM (Jan only) Thurs 12-3PM (Jan only) & 6-8 Fri 9:00AM-1PM

Murray Kevin 521 Willardshire St Orchard Park, NY 14127

SWIS S/B/L ADDRESS & LEGAL DESCRIPTION & CK DIGIT

23.002-1-5.1 044200 Address: B & S Rd Town of: Freedom Cuba-Rush Cent School:

NYS Tax & Finance School District Code:

64,000

100.00

64,000

322 - Rural vac>10 Roll Sect. 1 116.09

Parcel Acreage: Account No.

Bank Code

Estimated State Aid:

CNTY 21,300,484

TOWN 92,000

PROPERTY TAXPAYER'S BILL OF RIGHTS

The Total Assessed Value of this property is:

The Uniform Percentage of Value used to establish assessments in your municipality was: The assessor estimates the Full Market Value of this property as of July 1, 2015 was:

If you feel your assessment is too high, you have the right to seek a reduction in the future. For further information, please talk to your assessor or go to www.cattco.org/real_property. Please note that the period for filing complaints

on the above assessment has passed.

For more information, call your assessor at 716/492-0961

Value Tax Purpose Full Value Estimate Value Exemption Exemption Tax Purpose Full Value Estimate

PROPERTY TAXE Taxing Purpose	E <u>S</u>	Total Tax Levy	% Change From <u>Prior Year</u>	Taxable Assessed Value or Units	Rates per \$1000 or per Unit	Tax Amount		
County Tax - 2017		54,596,538	2.2	64,000.00	12.854959	822.72		
Town Tax - 2017		486,474	0.5	64,000.00	4.152014	265.73		
Famersville Fire	TOTAL	18,920	-6.8	64,000.00	.922197	59.02		
If 65 or over, and this is your primary residence, you may be								
eligible for a Sr. Citi	eligible for a Sr. Citizen exemption. You must apply by 3/1.							

Property description(s): 02 06 03

Penalty/Interest	<u>Amount</u>	Total Due	
0.00	1,147.47	1,147.47	
11.47	1,147.47	1,158.94	
22.95	1,147.47	1,170.42	
	0.00 11.47	0.00 1,147.47 11.47 1,147.47	

TOTAL TAXES DUE

\$1,147.47

Apply For Third Party Notification By: 12/15/2017

CHECK BOX [] AND RETURN ENTIRE BILL FOR RECEIPT

Bill No. 000895 2017 TOWN & COUNTY TAXES 044200 23.002-1-5.1 RECEIVER'S STUB Freedom Town of: Pay By: 01/31/2017 **Bank Code** 0.00 1.147.47 1.147.47 School: Cuba-Rush Cent 02/28/2017 11.47 1,147.47 1,158.94 Property Address: B & S Rd TOTAL TAXES DUE 03/31/2017 22.95 1,147.47 1,170.42 \$1,147.47

Murray Kevin 521 Willardshire St Orchard Park, NY 14127



* For Fiscal Year 01/01/2017 to 12/31/2017

* Warrant Date 01/01/2017

Bill No. Sequence No.

1.53

000896

914 1 of 1

Page No.

MAKE CHECKS PAYABLE TO:

Freedom Tax Collector 1188 Eagle Street POB 89 Sandusky, NY 14133

716-492-0961 ext 1

TO PAY IN PERSON

1188 Eagle St Mon 9:00AM-1PM Wed noon-3PM (Jan only) Thurs 12-3PM (Jan only) & 6-8 Fri 9:00AM-1PM

Sat 9:00AM - Noon

Muzzv Frank N 10587 Galen Hill Rd Freedom, NY 14065

SWIS S/B/L ADDRESS & LEGAL DESCRIPTION & CK DIGIT

14.003-1-12.2 044200

Address: 10565 Galen Hill Rd

Town of: Freedom

School: Yorkshire/pioneer

NYS Tax & Finance School District Code:

312 - Vac w/imprv Roll Sect. 1

Parcel Acreage:

Account No.

Bank Code

CNTY 21,300,484 **Estimated State Aid:**

14.000

100.00

14,000

TOWN 92,000

PROPERTY TAXPAYER'S BILL OF RIGHTS

The Total Assessed Value of this property is:

The Uniform Percentage of Value used to establish assessments in your municipality was:

The assessor estimates the Full Market Value of this property as of July 1, 2015 was:

If you feel your assessment is too high, you have the right to seek a reduction in the future. For further information, please talk to your assessor or go to www.cattco.org/real_property. Please note that the period for filing complaints on the above assessment has passed.

Value Tax Purpose Full Value Estimate Value Exemption Exemption Tax Purpose Full Value Estimate

PROPERTY TAXE	<u>S</u>		% Change From	Taxable Assessed Value or Units	Rates per \$1000	
Taxing Purpose		Total Tax Levy	Prior Year		or per Unit	Tax Amount
County Tax - 2017		54,596,538	2.2	14,000.00	12.854959	179.97
Town Tax - 2017		486,474	0.5	14,000.00	4.152014	58.13
Famersville Fire	TOTAL	18,920	-6.8	14,000.00	.922197	12.91
If 65 or over, and this is your primary residence, you may be						
eligible for a Sr. Citizen exemption. You must apply by 3/1.						
For more information	call your asso	essor at 716/492-0961				

Property description(s): 27 06 03

Penaity/Interest	Amount	<u> 1 otai Due</u>
0.00	251.01	251.01
2.51	251.01	253.52
5.02	251.01	256.03
	0.00 2.51	0.00 251.01 2.51 251.01

TOTAL TAXES DUE

\$251.01

Apply For Third Party Notification By: 12/15/2017

CHECK BOX [] AND RETURN ENTIRE BILL FOR RECEIPT

Bill No. 000896 2017 TOWN & COUNTY TAXES 044200 14.003-1-12.2 RECEIVER'S STUB Town of: Freedom Pay By: 01/31/2017 **Bank Code** 0.00 251.01 251.01 School: Yorkshire/pioneer 02/28/2017 2.51 251.01 253.52 Property Address: 10565 Galen Hill Rd TOTAL TAXES DUE 251.01 03/31/2017 5.02 256.03 \$251.01

Muzzy Frank N 10587 Galen Hill Rd Freedom, NY 14065



* For Fiscal Year 01/01/2017 to 12/31/2017

* Warrant Date 01/01/2017

Bill No. Sequence No.

1.09

000897 915

Page No.

1 of 1

MAKE CHECKS PAYABLE TO:

Freedom Tax Collector 1188 Eagle Street POB 89 Sandusky, NY 14133

716-492-0961 ext 1

TO PAY IN PERSON

Sat 9:00AM - Noon

1188 Eagle St Mon 9:00AM-1PM Wed noon-3PM (Jan only) Thurs 12-3PM (Jan only) & 6-8 Fri 9:00AM-1PM

Muzzv Frank N 10587 Galen Hill Rd Freedom, NY 14065

SWIS S/B/L ADDRESS & LEGAL DESCRIPTION & CK DIGIT

14.003-1-13 044200

Address: 10587 Galen Hill Rd

Town of: Freedom

School: Yorkshire/pioneer

NYS Tax & Finance School District Code:

72,200

210 - 1 Family Res Roll Sect. 1

Parcel Acreage:

Account No.

Bank Code

Estimated State Aid:

CNTY 21,300,484

TOWN 92,000

PROPERTY TAXPAYER'S BILL OF RIGHTS

The Total Assessed Value of this property is:

For more information, call your assessor at 716/492-0961

The Uniform Percentage of Value used to establish assessments in your municipality was:

100.00 The assessor estimates the Full Market Value of this property as of July 1, 2015 was: 72,200

If you feel your assessment is too high, you have the right to seek a reduction in the future. For further information, please talk to your assessor or go to www.cattco.org/real_property. Please note that the period for filing complaints on the above assessment has passed.

Value Tax Purpose Full Value Estimate Value Exemption Exemption Tax Purpose Full Value Estimate

PROPERTY TAXE	<u>S</u>		% Change From	Taxable Assessed Value or Units	Rates per \$1000	
Taxing Purpose		Total Tax Levy	Prior Year		or per Unit	Tax Amount
County Tax - 2017		54,596,538	2.2	72,200.00	12.854959	928.13
Town Tax - 2017		486,474	0.5	72,200.00	4.152014	299.78
Famersville Fire	TOTAL	18,920	-6.8	72,200.00	.922197	66.58
If 65 or over, and this is your primary residence, you may be						
eligible for a Sr. Citizen exemption. You must apply by 3/1.						

Property description(s): 27 06 03

Penalty/Interest	<u>Amount</u>	Total Due
0.00	1,294.49	1,294.49
12.94	1,294.49	1,307.43
25.89	1,294.49	1,320.38
	0.00 12.94	0.00 1,294.49 12.94 1,294.49

TOTAL TAXES DUE

\$1,294.49

Apply For Third Party Notification By: 12/15/2017

CHECK BOX [] AND RETURN ENTIRE BILL FOR RECEIPT

Bill No. 000897 2017 TOWN & COUNTY TAXES 044200 RECEIVER'S STUB 14.003-1-13 Town of: Freedom Pay By: 01/31/2017 **Bank Code** 0.00 1,294,49 1,294,49 School: Yorkshire/pioneer 02/28/2017 12.94 1,294.49 1,307.43 Property Address: 10587 Galen Hill Rd TOTAL TAXES DUE 1,294.49 03/31/2017 25.89 1,320.38 \$1,294.49

Muzzy Frank N 10587 Galen Hill Rd Freedom, NY 14065



* For Fiscal Year 01/01/2017 to 12/31/2017

* Warrant Date 01/01/2017

Bill No. Sequence No.

000898

Page No.

916 1 of 1

MAKE CHECKS PAYABLE TO:

Freedom Tax Collector 1188 Eagle Street POB 89 Sandusky, NY 14133

TO PAY IN PERSON

Sat 9:00AM - Noon

1188 Eagle St Mon 9:00AM-1PM Wed noon-3PM (Jan only) Thurs 12-3PM (Jan only) & 6-8 Fri 9:00AM-1PM

716-492-0961 ext 1

Mvers Scott R

Hermann-Myers Jennifer M

332 B & S Řd

Farmersville, NY 14060

SWIS S/B/L ADDRESS & LEGAL DESCRIPTION & CK DIGIT

23.002-2-7.2 044200 Address: 332 B & S Rd Town of: Freedom Cuba-Rush Cent School:

NYS Tax & Finance School District Code:

240 - Rural res Roll Sect. 1

Parcel Acreage: 15.50 Account No. 1449 **Bank Code** 017

109,300

100.00

109,300

Estimated State Aid:

CNTY 21,300,484

TOWN 92,000

PROPERTY TAXPAYER'S BILL OF RIGHTS

The Total Assessed Value of this property is:

The Uniform Percentage of Value used to establish assessments in your municipality was: The assessor estimates the Full Market Value of this property as of July 1, 2015 was:

If you feel your assessment is too high, you have the right to seek a reduction in the future. For further information, please talk to your assessor or go to www.cattco.org/real_property. Please note that the period for filing complaints on the above assessment has passed.

For more information, call your assessor at 716/492-0961

Value Tax Purpose Full Value Estimate Value Exemption Exemption Tax Purpose Full Value Estimate

PROPERTY TAXES Taxing Purpose	<u>S</u>	Total Tax Levy	% Change From <u>Prior Year</u>	Taxable Assessed Value or Units	Rates per \$1000 or per Unit	Tax Amount
County Tax - 2017		54,596,538	2.2	109,300.00	12.854959	1,405.05
Town Tax - 2017		486,474	0.5	109,300.00	4.152014	453.82
Famersville Fire	TOTAL	18,920	-6.8	109,300.00	.922197	100.80
If 65 or over, and this is your primary residence, you may be eligible for a Sr. Citizen exemption. You must apply by 3/1.						

Property description(s): 09 06 03

PENALIT SC	HEDULE <u>renan</u>	<u>y/Interest</u> A	mount	Total Due	
Due By: 01/31	/2017	0.00	1,959.67	1,959.67	
02/28	3/2017	19.60	1,959.67	1,979.27	
03/31	/2017	39.19	1,959.67	1,998.86	

TOTAL TAXES DUE

\$1,959.67

Apply For Third Party Notification By: 12/15/2017

CHECK BOX [] AND RETURN ENTIRE BILL FOR RECEIPT

Bill No. 000898 2017 TOWN & COUNTY TAXES 044200 23.002-2-7.2 RECEIVER'S STUB Freedom Town of: Pay By: 01/31/2017 Bank Code 017 0.00 1,959.67 1.959.67 School: Cuba-Rush Cent 02/28/2017 19.60 1,959.67 1,979.27 Property Address: 332 B & S Rd TOTAL TAXES DUE 39.19 1,959.67 1,998.86 03/31/2017 \$1,959.67

Myers Scott R Hermann-Myers Jennifer M 332 B & S Rd Farmersville, NY 14060



* For Fiscal Year 01/01/2017 to 12/31/2017

* Warrant Date 01/01/2017

Bill No. Sequence No.

32.02

000899 917

1 of 1

Page No.

MAKE CHECKS PAYABLE TO:

Freedom Tax Collector 1188 Eagle Street POB 89 Sandusky, NY 14133

716-492-0961 ext 1

TO PAY IN PERSON

1188 Eagle St Mon 9:00AM-1PM Wed noon-3PM (Jan only) Thurs 12-3PM (Jan only) & 6-8

Fri 9:00AM-1PM Sat 9:00AM - Noon

Mvers-Bartz Tiffanv 365 Chaffee Rd Chaffee, NY 14060

SWIS S/B/L ADDRESS & LEGAL DESCRIPTION & CK DIGIT

6.003-3-4.6 044200

Address: Sparks Rd (Off)

Town of: Freedom

School: Yorkshire/pioneer

NYS Tax & Finance School District Code:

109,700

100.00

109,700

240 - Rural res Roll Sect. 1

Parcel Acreage: Account No. 0886

Bank Code

Estimated State Aid:

CNTY 21,300,484

TOWN 92,000

PROPERTY TAXPAYER'S BILL OF RIGHTS

The Total Assessed Value of this property is:

The Uniform Percentage of Value used to establish assessments in your municipality was:

The assessor estimates the Full Market Value of this property as of July 1, 2015 was:

If you feel your assessment is too high, you have the right to seek a reduction in the future. For further information, please talk to your assessor or go to www.cattco.org/real_property. Please note that the period for filing complaints on the above assessment has passed.

Value Tax Purpose Full Value Estimate Value Exemption Exemption Tax Purpose Full Value Estimate

PROPERTY TAXI	ES		% Change From	Taxable Assessed Value or Units	Rates per \$1000	
Taxing Purpose		Total Tax Levy	<u>Prior Year</u>		<u>or per Unit</u>	Tax Amount
County Tax - 2017		54,596,538	2.2	109,700.00	12.854959	1,410.19
Town Tax - 2017		486,474	0.5	109,700.00	4.152014	455.48
School Relevy						1,630.49
Arcade Fire	TOTAL	45,669	-13.8	109,700.00	.542396	59.50
If 65 or over, and this is your primary residence, you may be						
eligible for a Sr. Citizen exemption. You must apply by 3/1.						
For more information, call your assessor at 716/492-0961						

Property description(s): 39/40 06 03

Penalty/Interest	<u>Amount</u>	Total Due	
0.00	3,555.66	3,555.66	
35.56	3,555.66	3,591.22	
71.11	3,555.66	3,626.77	
	0.00 35.56	35.56 3,555.66	

TOTAL TAXES DUE

\$3,555.66

000899

6.003-3-4.6

Apply For Third Party Notification By: 12/15/2017

Sparks Rd (Off)

CHECK BOX [] AND RETURN ENTIRE BILL FOR RECEIPT

2017 TOWN & COUNTY TAXES RECEIVER'S STUB Freedom Town of: Pay By: 01/31/2017 School: Yorkshire/pioneer

0.00 3,555.66 3,555.66 02/28/2017 35.56 3,555.66 3,591.22 03/31/2017 71.11 3,555.66 3,626.77

TOTAL TAXES DUE \$3,555.66

Bill No.

044200

Bank Code

Myers-Bartz Tiffany 365 Chaffee Rd Chaffee, NY 14060

Property Address:



* For Fiscal Year 01/01/2017 to 12/31/2017

* Warrant Date 01/01/2017

Bill No. Sequence No.

000900

918

Page No. 1 of 1

MAKE CHECKS PAYABLE TO:

Freedom Tax Collector 1188 Eagle Street POB 89 Sandusky, NY 14133

716-492-0961 ext 1

TO PAY IN PERSON

1188 Eagle St Mon 9:00AM-1PM Wed noon-3PM (Jan only) Thurs 12-3PM (Jan only) & 6-8

Fri 9:00AM-1PM Sat 9:00AM - Noon

Nabywaniec Renee A 11245 Nys Rte 98

Freedom, NY 14065-9738

SWIS S/B/L ADDRESS & LEGAL DESCRIPTION & CK DIGIT

14.001-3-26 044200 Address: 11245 Rte 98 Town of: Freedom

Yorkshire/pioneer School:

NYS Tax & Finance School District Code:

125,000

100.00

125,000

210 - 1 Family Res Roll Sect. 1 Parcel Acreage: 5.27

Account No.

Bank Code

Estimated State Aid:

CNTY 21,300,484

TOWN 92,000

PROPERTY TAXPAYER'S BILL OF RIGHTS

The Total Assessed Value of this property is:

The Uniform Percentage of Value used to establish assessments in your municipality was: The assessor estimates the Full Market Value of this property as of July 1, 2015 was:

If you feel your assessment is too high, you have the right to seek a reduction in the future. For further information, please talk to your assessor or go to www.cattco.org/real_property. Please note that the period for filing complaints on the above assessment has passed.

Value Tax Purpose Full Value Estimate Value Exemption Exemption Tax Purpose Full Value Estimate

PROPERTY TAX Taxing Purpose	ŒS	Total Tax Levy	% Change From <u>Prior Year</u>	Taxable Assessed Value or Units	Rates per \$1000 or per Unit	Tax Amount
County Tax - 2017		54,596,538	2.2	125,000.00	12.854959	1,606.87
Town Tax - 2017		486,474	0.5	125,000.00	4.152014	519.00
Arcade Fire	TOTAL	45,669	-13.8	125,000.00	.542396	67.80
If 65 or over, and the	his is your primar	ry residence, you may be				
eligible for a Sr. Ci	itizen exemption.	You must apply by 3/1.				
For more informati	on call your acce	essor at 716/492-0961				

Property description(s): 37 06 03

Penaity/Interest	Amount	<u> 1 otai Due</u>
0.00	2,193.67	2,193.67
21.94	2,193.67	2,215.61
43.87	2,193.67	2,237.54
	0.00 21.94	0.00 2,193.67 21.94 2,193.67

TOTAL TAXES DUE

\$2,193.67

Apply For Third Party Notification By: 12/15/2017

CHECK BOX [] AND RETURN ENTIRE BILL FOR RECEIPT

Bill No. 000900 2017 TOWN & COUNTY TAXES 044200 RECEIVER'S STUB 14.001-3-26 Town of: Freedom Pay By: 01/31/2017 **Bank Code** 0.00 2.193.67 2.193.67 School: Yorkshire/pioneer 02/28/2017 21.94 2,193.67 2,215.61 Property Address: 11245 Rte 98 TOTAL TAXES DUE 03/31/2017 2,193.67 2,237.54 43.87 \$2,193.67

Nabywaniec Renee A 11245 Nys Rte 98 Freedom, NY 14065-9738



* For Fiscal Year 01/01/2017 to 12/31/2017

* Warrant Date 01/01/2017

Bill No. Sequence No.

000901 919

Page No. 1 of 1

MAKE CHECKS PAYABLE TO:

Freedom Tax Collector

1188 Eagle Street POB 89 Sandusky, NY 14133

716-492-0961 ext 1

TO PAY IN PERSON

1188 Eagle St Mon 9:00AM-1PM Wed noon-3PM (Jan only) Thurs 12-3PM (Jan only) & 6-8

Fri 9:00AM-1PM Sat 9:00AM - Noon

Nadolny Norbert P

10926 Brown School House Rd

Freedom, NY 14065

SWIS S/B/L ADDRESS & LEGAL DESCRIPTION & CK DIGIT

13.004-1-4.9 044200

Address: 10926 Brown School House Rd

Town of: Freedom

School: Yorkshire/pioneer

NYS Tax & Finance School District Code:

94,200

100.00

94,200

210 - 1 Family Res Roll Sect. 1

Parcel Acreage: 4.90

Account No.

Bank Code

CNTY 21,300,484 **Estimated State Aid:**

TOWN 92,000

PROPERTY TAXPAYER'S BILL OF RIGHTS

The Total Assessed Value of this property is:

The Uniform Percentage of Value used to establish assessments in your municipality was: The assessor estimates the Full Market Value of this property as of July 1, 2015 was:

If you feel your assessment is too high, you have the right to seek a reduction in the future. For further information, please talk to your assessor or go to www.cattco.org/real_property. Please note that the period for filing complaints

on the above assessment has passed.

For more information, call your assessor at 716/492-0961

Value Tax Purpose Full Value Estimate Value Exemption Exemption Tax Purpose Full Value Estimate

PROPERTY TAX	<u>ES</u>		% Change From	Taxable Assessed Value or Units	Rates per \$1000	
Taxing Purpose		Total Tax Levy	Prior Year		or per Unit	Tax Amount
County Tax - 2017		54,596,538	2.2	94,200.00	12.854959	1,210.94
Town Tax - 2017		486,474	0.5	94,200.00	4.152014	391.12
Arcade Fire	TOTAL	45,669	-13.8	94,200.00	.542396	51.09
If 65 or over, and this is your primary residence, you may be						
eligible for a Sr. Citizen exemption. You must apply by 3/1.						

Ff 280.00 Property description(s): 12 06 04

PENALTY SCHEDULE	Penalty/Interest	Amount	Total Due	
Due By: 01/31/2017	0.00	1,653.15	1,653.15	
02/28/2017	16.53	1,653.15	1,669.68	
03/31/2017	33.06	1,653.15	1,686.21	

TOTAL TAXES DUE

\$1,653.15

Apply For Third Party Notification By: 12/15/2017

10926 Brown School House Rd

CHECK BOX [] AND RETURN ENTIRE BILL FOR RECEIPT

2017 TOWN & COUNTY TAXES RECEIVER'S STUB

0.00

16.53

33.06

Pay By: 01/31/2017

02/28/2017

03/31/2017

1.653.15 1.653.15 1,653.15 1,669.68

1,686.21

Bill No. 000901 044200 13.004-1-4.9

Bank Code

TOTAL TAXES DUE

\$1,653.15

Nadolny Norbert P 10926 Brown School House Rd Freedom, NY 14065

Freedom

Yorkshire/pioneer

Town of:

School:

Property Address:



1,653.15

* For Fiscal Year 01/01/2017 to 12/31/2017

* Warrant Date 01/01/2017

Bill No. Sequence No. Page No.

000902

1 of 1

920

MAKE CHECKS PAYABLE TO:

Freedom Tax Collector 1188 Eagle Street POB 89 Sandusky, NY 14133

TO PAY IN PERSON 1188 Eagle St Mon 9:00AM-1PM Wed noon-3PM (Jan only) Thurs 12-3PM (Jan only) & 6-8

Town of: School:

044200

Address:

Freedom Yorkshire/pioneer

716-492-0961 ext 1

Fri 9:00AM-1PM Sat 9:00AM - Noon

NYS Tax & Finance School District Code: Roll Sect. 1

SWIS S/B/L ADDRESS & LEGAL DESCRIPTION & CK DIGIT

314 - Rural vac<10

6.22

Parcel Acreage:

14.001-3-4

Rte 98

Account No. **Bank Code**

TOWN 92,000

CNTY 21,300,484

Nagel John

705 Jewett-Holmwood Rd East Aurora, NY 14052

PROPERTY TAXPAYER'S BILL OF RIGHTS

The Total Assessed Value of this property is:

Estimated State Aid: 10,100

100.00

The Uniform Percentage of Value used to establish assessments in your municipality was: The assessor estimates the Full Market Value of this property as of July 1, 2015 was: 10,100

If you feel your assessment is too high, you have the right to seek a reduction in the future. For further information, please talk to your assessor or go to www.cattco.org/real_property. Please note that the period for filing complaints on the above assessment has passed.

Value Tax Purpose Full Value Estimate Value Exemption Exemption Tax Purpose Full Value Estimate

PROPERTY TAX	<u>ES</u>		% Change From	Taxable Assessed Value or Units	Rates per \$1000	
Taxing Purpose		Total Tax Levy	Prior Year		or per Unit	Tax Amount
County Tax - 2017		54,596,538	2.2	10,100.00	12.854959	129.84
Town Tax - 2017		486,474	0.5	10,100.00	4.152014	41.94
Arcade Fire	TOTAL	45,669	-13.8	10,100.00	.542396	5.48
If 65 or over, and this is your primary residence, you may be						
eligible for a Sr. Citizen exemption. You must apply by 3/1.						
For more information, call your assessor at 716/492-0961						

Property description(s): 37 06 03

Penaity/Interest	<u>Amount</u>	<u> 1 otai Due</u>
0.00	177.26	177.26
1.77	177.26	179.03
3.55	177.26	180.81
	0.00 1.77	0.00 177.26 1.77 177.26

TOTAL TAXES DUE

\$177.26

Apply For Third Party Notification By: 12/15/2017

CHECK BOX [] AND RETURN ENTIRE BILL FOR RECEIPT

Bill No. 000902 2017 TOWN & COUNTY TAXES 044200 RECEIVER'S STUB 14.001-3-4 Town of: Freedom Pay By: 01/31/2017 **Bank Code** 0.00 177.26 177.26 School: Yorkshire/pioneer 02/28/2017 1.77 177.26 179.03 Property Address: TOTAL TAXES DUE Rte 98 03/31/2017 177.26 180.81 3.55 \$177.26

Nagel John 705 Jewett-Holmwood Rd East Aurora, NY 14052



* For Fiscal Year 01/01/2017 to 12/31/2017

* Warrant Date 01/01/2017

Bill No. Sequence No.

000903 921 1 of 1

Page No.

MAKE CHECKS PAYABLE TO:

Freedom Tax Collector 1188 Eagle Street POB 89 Sandusky, NY 14133

716-492-0961 ext 1

TO PAY IN PERSON

1188 Eagle St Mon 9:00AM-1PM Wed noon-3PM (Jan only) Thurs 12-3PM (Jan only) & 6-8

Fri 9:00AM-1PM Sat 9:00AM - Noon

Nagle Frederick W 1622 Cheney Rd Freedom, NY 14065

SWIS S/B/L ADDRESS & LEGAL DESCRIPTION & CK DIGIT

14.001-1-6.2 044200 Address: 1622 Cheney Rd Town of: Freedom

School: Yorkshire/pioneer

NYS Tax & Finance School District Code:

137,600

210 - 1 Family Res Roll Sect. 1 6.95

Parcel Acreage: Account No.

Bank Code

Estimated State Aid:

CNTY 21,300,484

TOWN 92,000

PROPERTY TAXPAYER'S BILL OF RIGHTS

The Total Assessed Value of this property is:

The Uniform Percentage of Value used to establish assessments in your municipality was: 100.00 The assessor estimates the Full Market Value of this property as of July 1, 2015 was: 137,600

If you feel your assessment is too high, you have the right to seek a reduction in the future. For further information, please talk to your assessor or go to www.cattco.org/real_property. Please note that the period for filing complaints on the above assessment has passed.

For more information, call your assessor at 716/492-0961

Value Tax Purpose Full Value Estimate Value Exemption Exemption Tax Purpose Full Value Estimate

PROPERTY TAX Taxing Purpose	ŒS	Total Tax Levy	% Change From <u>Prior Year</u>	Taxable Assessed Value or Units	Rates per \$1000 or per Unit	Tax Amount
County Tax - 2017		54,596,538	2.2	137,600.00	12.854959	1,768.84
Town Tax - 2017		486,474	0.5	137,600.00	4.152014	571.32
Arcade Fire	TOTAL	45,669	-13.8	137,600.00	.542396	74.63
If 65 or over, and this is your primary residence, you may be eligible for a Sr. Citizen exemption. You must apply by 3/1.						

Property description(s): 06 06 04

Penaity/Interest	<u>Amount</u>	<u> 1 otal Due</u>	n
0.00	2,414.79	2,414.79	_
24.15	2,414.79	2,438.94	
48.30	2,414.79	2,463.09	
	0.00 24.15	0.00 2,414.79 24.15 2,414.79	0.00 2,414.79 2,414.79 24.15 2,414.79 2,438.94

TOTAL TAXES DUE

\$2,414.79

Apply For Third Party Notification By: 12/15/2017

CHECK BOX [] AND RETURN ENTIRE BILL FOR RECEIPT

Bill No. 000903 2017 TOWN & COUNTY TAXES 044200 14.001-1-6.2 RECEIVER'S STUB Town of: Freedom Pay By: 01/31/2017 **Bank Code** 0.00 2,414.79 2,414,79 School: Yorkshire/pioneer 02/28/2017 24.15 2,414.79 2,438.94 Property Address: TOTAL TAXES DUE 1622 Cheney Rd 03/31/2017 48.30 2,414.79 2,463.09 \$2,414.79

Nagle Frederick W 1622 Cheney Rd Freedom, NY 14065



* For Fiscal Year 01/01/2017 to 12/31/2017

* Warrant Date 01/01/2017

Bill No. Sequence No.

000904 922 1 of 1

Roll Sect. 1

Page No.

SWIS S/B/L ADDRESS & LEGAL DESCRIPTION & CK DIGIT

044200

Address:

Town of:

School:

5.004-1-15.12

Freedom

1770 Clear Meadow Dr

Yorkshire/pioneer

NYS Tax & Finance School District Code:

MAKE CHECKS PAYABLE TO:

Freedom Tax Collector 1188 Eagle Street POB 89 Sandusky, NY 14133

716-492-0961 ext 1

TO PAY IN PERSON 1188 Eagle St Mon 9:00AM-1PM Wed noon-3PM (Jan only) Thurs 12-3PM (Jan only) & 6-8

Fri 9:00AM-1PM

Nary, Jr. Richard J. Midura Megan R. 1770 Clear Meadows Dr.

Freedom, NY 14065

Sat 9:00AM - Noon

210 - 1 Family Res

Parcel Acreage:

Account No.

Bank Code

CNTY 21,300,484 TOWN 92,000

5.01

Estimated State Aid:

112,000 The Uniform Percentage of Value used to establish assessments in your municipality was: 100.00

The assessor estimates the Full Market Value of this property as of July 1, 2015 was: 112,000 If you feel your assessment is too high, you have the right to seek a reduction in the future. For further information, please talk to your assessor or go to www.cattco.org/real_property. Please note that the period for filing complaints

on the above assessment has passed.

For more information, call your assessor at 716/492-0961

PROPERTY TAXPAYER'S BILL OF RIGHTS

The Total Assessed Value of this property is:

Value Tax Purpose Full Value Estimate Value Exemption Exemption Tax Purpose Full Value Estimate

PROPERTY TAX Taxing Purpose	KES	Total Tax Levy	% Change From <u>Prior Year</u>	Taxable Assessed Value or Units	Rates per \$1000 or per Unit	Tax Amount	
County Tax - 2017		54,596,538	2.2	112,000.00	12.854959	1,439.76	
Town Tax - 2017		486,474	0.5	112,000.00	4.152014	465.03	
Arcade Fire	TOTAL	45,669	-13.8	112,000.00	.542396	60.75	
If 65 or over, and this is your primary residence, you may be							
eligible for a Sr. Citizen exemption. You must apply by 3/1.							

Property description(s): 15 06 04

PENALTY SCHEDULE	Penaity/Interest	Amount	<u> 1 otal Due</u>
Due By: 01/31/2017	0.00	1,965.54	1,965.54
02/28/2017	19.66	1,965.54	1,985.20
03/31/2017	39.31	1,965.54	2,004.85

TOTAL TAXES DUE

\$1,965.54

Apply For Third Party Notification By: 12/15/2017

CHECK BOX [] AND RETURN ENTIRE BILL FOR RECEIPT

Bill No. 000904 2017 TOWN & COUNTY TAXES 044200 5.004-1-15.12 RECEIVER'S STUB Town of: Freedom Pay By: 01/31/2017 **Bank Code** 0.00 1.965.54 1.965.54 School: Yorkshire/pioneer 02/28/2017 19.66 1,965.54 1,985.20 Property Address: 1770 Clear Meadow Dr TOTAL TAXES DUE 03/31/2017 39.31 1,965.54 2,004.85 \$1,965.54

Nary, Jr. Richard J. Midura Megan R. 1770 Clear Meadows Dr. Freedom, NY 14065



* For Fiscal Year 01/01/2017 to 12/31/2017

* Warrant Date 01/01/2017

Bill No. Sequence No.

000905 923 1 of 1

Page No.

MAKE CHECKS PAYABLE TO:

Freedom Tax Collector 1188 Eagle Street POB 89 Sandusky, NY 14133

716-492-0961 ext 1

TO PAY IN PERSON

1188 Eagle St Mon 9:00AM-1PM Wed noon-3PM (Jan only) Thurs 12-3PM (Jan only) & 6-8 Fri 9:00AM 1PM

Fri 9:00AM-1PM Sat 9:00AM - Noon

Neamon Allen L Neamon Brandy S 243 Freedom Rd Freedom, NY 14065

SWIS S/B/L ADDRESS & LEGAL DESCRIPTION & CK DIGIT

044200 14.002-2-13.5 Address: 243 Freedom Rd Freedom

School: Yorkshire/pioneer

NYS Tax & Finance School District Code: 210 - 1 Family Res Roll Sect. 1

115.500

100.00

115,500

Parcel Dimensions: 150.00 X 144.00

Account No. 0942 **Bank Code** 017

Estimated State Aid:

CNTY 21,300,484

TOWN 92,000

PROPERTY TAXPAYER'S BILL OF RIGHTS
The Total Assessed Value of this property is:

The Uniform Percentage of Value used to establish assessments in your municipality was:
The assessor estimates the Full Market Value of this property as of July 1, 2015 was:

If you feel your assessment is too high, you have the right to seek a reduction in the future. For further information, please talk to your assessor or go to www.cattco.org/real_property. Please note that the period for filing complaints

on the above assessment has passed.

For more information, call your assessor at 716/492-0961

<u>Exemption</u> <u>Value Tax Purpose</u> <u>Full Value Estimate</u> <u>Exemption</u> <u>Value Tax Purpose</u> <u>Full Value Estimate</u>

PROPERTY TAX Taxing Purpose	<u>ES</u>	Total Tax Levy	% Change From <u>Prior Year</u>	Taxable Assessed Value or Units	Rates per \$1000 or per Unit	Tax Amount
County Tax - 2017		54,596,538	2.2	115,500.00	12.854959	1,484.75
Town Tax - 2017		486,474	0.5	115,500.00	4.152014	479.56
Arcade Fire	TOTAL	45,669	-13.8	115,500.00	.542396	62.65
If 65 or over, and this is your primary residence, you may be						
eligible for a Sr. Citizen exemption. You must apply by 3/1.						

Property description(s): 05 06 03

Penalty/Interest	<u>Amount</u>	Total Due
0.00	2,026.96	2,026.96
20.27	2,026.96	2,047.23
40.54	2,026.96	2,067.50
	20.27	0.00 2,026.96 20.27 2,026.96

TOTAL TAXES DUE

\$2,026.96

Apply For Third Party Notification By: 12/15/2017

Taxes paid by _____CA CF

CHECK BOX [] AND RETURN ENTIRE BILL FOR RECEIPT

Bill No. 000905 2017 TOWN & COUNTY TAXES 044200 14.002-2-13.5 RECEIVER'S STUB Town of: Freedom Pay By: 01/31/2017 Bank Code 017 0.00 2,026,96 2,026,96 School: Yorkshire/pioneer 02/28/2017 20.27 2,026.96 2,047.23 Property Address: 243 Freedom Rd TOTAL TAXES DUE 03/31/2017 40.54 2,026.96 2,067.50 \$2,026.96

Neamon Allen L Neamon Brandy S 243 Freedom Rd Freedom, NY 14065



* For Fiscal Year 01/01/2017 to 12/31/2017

* Warrant Date 01/01/2017

Bill No. Sequence No.

000906 1 of 1

Page No.

924

MAKE CHECKS PAYABLE TO:

Freedom Tax Collector 1188 Eagle Street POB 89 Sandusky, NY 14133

716-492-0961 ext 1

TO PAY IN PERSON

Sat 9:00AM - Noon

1188 Eagle St Mon 9:00AM-1PM Wed noon-3PM (Jan only) Thurs 12-3PM (Jan only) & 6-8 Fri 9:00AM-1PM

Neamon Beverley A 11803 Rte 98 Freedom, NY 14065 SWIS S/B/L ADDRESS & LEGAL DESCRIPTION & CK DIGIT

6.003-1-29.2 044200 Address: 11803 Rte 98 Town of: Freedom

Yorkshire/pioneer School:

NYS Tax & Finance School District Code: 270 - Mfg housing Roll Sect. 1

35,900

100.00

35,900

Parcel Dimensions: 120.00 X 167.00

Account No.

Bank Code

Estimated State Aid:

CNTY 21,300,484

TOWN 92,000

PROPERTY TAXPAYER'S BILL OF RIGHTS

The Total Assessed Value of this property is:

For more information, call your assessor at 716/492-0961

The Uniform Percentage of Value used to establish assessments in your municipality was: The assessor estimates the Full Market Value of this property as of July 1, 2015 was:

If you feel your assessment is too high, you have the right to seek a reduction in the future. For further information, please talk to your assessor or go to www.cattco.org/real_property. Please note that the period for filing complaints on the above assessment has passed.

Value Tax Purpose Full Value Estimate Value Tax Purpose Exemption Exemption Full Value Estimate Aged C/t 16,155 COUNTY 16,155 Aged C/t 16.155 TOWN 16,155

PROPERTY TAX	<u>ŒS</u>		% Change From	Taxable Assessed Value or Units	Rates per \$1000	
Taxing Purpose		Total Tax Levy	Prior Year		or per Unit	Tax Amount
County Tax - 2017	,	54,596,538	2.2	19,745.00	12.854959	253.82
Town Tax - 2017		486,474	0.5	19,745.00	4.152014	81.98
Arcade Fire	TOTAL	45,669	-13.8	35,900.00	.542396	19.47
If 65 or over, and t	his is your prima	ry residence, you may be				
eligible for a Sr. C	itizen exemption	You must apply by 3/1.				

Property description(s): 07 06 04

PENALTY SCHEDULE	Penalty/Interest	<u>Amount</u>	Total Due
Due By: 01/31/2017	0.00	355.27	355.27
02/28/2017	3.55	355.27	358.82
03/31/2017	7.11	355.27	362.38

TOTAL TAXES DUE

\$355.27

Apply For Third Party Notification By: 12/15/2017

CHECK BOX [] AND RETURN ENTIRE BILL FOR RECEIPT

Bill No. 000906 2017 TOWN & COUNTY TAXES 044200 6.003-1-29.2 RECEIVER'S STUB Freedom Town of: Pay By: 01/31/2017 **Bank Code** 0.00 355.27 355.27 School: Yorkshire/pioneer 02/28/2017 3.55 355.27 358.82 Property Address: 11803 Rte 98 TOTAL TAXES DUE 03/31/2017 7.11 355.27 362.38 \$355.27

Neamon Beverley A 11803 Rte 98 Freedom, NY 14065



* For Fiscal Year 01/01/2017 to 12/31/2017

* Warrant Date 01/01/2017

Bill No. Sequence No.

000907 925

Page No.

1 of 1

SWIS S/B/L ADDRESS & LEGAL DESCRIPTION & CK DIGIT MAKE CHECKS PAYABLE TO: TO PAY IN PERSON

Freedom Tax Collector 1188 Eagle Street POB 89

Sandusky, NY 14133 Fri 9:00AM-1PM 716-492-0961 ext 1 Sat 9:00AM - Noon

> Neamon Beverley D 11803 Rte 98 Freedom, NY 14065

1188 Eagle St Mon 9:00AM-1PM Wed noon-3PM (Jan only) Thurs 12-3PM (Jan only) & 6-8

Rte 98 Town of: Freedom School:

6.003-1-29.1

Yorkshire/pioneer

NYS Tax & Finance School District Code:

314 - Rural vac<10 Roll Sect. 1 **Parcel Dimensions:** 120.00 X 167.00

Account No.

Bank Code

044200

Address:

Estimated State Aid:

CNTY 21,300,484

TOWN 92,000

PROPERTY TAXPAYER'S BILL OF RIGHTS

The Total Assessed Value of this property is: 5,600 The Uniform Percentage of Value used to establish assessments in your municipality was: 100.00 The assessor estimates the Full Market Value of this property as of July 1, 2015 was: 5,600

If you feel your assessment is too high, you have the right to seek a reduction in the future. For further information, please talk to your assessor or go to www.cattco.org/real_property. Please note that the period for filing complaints on the above assessment has passed.

Value Tax Purpose Full Value Estimate Value Exemption Exemption Tax Purpose Full Value Estimate

PROPERTY TAXES		% Change From	Taxable Assessed Value or Units	Rates per \$1000	
Taxing Purpose	Total Tax Levy	Prior Year		or per Unit	Tax Amount
County Tax - 2017	54,596,538	2.2	5,600.00	12.854959	71.99
Town Tax - 2017	486,474	0.5	5,600.00	4.152014	23.25
Arcade Fire TOTAL	45,669	-13.8	5,600.00	.542396	3.04
If 65 or over, and this is your primary residence, you may be					
eligible for a Sr. Citizen exempt	ion. You must apply by 3/1.				
For more information, call your	assessor at 716/492-0961				

Property description(s): 07 06 04

Penalty/Interest	<u>Amount</u>	Total Due
0.00	98.28	98.28
0.98	98.28	99.26
1.97	98.28	100.25
	0.00 0.98	0.00 98.28 0.98 98.28

TOTAL TAXES DUE

\$98.28

Apply For Third Party Notification By: 12/15/2017

CHECK BOX [] AND RETURN ENTIRE BILL FOR RECEIPT

Bill No. 000907 2017 TOWN & COUNTY TAXES 044200 6.003-1-29.1 RECEIVER'S STUB Town of: Freedom Pay By: 01/31/2017 **Bank Code** 0.00 98.28 98.28 School: Yorkshire/pioneer 02/28/2017 0.98 98.28 99.26 Property Address: TOTAL TAXES DUE Rte 98 03/31/2017 1.97 98.28 100.25 \$98.28

Neamon Beverley D 11803 Rte 98 Freedom, NY 14065



* For Fiscal Year 01/01/2017 to 12/31/2017

* Warrant Date 01/01/2017

Bill No. Sequence No.

000908

Page No.

926 1 of 1

MAKE CHECKS PAYABLE TO:

Freedom Tax Collector 1188 Eagle Street POB 89 Sandusky, NY 14133

716-492-0961 ext 1

TO PAY IN PERSON

1188 Eagle St Mon 9:00AM-1PM Wed noon-3PM (Jan only) Thurs 12-3PM (Jan only) & 6-8 Fri 9:00AM-1PM

Sat 9:00AM - Noon

Neamon Cari L. 11432 Route 98 Freedom, NY 14065

SWIS S/B/L ADDRESS & LEGAL DESCRIPTION & CK DIGIT

14.005-2-21 044200 Address: 11432 Rte 98 Town of: Freedom

Yorkshire/pioneer School:

NYS Tax & Finance School District Code: 210 - 1 Family Res Roll Sect. 1

90,800

100.00

90,800

Parcel Dimensions: 85.30 X 176.00

Account No. 0270 **Bank Code** 017

Estimated State Aid:

CNTY 21,300,484

TOWN 92,000

PROPERTY TAXPAYER'S BILL OF RIGHTS

The Total Assessed Value of this property is:

The Uniform Percentage of Value used to establish assessments in your municipality was: The assessor estimates the Full Market Value of this property as of July 1, 2015 was:

If you feel your assessment is too high, you have the right to seek a reduction in the future. For further information, please talk to your assessor or go to www.cattco.org/real_property. Please note that the period for filing complaints on the above assessment has passed.

For more information, call your assessor at 716/492-0961

Value Tax Purpose Full Value Estimate Value Exemption Exemption Tax Purpose Full Value Estimate

PROPERTY TAX	<u>ES</u>		% Change From	Taxable Assessed Value or Units	Rates per \$1000	
Taxing Purpose		Total Tax Levy	Prior Year		or per Unit	Tax Amount
County Tax - 2017		54,596,538	2.2	90,800.00	12.854959	1,167.23
Town Tax - 2017		486,474	0.5	90,800.00	4.152014	377.00
Arcade Fire	TOTAL	45,669	-13.8	90,800.00	.542396	49.25
Light	TOTAL	2,500	0.0	90,800.00	.249813	22.68
If 65 or over, and this is your primary residence, you may be						
eligible for a Sr. Citizen exemption. You must apply by 3/1.						

Property description(s): 38 06 03

renaity/interest	Amount	<u> 10tai Due</u>
0.00	1,616.16	1,616.16
16.16	1,616.16	1,632.32
32.32	1,616.16	1,648.48
	0.00 16.16	0.00 1,616.16 16.16 1,616.16

TOTAL TAXES DUE

\$1,616.16

Apply For Third Party Notification By: 12/15/2017

CHECK BOX [] AND RETURN ENTIRE BILL FOR RECEIPT

Bill No. 000908 2017 TOWN & COUNTY TAXES 044200 14.005-2-21 RECEIVER'S STUB Town of: Freedom Pay By: 01/31/2017 Bank Code 017 0.00 1.616.16 1,616.16 School: Yorkshire/pioneer 02/28/2017 16.16 1,616.16 1,632.32 Property Address: 11432 Rte 98 TOTAL TAXES DUE 03/31/2017 32.32 1,616.16 1,648.48 \$1,616.16

Neamon Cari L. 11432 Route 98 Freedom, NY 14065



* For Fiscal Year 01/01/2017 to 12/31/2017

* Warrant Date 01/01/2017

Bill No. Sequence No.

000909 927

Page No. 1 of 1

MAKE CHECKS PAYABLE TO:

Freedom Tax Collector 1188 Eagle Street POB 89 Sandusky, NY 14133

716-492-0961 ext 1

TO PAY IN PERSON

1188 Eagle St Mon 9:00AM-1PM Wed noon-3PM (Jan only) Thurs 12-3PM (Jan only) & 6-8

Fri 9:00AM-1PM Sat 9:00AM - Noon

Nelligan Donald G. Fisher-Nelligan Alisha E. 1621 Green Road

Freedom, NY 14065

SWIS S/B/L ADDRESS & LEGAL DESCRIPTION & CK DIGIT

044200 14.001-1-4 Address: 1621 Green Rd Town of: Freedom

Yorkshire/pioneer School:

NYS Tax & Finance School District Code: 210 - 1 Family Res Roll Sect. 1

Parcel Acreage: 4.97 Account No.

101.900

100.00

101.900

Bank Code

Estimated State Aid:

CNTY 21,300,484

TOWN 92,000

PROPERTY TAXPAYER'S BILL OF RIGHTS

The Total Assessed Value of this property is:

The Uniform Percentage of Value used to establish assessments in your municipality was: The assessor estimates the Full Market Value of this property as of July 1, 2015 was:

If you feel your assessment is too high, you have the right to seek a reduction in the future. For further information, please talk to your assessor or go to www.cattco.org/real_property. Please note that the period for filing complaints on the above assessment has passed.

For more information, call your assessor at 716/492-0961

Value Tax Purpose Full Value Estimate Value Exemption Exemption Tax Purpose Full Value Estimate

PROPERTY TAXES <u>Taxing Purpose</u>		Total Tax Levy	% Change From <u>Prior Year</u>	Taxable Assessed Value or Units	Rates per \$1000 or per Unit	Tax Amount
County Tax - 2017		54,596,538	2.2	101,900.00	12.854959	1,309.92
Town Tax - 2017		486,474	0.5	101,900.00	4.152014	423.09
Arcade Fire	TOTAL	45,669	-13.8	101,900.00	.542396	55.27
If 65 or over, and this is your primary residence, you may be						
eligible for a Sr. Citizen exemption. You must apply by 3/1.						

Property description(s): 06 06 04

Penalty/Interest	<u>Amount</u>	Total Due
0.00	1,788.28	1,788.28
17.88	1,788.28	1,806.16
35.77	1,788.28	1,824.05
	0.00 17.88	0.00 1,788.28 17.88 1,788.28

TOTAL TAXES DUE

\$1,788.28

Apply For Third Party Notification By: 12/15/2017

CHECK BOX [] AND RETURN ENTIRE BILL FOR RECEIPT

Bill No. 000909 2017 TOWN & COUNTY TAXES 044200 RECEIVER'S STUB 14.001-1-4 Town of: Freedom Pay By: 01/31/2017 **Bank Code** 0.00 1.788.28 1.788.28 School: Yorkshire/pioneer 02/28/2017 17.88 1,788.28 1,806.16 Property Address: 1621 Green Rd TOTAL TAXES DUE 03/31/2017 35.77 1,788.28 1,824.05 \$1,788.28

Nelligan Donald G. Fisher-Nelligan Alisha E. 1621 Green Road Freedom, NY 14065



* For Fiscal Year 01/01/2017 to 12/31/2017

* Warrant Date 01/01/2017

Bill No. Sequence No.

000910 928

Page No. 1 of 1

MAKE CHECKS PAYABLE TO:

Freedom Tax Collector 1188 Eagle Street POB 89 Sandusky, NY 14133

716-492-0961 ext 1

TO PAY IN PERSON

1188 Eagle St Mon 9:00AM-1PM Wed noon-3PM (Jan only) Thurs 12-3PM (Jan only) & 6-8

Fri 9:00AM-1PM Sat 9:00AM - Noon

Nelson James M Jr 11322 Rte 98 Freedom, NY 14065 SWIS S/B/L ADDRESS & LEGAL DESCRIPTION & CK DIGIT

14.001-3-2.2 044200 Address: 11322 Rte 98 Town of: Freedom

Yorkshire/pioneer School:

NYS Tax & Finance School District Code:

58,000

100.00

58,000

210 - 1 Family Res Roll Sect. 1 1.40

Parcel Acreage: Account No.

Bank Code

Estimated State Aid:

CNTY 21,300,484

TOWN 92,000

PROPERTY TAXPAYER'S BILL OF RIGHTS

The Total Assessed Value of this property is:

The Uniform Percentage of Value used to establish assessments in your municipality was:

The assessor estimates the Full Market Value of this property as of July 1, 2015 was: If you feel your assessment is too high, you have the right to seek a reduction in the future. For further information, please talk to your assessor or go to www.cattco.org/real_property. Please note that the period for filing complaints

on the above assessment has passed.

For more information, call your assessor at 716/492-0961

Value Tax Purpose Full Value Estimate Value Exemption Exemption Tax Purpose Full Value Estimate

PROPERTY TAX	KES		% Change From	Taxable Assessed Value or Units	Rates per \$1000	
Taxing Purpose		Total Tax Levy	Prior Year		or per Unit	Tax Amount
County Tax - 2017	7	54,596,538	2.2	58,000.00	12.854959	745.59
Town Tax - 2017		486,474	0.5	58,000.00	4.152014	240.82
Arcade Fire	TOTAL	45,669	-13.8	58,000.00	.542396	31.46
Light	TOTAL	2,500	0.0	58,000.00	.249813	14.49
If 65 or over, and t	his is your prima	ry residence, you may be				
eligible for a Sr. Citizen exemption. You must apply by 3/1.						

Property description(s): 37 06 03

Penalty/Interest	<u>Amount</u>	<u> 1 otal Due</u>
0.00	1,032.36	1,032.36
10.32	1,032.36	1,042.68
20.65	1,032.36	1,053.01
	0.00 10.32	0.00 1,032.36 10.32 1,032.36

TOTAL TAXES DUE

\$1,032.36

Apply For Third Party Notification By: 12/15/2017

CHECK BOX [] AND RETURN ENTIRE BILL FOR RECEIPT

Bill No. 000910 2017 TOWN & COUNTY TAXES 044200 14.001-3-2.2 RECEIVER'S STUB Town of: Freedom Pay By: 01/31/2017 **Bank Code** 0.00 1.032.36 1.032.36 School: Yorkshire/pioneer 02/28/2017 10.32 1,032.36 1,042.68 Property Address: 11322 Rte 98 TOTAL TAXES DUE 03/31/2017 20.65 1,032.36 1,053.01 \$1,032.36

Nelson James M Jr 11322 Rte 98 Freedom, NY 14065



* For Fiscal Year 01/01/2017 to 12/31/2017

* Warrant Date 01/01/2017

Bill No. Sequence No.

000911 929

Page No. 1 of 1

MAKE CHECKS PAYABLE TO:

Freedom Tax Collector 1188 Eagle Street POB 89 Sandusky, NY 14133

716-492-0961 ext 1

TO PAY IN PERSON

Sat 9:00AM - Noon

1188 Eagle St Mon 9:00AM-1PM Wed noon-3PM (Jan only) Thurs 12-3PM (Jan only) & 6-8 Fri 9:00AM-1PM

Nelson Michael C PO Box 69 Freedom, NY 14065

SWIS S/B/L ADDRESS & LEGAL DESCRIPTION & CK DIGIT

044200 14.019-1-10

Address: 10616 Crystal Lake Rd

Town of: Freedom

School: Yorkshire/pioneer

NYS Tax & Finance School District Code:

55,600

100.00

210 - 1 Family Res Roll Sect. 1 **Parcel Dimensions:**

Account No.

63.00 X 82.00

Bank Code

Estimated State Aid:

CNTY 21,300,484

TOWN 92,000

PROPERTY TAXPAYER'S BILL OF RIGHTS

The Total Assessed Value of this property is:

The Uniform Percentage of Value used to establish assessments in your municipality was:

The assessor estimates the Full Market Value of this property as of July 1, 2015 was:

55,600 If you feel your assessment is too high, you have the right to seek a reduction in the future. For further information,

please talk to your assessor or go to www.cattco.org/real_property. Please note that the period for filing complaints on the above assessment has passed.

Exemption	<u>Value</u> <u>Tax Purpose</u>	Full Value Estimate	Exemption	Value	Tax Purpose	Full Value Estimate
Vetcom Cts	13.900 CO/TOWN/SCH	13.900				

PROPERTY TAXES	<u>S</u>		% Change From	Taxable Assessed Value or Units	Rates per \$1000	
Taxing Purpose		Total Tax Levy	Prior Year		or per Unit	Tax Amount
County Tax - 2017		54,596,538	2.2	41,700.00	12.854959	536.05
Town Tax - 2017		486,474	0.5	41,700.00	4.152014	173.14
Famersville Fire	TOTAL	18,920	-6.8	55,600.00	.922197	51.27
If 65 or over, and this is your primary residence, you may be						
eligible for a Sr. Citizen exemption. You must apply by 3/1.						
For more information, call your assessor at 716/492-0961						

Property description(s): 19 06 03

Penalty/Interest	<u>Amount</u>	<u> 1 otai Due</u>
0.00	760.46	760.46
7.60	760.46	768.06
15.21	760.46	775.67
	0.00 7.60	0.00 760.46 7.60 760.46

TOTAL TAXES DUE

\$760.46

Apply For Third Party Notification By: 12/15/2017

CHECK BOX [] AND RETURN ENTIRE BILL FOR RECEIPT

Bill No. 000911 2017 TOWN & COUNTY TAXES 044200 14.019-1-10 RECEIVER'S STUB Freedom Town of: Pay By: 01/31/2017 Bank Code 0.00 760.46 760.46 School: Yorkshire/pioneer 02/28/2017 7.60 760.46 768.06 Property Address: 10616 Crystal Lake Rd TOTAL TAXES DUE 03/31/2017 15.21 760.46 775.67 \$760.46

Nelson Michael C PO Box 69 Freedom, NY 14065



* For Fiscal Year 01/01/2017 to 12/31/2017

* Warrant Date 01/01/2017

Bill No. Sequence No.

000912 931 1 of 1

Page No.

MAKE CHECKS PAYABLE TO:

Freedom Tax Collector 1188 Eagle Street POB 89 Sandusky, NY 14133

716-492-0961 ext 1

TO PAY IN PERSON

1188 Eagle St Mon 9:00AM-1PM Wed noon-3PM (Jan only) Thurs 12-3PM (Jan only) & 6-8

Fri 9:00AM-1PM Sat 9:00AM - Noon

Nelson Michael C PO Box 69

Freedom, NY 14065-0069

SWIS S/B/L ADDRESS & LEGAL DESCRIPTION & CK DIGIT

14.019-1-11 044200

Address: 10600 Crystal Lake Rd

Town of: Freedom

School: Yorkshire/pioneer

NYS Tax & Finance School District Code:

312 - Vac w/imprv Roll Sect. 1

Parcel Dimensions: Account No.

73.80 X 85.00

Bank Code

Estimated State Aid:

CNTY 21,300,484 TOWN 92,000

22,700

100.00

PROPERTY TAXPAYER'S BILL OF RIGHTS

The Total Assessed Value of this property is: The Uniform Percentage of Value used to establish assessments in your municipality was:

The assessor estimates the Full Market Value of this property as of July 1, 2015 was:

22,700 If you feel your assessment is too high, you have the right to seek a reduction in the future. For further information, please talk to your assessor or go to www.cattco.org/real_property. Please note that the period for filing complaints on the above assessment has passed.

Value Tax Purpose Full Value Estimate Value Exemption Exemption Tax Purpose Full Value Estimate

PROPERTY TAXES	<u>s</u>		% Change From	Taxable Assessed Value or Units	Rates per \$1000	
Taxing Purpose		Total Tax Levy	Prior Year		or per Unit	Tax Amount
County Tax - 2017		54,596,538	2.2	22,700.00	12.854959	291.81
Town Tax - 2017		486,474	0.5	22,700.00	4.152014	94.25
Famersville Fire	TOTAL	18,920	-6.8	22,700.00	.922197	20.93
If 65 or over, and this is your primary residence, you may be						
eligible for a Sr. Citizen exemption. You must apply by 3/1.						
For more information, call your assessor at 716/492-0961						

Property description(s): 19 06 03

Penalty/Interest	<u>Amount</u>	Total Due
0.00	406.99	406.99
4.07	406.99	411.06
8.14	406.99	415.13
	0.00 4.07	0.00 406.99 4.07 406.99

TOTAL TAXES DUE

\$406.99

Apply For Third Party Notification By: 12/15/2017

CHECK BOX [] AND RETURN ENTIRE BILL FOR RECEIPT

Bill No. 000912 2017 TOWN & COUNTY TAXES 044200 RECEIVER'S STUB 14.019-1-11 Freedom Town of: Pay By: 01/31/2017 **Bank Code** 0.00 406.99 406.99 School: Yorkshire/pioneer 02/28/2017 4.07 406.99 411.06 Property Address: 10600 Crystal Lake Rd TOTAL TAXES DUE 03/31/2017 406.99 415.13 8.14 \$406.99

Nelson Michael C PO Box 69 Freedom, NY 14065-0069



* For Fiscal Year 01/01/2017 to 12/31/2017

* Warrant Date 01/01/2017

Bill No. Sequence No. Page No.

000913 933

1 of 1

MAKE CHECKS PAYABLE TO:

Freedom Tax Collector 1188 Eagle Street POB 89 Sandusky, NY 14133

716-492-0961 ext 1

TO PAY IN PERSON

1188 Eagle St Mon 9:00AM-1PM Wed noon-3PM (Jan only) Thurs 12-3PM (Jan only) & 6-8 Fri 9:00AM-1PM

Sat 9:00AM - Noon

Nelson Michael C PO Box 69 Freedom, NY 14065

SWIS S/B/L ADDRESS & LEGAL DESCRIPTION & CK DIGIT

14.019-1-13 044200

Address: 10594 Crystal Lake Rd

Town of: Freedom

School: Yorkshire/pioneer

NYS Tax & Finance School District Code:

210 - 1 Family Res Roll Sect. 1 **Parcel Dimensions:** 49.50 X 185.00

Account No.

Bank Code

CNTY 21,300,484 **Estimated State Aid:**

65,000

100.00

65,000

TOWN 92,000

PROPERTY TAXPAYER'S BILL OF RIGHTS

The Total Assessed Value of this property is:

The Uniform Percentage of Value used to establish assessments in your municipality was:

The assessor estimates the Full Market Value of this property as of July 1, 2015 was:

If you feel your assessment is too high, you have the right to seek a reduction in the future. For further information, please talk to your assessor or go to www.cattco.org/real_property. Please note that the period for filing complaints on the above assessment has passed.

For more information, call your assessor at 716/492-0961

Value Tax Purpose Full Value Estimate Value Exemption Exemption Tax Purpose Full Value Estimate

PROPERTY TAXE	<u>S</u>	m	% Change From	Taxable Assessed Value or Units	Rates per \$1000	
Taxing Purpose		Total Tax Levy	Prior Year		<u>or per Unit</u>	Tax Amount
County Tax - 2017		54,596,538	2.2	65,000.00	12.854959	835.57
Town Tax - 2017		486,474	0.5	65,000.00	4.152014	269.88
Famersville Fire	TOTAL	18,920	-6.8	65,000.00	.922197	59.94
If 65 or over, and this is your primary residence, you may be						
eligible for a Sr. Citizen exemption. You must apply by 3/1.						

Property description(s): 19 06 03

PENALTY SCHEDULE	Penalty/Interest	Amount	Total Due
Due By: 01/31/2017	0.00	1,165.39	1,165.39
02/28/2017	11.65	1,165.39	1,177.04
03/31/2017	23.31	1,165.39	1,188.70

TOTAL TAXES DUE

\$1,165.39

Apply For Third Party Notification By: 12/15/2017

CHECK BOX [] AND RETURN ENTIRE BILL FOR RECEIPT

Bill No. 000913 2017 TOWN & COUNTY TAXES 044200 RECEIVER'S STUB 14.019-1-13 Freedom Town of: Pay By: 01/31/2017 **Bank Code** 0.00 1.165.39 1.165.39 School: Yorkshire/pioneer 02/28/2017 11.65 1,165.39 1,177.04 Property Address: 10594 Crystal Lake Rd TOTAL TAXES DUE 03/31/2017 1,165.39 1,188.70 23.31 \$1,165.39

Nelson Michael C PO Box 69 Freedom, NY 14065



* For Fiscal Year 01/01/2017 to 12/31/2017

* Warrant Date 01/01/2017

Bill No. Sequence No.

000914 935

Page No.

1 of 1

MAKE CHECKS PAYABLE TO:

Freedom Tax Collector 1188 Eagle Street POB 89 Sandusky, NY 14133

716-492-0961 ext 1

TO PAY IN PERSON

Sat 9:00AM - Noon

1188 Eagle St Mon 9:00AM-1PM Wed noon-3PM (Jan only) Thurs 12-3PM (Jan only) & 6-8 Fri 9:00AM-1PM

Neudeck Jeffrev A 10238 Sandbank Rd Freedom, NY 14065

SWIS S/B/L ADDRESS & LEGAL DESCRIPTION & CK DIGIT

23.001-1-19.3 044200

Address: 10238 Sandbank Rd

Town of: Freedom

School: Yorkshire/pioneer

NYS Tax & Finance School District Code:

215,000

100.00

215,000

210 - 1 Family Res Roll Sect. 1

Parcel Acreage: 7.75 Account No. 1062 **Bank Code** 044

Estimated State Aid:

CNTY 21,300,484

TOWN 92,000

PROPERTY TAXPAYER'S BILL OF RIGHTS

The Total Assessed Value of this property is:

The Uniform Percentage of Value used to establish assessments in your municipality was: The assessor estimates the Full Market Value of this property as of July 1, 2015 was:

If you feel your assessment is too high, you have the right to seek a reduction in the future. For further information, please talk to your assessor or go to www.cattco.org/real_property. Please note that the period for filing complaints on the above assessment has passed.

For more information, call your assessor at 716/492-0961

Value Tax Purpose Full Value Estimate Value Exemption Exemption Tax Purpose Full Value Estimate

PROPERTY TAXE	<u>S</u>		% Change From	Taxable Assessed Value or Units	Rates per \$1000	
Taxing Purpose		Total Tax Levy	Prior Year	Tunus Tabbesseu Vuide 62 Cinus	or per Unit	Tax Amount
County Tax - 2017		54,596,538	2.2	215,000.00	12.854959	2,763.82
Town Tax - 2017		486,474	0.5	215,000.00	4.152014	892.68
Famersville Fire	TOTAL	18,920	-6.8	215,000.00	.922197	198.27
If 65 or over, and this is your primary residence, you may be						
eligible for a Sr. Citizen exemption. You must apply by 3/1.						

Property description(s): 34 06 03

PENALI	Y SCHEDULE	Penaity/Interest	<u>Amount</u>	Total Due
Due By:	01/31/2017	0.00	3,854.77	3,854.77
	02/28/2017	38.55	3,854.77	3,893.32
	03/31/2017	77.10	3,854.77	3,931.87

TOTAL TAXES DUE

77.10

\$3,854.77

Apply For Third Party Notification By: 12/15/2017

CHECK BOX [] AND RETURN ENTIRE BILL FOR RECEIPT

Bill No. 2017 TOWN & COUNTY TAXES RECEIVER'S STUB Town of: Freedom Pay By: 01/31/2017 0.00 3,854,77 3.854.77 School: Yorkshire/pioneer 02/28/2017 38.55 3,854.77 3,893.32 Property Address: 10238 Sandbank Rd

03/31/2017

Neudeck Jeffrey A 10238 Sandbank Rd Freedom, NY 14065

3,854.77

3,931.87

000914 044200 23.001-1-19.3

Bank Code 044

TOTAL TAXES DUE

\$3,854.77

* For Fiscal Year 01/01/2017 to 12/31/2017

* Warrant Date 01/01/2017

Bill No. Sequence No.

000915 936

Page No. 1 of 1

MAKE CHECKS PAYABLE TO:

Freedom Tax Collector 1188 Eagle Street POB 89 Sandusky, NY 14133

716-492-0961 ext 1

TO PAY IN PERSON

1188 Eagle St Mon 9:00AM-1PM Wed noon-3PM (Jan only) Thurs 12-3PM (Jan only) & 6-8 Fri 9:00AM-1PM

Sat 9:00AM - Noon

Newhand Kim M PO Box 101 Freedom, NY 17065 SWIS S/B/L ADDRESS & LEGAL DESCRIPTION & CK DIGIT

14.002-1-6 044200 Address: 416 Freedom Rd

Town of: Freedom School: Yorkshire/pioneer

NYS Tax & Finance School District Code:

61.900

100.00

210 - 1 Family Res Roll Sect. 1 **Parcel Dimensions:** 315.00 X 85.00

Account No.

Bank Code

Estimated State Aid:

CNTY 21,300,484

TOWN 92,000

PROPERTY TAXPAYER'S BILL OF RIGHTS

The Total Assessed Value of this property is:

The Uniform Percentage of Value used to establish assessments in your municipality was:

The assessor estimates the Full Market Value of this property as of July 1, 2015 was:

61.900 If you feel your assessment is too high, you have the right to seek a reduction in the future. For further information, please talk to your assessor or go to www.cattco.org/real_property. Please note that the period for filing complaints

on the above assessment has passed.

For more information, call your assessor at 716/492-0961

Value Tax Purpose Full Value Estimate Value Exemption Exemption Tax Purpose Full Value Estimate

PROPERTY TAX	<u>ES</u>		% Change From	Taxable Assessed Value or Units	Rates per \$1000	
Taxing Purpose		Total Tax Levy	Prior Year		or per Unit	Tax Amount
County Tax - 2017		54,596,538	2.2	61,900.00	12.854959	795.72
Town Tax - 2017		486,474	0.5	61,900.00	4.152014	257.01
Arcade Fire	TOTAL	45,669	-13.8	61,900.00	.542396	33.57
If 65 or over, and this is your primary residence, you may be						
eligible for a Sr. Cit	izen exemption	You must apply by 3/1.				

Property description(s): 13 06 03

Penalty/Interest	Amount	<u> 1 otai Due</u>
0.00	1,086.30	1,086.30
10.86	1,086.30	1,097.16
21.73	1,086.30	1,108.03
	0.00 10.86	0.00 1,086.30 10.86 1,086.30

TOTAL TAXES DUE

\$1,086.30

Apply For Third Party Notification By: 12/15/2017

Freedom

Yorkshire/pioneer

416 Freedom Rd

CHECK BOX [] AND RETURN ENTIRE BILL FOR RECEIPT

2017 TOWN & COUNTY TAXES RECEIVER'S STUB

Pay By: 01/31/2017 0.00 1.086.30 1.086.30 02/28/2017 10.86 1,086.30

1,097.16 03/31/2017 21.73 1,086.30 1,108.03

044200 14.002-1-6 **Bank Code**

000915

TOTAL TAXES DUE

Bill No.

\$1,086.30

Newhand Kim M PO Box 101 Freedom, NY 17065

Town of:

School:

Property Address:



* For Fiscal Year 01/01/2017 to 12/31/2017

* Warrant Date 01/01/2017

Bill No. Sequence No.

4.25

Page No.

000916 937

937 1 of 1

MAKE CHECKS PAYABLE TO:

Freedom Tax Collector 1188 Eagle Street POB 89 Sandusky, NY 14133

716-492-0961 ext 1

TO PAY IN PERSON

Sat 9:00AM - Noon

1188 Eagle St Mon 9:00AM-1PM Wed noon-3PM (Jan only) Thurs 12-3PM (Jan only) & 6-8 Fri 9:00AM-1PM

Newland Douglas Newland Jennifer 10300 Sandbank Rd Freedom, NY 14065

SWIS S/B/L ADDRESS & LEGAL DESCRIPTION & CK DIGIT

044200 23.001-1-19.5

Address: 10300 Sandbank Rd

Town of: Freedom

School: Yorkshire/pioneer

NYS Tax & Finance School District Code:

62,600

100.00

62,600

210 - 1 Family Res Roll Sect. 1

Parcel Acreage:

Account No. 1091

Bank Code

Estimated State Aid:

CNTY 21,300,484

TOWN 92,000

PROPERTY TAXPAYER'S BILL OF RIGHTS

The Total Assessed Value of this property is:

The Uniform Percentage of Value used to establish assessments in your municipality was:
The assessor estimates the Full Market Value of this property as of July 1, 2015 was:

If you feel your assessment is too high, you have the right to seek a reduction in the future. For further information, please talk to your assessor or go to www.cattco.org/real_property. Please note that the period for filing complaints on the above assessment has passed.

<u>Exemption</u> <u>Value</u> <u>Tax Purpose</u> <u>Full Value Estimate</u> <u>Exemption</u> <u>Value</u> <u>Tax Purpose</u> <u>Full Value Estimate</u>

PROPERTY TAXES	<u>s</u>		% Change From	Taxable Assessed Value or Units	Rates per \$1000	
Taxing Purpose		Total Tax Levy	Prior Year		or per Unit	Tax Amount
County Tax - 2017		54,596,538	2.2	62,600.00	12.854959	804.72
Town Tax - 2017		486,474	0.5	62,600.00	4.152014	259.92
School Relevy						492.18
Famersville Fire	TOTAL	18,920	-6.8	62,600.00	.922197	57.73
If 65 or over, and this is your primary residence, you may be						
eligible for a Sr. Citizen exemption. You must apply by 3/1.						
For more information, call your assessor at 716/492-0961						

Property description(s): 34 06 03

PENALTY SCHEDULE	renaity/interest	Amount	Total Due
Due By: 01/31/2017	0.00	1,614.55	1,614.55
02/28/2017	16.15	1,614.55	1,630.70
03/31/2017	32.29	1,614.55	1,646.84

TOTAL TAXES DUE

\$1,614.55

Apply For Third Party Notification By: 12/15/2017

Taxes paid by _____CA CH

CHECK BOX [] AND RETURN ENTIRE BILL FOR RECEIPT

Bill No. 000916 2017 TOWN & COUNTY TAXES 044200 23.001-1-19.5 RECEIVER'S STUB Town of: Freedom Pay By: 01/31/2017 **Bank Code** 0.00 1.614.55 1.614.55 School: Yorkshire/pioneer 02/28/2017 16.15 1,614.55 1,630.70 Property Address: 10300 Sandbank Rd TOTAL TAXES DUE 03/31/2017 32.29 1,614.55 1,646.84 \$1,614.55

Newland Douglas Newland Jennifer 10300 Sandbank Rd Freedom, NY 14065



* For Fiscal Year 01/01/2017 to 12/31/2017

* Warrant Date 01/01/2017

Bill No. Sequence No.

000917

938

Page No. 1 of 1

MAKE CHECKS PAYABLE TO:

Freedom Tax Collector 1188 Eagle Street POB 89 Sandusky, NY 14133

716-492-0961 ext 1

TO PAY IN PERSON

1188 Eagle St Mon 9:00AM-1PM Wed noon-3PM (Jan only) Thurs 12-3PM (Jan only) & 6-8

Fri 9:00AM-1PM Sat 9:00AM - Noon

Newland Douglas T Newland Jennifer L 10300 Sandbank Rd Freedom, NY 14065 SWIS S/B/L ADDRESS & LEGAL DESCRIPTION & CK DIGIT

23.001-1-19.8 044200 Address: Sandbank Rd Town of: Freedom Yorkshire/pioneer School:

NYS Tax & Finance School District Code:

9,100

314 - Rural vac<10 Roll Sect. 1 Parcel Acreage: 6.80

Account No.

Bank Code

Estimated State Aid:

CNTY 21,300,484

TOWN 92,000

PROPERTY TAXPAYER'S BILL OF RIGHTS

The Total Assessed Value of this property is:

The Uniform Percentage of Value used to establish assessments in your municipality was: 100.00 The assessor estimates the Full Market Value of this property as of July 1, 2015 was: 9,100

If you feel your assessment is too high, you have the right to seek a reduction in the future. For further information, please talk to your assessor or go to www.cattco.org/real_property. Please note that the period for filing complaints on the above assessment has passed.

Value Tax Purpose Full Value Estimate Value Exemption Exemption Tax Purpose Full Value Estimate

PROPERTY TAXE	<u>s</u>		% Change From	Taxable Assessed Value or Units	Rates per \$1000		
Taxing Purpose		Total Tax Levy	<u>Prior Year</u>		<u>or per Unit</u>	Tax Amount	
County Tax - 2017		54,596,538	2.2	9,100.00	12.854959	116.98	
Town Tax - 2017		486,474	0.5	9,100.00	4.152014	37.78	
School Relevy						135.25	
Famersville Fire	TOTAL	18,920	-6.8	9,100.00	.922197	8.39	
If 65 or over, and this is your primary residence, you may be							
eligible for a Sr. Citizen exemption. You must apply by 3/1.							
For more information	For more information, call your assessor at 716/492-0961						

Property description(s): 34 06 03

PENALTY SCHEDULE	Penalty/Interest	Amount	Total Due
Due By: 01/31/2017	0.00	298.40	298.40
02/28/2017	2.98	298.40	301.38
03/31/2017	5.97	298.40	304.37

TOTAL TAXES DUE

\$298.40

Apply For Third Party Notification By: 12/15/2017

CHECK BOX [] AND RETURN ENTIRE BILL FOR RECEIPT

Bill No. 000917 2017 TOWN & COUNTY TAXES 044200 23.001-1-19.8 RECEIVER'S STUB Town of: Freedom Pay By: 01/31/2017 **Bank Code** 0.00 298.40 298.40 School: Yorkshire/pioneer 02/28/2017 2.98 298.40 301.38 Property Address: Sandbank Rd TOTAL TAXES DUE 03/31/2017 5.97 298.40 304.37 \$298.40

Newland Douglas T Newland Jennifer L 10300 Sandbank Rd Freedom, NY 14065



* For Fiscal Year 01/01/2017 to 12/31/2017

* Warrant Date 01/01/2017

Bill No. Sequence No.

73.00

000918

Page No.

939 1 of 1

SWIS S/B/L ADDRESS & LEGAL DESCRIPTION & CK DIGIT

MAKE CHECKS PAYABLE TO:

Freedom Tax Collector 1188 Eagle Street POB 89 Sandusky, NY 14133

716-492-0961 ext 1

TO PAY IN PERSON

1188 Eagle St Mon 9:00AM-1PM Wed noon-3PM (Jan only) Thurs 12-3PM (Jan only) & 6-8

Fri 9:00AM-1PM Sat 9:00AM - Noon

Newland Jeffrev B Newland Michael 1564 Edmunds Rd Freedom, NY 14065

14.001-1-20.1 044200

Address: 11085 Maple Grove Rd

Town of: Freedom

School: Yorkshire/pioneer

NYS Tax & Finance School District Code:

112 - Dairy farm Roll Sect. 1

Parcel Acreage: Account No.

Bank Code

Estimated State Aid:

CNTY 21,300,484

TOWN 92,000

PROPERTY TAXPAYER'S BILL OF RIGHTS

The Total Assessed Value of this property is:

The Uniform Percentage of Value used to establish assessments in your municipality was:

The assessor estimates the Full Market Value of this property as of July 1, 2015 was:

122,500 If you feel your assessment is too high, you have the right to seek a reduction in the future. For further information, please talk to your assessor or go to www.cattco.org/real_property. Please note that the period for filing complaints

on the above assessment has passed.

Value Tax Purpose Full Value Estimate Exemption Ag Dist 18,240 CO/TOWN/SCH 18,240

Value Exemption Tax Purpose Full Value Estimate

122,500

100.00

PROPERTY TAXI Taxing Purpose	<u>ES</u>	Total Tax Levy	% Change From <u>Prior Year</u>	Taxable Assessed Value or Units	Rates per \$1000 or per Unit	Tax Amount
County Tax - 2017		54,596,538	2.2	104,260.00	12.854959	1,340.26
Town Tax - 2017		486,474	0.5	104,260.00	4.152014	432.89
Arcade Fire	TOTAL	45,669	-13.8	122,500.00	.542396	66.44
If 65 or over, and this is your primary residence, you may be						

eligible for a Sr. Citizen exemption. You must apply by 3/1. For more information, call your assessor at 716/492-0961

MAY BE SUBJECT TO PAYMENT UNDER AG DIST LAW UNTIL 2020

Property description(s): 36 06 03

Penalty/Interest	<u>Amount</u>	Total Due
0.00	1,839.59	1,839.59
18.40	1,839.59	1,857.99
36.79	1,839.59	1,876.38
	0.00 18.40	0.00 1,839.59 18.40 1,839.59

TOTAL TAXES DUE

\$1,839.59

Apply For Third Party Notification By: 12/15/2017

Freedom

Yorkshire/pioneer

11085 Maple Grove Rd

CHECK BOX [] AND RETURN ENTIRE BILL FOR RECEIPT

2017 TOWN & COUNTY TAXES

18.40

36.79

RECEIVER'S STUB 0.00

Pay By: 01/31/2017 02/28/2017 03/31/2017

1.839.59 1,839.59 1,839.59 1.839.59

1,857.99

1,876.38

000918 044200 14.001-1-20.1

Bank Code

Bill No.

TOTAL TAXES DUE

\$1,839.59

Newland Jeffrey B Newland Michael 1564 Edmunds Rd Freedom, NY 14065

Town of:

School:

Property Address:



* For Fiscal Year 01/01/2017 to 12/31/2017

* Warrant Date 01/01/2017

Bill No. Sequence No.

000919 940

Page No. 1 of 1

MAKE CHECKS PAYABLE TO:

Freedom Tax Collector 1188 Eagle Street POB 89 Sandusky, NY 14133

716-492-0961 ext 1

TO PAY IN PERSON

1188 Eagle St Mon 9:00AM-1PM Wed noon-3PM (Jan only) Thurs 12-3PM (Jan only) & 6-8

Fri 9:00AM-1PM Sat 9:00AM - Noon

Newland Michael J Newland Jeffrey B 1564 Edmunds Rd Freedom, NY 14065

SWIS S/B/L ADDRESS & LEGAL DESCRIPTION & CK DIGIT

14.003-1-2 044200

Address: 1564 Edmunds Rd

Town of: Freedom

School: Yorkshire/pioneer

NYS Tax & Finance School District Code:

112 - Dairy farm Roll Sect. 1

Parcel Acreage: 243.35

Account No.

Bank Code

CNTY 21,300,484 **Estimated State Aid:** 288,800

100.00

288,800

TOWN 92,000

PROPERTY TAXPAYER'S BILL OF RIGHTS

The Total Assessed Value of this property is:

The Uniform Percentage of Value used to establish assessments in your municipality was: The assessor estimates the Full Market Value of this property as of July 1, 2015 was:

If you feel your assessment is too high, you have the right to seek a reduction in the future. For further information, please talk to your assessor or go to www.cattco.org/real_property. Please note that the period for filing complaints

on the above assessment has passed.

Value Tax Purpose Full Value Estimate Value Exemption Exemption Tax Purpose Full Value Estimate Ag Dist 82,130 CO/TOWN/SCH 82,130

PROPERTY TAX Taxing Purpose		Total Tax Levy	% Change From <u>Prior Year</u>	Taxable Assessed Value or Units	Rates per \$1000 or per Unit	Tax Amount
County Tax - 2017	7	54,596,538	2.2	206,670.00	12.854959	2,656.73
Town Tax - 2017		486,474	0.5	206,670.00	4.152014	858.10
Arcade Fire	TOTAL	45,669	-13.8	288,800.00	.542396	156.64
If 65 or over, and this is your primary residence, you may be						
eligible for a Sr. C	Citizen exemption	You must apply by 3/1.				

MAY BE SUBJECT TO PAYMENT UNDER AG DIST LAW UNTIL 2020

For more information, call your assessor at 716/492-0961

Property description(s): 04/05 06 04

Penaity/Interest	<u>Amount</u>	<u> 1 otai Due</u>
0.00	3,671.47	3,671.47
36.71	3,671.47	3,708.18
73.43	3,671.47	3,744.90
	0.00 36.71	0.00 3,671.47 36.71 3,671.47

TOTAL TAXES DUE

\$3,671.47

Apply For Third Party Notification By: 12/15/2017

CHECK BOX [] AND RETURN ENTIRE BILL FOR RECEIPT

Bill No. 000919 2017 TOWN & COUNTY TAXES 044200 RECEIVER'S STUB 14.003-1-2 Town of: Freedom Pay By: 01/31/2017 **Bank Code** 0.00 3,671,47 3,671,47 School: Yorkshire/pioneer 02/28/2017 36.71 3,671.47 3,708.18 Property Address: 1564 Edmunds Rd TOTAL TAXES DUE 03/31/2017 3,671.47 3,744.90 73.43 \$3,671.47

Newland Michael J Newland Jeffrev B 1564 Edmunds Rd Freedom, NY 14065



* For Fiscal Year 01/01/2017 to 12/31/2017

* Warrant Date 01/01/2017

Bill No. Sequence No.

000920 941

Page No. 1 of 1

MAKE CHECKS PAYABLE TO:

Freedom Tax Collector 1188 Eagle Street POB 89 Sandusky, NY 14133

716-492-0961 ext 1

TO PAY IN PERSON

1188 Eagle St Mon 9:00AM-1PM Wed noon-3PM (Jan only) Thurs 12-3PM (Jan only) & 6-8 Fri 9:00AM-1PM

Sat 9:00AM - Noon

NEWLAND RICK A. 9877 Galen Hill Rd Freedom, NY 14065

SWIS S/B/L ADDRESS & LEGAL DESCRIPTION & CK DIGIT

14.001-3-1.1 044200 Address: 11318 Rte 98 Town of: Freedom

School: Yorkshire/pioneer

NYS Tax & Finance School District Code:

38,100

38,100

210 - 1 Family Res Roll Sect. 1 Parcel Acreage: 1.20

Account No. 0422 **Bank Code** 017

Estimated State Aid:

CNTY 21,300,484

TOWN 92,000

PROPERTY TAXPAYER'S BILL OF RIGHTS

The Total Assessed Value of this property is:

For more information, call your assessor at 716/492-0961

The Uniform Percentage of Value used to establish assessments in your municipality was: 100.00 The assessor estimates the Full Market Value of this property as of July 1, 2015 was:

If you feel your assessment is too high, you have the right to seek a reduction in the future. For further information, please talk to your assessor or go to www.cattco.org/real_property. Please note that the period for filing complaints on the above assessment has passed.

Value Tax Purpose Full Value Estimate Value Exemption Exemption Tax Purpose Full Value Estimate

PROPERTY TAX Taxing Purpose	<u>ES</u>	Total Tax Levy	% Change From <u>Prior Year</u>	Taxable Assessed Value or Units	Rates per \$1000 or per Unit	Tax Amount
County Tax - 2017		54,596,538	2.2	38,100.00	12.854959	489.77
Town Tax - 2017		486,474	0.5	38,100.00	4.152014	158.19
Arcade Fire	TOTAL	45,669	-13.8	38,100.00	.542396	20.67
If 65 or over, and this is your primary residence, you may be						
eligible for a Sr. Citizen exemption. You must apply by 3/1.						

Property description(s): 37 06 03

Penalty/Interest	<u>Amount</u>	Total Due
0.00	668.63	668.63
6.69	668.63	675.32
13.37	668.63	682.00
	0.00 6.69	0.00 668.63 6.69 668.63

TOTAL TAXES DUE

\$668.63

Apply For Third Party Notification By: 12/15/2017

CHECK BOX [] AND RETURN ENTIRE BILL FOR RECEIPT

Bill No. 000920 2017 TOWN & COUNTY TAXES 044200 14.001-3-1.1 RECEIVER'S STUB Town of: Freedom Pay By: 01/31/2017 Bank Code 017 0.00 668.63 668.63 School: Yorkshire/pioneer 02/28/2017 6.69 668.63 675.32 Property Address: TOTAL TAXES DUE 11318 Rte 98 03/31/2017 668.63 682.00 13.37 \$668.63

NEWLAND RICK A. 9877 Galen Hill Rd Freedom, NY 14065



* For Fiscal Year 01/01/2017 to 12/31/2017

* Warrant Date 01/01/2017

Bill No. Sequence No.

000921 942

Page No. 942 Page No. 1 of 1

MAKE CHECKS PAYABLE TO:

Freedom Tax Collector 1188 Eagle Street POB 89 Sandusky, NY 14133

716-492-0961 ext 1

TO PAY IN PERSON

Sat 9:00AM - Noon

1188 Eagle St Mon 9:00AM-1PM Wed noon-3PM (Jan only) Thurs 12-3PM (Jan only) & 6-8 Fri 9:00AM-1PM

NEWLAND TONY 2331 Edmunds Rd Freedom, NY 14065

SWIS S/B/L ADDRESS & LEGAL DESCRIPTION & CK DIGIT

044200 13.004-1-4.5 Address: 2331 Edmunds Rd

Town of: Freedom

School: Yorkshire/pioneer

NYS Tax & Finance School District Code:

80,200

100.00

80,200

210 - 1 Family Res Roll Sect. 1

Parcel Acreage: 1.35 Account No. 1037 Bank Code 017

Estimated State Aid:

CNTY 21,300,484

TOWN 92,000

PROPERTY TAXPAYER'S BILL OF RIGHTS

The Total Assessed Value of this property is:

The **Uniform Percentage of Value** used to establish assessments in your municipality was:

The assessor estimates the **Full Market Value** of this property **as of July 1, 2015 was:**

If you feel your assessment is too high, you have the right to seek a reduction in the future. For further information, please talk to your assessor or go to www.cattco.org/real_property. Please note that the period for filing complaints on the above assessment has passed.

Exemption Value Tax Purpose Full Value Estimate Exemption Value Tax Purpose Full Value Estimate

PROPERTY TAXE	<u>S</u>		% Change From	Taxable Assessed Value or Units	Rates per \$1000	
Taxing Purpose		Total Tax Levy	Prior Year	Tunusci i zisesseu Vuitue or einius	or per Unit	Tax Amount
County Tax - 2017		54,596,538	2.2	80,200.00	12.854959	1,030.97
Town Tax - 2017		486,474	0.5	80,200.00	4.152014	332.99
Delevan Fire	TOTAL	10,000	0.0	80,200.00	.422232	33.86
If 65 or over, and this is your primary residence, you may be						
eligible for a Sr. Citizen exemption. You must apply by 3/1.						
For more information	n, call your asso	essor at 716/492-0961				

Property description(s): 20 06 04

Penalty/Interest	<u>Amount</u>	Total Due
0.00	1,397.82	1,397.82
13.98	1,397.82	1,411.80
27.96	1,397.82	1,425.78
	0.00 13.98	0.00 1,397.82 13.98 1,397.82

TOTAL TAXES DUE

\$1,397.82

Apply For Third Party Notification By: 12/15/2017

Taxes paid by _____CA CH

CHECK BOX [] AND RETURN ENTIRE BILL FOR RECEIPT

Bill No. 000921 2017 TOWN & COUNTY TAXES 044200 13.004-1-4.5 RECEIVER'S STUB Town of: Freedom Pay By: 01/31/2017 Bank Code 017 0.00 1.397.82 1,397.82 School: Yorkshire/pioneer 02/28/2017 13.98 1,397.82 1,411.80 Property Address: TOTAL TAXES DUE 2331 Edmunds Rd 03/31/2017 27.96 1,397.82 1,425.78 \$1,397.82

NEWLAND TONY 2331 Edmunds Rd Freedom, NY 14065



* For Fiscal Year 01/01/2017 to 12/31/2017

* Warrant Date 01/01/2017

Bill No. Sequence No.

1.55

000922

Page No. 1 of 1

943

MAKE CHECKS PAYABLE TO:

Freedom Tax Collector 1188 Eagle Street POB 89 Sandusky, NY 14133

716-492-0961 ext 1

TO PAY IN PERSON

1188 Eagle St Mon 9:00AM-1PM Wed noon-3PM (Jan only) Thurs 12-3PM (Jan only) & 6-8 Fri 9:00AM-1PM

Sat 9:00AM - Noon

Newland Wallace F Newland Elsie B 11314 Rte 98 Freedom, NY 14065

SWIS S/B/L ADDRESS & LEGAL DESCRIPTION & CK DIGIT

14.001-3-1.2 044200 Address: 11314 Rte 98 Town of: Freedom

School: Yorkshire/pioneer

NYS Tax & Finance School District Code:

90,800

100.00

90,800

210 - 1 Family Res Roll Sect. 1

Parcel Acreage: Account No.

Bank Code

Estimated State Aid:

CNTY 21,300,484

TOWN 92,000

PROPERTY TAXPAYER'S BILL OF RIGHTS

The Total Assessed Value of this property is:

The Uniform Percentage of Value used to establish assessments in your municipality was: The assessor estimates the Full Market Value of this property as of July 1, 2015 was:

If you feel your assessment is too high, you have the right to seek a reduction in the future. For further information, please talk to your assessor or go to www.cattco.org/real_property. Please note that the period for filing complaints on the above assessment has passed.

Total Due

1.253.34

1,265.87

1,278.41

Full Value Estimate Value Exemption Value Tax Purpose Exemption Tax Purpose Full Value Estimate Vetcom Cts 20,000 CO/TOWN/SCH 20,000

PROPERTY TAX Taxing Purpose		Total Tax Levy	% Change From <u>Prior Year</u>	Taxable Assessed Value or Units	Rates per \$1000 or per Unit	Tax Amount		
County Tax - 2017	7	54,596,538	2.2	70,800.00	12.854959	910.13		
Town Tax - 2017		486,474	0.5	70,800.00	4.152014	293.96		
Arcade Fire	TOTAL	45,669	-13.8	90,800.00	.542396	49.25		
If 65 or over, and this is your primary residence, you may be								
eligible for a Sr. C	eligible for a Sr. Citizen exemption. You must apply by 3/1							

Property description(s): 37 06 03 Trailer-Garage PENALTY SCHEDULE Penalty/Interest Amount

Freedom

Yorkshire/pioneer

11314 Rte 98

For more information, call your assessor at 716/492-0961

Due By: 01/31/2017 1.253.34 0.00 02/28/2017 1,253.34 12.53 03/31/2017 25.07 1,253.34 TOTAL TAXES DUE

\$1,253.34

Apply For Third Party Notification By: 12/15/2017

1,265.87

1,278.41

CHECK BOX [] AND RETURN ENTIRE BILL FOR RECEIPT

2017 TOWN & COUNTY TAXES RECEIVER'S STUB

03/31/2017

Pay By: 01/31/2017 0.00 02/28/2017

1.253.34 12.53 1,253.34 25.07 1,253.34

Bill No.

000922 044200 14.001-3-1.2

Bank Code 1.253.34

> TOTAL TAXES DUE \$1,253.34

Newland Wallace F Newland Elsie B 11314 Rte 98 Freedom, NY 14065

Town of:

School:

Property Address:



* For Fiscal Year 01/01/2017 to 12/31/2017

Bill No. Sequence No.

000923 944

Page No.

1 of 1

MAKE CHECKS PAYABLE TO:

* Warrant Date 01/01/2017

Freedom Tax Collector 1188 Eagle Street POB 89 Sandusky, NY 14133

716-492-0961 ext 1

TO PAY IN PERSON

1188 Eagle St Mon 9:00AM-1PM Wed noon-3PM (Jan only) Thurs 12-3PM (Jan only) & 6-8

Fri 9:00AM-1PM Sat 9:00AM - Noon

Nichols Allen T

414 Rte 243

Farmersville Station, NY 14060

SWIS S/B/L ADDRESS & LEGAL DESCRIPTION & CK DIGIT

23.002-2-12.2 044200 Address: 414 Rte 243 Town of: Freedom Cuba-Rush Cent School:

NYS Tax & Finance School District Code:

65,800

100.00

210 - 1 Family Res Roll Sect. 1

1.35

Parcel Acreage:

Account No.

Bank Code

Estimated State Aid:

CNTY 21,300,484

TOWN 92,000

PROPERTY TAXPAYER'S BILL OF RIGHTS

The Total Assessed Value of this property is:

The Uniform Percentage of Value used to establish assessments in your municipality was: The assessor estimates the Full Market Value of this property as of July 1, 2015 was:

65,800 If you feel your assessment is too high, you have the right to seek a reduction in the future. For further information, please talk to your assessor or go to www.cattco.org/real_property. Please note that the period for filing complaints on the above assessment has passed.

Value Tax Purpose Full Value Estimate Value Exemption Exemption Tax Purpose Full Value Estimate

PROPERTY TAXES Taxing Purpose	<u>S</u>	Total Tax Levy	% Change From Prior Year	Taxable Assessed Value or Units	Rates per \$1000 or per Unit	Tax Amount	
County Tax - 2017		54,596,538	2.2	65,800.00	12.854959	845.86	
Town Tax - 2017		486,474	0.5	65,800.00	4.152014	273.20	
Famersville Fire	TOTAL	18,920	-6.8	65,800.00	.922197	60.68	
If 65 or over, and this is your primary residence, you may be							
eligible for a Sr. Citizen exemption. You must apply by 3/1.							
For more information	For more information, call your assessor at 716/492-0961						

Property description(s): 09 06 03

PENALTY SCHEDULE	Penaity/Interest	<u>Amount</u>	<u> 1 otai Due</u>
Due By: 01/31/2017	0.00	1,179.74	1,179.74
02/28/2017	11.80	1,179.74	1,191.54
03/31/2017	23.59	1,179.74	1,203.33

TOTAL TAXES DUE

\$1,179.74

Apply For Third Party Notification By: 12/15/2017

CHECK BOX [] AND RETURN ENTIRE BILL FOR RECEIPT

Bill No. 000923 2017 TOWN & COUNTY TAXES 044200 23.002-2-12.2 RECEIVER'S STUB Freedom Town of: Pay By: 01/31/2017 **Bank Code** 0.00 1.179.74 1.179.74 School: Cuba-Rush Cent 02/28/2017 11.80 1,179.74 1,191.54 Property Address: 414 Rte 243 TOTAL TAXES DUE 03/31/2017 1,179.74 1,203.33 23.59 \$1,179.74

Nichols Allen T 414 Rte 243

Farmersville Station.NY 14060



* For Fiscal Year 01/01/2017 to 12/31/2017

* Warrant Date 01/01/2017

Bill No. Sequence No.

000924

Page No.

945

1 of 1

MAKE CHECKS PAYABLE TO:

Freedom Tax Collector 1188 Eagle Street POB 89 Sandusky, NY 14133

716-492-0961 ext 1

TO PAY IN PERSON

1188 Eagle St Mon 9:00AM-1PM Wed noon-3PM (Jan only) Thurs 12-3PM (Jan only) & 6-8

Fri 9:00AM-1PM Sat 9:00AM - Noon

Nichols Douglas A Nichols Leland

144 Route 243

Farmersville Station.NY 14061

SWIS S/B/L ADDRESS & LEGAL DESCRIPTION & CK DIGIT

044200 23.002-2-9.1 Address: 220 Rte 243 Town of: Freedom Cuba-Rush Cent School:

NYS Tax & Finance School District Code:

112 - Dairy farm Roll Sect. 1

Parcel Acreage: 244.30

Account No. 0431

Bank Code

Estimated State Aid:

1,582,800

100.00

CNTY 21,300,484

TOWN 92,000

PROPERTY TAXPAYER'S BILL OF RIGHTS

The Total Assessed Value of this property is:

The Uniform Percentage of Value used to establish assessments in your municipality was:

The assessor estimates the Full Market Value of this property as of July 1, 2015 was:

1,582,800 If you feel your assessment is too high, you have the right to seek a reduction in the future. For further information, please talk to your assessor or go to www.cattco.org/real_property. Please note that the period for filing complaints

on the above assessment has passed.

	<u>-</u>			
Exemption	<u>Value Tax Purpose Full Value Estimate</u>	Exemption	<u>Value</u> <u>Tax Purpose</u> <u>Full Value</u>	Estimate
Ag Bldg	190,300 CO/TOWN/SCH 190,300	Ag Bldg	700,000 CO/TOWN/SCH 700,	000
Ag Bldg	42,100 CO/TOWN/SCH 42,100	Ag Dist	94,170 CO/TOWN/SCH 94,1	70
Silo T/c/s	43,700 CO/TOWN/SCH 43,700			

PROPERTY TAXE <u>Taxing Purpose</u>	<u>S</u>	Total Tax Levy	% Change From <u>Prior Year</u>	Taxable Assessed Value or Units	Rates per \$1000 or per Unit	<u>Tax Amount</u>
County Tax - 2017		54,596,538	2.2	512,530.00	12.854959	6,588.55
Town Tax - 2017		486,474	0.5	512,530.00	4.152014	2,128.03
Famersville Fire	TOTAL	18,920	-6.8	1582,800.00	.922197	1,459.65
If 65 or over, and this is your primary residence, you may be						

eligible for a Sr. Citizen exemption. You must apply by 3/1. For more information, call your assessor at 716/492-0961

MAY BE SUBJECT TO PAYMENT UNDER RPTL 483 UNTIL 2024

Property description(s): 01 06 03

PENALTY SCHEDULE	Penalty/Interest	<u>Amount</u>	Total Due
Due By: 01/31/2017	0.00	10,176.23	10,176.23
02/28/2017	101.76	10,176.23	10,277.99
03/31/2017	203.52	10,176.23	10,379.75

TOTAL TAXES DUE

\$10,176.23

Apply For Third Party Notification By: 12/15/2017

CHECK BOX [] AND RETURN ENTIRE BILL FOR RECEIPT

2017 TOWN & COUNTY TAXES RECEIVER'S STUB

Pay By: 01/31/2017 0.00 10,176,23

10.176.23 02/28/2017 101.76 10,176.23 10,277.99 203.52 10,176.23 10,379.75 03/31/2017

Bill No. 000924 044200 23.002-2-9.1

Bank Code

TOTAL TAXES DUE

\$10,176.23

Nichols Douglas A Nichols Leland 144 Route 243 Farmersville Station, NY 14061

Town of:

School:

Property Address:

Freedom

220 Rte 243

Cuba-Rush Cent



* For Fiscal Year 01/01/2017 to 12/31/2017

* Warrant Date 01/01/2017

Bill No. Sequence No. Page No.

000925 946

1 of 1

MAKE CHECKS PAYABLE TO:

Freedom Tax Collector 1188 Eagle Street POB 89 Sandusky, NY 14133

716-492-0961 ext 1

TO PAY IN PERSON

1188 Eagle St Mon 9:00AM-1PM Wed noon-3PM (Jan only) Thurs 12-3PM (Jan only) & 6-8 Fri 9:00AM-1PM

Sat 9:00AM - Noon

Nichols Douglas A Nichols Betty

144 Rte. 243

Farmersville StatioonNY 14060

SWIS S/B/L ADDRESS & LEGAL DESCRIPTION & CK DIGIT

23.002-2-9.2 044200 Address: 144 NYS Rte. 243

Town of: Freedom

Cuba-Rush Cent School: NYS Tax & Finance School District Code:

210 - 1 Family Res Roll Sect. 1

75,300

100.00

75,300

Parcel Acreage: 2.55

Account No.

Estimated State Aid:

Bank Code

CNTY 21,300,484

TOWN 92,000

PROPERTY TAXPAYER'S BILL OF RIGHTS

The Total Assessed Value of this property is:

The Uniform Percentage of Value used to establish assessments in your municipality was:

The assessor estimates the Full Market Value of this property as of July 1, 2015 was:

If you feel your assessment is too high, you have the right to seek a reduction in the future. For further information, please talk to your assessor or go to www.cattco.org/real_property. Please note that the period for filing complaints

on the above assessment has passed.

For more information, call your assessor at 716/492-0961

Value Tax Purpose Full Value Estimate Value Exemption Exemption Tax Purpose Full Value Estimate

PROPERTY TAXES	<u>S</u>		% Change From	Taxable Assessed Value or Units	Rates per \$1000		
Taxing Purpose		Total Tax Levy	Prior Year		or per Unit	Tax Amount	
County Tax - 2017		54,596,538	2.2	75,300.00	12.854959	967.98	
Town Tax - 2017		486,474	0.5	75,300.00	4.152014	312.65	
Famersville Fire	TOTAL	18,920	-6.8	75,300.00	.922197	69.44	
If 65 or over, and this is your primary residence, you may be							
eligible for a Sr. Citiz	eligible for a Sr. Citizen exemption. You must apply by 3/1.						

Property description(s): 01 06 03

Penalty/Interest	Amount	<u> 1 otai Due</u>
0.00	1,350.07	1,350.07
13.50	1,350.07	1,363.57
27.00	1,350.07	1,377.07
	0.00 13.50	0.00 1,350.07 13.50 1,350.07

TOTAL TAXES DUE

\$1,350.07

Apply For Third Party Notification By: 12/15/2017

CHECK BOX [] AND RETURN ENTIRE BILL FOR RECEIPT

Bill No. 000925 2017 TOWN & COUNTY TAXES 044200 23.002-2-9.2 RECEIVER'S STUB Freedom Town of: **Bank Code** Pay By: 01/31/2017 0.00 1.350.07 1.350.07 School: Cuba-Rush Cent 02/28/2017 13.50 1,350.07 1,363.57 Property Address: 144 NYS Rte. 243 TOTAL TAXES DUE 03/31/2017 27.00 1,350.07 1,377.07 \$1,350.07

Nichols Douglas A Nichols Betty 144 Rte. 243

Farmersville StatioonNY 14060



* For Fiscal Year 01/01/2017 to 12/31/2017

* Warrant Date 01/01/2017

Bill No. Sequence No.

000926

947

Page No. 1 of 1

MAKE CHECKS PAYABLE TO:

Freedom Tax Collector 1188 Eagle Street POB 89 Sandusky, NY 14133

716-492-0961 ext 1

TO PAY IN PERSON

Sat 9:00AM - Noon

1188 Eagle St Mon 9:00AM-1PM Wed noon-3PM (Jan only) Thurs 12-3PM (Jan only) & 6-8 Fri 9:00AM-1PM

Niclo Victor J Niclo Debra J 11449 Nys Rte 98 Freedom, NY 14065

SWIS S/B/L ADDRESS & LEGAL DESCRIPTION & CK DIGIT

14.005-2-3 044200 Address: 11449 Rte 98 Town of: Freedom

School: Yorkshire/pioneer

NYS Tax & Finance School District Code:

89,200

100.00

89,200

210 - 1 Family Res Roll Sect. 1 **Parcel Dimensions:** 93.90 X 160.30

Account No. 0547 **Bank Code** 017

Estimated State Aid:

CNTY 21,300,484

TOWN 92,000

PROPERTY TAXPAYER'S BILL OF RIGHTS

The Total Assessed Value of this property is:

For more information, call your assessor at 716/492-0961

The Uniform Percentage of Value used to establish assessments in your municipality was: The assessor estimates the Full Market Value of this property as of July 1, 2015 was:

If you feel your assessment is too high, you have the right to seek a reduction in the future. For further information, please talk to your assessor or go to www.cattco.org/real_property. Please note that the period for filing complaints on the above assessment has passed.

Value Tax Purpose Full Value Estimate Value Exemption Exemption Tax Purpose Full Value Estimate

PROPERTY TAX	ES		% Change From	Taxable Assessed Value or Units	Rates per \$1000	
Taxing Purpose		Total Tax Levy	Prior Year	Tunusci i zisesseu Vuitue or einius	or per Unit	Tax Amount
County Tax - 2017		54,596,538	2.2	89,200.00	12.854959	1,146.66
Town Tax - 2017		486,474	0.5	89,200.00	4.152014	370.36
Arcade Fire	TOTAL	45,669	-13.8	89,200.00	.542396	48.38
Light	TOTAL	2,500	0.0	89,200.00	.249813	22.28
If 65 or over, and this is your primary residence, you may be						
eligible for a Sr. Citizen exemption. You must apply by 3/1.						

Property description(s): 38 06 03

Penalty/Interest	Amount	<u> 1 otal Due</u>
0.00	1,587.68	1,587.68
15.88	1,587.68	1,603.56
31.75	1,587.68	1,619.43
	0.00 15.88	0.00 1,587.68 15.88 1,587.68

TOTAL TAXES DUE

\$1,587.68

Apply For Third Party Notification By: 12/15/2017

CHECK BOX [] AND RETURN ENTIRE BILL FOR RECEIPT

Bill No. 000926 2017 TOWN & COUNTY TAXES 044200 RECEIVER'S STUB 14.005-2-3 Town of: Freedom Pay By: 01/31/2017 Bank Code 017 0.00 1.587.68 1.587.68 School: Yorkshire/pioneer 02/28/2017 15.88 1,587.68 1,603.56 Property Address: 11449 Rte 98 TOTAL TAXES DUE 03/31/2017 31.75 1,587.68 1,619.43 \$1,587.68

Niclo Victor J Niclo Debra J 11449 Nys Rte 98 Freedom, NY 14065



* For Fiscal Year 01/01/2017 to 12/31/2017

* Warrant Date 01/01/2017

Bill No. Sequence No.

Page No.

MAKE CHECKS PAYABLE TO:

Freedom Tax Collector 1188 Eagle Street POB 89 Sandusky, NY 14133

716-492-0961 ext 1

TO PAY IN PERSON

Sat 9:00AM - Noon

1188 Eagle St Mon 9:00AM-1PM Wed noon-3PM (Jan only) Thurs 12-3PM (Jan only) & 6-8 Fri 9:00AM-1PM

Noel Ronald Noel Penny 495 Freedom Rd Freedom, NY 14065

SWIS S/B/L ADDRESS & LEGAL DESCRIPTION & CK DIGIT

044200 14.002-3-6.3 Address: 495 Freedom Rd Freedom

School: Yorkshire/pioneer

NYS Tax & Finance School District Code:

105,600

100.00

105,600

210 - 1 Family Res **Roll Sect.** 1 **Parcel Dimensions:** 125.00 X 286.00

Account No. 1194

Bank Code

Estimated State Aid:

CNTY 21,300,484

TOWN 92,000

PROPERTY TAXPAYER'S BILL OF RIGHTS

The Total Assessed Value of this property is:

The **Uniform Percentage of Value** used to establish assessments in your municipality was: The assessor estimates the **Full Market Value** of this property **as of July 1, 2015 was:**

If you feel your assessment is too high, you have the right to seek a reduction in the future. For further information, please talk to your assessor or go to www.cattco.org/real_property. Please note that the period for filing complaints on the charge agreement has pessed

on the above assessment has passed.

For more information, call your assessor at 716/492-0961

<u>Exemption</u> <u>Value Tax Purpose</u> <u>Full Value Estimate</u> <u>Exemption</u> <u>Value Tax Purpose</u> <u>Full Value Estimate</u>

PROPERTY TAXE	<u>S</u>		% Change From	Taxable Assessed Value or Units	Rates per \$1000		
Taxing Purpose		Total Tax Levy	Prior Year	Tunus Tabbesseu Vuide 62 Cinus	or per Unit	Tax Amount	
County Tax - 2017		54,596,538	2.2	105,600.00	12.854959	1,357.48	
Town Tax - 2017		486,474	0.5	105,600.00	4.152014	438.45	
Arcade Fire	TOTAL	45,669	-13.8	105,600.00	.542396	57.28	
If 65 or over, and this is your primary residence, you may be							
eligible for a Sr. Citi	eligible for a Sr. Citizen exemption. You must apply by 3/1.						

Property description(s): 13 06 03

PENALTY SCHEDULE	Penaity/Interest	<u>Amount</u>	Total Due
Due By: 01/31/2017	0.00	1,853.21	1,853.21
02/28/2017	18.53	1,853.21	1,871.74
03/31/2017	37.06	1,853.21	1,890.27

TOTAL TAXES DUE

\$1,853.21

Apply For Third Party Notification By: 12/15/2017

Taxes paid by _____CA CF

CHECK BOX [] AND RETURN ENTIRE BILL FOR RECEIPT

Bill No. 000927 2017 TOWN & COUNTY TAXES 044200 14.002-3-6.3 RECEIVER'S STUB Town of: Freedom Pay By: 01/31/2017 **Bank Code** 0.00 1.853.21 1.853.21 School: Yorkshire/pioneer 02/28/2017 18.53 1,853.21 1,871.74 495 Freedom Rd Property Address: TOTAL TAXES DUE 03/31/2017 37.06 1,853.21 1,890.27 \$1,853.21

Noel Ronald Noel Penny 495 Freedom Rd Freedom, NY 14065



* For Fiscal Year 01/01/2017 to 12/31/2017

* Warrant Date 01/01/2017

Bill No. Sequence No.

000928 949

Page No.

1 of 1

MAKE CHECKS PAYABLE TO:

Freedom Tax Collector 1188 Eagle Street POB 89 Sandusky, NY 14133

716-492-0961 ext 1

TO PAY IN PERSON

Sat 9:00AM - Noon

1188 Eagle St Mon 9:00AM-1PM Wed noon-3PM (Jan only) Thurs 12-3PM (Jan only) & 6-8 Fri 9:00AM-1PM

Noeson Paul E Noeson Rolinda L 11675 Rte 98 Freedom, NY 14065

SWIS S/B/L ADDRESS & LEGAL DESCRIPTION & CK DIGIT

6.003-2-9.2 044200 Address: 11675 Rte 98 Town of: Freedom

Yorkshire/pioneer School:

NYS Tax & Finance School District Code:

110,100

100.00

110,100

210 - 1 Family Res Roll Sect. 1 **Parcel Dimensions:** 100.00 X 200.00

Account No. 0758 **Bank Code** 017

Estimated State Aid:

CNTY 21,300,484

TOWN 92,000

PROPERTY TAXPAYER'S BILL OF RIGHTS

The Total Assessed Value of this property is:

The Uniform Percentage of Value used to establish assessments in your municipality was: The assessor estimates the Full Market Value of this property as of July 1, 2015 was:

If you feel your assessment is too high, you have the right to seek a reduction in the future. For further information, please talk to your assessor or go to www.cattco.org/real_property. Please note that the period for filing complaints on the above assessment has passed.

For more information, call your assessor at 716/492-0961

Value Tax Purpose Full Value Estimate Value Exemption Exemption Tax Purpose Full Value Estimate

PROPERTY TAXE Taxing Purpose	<u>S</u>	Total Tax Levy	% Change From Prior Year	Taxable Assessed Value or Units	Rates per \$1000 or per Unit	Tax Amount
					<u></u>	
County Tax - 2017		54,596,538	2.2	110,100.00	12.854959	1,415.33
Town Tax - 2017		486,474	0.5	110,100.00	4.152014	457.14
Arcade Fire	TOTAL	45,669	-13.8	110,100.00	.542396	59.72
Light	TOTAL	2,500	0.0	110,100.00	.249813	27.50
If 65 or over, and this is your primary residence, you may be						
eligible for a Sr. Citizen exemption. You must apply by 3/1.						

Property description(s): 07 06 04

PENALTY SCHEDULE	renaity/interest	Amount	1 otai Due
Due By: 01/31/2017	0.00	1,959.69	1,959.69
02/28/2017	19.60	1,959.69	1,979.29
03/31/2017	39.19	1,959.69	1,998.88

TOTAL TAXES DUE

\$1,959.69

Apply For Third Party Notification By: 12/15/2017

CHECK BOX [] AND RETURN ENTIRE BILL FOR RECEIPT

Bill No. 000928 2017 TOWN & COUNTY TAXES 044200 RECEIVER'S STUB 6.003-2-9.2 Town of: Freedom Pay By: 01/31/2017 Bank Code 017 0.00 1,959.69 1,959.69 School: Yorkshire/pioneer 02/28/2017 19.60 1,959.69 1,979.29 Property Address: 11675 Rte 98 TOTAL TAXES DUE 03/31/2017 39.19 1,959.69 1,998.88 \$1,959.69

Noeson Paul E Noeson Rolinda L 11675 Rte 98 Freedom, NY 14065



* For Fiscal Year 01/01/2017 to 12/31/2017

* Warrant Date 01/01/2017

Bill No. Sequence No.

000929

950

Page No. 1 of 1

MAKE CHECKS PAYABLE TO:

Freedom Tax Collector 1188 Eagle Street POB 89 Sandusky, NY 14133

716-492-0961 ext 1

TO PAY IN PERSON

1188 Eagle St Mon 9:00AM-1PM Wed noon-3PM (Jan only) Thurs 12-3PM (Jan only) & 6-8

Fri 9:00AM-1PM Sat 9:00AM - Noon

Noeson Ronald Noeson Lynette

10888 Brown School House Rd

Freedom, NY 14065

SWIS S/B/L ADDRESS & LEGAL DESCRIPTION & CK DIGIT

13.004-1-4.10 044200

Address: Brown School House Rd

Town of: Freedom

School: Yorkshire/pioneer

NYS Tax & Finance School District Code:

314 - Rural vac<10 Roll Sect. 1

4.50

Parcel Acreage: Account No.

Bank Code

CNTY 21,300,484 **Estimated State Aid:** 14.000

100.00

14.000

TOWN 92,000

PROPERTY TAXPAYER'S BILL OF RIGHTS

The Total Assessed Value of this property is:

The Uniform Percentage of Value used to establish assessments in your municipality was:

The assessor estimates the Full Market Value of this property as of July 1, 2015 was:

If you feel your assessment is too high, you have the right to seek a reduction in the future. For further information, please talk to your assessor or go to www.cattco.org/real_property. Please note that the period for filing complaints on the above assessment has passed.

For more information, call your assessor at 716/492-0961

Value Tax Purpose Full Value Estimate Value Exemption Exemption Tax Purpose Full Value Estimate

PROPERTY TAXES Taxing Purpose	<u>i</u>	Total Tax Levy	% Change From <u>Prior Year</u>	Taxable Assessed Value or Units	Rates per \$1000 or per Unit	Tax Amount
County Tax - 2017		54,596,538	2.2	14,000.00	12.854959	179.97
Town Tax - 2017		486,474	0.5	14,000.00	4.152014	58.13
Arcade Fire	TOTAL	45,669	-13.8	14,000.00	.542396	7.59
If 65 or over, and this is your primary residence, you may be						
eligible for a Sr. Citizen exemption. You must apply by 3/1.						

Property description(s): 12 06 04 Ff 1055.00

Penaity/Interest	Amount	<u> 1 otal Due</u>
0.00	245.69	245.69
2.46	245.69	248.15
4.91	245.69	250.60
	0.00 2.46	0.00 245.69 2.46 245.69

TOTAL TAXES DUE

\$245.69

Apply For Third Party Notification By: 12/15/2017

CHECK BOX [] AND RETURN ENTIRE BILL FOR RECEIPT

Bill No. 000929 2017 TOWN & COUNTY TAXES 044200 13.004-1-4.10 RECEIVER'S STUB Town of: Freedom Pay By: 01/31/2017 **Bank Code** 0.00 245.69 245.69 School: Yorkshire/pioneer 02/28/2017 2.46 245.69 248.15 Property Address: Brown School House Rd TOTAL TAXES DUE 03/31/2017 4.91 245.69 250.60 \$245.69

Noeson Ronald Noeson Lynette 10888 Brown School House Rd Freedom, NY 14065



* For Fiscal Year 01/01/2017 to 12/31/2017

* Warrant Date 01/01/2017

Bill No. Sequence No.

000930 951

Page No. 1 of 1

MAKE CHECKS PAYABLE TO:

Freedom Tax Collector 1188 Eagle Street POB 89 Sandusky, NY 14133

716-492-0961 ext 1

TO PAY IN PERSON

1188 Eagle St Mon 9:00AM-1PM Wed noon-3PM (Jan only) Thurs 12-3PM (Jan only) & 6-8

Fri 9:00AM-1PM Sat 9:00AM - Noon

Noeson Ronald E Noeson Lynette I.

10888 Brown Schoolhouse Rd

Freedom, NY 14065

SWIS S/B/L ADDRESS & LEGAL DESCRIPTION & CK DIGIT

13.004-1-4.8 044200

Address: 10888 Brown School House Rd

Town of: Freedom

School: Yorkshire/pioneer

NYS Tax & Finance School District Code:

210 - 1 Family Res Roll Sect. 1

Parcel Acreage: 4.80

Account No.

Bank Code

CNTY 21,300,484 **Estimated State Aid:**

157,000

100.00

157,000

TOWN 92,000

PROPERTY TAXPAYER'S BILL OF RIGHTS

The Total Assessed Value of this property is:

The Uniform Percentage of Value used to establish assessments in your municipality was: The assessor estimates the Full Market Value of this property as of July 1, 2015 was:

If you feel your assessment is too high, you have the right to seek a reduction in the future. For further information, please talk to your assessor or go to www.cattco.org/real_property. Please note that the period for filing complaints on the above assessment has passed.

Value Tax Purpose Full Value Estimate Value Exemption Exemption Tax Purpose Full Value Estimate

PROPERTY TAX Taxing Purpose	<u>ES</u>	Total Tax Levy	% Change From <u>Prior Year</u>	Taxable Assessed Value or Units	Rates per \$1000 or per Unit	Tax Amount
County Tax - 2017		54,596,538	2.2	157,000.00	12.854959	2,018.23
Town Tax - 2017		486,474	0.5	157,000.00	4.152014	651.87
Arcade Fire	TOTAL	45,669	-13.8	157,000.00	.542396	85.16
If 65 or over, and this is your primary residence, you may be						
eligible for a Sr. Citizen exemption. You must apply by 3/1.						
For more information	on, call your ass	essor at 716/492-0961				

Property description(s): 12 06 04

Ff 393.00

PENALTY SCHEDULE	Penalty/Interest	Amount	Total Due	
Due By: 01/31/2017	0.00	2,755.26	2,755.26	
02/28/2017	27.55	2,755.26	2,782.81	
03/31/2017	55.11	2,755.26	2,810.37	

TOTAL TAXES DUE

\$2,755.26

Apply For Third Party Notification By: 12/15/2017

CHECK BOX [] AND RETURN ENTIRE BILL FOR RECEIPT

2017 TOWN & COUNTY TAXES RECEIVER'S STUB

2,755.26

000930 044200 13.004-1-4.8

Bank Code

Bill No.

School: Yorkshire/pioneer Property Address: 10888 Brown School House Rd

Freedom

Pay By: 01/31/2017 0.00 2,755.26 02/28/2017 27.55 2,755.26 2,782.81 03/31/2017 55.11 2,755.26 2,810.37

TOTAL TAXES DUE \$2,755.26

Noeson Ronald E Noeson Lynette I. 10888 Brown Schoolhouse Rd Freedom, NY 14065

Town of:



* For Fiscal Year 01/01/2017 to 12/31/2017

* Warrant Date 01/01/2017

Bill No. Sequence No.

000931 952

Page No. 1 of 1

MAKE CHECKS PAYABLE TO:

Freedom Tax Collector 1188 Eagle Street POB 89 Sandusky, NY 14133

716-492-0961 ext 1

TO PAY IN PERSON

1188 Eagle St Mon 9:00AM-1PM Wed noon-3PM (Jan only) Thurs 12-3PM (Jan only) & 6-8

Fri 9:00AM-1PM Sat 9:00AM - Noon

North David R North Marsha A 1306 Cross Rd Freedom, NY 14065 SWIS S/B/L ADDRESS & LEGAL DESCRIPTION & CK DIGIT

14.003-1-17.1 044200 Address: 1306 Cross Rd Town of: Freedom

School: Yorkshire/pioneer

NYS Tax & Finance School District Code:

240 - Rural res Roll Sect. 1 Parcel Acreage: 13.35

Account No.

Bank Code

CNTY 21,300,484 **Estimated State Aid:**

150,100

100.00

150,100

TOWN 92,000

PROPERTY TAXPAYER'S BILL OF RIGHTS

The Total Assessed Value of this property is:

The Uniform Percentage of Value used to establish assessments in your municipality was: The assessor estimates the Full Market Value of this property as of July 1, 2015 was:

If you feel your assessment is too high, you have the right to seek a reduction in the future. For further information, please talk to your assessor or go to www.cattco.org/real_property. Please note that the period for filing complaints on the above assessment has passed.

Value Tax Purpose Full Value Estimate Value Exemption Exemption Tax Purpose Full Value Estimate

PROPERTY TAXES	<u>S</u>		% Change From	Taxable Assessed Value or Units	Rates per \$1000	
Taxing Purpose		Total Tax Levy	Prior Year		or per Unit	Tax Amount
County Tax - 2017		54,596,538	2.2	150,100.00	12.854959	1,929.53
Town Tax - 2017		486,474	0.5	150,100.00	4.152014	623.22
Famersville Fire	TOTAL	18,920	-6.8	150,100.00	.922197	138.42
If 65 or over, and this is your primary residence, you may be						
eligible for a Sr. Citizen exemption. You must apply by 3/1.						
For more information, call your assessor at 716/492-0961						

Property description(s): 35 06 03

SCHEDULE	renaity/interest	Amount	Total Due
01/31/2017	0.00	2,691.17	2,691.17
02/28/2017	26.91	2,691.17	2,718.08
03/31/2017	53.82	2,691.17	2,744.99
	01/31/2017 02/28/2017	01/31/2017 0.00 02/28/2017 26.91	01/31/2017 0.00 2,691.17 02/28/2017 26.91 2,691.17

TOTAL TAXES DUE

\$2,691.17

Apply For Third Party Notification By: 12/15/2017

CHECK BOX [] AND RETURN ENTIRE BILL FOR RECEIPT

Bill No. 000931 2017 TOWN & COUNTY TAXES 044200 14.003-1-17.1 RECEIVER'S STUB Town of: Freedom Pay By: 01/31/2017 **Bank Code** 0.00 2.691.17 2,691.17 School: Yorkshire/pioneer 02/28/2017 26.91 2,691.17 2,718.08 Property Address: 1306 Cross Rd TOTAL TAXES DUE 2,691.17 2,744.99 03/31/2017 53.82 \$2,691.17

North David R North Marsha A 1306 Cross Rd Freedom, NY 14065



* For Fiscal Year 01/01/2017 to 12/31/2017

* Warrant Date 01/01/2017

Bill No. Sequence No.

000932

Roll Sect. 1

Page No.

953 1 of 1

MAKE CHECKS PAYABLE TO:

Freedom Tax Collector 1188 Eagle Street POB 89 Sandusky, NY 14133

716-492-0961 ext 1

TO PAY IN PERSON

1188 Eagle St Mon 9:00AM-1PM Wed noon-3PM (Jan only) Thurs 12-3PM (Jan only) & 6-8 Fri 9:00AM-1PM

Sat 9:00AM - Noon

Northrup John Holmes Wayne A 11561 Rte 98 PO Box 64 Freedom, NY 14065

SWIS S/B/L ADDRESS & LEGAL DESCRIPTION & CK DIGIT

14.005-1-2 044200 Address: 11561 Rte 98 Town of: Freedom

School: Yorkshire/pioneer

NYS Tax & Finance School District Code:

84,200

210 - 1 Family Res Parcel Acreage: 1.99 Account No.

Bank Code

Estimated State Aid:

CNTY 21,300,484

TOWN 92,000

PROPERTY TAXPAYER'S BILL OF RIGHTS

The Total Assessed Value of this property is:

The Uniform Percentage of Value used to establish assessments in your municipality was: 100.00 The assessor estimates the Full Market Value of this property as of July 1, 2015 was: 84,200

If you feel your assessment is too high, you have the right to seek a reduction in the future. For further information, please talk to your assessor or go to www.cattco.org/real_property. Please note that the period for filing complaints

on the above assessment has passed.

For more information, call your assessor at 716/492-0961

Exemption	Value <u>Tax Purpose</u> <u>Full Value Estima</u>	te <u>Exemption</u>	<u>Value</u> <u>Tax Purpose</u>	Full Value Estimate
Vetwar Cts	12.000 CO/TOWN/SCH 12.000			

PROPERTY TAX	<u>ES</u>	T-4-1 T I	% Change From	Taxable Assessed Value or Units	Rates per \$1000	T A
Taxing Purpose		Total Tax Levy	<u>Prior Year</u>		<u>or per Unit</u>	Tax Amount
County Tax - 2017		54,596,538	2.2	72,200.00	12.854959	928.13
Town Tax - 2017		486,474	0.5	72,200.00	4.152014	299.78
Arcade Fire	TOTAL	45,669	-13.8	84,200.00	.542396	45.67
Light	TOTAL	2,500	0.0	84,200.00	.249813	21.03
If 65 or over, and this is your primary residence, you may be						
eligible for a Sr. Cit	tizen exemption.	You must apply by 3/1.				

Property description(s): 06/38/39 06 03

renaity/interest	Amount	1 otal Due	
0.00	1,294.61	1,294.61	_
12.95	1,294.61	1,307.56	
25.89	1,294.61	1,320.50	
	0.00 12.95	0.00 1,294.61 12.95 1,294.61	0.00 1,294.61 1,294.61 12.95 1,294.61 1,307.56

TOTAL TAXES DUE

\$1,294.61

Apply For Third Party Notification By: 12/15/2017

CHECK BOX [] AND RETURN ENTIRE BILL FOR RECEIPT

Bill No. 000932 2017 TOWN & COUNTY TAXES 044200 RECEIVER'S STUB 14.005-1-2 Town of: Freedom Pay By: 01/31/2017 **Bank Code** 0.00 1.294.61 1,294.61 School: Yorkshire/pioneer 02/28/2017 12.95 1,294.61 1,307.56 Property Address: 11561 Rte 98 TOTAL TAXES DUE 03/31/2017 25.89 1,294.61 1,320.50 \$1,294.61

Northrup John Holmes Wayne A 11561 Rte 98 PO Box 64 Freedom, NY 14065



* For Fiscal Year 01/01/2017 to 12/31/2017

* Warrant Date 01/01/2017

Bill No. Sequence No.

Page No.

000933

954 1 of 1

MAKE CHECKS PAYABLE TO:

Freedom Tax Collector 1188 Eagle Street POB 89 Sandusky, NY 14133

716-492-0961 ext 1

TO PAY IN PERSON

Sat 9:00AM - Noon

1188 Eagle St Mon 9:00AM-1PM Wed noon-3PM (Jan only) Thurs 12-3PM (Jan only) & 6-8 Fri 9:00AM-1PM

Norton Donald 11553 NYS Rte 98 Freedom, NY 14065

SWIS S/B/L ADDRESS & LEGAL DESCRIPTION & CK DIGIT

14.005-1-3 044200 Address: 11553 Rte 98 Town of: Freedom

School: Yorkshire/pioneer

NYS Tax & Finance School District Code:

270 - Mfg housing Roll Sect. 1 Parcel Acreage: 1.03

20,500

100.00

20,500

Account No.

Bank Code

Estimated State Aid:

CNTY 21,300,484

TOWN 92,000

PROPERTY TAXPAYER'S BILL OF RIGHTS

The Total Assessed Value of this property is:

For more information, call your assessor at 716/492-0961

The Uniform Percentage of Value used to establish assessments in your municipality was: The assessor estimates the Full Market Value of this property as of July 1, 2015 was:

If you feel your assessment is too high, you have the right to seek a reduction in the future. For further information, please talk to your assessor or go to www.cattco.org/real_property. Please note that the period for filing complaints on the above assessment has passed.

Value Tax Purpose Full Value Estimate Value Exemption Exemption Tax Purpose Full Value Estimate

PROPERTY TAXES Taxing Purpose	<u>S</u>	Total Tax Levy	% Change From <u>Prior Year</u>	Taxable Assessed Value or Units	Rates per \$1000 or per Unit	Tax Amount
County Tax - 2017		54,596,538	2.2	20,500.00	12.854959	263.53
Town Tax - 2017		486,474	0.5	20,500.00	4.152014	85.12
School Relevy						304.69
Arcade Fire	TOTAL	45,669	-13.8	20,500.00	.542396	11.12
Light	TOTAL	2,500	0.0	20,500.00	.249813	5.12
If 65 or over, and this is your primary residence, you may be						
eligible for a Sr. Citiz	en exemption.	You must apply by 3/1.				

Property description(s): 06/38 06 03

PENALTY SCHEDULE	Penaity/Interest	<u>Amount</u>	Total Due
Due By: 01/31/2017	0.00	669.58	669.58
02/28/2017	6.70	669.58	676.28
03/31/2017	13.39	669.58	682.97

TOTAL TAXES DUE

\$669.58

Apply For Third Party Notification By: 12/15/2017

CHECK BOX [] AND RETURN ENTIRE BILL FOR RECEIPT

Bill No. 000933 2017 TOWN & COUNTY TAXES RECEIVER'S STUB 044200 14.005-1-3 Town of: Freedom Pay By: 01/31/2017 **Bank Code** 0.00 669.58 669.58 School: Yorkshire/pioneer 02/28/2017 6.70 669.58 676.28 11553 Rte 98 Property Address: TOTAL TAXES DUE 03/31/2017 13.39 669.58 682.97 \$669.58

Norton Donald 11553 NYS Rte 98 Freedom, NY 14065



* For Fiscal Year 01/01/2017 to 12/31/2017

* Warrant Date 01/01/2017

Bill No. Sequence No.

000934 955

Page No. 1 of 1

MAKE CHECKS PAYABLE TO:

Freedom Tax Collector 1188 Eagle Street POB 89 Sandusky, NY 14133

716-492-0961 ext 1

TO PAY IN PERSON

1188 Eagle St Mon 9:00AM-1PM Wed noon-3PM (Jan only) Thurs 12-3PM (Jan only) & 6-8 Fri 9:00AM-1PM Sat 9:00AM - Noon

Norton Donald E 11553 Rte 98 Freedom, NY 14065

SWIS S/B/L ADDRESS & LEGAL DESCRIPTION & CK DIGIT

14.001-2-1.4 044200 Address: 11546 Rte 98 Town of: Freedom

School: Yorkshire/pioneer

NYS Tax & Finance School District Code: 314 - Rural vac<10 Roll Sect. 1

5,000

100.00

Parcel Dimensions: 45.00 X 470.00

Account No. 1587

Bank Code

Estimated State Aid:

CNTY 21,300,484

TOWN 92,000

PROPERTY TAXPAYER'S BILL OF RIGHTS

The Total Assessed Value of this property is:

The Uniform Percentage of Value used to establish assessments in your municipality was: The assessor estimates the Full Market Value of this property as of July 1, 2015 was:

5,000 If you feel your assessment is too high, you have the right to seek a reduction in the future. For further information, please talk to your assessor or go to www.cattco.org/real_property. Please note that the period for filing complaints

on the above assessment has passed.

For more information, call your assessor at 716/492-0961

Value Tax Purpose Full Value Estimate Value Exemption Exemption Tax Purpose Full Value Estimate

PROPERTY TAX Taxing Purpose	<u>ES</u>	Total Tax Levy	% Change From <u>Prior Year</u>	Taxable Assessed Value or Units	Rates per \$1000 or per Unit	Tax Amount
County Tax - 2017		54,596,538	2.2	5,000.00	12.854959	64.27
Town Tax - 2017		486,474	0.5	5,000.00	4.152014	20.76
School Relevy						74.31
Arcade Fire	TOTAL	45,669	-13.8	5,000.00	.542396	2.71
Light	TOTAL	2,500	0.0	5,000.00	.249813	1.25
If 65 or over, and th	is is your prima	ry residence, you may be				
eligible for a Sr. Cit	izen exemption.	You must apply by 3/1.				

Property description(s): 38 06 03

PENALTY SCHEDULE	renaity/interest	Amount	1 otal Due
Due By: 01/31/2017	0.00	163.30	163.30
02/28/2017	1.63	163.30	164.93
03/31/2017	3.27	163.30	166.57

TOTAL TAXES DUE

\$163.30

Apply For Third Party Notification By: 12/15/2017

CHECK BOX [] AND RETURN ENTIRE BILL FOR RECEIPT

Bill No. 000934 2017 TOWN & COUNTY TAXES 044200 14.001-2-1.4 RECEIVER'S STUB Town of: Freedom Pay By: 01/31/2017 Bank Code 0.00 163.30 163.30 School: Yorkshire/pioneer 02/28/2017 1.63 163.30 164.93 Property Address: 11546 Rte 98 TOTAL TAXES DUE 03/31/2017 163.30 166.57 3.27 \$163.30

Norton Donald E 11553 Rte 98 Freedom, NY 14065



* For Fiscal Year 01/01/2017 to 12/31/2017

* Warrant Date 01/01/2017

Bill No. Sequence No.

000935 956

1 of 1

Page No.

MAKE CHECKS PAYABLE TO:

Freedom Tax Collector 1188 Eagle Street POB 89 Sandusky, NY 14133

716-492-0961 ext 1

TO PAY IN PERSON

1188 Eagle St Mon 9:00AM-1PM Wed noon-3PM (Jan only) Thurs 12-3PM (Jan only) & 6-8 Fri 9:00AM-1PM

Sat 9:00AM - Noon

O'Connell Jonathan O'Connell Keri J. 11739 Sparks Rd Freedom, NY 14065 SWIS S/B/L ADDRESS & LEGAL DESCRIPTION & CK DIGIT

6.003-1-10 044200

Address: 11739 Sparks Rd

Town of: Freedom

School: Yorkshire/pioneer

NYS Tax & Finance School District Code:

210 - 1 Family Res Roll Sect. 1

7.60

Parcel Acreage: Account No.

Bank Code

CNTY 21,300,484 **Estimated State Aid:**

89,400

100.00

89,400

TOWN 92,000

PROPERTY TAXPAYER'S BILL OF RIGHTS

The Total Assessed Value of this property is:

The Uniform Percentage of Value used to establish assessments in your municipality was: The assessor estimates the Full Market Value of this property as of July 1, 2015 was:

If you feel your assessment is too high, you have the right to seek a reduction in the future. For further information, please talk to your assessor or go to www.cattco.org/real_property. Please note that the period for filing complaints on the above assessment has passed.

Value Tax Purpose Full Value Estimate Value Exemption Exemption Tax Purpose Full Value Estimate

PROPERTY TAXE	E <u>S</u>		% Change From	Taxable Assessed Value or Units	Rates per \$1000	
Taxing Purpose		Total Tax Levy	Prior Year	Tunusci i zisesseu Vuitue or einius	or per Unit	Tax Amount
County Tax - 2017		54,596,538	2.2	89,400.00	12.854959	1,149.23
Town Tax - 2017		486,474	0.5	89,400.00	4.152014	371.19
Arcade Fire	TOTAL	45,669	-13.8	89,400.00	.542396	48.49
If 65 or over, and this is your primary residence, you may be						
eligible for a Sr. Citizen exemption. You must apply by 3/1.						
For more informatio	n, call your ass	essor at 716/492-0961				

Property description(s): 07 06 04

PENALTY SCHEDULE	renaity/interest	Amount	<u> 1 otai Due</u>
Due By: 01/31/2017	0.00	1,568.91	1,568.91
02/28/2017	15.69	1,568.91	1,584.60
03/31/2017	31.38	1,568.91	1,600.29

TOTAL TAXES DUE

\$1,568.91

Apply For Third Party Notification By: 12/15/2017

CHECK BOX [] AND RETURN ENTIRE BILL FOR RECEIPT

Bill No. 000935 2017 TOWN & COUNTY TAXES 044200 RECEIVER'S STUB 6.003-1-10 Town of: Freedom Pay By: 01/31/2017 **Bank Code** 0.00 1.568.91 1,568.91 School: Yorkshire/pioneer 02/28/2017 15.69 1,568.91 1,584.60 Property Address: TOTAL TAXES DUE 11739 Sparks Rd 03/31/2017 31.38 1,568.91 1,600.29 \$1,568.91

O'Connell Jonathan O'Connell Keri J. 11739 Sparks Rd Freedom, NY 14065



* For Fiscal Year 01/01/2017 to 12/31/2017

* Warrant Date 01/01/2017

Bill No. Sequence No. Page No.

000936 957

1 of 1

MAKE CHECKS PAYABLE TO:

Freedom Tax Collector 1188 Eagle Street POB 89 Sandusky, NY 14133

716-492-0961 ext 1

TO PAY IN PERSON

1188 Eagle St Mon 9:00AM-1PM Wed noon-3PM (Jan only) Thurs 12-3PM (Jan only) & 6-8 Fri 9:00AM-1PM

Sat 9:00AM - Noon

O'Connell Shane M

11884 Brown School House Rd

Freedom, NY 14065

SWIS S/B/L ADDRESS & LEGAL DESCRIPTION & CK DIGIT

6.003-1-34.1 044200

Address: 11884 Brown School House Rd

Town of: Freedom

School: Yorkshire/pioneer

NYS Tax & Finance School District Code:

210 - 1 Family Res Roll Sect. 1

Parcel Acreage: 4.05

Account No.

Bank Code

CNTY 21,300,484 **Estimated State Aid:**

95,200

100.00

95,200

TOWN 92,000

PROPERTY TAXPAYER'S BILL OF RIGHTS

The Total Assessed Value of this property is:

The Uniform Percentage of Value used to establish assessments in your municipality was:

The assessor estimates the Full Market Value of this property as of July 1, 2015 was:

If you feel your assessment is too high, you have the right to seek a reduction in the future. For further information, please talk to your assessor or go to www.cattco.org/real_property. Please note that the period for filing complaints on the above assessment has passed.

For more information, call your assessor at 716/492-0961

Value Tax Purpose Full Value Estimate Value Exemption Exemption Tax Purpose Full Value Estimate

PROPERTY TAXES Taxing Purpose	<u>Total Tax Levy</u>	% Change From <u>Prior Year</u>	Taxable Assessed Value or Units	Rates per \$1000 or per Unit	Tax Amount		
County Tax - 2017	54,596,538	2.2	95,200.00	12.854959	1,223.79		
Town Tax - 2017	486,474	0.5	95,200.00	4.152014	395.27		
Arcade Fire TO	OTAL 45,669	-13.8	95,200.00	.542396	51.64		
If 65 or over, and this is your primary residence, you may be							
eligible for a Sr. Citizen exemption. You must apply by 3/1.							

Property description(s): 08 06 04

PENALTY SCHEDULE	renaity/interest	Amount	1 otal Due
Due By: 01/31/2017	0.00	1,670.70	1,670.70
02/28/2017	16.71	1,670.70	1,687.41
03/31/2017	33.41	1,670.70	1,704.11

TOTAL TAXES DUE

\$1,670.70

Apply For Third Party Notification By: 12/15/2017

11884 Brown School House Rd

CHECK BOX [] AND RETURN ENTIRE BILL FOR RECEIPT

2017 TOWN & COUNTY TAXES RECEIVER'S STUB

Pay By: 01/31/2017 0.00 1,670,70 1,670.70 02/28/2017 16.71 1,670.70 1,687.41 03/31/2017 1,670.70 1,704.11 33.41

Bank Code

Bill No.

TOTAL TAXES DUE

044200 6.003-1-34.1

\$1,670.70

000936

O'Connell Shane M 11884 Brown School House Rd Freedom, NY 14065

Freedom

Yorkshire/pioneer

Town of:

School:

Property Address:



* For Fiscal Year 01/01/2017 to 12/31/2017

* Warrant Date 01/01/2017

Bill No. Sequence No.

000937 958

1 of 1

Page No.

MAKE CHECKS PAYABLE TO:

Freedom Tax Collector 1188 Eagle Street POB 89 Sandusky, NY 14133

716-492-0961 ext 1

TO PAY IN PERSON

1188 Eagle St Mon 9:00AM-1PM Wed noon-3PM (Jan only) Thurs 12-3PM (Jan only) & 6-8 Fri 9:00AM-1PM

Sat 9:00AM - Noon

O'Connor Stephen J O'Connor Wendy 11218 Maple Grove Rd Freedom, NY 14065

SWIS S/B/L ADDRESS & LEGAL DESCRIPTION & CK DIGIT

14.001-3-32 044200

Address: 11218 Maple Grove Rd

Town of: Freedom

School: Yorkshire/pioneer

NYS Tax & Finance School District Code:

128,000

100.00

128,000

240 - Rural res Roll Sect. 1

20.83

Parcel Acreage:

Account No. 0282

Estimated State Aid:

Bank Code

CNTY 21,300,484

TOWN 92,000

PROPERTY TAXPAYER'S BILL OF RIGHTS

The Total Assessed Value of this property is:

The Uniform Percentage of Value used to establish assessments in your municipality was:

The assessor estimates the Full Market Value of this property as of July 1, 2015 was:

If you feel your assessment is too high, you have the right to seek a reduction in the future. For further information, please talk to your assessor or go to www.cattco.org/real_property. Please note that the period for filing complaints on the above assessment has passed.

Exemption	Value <u>Tax Purpose</u>	Full Value Estimate	<u>Exemption</u>	Value	Tax Purpose	Full Value Estimate
Vetcom Cts	20,000 CO/TOWN/SCI	H 20,000	Vetdis Cts	40,000	O CO/TOWN/SCH	40,000

PROPERTY TAXE	<u>s</u>		% Change From	Taxable Assessed Value or Units	Rates per \$1000	
Taxing Purpose		Total Tax Levy	Prior Year		or per Unit	Tax Amount
County Tax - 2017		54,596,538	2.2	68,000.00	12.854959	874.14
Town Tax - 2017		486,474	0.5	68,000.00	4.152014	282.34
Arcade Fire	TOTAL	45,669	-13.8	128,000.00	.542396	69.43
If 65 or over, and this is your primary residence, you may be						
eligible for a Sr. Citiz	zen exemption.	You must apply by 3/1.				
For more information	call your asse	ssor at 716/492-0961				

Property description(s): 37 06 03

Penaity/Interest	Amount	<u> 1 otai Due</u>
0.00	1,225.91	1,225.91
12.26	1,225.91	1,238.17
24.52	1,225.91	1,250.43
	0.00 12.26	0.00 1,225.91 12.26 1,225.91

TOTAL TAXES DUE

\$1,225.91

Apply For Third Party Notification By: 12/15/2017

CHECK BOX [] AND RETURN ENTIRE BILL FOR RECEIPT

Bill No. 000937 2017 TOWN & COUNTY TAXES 044200 14.001-3-32 RECEIVER'S STUB Town of: Freedom Pay By: 01/31/2017 **Bank Code** 0.00 1.225.91 1,225,91 School: Yorkshire/pioneer 02/28/2017 12.26 1,225.91 1,238.17 Property Address: 11218 Maple Grove Rd TOTAL TAXES DUE 03/31/2017 24.52 1,225.91 1,250.43 \$1,225.91

O'Connor Stephen J O'Connor Wendy 11218 Maple Grove Rd Freedom, NY 14065



* For Fiscal Year 01/01/2017 to 12/31/2017

* Warrant Date 01/01/2017

Bill No. Sequence No.

Page No.

MAKE CHECKS PAYABLE TO:

Freedom Tax Collector 1188 Eagle Street POB 89 Sandusky, NY 14133

TO PAY IN PERSON 1188 Eagle St Mon 9:00AM-1PM Wed noon-3PM (Jan only)

Thurs 12-3PM (Jan only) & 6-8 Fri 9:00AM-1PM

716-492-0961 ext 1

Sat 9:00AM - Noon

Oakes Property Management LLC

11536 Route 98 Freedom, NY 14065 SWIS S/B/L ADDRESS & LEGAL DESCRIPTION & CK DIGIT

14.001-2-1.5 044200 Address: 11536 Rte 98 Town of: Freedom

School: Yorkshire/pioneer

NYS Tax & Finance School District Code:

212,500

100.00

212,500

433 - Auto body Roll Sect. 1 **Parcel Dimensions:** 118.60 X 183.00

Account No.

Bank Code

Estimated State Aid:

CNTY 21,300,484

TOWN 92,000

PROPERTY TAXPAYER'S BILL OF RIGHTS

The Total Assessed Value of this property is:

The Uniform Percentage of Value used to establish assessments in your municipality was: The assessor estimates the Full Market Value of this property as of July 1, 2015 was:

If you feel your assessment is too high, you have the right to seek a reduction in the future. For further information, please talk to your assessor or go to www.cattco.org/real_property. Please note that the period for filing complaints

on the above assessment has passed.

For more information, call your assessor at 716/492-0961

Value Tax Purpose Full Value Estimate Value Exemption Exemption Tax Purpose Full Value Estimate

PROPERTY TAX	<u>ES</u>		% Change From	Taxable Assessed Value or Units	Rates per \$1000	
Taxing Purpose		Total Tax Levy	Prior Year		or per Unit	Tax Amount
County Tax - 2017		54,596,538	2.2	212,500.00	12.854959	2,731.68
Town Tax - 2017		486,474	0.5	212,500.00	4.152014	882.30
Arcade Fire	TOTAL	45,669	-13.8	212,500.00	.542396	115.26
Light	TOTAL	2,500	0.0	212,500.00	.249813	53.09
If 65 or over, and this is your primary residence, you may be						
eligible for a Sr. Citizen exemption. You must apply by 3/1.						

Property description(s): 38 06 03

Penalty/Interest	<u>Amount</u>	<u> 1 otal Due</u>
0.00	3,782.33	3,782.33
37.82	3,782.33	3,820.15
75.65	3,782.33	3,857.98
	0.00 37.82	0.00 3,782.33 37.82 3,782.33

TOTAL TAXES DUE

\$3,782.33

Apply For Third Party Notification By: 12/15/2017

CHECK BOX [] AND RETURN ENTIRE BILL FOR RECEIPT

Bill No. 000938 2017 TOWN & COUNTY TAXES 044200 14.001-2-1.5 RECEIVER'S STUB Town of: Freedom Pay By: 01/31/2017 **Bank Code** 0.00 3,782,33 3.782.33 School: Yorkshire/pioneer 02/28/2017 37.82 3,782.33 3,820.15 Property Address: 11536 Rte 98 TOTAL TAXES DUE 3,857.98 03/31/2017 75.65 3,782.33 \$3,782.33

Oakes Property Management LLC 11536 Route 98 Freedom, NY 14065



* For Fiscal Year 01/01/2017 to 12/31/2017

* Warrant Date 01/01/2017

Bill No. Sequence No.

000939 960

Page No. 1 of 1

MAKE CHECKS PAYABLE TO:

Freedom Tax Collector 1188 Eagle Street POB 89 Sandusky, NY 14133

716-492-0961 ext 1

TO PAY IN PERSON

1188 Eagle St Mon 9:00AM-1PM Wed noon-3PM (Jan only) Thurs 12-3PM (Jan only) & 6-8 Fri 9:00AM-1PM

Sat 9:00AM - Noon

Oakes Property Management LLC

11536 Route 98 Freedom, NY 14065

SWIS S/B/L ADDRESS & LEGAL DESCRIPTION & CK DIGIT

14.001-2-1.7 044200 Address: 11546 Rte 98 Town of: Freedom

School: Yorkshire/pioneer

NYS Tax & Finance School District Code:

17,300

100.00

17,300

330 - Vacant comm Roll Sect. 1

1.35

Parcel Acreage: Account No.

Estimated State Aid:

Bank Code

CNTY 21,300,484

TOWN 92,000

PROPERTY TAXPAYER'S BILL OF RIGHTS

The Total Assessed Value of this property is:

The Uniform Percentage of Value used to establish assessments in your municipality was: The assessor estimates the Full Market Value of this property as of July 1, 2015 was:

If you feel your assessment is too high, you have the right to seek a reduction in the future. For further information, please talk to your assessor or go to www.cattco.org/real_property. Please note that the period for filing complaints

on the above assessment has passed.

For more information, call your assessor at 716/492-0961

on the above assessment has passed.							
Exemption	Value Tax Purpose	Full Value Estimate	<u>Exemption</u>	<u>Value</u>	Tax Purpose	Full Value Estimate	

PROPERTY TAXI	<u>ES</u>		% Change From	Taxable Assessed Value or Units	Rates per \$1000		
Taxing Purpose		Total Tax Levy	Prior Year		or per Unit	Tax Amount	
County Tax - 2017		54,596,538	2.2	17,300.00	12.854959	222.39	
Town Tax - 2017		486,474	0.5	17,300.00	4.152014	71.83	
Arcade Fire	TOTAL	45,669	-13.8	17,300.00	.542396	9.38	
Light	TOTAL	2,500	0.0	17,300.00	.249813	4.32	
If 65 or over, and this is your primary residence, you may be							
eligible for a Sr. Citizen exemption. You must apply by 3/1.							

Property description(s): 38 06 03

renaity/interest	Amount	Total Due
0.00	307.92	307.92
3.08	307.92	311.00
6.16	307.92	314.08
	0.00 3.08	0.00 307.92 3.08 307.92

TOTAL TAXES DUE

\$307.92

Apply For Third Party Notification By: 12/15/2017

CHECK BOX [] AND RETURN ENTIRE BILL FOR RECEIPT

Bill No. 000939 2017 TOWN & COUNTY TAXES 044200 14.001-2-1.7 RECEIVER'S STUB Town of: Freedom 307.92 Bank Code Pay By: 01/31/2017 0.00 307.92 School: Yorkshire/pioneer 02/28/2017 3.08 307.92 311.00 Property Address: 11546 Rte 98 TOTAL TAXES DUE 03/31/2017 307.92 314.08 6.16 \$307.92

Oakes Property Management LLC 11536 Route 98 Freedom, NY 14065



* For Fiscal Year 01/01/2017 to 12/31/2017

* Warrant Date 01/01/2017

Bill No. Sequence No.

000940 961 1 of 1

Page No.

MAKE CHECKS PAYABLE TO:

Freedom Tax Collector 1188 Eagle Street POB 89 Sandusky, NY 14133

716-492-0961 ext 1

TO PAY IN PERSON 1188 Eagle St Mon 9:00AM-1PM

Wed noon-3PM (Jan only) Thurs 12-3PM (Jan only) & 6-8

Fri 9:00AM-1PM Sat 9:00AM - Noon

Opper Ernest Opper Barbara A 6290 Crosswinds Ct E Amherst, NY 14051 SWIS S/B/L ADDRESS & LEGAL DESCRIPTION & CK DIGIT

14.003-1-3.3 044200 Address: Edmunds Rd Town of: Freedom

Yorkshire/pioneer School:

NYS Tax & Finance School District Code:

38,100

100.00

322 - Rural vac>10 Roll Sect. 1 30.45

Parcel Acreage: Account No.

Estimated State Aid:

Bank Code

CNTY 21,300,484

TOWN 92,000

PROPERTY TAXPAYER'S BILL OF RIGHTS

The Total Assessed Value of this property is:

The Uniform Percentage of Value used to establish assessments in your municipality was: The assessor estimates the Full Market Value of this property as of July 1, 2015 was:

38,100 If you feel your assessment is too high, you have the right to seek a reduction in the future. For further information, please talk to your assessor or go to www.cattco.org/real_property. Please note that the period for filing complaints

on the above assessment has passed.

For more information, call your assessor at 716/492-0961

Value Tax Purpose Full Value Estimate Value Exemption Exemption Tax Purpose Full Value Estimate

PROPERTY TAX Taxing Purpose		Total Tax Levy	% Change From <u>Prior Year</u>	Taxable Assessed Value or Units	Rates per \$1000 or per Unit	Tax Amount
County Tax - 2017	7	54,596,538	2.2	38,100.00	12.854959	489.77
Town Tax - 2017		486,474	0.5	38,100.00	4.152014	158.19
Arcade Fire	TOTAL	45,669	-13.8	38,100.00	.542396	20.67
If 65 or over, and this is your primary residence, you may be						
eligible for a Sr. C	Citizen exemption	You must apply by 3/1.				

Property description(s): 04 06 04

PENALTY	SCHEDULE	Penalty/Interest	<u>Amount</u>	Total Due
Due By:	01/31/2017	0.00	668.63	668.63
(02/28/2017	6.69	668.63	675.32
(03/31/2017	13.37	668.63	682.00

TOTAL TAXES DUE

\$668.63

Apply For Third Party Notification By: 12/15/2017

CHECK BOX [] AND RETURN ENTIRE BILL FOR RECEIPT

Bill No. 000940 2017 TOWN & COUNTY TAXES 044200 14.003-1-3.3 RECEIVER'S STUB Town of: Freedom Pay By: 01/31/2017 **Bank Code** 0.00 668.63 668.63 School: Yorkshire/pioneer 02/28/2017 6.69 668.63 675.32 Property Address: Edmunds Rd TOTAL TAXES DUE 03/31/2017 668.63 682.00 13.37 \$668.63

Opper Ernest Opper Barbara A 6290 Crosswinds Ct E Amherst, NY 14051



* For Fiscal Year 01/01/2017 to 12/31/2017

* Warrant Date 01/01/2017

Bill No. Sequence No. Page No.

4.85

000941 962

1 of 1

MAKE CHECKS PAYABLE TO:

Freedom Tax Collector 1188 Eagle Street POB 89 Sandusky, NY 14133

716-492-0961 ext 1

TO PAY IN PERSON

1188 Eagle St Mon 9:00AM-1PM Wed noon-3PM (Jan only) Thurs 12-3PM (Jan only) & 6-8

Fri 9:00AM-1PM Sat 9:00AM - Noon

Orszulak Ronald

Hitchcock, Andrew; Hitchcock,

152 Clover Pl

Cheektowaga, NY 14225

SWIS S/B/L ADDRESS & LEGAL DESCRIPTION & CK DIGIT

13.004-1-4.16 044200 Address: 2104 Edmunds Rd

Town of: Freedom

School: Yorkshire/pioneer

NYS Tax & Finance School District Code:

314 - Rural vac<10 Roll Sect. 1

Parcel Acreage:

Account No.

Bank Code

CNTY 21,300,484 **Estimated State Aid:**

14.500

100.00

14.500

TOWN 92,000

PROPERTY TAXPAYER'S BILL OF RIGHTS

The Total Assessed Value of this property is:

The Uniform Percentage of Value used to establish assessments in your municipality was: The assessor estimates the Full Market Value of this property as of July 1, 2015 was:

If you feel your assessment is too high, you have the right to seek a reduction in the future. For further information, please talk to your assessor or go to www.cattco.org/real_property. Please note that the period for filing complaints on the above assessment has passed.

For more information, call your assessor at 716/492-0961

Value Tax Purpose Full Value Estimate Value Exemption Exemption Tax Purpose Full Value Estimate

PROPERTY TAXE	<u>S</u>		% Change From	Taxable Assessed Value or Units	Rates per \$1000	
Taxing Purpose		Total Tax Levy	Prior Year		or per Unit	Tax Amount
County Tax - 2017		54,596,538	2.2	14,500.00	12.854959	186.40
Town Tax - 2017		486,474	0.5	14,500.00	4.152014	60.20
Arcade Fire	TOTAL	45,669	-13.8	14,500.00	.542396	7.86
If 65 or over, and this is your primary residence, you may be						
eligible for a Sr. Citiz	zen exemption	You must apply by 3/1.				

Property description(s): 12 06 04 Ff 1055.00

PENALTY	SCHEDULE	Penaity/Interest	<u>Amount</u>	Total Due
Due By: (01/31/2017	0.00	254.46	254.46
(02/28/2017	2.54	254.46	257.00
(03/31/2017	5.09	254.46	259.55

TOTAL TAXES DUE

\$254,46

Apply For Third Party Notification By: 12/15/2017

CHECK BOX [] AND RETURN ENTIRE BILL FOR RECEIPT

Bill No. 000941 2017 TOWN & COUNTY TAXES 044200 13.004-1-4.16 RECEIVER'S STUB Town of: Freedom Pay By: 01/31/2017 **Bank Code** 0.00 254.46 254.46 School: Yorkshire/pioneer 02/28/2017 2.54 254.46 257.00 Property Address: 2104 Edmunds Rd TOTAL TAXES DUE 03/31/2017 5.09 254.46 259.55 \$254.46

Orszulak Ronald Hitchcock, Andrew; Hitchcock, 152 Clover Pl Cheektowaga, NY 14225



* For Fiscal Year 01/01/2017 to 12/31/2017

* Warrant Date 01/01/2017

Bill No. Sequence No.

1.06

000942

Page No.

963 1 of 1

MAKE CHECKS PAYABLE TO:

Freedom Tax Collector 1188 Eagle Street POB 89 Sandusky, NY 14133

716-492-0961 ext 1

TO PAY IN PERSON

1188 Eagle St Mon 9:00AM-1PM Wed noon-3PM (Jan only) Thurs 12-3PM (Jan only) & 6-8 Fri 9:00AM-1PM

Sat 9:00AM - Noon

Osborne Ronald K Osborne Kathleen 2564 Stone Quarry Rd Delevan, NY 14042

SWIS S/B/L ADDRESS & LEGAL DESCRIPTION & CK DIGIT

13.004-1-26.2 044200

Address: 2564 Stone Quarry Rd

Town of: Freedom

School: Yorkshire/pioneer

NYS Tax & Finance School District Code:

210 - 1 Family Res Roll Sect. 1

Parcel Acreage:

Account No.

Bank Code

Estimated State Aid:

CNTY 21,300,484

TOWN 92,000

PROPERTY TAXPAYER'S BILL OF RIGHTS

The Total Assessed Value of this property is:

The Uniform Percentage of Value used to establish assessments in your municipality was: The assessor estimates the Full Market Value of this property as of July 1, 2015 was:

If you feel your assessment is too high, you have the right to seek a reduction in the future. For further information, please talk to your assessor or go to www.cattco.org/real_property. Please note that the period for filing complaints

on the above assessment has passed.

109,600 100.00 109,600

	F					
Exemption	<u>Value</u> <u>Tax Purpose</u>	Full Value Estimate	Exemption	Value	Tax Purpose	Full Value Estimate
Vetwar Cts	12,000 CO/TOWN/SCH	12,000				

PROPERTY TAXE	<u>S</u>		% Change From	Taxable Assessed Value or Units	Rates per \$1000			
Taxing Purpose		Total Tax Levy	Prior Year		<u>or per Unit</u>	Tax Amount		
County Tax - 2017		54,596,538	2.2	97,600.00	12.854959	1,254.64		
Town Tax - 2017		486,474	0.5	97,600.00	4.152014	405.24		
School Relevy						1,012.39		
Delevan Fire	TOTAL	10,000	0.0	109,600.00	.422232	46.28		
If 65 or over, and this is your primary residence, you may be								
eligible for a Sr. Citizen exemption. You must apply by 3/1.								
For more information	For more information, call your assessor at 716/492-0961							

Property description(s): 27 06 04

Penalty/Interest	<u>Amount</u>	Total Due
0.00	2,718.55	2,718.55
27.19	2,718.55	2,745.74
54.37	2,718.55	2,772.92
	0.00 27.19	0.00 2,718.55 27.19 2,718.55

TOTAL TAXES DUE

\$2,718.55

Apply For Third Party Notification By: 12/15/2017

CHECK BOX [] AND RETURN ENTIRE BILL FOR RECEIPT

Bill No. 000942 2017 TOWN & COUNTY TAXES 044200 13.004-1-26.2 RECEIVER'S STUB Freedom Town of: 2,718.55 Bank Code Pay By: 01/31/2017 0.00 2,718.55 School: Yorkshire/pioneer 02/28/2017 27.19 2,718.55 2,745.74 Property Address: 2564 Stone Quarry Rd TOTAL TAXES DUE 03/31/2017 54.37 2,772.92 2.718.55 \$2,718.55

Osborne Ronald K Osborne Kathleen 2564 Stone Quarry Rd Delevan, NY 14042



* For Fiscal Year 01/01/2017 to 12/31/2017

* Warrant Date 01/01/2017

Bill No. Sequence No.

000943 964

Page No.

1 of 1

MAKE CHECKS PAYABLE TO:

Freedom Tax Collector 1188 Eagle Street POB 89 Sandusky, NY 14133

716-492-0961 ext 1

TO PAY IN PERSON

1188 Eagle St Mon 9:00AM-1PM Wed noon-3PM (Jan only) Thurs 12-3PM (Jan only) & 6-8 Fri 9:00AM-1PM

Sat 9:00AM - Noon

Osborne Scott 10965 Maple Grove Rd Freedom, NY 14065

SWIS S/B/L ADDRESS & LEGAL DESCRIPTION & CK DIGIT

14.003-1-3.14 044200

Address: 10965 Maple Grove Rd

Town of: Freedom

School: Yorkshire/pioneer

NYS Tax & Finance School District Code:

210 - 1 Family Res Roll Sect. 1 **Parcel Dimensions:** 130.00 X 232.00

Account No.

Bank Code

CNTY 21,300,484 **Estimated State Aid:**

64,000

100.00

64,000

TOWN 92,000

PROPERTY TAXPAYER'S BILL OF RIGHTS

The Total Assessed Value of this property is:

The Uniform Percentage of Value used to establish assessments in your municipality was: The assessor estimates the Full Market Value of this property as of July 1, 2015 was:

If you feel your assessment is too high, you have the right to seek a reduction in the future. For further information, please talk to your assessor or go to www.cattco.org/real_property. Please note that the period for filing complaints

on the above assessment has passed.

For more information, call your assessor at 716/492-0961

Value Tax Purpose Full Value Estimate Value Exemption Exemption Tax Purpose Full Value Estimate

PROPERTY TAXE	<u>S</u>		% Change From	Taxable Assessed Value or Units	Rates per \$1000		
Taxing Purpose		Total Tax Levy	Prior Year		or per Unit	Tax Amount	
County Tax - 2017		54,596,538	2.2	64,000.00	12.854959	822.72	
Town Tax - 2017		486,474	0.5	64,000.00	4.152014	265.73	
Arcade Fire	TOTAL	45,669	-13.8	64,000.00	.542396	34.71	
If 65 or over, and this is your primary residence, you may be							
eligible for a Sr. Citiz	eligible for a Sr. Citizen exemption. You must apply by 3/1.						

Property description(s): 36 06 04 Ff 263.50

PENALTY SCHEDULE	Penalty/Interest	Amount	Total Due
Due By: 01/31/2017	0.00	1,123.16	1,123.16
02/28/2017	11.23	1,123.16	1,134.39
03/31/2017	22.46	1,123.16	1,145.62

TOTAL TAXES DUE

\$1,123.16

Apply For Third Party Notification By: 12/15/2017

CHECK BOX [] AND RETURN ENTIRE BILL FOR RECEIPT

Bill No. 000943 2017 TOWN & COUNTY TAXES 044200 14.003-1-3.14 RECEIVER'S STUB Town of: Freedom Pay By: 01/31/2017 **Bank Code** 0.00 1.123.16 1.123.16 School: Yorkshire/pioneer 02/28/2017 11.23 1,123.16 1,134.39 Property Address: TOTAL TAXES DUE 10965 Maple Grove Rd 03/31/2017 22.46 1,123.16 1,145.62 \$1,123.16

Osborne Scott 10965 Maple Grove Rd Freedom, NY 14065



* For Fiscal Year 01/01/2017 to 12/31/2017

* Warrant Date 01/01/2017

Bill No. Sequence No.

000944 965

Page No. 1 of 1

MAKE CHECKS PAYABLE TO:

Freedom Tax Collector 1188 Eagle Street POB 89 Sandusky, NY 14133

716-492-0961 ext 1

TO PAY IN PERSON

Sat 9:00AM - Noon

1188 Eagle St Mon 9:00AM-1PM Wed noon-3PM (Jan only) Thurs 12-3PM (Jan only) & 6-8 Fri 9:00AM-1PM

Owens Lenny M Owens Marcia A 11718 Rte 98 Freedom, NY 14065

SWIS S/B/L ADDRESS & LEGAL DESCRIPTION & CK DIGIT

6.003-2-27 044200 Address: 11718 Rte 98 Town of: Freedom

School: Yorkshire/pioneer

NYS Tax & Finance School District Code:

106,000

100.00

106,000

210 - 1 Family Res Roll Sect. 1 **Parcel Dimensions:** 198.00 X 200.00

Account No.

Bank Code

Estimated State Aid:

CNTY 21,300,484

TOWN 92,000

PROPERTY TAXPAYER'S BILL OF RIGHTS

The Total Assessed Value of this property is:

The Uniform Percentage of Value used to establish assessments in your municipality was: The assessor estimates the Full Market Value of this property as of July 1, 2015 was:

If you feel your assessment is too high, you have the right to seek a reduction in the future. For further information, please talk to your assessor or go to www.cattco.org/real_property. Please note that the period for filing complaints on the above assessment has passed.

For more information, call your assessor at 716/492-0961

Value Tax Purpose Full Value Estimate Value Exemption Exemption Tax Purpose Full Value Estimate

PROPERTY TAXES			% Change From	Taxable Assessed Value or Units	Rates per \$1000	
Taxing Purpose		Total Tax Levy	Prior Year		or per Unit	Tax Amount
County Tax - 2017		54,596,538	2.2	106,000.00	12.854959	1,362.63
Town Tax - 2017		486,474	0.5	106,000.00	4.152014	440.11
Arcade Fire	TOTAL	45,669	-13.8	106,000.00	.542396	57.49
If 65 or over, and this is your primary residence, you may be						
eligible for a Sr. Citizen exemption. You must apply by 3/1.						

Property description(s): 07 06 04

Penalty/Interest	<u>Amount</u>	Total Due
0.00	1,860.23	1,860.23
18.60	1,860.23	1,878.83
37.20	1,860.23	1,897.43
	0.00 18.60	0.00 1,860.23 18.60 1,860.23

TOTAL TAXES DUE

\$1,860.23

Apply For Third Party Notification By: 12/15/2017

CHECK BOX [] AND RETURN ENTIRE BILL FOR RECEIPT

Bill No. 000944 2017 TOWN & COUNTY TAXES RECEIVER'S STUB 044200 6.003-2-27 Town of: Freedom Pay By: 01/31/2017 **Bank Code** 0.00 1.860.23 1.860.23 School: Yorkshire/pioneer 02/28/2017 18.60 1,860.23 1,878.83 Property Address: 11718 Rte 98 TOTAL TAXES DUE 03/31/2017 37.20 1,860.23 1,897.43 \$1,860.23

Owens Lenny M Owens Marcia A 11718 Rte 98 Freedom, NY 14065



* For Fiscal Year 01/01/2017 to 12/31/2017

* Warrant Date 01/01/2017

Bill No. Sequence No.

000945

Page No.

966 1 of 1

MAKE CHECKS PAYABLE TO:

Freedom Tax Collector 1188 Eagle Street POB 89 Sandusky, NY 14133

716-492-0961 ext 1

TO PAY IN PERSON

1188 Eagle St Mon 9:00AM-1PM Wed noon-3PM (Jan only) Thurs 12-3PM (Jan only) & 6-8 Fri 9:00AM-1PM

Sat 9:00AM - Noon

Pagels Donald H 11381 North Rd Freedom, NY 14065

SWIS S/B/L ADDRESS & LEGAL DESCRIPTION & CK DIGIT

14.002-1-3.1 044200 Address: 11381 North Rd Town of: Freedom

School: Yorkshire/pioneer

NYS Tax & Finance School District Code:

170,200

100.00

170,200

240 - Rural res Roll Sect. 1

Parcel Acreage: 14.77 Account No. 0007 **Bank Code** 017

Estimated State Aid:

CNTY 21,300,484

TOWN 92,000

PROPERTY TAXPAYER'S BILL OF RIGHTS

The Total Assessed Value of this property is:

The Uniform Percentage of Value used to establish assessments in your municipality was: The assessor estimates the Full Market Value of this property as of July 1, 2015 was:

If you feel your assessment is too high, you have the right to seek a reduction in the future. For further information, please talk to your assessor or go to www.cattco.org/real_property. Please note that the period for filing complaints on the above assessment has passed.

Value Tax Purpose Full Value Estimate Exemption Exemption Value Tax Purpose Full Value Estimate 20,000 CO/TOWN/SCH Vetcom Cts 20,000 Vetdis Cts 40,000 CO/TOWN/SCH 40,000

PROPERTY TAXI	E <u>S</u>		% Change From	Taxable Assessed Value or Units	Rates per \$1000		
Taxing Purpose		Total Tax Levy	Prior Year	Tunuse Tablessed Value of Chills	or per Unit	Tax Amount	
County Tax - 2017		54,596,538	2.2	110,200.00	12.854959	1,416.62	
Town Tax - 2017		486,474	0.5	110,200.00	4.152014	457.55	
Arcade Fire	TOTAL	45,669	-13.8	170,200.00	.542396	92.32	
If 65 or over, and th	If 65 or over, and this is your primary residence, you may be						
eligible for a Sr. Citizen exemption. You must apply by 3/1.							
For more information	For more information, call your assessor at 716/492-0961						

Property description(s): 14 06 03

PENALTY SCHE	DULE <u>Penaity/Interest</u>	Amount	Total Due
Due By: 01/31/201	0.00	1,966.49	1,966.49
02/28/201	17 19.66	1,966.49	1,986.15
03/31/201	17 39.33	1,966.49	2,005.82

TOTAL TAXES DUE

\$1,966.49

Apply For Third Party Notification By: 12/15/2017

CHECK BOX [] AND RETURN ENTIRE BILL FOR RECEIPT

Bill No. 000945 2017 TOWN & COUNTY TAXES 044200 14.002-1-3.1 RECEIVER'S STUB Town of: Freedom Pay By: 01/31/2017 Bank Code 017 0.00 1,966,49 1.966.49 School: Yorkshire/pioneer 02/28/2017 19.66 1,966.49 1,986.15 Property Address: 11381 North Rd TOTAL TAXES DUE 03/31/2017 39.33 1,966.49 2,005.82 \$1,966.49

Pagels Donald H 11381 North Rd Freedom, NY 14065



* For Fiscal Year 01/01/2017 to 12/31/2017

* Warrant Date 01/01/2017

Bill No. Sequence No.

000946 967

Page No.

1 of 1

MAKE CHECKS PAYABLE TO:

Freedom Tax Collector 1188 Eagle Street POB 89 Sandusky, NY 14133

716-492-0961 ext 1

TO PAY IN PERSON

1188 Eagle St Mon 9:00AM-1PM Wed noon-3PM (Jan only) Thurs 12-3PM (Jan only) & 6-8

Fri 9:00AM-1PM Sat 9:00AM - Noon

Palmisano Gregory Palmisano Patricia 10321 Marble Springs Rd Delevan, NY 14042

SWIS S/B/L ADDRESS & LEGAL DESCRIPTION & CK DIGIT

22.002-1-12.2 044200

Address: 10321 Marble Springs Rd

Town of: Freedom

School: Yorkshire/pioneer

NYS Tax & Finance School District Code:

70,100

210 - 1 Family Res Roll Sect. 1 **Parcel Dimensions:** 94.20 X 163.20

Account No.

Bank Code

CNTY 21,300,484 **Estimated State Aid:**

TOWN 92,000

PROPERTY TAXPAYER'S BILL OF RIGHTS

The Total Assessed Value of this property is:

The Uniform Percentage of Value used to establish assessments in your municipality was: 100.00 The assessor estimates the Full Market Value of this property as of July 1, 2015 was: 70,100

If you feel your assessment is too high, you have the right to seek a reduction in the future. For further information, please talk to your assessor or go to www.cattco.org/real_property. Please note that the period for filing complaints

on the above assessment has passed.

For more information, call your assessor at 716/492-0961

Value Tax Purpose Full Value Estimate Value Exemption Exemption Tax Purpose Full Value Estimate

PROPERTY TAXE	<u>S</u>		% Change From	Taxable Assessed Value or Units	Rates per \$1000	
Taxing Purpose		Total Tax Levy	Prior Year		or per Unit	Tax Amount
County Tax - 2017		54,596,538	2.2	70,100.00	12.854959	901.13
Town Tax - 2017		486,474	0.5	70,100.00	4.152014	291.06
Delevan Fire	TOTAL	10,000	0.0	70,100.00	.422232	29.60
If 65 or over, and this is your primary residence, you may be						
eligible for a Sr. Citiz	en exemption.	You must apply by 3/1.				

Property description(s): 18 06 04

PENALTY SCHEDULE	Penaity/Interest	<u>Amount</u>	Total Due
Due By: 01/31/2017	0.00	1,221.79	1,221.79
02/28/2017	12.22	1,221.79	1,234.01
03/31/2017	24.44	1,221.79	1,246.23

TOTAL TAXES DUE

\$1,221.79

Apply For Third Party Notification By: 12/15/2017

CHECK BOX [] AND RETURN ENTIRE BILL FOR RECEIPT

Bill No. 000946 2017 TOWN & COUNTY TAXES 044200 22.002-1-12.2 RECEIVER'S STUB Town of: Freedom Pay By: 01/31/2017 **Bank Code** 0.00 1,221,79 1,221,79 School: Yorkshire/pioneer 02/28/2017 12.22 1,221.79 1,234.01 Property Address: 10321 Marble Springs Rd TOTAL TAXES DUE 03/31/2017 24.44 1,221.79 1,246.23 \$1,221.79

Palmisano Gregory Palmisano Patricia 10321 Marble Springs Rd Delevan, NY 14042



* For Fiscal Year 01/01/2017 to 12/31/2017

* Warrant Date 01/01/2017

Bill No. Sequence No.

000947 968

1 of 1

Page No.

MAKE CHECKS PAYABLE TO:

Freedom Tax Collector 1188 Eagle Street POB 89 Sandusky, NY 14133

716-492-0961 ext 1

TO PAY IN PERSON

Sat 9:00AM - Noon

1188 Eagle St Mon 9:00AM-1PM Wed noon-3PM (Jan only) Thurs 12-3PM (Jan only) & 6-8 Fri 9:00AM-1PM

Paluch Leonard 26 Milton Ave

West Seneca, NY 14224

SWIS S/B/L ADDRESS & LEGAL DESCRIPTION & CK DIGIT

6.004-1-49.4 044200 Address: 895 Eagle St Town of: Freedom

School: Yorkshire/pioneer

NYS Tax & Finance School District Code: Roll Sect. 1

312 - Vac w/imprv Parcel Acreage: 28.15

38.500

100.00

38.500

Account No.

Estimated State Aid:

Bank Code

CNTY 21,300,484

TOWN 92,000

PROPERTY TAXPAYER'S BILL OF RIGHTS

The Total Assessed Value of this property is:

The Uniform Percentage of Value used to establish assessments in your municipality was: The assessor estimates the Full Market Value of this property as of July 1, 2015 was:

If you feel your assessment is too high, you have the right to seek a reduction in the future. For further information, please talk to your assessor or go to www.cattco.org/real_property. Please note that the period for filing complaints on the above assessment has passed.

Value Tax Purpose Full Value Estimate Value Exemption Exemption Tax Purpose Full Value Estimate

PROPERTY TAXI	E <u>S</u>	m . 1 m . v	% Change From	Taxable Assessed Value or Units	Rates per \$1000	TD 4		
Taxing Purpose		Total Tax Levy	Prior Year		<u>or per Unit</u>	Tax Amount		
County Tax - 2017		54,596,538	2.2	38,500.00	12.854959	494.92		
Town Tax - 2017		486,474	0.5	38,500.00	4.152014	159.85		
School Relevy						572.25		
Arcade Fire	TOTAL	45,669	-13.8	38,500.00	.542396	20.88		
If 65 or over, and this is your primary residence, you may be								
eligible for a Sr. Citizen exemption. You must apply by 3/1.								
For more information	For more information, call your assessor at 716/492-0961							

Property description(s): 23 06 03

PENALTY SCHEDULE	Penaity/Interest	<u>Amount</u>	Total Due
Due By: 01/31/2017	0.00	1,247.90	1,247.90
02/28/2017	12.48	1,247.90	1,260.38
03/31/2017	24.96	1,247.90	1,272.86

TOTAL TAXES DUE

\$1,247.90

Apply For Third Party Notification By: 12/15/2017

CHECK BOX [] AND RETURN ENTIRE BILL FOR RECEIPT

Bill No. 000947 2017 TOWN & COUNTY TAXES 044200 6.004-1-49.4 RECEIVER'S STUB Freedom Town of: Pay By: 01/31/2017 **Bank Code** 0.00 1.247.90 1,247.90 School: Yorkshire/pioneer 02/28/2017 12.48 1,247.90 1,260.38 Property Address: 895 Eagle St TOTAL TAXES DUE 03/31/2017 24.96 1,247.90 1,272.86 \$1,247.90

Paluch Leonard 26 Milton Ave West Seneca, NY 14224



* For Fiscal Year 01/01/2017 to 12/31/2017

* Warrant Date 01/01/2017

Bill No. Sequence No.

Page No.

000948

969 1 of 1

MAKE CHECKS PAYABLE TO:

Freedom Tax Collector 1188 Eagle Street POB 89 Sandusky, NY 14133

716-492-0961 ext 1

TO PAY IN PERSON

1188 Eagle St Mon 9:00AM-1PM Wed noon-3PM (Jan only) Thurs 12-3PM (Jan only) & 6-8 Fri 9:00AM-1PM

Sat 9:00AM - Noon

Paolucci Maureen E 241 Hartford Ave Buffalo, NY 14233

SWIS S/B/L ADDRESS & LEGAL DESCRIPTION & CK DIGIT

6.004-1-33 044200

Address: Scotch/Blooming Hill Rd

Town of: Freedom

School: Yorkshire/pioneer

NYS Tax & Finance School District Code:

61.900

100.00

61.900

260 - Seasonal res Roll Sect. 1 **Parcel Dimensions:** 150.00 X 300.00

Account No.

Bank Code

Estimated State Aid:

CNTY 21,300,484

TOWN 92,000

PROPERTY TAXPAYER'S BILL OF RIGHTS

The Total Assessed Value of this property is:

The Uniform Percentage of Value used to establish assessments in your municipality was:

The assessor estimates the Full Market Value of this property as of July 1, 2015 was:

If you feel your assessment is too high, you have the right to seek a reduction in the future. For further information,

please talk to your assessor or go to www.cattco.org/real_property. Please note that the period for filing complaints on the above assessment has passed.

Value Tax Purpose Full Value Estimate Value Exemption Exemption Tax Purpose Full Value Estimate

PROPERTY TAXES <u>Taxing Purpose</u>	Total Tax Levy	% Change From <u>Prior Year</u>	Taxable Assessed Value or Units	Rates per \$1000 or per Unit	Tax Amount			
County Tax - 2017	54,596,538	2.2	61,900.00	12.854959	795.72			
Town Tax - 2017	486,474	0.5	61,900.00	4.152014	257.01			
School Relevy					920.03			
Arcade Fire	TOTAL 45,669	-13.8	61,900.00	.542396	33.57			
If 65 or over, and this is your primary residence, you may be								
eligible for a Sr. Citizen	eligible for a Sr. Citizen exemption. You must apply by 3/1.							

Property description(s): 07 06 03 Blooming Hill Sd Lot-4

For more information, call your assessor at 716/492-0961

PENALTY SCHEDULE <u>Penalty/Interest</u> <u>Amount</u>	1 otal Due
Due By: 01/31/2017 0.00 2,006.33	2,006.33
02/28/2017 20.06 2,006.33	2,026.39
03/31/2017 40.13 2,006.33	2,046.46

TOTAL TAXES DUE

\$2,006.33

Apply For Third Party Notification By: 12/15/2017

Freedom

Yorkshire/pioneer

Scotch/Blooming Hill Rd

CHECK BOX [] AND RETURN ENTIRE BILL FOR RECEIPT

2017 TOWN & COUNTY TAXES RECEIVER'S STUB

Pay By: 01/31/2017 02/28/2017

03/31/2017

0.00 2,006.33 20.06 2,006.33 40.13 2,006.33 2,006.33 2,026.39

2,046.46

Bill No. 000948 044200 6.004-1-33

Bank Code

TOTAL TAXES DUE

\$2,006.33

Paolucci Maureen E 241 Hartford Ave Buffalo, NY 14233

Town of:

School:

Property Address:



* For Fiscal Year 01/01/2017 to 12/31/2017

* Warrant Date 01/01/2017

Bill No. Sequence No.

SWIS S/B/L ADDRESS & LEGAL DESCRIPTION & CK DIGIT

6.003-2-42.3

Freedom

1666 Green Rd

Yorkshire/pioneer

NYS Tax & Finance School District Code:

128,100

Page No.

000949

1 of 1

Roll Sect. 1

970

Freedom Tax Collector 1188 Eagle Street POB 89 Sandusky, NY 14133

716-492-0961 ext 1

MAKE CHECKS PAYABLE TO:

Paprocki James PO Box 44 Freedom, NY 14065

PROPERTY TAXPAYER'S BILL OF RIGHTS

For more information, call your assessor at 716/492-0961

TO PAY IN PERSON

1188 Eagle St Mon 9:00AM-1PM Wed noon-3PM (Jan only) Thurs 12-3PM (Jan only) & 6-8 Fri 9:00AM-1PM

Sat 9:00AM - Noon

Account No. **Bank Code**

044200

Address:

Town of:

School:

CNTY 21,300,484 TOWN 92,000

2.20

Estimated State Aid:

210 - 1 Family Res

Parcel Acreage:

The Total Assessed Value of this property is: The Uniform Percentage of Value used to establish assessments in your municipality was:

100.00 The assessor estimates the Full Market Value of this property as of July 1, 2015 was: 128,100

If you feel your assessment is too high, you have the right to seek a reduction in the future. For further information, please talk to your assessor or go to www.cattco.org/real_property. Please note that the period for filing complaints on the above assessment has passed.

Value Tax Purpose Full Value Estimate Value Exemption Exemption Tax Purpose Full Value Estimate

PROPERTY TAXES Taxing Purpose	Total Tax Levy	% Change From <u>Prior Year</u>	Taxable Assessed Value or Units	Rates per \$1000 or per Unit	Tax Amount
County Tax - 2017	54,596,538	2.2	128,100.00	12.854959	1,646.72
Town Tax - 2017	486,474	0.5	128,100.00	4.152014	531.87
Arcade Fire TO	TAL 45,669	-13.8	128,100.00	.542396	69.48
If 65 or over, and this is you eligible for a Sr. Citizen exe					

Property description(s): 07 06 04

PENALTY SC	HEDULE I	Penaity/Interest	Amount	Total Due
Due By: 01/3	1/2017	0.00	2,248.07	2,248.07
02/2	8/2017	22.48	2,248.07	2,270.55
03/3	1/2017	44.96	2,248.07	2,293.03

TOTAL TAXES DUE

\$2,248.07

Apply For Third Party Notification By: 12/15/2017

CHECK BOX [] AND RETURN ENTIRE BILL FOR RECEIPT

Bill No. 000949 2017 TOWN & COUNTY TAXES 044200 6.003-2-42.3 RECEIVER'S STUB Freedom Town of: Pay By: 01/31/2017 **Bank Code** 0.00 2,248.07 2,248.07 School: Yorkshire/pioneer 02/28/2017 22.48 2,248.07 2,270.55 Property Address: 1666 Green Rd TOTAL TAXES DUE 03/31/2017 44.96 2,248.07 2,293.03 \$2,248.07

Paprocki James PO Box 44 Freedom, NY 14065



* For Fiscal Year 01/01/2017 to 12/31/2017

* Warrant Date 01/01/2017

Bill No. Sequence No.

SWIS S/B/L ADDRESS & LEGAL DESCRIPTION & CK DIGIT

Page No.

000950 971

1 of 1

MAKE CHECKS PAYABLE TO:

Freedom Tax Collector 1188 Eagle Street POB 89 Sandusky, NY 14133

716-492-0961 ext 1

TO PAY IN PERSON

Wed noon-3PM (Jan only)

Fri 9:00AM-1PM

Sat 9:00AM - Noon

1188 Eagle St Mon 9:00AM-1PM

Thurs 12-3PM (Jan only) & 6-8

14.004-1-16.1 044200

Address: 86 Baird Rd Town of: Freedom

Yorkshire/pioneer School:

NYS Tax & Finance School District Code:

Roll Sect. 1

240 - Rural res

Parcel Acreage:

10.00

Account No.

Bank Code

CNTY 21,300,484 **Estimated State Aid:**

TOWN 92,000

PROPERTY TAXPAYER'S BILL OF RIGHTS

Parker Kevin H

Parker Judith A 86 Baird Rd

Farmersville Station.NY 14060

The Total Assessed Value of this property is:

182,200 The Uniform Percentage of Value used to establish assessments in your municipality was: 100.00 The assessor estimates the Full Market Value of this property as of July 1, 2015 was: 182,200

If you feel your assessment is too high, you have the right to seek a reduction in the future. For further information, please talk to your assessor or go to www.cattco.org/real_property. Please note that the period for filing complaints

on the above assessment has passed.

For more information, call your assessor at 716/492-0961

Value Tax Purpose Full Value Estimate Value Exemption Exemption Tax Purpose Full Value Estimate

PROPERTY TAX	ŒS		% Change From	Taxable Assessed Value or Units	Rates per \$1000	
Taxing Purpose		Total Tax Levy	Prior Year		or per Unit	Tax Amount
County Tax - 2017		54,596,538	2.2	182,200.00	12.854959	2,342.17
Town Tax - 2017		486,474	0.5	182,200.00	4.152014	756.50
Arcade Fire	TOTAL	45,669	-13.8	182,200.00	.542396	98.82
If 65 or over, and this is your primary residence, you may be						
eligible for a Sr. Ci	tizen exemption	You must apply by 3/1				

Property description(s): 04 06 03

Penalty/Interest	<u>Amount</u>	Total Due
0.00	3,197.49	3,197.49
31.97	3,197.49	3,229.46
63.95	3,197.49	3,261.44
	0.00 31.97	0.00 3,197.49 31.97 3,197.49

TOTAL TAXES DUE

63.95

\$3,197.49

000950

\$3,197.49

Bill No.

Apply For Third Party Notification By: 12/15/2017

3,261.44

CHECK BOX [] AND RETURN ENTIRE BILL FOR RECEIPT

2017 TOWN & COUNTY TAXES 044200 14.004-1-16.1 RECEIVER'S STUB Freedom Pay By: 01/31/2017 **Bank Code** 0.00 3.197.49 3.197.49 Yorkshire/pioneer 02/28/2017 31.97 3,197.49 3,229.46 Property Address: TOTAL TAXES DUE 86 Baird Rd

03/31/2017

Parker Kevin H Parker Judith A 86 Baird Rd Farmersville Station, NY 14060

Town of:

School:



3,197.49

* For Fiscal Year 01/01/2017 to 12/31/2017

* Warrant Date 01/01/2017

Bill No. Sequence No.

000951

Page No.

972 1 of 1

MAKE CHECKS PAYABLE TO:

Freedom Tax Collector 1188 Eagle Street POB 89 Sandusky, NY 14133

716-492-0961 ext 1

TO PAY IN PERSON

1188 Eagle St Mon 9:00AM-1PM Wed noon-3PM (Jan only) Thurs 12-3PM (Jan only) & 6-8

Fri 9:00AM-1PM Sat 9:00AM - Noon

Parry Edward H Jr Parry Cynthia 1499 Roblee Rd Freedom, NY 14065

SWIS S/B/L ADDRESS & LEGAL DESCRIPTION & CK DIGIT

14.003-1-36 044200 Address: 1499 Roblee Rd Town of: Freedom

School: Yorkshire/pioneer

NYS Tax & Finance School District Code:

140,000

100.00

140,000

240 - Rural res Roll Sect. 1

Parcel Acreage: 55.50 Account No. 0320

Bank Code

Estimated State Aid:

CNTY 21,300,484

TOWN 92,000

PROPERTY TAXPAYER'S BILL OF RIGHTS

The Total Assessed Value of this property is:

The Uniform Percentage of Value used to establish assessments in your municipality was: The assessor estimates the Full Market Value of this property as of July 1, 2015 was:

If you feel your assessment is too high, you have the right to seek a reduction in the future. For further information, please talk to your assessor or go to www.cattco.org/real_property. Please note that the period for filing complaints on the above assessment has passed.

For more information, call your assessor at 716/492-0961

Value Tax Purpose Full Value Estimate Value Exemption Exemption Tax Purpose Full Value Estimate

PROPERTY TAXES Taxing Purpose		Total Tax Levy	% Change From <u>Prior Year</u>	Taxable Assessed Value or Units	Rates per \$1000 or per Unit	Tax Amount
County Tax - 2017		54,596,538	2.2	140,000.00	12.854959	1,799.69
Town Tax - 2017		486,474	0.5	140,000.00	4.152014	581.28
Arcade Fire	TOTAL	45,669	-13.8	140,000.00	.542396	75.94
If 65 or over, and this is your primary residence, you may be						
eligible for a Sr. Citize	n exemption.	You must apply by 3/1.				

Property description(s): 03/11 06 04

renaity/interest	Amount	10tai Due
0.00	2,456.91	2,456.91
24.57	2,456.91	2,481.48
49.14	2,456.91	2,506.05
	24.57	0.00 2,456.91 24.57 2,456.91

TOTAL TAXES DUE

\$2,456.91

Apply For Third Party Notification By: 12/15/2017

CHECK BOX [] AND RETURN ENTIRE BILL FOR RECEIPT

Bill No. 000951 2017 TOWN & COUNTY TAXES 044200 RECEIVER'S STUB 14.003-1-36 Town of: Freedom Pay By: 01/31/2017 **Bank Code** 0.00 2,456,91 2,456,91 School: Yorkshire/pioneer 02/28/2017 24.57 2,456.91 2,481.48 Property Address: 1499 Roblee Rd TOTAL TAXES DUE 03/31/2017 49.14 2,456.91 2,506.05 \$2,456.91

Parry Edward H Jr Parry Cynthia 1499 Roblee Rd Freedom, NY 14065



* For Fiscal Year 01/01/2017 to 12/31/2017

* Warrant Date 01/01/2017

Bill No. Sequence No.

000952

Page No.

973 1 of 1

MAKE CHECKS PAYABLE TO:

Freedom Tax Collector 1188 Eagle Street POB 89 Sandusky, NY 14133

716-492-0961 ext 1

TO PAY IN PERSON

Sat 9:00AM - Noon

1188 Eagle St Mon 9:00AM-1PM Wed noon-3PM (Jan only) Thurs 12-3PM (Jan only) & 6-8 Fri 9:00AM-1PM

Pastorius Walter D Pastorius Nancy K 2302 Elton-Farmersville Delevan, NY 14042

SWIS S/B/L ADDRESS & LEGAL DESCRIPTION & CK DIGIT

22.002-2-15 044200

Address: 2302 Elton-Farmersville Rd

Town of: Freedom

School: Yorkshire/pioneer

NYS Tax & Finance School District Code:

100,700

100.00

100,700

210 - 1 Family Res Roll Sect. 1 **Parcel Dimensions:**

Account No.

92.50 X 256.00

Bank Code

Estimated State Aid:

CNTY 21,300,484

TOWN 92,000

PROPERTY TAXPAYER'S BILL OF RIGHTS

The Total Assessed Value of this property is:

The Uniform Percentage of Value used to establish assessments in your municipality was:

The assessor estimates the Full Market Value of this property as of July 1, 2015 was:

If you feel your assessment is too high, you have the right to seek a reduction in the future. For further information, please talk to your assessor or go to www.cattco.org/real_property. Please note that the period for filing complaints

on the above assessment has passed.

For more information, call your assessor at 716/492-0961

Value Tax Purpose Full Value Estimate Value Exemption Exemption Tax Purpose Full Value Estimate

PROPERTY TAXE Taxing Purpose	<u>CS</u>	Total Tax Levy	% Change From Prior Year	Taxable Assessed Value or Units	Rates per \$1000 or per Unit	Tax Amount		
County Tax - 2017		54,596,538	2.2	100,700.00	12.854959	1,294.49		
Town Tax - 2017		486,474	0.5	100,700.00	4.152014	418.11		
Delevan Fire	TOTAL	10,000	0.0	100,700.00	.422232	42.52		
If 65 or over, and this is your primary residence, you may be								
eligible for a Sr. Citi	eligible for a Sr. Citizen exemption. You must apply by 3/1.							

Property description(s): 17 06 04

1 charty/interest	<u>Amount</u>	Total Due
0.00	1,755.12	1,755.12
17.55	1,755.12	1,772.67
35.10	1,755.12	1,790.22
	17.55	0.00 1,755.12 17.55 1,755.12

TOTAL TAXES DUE

\$1,755.12

Apply For Third Party Notification By: 12/15/2017

2302 Elton-Farmersville Rd

1,755.12

1,772.67

1,790.22

CHECK BOX [] AND RETURN ENTIRE BILL FOR RECEIPT

2017 TOWN & COUNTY TAXES RECEIVER'S STUB Town of: Freedom Pay By: 01/31/2017 School: Yorkshire/pioneer

02/28/2017

03/31/2017

0.00 17.55 35.10

1.755.12 1,755.12 1,755.12

Bill No. 044200

000952 22.002-2-15

Bank Code

TOTAL TAXES DUE

\$1,755.12

Pastorius Walter D Pastorius Nancy K 2302 Elton-Farmersville Delevan, NY 14042

Property Address:



* For Fiscal Year 01/01/2017 to 12/31/2017

* Warrant Date 01/01/2017

Bill No. Sequence No.

000953 974

Page No.

1 of 1

MAKE CHECKS PAYABLE TO:

Freedom Tax Collector 1188 Eagle Street POB 89 Sandusky, NY 14133

716-492-0961 ext 1

TO PAY IN PERSON

Sat 9:00AM - Noon

1188 Eagle St Mon 9:00AM-1PM Wed noon-3PM (Jan only) Thurs 12-3PM (Jan only) & 6-8 Fri 9:00AM-1PM

Pastorius Walter D Pastorius Nancy K 2302 Elton-Farmersville Delevan, NY 14042

SWIS S/B/L ADDRESS & LEGAL DESCRIPTION & CK DIGIT

22.002-2-16 044200

Address: 2302 Delevan-Elton Rd

Town of: Freedom

School: Yorkshire/pioneer

NYS Tax & Finance School District Code:

7,800

7,800

100.00

312 - Vac w/imprv Roll Sect. 1 **Parcel Dimensions:** 115.50 X 256.00

Account No.

Bank Code

Estimated State Aid:

CNTY 21,300,484

TOWN 92,000

PROPERTY TAXPAYER'S BILL OF RIGHTS

The Total Assessed Value of this property is:

The Uniform Percentage of Value used to establish assessments in your municipality was: The assessor estimates the Full Market Value of this property as of July 1, 2015 was:

If you feel your assessment is too high, you have the right to seek a reduction in the future. For further information, please talk to your assessor or go to www.cattco.org/real_property. Please note that the period for filing complaints

on the above assessment has passed.

Exemption	Value	Tax Purpose	Full Value Estimate	Exemption	Value	Tax Purpose	Full Value Estimate
Exchiption	v aruc	Tux Turpose	I dii value Estillate	Excliption	v aruc	Tax Turpose	Tull value Estillate

PROPERTY TAXES	<u>S</u>		% Change From	Taxable Assessed Value or Units	Rates per \$1000	
Taxing Purpose		Total Tax Levy	Prior Year		or per Unit	Tax Amount
County Tax - 2017		54,596,538	2.2	7,800.00	12.854959	100.27
Town Tax - 2017		486,474	0.5	7,800.00	4.152014	32.39
Delevan Fire	TOTAL	10,000	0.0	7,800.00	.422232	3.29
If 65 or over, and this is your primary residence, you may be						
eligible for a Sr. Citizen exemption. You must apply by 3/1.						
For more information, call your assessor at 716/492-0961						

Property description(s): 17 06 04

PENALTY SCHEDULE	renaity/interest	Amount	1 otal Due
Due By: 01/31/2017	0.00	135.95	135.95
02/28/2017	1.36	135.95	137.31
03/31/2017	2.72	135.95	138.67

TOTAL TAXES DUE

\$135.95

Apply For Third Party Notification By: 12/15/2017

CHECK BOX [] AND RETURN ENTIRE BILL FOR RECEIPT

Bill No. 000953 2017 TOWN & COUNTY TAXES 044200 RECEIVER'S STUB 22.002-2-16 Town of: Freedom Pay By: 01/31/2017 Bank Code 0.00 135.95 135.95 School: Yorkshire/pioneer 02/28/2017 1.36 135.95 137.31 Property Address: 2302 Delevan-Elton Rd TOTAL TAXES DUE 03/31/2017 2.72 135.95 138.67 \$135.95

Pastorius Walter D Pastorius Nancy K 2302 Elton-Farmersville Delevan, NY 14042



* For Fiscal Year 01/01/2017 to 12/31/2017

* Warrant Date 01/01/2017

Bill No. Sequence No. Page No.

000954

1 of 1

975

MAKE CHECKS PAYABLE TO:

Freedom Tax Collector 1188 Eagle Street POB 89 Sandusky, NY 14133

716-492-0961 ext 1

TO PAY IN PERSON

1188 Eagle St Mon 9:00AM-1PM Wed noon-3PM (Jan only) Thurs 12-3PM (Jan only) & 6-8 Fri 9:00AM-1PM

Sat 9:00AM - Noon

Pataye Timothy M Pataye Crystal L 851 Phillipi Rd Freedom, NY 14065

SWIS S/B/L ADDRESS & LEGAL DESCRIPTION & CK DIGIT

14.004-1-1.2 044200 Address: 851 Phillipi Rd Town of: Freedom

School: Yorkshire/pioneer

NYS Tax & Finance School District Code:

165,000

100.00

165,000

210 - 1 Family Res Roll Sect. 1 Parcel Acreage: 3.35

Account No. 1265 **Bank Code** 012

Estimated State Aid:

CNTY 21,300,484

TOWN 92,000

PROPERTY TAXPAYER'S BILL OF RIGHTS

The Total Assessed Value of this property is:

The Uniform Percentage of Value used to establish assessments in your municipality was: The assessor estimates the Full Market Value of this property as of July 1, 2015 was:

If you feel your assessment is too high, you have the right to seek a reduction in the future. For further information, please talk to your assessor or go to www.cattco.org/real_property. Please note that the period for filing complaints on the above assessment has passed.

For more information, call your assessor at 716/492-0961

Value Tax Purpose Full Value Estimate Value Exemption Exemption Tax Purpose Full Value Estimate

PROPERTY TAXES Taxing Purpose	<u>S</u>	Total Tax Levy	% Change From <u>Prior Year</u>	Taxable Assessed Value or Units	Rates per \$1000 or per Unit	Tax Amount
County Tax - 2017		54,596,538	2.2	165,000.00	12.854959	2,121.07
Town Tax - 2017		486,474	0.5	165,000.00	4.152014	685.08
Famersville Fire	TOTAL	18,920	-6.8	165,000.00	.922197	152.16
If 65 or over, and this is your primary residence, you may be						
eligible for a Sr. Citizen exemption. You must apply by 3/1.						

Property description(s): 20 06 03

Penaity/Interest	Amount	<u> 1 otai Due</u>
0.00	2,958.31	2,958.31
29.58	2,958.31	2,987.89
59.17	2,958.31	3,017.48
	0.00 29.58	0.00 2,958.31 29.58 2,958.31

TOTAL TAXES DUE

\$2,958.31

Apply For Third Party Notification By: 12/15/2017

CHECK BOX [] AND RETURN ENTIRE BILL FOR RECEIPT

Bill No. 000954 2017 TOWN & COUNTY TAXES 044200 14.004-1-1.2 RECEIVER'S STUB Town of: Freedom Pay By: 01/31/2017 Bank Code 012 0.00 2.958.31 2.958.31 School: Yorkshire/pioneer 02/28/2017 29.58 2,958.31 2,987.89 Property Address: 851 Phillipi Rd TOTAL TAXES DUE 03/31/2017 59.17 2,958.31 3,017.48 \$2,958.31

Pataye Timothy M Pataye Crystal L 851 Phillipi Rd Freedom, NY 14065



* For Fiscal Year 01/01/2017 to 12/31/2017

* Warrant Date 01/01/2017

Bill No. Sequence No.

10.78

000955

976

Page No. 1 of 1

MAKE CHECKS PAYABLE TO:

Freedom Tax Collector 1188 Eagle Street POB 89 Sandusky, NY 14133

716-492-0961 ext 1

TO PAY IN PERSON

1188 Eagle St Mon 9:00AM-1PM Wed noon-3PM (Jan only) Thurs 12-3PM (Jan only) & 6-8 Fri 9:00AM-1PM

Sat 9:00AM - Noon

Patterson Barbara 11248 Scotch Rd Freedom, NY 14065

SWIS S/B/L ADDRESS & LEGAL DESCRIPTION & CK DIGIT

14.002-2-38 044200 Address: 11248 Scotch Rd Town of: Freedom

School: Yorkshire/pioneer

NYS Tax & Finance School District Code:

35,900

100.00

35,900

270 - Mfg housing Roll Sect. 1

Parcel Acreage:

Account No.

Bank Code

Estimated State Aid:

CNTY 21,300,484

TOWN 92,000

PROPERTY TAXPAYER'S BILL OF RIGHTS

The Total Assessed Value of this property is:

For more information, call your assessor at 716/492-0961

The Uniform Percentage of Value used to establish assessments in your municipality was: The assessor estimates the Full Market Value of this property as of July 1, 2015 was:

If you feel your assessment is too high, you have the right to seek a reduction in the future. For further information, please talk to your assessor or go to www.cattco.org/real_property. Please note that the period for filing complaints on the above assessment has passed.

Exemption	<u>Value</u> <u>Tax Purpose</u> <u>F</u>	ıll Value Estimate	Exemption	<u>Value</u> <u>Tax Purpose</u>	Full Value Estimate
Vetcom Cts	8,975 CO/TOWN/SCH	8,975	Aged C/t/s	13,463 COUNTY	13,463
Aged C/t/s	13,463 TOWN	13,463			

PROPERTY TAXES Taxing Purpose	Total Tax Levy	% Change From <u>Prior Year</u>	Taxable Assessed Value or Units	Rates per \$1000 or per Unit	Tax Amount	
County Tax - 2017	54,596,538	2.2	13,462.00	12.854959	173.05	
Town Tax - 2017	486,474	0.5	13,462.00	4.152014	55.89	
Arcade Fire TOTA	AL 45,669	-13.8	35,900.00	.542396	19.47	
If 65 or over, and this is your primary residence, you may be						
eligible for a Sr. Citizen exemption. You must apply by 3/1.						

Property description(s): 05	06 03 Lot 2	2-Czesak Sub Div	Ff 990.00
PENALTY SCHEDULE	Penalty/Interest	Amount	Total Due
Due By: 01/31/2017	0.00	248.41	248.41
02/28/2017	2.48	248.41	250.89
03/31/2017	4.97	248.41	253.38

TOTAL TAXES DUE

\$248.41

Apply For Third Party Notification By: 12/15/2017

CHECK BOX [] AND RETURN ENTIRE BILL FOR RECEIPT

Bill No. 000955 2017 TOWN & COUNTY TAXES 044200 14.002-2-38 RECEIVER'S STUB Town of: Freedom Pay By: 01/31/2017 **Bank Code** 0.00 248.41 248.41 School: Yorkshire/pioneer 02/28/2017 2.48 248.41 250.89 Property Address: 11248 Scotch Rd TOTAL TAXES DUE 03/31/2017 4.97 248.41 253.38 \$248.41

Patterson Barbara 11248 Scotch Rd Freedom, NY 14065



* For Fiscal Year 01/01/2017 to 12/31/2017

* Warrant Date 01/01/2017

Bill No. Sequence No.

000956

977

Page No. 1 of 1

MAKE CHECKS PAYABLE TO:

Freedom Tax Collector 1188 Eagle Street POB 89 Sandusky, NY 14133

716-492-0961 ext 1

TO PAY IN PERSON

1188 Eagle St Mon 9:00AM-1PM Wed noon-3PM (Jan only) Thurs 12-3PM (Jan only) & 6-8 Fri 9:00AM-1PM

Sat 9:00AM - Noon

Pawlowski Joseph M Pawlowski Barbara J 11147 Rte 98 Freedom, NY 14065

SWIS S/B/L ADDRESS & LEGAL DESCRIPTION & CK DIGIT

14.001-3-22.1 044200 Address: 11147 Rte. 98 Town of: Freedom

Yorkshire/pioneer School:

NYS Tax & Finance School District Code:

110,900

100.00

110,900

210 - 1 Family Res Roll Sect. 1 Parcel Acreage: 5.50

Account No.

Bank Code

Estimated State Aid:

CNTY 21,300,484

TOWN 92,000

PROPERTY TAXPAYER'S BILL OF RIGHTS

The Total Assessed Value of this property is:

The Uniform Percentage of Value used to establish assessments in your municipality was: The assessor estimates the Full Market Value of this property as of July 1, 2015 was:

If you feel your assessment is too high, you have the right to seek a reduction in the future. For further information, please talk to your assessor or go to www.cattco.org/real_property. Please note that the period for filing complaints

on the above assessment has passed.

For more information, call your assessor at 716/492-0961

Value Tax Purpose Full Value Estimate Value Exemption Exemption Tax Purpose Full Value Estimate

PROPERTY TAXE	E <u>S</u>		% Change From	Taxable Assessed Value or Units	Rates per \$1000	
Taxing Purpose		Total Tax Levy	Prior Year	Tunus Tabbesseu Vuide 62 Cinus	or per Unit	Tax Amount
County Tax - 2017		54,596,538	2.2	110,900.00	12.854959	1,425.61
Town Tax - 2017		486,474	0.5	110,900.00	4.152014	460.46
Arcade Fire	TOTAL	45,669	-13.8	110,900.00	.542396	60.15
If 65 or over, and this is your primary residence, you may be						
eligible for a Sr. Citizen exemption. You must apply by 3/1.						

Property description(s): 29 06 03

Penalty/Interest	<u>Amount</u>	Total Due
0.00	1,946.22	1,946.22
19.46	1,946.22	1,965.68
38.92	1,946.22	1,985.14
	0.00 19.46	0.00 1,946.22 19.46 1,946.22

TOTAL TAXES DUE

\$1,946.22

Apply For Third Party Notification By: 12/15/2017

CHECK BOX [] AND RETURN ENTIRE BILL FOR RECEIPT

Bill No. 000956 2017 TOWN & COUNTY TAXES 044200 14.001-3-22.1 RECEIVER'S STUB Town of: Freedom Pay By: 01/31/2017 **Bank Code** 0.00 1.946.22 1,946.22 School: Yorkshire/pioneer 02/28/2017 19.46 1,946.22 1,965.68 Property Address: 11147 Rte. 98 TOTAL TAXES DUE 1,946.22 03/31/2017 38.92 1,985.14 \$1,946.22

Pawlowski Joseph M Pawlowski Barbara J 11147 Rte 98 Freedom, NY 14065



* For Fiscal Year 01/01/2017 to 12/31/2017

* Warrant Date 01/01/2017

Bill No. Sequence No.

16.70

000957 978

Page No.

1 of 1

MAKE CHECKS PAYABLE TO:

Freedom Tax Collector 1188 Eagle Street POB 89 Sandusky, NY 14133

716-492-0961 ext 1

TO PAY IN PERSON

Sat 9:00AM - Noon

1188 Eagle St Mon 9:00AM-1PM Wed noon-3PM (Jan only) Thurs 12-3PM (Jan only) & 6-8 Fri 9:00AM-1PM

Pawlowski Michael J Pawlowski Tami L 450 Freedom Rd Freedom, NY 14065

SWIS S/B/L ADDRESS & LEGAL DESCRIPTION & CK DIGIT

14.002-1-7.7 044200 Address: 450 Freedom Rd Town of: Freedom

School: Yorkshire/pioneer

NYS Tax & Finance School District Code:

141,400

100.00

141,400

240 - Rural res Roll Sect. 1

Parcel Acreage:

Account No.

Bank Code

Estimated State Aid:

CNTY 21,300,484

TOWN 92,000

PROPERTY TAXPAYER'S BILL OF RIGHTS

The Total Assessed Value of this property is:

The Uniform Percentage of Value used to establish assessments in your municipality was: The assessor estimates the Full Market Value of this property as of July 1, 2015 was:

If you feel your assessment is too high, you have the right to seek a reduction in the future. For further information, please talk to your assessor or go to www.cattco.org/real_property. Please note that the period for filing complaints on the above assessment has passed.

Value Tax Purpose Full Value Estimate Value Exemption Exemption Tax Purpose Full Value Estimate

PROPERTY TAXI Taxing Purpose	<u>ES</u>	Total Tax Levy	% Change From <u>Prior Year</u>	Taxable Assessed Value or Units	Rates per \$1000 or per Unit	Tax Amount
County Tax - 2017		54,596,538	2.2	141,400.00	12.854959	1,817.69
Town Tax - 2017		486,474	0.5	141,400.00	4.152014	587.09
Arcade Fire	TOTAL	45,669	-13.8	141,400.00	.542396	76.69
If 65 or over, and this is your primary residence, you may be						
eligible for a Sr. Citizen exemption. You must apply by 3/1.						
For more information, call your assessor at 716/492-0961						

Property description(s): 13 06 03

PENALTY SCHEDULE	renaity/interest	Amount	1 otai Due
Due By: 01/31/2017	0.00	2,481.47	2,481.47
02/28/2017	24.81	2,481.47	2,506.28
03/31/2017	49.63	2,481.47	2,531.10

TOTAL TAXES DUE

\$2,481.47

Apply For Third Party Notification By: 12/15/2017

CHECK BOX [] AND RETURN ENTIRE BILL FOR RECEIPT

Bill No. 000957 2017 TOWN & COUNTY TAXES 044200 14.002-1-7.7 RECEIVER'S STUB Town of: Freedom Pay By: 01/31/2017 **Bank Code** 0.00 2,481,47 2,481,47 School: Yorkshire/pioneer 02/28/2017 24.81 2,481.47 2,506.28 Property Address: TOTAL TAXES DUE 450 Freedom Rd 03/31/2017 49.63 2,481.47 2,531.10 \$2,481.47

Pawlowski Michael J Pawlowski Tami L. 450 Freedom Rd Freedom, NY 14065



* For Fiscal Year 01/01/2017 to 12/31/2017

* Warrant Date 01/01/2017

Bill No. Sequence No.

000958 979

Page No.

1 of 1

MAKE CHECKS PAYABLE TO:

Freedom Tax Collector 1188 Eagle Street POB 89 Sandusky, NY 14133

716-492-0961 ext 1

TO PAY IN PERSON

1188 Eagle St Mon 9:00AM-1PM Wed noon-3PM (Jan only) Thurs 12-3PM (Jan only) & 6-8 Fri 9:00AM-1PM

Sat 9:00AM - Noon

Pavne Michael H Payne Angela L 756 Eagle St Arcade, NY 14009

SWIS S/B/L ADDRESS & LEGAL DESCRIPTION & CK DIGIT

6.004-1-1.3 044200 Address: 756 Eagle St Town of: Freedom

School: Yorkshire/pioneer

NYS Tax & Finance School District Code:

61.900

100.00

61.900

210 - 1 Family Res Roll Sect. 1 1.85

Parcel Acreage: Account No.

Bank Code

Estimated State Aid:

CNTY 21,300,484

TOWN 92,000

PROPERTY TAXPAYER'S BILL OF RIGHTS

The Total Assessed Value of this property is:

The Uniform Percentage of Value used to establish assessments in your municipality was:

The assessor estimates the Full Market Value of this property as of July 1, 2015 was:

If you feel your assessment is too high, you have the right to seek a reduction in the future. For further information, please talk to your assessor or go to www.cattco.org/real_property. Please note that the period for filing complaints on the above assessment has passed.

Value Tax Purpose Full Value Estimate Value Exemption Exemption Tax Purpose Full Value Estimate

PROPERTY TAXES <u>Taxing Purpose</u>	_	Total Tax Levy	% Change From <u>Prior Year</u>	Taxable Assessed Value or Units	Rates per \$1000 or per Unit	Tax Amount
County Tax - 2017		54,596,538	2.2	61,900.00	12.854959	795.72
Town Tax - 2017		486,474	0.5	61,900.00	4.152014	257.01
Arcade Fire	TOTAL	45,669	-13.8	61,900.00	.542396	33.57
If 65 or over, and this is your primary residence, you may be						
eligible for a Sr. Citizen exemption. You must apply by 3/1.						
For more information, call your assessor at 716/492-0961						

PENALTY SCHEDULE	Penalty/Interest	Amount	Total Due	TOTAL TAYED DIE	¢1 007 20
Due By: 01/31/2017	0.00	1,086.30	1,086.30	TOTAL TAXES DUE	\$1,086.30
02/28/2017	10.86	1,086.30	1,097.16		
03/31/2017	21.73	1,086.30	1,108.03		

Apply For Third Party Notification By: 12/15/2017

CHECK BOX [] AND RETURN ENTIRE BILL FOR RECEIPT

Bill No. 000958 2017 TOWN & COUNTY TAXES 044200 RECEIVER'S STUB 6.004-1-1.3 Town of: Freedom Pay By: 01/31/2017 **Bank Code** 0.00 1.086.30 1.086.30 School: Yorkshire/pioneer 02/28/2017 10.86 1,086.30 1,097.16 Property Address: TOTAL TAXES DUE 756 Eagle St 03/31/2017 21.73 1,086.30 1,108.03 \$1,086.30

Payne Michael H Payne Angela L 756 Eagle St Arcade, NY 14009



* For Fiscal Year 01/01/2017 to 12/31/2017

* Warrant Date 01/01/2017

Bill No. Sequence No.

9.95

000959 980

Page No.

1 of 1

MAKE CHECKS PAYABLE TO:

Freedom Tax Collector 1188 Eagle Street POB 89 Sandusky, NY 14133

716-492-0961 ext 1

TO PAY IN PERSON

1188 Eagle St Mon 9:00AM-1PM Wed noon-3PM (Jan only) Thurs 12-3PM (Jan only) & 6-8

Fri 9:00AM-1PM Sat 9:00AM - Noon

Peiffer Rita M 600 Lebrun Rd Amherst, NY 14226

SWIS S/B/L ADDRESS & LEGAL DESCRIPTION & CK DIGIT

6.004-1-8 044200 Address: North Rd Town of: Freedom

Yorkshire/pioneer School:

NYS Tax & Finance School District Code:

312 - Vac w/imprv Roll Sect. 1

Account No.

Parcel Acreage:

Bank Code

CNTY 21,300,484 **Estimated State Aid:** 24,000

100.00

24,000

TOWN 92,000

PROPERTY TAXPAYER'S BILL OF RIGHTS

The Total Assessed Value of this property is:

The Uniform Percentage of Value used to establish assessments in your municipality was:

The assessor estimates the Full Market Value of this property as of July 1, 2015 was:

If you feel your assessment is too high, you have the right to seek a reduction in the future. For further information, please talk to your assessor or go to www.cattco.org/real_property. Please note that the period for filing complaints on the above assessment has passed.

Value Tax Purpose Full Value Estimate Value Exemption Exemption Tax Purpose Full Value Estimate

PROPERTY TAX	<u>ES</u>		% Change From	Taxable Assessed Value or Units	Rates per \$1000	
Taxing Purpose		Total Tax Levy	Prior Year		or per Unit	Tax Amount
County Tax - 2017		54,596,538	2.2	24,000.00	12.854959	308.52
Town Tax - 2017		486,474	0.5	24,000.00	4.152014	99.65
Arcade Fire	TOTAL	45,669	-13.8	24,000.00	.542396	13.02
If 65 or over, and this is your primary residence, you may be						
eligible for a Sr. Ci	tizen exemption.	You must apply by 3/1.				
For more informati	on call your asse	essor at 716/492-0961				

Property description(s): 08/15/16 06 03

Penalty/Interest	<u>Amount</u>	Total Due
0.00	421.19	421.19
4.21	421.19	425.40
8.42	421.19	429.61
	0.00 4.21	0.00 421.19 4.21 421.19

TOTAL TAXES DUE

\$421.19

Apply For Third Party Notification By: 12/15/2017

CHECK BOX [] AND RETURN ENTIRE BILL FOR RECEIPT

Bill No. 000959 2017 TOWN & COUNTY TAXES RECEIVER'S STUB 044200 6.004-1-8 Town of: Freedom Pay By: 01/31/2017 **Bank Code** 0.00 421.19 421.19 School: Yorkshire/pioneer 02/28/2017 4.21 421.19 425.40 Property Address: TOTAL TAXES DUE North Rd 03/31/2017 421.19 429.61 8.42 \$421.19

Peiffer Rita M 600 Lebrun Rd Amherst, NY 14226



* For Fiscal Year 01/01/2017 to 12/31/2017

* Warrant Date 01/01/2017

Bill No. Sequence No.

000960 981

Page No.

1 of 1

MAKE CHECKS PAYABLE TO:

Freedom Tax Collector 1188 Eagle Street POB 89 Sandusky, NY 14133

716-492-0961 ext 1

TO PAY IN PERSON

1188 Eagle St Mon 9:00AM-1PM Wed noon-3PM (Jan only) Thurs 12-3PM (Jan only) & 6-8 Fri 9:00AM-1PM

Sat 9:00AM - Noon

Pemberton Roy T Pemberton Lynette R 1043 Eagle Št Freedom, NY 14065

SWIS S/B/L ADDRESS & LEGAL DESCRIPTION & CK DIGIT

6.003-5-13.7 044200 Address: 1043 Eagle St Town of: Freedom

School: Yorkshire/pioneer

NYS Tax & Finance School District Code: 210 - 1 Family Res Roll Sect. 1

110,300

100.00

110,300

Parcel Dimensions: 140.00 X 247.25 1179 Account No. **Bank Code** 017

Estimated State Aid:

CNTY 21,300,484

TOWN 92,000

PROPERTY TAXPAYER'S BILL OF RIGHTS

The Total Assessed Value of this property is:

For more information, call your assessor at 716/492-0961

The Uniform Percentage of Value used to establish assessments in your municipality was: The assessor estimates the Full Market Value of this property as of July 1, 2015 was:

If you feel your assessment is too high, you have the right to seek a reduction in the future. For further information, please talk to your assessor or go to www.cattco.org/real_property. Please note that the period for filing complaints

on the above assessment has passed. Value

Value Tax Purpose Full Value Estimate Exemption Exemption Tax Purpose Full Value Estimate Vetcom Cts 20,000 CO/TOWN/SCH 20,000

PROPERTY TAX	<u>ES</u>		% Change From	Taxable Assessed Value or Units	Rates per \$1000	
Taxing Purpose		Total Tax Levy	Prior Year	Tunuse Tablessed Value of Chills	or per Unit	Tax Amount
County Tax - 2017		54,596,538	2.2	90,300.00	12.854959	1,160.80
Town Tax - 2017		486,474	0.5	90,300.00	4.152014	374.93
Arcade Fire	TOTAL	45,669	-13.8	110,300.00	.542396	59.83
If 65 or over, and this is your primary residence, you may be						
eligible for a Sr. Ci	tizen exemption	. You must apply by 3/1.				

Property description(s): 31 06 03

PENALTY SCHEDULE	Penalty/Interest	Amount	Total Due
Due By: 01/31/2017	0.00	1,595.56	1,595.56
02/28/2017	15.96	1,595.56	1,611.52
03/31/2017	31.91	1,595.56	1,627.47

TOTAL TAXES DUE

\$1,595.56

Apply For Third Party Notification By: 12/15/2017

CHECK BOX [] AND RETURN ENTIRE BILL FOR RECEIPT

Bill No. 000960 2017 TOWN & COUNTY TAXES 044200 6.003-5-13.7 RECEIVER'S STUB Town of: Freedom Pay By: 01/31/2017 Bank Code 017 0.00 1.595.56 1,595.56 School: Yorkshire/pioneer 02/28/2017 15.96 1,595.56 1,611.52 Property Address: TOTAL TAXES DUE 1043 Eagle St 03/31/2017 31.91 1,595.56 1,627.47 \$1,595.56

Pemberton Roy T Pemberton Lynette R 1043 Eagle St Freedom, NY 14065



* For Fiscal Year 01/01/2017 to 12/31/2017

* Warrant Date 01/01/2017

Bill No. Sequence No. Page No.

000961 982

1 of 1

MAKE CHECKS PAYABLE TO:

Freedom Tax Collector 1188 Eagle Street POB 89 Sandusky, NY 14133

716-492-0961 ext 1

TO PAY IN PERSON

1188 Eagle St Mon 9:00AM-1PM Wed noon-3PM (Jan only) Thurs 12-3PM (Jan only) & 6-8

Fri 9:00AM-1PM Sat 9:00AM - Noon

Perez Lisa M

10290 Delavan Elton Rd Delevan, NY 14042-9643

SWIS S/B/L ADDRESS & LEGAL DESCRIPTION & CK DIGIT

22.002-1-14 044200

Address: 10290 Delevan - Elton Rd

Town of: Freedom

Yorkshire/pioneer School:

NYS Tax & Finance School District Code:

210 - 1 Family Res Roll Sect. 1 185.70 X 170.00

Parcel Dimensions: Account No.

Bank Code

CNTY 21,300,484 **Estimated State Aid:**

30,600

100.00

30,600

TOWN 92,000

PROPERTY TAXPAYER'S BILL OF RIGHTS

The Total Assessed Value of this property is:

The Uniform Percentage of Value used to establish assessments in your municipality was:

The assessor estimates the Full Market Value of this property as of July 1, 2015 was:

If you feel your assessment is too high, you have the right to seek a reduction in the future. For further information, please talk to your assessor or go to www.cattco.org/real_property. Please note that the period for filing complaints on the above assessment has passed.

Value Tax Purpose Full Value Estimate Value Exemption Exemption Tax Purpose Full Value Estimate

PROPERTY TAXES		% Change From	Taxable Assessed Value or Units	Rates per \$1000	
Taxing Purpose	Total Tax Levy	Prior Year		or per Unit	Tax Amount
County Tax - 2017	54,596,538	2.2	30,600.00	12.854959	393.36
Town Tax - 2017	486,474	0.5	30,600.00	4.152014	127.05
Delevan Fire TOTAL	10,000	0.0	30,600.00	.422232	12.92
If 65 or over, and this is your primary residence, you may be					
eligible for a Sr. Citizen exemp	otion. You must apply by 3/1.				
For more information, call you	r assessor at 716/492-0961				

Property description(s): 18 06 04

renaity/interest	Amount	<u> 1 otai Due</u>
0.00	533.33	533.33
5.33	533.33	538.66
10.67	533.33	544.00
	0.00 5.33	5.33 533.33

TOTAL TAXES DUE

\$533.33

Apply For Third Party Notification By: 12/15/2017

CHECK BOX [] AND RETURN ENTIRE BILL FOR RECEIPT

Bill No. 000961 2017 TOWN & COUNTY TAXES 044200 RECEIVER'S STUB 22.002-1-14 Freedom Town of: Pay By: 01/31/2017 **Bank Code** 0.00 533.33 533.33 School: Yorkshire/pioneer 02/28/2017 5.33 533.33 538.66 Property Address: 10290 Delevan - Elton Rd TOTAL TAXES DUE 03/31/2017 10.67 544.00 533.33 \$533.33

Perez Lisa M 10290 Delavan Elton Rd Delevan, NY 14042-9643



* For Fiscal Year 01/01/2017 to 12/31/2017

* Warrant Date 01/01/2017

Bill No. Sequence No.

000962 983

nence No. 983 Page No. 1 of 1

MAKE CHECKS PAYABLE TO:

Freedom Tax Collector 1188 Eagle Street POB 89 Sandusky, NY 14133

716-492-0961 ext 1

TO PAY IN PERSON

Sat 9:00AM - Noon

1188 Eagle St Mon 9:00AM-1PM Wed noon-3PM (Jan only) Thurs 12-3PM (Jan only) & 6-8 Fri 9:00AM-1PM

Perfetto Douglas 1830 State St

Anchorage, AK 99504

SWIS S/B/L ADDRESS & LEGAL DESCRIPTION & CK DIGIT

044200 14.002-1-7.5 Address: 11315 North Rd Freedom

School: Yorkshire/pioneer

NYS Tax & Finance School District Code:

103,600

100.00

103,600

270 - Mfg housing Roll Sect. 1

Parcel Acreage: 140.10 Account No. 1159

Bank Code

Estimated State Aid:

CNTY 21,300,484

TOWN 92,000

PROPERTY TAXPAYER'S BILL OF RIGHTS

The Total Assessed Value of this property is:

The **Uniform Percentage of Value** used to establish assessments in your municipality was:

The assessor estimates the **Full Market Value** of this property **as of July 1, 2015 was:**

If you feel your assessment is too high, you have the right to seek a reduction in the future. For further information, please talk to your assessor or go to www.cattco.org/real_property. Please note that the period for filing complaints

on the above assessment has passed.

Exemption Value Tax Purpose Full Value Estimate **Exemption** Value Tax Purpose Full Value Estimate

PROPERTY TAX Taxing Purpose	ES	Total Tax Levy	% Change From Prior Year	Taxable Assessed Value or Units	Rates per \$1000 or per Unit	Tax Amount
County Tax - 2017		54,596,538	2.2	103.600.00	12.854959	1,331.77
Town Tax - 2017		486,474	0.5	103,600.00	4.152014	430.15
Arcade Fire	TOTAL	45,669	-13.8	103,600.00	.542396	56.19
If 65 or over, and this is your primary residence, you may be						
eligible for a Sr. Citizen exemption. You must apply by 3/1.						
For more information, call your assessor at 716/492-0961						

Property description(s): 13/14/22 06 03

PENALTY SCHEDULE	Penaity/Interest	Amount	<u> 1 otai Due</u>
Due By: 01/31/2017	0.00	1,818.11	1,818.11
02/28/2017	18.18	1,818.11	1,836.29
03/31/2017	36.36	1,818.11	1,854.47

TOTAL TAXES DUE

\$1,818.11

Apply For Third Party Notification By: 12/15/2017

Taxes paid by _____CA CH

CHECK BOX [] AND RETURN ENTIRE BILL FOR RECEIPT

Bill No. 000962 2017 TOWN & COUNTY TAXES 044200 14.002-1-7.5 RECEIVER'S STUB Town of: Freedom Pay By: 01/31/2017 **Bank Code** 0.00 1.818.11 1.818.11 School: Yorkshire/pioneer 02/28/2017 18.18 1,818.11 1,836.29 Property Address: 11315 North Rd TOTAL TAXES DUE 03/31/2017 1,818.11 1,854.47 36.36 \$1,818.11

Perfetto Douglas 1830 State St Anchorage, AK 99504



* For Fiscal Year 01/01/2017 to 12/31/2017

* Warrant Date 01/01/2017

Bill No. Sequence No.

000963

Page No.

984 1 of 1

MAKE CHECKS PAYABLE TO:

Freedom Tax Collector 1188 Eagle Street POB 89 Sandusky, NY 14133

716-492-0961 ext 1

TO PAY IN PERSON

1188 Eagle St Mon 9:00AM-1PM Wed noon-3PM (Jan only) Thurs 12-3PM (Jan only) & 6-8 Fri 9:00AM-1PM

Sat 9:00AM - Noon

Perkins Mark E Perkins Brooke M 866 Phillippi Rd Freedom, NY 14065

SWIS S/B/L ADDRESS & LEGAL DESCRIPTION & CK DIGIT

14.002-1-16.3 044200 Address: 866 Phillipi Rd Town of: Freedom

School: Yorkshire/pioneer

NYS Tax & Finance School District Code:

210 - 1 Family Res Roll Sect. 1

6.40

Parcel Acreage: Account No.

Bank Code

CNTY 21,300,484 **Estimated State Aid:**

221,600

100.00

221,600

TOWN 92,000

PROPERTY TAXPAYER'S BILL OF RIGHTS

The Total Assessed Value of this property is:

The Uniform Percentage of Value used to establish assessments in your municipality was: The assessor estimates the Full Market Value of this property as of July 1, 2015 was:

If you feel your assessment is too high, you have the right to seek a reduction in the future. For further information, please talk to your assessor or go to www.cattco.org/real_property. Please note that the period for filing complaints on the above assessment has passed.

Value Tax Purpose Full Value Estimate Value Exemption Exemption Tax Purpose Full Value Estimate

PROPERTY TAX Taxing Purpose	KES	Total Tax Levy	% Change From <u>Prior Year</u>	Taxable Assessed Value or Units	Rates per \$1000 or per Unit	Tax Amount
County Tax - 2017		54,596,538	2.2	221,600.00	12.854959	2,848.66
Town Tax - 2017		486,474	0.5	221,600.00	4.152014	920.09
Arcade Fire	TOTAL	45,669	-13.8	221,600.00	.542396	120.19
If 65 or over, and this is your primary residence, you may be						

eligible for a Sr. Citizen exemption. You must apply by 3/1. For more information, call your assessor at 716/492-0961

MAY BE SUBJECT TO PAYMENT UNDER AG DIST LAW UNTIL 2016

Property description(s): 21 06 03

Penalty/Interest	<u>Amount</u>	Total Due
0.00	3,888.94	3,888.94
38.89	3,888.94	3,927.83
77.78	3,888.94	3,966.72
	0.00 38.89	0.00 3,888.94 38.89 3,888.94

TOTAL TAXES DUE

\$3,888.94

Apply For Third Party Notification By: 12/15/2017

Freedom

Yorkshire/pioneer

866 Phillipi Rd

CHECK BOX [] AND RETURN ENTIRE BILL FOR RECEIPT

2017 TOWN & COUNTY TAXES RECEIVER'S STUB

Pay By: 01/31/2017 0.00 3.888.94 3,888,94 02/28/2017 38.89 3,888.94 3,927.83 03/31/2017 77.78 3,888.94 3,966.72

Bank Code TOTAL TAXES DUE

Bill No.

\$3,888.94

044200 14.002-1-16.3

000963

Perkins Mark E Perkins Brooke M 866 Phillippi Rd Freedom, ÑY 14065

Town of:

School:

Property Address:



* For Fiscal Year 01/01/2017 to 12/31/2017

* Warrant Date 01/01/2017

Bill No. Sequence No. Page No.

000964 985

1 of 1

MAKE CHECKS PAYABLE TO:

Freedom Tax Collector 1188 Eagle Street POB 89 Sandusky, NY 14133

716-492-0961 ext 1

TO PAY IN PERSON

Sat 9:00AM - Noon

1188 Eagle St Mon 9:00AM-1PM Wed noon-3PM (Jan only) Thurs 12-3PM (Jan only) & 6-8 Fri 9:00AM-1PM

Perry Harold J Perry Joan M

2515 California Hill Rd Delevan, NY 14042

SWIS S/B/L ADDRESS & LEGAL DESCRIPTION & CK DIGIT

13.002-1-24.8 044200

Address: 2515 California Hill Rd

Town of: Freedom

School: Yorkshire/pioneer

NYS Tax & Finance School District Code:

145,200

100.00

145,200

210 - 1 Family Res Roll Sect. 1

Parcel Acreage: 9.71

Account No.

Bank Code

CNTY 21,300,484 **Estimated State Aid:**

TOWN 92,000

PROPERTY TAXPAYER'S BILL OF RIGHTS

The Total Assessed Value of this property is:

For more information, call your assessor at 716/492-0961

The Uniform Percentage of Value used to establish assessments in your municipality was: The assessor estimates the Full Market Value of this property as of July 1, 2015 was:

If you feel your assessment is too high, you have the right to seek a reduction in the future. For further information,

please talk to your assessor or go to www.cattco.org/real_property. Please note that the period for filing complaints on the above assessment has passed.

Value Tax Purpose Full Value Estimate Value Exemption Exemption Tax Purpose Full Value Estimate

PROPERTY TAXES	<u>S</u>	m + 1m - x	% Change From	Taxable Assessed Value or Units	Rates per \$1000	T
Taxing Purpose		Total Tax Levy	<u>Prior Year</u>		<u>or per Unit</u>	Tax Amount
County Tax - 2017		54,596,538	2.2	145,200.00	12.854959	1,866.54
Town Tax - 2017		486,474	0.5	145,200.00	4.152014	602.87
Delevan Fire	TOTAL	10,000	0.0	145,200.00	.422232	61.31
If 65 or over, and this is your primary residence, you may be						
eligible for a Sr. Citizen exemption. You must apply by 3/1.						

Property description(s): 29 06 04

Penalty/Interest	<u>Amount</u>	Total Due
0.00	2,530.72	2,530.72
25.31	2,530.72	2,556.03
50.61	2,530.72	2,581.33
	25.31	0.00 2,530.72 25.31 2,530.72

TOTAL TAXES DUE

\$2,530.72

Apply For Third Party Notification By: 12/15/2017

CHECK BOX [] AND RETURN ENTIRE BILL FOR RECEIPT

Bill No. 000964 2017 TOWN & COUNTY TAXES 044200 13.002-1-24.8 RECEIVER'S STUB Town of: Freedom Pay By: 01/31/2017 **Bank Code** 0.00 2,530,72 2,530.72 School: Yorkshire/pioneer 02/28/2017 25.31 2,530.72 2,556.03 Property Address: 2515 California Hill Rd TOTAL TAXES DUE 03/31/2017 50.61 2,530.72 2,581.33 \$2,530.72

Perry Harold J Perry Joan M 2515 California Hill Rd Delevan, NY 14042



* For Fiscal Year 01/01/2017 to 12/31/2017

* Warrant Date 01/01/2017

Bill No. Sequence No.

Page No.

000965

1 of 1

986

MAKE CHECKS PAYABLE TO:

Freedom Tax Collector 1188 Eagle Street POB 89 Sandusky, NY 14133

716-492-0961 ext 1

TO PAY IN PERSON

1188 Eagle St Mon 9:00AM-1PM Wed noon-3PM (Jan only) Thurs 12-3PM (Jan only) & 6-8 Fri 9:00AM-1PM

Sat 9:00AM - Noon

Peters Evelvn E 11733 North Rd Freedom, NY 14065

SWIS S/B/L ADDRESS & LEGAL DESCRIPTION & CK DIGIT

6.004-1-42 044200 Address: 11733 North Rd Town of: Freedom

Yorkshire/pioneer School:

NYS Tax & Finance School District Code:

210 - 1 Family Res Roll Sect. 1

5.38

Parcel Acreage:

Account No.

Bank Code

CNTY 21,300,484 **Estimated State Aid:** 57,800

100.00

57,800

TOWN 92,000

PROPERTY TAXPAYER'S BILL OF RIGHTS

The Total Assessed Value of this property is:

For more information, call your assessor at 716/492-0961

The Uniform Percentage of Value used to establish assessments in your municipality was: The assessor estimates the Full Market Value of this property as of July 1, 2015 was:

If you feel your assessment is too high, you have the right to seek a reduction in the future. For further information, please talk to your assessor or go to www.cattco.org/real_property. Please note that the period for filing complaints on the above assessment has passed.

Value Tax Purpose Full Value Estimate Value Tax Purpose Exemption Exemption Full Value Estimate Aged C/t/s 28,900 TOWN 28,900 COUNTY 28,900 Aged C/t/s 28,900

PROPERTY TAX Taxing Purpose		Total Tax Levy	% Change From <u>Prior Year</u>	Taxable Assessed Value or Units	Rates per \$1000 or per Unit	<u>Tax Amount</u>
County Tax - 2017	7	54,596,538	2.2	28,900.00	12.854959	371.51
Town Tax - 2017		486,474	0.5	28,900.00	4.152014	119.99
Arcade Fire	TOTAL	45,669	-13.8	57,800.00	.542396	31.35
If 65 or over, and	this is your prima	ry residence, you may be				
eligible for a Sr. C	itizen exemption	You must apply by 3/1				

Property description(s): 15 06 03

PENALTY SCHEDULE	Penalty/Interest	Amount	Total Due
Due By: 01/31/2017	0.00	522.85	522.85
02/28/2017	5.23	522.85	528.08
03/31/2017	10.46	522.85	533.31

TOTAL TAXES DUE

\$522.85

Apply For Third Party Notification By: 12/15/2017

CHECK BOX [] AND RETURN ENTIRE BILL FOR RECEIPT

Bill No. 000965 2017 TOWN & COUNTY TAXES 044200 RECEIVER'S STUB 6.004-1-42 Freedom Town of: Pay By: 01/31/2017 **Bank Code** 0.00 522.85 522.85 School: Yorkshire/pioneer 02/28/2017 5.23 522.85 528.08 Property Address: 11733 North Rd TOTAL TAXES DUE 03/31/2017 10.46 522.85 533.31 \$522.85

Peters Evelyn E 11733 North Rd Freedom, NY 14065



* For Fiscal Year 01/01/2017 to 12/31/2017

* Warrant Date 01/01/2017

Bill No. Sequence No.

Page No.

000966 987

1 of 1

MAKE CHECKS PAYABLE TO:

Freedom Tax Collector 1188 Eagle Street POB 89 Sandusky, NY 14133

716-492-0961 ext 1

TO PAY IN PERSON

Sat 9:00AM - Noon

1188 Eagle St Mon 9:00AM-1PM Wed noon-3PM (Jan only) Thurs 12-3PM (Jan only) & 6-8 Fri 9:00AM-1PM

Peterson Anthony M Peterson Kimberly M 11440 Scotch Rd

SWIS S/B/L ADDRESS & LEGAL DESCRIPTION & CK DIGIT

6.004-1-37.15 044200

Address: 11440 Scotch / Hagerdon Rd

Town of: Freedom

School: Yorkshire/pioneer

NYS Tax & Finance School District Code:

131.200

100.00

131.200

210 - 1 Family Res Roll Sect. 1

Parcel Acreage: 4.45 Account No. 1415 **Bank Code** 032

Estimated State Aid:

CNTY 21,300,484

TOWN 92,000

PROPERTY TAXPAYER'S BILL OF RIGHTS

Freedom, NY 14065

The Total Assessed Value of this property is:

The Uniform Percentage of Value used to establish assessments in your municipality was: The assessor estimates the Full Market Value of this property as of July 1, 2015 was:

If you feel your assessment is too high, you have the right to seek a reduction in the future. For further information, please talk to your assessor or go to www.cattco.org/real_property. Please note that the period for filing complaints on the above assessment has passed.

For more information, call your assessor at 716/492-0961

Value Tax Purpose Full Value Estimate Value Exemption Exemption Tax Purpose Full Value Estimate

PROPERTY TAXES <u>Taxing Purpose</u>	<u>3</u>	Total Tax Levy	% Change From <u>Prior Year</u>	Taxable Assessed Value or Units	Rates per \$1000 or per Unit	Tax Amount
County Tax - 2017		54,596,538	2.2	131,200.00	12.854959	1,686.57
Town Tax - 2017		486,474	0.5	131,200.00	4.152014	544.74
Arcade Fire	TOTAL	45,669	-13.8	131,200.00	.542396	71.16
If 65 or over, and this is your primary residence, you may be						
eligible for a Sr. Citizen exemption. You must apply by 3/1.						

Property description(s): 6 6 3

PENALTY SCHEDULE	Penaity/Interest	<u>Amount</u>	<u> 1 otal Due</u>
Due By: 01/31/2017	0.00	2,302.47	2,302.47
02/28/2017	23.02	2,302.47	2,325.49
03/31/2017	46.05	2,302.47	2,348.52

TOTAL TAXES DUE

\$2,302.47

Apply For Third Party Notification By: 12/15/2017

CHECK BOX [] AND RETURN ENTIRE BILL FOR RECEIPT

Bill No. 000966 2017 TOWN & COUNTY TAXES 044200 6.004-1-37.15 RECEIVER'S STUB Town of: Freedom Pay By: 01/31/2017 Bank Code 032 0.00 2,302,47 2,302,47 School: Yorkshire/pioneer 02/28/2017 23.02 2,302.47 2,325.49 Property Address: TOTAL TAXES DUE 11440 Scotch / Hagerdon Rd 2,348.52 03/31/2017 46.05 2,302.47 \$2,302.47

Peterson Anthony M Peterson Kimberly M 11440 Scotch Rd Freedom, NY 14065



* For Fiscal Year 01/01/2017 to 12/31/2017

* Warrant Date 01/01/2017

Bill No. Sequence No.

000967

Page No.

988 1 of 1

MAKE CHECKS PAYABLE TO:

Freedom Tax Collector 1188 Eagle Street POB 89 Sandusky, NY 14133

716-492-0961 ext 1

TO PAY IN PERSON

1188 Eagle St Mon 9:00AM-1PM Wed noon-3PM (Jan only) Thurs 12-3PM (Jan only) & 6-8

Fri 9:00AM-1PM Sat 9:00AM - Noon

Petri Daniel L Petri Heather K PO Box 523 Delevan, NY 14042 SWIS S/B/L ADDRESS & LEGAL DESCRIPTION & CK DIGIT

13.004-1-27.3 044200

Address: 10873 Marble Springs (Co Rd 73)

Town of: Freedom

School: Yorkshire/pioneer

NYS Tax & Finance School District Code:

175,000

100.00

175,000

210 - 1 Family Res Roll Sect. 1

Parcel Acreage: 3.90 Account No.

Bank Code

Estimated State Aid:

CNTY 21,300,484 TOWN 92,000

PROPERTY TAXPAYER'S BILL OF RIGHTS

The Total Assessed Value of this property is:

The Uniform Percentage of Value used to establish assessments in your municipality was: The assessor estimates the Full Market Value of this property as of July 1, 2015 was:

If you feel your assessment is too high, you have the right to seek a reduction in the future. For further information, please talk to your assessor or go to www.cattco.org/real_property. Please note that the period for filing complaints

on the above assessment has passed.

For more information, call your assessor at 716/492-0961

Value Tax Purpose Full Value Estimate Value Exemption Exemption Tax Purpose Full Value Estimate

PROPERTY TAXES <u>Taxing Purpose</u>	<u>3</u>	Total Tax Levy	% Change From <u>Prior Year</u>	Taxable Assessed Value or Units	Rates per \$1000 or per Unit	Tax Amount
County Tax - 2017		54,596,538	2.2	175,000.00	12.854959	2,249.62
Town Tax - 2017		486,474	0.5	175,000.00	4.152014	726.60
Delevan Fire	TOTAL	10,000	0.0	175,000.00	.422232	73.89
If 65 or over, and this is your primary residence, you may be						
eligible for a Sr. Citizen exemption. You must apply by 3/1.						

Property description(s): 28 6 4

PENALTY SCHEDULE	Penaity/Interest	Amount	<u> 1 otai Due</u>
Due By: 01/31/2017	0.00	3,050.11	3,050.11
02/28/2017	30.50	3,050.11	3,080.61
03/31/2017	61.00	3,050.11	3,111.11

TOTAL TAXES DUE

\$3,050.11

Apply For Third Party Notification By: 12/15/2017

CHECK BOX [] AND RETURN ENTIRE BILL FOR RECEIPT

Bill No. 000967 2017 TOWN & COUNTY TAXES 044200 13.004-1-27.3 RECEIVER'S STUB Freedom Town of: Pay By: 01/31/2017 **Bank Code** 0.00 3.050.11 3.050.11 School: Yorkshire/pioneer 02/28/2017 30.50 3,050.11 3,080.61 Property Address: TOTAL TAXES DUE 10873 Marble Springs (Co Rd 73) 03/31/2017 61.00 3,050.11 3,111.11 \$3,050.11

Petri Daniel L Petri Heather K PO Box 523 Delevan, NY 14042



* For Fiscal Year 01/01/2017 to 12/31/2017

* Warrant Date 01/01/2017

Bill No. Sequence No.

000968 989

1 of 1

Page No.

MAKE CHECKS PAYABLE TO:

Freedom Tax Collector 1188 Eagle Street POB 89 Sandusky, NY 14133

716-492-0961 ext 1

TO PAY IN PERSON

Sat 9:00AM - Noon

1188 Eagle St Mon 9:00AM-1PM Wed noon-3PM (Jan only) Thurs 12-3PM (Jan only) & 6-8 Fri 9:00AM-1PM

Pfeffer James W. 11411 Brown School House Road

Freedom, NY 14065

SWIS S/B/L ADDRESS & LEGAL DESCRIPTION & CK DIGIT

13.002-1-7 044200

Address: 11411 Brown School House Rd

Town of: Freedom

School: Yorkshire/pioneer

NYS Tax & Finance School District Code:

240 - Rural res Roll Sect. 1

Parcel Acreage: 29.20

Account No. 0539 **Bank Code** 045

Estimated State Aid:

CNTY 21,300,484

TOWN 92,000

PROPERTY TAXPAYER'S BILL OF RIGHTS

The Total Assessed Value of this property is:

210,000 The Uniform Percentage of Value used to establish assessments in your municipality was: 100.00 The assessor estimates the Full Market Value of this property as of July 1, 2015 was: 210,000

If you feel your assessment is too high, you have the right to seek a reduction in the future. For further information, please talk to your assessor or go to www.cattco.org/real_property. Please note that the period for filing complaints

on the above assessment has passed.

Exemption	Value	Tax Purpose	Full Value Estimate	Exemption	Value	Tax Purpose	Full Value Estimate
------------------	-------	-------------	---------------------	------------------	-------	-------------	---------------------

PROPERTY TAXES		% Change From	Taxable Assessed Value or Units	Rates per \$1000	
Taxing Purpose	Total Tax Levy	<u>Prior Year</u>		or per Unit	Tax Amount
County Tax - 2017	54,596,538	2.2	210,000.00	12.854959	2,699.54
Town Tax - 2017	486,474	0.5	210,000.00	4.152014	871.92
Arcade Fire TOTAL	45,669	-13.8	210,000.00	.542396	113.90
If 65 or over, and this is your primary residence, you may be					
eligible for a Sr. Citizen exemption. You must apply by 3/1.					
For more information, call your assessor at 716/492-0961					

Property description(s): 14 06 04

PENALTY SCHEDULE	renaity/interest	Amount	Total Due
Due By: 01/31/2017	0.00	3,685.36	3,685.36
02/28/2017	36.85	3,685.36	3,722.21
03/31/2017	73.71	3,685.36	3,759.07

TOTAL TAXES DUE

\$3,685.36

000968

13.002-1-7

044200

Apply For Third Party Notification By: 12/15/2017

CHECK BOX [] AND RETURN ENTIRE BILL FOR RECEIPT

Bill No. 2017 TOWN & COUNTY TAXES RECEIVER'S STUB Town of: Freedom Pay By: 01/31/2017 Bank Code 045 0.00 3,685,36 3,685.36 School: Yorkshire/pioneer

02/28/2017 36.85 3,685.36 3,722.21 Property Address: 11411 Brown School House Rd TOTAL TAXES DUE 3,685.36 3,759.07 03/31/2017 73.71 \$3,685.36

Pfeffer James W. 11411 Brown School House Road Freedom, NY 14065



* For Fiscal Year 01/01/2017 to 12/31/2017

* Warrant Date 01/01/2017

Bill No. Sequence No.

000969 990

990 1 of 1

Page No.

MAKE CHECKS PAYABLE TO:

Freedom Tax Collector 1188 Eagle Street POB 89 Sandusky, NY 14133

716-492-0961 ext 1

TO PAY IN PERSON

Sat 9:00AM - Noon

1188 Eagle St Mon 9:00AM-1PM Wed noon-3PM (Jan only) Thurs 12-3PM (Jan only) & 6-8 Fri 9:00AM-1PM

Pfetsch John 1469 Pratt Rd Freedom, NY 14065

SWIS S/B/L ADDRESS & LEGAL DESCRIPTION & CK DIGIT

044200 14.005-2-9 Address: 1469 Pratt Rd Freedom

School: Yorkshire/pioneer

NYS Tax & Finance School District Code:

66,000

100.00

66,000

210 - 1 Family Res **Roll Sect.** 1 **Parcel Dimensions:** 60.00 X 153.76

Account No. 0412 **Bank Code** 017

Estimated State Aid:

CNTY 21,300,484

TOWN 92,000

PROPERTY TAXPAYER'S BILL OF RIGHTS

The Total Assessed Value of this property is:

The Uniform Percentage of Value used to establish assessments in your municipality was: The assessor estimates the Full Market Value of this property as of July 1, 2015 was:

If you feel your assessment is too high, you have the right to seek a reduction in the future. For further information, please talk to your assessor or go to www.cattco.org/real_property. Please note that the period for filing complaints

on the above assessment has passed.

For more information, call your assessor at 716/492-0961

Exemption Value Tax Purpose Full Value Estimate Exemption Value Tax Purpose Full Value Estimate

PROPERTY TAX	<u>ES</u>		% Change From	Taxable Assessed Value or Units	Rates per_\$1000	
Taxing Purpose		Total Tax Levy	<u>Prior Year</u>		<u>or per Unit</u>	Tax Amount
County Tax - 2017		54,596,538	2.2	66,000.00	12.854959	848.43
Town Tax - 2017		486,474	0.5	66,000.00	4.152014	274.03
Arcade Fire	TOTAL	45,669	-13.8	66,000.00	.542396	35.80
Light	TOTAL	2,500	0.0	66,000.00	.249813	16.49
If 65 or over, and this is your primary residence, you may be						
eligible for a Sr. Cit	izen exemption.	You must apply by 3/1.				

Property description(s): 38 06 03

Penalty/Interest	Amount	<u> 1 otal Due</u>
0.00	1,174.75	1,174.75
11.75	1,174.75	1,186.50
23.50	1,174.75	1,198.25
	0.00 11.75	0.00 1,174.75 11.75 1,174.75

TOTAL TAXES DUE

\$1,174.75

Apply For Third Party Notification By: 12/15/2017

Taxes paid by _____CA CH

CHECK BOX [] AND RETURN ENTIRE BILL FOR RECEIPT

		2017 TOWN &	COUNTY TA	AXES		Bill No.	000969
Town of:	Freedom	RECEIVER'	S STUB			044200	14.005-2-9
School:	Yorkshire/pioneer	Pay By: 01/31/2017	0.00	1,174.75	1,174.75	Bank Code	017
Property Address:	1469 Pratt Rd	02/28/2017	11.75	1,174.75	1,186.50	TOTAL T	AXES DUE
r	110) Hutt Ru	03/31/2017	23.50	1,174.75	1,198.25	TOTAL I	\$1 174 75

Pfetsch John 1469 Pratt Rd Freedom, NY 14065



* For Fiscal Year 01/01/2017 to 12/31/2017

* Warrant Date 01/01/2017

Bill No. Sequence No.

000970 991

Page No. 1 of 1

MAKE CHECKS PAYABLE TO:

Freedom Tax Collector 1188 Eagle Street POB 89 Sandusky, NY 14133

716-492-0961 ext 1

TO PAY IN PERSON

1188 Eagle St Mon 9:00AM-1PM Wed noon-3PM (Jan only) Thurs 12-3PM (Jan only) & 6-8

Fri 9:00AM-1PM Sat 9:00AM - Noon

Phetteplace Ryan Morgan Toni 1032 Eagle St Arcade, NY 14009 SWIS S/B/L ADDRESS & LEGAL DESCRIPTION & CK DIGIT

6.003-5-14 044200 Address: 1032 Eagle St Town of: Freedom

School: Yorkshire/pioneer

NYS Tax & Finance School District Code:

108.500

210 - 1 Family Res Roll Sect. 1 Parcel Acreage: 8.14

Account No. 0628 **Bank Code** 017

Estimated State Aid:

CNTY 21,300,484

TOWN 92,000

PROPERTY TAXPAYER'S BILL OF RIGHTS

The Total Assessed Value of this property is:

The Uniform Percentage of Value used to establish assessments in your municipality was: 100.00 The assessor estimates the Full Market Value of this property as of July 1, 2015 was: 108,500

If you feel your assessment is too high, you have the right to seek a reduction in the future. For further information, please talk to your assessor or go to www.cattco.org/real_property. Please note that the period for filing complaints on the above assessment has passed.

For more information, call your assessor at 716/492-0961

Value Tax Purpose Full Value Estimate Value Exemption Exemption Tax Purpose Full Value Estimate

PROPERTY TAX	<u>ES</u>		% Change From	Taxable Assessed Value or Units	Rates per \$1000	
Taxing Purpose		Total Tax Levy	Prior Year	Tunus Tassessed Value of Chills	or per Unit	Tax Amount
County Tax - 2017		54,596,538	2.2	108,500.00	12.854959	1,394.76
Town Tax - 2017		486,474	0.5	108,500.00	4.152014	450.49
Arcade Fire	TOTAL	45,669	-13.8	108,500.00	.542396	58.85
If 65 or over, and the	nis is your prima	ry residence, you may be				
eligible for a Sr. Citizen exemption. You must apply by 3/1.						

Property description(s): 18 06 04

PENALTY SCHEDULE	Penalty/Interest	<u>Amount</u>	Total Due
Due By: 01/31/2017	0.00	1,904.10	1,904.10
02/28/2017	19.04	1,904.10	1,923.14
03/31/2017	38.08	1,904.10	1,942.18

TOTAL TAXES DUE

\$1,904.10

Apply For Third Party Notification By: 12/15/2017

CHECK BOX [] AND RETURN ENTIRE BILL FOR RECEIPT

Bill No. 000970 2017 TOWN & COUNTY TAXES 044200 RECEIVER'S STUB 6.003-5-14 Freedom Town of: Pay By: 01/31/2017 Bank Code 017 0.00 1,904.10 1.904.10 School: Yorkshire/pioneer 02/28/2017 19.04 1,904.10 1,923.14 Property Address: TOTAL TAXES DUE 1032 Eagle St 1,942.18 03/31/2017 38.08 1,904.10 \$1,904.10

Phetteplace Ryan Morgan Toni 1032 Eagle St Arcade, NY 14009



* For Fiscal Year 01/01/2017 to 12/31/2017

* Warrant Date 01/01/2017

Bill No. Sequence No.

18.00

000971 992

Page No.

1 of 1

MAKE CHECKS PAYABLE TO:

Freedom Tax Collector

Sandusky, NY 14133 716-492-0961 ext 1

1188 Eagle Street POB 89

TO PAY IN PERSON

1188 Eagle St Mon 9:00AM-1PM Wed noon-3PM (Jan only) Thurs 12-3PM (Jan only) & 6-8

Fri 9:00AM-1PM Sat 9:00AM - Noon

Phillippi Keith A PO Box 148 Freedom, NY 14065 SWIS S/B/L ADDRESS & LEGAL DESCRIPTION & CK DIGIT

14.003-1-8.1 044200

Address: 10972 Galen Hill Rd

Town of: Freedom

School: Yorkshire/pioneer

NYS Tax & Finance School District Code:

125,000

100.00

125,000

240 - Rural res Roll Sect. 1

Parcel Acreage:

Account No. 0463

Bank Code

Estimated State Aid:

CNTY 21,300,484

TOWN 92,000

PROPERTY TAXPAYER'S BILL OF RIGHTS

The Total Assessed Value of this property is:

The Uniform Percentage of Value used to establish assessments in your municipality was: The assessor estimates the Full Market Value of this property as of July 1, 2015 was:

If you feel your assessment is too high, you have the right to seek a reduction in the future. For further information, please talk to your assessor or go to www.cattco.org/real_property. Please note that the period for filing complaints

on the above assessment has passed.

For more information, call your assessor at 716/492-0961

Value Tax Purpose Full Value Estimate Value Exemption Exemption Tax Purpose Full Value Estimate

PROPERTY TAXE Taxing Purpose	<u>S</u>	Total Tax Levy	% Change From Prior Year	Taxable Assessed Value or Units	Rates per \$1000 or per Unit	Tax Amount
County Tax - 2017		54,596,538	2.2	125,000.00	12.854959	1,606.87
Town Tax - 2017		486,474	0.5	125,000.00	4.152014	519.00
Famersville Fire	TOTAL	18,920	-6.8	125,000.00	.922197	115.27
If 65 or over, and this is your primary residence, you may be						
eligible for a Sr. Citizen exemption. You must apply by 3/1.						

Property description(s): 28 06 03

renaity/interest	Amount	1 otal Due
0.00	2,241.14	2,241.14
22.41	2,241.14	2,263.55
44.82	2,241.14	2,285.96
	0.00 22.41	0.00 2,241.14 22.41 2,241.14

TOTAL TAXES DUE

\$2,241.14

Apply For Third Party Notification By: 12/15/2017

CHECK BOX [] AND RETURN ENTIRE BILL FOR RECEIPT

Bill No. 000971 2017 TOWN & COUNTY TAXES 044200 14.003-1-8.1 RECEIVER'S STUB Town of: Freedom Pay By: 01/31/2017 **Bank Code** 0.00 2,241.14 2,241,14 School: Yorkshire/pioneer 02/28/2017 22.41 2,241.14 2,263.55 Property Address: 10972 Galen Hill Rd TOTAL TAXES DUE 03/31/2017 44.82 2,241.14 2,285.96 \$2,241.14

Phillippi Keith A PO Box 148 Freedom, NY 14065



* For Fiscal Year 01/01/2017 to 12/31/2017

* Warrant Date 01/01/2017

Bill No. Sequence No.

000972

Page No. 1 of 1

993

MAKE CHECKS PAYABLE TO:

Freedom Tax Collector 1188 Eagle Street POB 89 Sandusky, NY 14133

716-492-0961 ext 1

TO PAY IN PERSON

Sat 9:00AM - Noon

1188 Eagle St Mon 9:00AM-1PM Wed noon-3PM (Jan only) Thurs 12-3PM (Jan only) & 6-8 Fri 9:00AM-1PM

Phillippi Keith A 775 Phillipi Rd PO Box 148 Freedom, NY 14065

SWIS S/B/L ADDRESS & LEGAL DESCRIPTION & CK DIGIT

044200 14.004-1-1.1 Address: 775 Phillipi Rd Town of: Freedom

School: Yorkshire/pioneer

NYS Tax & Finance School District Code:

105,600

100.00

105,600

240 - Rural res Roll Sect. 1 Parcel Acreage: 42.70

Account No. 0464

Bank Code

Estimated State Aid:

CNTY 21,300,484

TOWN 92,000

PROPERTY TAXPAYER'S BILL OF RIGHTS

The Total Assessed Value of this property is:

For more information, call your assessor at 716/492-0961

The Uniform Percentage of Value used to establish assessments in your municipality was: The assessor estimates the Full Market Value of this property as of July 1, 2015 was:

If you feel your assessment is too high, you have the right to seek a reduction in the future. For further information, please talk to your assessor or go to www.cattco.org/real_property. Please note that the period for filing complaints on the above assessment has passed.

Value Tax Purpose Full Value Estimate Value Exemption Exemption Tax Purpose Full Value Estimate

PROPERTY TAXES Taxing Purpose	<u>S</u>	Total Tax Levy	% Change From Prior Year	Taxable Assessed Value or Units	Rates per \$1000 or per Unit	Tax Amount
Taxing I ut pose		Total Tax Levy	11101 1 ear		or per cint	Tax Amount
County Tax - 2017		54,596,538	2.2	105,600.00	12.854959	1,357.48
Town Tax - 2017		486,474	0.5	105,600.00	4.152014	438.45
Famersville Fire	TOTAL	18,920	-6.8	105,600.00	.922197	97.38
If 65 or over, and this is your primary residence, you may be						
eligible for a Sr. Citizen exemption. You must apply by 3/1.						

Property description(s): 20 06 03

PENALTY SCHEDULE	Penalty/Interest	Amount	<u> 1 otal Due</u>
Due By: 01/31/2017	0.00	1,893.31	1,893.31
02/28/2017	18.93	1,893.31	1,912.24
03/31/2017	37.87	1,893.31	1,931.18

TOTAL TAXES DUE

\$1,893.31

Apply For Third Party Notification By: 12/15/2017

CHECK BOX [] AND RETURN ENTIRE BILL FOR RECEIPT

Bill No. 000972 2017 TOWN & COUNTY TAXES 044200 14.004-1-1.1 RECEIVER'S STUB Town of: Freedom Pay By: 01/31/2017 **Bank Code** 0.00 1.893.31 1.893.31 School: Yorkshire/pioneer 02/28/2017 18.93 1,893.31 1,912.24 Property Address: 775 Phillipi Rd TOTAL TAXES DUE 03/31/2017 37.87 1,893.31 1,931.18 \$1,893.31

Phillippi Keith A 775 Phillipi Rd PO Box 148 Freedom, NY 14065



* For Fiscal Year 01/01/2017 to 12/31/2017

* Warrant Date 01/01/2017

Bill No. Sequence No.

000973

Page No.

994 1 of 1

MAKE CHECKS PAYABLE TO:

Freedom Tax Collector 1188 Eagle Street POB 89 Sandusky, NY 14133

716-492-0961 ext 1

TO PAY IN PERSON

1188 Eagle St Mon 9:00AM-1PM Wed noon-3PM (Jan only) Thurs 12-3PM (Jan only) & 6-8

Fri 9:00AM-1PM Sat 9:00AM - Noon

Phillippi Scott Phillipi Andrew 879 Phillipi Rd Freedom, NY 14065 SWIS S/B/L ADDRESS & LEGAL DESCRIPTION & CK DIGIT

14.003-1-9.2 044200 Address: 879 Phillippi Rd Town of: Freedom

School: Yorkshire/pioneer

NYS Tax & Finance School District Code:

40,700

100.00

40,700

270 - Mfg housing Roll Sect. 1

Parcel Acreage: 17.20 Account No. 1581

Bank Code

Estimated State Aid:

CNTY 21,300,484

TOWN 92,000

PROPERTY TAXPAYER'S BILL OF RIGHTS

The Total Assessed Value of this property is:

The Uniform Percentage of Value used to establish assessments in your municipality was: The assessor estimates the Full Market Value of this property as of July 1, 2015 was:

If you feel your assessment is too high, you have the right to seek a reduction in the future. For further information, please talk to your assessor or go to www.cattco.org/real_property. Please note that the period for filing complaints

on the above assessment has passed.

For more information, call your assessor at 716/492-0961

Value Tax Purpose Full Value Estimate Value Exemption Exemption Tax Purpose Full Value Estimate

PROPERTY TAXES Taxing Purpose	Total Tax Levy	% Change From <u>Prior Year</u>	Taxable Assessed Value or Units	Rates per \$1000 or per Unit	Tax Amount		
County Tax - 2017	54,596,538	2.2	40,700.00	12.854959	523.20		
Town Tax - 2017	486,474	0.5	40,700.00	4.152014	168.99		
School Relevy					604.94		
Famersville Fire TOTAL	18,920	-6.8	40,700.00	.922197	37.53		
If 65 or over, and this is your primary residence, you may be							
eligible for a Sr. Citizen exemption. You must apply by 3/1.							

Property description(s): 28 06 03

Penalty/Interest	Amount	<u> 1 otal Due</u>
0.00	1,334.66	1,334.66
13.35	1,334.66	1,348.01
26.69	1,334.66	1,361.35
	13.35	0.00 1,334.66 13.35 1,334.66

TOTAL TAXES DUE

\$1,334.66

Apply For Third Party Notification By: 12/15/2017

CHECK BOX [] AND RETURN ENTIRE BILL FOR RECEIPT

Bill No. 000973 2017 TOWN & COUNTY TAXES 044200 14.003-1-9.2 RECEIVER'S STUB Town of: Freedom Pay By: 01/31/2017 **Bank Code** 0.00 1.334.66 1,334.66 School: Yorkshire/pioneer 02/28/2017 13.35 1,334.66 1,348.01 Property Address: 879 Phillippi Rd TOTAL TAXES DUE 03/31/2017 1,334.66 1,361.35 26.69 \$1,334.66

Phillippi Scott Phillipi Andrew 879 Phillipi Rd Freedom, NY 14065



* For Fiscal Year 01/01/2017 to 12/31/2017

* Warrant Date 01/01/2017

Bill No. Sequence No.

9.70

000974 995

Page No.

1 of 1

MAKE CHECKS PAYABLE TO:

Freedom Tax Collector 1188 Eagle Street POB 89 Sandusky, NY 14133

716-492-0961 ext 1

TO PAY IN PERSON

Sat 9:00AM - Noon

1188 Eagle St Mon 9:00AM-1PM Wed noon-3PM (Jan only) Thurs 12-3PM (Jan only) & 6-8 Fri 9:00AM-1PM

Phillips Paul W Phillips Joyce L 2483 California Hill Rd Delevan, NY 14042

SWIS S/B/L ADDRESS & LEGAL DESCRIPTION & CK DIGIT

13.002-1-24.14 044200

Address: 2483 California Hill Rd

Town of: Freedom

School: Yorkshire/pioneer

NYS Tax & Finance School District Code:

210 - 1 Family Res Roll Sect. 1

Parcel Acreage:

Account No.

Bank Code

Estimated State Aid:

155.500

100.00

155.500

CNTY 21,300,484

TOWN 92,000

PROPERTY TAXPAYER'S BILL OF RIGHTS

The Total Assessed Value of this property is: The Uniform Percentage of Value used to establish assessments in your municipality was:

The assessor estimates the Full Market Value of this property as of July 1, 2015 was:

If you feel your assessment is too high, you have the right to seek a reduction in the future. For further information, please talk to your assessor or go to www.cattco.org/real_property. Please note that the period for filing complaints on the above assessment has passed.

Exemption	<u>Value</u> <u>Tax Purpose</u>	Full Value Estimate	<u>Exemption</u>	<u>Value</u> <u>Tax Purpose</u>	Full Value Estimate
Aged C/t	33,500 COUNTY	33,500	Aged C/t	33,500 TOWN	33,500
Vetcom Cts	20,000 CO/TOWN/SCH	20,000	Clergy	1,500 CO/TOWN/SCH	1,500

PROPERTY TAXE	E <u>S</u>		% Change From	Taxable Assessed Value or Units	Rates per \$1000	
Taxing Purpose		Total Tax Levy	Prior Year	Tunusci i zisesseu Vuitue or einius	or per Unit	Tax Amount
County Tax - 2017		54,596,538	2.2	100,500.00	12.854959	1,291.92
Town Tax - 2017		486,474	0.5	100,500.00	4.152014	417.28
Delevan Fire	TOTAL	10,000	0.0	155,500.00	.422232	65.66
If 65 or over, and this is your primary residence, you may be						
eligible for a Sr. Citizen exemption. You must apply by 3/1.						
For more information, call your assessor at 716/492-0961						

Property description(s): 29		06	04 I	√p 991-327	Ff 527.00	
PENALT	Y SCHEDULE	Per	nalty/Interes	st Amount	Total Due	
Due By:	01/31/2017		0.00	1,774.86	1,774.86	
	02/28/2017		17.75	1,774.86	1,792.61	
	03/31/2017		35.50	1,774.86	1,810.36	

TOTAL TAXES DUE

\$1,774.86

Apply For Third Party Notification By: 12/15/2017

CHECK BOX [] AND RETURN ENTIRE BILL FOR RECEIPT

Bill No. 000974 2017 TOWN & COUNTY TAXES 044200 13.002-1-24.14 RECEIVER'S STUB Town of: Freedom Pay By: 01/31/2017 **Bank Code** 0.00 1.774.86 1,774.86 School: Yorkshire/pioneer 02/28/2017 17.75 1,774.86 1,792.61 Property Address: 2483 California Hill Rd TOTAL TAXES DUE 03/31/2017 35.50 1,774.86 1,810.36 \$1,774.86

Phillips Paul W Phillips Joyce L 2483 California Hill Rd Delevan, NY 14042



* For Fiscal Year 01/01/2017 to 12/31/2017

* Warrant Date 01/01/2017

Bill No. Sequence No.

000975

Page No.

996 1 of 1

MAKE CHECKS PAYABLE TO:

Freedom Tax Collector 1188 Eagle Street POB 89 Sandusky, NY 14133

716-492-0961 ext 1

TO PAY IN PERSON

1188 Eagle St Mon 9:00AM-1PM Wed noon-3PM (Jan only) Thurs 12-3PM (Jan only) & 6-8

Fri 9:00AM-1PM Sat 9:00AM - Noon

Phillips Percival Phillips Judith

1403 Northcrest Dr

Silver Springs, MD 20904-1454

SWIS S/B/L ADDRESS & LEGAL DESCRIPTION & CK DIGIT

14.001-1-15 044200 Address: Pratt Rd (Off) Town of: Freedom

School: Yorkshire/pioneer

NYS Tax & Finance School District Code:

45,000

100.00

45,000

322 - Rural vac>10 Roll Sect. 1

59.00

Parcel Acreage: Account No.

Bank Code

CNTY 21,300,484 **Estimated State Aid:**

TOWN 92,000

PROPERTY TAXPAYER'S BILL OF RIGHTS

The Total Assessed Value of this property is:

The Uniform Percentage of Value used to establish assessments in your municipality was: The assessor estimates the Full Market Value of this property as of July 1, 2015 was:

If you feel your assessment is too high, you have the right to seek a reduction in the future. For further information, please talk to your assessor or go to www.cattco.org/real_property. Please note that the period for filing complaints

on the above assessment has passed.

For more information, call your assessor at 716/492-0961

Value Tax Purpose Full Value Estimate Value Exemption Exemption Tax Purpose Full Value Estimate

PROPERTY TAX	<u>ES</u>		% Change From	Taxable Assessed Value or Units	Rates per \$1000	
Taxing Purpose		Total Tax Levy	Prior Year		or per Unit	Tax Amount
County Tax - 2017		54,596,538	2.2	45,000.00	12.854959	578.47
Town Tax - 2017		486,474	0.5	45,000.00	4.152014	186.84
Arcade Fire	TOTAL	45,669	-13.8	45,000.00	.542396	24.41
If 65 or over, and this is your primary residence, you may be						
eligible for a Sr. Ci	tizen exemption.	You must apply by 3/1.				

Property description(s): 06 06 04

renaity/interest	Amount	1 otal Due
0.00	789.72	789.72
7.90	789.72	797.62
15.79	789.72	805.51
	0.00 7.90	0.00 789.72 7.90 789.72

TOTAL TAXES DUE

\$789.72

Apply For Third Party Notification By: 12/15/2017

CHECK BOX [] AND RETURN ENTIRE BILL FOR RECEIPT

Bill No. 000975 2017 TOWN & COUNTY TAXES 044200 RECEIVER'S STUB 14.001-1-15 Town of: Freedom 789.72 Bank Code Pay By: 01/31/2017 0.00 789.72 School: Yorkshire/pioneer 02/28/2017 7.90 789.72 797.62 Property Address: Pratt Rd (Off) TOTAL TAXES DUE 03/31/2017 15.79 789.72 805.51 \$789.72

Phillips Percival Phillips Judith 1403 Northcrest Dr Silver Springs, MD 20904-1454



* For Fiscal Year 01/01/2017 to 12/31/2017

* Warrant Date 01/01/2017

Bill No. Sequence No.

000976 997

Page No. 1 of 1

MAKE CHECKS PAYABLE TO:

Freedom Tax Collector 1188 Eagle Street POB 89 Sandusky, NY 14133

716-492-0961 ext 1

TO PAY IN PERSON

1188 Eagle St Mon 9:00AM-1PM Wed noon-3PM (Jan only) Thurs 12-3PM (Jan only) & 6-8

Fri 9:00AM-1PM Sat 9:00AM - Noon

Phommatha Phay Van Sengdala Siphone 10007 Blue St Delevan, NY 14042

SWIS S/B/L ADDRESS & LEGAL DESCRIPTION & CK DIGIT

22.002-3-9.2 044200 Address: 10007 Blue St Town of: Freedom

Yorkshire/pioneer School:

NYS Tax & Finance School District Code:

80,000

100.00

80,000

210 - 1 Family Res Roll Sect. 1 2.70

Parcel Acreage: Account No.

Bank Code

Estimated State Aid:

CNTY 21,300,484

TOWN 92,000

PROPERTY TAXPAYER'S BILL OF RIGHTS

The Total Assessed Value of this property is:

The Uniform Percentage of Value used to establish assessments in your municipality was: The assessor estimates the Full Market Value of this property as of July 1, 2015 was:

If you feel your assessment is too high, you have the right to seek a reduction in the future. For further information, please talk to your assessor or go to www.cattco.org/real_property. Please note that the period for filing complaints on the above assessment has passed.

Value Tax Purpose Full Value Estimate Value Exemption Exemption Tax Purpose Full Value Estimate

PROPERTY TAXES	<u>S</u>		% Change From	Taxable Assessed Value or Units	Rates per \$1000	
Taxing Purpose		Total Tax Levy	Prior Year		or per Unit	Tax Amount
County Tax - 2017		54,596,538	2.2	80,000.00	12.854959	1,028.40
Town Tax - 2017		486,474	0.5	80,000.00	4.152014	332.16
Famersville Fire	TOTAL	18,920	-6.8	80,000.00	.922197	73.78
If 65 or over, and this is your primary residence, you may be						
eligible for a Sr. Citizen exemption. You must apply by 3/1.						
For more information, call your assessor at 716/492-0961						

Property description(s): 01 06 04 Ff 186.70

PENALTY SCHEDULE	Penalty/Interest	Amount	Total Due	
Due By: 01/31/2017	0.00	1,434.34	1,434.34	
02/28/2017	14.34	1,434.34	1,448.68	
03/31/2017	28.69	1,434.34	1,463.03	

TOTAL TAXES DUE

\$1,434.34

Apply For Third Party Notification By: 12/15/2017

CHECK BOX [] AND RETURN ENTIRE BILL FOR RECEIPT

Bill No. 000976 2017 TOWN & COUNTY TAXES 044200 22.002-3-9.2 RECEIVER'S STUB Town of: Freedom Pay By: 01/31/2017 **Bank Code** 0.00 1,434,34 1,434,34 School: Yorkshire/pioneer 02/28/2017 14.34 1,434.34 1,448.68 Property Address: 10007 Blue St TOTAL TAXES DUE 03/31/2017 28.69 1,434.34 1,463.03 \$1,434.34

Phommatha Phay Van Sengdala Siphone 10007 Blue St Delevan, NY 14042



* For Fiscal Year 01/01/2017 to 12/31/2017

* Warrant Date 01/01/2017

Bill No. Sequence No.

000977 998

Page No.

1 of 1

MAKE CHECKS PAYABLE TO:

Freedom Tax Collector 1188 Eagle Street POB 89 Sandusky, NY 14133

716-492-0961 ext 1

TO PAY IN PERSON

1188 Eagle St Mon 9:00AM-1PM Wed noon-3PM (Jan only) Thurs 12-3PM (Jan only) & 6-8 Fri 9:00AM-1PM

Sat 9:00AM - Noon

Pieida Daniel H Piejda Florence 11701 Rte 98 Freedom, NY 14065

SWIS S/B/L ADDRESS & LEGAL DESCRIPTION & CK DIGIT

6.003-2-6 044200 Address: 11701 Rte 98 Town of: Freedom

School: Yorkshire/pioneer

NYS Tax & Finance School District Code:

72,800

100.00

72,800

210 - 1 Family Res Roll Sect. 1 **Parcel Dimensions:** 100.00 X 426.20

Account No.

Bank Code

Estimated State Aid:

CNTY 21,300,484

TOWN 92,000

PROPERTY TAXPAYER'S BILL OF RIGHTS

The Total Assessed Value of this property is: The Uniform Percentage of Value used to establish assessments in your municipality was:

For more information, call your assessor at 716/492-0961

The assessor estimates the Full Market Value of this property as of July 1, 2015 was:

If you feel your assessment is too high, you have the right to seek a reduction in the future. For further information, please talk to your assessor or go to www.cattco.org/real_property. Please note that the period for filing complaints on the above assessment has passed.

Value Tax Purpose Full Value Estimate Value Exemption Exemption Tax Purpose Full Value Estimate 18,200 CO/TOWN/SCH Vetcom Cts 18,200

PROPERTY TAXI	E <u>S</u>		% Change From	Taxable Assessed Value or Units	Rates per \$1000	
Taxing Purpose		Total Tax Levy	Prior Year		or per Unit	Tax Amount
County Tax - 2017		54,596,538	2.2	54,600.00	12.854959	701.88
Town Tax - 2017		486,474	0.5	54,600.00	4.152014	226.70
Arcade Fire	TOTAL	45,669	-13.8	72,800.00	.542396	39.49
If 65 or over, and this is your primary residence, you may be						
eligible for a Sr. Citizen exemption. You must apply by 3/1.						

Property description(s): 07 06 04

Penalty/Interest	<u>Amount</u>	Total Due
0.00	968.07	968.07
9.68	968.07	977.75
19.36	968.07	987.43
	0.00 9.68	0.00 968.07 9.68 968.07

TOTAL TAXES DUE

\$968.07

Apply For Third Party Notification By: 12/15/2017

CHECK BOX [] AND RETURN ENTIRE BILL FOR RECEIPT

Bill No. 000977 2017 TOWN & COUNTY TAXES RECEIVER'S STUB 044200 6.003-2-6 Town of: Freedom Pay By: 01/31/2017 **Bank Code** 0.00 968.07 968.07 School: Yorkshire/pioneer 02/28/2017 9.68 968.07 977.75 Property Address: 11701 Rte 98 TOTAL TAXES DUE 03/31/2017 19.36 968.07 987.43 \$968.07

Piejda Daniel H Piejda Florence 11701 Rte 98 Freedom, NY 14065



* For Fiscal Year 01/01/2017 to 12/31/2017

* Warrant Date 01/01/2017

Bill No. Sequence No.

000978 999

Page No.

1 of 1

MAKE CHECKS PAYABLE TO:

Freedom Tax Collector 1188 Eagle Street POB 89 Sandusky, NY 14133

716-492-0961 ext 1

TO PAY IN PERSON

Sat 9:00AM - Noon

1188 Eagle St Mon 9:00AM-1PM Wed noon-3PM (Jan only) Thurs 12-3PM (Jan only) & 6-8 Fri 9:00AM-1PM

Pijanowski Michael P Pijanowski Elizabeth 1793 Grover Rd East Aurora, NY 14052

SWIS S/B/L ADDRESS & LEGAL DESCRIPTION & CK DIGIT

22.002-3-4.17 044200

Address: 1527 Maple Grove Rd

Town of: Freedom

School: Yorkshire/pioneer

NYS Tax & Finance School District Code:

52,700

100.00

52,700

260 - Seasonal res Roll Sect. 1 61.70 X 350.10

Parcel Dimensions: Account No.

Bank Code

Estimated State Aid:

CNTY 21,300,484

TOWN 92,000

PROPERTY TAXPAYER'S BILL OF RIGHTS

The Total Assessed Value of this property is:

The Uniform Percentage of Value used to establish assessments in your municipality was: The assessor estimates the Full Market Value of this property as of July 1, 2015 was:

If you feel your assessment is too high, you have the right to seek a reduction in the future. For further information, please talk to your assessor or go to www.cattco.org/real_property. Please note that the period for filing complaints on the above assessment has passed.

Value Tax Purpose Full Value Estimate Value Exemption Exemption Tax Purpose Full Value Estimate

PROPERTY TAXES Taxing Purpose	<u>S</u>	Total Tax Levy	% Change From <u>Prior Year</u>	Taxable Assessed Value or Units	Rates per \$1000 or per Unit	Tax Amount
County Tax - 2017		54,596,538	2.2	52,700.00	12.854959	677.46
Town Tax - 2017		486,474	0.5	52,700.00	4.152014	218.81
School Relevy						783.28
Famersville Fire	TOTAL	18,920	-6.8	52,700.00	.922197	48.60
If 65 or over, and this is your primary residence, you may be						

eligible for a Sr. Citizen exemption. You must apply by 3/1. For more information, call your assessor at 716/492-0961 Taxes from one or more prior levies remain due and owing. For payment information contact the County Treasurers

Office at 716/701-3296 or 716/938-2290. CONTINUED FAILURE TO PAY ALL OF THE TAXES LEVIED AGAINST THE

Freedom

Yorkshire/pioneer

1527 Maple Grove Rd

PROPERTY WILL RESULT IN THE LOSS OF YOUR PROPERTY.

Property description(s): 01/02 06 04

PENALTY SCHEDULE	Penalty/Interest	<u>Amount</u>	Total Due
Due By: 01/31/2017	0.00	1,728.15	1,728.15
02/28/2017	17.28	1,728.15	1,745.43
03/31/2017	34.56	1,728.15	1,762.71

TOTAL TAXES DUE

\$1,728.15

000978

Apply For Third Party Notification By: 12/15/2017

CHECK BOX [] AND RETURN ENTIRE BILL FOR RECEIPT

2017 TOWN & COUNTY TAXES RECEIVER'S STUB

Pay By: 01/31/2017 0.00 1.728.15 1.728.15 02/28/2017 17.28 1,728.15 1,745.43 03/31/2017 34.56 1.728.15 1,762.71

TOTAL TAXES DUE \$1,728.15 ** Prior Taxes Due **

044200 22.002-3-4.17

Bill No.

Bank Code

Pijanowski Michael P Pijanowski Elizabeth 1793 Grover Rd East Aurora, NY 14052

Town of:

School:

Property Address:



* For Fiscal Year 01/01/2017 to 12/31/2017

* Warrant Date 01/01/2017

Bill No. Sequence No.

000979 1000

Page No.

1 of 1

MAKE CHECKS PAYABLE TO:

Freedom Tax Collector 1188 Eagle Street POB 89 Sandusky, NY 14133

716-492-0961 ext 1

TO PAY IN PERSON

1188 Eagle St Mon 9:00AM-1PM Wed noon-3PM (Jan only) Thurs 12-3PM (Jan only) & 6-8 Fri 9:00AM-1PM Sat 9:00AM - Noon

Pirdy Warren L Pirdy Denise A 11583 Sparks Rd Freedom, NY 14065

SWIS S/B/L ADDRESS & LEGAL DESCRIPTION & CK DIGIT

6.003-2-34 044200 Address: 11583 Rte 98 Town of: Freedom

School: Yorkshire/pioneer

NYS Tax & Finance School District Code:

105,600

100.00

105,600

283 - Res w/Comuse Roll Sect. 1 **Parcel Dimensions:** 191.00 X 90.00

Account No. 0155

Bank Code

Estimated State Aid:

CNTY 21,300,484

TOWN 92,000

PROPERTY TAXPAYER'S BILL OF RIGHTS

The Total Assessed Value of this property is:

The Uniform Percentage of Value used to establish assessments in your municipality was: The assessor estimates the Full Market Value of this property as of July 1, 2015 was:

If you feel your assessment is too high, you have the right to seek a reduction in the future. For further information, please talk to your assessor or go to www.cattco.org/real_property. Please note that the period for filing complaints

on the above assessment has passed.

Exemption	Value	Tax Purpose	Full Value Estimate	Exemption	Value	Tax Purpose	Full Value Estimate
Exchiption	v aruc	Tux Turpose	I dii value Estillate	Excliption	v aruc	Tax Turpose	Tull value Estillate

PROPERTY TAX	<u>ES</u>		% Change From	Taxable Assessed Value or Units	Rates per \$1000		
Taxing Purpose		Total Tax Levy	Prior Year		or per Unit	Tax Amount	
County Tax - 2017		54,596,538	2.2	105,600.00	12.854959	1,357.48	
Town Tax - 2017		486,474	0.5	105,600.00	4.152014	438.45	
Arcade Fire	TOTAL	45,669	-13.8	105,600.00	.542396	57.28	
Light	TOTAL	2,500	0.0	105,600.00	.249813	26.38	
If 65 or over, and this is your primary residence, you may be							
eligible for a Sr. Citizen exemption. You must apply by 3/1.							
For more informati	For more information, call your assessor at 716/492-0961						

Property description(s): 07 06 03

PENALTY SCHEDULE	Penaity/Interest	<u>Amount</u>	<u> 1 otai Due</u>
Due By: 01/31/2017	0.00	1,879.59	1,879.59
02/28/2017	18.80	1,879.59	1,898.39
03/31/2017	37.59	1,879.59	1,917.18

TOTAL TAXES DUE

\$1,879.59

Apply For Third Party Notification By: 12/15/2017

CHECK BOX [] AND RETURN ENTIRE BILL FOR RECEIPT

Bill No. 000979 2017 TOWN & COUNTY TAXES RECEIVER'S STUB 044200 6.003-2-34 Town of: Freedom Pay By: 01/31/2017 **Bank Code** 0.00 1.879.59 1.879.59 School: Yorkshire/pioneer 02/28/2017 18.80 1,879.59 1,898.39 TOTAL TAXES DUE Property Address: 11583 Rte 98 1,879.59 03/31/2017 37.59 1,917.18 \$1,879.59

Pirdy Warren L Pirdy Denise A 11583 Sparks Rd Freedom, NY 14065



* For Fiscal Year 01/01/2017 to 12/31/2017

* Warrant Date 01/01/2017

Bill No. Sequence No.

000980 1001

Page No. 1 of 1

MAKE CHECKS PAYABLE TO:

Freedom Tax Collector 1188 Eagle Street POB 89 Sandusky, NY 14133

716-492-0961 ext 1

TO PAY IN PERSON

1188 Eagle St Mon 9:00AM-1PM Wed noon-3PM (Jan only) Thurs 12-3PM (Jan only) & 6-8

Fri 9:00AM-1PM Sat 9:00AM - Noon

Pleace Jennifer L. 1831 Cheeseman Hill Rd Delevan, NY 14042

SWIS S/B/L ADDRESS & LEGAL DESCRIPTION & CK DIGIT

22.002-3-4.4 044200

Address: 1831 Cheeseman Hill Rd

Town of: Freedom

Yorkshire/pioneer School:

NYS Tax & Finance School District Code:

134.000

210 - 1 Family Res Roll Sect. 1

Parcel Acreage: 2.95 Account No. 1175 **Bank Code** 017

Estimated State Aid:

CNTY 21,300,484

TOWN 92,000

PROPERTY TAXPAYER'S BILL OF RIGHTS

The Total Assessed Value of this property is:

The Uniform Percentage of Value used to establish assessments in your municipality was: 100.00 The assessor estimates the Full Market Value of this property as of July 1, 2015 was: 134,000

If you feel your assessment is too high, you have the right to seek a reduction in the future. For further information, please talk to your assessor or go to www.cattco.org/real_property. Please note that the period for filing complaints

on the above assessment has passed.

For more information, call your assessor at 716/492-0961

Value Tax Purpose Full Value Estimate Value Exemption Exemption Tax Purpose Full Value Estimate 20,000 CO/TOWN/SCH Vetcom Cts 20,000

PROPERTY TAXES	<u>S</u>		% Change From	Taxable Assessed Value or Units	Rates per \$1000		
Taxing Purpose		Total Tax Levy	Prior Year	Tulium 1 1 1 1 1 1 1 1 1 1 1 1 1 1 1 1 1 1 1	or per Unit	Tax Amount	
County Tax - 2017		54,596,538	2.2	114,000.00	12.854959	1,465.47	
Town Tax - 2017		486,474	0.5	114,000.00	4.152014	473.33	
Delevan Fire	TOTAL	10,000	0.0	134,000.00	.422232	56.58	
If 65 or over, and this is your primary residence, you may be							
eligible for a Sr. Citizen exemption. You must apply by 3/1.							

Property description(s): 10 06 04

Penalty/Interest	<u>Amount</u>	Total Due
0.00	1,995.38	1,995.38
19.95	1,995.38	2,015.33
39.91	1,995.38	2,035.29
	0.00 19.95	0.00 1,995.38 19.95 1,995.38

TOTAL TAXES DUE

\$1,995.38

Apply For Third Party Notification By: 12/15/2017

CHECK BOX [] AND RETURN ENTIRE BILL FOR RECEIPT

Bill No. 000980 2017 TOWN & COUNTY TAXES 044200 22.002-3-4.4 RECEIVER'S STUB Town of: Freedom Pay By: 01/31/2017 Bank Code 017 0.00 1,995.38 1.995.38 School: Yorkshire/pioneer 02/28/2017 19.95 1,995.38 2,015.33 Property Address: TOTAL TAXES DUE 1831 Cheeseman Hill Rd 03/31/2017 39.91 1,995.38 2,035.29 \$1,995.38

Pleace Jennifer L. 1831 Cheeseman Hill Rd Delevan, NY 14042



* For Fiscal Year 01/01/2017 to 12/31/2017

* Warrant Date 01/01/2017

Bill No. Sequence No.

000981 1002 1 of 1

Page No.

MAKE CHECKS PAYABLE TO:

Freedom Tax Collector 1188 Eagle Street POB 89 Sandusky, NY 14133

716-492-0961 ext 1

TO PAY IN PERSON

1188 Eagle St Mon 9:00AM-1PM Wed noon-3PM (Jan only) Thurs 12-3PM (Jan only) & 6-8

Fri 9:00AM-1PM Sat 9:00AM - Noon

Pleace John 11597 Sparks Rd Freedom, NY 14065

SWIS S/B/L ADDRESS & LEGAL DESCRIPTION & CK DIGIT

13.002-1-27.13 044200

Address: 11448 Brown School House Rd

Town of: Freedom

Yorkshire/pioneer School:

NYS Tax & Finance School District Code:

210 - 1 Family Res Roll Sect. 1

4.75

Parcel Acreage:

Account No.

Bank Code

CNTY 21,300,484 **Estimated State Aid:**

48,600

100.00

48,600

TOWN 92,000

PROPERTY TAXPAYER'S BILL OF RIGHTS

The Total Assessed Value of this property is:

The Uniform Percentage of Value used to establish assessments in your municipality was: The assessor estimates the Full Market Value of this property as of July 1, 2015 was:

If you feel your assessment is too high, you have the right to seek a reduction in the future. For further information, please talk to your assessor or go to www.cattco.org/real_property. Please note that the period for filing complaints

on the above assessment has passed.

<u>Exemption</u> <u>Value Tax Purpose</u> <u>Full Value Estimate</u> <u>Exemption</u> <u>Value Tax Purpose</u> <u>Full V</u>	Ill Value Estimate
--	--------------------

PROPERTY TAXI	ES		% Change From	Taxable Assessed Value or Units	Rates per \$1000	
Taxing Purpose		Total Tax Levy	Prior Year		or per Unit	Tax Amount
County Tax - 2017		54,596,538	2.2	48,600.00	12.854959	624.75
Town Tax - 2017		486,474	0.5	48,600.00	4.152014	201.79
School Relevy						722.36
Arcade Fire	TOTAL	45,669	-13.8	48,600.00	.542396	26.36
If 65 or over, and this is your primary residence, you may be						
eligible for a Sr. Citizen exemption. You must apply by 3/1.						

For more information, call your assessor at 716/492-0961 Taxes from one or more prior levies remain due and owing. For payment information contact the County Treasurers

Office at 716/701-3296 or 716/938-2290.

CONTINUED FAILURE TO PAY ALL OF THE TAXES LEVIED AGAINST THE

PROPERTY WILL RESULT IN THE LOSS OF YOUR PROPERTY.

Property description(s): 14	06	04	Ff 432.00

PENALTY SCHEDULE	Penalty/Interest	Amount	Total Due	TOTAL TAVECDUE
Due By: 01/31/2017	0.00	1,575.26	1,575.26	TOTAL TAXES DUE
02/28/2017	15.75	1,575.26	1,591.01	
03/31/2017	31.51	1,575.26	1,606.77	

\$1,575.26

000981

\$1,575.26

Apply For Third Party Notification By: 12/15/2017

CHECK BOX [] AND RETURN ENTIRE BILL FOR RECEIPT

RECEIVER'S STUB					044200	13.
y By:	01/31/2017	0.00	1,575.26	1,575.26	Bank Co	ode
	02/28/2017	15.75	1 575 26	1 591 01	TOTA	T

Pay 03/31/2017 31.51 1,575.26 1,606.77

2017 TOWN & COUNTY TAXES

** Prior Taxes Due **

TOTAL TAXES DUE

044200 13.002-1-27.13

Bill No.

Pleace John 11597 Sparks Rd Freedom, NY 14065

Town of:

School:

Property Address:

Freedom

Yorkshire/pioneer

11448 Brown School House Rd



* For Fiscal Year 01/01/2017 to 12/31/2017

* Warrant Date 01/01/2017

Bill No. Sequence No.

000982 1003

Page No. 1 of 1

MAKE CHECKS PAYABLE TO:

Freedom Tax Collector 1188 Eagle Street POB 89 Sandusky, NY 14133

716-492-0961 ext 1

TO PAY IN PERSON

1188 Eagle St Mon 9:00AM-1PM Wed noon-3PM (Jan only) Thurs 12-3PM (Jan only) & 6-8 Fri 9:00AM-1PM

Sat 9:00AM - Noon

SWIS S/B/L ADDRESS & LEGAL DESCRIPTION & CK DIGIT

6.003-3-9.1 044200 Address: 11597 Sparks Rd

Town of: Freedom

School: Yorkshire/pioneer

NYS Tax & Finance School District Code:

92,900

100.00

92,900

210 - 1 Family Res Roll Sect. 1 **Parcel Dimensions:** 180.00 X 170.00

Account No. 0308 **Bank Code** 017

Estimated State Aid:

CNTY 21,300,484

TOWN 92,000

PROPERTY TAXPAYER'S BILL OF RIGHTS

Pleace John R

Pleace Milissa J 11597 Sparks Rd

Freedom, NY 14065

The Total Assessed Value of this property is:

For more information, call your assessor at 716/492-0961

The Uniform Percentage of Value used to establish assessments in your municipality was: The assessor estimates the Full Market Value of this property as of July 1, 2015 was:

If you feel your assessment is too high, you have the right to seek a reduction in the future. For further information, please talk to your assessor or go to www.cattco.org/real_property. Please note that the period for filing complaints on the above assessment has passed.

Value Tax Purpose Full Value Estimate Value Exemption Exemption Tax Purpose Full Value Estimate

PROPERTY TAX	KES		% Change From	Taxable Assessed Value or Units	Rates per \$1000		
Taxing Purpose		Total Tax Levy	Prior Year		or per Unit	Tax Amount	
County Tax - 2017		54,596,538	2.2	92,900.00	12.854959	1,194.23	
Town Tax - 2017		486,474	0.5	92,900.00	4.152014	385.72	
Arcade Fire	TOTAL	45,669	-13.8	92,900.00	.542396	50.39	
Light	TOTAL	2,500	0.0	92,900.00	.249813	23.21	
If 65 or over, and this is your primary residence, you may be							
eligible for a Sr. Citizen exemption. You must apply by 3/1.							

Property description(s): 07 06 04

PENALTY SCHEDULE	renaity/interest	Amount	1 otal Due
Due By: 01/31/2017	0.00	1,653.55	1,653.55
02/28/2017	16.54	1,653.55	1,670.09
03/31/2017	33.07	1,653.55	1,686.62

TOTAL TAXES DUE

\$1,653.55

Apply For Third Party Notification By: 12/15/2017

CHECK BOX [] AND RETURN ENTIRE BILL FOR RECEIPT

Bill No. 000982 2017 TOWN & COUNTY TAXES 044200 RECEIVER'S STUB 6.003-3-9.1 Town of: Freedom Pay By: 01/31/2017 Bank Code 017 0.00 1.653.55 1.653.55 School: Yorkshire/pioneer 02/28/2017 16.54 1,653.55 1,670.09 Property Address: TOTAL TAXES DUE 11597 Sparks Rd 03/31/2017 1,653.55 1,686.62 33.07 \$1,653.55

Pleace John R Pleace Milissa J 11597 Sparks Rd Freedom, NY 14065



* For Fiscal Year 01/01/2017 to 12/31/2017

* Warrant Date 01/01/2017

Bill No. Sequence No.

Page No.

000983 1004

1 of 1

MAKE CHECKS PAYABLE TO:

Freedom Tax Collector 1188 Eagle Street POB 89 Sandusky, NY 14133

716-492-0961 ext 1

TO PAY IN PERSON

Sat 9:00AM - Noon

1188 Eagle St Mon 9:00AM-1PM Wed noon-3PM (Jan only) Thurs 12-3PM (Jan only) & 6-8 Fri 9:00AM-1PM

Polcz George M Polcz Susan

10921 Maple Grove Rd Freedom, NY 14065

SWIS S/B/L ADDRESS & LEGAL DESCRIPTION & CK DIGIT

14.003-1-3.1 044200

Address: 10921 Maple Grove Rd

Town of: Freedom

School: Yorkshire/pioneer

NYS Tax & Finance School District Code:

210 - 1 Family Res Roll Sect. 1

Parcel Acreage: 7.45

Account No.

Bank Code

CNTY 21,300,484

PROPERTY TAXPAYER'S BILL OF RIGHTS

The Total Assessed Value of this property is:

The Uniform Percentage of Value used to establish assessments in your municipality was:

The assessor estimates the Full Market Value of this property as of July 1, 2015 was:

If you feel your assessment is too high, you have the right to seek a reduction in the future. For further information,

on the above assessment has passed.

Estimated State Aid: TOWN 92,000

117,200

117,200 100.00

please talk to your assessor or go to www.cattco.org/real_property. Please note that the period for filing complaints

on the above assess	ment nas passeu.				
Exemption	<u>Value</u> <u>Tax Purpose</u>	Full Value Estimate	<u>Exemption</u>	Value <u>Tax Purpose</u>	Full Value Estimate
Aged C/t	23,440 COUNTY	23,440	Aged C/t	23,440 TOWN	23,440

PROPERTY TAXE	E <u>S</u>		% Change From	Taxable Assessed Value or Units	Rates per \$1000		
Taxing Purpose		Total Tax Levy	Prior Year		or per Unit	Tax Amount	
County Tax - 2017		54,596,538	2.2	93,760.00	12.854959	1,205.28	
Town Tax - 2017		486,474	0.5	93,760.00	4.152014	389.29	
Arcade Fire	TOTAL	45,669	-13.8	117,200.00	.542396	63.57	
If 65 or over, and this is your primary residence, you may be							
eligible for a Sr. Citizen exemption. You must apply by 3/1.							
For more information	n call vour asse	ssor at 716/492-0961					

Property description(s): 04/36 06 03/04

Ff 490.00

Penalty/Interest	<u>Amount</u>	Total Due
0.00	1,658.14	1,658.14
16.58	1,658.14	1,674.72
33.16	1,658.14	1,691.30
	0.00 16.58	0.00 1,658.14 16.58 1,658.14

TOTAL TAXES DUE

\$1,658.14

Apply For Third Party Notification By: 12/15/2017

10921 Maple Grove Rd

CHECK BOX [] AND RETURN ENTIRE BILL FOR RECEIPT

2017 TOWN & COUNTY TAXES RECEIVER'S STUB Town of: Freedom Pay By: 01/31/2017 School: Yorkshire/pioneer

02/28/2017

03/31/2017

0.00 1.658.14 16.58 1,658.14 1,658.14 33.16

1,658.14 1,674.72 1,691.30

000983 044200 14.003-1-3.1

Bank Code

Bill No.

TOTAL TAXES DUE \$1,658.14

Polcz George M Polcz Susan 10921 Maple Grove Rd Freedom, NY 14065

Property Address:



* For Fiscal Year 01/01/2017 to 12/31/2017

* Warrant Date 01/01/2017

Bill No. Sequence No.

Page No.

000984 1005

1 of 1

MAKE CHECKS PAYABLE TO:

Freedom Tax Collector 1188 Eagle Street POB 89 Sandusky, NY 14133

716-492-0961 ext 1

TO PAY IN PERSON

1188 Eagle St Mon 9:00AM-1PM Wed noon-3PM (Jan only) Thurs 12-3PM (Jan only) & 6-8

Fri 9:00AM-1PM Sat 9:00AM - Noon

Polek Thomas Polek Margaret 11431 Rte 98 Freedom, NY 14065 SWIS S/B/L ADDRESS & LEGAL DESCRIPTION & CK DIGIT

14.005-2-7 044200 Address: 11431 Rte 98 Town of: Freedom

School: Yorkshire/pioneer

NYS Tax & Finance School District Code: Roll Sect. 1

77,800

100.00

77,800

210 - 1 Family Res **Parcel Dimensions:** 125.00 X 200.00

Account No.

Bank Code

Estimated State Aid:

CNTY 21,300,484

TOWN 92,000

PROPERTY TAXPAYER'S BILL OF RIGHTS

The Total Assessed Value of this property is:

The Uniform Percentage of Value used to establish assessments in your municipality was: The assessor estimates the Full Market Value of this property as of July 1, 2015 was:

If you feel your assessment is too high, you have the right to seek a reduction in the future. For further information, please talk to your assessor or go to www.cattco.org/real_property. Please note that the period for filing complaints on the above assessment has passed.

For more information, call your assessor at 716/492-0961

Value Tax Purpose Full Value Estimate Value Exemption Exemption Tax Purpose Full Value Estimate

PROPERTY TAX	<u>ES</u>		% Change From	Taxable Assessed Value or Units	Rates per \$1000		
Taxing Purpose		Total Tax Levy	Prior Year		or per Unit	Tax Amount	
County Tax - 2017		54,596,538	2.2	77,800.00	12.854959	1,000.12	
Town Tax - 2017		486,474	0.5	77,800.00	4.152014	323.03	
Arcade Fire	TOTAL	45,669	-13.8	77,800.00	.542396	42.20	
Light	TOTAL	2,500	0.0	77,800.00	.249813	19.44	
If 65 or over, and this is your primary residence, you may be							
eligible for a Sr. Citizen exemption. You must apply by 3/1.							

Property description(s): 38 06 03

Penalty/Interest	Amount	<u> 1 otal Due</u>
0.00	1,384.79	1,384.79
13.85	1,384.79	1,398.64
27.70	1,384.79	1,412.49
	0.00 13.85	0.00 1,384.79 13.85 1,384.79

TOTAL TAXES DUE

\$1,384.79

Apply For Third Party Notification By: 12/15/2017

CHECK BOX [] AND RETURN ENTIRE BILL FOR RECEIPT

Bill No. 000984 2017 TOWN & COUNTY TAXES 044200 RECEIVER'S STUB 14.005-2-7 Town of: Freedom Pay By: 01/31/2017 **Bank Code** 0.00 1.384.79 1.384.79 School: Yorkshire/pioneer 02/28/2017 13.85 1,384.79 1,398.64 Property Address: 11431 Rte 98 TOTAL TAXES DUE 03/31/2017 27.70 1,384.79 1,412.49 \$1,384.79

Polek Thomas Polek Margaret 11431 Rte 98 Freedom, NY 14065



* For Fiscal Year 01/01/2017 to 12/31/2017

* Warrant Date 01/01/2017

Bill No. Sequence No.

1.88

000985

Page No.

1006 1 of 1

MAKE CHECKS PAYABLE TO:

Freedom Tax Collector 1188 Eagle Street POB 89 Sandusky, NY 14133

716-492-0961 ext 1

TO PAY IN PERSON

1188 Eagle St Mon 9:00AM-1PM Wed noon-3PM (Jan only) Thurs 12-3PM (Jan only) & 6-8

Fri 9:00AM-1PM Sat 9:00AM - Noon

POLINIAK MICHAEL E POLINIAK CATHERINE E

1023 Bray Road Arcade, NY 14009

SWIS S/B/L ADDRESS & LEGAL DESCRIPTION & CK DIGIT

044200 6.003-4-1 Address: 1023 Bray Rd Town of: Freedom

School: Yorkshire/pioneer

NYS Tax & Finance School District Code:

132,100

100.00

132,100

210 - 1 Family Res Roll Sect. 1

Parcel Acreage: Account No.

Bank Code

Estimated State Aid:

CNTY 21,300,484

TOWN 92,000

PROPERTY TAXPAYER'S BILL OF RIGHTS

The Total Assessed Value of this property is:

The Uniform Percentage of Value used to establish assessments in your municipality was: The assessor estimates the Full Market Value of this property as of July 1, 2015 was:

If you feel your assessment is too high, you have the right to seek a reduction in the future. For further information, please talk to your assessor or go to www.cattco.org/real_property. Please note that the period for filing complaints

on the above assessment has passed.

Value Tax Purpose Full Value Estimate Value Exemption Exemption Tax Purpose Full Value Estimate Cw_15_vet/ 12,000 COUNTY/TOWN 12,000

PROPERTY TAX Taxing Purpose	<u>XES</u>	Total Tax Levy	% Change From <u>Prior Year</u>	Taxable Assessed Value or Units	Rates per \$1000 or per Unit	Tax Amount
County Tax - 2017	7	54,596,538	2.2	120,100.00	12.854959	1,543.88
Town Tax - 2017		486,474	0.5	120,100.00	4.152014	498.66
Arcade Fire	TOTAL	45,669	-13.8	132,100.00	.542396	71.65
If 65 or over, and this is your primary residence, you may be						
eligible for a Sr. C	itizen exemption.	You must apply by 3/1.				

Property description(s): 32 06 03 Roger Abell Sub Div

For more information, call your assessor at 716/492-0961

PENALTY SCHEDULE	Penalty/Interest	<u>Amount</u>	Total Due
Due By: 01/31/2017	0.00	2,114.19	2,114.19
02/28/2017	21.14	2,114.19	2,135.33
03/31/2017	42.28	2,114.19	2,156.47

TOTAL TAXES DUE

\$2,114.19

Apply For Third Party Notification By: 12/15/2017

CHECK BOX [] AND RETURN ENTIRE BILL FOR RECEIPT

Bill No. 000985 2017 TOWN & COUNTY TAXES RECEIVER'S STUB 044200 6.003-4-1 Freedom Town of: Pay By: 01/31/2017 **Bank Code** 0.00 2.114.19 2.114.19 School: Yorkshire/pioneer 02/28/2017 21.14 2,114.19 2,135.33 TOTAL TAXES DUE Property Address: 1023 Bray Rd 03/31/2017 42.28 2,114.19 2,156.47 \$2,114.19

POLINIAK MICHAEL E POLINIAK CATHERINE E 1023 Bray Road Arcade, NY 14009



* For Fiscal Year 01/01/2017 to 12/31/2017

* Warrant Date 01/01/2017

Bill No. Sequence No.

000986

Page No.

1007 1 of 1

MAKE CHECKS PAYABLE TO:

Freedom Tax Collector 1188 Eagle Street POB 89 Sandusky, NY 14133

TO PAY IN PERSON

1188 Eagle St Mon 9:00AM-1PM Wed noon-3PM (Jan only) Thurs 12-3PM (Jan only) & 6-8

Fri 9:00AM-1PM Sat 9:00AM - Noon

716-492-0961 ext 1

Pollev Ernest B 7270 Shawnee Rd

North Tonawanda, NY 14120

SWIS S/B/L ADDRESS & LEGAL DESCRIPTION & CK DIGIT

6.003-4-20.2 044200

Address: 1065 Sunset/Beaver Ln

Town of: Freedom

Yorkshire/pioneer School:

NYS Tax & Finance School District Code:

31.800

100.00

31.800

270 - Mfg housing Roll Sect. 1

1.53

Parcel Acreage:

Account No.

Bank Code

Estimated State Aid:

CNTY 21,300,484

TOWN 92,000

PROPERTY TAXPAYER'S BILL OF RIGHTS

The Total Assessed Value of this property is:

The Uniform Percentage of Value used to establish assessments in your municipality was: The assessor estimates the Full Market Value of this property as of July 1, 2015 was:

If you feel your assessment is too high, you have the right to seek a reduction in the future. For further information, please talk to your assessor or go to www.cattco.org/real_property. Please note that the period for filing complaints on the above assessment has passed.

Value Tax Purpose Full Value Estimate Value Exemption Exemption Tax Purpose Full Value Estimate

PROPERTY TAX	<u>ES</u>		% Change From	Taxable Assessed Value or Units	Rates per \$1000		
Taxing Purpose		Total Tax Levy	Prior Year		or per Unit	Tax Amount	
County Tax - 2017		54,596,538	2.2	31,800.00	12.854959	408.79	
Town Tax - 2017		486,474	0.5	31,800.00	4.152014	132.03	
Arcade Fire	TOTAL	45,669	-13.8	31,800.00	.542396	17.25	
If 65 or over, and this is your primary residence, you may be							
eligible for a Sr. Citizen exemption. You must apply by 3/1.							

Roger Abell Sub Div Property description(s): 32 06 03

For more information, call your assessor at 716/492-0961

Penalty/Interest	<u>Amount</u>	Total Due
0.00	558.07	558.07
5.58	558.07	563.65
11.16	558.07	569.23
	0.00 5.58	0.00 558.07 5.58 558.07

TOTAL TAXES DUE

\$558.07

Apply For Third Party Notification By: 12/15/2017

CHECK BOX [] AND RETURN ENTIRE BILL FOR RECEIPT

Bill No. 000986 2017 TOWN & COUNTY TAXES 044200 6.003-4-20.2 RECEIVER'S STUB Town of: Freedom Pay By: 01/31/2017 **Bank Code** 0.00 558.07 558.07 School: Yorkshire/pioneer 02/28/2017 5.58 558.07 563.65 Property Address: 1065 Sunset/Beaver Ln TOTAL TAXES DUE 03/31/2017 11.16 558.07 569.23 \$558.07

Polley Ernest B 7270 Shawnee Rd North Tonawanda, NY 14120



* For Fiscal Year 01/01/2017 to 12/31/2017

* Warrant Date 01/01/2017

Bill No. Sequence No.

000987 1008

Page No. 1 of 1

MAKE CHECKS PAYABLE TO:

Freedom Tax Collector 1188 Eagle Street POB 89 Sandusky, NY 14133

716-492-0961 ext 1

TO PAY IN PERSON

Wed noon-3PM (Jan only)

Fri 9:00AM-1PM

Sat 9:00AM - Noon

1188 Eagle St Mon 9:00AM-1PM

Thurs 12-3PM (Jan only) & 6-8

23.002-1-3.2 044200

Address: 10410 Osmun Rd Town of: Freedom

School:

Yorkshire/pioneer

NYS Tax & Finance School District Code: 210 - 1 Family Res Roll Sect. 1

75,000

100.00

75,000

SWIS S/B/L ADDRESS & LEGAL DESCRIPTION & CK DIGIT

Parcel Acreage: 7.10

Account No.

Bank Code

CNTY 21,300,484 **Estimated State Aid:**

TOWN 92,000

Poorman Jerry K Poorman Rosita M 10410 Osmun Rd

Farmersville Station.NY 14060

PROPERTY TAXPAYER'S BILL OF RIGHTS

The Total Assessed Value of this property is:

The Uniform Percentage of Value used to establish assessments in your municipality was:

The assessor estimates the Full Market Value of this property as of July 1, 2015 was:

If you feel your assessment is too high, you have the right to seek a reduction in the future. For further information, please talk to your assessor or go to www.cattco.org/real_property. Please note that the period for filing complaints on the above assessment has passed.

Exemption	<u>Value</u> <u>Tax Purpose</u>	Full Value Estimate	Exemption	Value	Tax Purpose	Full Value Estimate
Vetwar Cts	11,250 CO/TOWN/SCH	11,250				

PROPERTY TAXES	<u>S</u>		% Change From	Taxable Assessed Value or Units	Rates per \$1000	
Taxing Purpose		Total Tax Levy	Prior Year		or per Unit	Tax Amount
County Tax - 2017		54,596,538	2.2	63,750.00	12.854959	819.50
Town Tax - 2017		486,474	0.5	63,750.00	4.152014	264.69
Famersville Fire	TOTAL	18,920	-6.8	75,000.00	.922197	69.16
If 65 or over, and this is your primary residence, you may be						
eligible for a Sr. Citizen exemption. You must apply by 3/1.						
For more information	, call your ass	essor at 716/492-0961				

Property description(s): 10 06 03

PENALTY SCHEDU	LE <u>Penaity/Interest</u>	<u>Amount</u>	Total Due
Due By: 01/31/2017	0.00	1,153.35	1,153.35
02/28/2017	11.53	1,153.35	1,164.88
03/31/2017	23.07	1,153.35	1,176.42

TOTAL TAXES DUE

\$1,153.35

Apply For Third Party Notification By: 12/15/2017

CHECK BOX [] AND RETURN ENTIRE BILL FOR RECEIPT

Bill No. 000987 2017 TOWN & COUNTY TAXES 044200 23.002-1-3.2 RECEIVER'S STUB Town of: Freedom Pay By: 01/31/2017 **Bank Code** 0.00 1.153.35 1.153.35 School: Yorkshire/pioneer 02/28/2017 11.53 1,153.35 1,164.88 Property Address: 10410 Osmun Rd TOTAL TAXES DUE 03/31/2017 1,153.35 1,176.42 23.07 \$1,153.35

Poorman Jerry K Poorman Rosita M 10410 Osmun Rd Farmersville Station, NY 14060



* For Fiscal Year 01/01/2017 to 12/31/2017

* Warrant Date 01/01/2017

Bill No. Sequence No.

000988 1009

Page No. 1 of 1

MAKE CHECKS PAYABLE TO:

Freedom Tax Collector 1188 Eagle Street POB 89 Sandusky, NY 14133

716-492-0961 ext 1

1188 Eagle St Mon 9:00AM-1PM Wed noon-3PM (Jan only) Thurs 12-3PM (Jan only) & 6-8 Fri 9:00AM-1PM

Sat 9:00AM - Noon

Potts James Potts Carol 84 Christopher Drive West Seneca, NY 14224

SWIS S/B/L ADDRESS & LEGAL DESCRIPTION & CK DIGIT

13.004-1-1.3 044200

Address: 11023 Marble Springs Rd

Town of: Freedom

School: Yorkshire/pioneer

NYS Tax & Finance School District Code:

240 - Rural res Roll Sect. 1 39.95

Parcel Acreage: Account No. 1279

Bank Code

CNTY 21,300,484 **Estimated State Aid:** 162,900

TOWN 92,000

PROPERTY TAXPAYER'S BILL OF RIGHTS

The Total Assessed Value of this property is:

The Uniform Percentage of Value used to establish assessments in your municipality was: 100.00 The assessor estimates the Full Market Value of this property as of July 1, 2015 was: 162,900

TO PAY IN PERSON

If you feel your assessment is too high, you have the right to seek a reduction in the future. For further information, please talk to your assessor or go to www.cattco.org/real_property. Please note that the period for filing complaints on the above assessment has passed.

Value Tax Purpose Full Value Estimate Value Exemption Exemption Tax Purpose Full Value Estimate

PROPERTY TAXES Taxing Purpose	<u>S</u>	Total Tax Levy	% Change From Prior Year	Taxable Assessed Value or Units	Rates per \$1000 or per Unit	Tax Amount	
Taxing I til post		Total Tax Ecvy	THUI Tear		or per cint	Tax Amount	
County Tax - 2017		54,596,538	2.2	162,900.00	12.854959	2,094.07	
Town Tax - 2017		486,474	0.5	162,900.00	4.152014	676.36	
Delevan Fire	TOTAL	10,000	0.0	162,900.00	.422232	68.78	
If 65 or over, and this is your primary residence, you may be							
eligible for a Sr. Citizen exemption. You must apply by 3/1.							

Property description(s): 29 07 04 Ff 342.00

For more information, call your assessor at 716/492-0961

Penaity/Interest	Amount	<u> 1 otal Due</u>
0.00	2,839.21	2,839.21
28.39	2,839.21	2,867.60
56.78	2,839.21	2,895.99
	0.00 28.39	0.00 2,839.21 28.39 2,839.21

TOTAL TAXES DUE

\$2,839.21

Apply For Third Party Notification By: 12/15/2017

CHECK BOX [] AND RETURN ENTIRE BILL FOR RECEIPT

Bill No. 000988 2017 TOWN & COUNTY TAXES 044200 13.004-1-1.3 RECEIVER'S STUB Freedom Town of: Pay By: 01/31/2017 **Bank Code** 0.00 2.839.21 2.839.21 School: Yorkshire/pioneer 02/28/2017 28.39 2,839.21 2,867.60 Property Address: TOTAL TAXES DUE 11023 Marble Springs Rd 03/31/2017 2,839.21 2,895.99 56.78 \$2,839.21

Potts James Potts Carol 84 Christopher Drive West Seneca, NY 14224



* For Fiscal Year 01/01/2017 to 12/31/2017

* Warrant Date 01/01/2017

Bill No. Sequence No.

7.24

000989

Page No. 1 of 1

1010

MAKE CHECKS PAYABLE TO:

Freedom Tax Collector 1188 Eagle Street POB 89 Sandusky, NY 14133

716-492-0961 ext 1

Vetcom Cts

TO PAY IN PERSON

1188 Eagle St Mon 9:00AM-1PM Wed noon-3PM (Jan only) Thurs 12-3PM (Jan only) & 6-8

Fri 9:00AM-1PM Sat 9:00AM - Noon

Powell Carolyn 11857 Bixby Hill Rd Arcade, NY 14009

SWIS S/B/L ADDRESS & LEGAL DESCRIPTION & CK DIGIT

044200 5.004-1-4

Address: 11857 Bixby Hill Rd

Town of: Freedom

Yorkshire/pioneer School:

NYS Tax & Finance School District Code:

210 - 1 Family Res Roll Sect. 1

Parcel Acreage: Account No.

Bank Code

Estimated State Aid:

CNTY 21,300,484

TOWN 92,000

PROPERTY TAXPAYER'S BILL OF RIGHTS

The Total Assessed Value of this property is:

For more information, call your assessor at 716/492-0961

The Uniform Percentage of Value used to establish assessments in your municipality was: The assessor estimates the Full Market Value of this property as of July 1, 2015 was:

If you feel your assessment is too high, you have the right to seek a reduction in the future. For further information, please talk to your assessor or go to www.cattco.org/real_property. Please note that the period for filing complaints on the above assessment has passed.

Exemption

Value Tax Purpose Full Value Estimate 20,000 CO/TOWN/SCH 20,000

Value Tax Purpose Full Value Estimate Exemption

87.500

100.00

87.500

PROPERTY TAX	ES		% Change From	Taxable Assessed Value or Units	Rates per \$1000		
Taxing Purpose		Total Tax Levy	Prior Year		or per Unit	Tax Amount	
County Tax - 2017		54,596,538	2.2	67,500.00	12.854959	867.71	
Town Tax - 2017		486,474	0.5	67,500.00	4.152014	280.26	
Arcade Fire	TOTAL	45,669	-13.8	87,500.00	.542396	47.46	
If 65 or over, and this is your primary residence, you may be							
eligible for a Sr. Cit	eligible for a Sr. Citizen exemption. You must apply by 3/1.						

Property description(s): 32 06 04

Penalty/Interest	Amount	Total Due
0.00	1,195.43	1,195.43
11.95	1,195.43	1,207.38
23.91	1,195.43	1,219.34
	0.00 11.95	0.00 1,195.43 11.95 1,195.43

TOTAL TAXES DUE

\$1,195.43

Apply For Third Party Notification By: 12/15/2017

CHECK BOX [] AND RETURN ENTIRE BILL FOR RECEIPT

		20	17 TOWN &	COUNTY TA	XES		Bill No.	000989
Town of:	Freedom		RECEIVER'	S STUB			044200	5.004-1-4
School:	Yorkshire/pioneer	Pay By:	01/31/2017	0.00	1,195.43	1,195.43	Bank Code	
Property Address:	11857 Bixby Hill Rd		02/28/2017	11.95	1,195.43	1,207.38	TOTAL TA	XES DUE
.1.	1100. Zaio, Illi Rd		03/31/2017	23.91	1,195.43	1,219.34		\$1 105 <i>1</i> 3

Powell Carolyn 11857 Bixby Hill Rd Arcade, NY 14009



* For Fiscal Year 01/01/2017 to 12/31/2017

* Warrant Date 01/01/2017

Bill No. Sequence No.

000990 1011

Page No. 1 of 1

MAKE CHECKS PAYABLE TO:

Freedom Tax Collector 1188 Eagle Street POB 89 Sandusky, NY 14133

716-492-0961 ext 1

TO PAY IN PERSON

Sat 9:00AM - Noon

1188 Eagle St Mon 9:00AM-1PM Wed noon-3PM (Jan only) Thurs 12-3PM (Jan only) & 6-8 Fri 9:00AM-1PM

Powell Charles Powell Kevin **DBA Powell Farms** 11747 Bixby Hill Rd Arcade, NY 14009

SWIS S/B/L ADDRESS & LEGAL DESCRIPTION & CK DIGIT

5.004-1-34.2 044200

Address: 11769 Bixby Hill Rd

Town of: Freedom

School: Yorkshire/pioneer

NYS Tax & Finance School District Code:

312 - Vac w/imprv Roll Sect. 1 9.55

Parcel Acreage: Account No.

Bank Code

CNTY 21,300,484 **Estimated State Aid:** 80,200

100.00

80,200

TOWN 92,000

PROPERTY TAXPAYER'S BILL OF RIGHTS

The Total Assessed Value of this property is:

The Uniform Percentage of Value used to establish assessments in your municipality was: The assessor estimates the Full Market Value of this property as of July 1, 2015 was:

If you feel your assessment is too high, you have the right to seek a reduction in the future. For further information, please talk to your assessor or go to www.cattco.org/real_property. Please note that the period for filing complaints

on the above assessment has passed. Value Tay Purnose

on the above assessin	iciit iias	passeu.					
Exemption	Value	Tax Purpose	Full Value Estimate	Exemption	<u>Value</u>	Tax Purpose	Full Value Estimate

PROPERTY TAXE	<u>S</u>		% Change From	Taxable Assessed Value or Units	Rates per \$1000	
Taxing Purpose		Total Tax Levy	Prior Year		or per Unit	Tax Amount
County Tax - 2017		54,596,538	2.2	80,200.00	12.854959	1,030.97
Town Tax - 2017		486,474	0.5	80,200.00	4.152014	332.99
Arcade Fire	TOTAL	45,669	-13.8	80,200.00	.542396	43.50
If 65 or over, and this is your primary residence, you may be						
eligible for a Sr. Citizen exemption. You must apply by 3/1.						
For more information	n, call vour asse	essor at 716/492-0961				

Property description(s): 31 06 04

PENALTY SCHEDULE	Penaity/Interest	<u>Amount</u>	<u> 1 otai Due</u>
Due By: 01/31/2017	0.00	1,407.46	1,407.46
02/28/2017	14.07	1,407.46	1,421.53
03/31/2017	28.15	1,407.46	1,435.61

TOTAL TAXES DUE

\$1,407.46

Apply For Third Party Notification By: 12/15/2017

CHECK BOX [] AND RETURN ENTIRE BILL FOR RECEIPT

Bill No. 000990 2017 TOWN & COUNTY TAXES 044200 5.004-1-34.2 RECEIVER'S STUB Freedom Town of: 1,407.46 Bank Code Pay By: 01/31/2017 0.00 1,407.46 School: Yorkshire/pioneer 02/28/2017 14.07 1,407.46 1,421.53 Property Address: 11769 Bixby Hill Rd TOTAL TAXES DUE 28.15 1,407.46 1,435.61 03/31/2017 \$1,407.46

Powell Charles Powell Kevin **DBA Powell Farms** 11747 Bixby Hill Rd Arcade, NY 14009



* For Fiscal Year 01/01/2017 to 12/31/2017

* Warrant Date 01/01/2017

Bill No. Sequence No.

000991

1012

Page No. 1 of 1

MAKE CHECKS PAYABLE TO:

Freedom Tax Collector 1188 Eagle Street POB 89 Sandusky, NY 14133

716-492-0961 ext 1

TO PAY IN PERSON

1188 Eagle St Mon 9:00AM-1PM Wed noon-3PM (Jan only) Thurs 12-3PM (Jan only) & 6-8

Fri 9:00AM-1PM Sat 9:00AM - Noon

Powell Kevin 11747 Bixby Hill Rd Arcade, NY 14009

SWIS S/B/L ADDRESS & LEGAL DESCRIPTION & CK DIGIT

044200 5.004-1-29 Address: Bixby Hill Rd Town of: Freedom

School: Yorkshire/pioneer

NYS Tax & Finance School District Code:

99,800

100.00

105 - Vac farmland Roll Sect. 1 Parcel Acreage: 93.13

Account No.

Bank Code

Estimated State Aid:

CNTY 21,300,484

TOWN 92,000

PROPERTY TAXPAYER'S BILL OF RIGHTS

The Total Assessed Value of this property is:

The Uniform Percentage of Value used to establish assessments in your municipality was:

The assessor estimates the Full Market Value of this property as of July 1, 2015 was: 99,800 If you feel your assessment is too high, you have the right to seek a reduction in the future. For further information,

please talk to your assessor or go to www.cattco.org/real_property. Please note that the period for filing complaints on the above assessment has passed.

Value Tax Purpose Full Value Estimate Value Exemption Exemption Tax Purpose Full Value Estimate

PROPERTY TAXE	<u>S</u>	m. d. l.m T	% Change From	Taxable Assessed Value or Units	Rates per \$1000	TD: A	
Taxing Purpose		Total Tax Levy	<u>Prior Year</u>		<u>or per Unit</u>	Tax Amount	
County Tax - 2017		54,596,538	2.2	99,800.00	12.854959	1,282.92	
Town Tax - 2017		486,474	0.5	99,800.00	4.152014	414.37	
Delevan Fire	TOTAL	10,000	0.0	99,800.00	.422232	42.14	
If 65 or over, and this	If 65 or over, and this is your primary residence, you may be						
eligible for a Sr. Citizen exemption. You must apply by 3/1.							
For more information	For more information, call your assessor at 716/492-0961						

Property description(s): 23 06 04

PENALTY SCHE	DULE <u>Penalty/Interest</u>	<u>Amount</u>	Total Due
Due By: 01/31/20	17 0.00	1,739.43	1,739.43
02/28/20	17 17.39	1,739.43	1,756.82
03/31/20	17 34.79	1,739.43	1,774.22

TOTAL TAXES DUE

\$1,739.43

Apply For Third Party Notification By: 12/15/2017

CHECK BOX [] AND RETURN ENTIRE BILL FOR RECEIPT

Bill No. 000991 2017 TOWN & COUNTY TAXES 044200 RECEIVER'S STUB 5.004-1-29 Freedom Town of: Pay By: 01/31/2017 **Bank Code** 0.00 1.739.43 1.739.43 School: Yorkshire/pioneer 02/28/2017 17.39 1,739.43 1,756.82 Property Address: Bixby Hill Rd TOTAL TAXES DUE 03/31/2017 34.79 1,739.43 1,774.22 \$1,739.43

Powell Kevin 11747 Bixby Hill Rd Arcade, NY 14009



* For Fiscal Year 01/01/2017 to 12/31/2017

* Warrant Date 01/01/2017

Bill No. Sequence No.

000992

Page No.

1013 1 of 1

MAKE CHECKS PAYABLE TO:

Freedom Tax Collector 1188 Eagle Street POB 89 Sandusky, NY 14133

716-492-0961 ext 1

TO PAY IN PERSON

1188 Eagle St Mon 9:00AM-1PM Wed noon-3PM (Jan only) Thurs 12-3PM (Jan only) & 6-8

Fri 9:00AM-1PM Sat 9:00AM - Noon

Powell Kevin Powell Charles K 11747 Bixby Hill Rd Arcade, NY 14009

SWIS S/B/L ADDRESS & LEGAL DESCRIPTION & CK DIGIT

5.004-1-34.1 044200

Address: 11747 Bixby Hill Rd

Town of: Freedom

School: Yorkshire/pioneer

NYS Tax & Finance School District Code:

112 - Dairy farm Roll Sect. 1

Parcel Acreage: 194.80 Account No.

Bank Code

CNTY 21,300,484 **Estimated State Aid:**

341.500

100.00

341.500

TOWN 92,000

PROPERTY TAXPAYER'S BILL OF RIGHTS

The Total Assessed Value of this property is:

For more information, call your assessor at 716/492-0961

The Uniform Percentage of Value used to establish assessments in your municipality was: The assessor estimates the Full Market Value of this property as of July 1, 2015 was:

If you feel your assessment is too high, you have the right to seek a reduction in the future. For further information, please talk to your assessor or go to www.cattco.org/real_property. Please note that the period for filing complaints on the above assessment has passed.

Value Tax Purpose Full Value Estimate Value Exemption Exemption Tax Purpose Full Value Estimate Vetwar Cts 12,000 CO/TOWN/SCH 12,000

PROPERTY TAXES Taxing Purpose	Total Tax Levy	% Change From <u>Prior Year</u>	Taxable Assessed Value or Units	Rates per \$1000 or per Unit	Tax Amount		
County Tax - 2017	54,596,538	2.2	329,500.00	12.854959	4,235.71		
Town Tax - 2017	486,474	0.5	329,500.00	4.152014	1,368.09		
Arcade Fire TO	TAL 45,669	-13.8	341,500.00	.542396	185.23		
If 65 or over, and this is your primary residence, you may be							
eligible for a Sr. Citizen exemption. You must apply by 3/1.							

Property description(s): 31 06 04

PENALT	Y SCHEDULE	Penaity/Interest	<u>Amount</u>	Total Due
Due By:	01/31/2017	0.00	5,789.03	5,789.03
	02/28/2017	57.89	5,789.03	5,846.92
	03/31/2017	115.78	5,789.03	5,904.81

TOTAL TAXES DUE

\$5,789.03

Apply For Third Party Notification By: 12/15/2017

CHECK BOX [] AND RETURN ENTIRE BILL FOR RECEIPT

Bill No. 000992 2017 TOWN & COUNTY TAXES 044200 5.004-1-34.1 RECEIVER'S STUB Freedom Town of: Pay By: 01/31/2017 **Bank Code** 0.00 5,789.03 5,789.03 School: Yorkshire/pioneer 02/28/2017 57.89 5,789.03 5,846.92 Property Address: 11747 Bixby Hill Rd TOTAL TAXES DUE 03/31/2017 115.78 5,789.03 5,904.81 \$5,789.03

Powell Kevin Powell Charles K 11747 Bixby Hill Rd Arcade, NY 14009



* For Fiscal Year 01/01/2017 to 12/31/2017

* Warrant Date 01/01/2017

Bill No. Sequence No.

000993

Page No.

1014 1 of 1

MAKE CHECKS PAYABLE TO:

Freedom Tax Collector 1188 Eagle Street POB 89 Sandusky, NY 14133

716-492-0961 ext 1

Wed noon-3PM (Jan only)

Thurs 12-3PM (Jan only) & 6-8

TO PAY IN PERSON 1188 Eagle St Mon 9:00AM-1PM

Fri 9:00AM-1PM Sat 9:00AM - Noon

Preston Ralph 1281 Maple Rd Elma, NY 14059 SWIS S/B/L ADDRESS & LEGAL DESCRIPTION & CK DIGIT

13.002-1-27.16 044200 Address: 1711 Green Rd Town of: Freedom

Yorkshire/pioneer School:

NYS Tax & Finance School District Code:

138,300

100.00

138,300

210 - 1 Family Res Roll Sect. 1

Parcel Acreage: Account No.

Bank Code

CNTY 21,300,484 **Estimated State Aid:**

8.20

TOWN 92,000

PROPERTY TAXPAYER'S BILL OF RIGHTS

The Total Assessed Value of this property is:

The Uniform Percentage of Value used to establish assessments in your municipality was:

The assessor estimates the Full Market Value of this property as of July 1, 2015 was:

If you feel your assessment is too high, you have the right to seek a reduction in the future. For further information, please talk to your assessor or go to www.cattco.org/real_property. Please note that the period for filing complaints on the above assessment has passed.

Value Tax Purpose Full Value Estimate Value Exemption Exemption Tax Purpose Full Value Estimate

PROPERTY TAXE Taxing Purpose	<u>ES</u>	Total Tax Levy	% Change From Prior Year	Taxable Assessed Value or Units	Rates per \$1000 or per Unit	Tax Amount	
County Tax - 2017		54,596,538	2.2	138,300.00	12.854959	1,777.84	
Town Tax - 2017		486,474	0.5	138,300.00	4.152014	574.22	
Arcade Fire	TOTAL	45,669	-13.8	138,300.00	.542396	75.01	
If 65 or over, and thi	If 65 or over, and this is your primary residence, you may be						
eligible for a Sr. Citizen exemption. You must apply by 3/1.							
For more informatio	For more information, call your assessor at 716/492-0961						

Property description(s): 14 06 04

Ff 480.00

PENALTY SCHEDULE	Penalty/Interest	Amount	Total Due	
Due By: 01/31/2017	0.00	2,427.07	2,427.07	
02/28/2017	24.27	2,427.07	2,451.34	
03/31/2017	48.54	2,427.07	2,475.61	

TOTAL TAXES DUE

\$2,427.07

Apply For Third Party Notification By: 12/15/2017

Freedom

Yorkshire/pioneer

1711 Green Rd

CHECK BOX [] AND RETURN ENTIRE BILL FOR RECEIPT

2017 TOWN & COUNTY TAXES RECEIVER'S STUB

Pay By: 01/31/2017 0.00 2,427.07

2,427.07 02/28/2017 24.27 2,427.07 2,451.34 03/31/2017 48.54 2,427.07 2,475.61

TOTAL TAXES DUE \$2,427.07

044200 13.002-1-27.16

000993

Bill No.

Bank Code

Preston Ralph 1281 Maple Rd Elma, NÝ 14059

Property Address:

Town of:

School:



* For Fiscal Year 01/01/2017 to 12/31/2017

* Warrant Date 01/01/2017

Bill No. Sequence No.

000994 1015

Page No.

1 of 1

MAKE CHECKS PAYABLE TO:

Freedom Tax Collector 1188 Eagle Street POB 89 Sandusky, NY 14133

716-492-0961 ext 1

Bus C/t/s

TO PAY IN PERSON

Sat 9:00AM - Noon

1188 Eagle St Mon 9:00AM-1PM Wed noon-3PM (Jan only) Thurs 12-3PM (Jan only) & 6-8 Fri 9:00AM-1PM

Previty Auto Inc. 11075 Galen Hill Rd Freedom, NY 14065

SWIS S/B/L ADDRESS & LEGAL DESCRIPTION & CK DIGIT

14.001-3-21.3 044200 Address: 11075 Galen Hill Rd

Town of: Freedom

School: Yorkshire/pioneer

NYS Tax & Finance School District Code:

300,000

100.00

300,000

714 - Lite Ind Man Roll Sect. 1

Parcel Acreage: 1550

12.20

Account No.

Bank Code

Estimated State Aid:

CNTY 21,300,484

TOWN 92,000

PROPERTY TAXPAYER'S BILL OF RIGHTS

The Total Assessed Value of this property is:

The Uniform Percentage of Value used to establish assessments in your municipality was: The assessor estimates the Full Market Value of this property as of July 1, 2015 was:

If you feel your assessment is too high, you have the right to seek a reduction in the future. For further information, please talk to your assessor or go to www.cattco.org/real_property. Please note that the period for filing complaints on the above assessment has passed.

Value Tax Purpose Exemption

Full Value Estimate 80,400 CO/TOWN/SCH 80,400

Value Exemption Tax Purpose Full Value Estimate

PROPERTY TAXES Taxing Purpose	<u>S</u>	Total Tax Levy	% Change From <u>Prior Year</u>	Taxable Assessed Value or Units	Rates per \$1000 or per Unit	<u>Tax Amount</u>
County Tax - 2017		54,596,538	2.2	219,600.00	12.854959	2,822.95
Town Tax - 2017		486,474	0.5	219,600.00	4.152014	911.78
Famersville Fire	TOTAL	18,920	-6.8	300,000.00	.922197	276.66
If 65 or over, and this	s is your prima	ry residence, you may be				

eligible for a Sr. Citizen exemption. You must apply by 3/1. For more information, call your assessor at 716/492-0961

Property description(s): 29 06 03

Penalty/Interest	<u>Amount</u>	Total Due
0.00	4,011.39	4,011.39
40.11	4,011.39	4,051.50
80.23	4,011.39	4,091.62
	0.00 40.11	0.00 4,011.39 40.11 4,011.39

TOTAL TAXES DUE

\$4,011.39

Apply For Third Party Notification By: 12/15/2017

Freedom

Yorkshire/pioneer

11075 Galen Hill Rd

CHECK BOX [] AND RETURN ENTIRE BILL FOR RECEIPT

2017 TOWN & COUNTY TAXES

RECEIVER'S STUB Pay By: 01/31/2017

02/28/2017

03/31/2017

0.00 4.011.39 4.011.39 40.11 4,011.39 4,051.50 80.23 4,011.39 4,091.62

Bill No. 000994 044200 14.001-3-21.3

Bank Code

TOTAL TAXES DUE

\$4,011.39

Previty Auto Inc. 11075 Galen Hill Rd Freedom, NY 14065

Town of:

School:

Property Address:



* For Fiscal Year 01/01/2017 to 12/31/2017

* Warrant Date 01/01/2017

Bill No. Sequence No.

2.45

000995 1016

nence No. 1016 Page No. 1 of 1

MAKE CHECKS PAYABLE TO:

Freedom Tax Collector 1188 Eagle Street POB 89 Sandusky, NY 14133

716-492-0961 ext 1

TO PAY IN PERSON

Sat 9:00AM - Noon

1188 Eagle St Mon 9:00AM-1PM Wed noon-3PM (Jan only) Thurs 12-3PM (Jan only) & 6-8 Fri 9:00AM-1PM

Previty Auto Wrecking, Inc.

11075 Galen Hill Rd Freedom, NY 14065

SWIS S/B/L ADDRESS & LEGAL DESCRIPTION & CK DIGIT

044200 14.001-3-10.3 Address: 11175 Fox Rd Freedom

School: Yorkshire/pioneer

NYS Tax & Finance School District Code:

46,800

100.00

46,800

270 - Mfg housing Roll Sect. 1

Parcel Acreage:

Account No. 3210

Estimated State Aid:

Bank Code

CNTY 21,300,484

TOWN 92,000

PROPERTY TAXPAYER'S BILL OF RIGHTS

The Total Assessed Value of this property is:

The **Uniform Percentage of Value** used to establish assessments in your municipality was: The assessor estimates the **Full Market Value** of this property **as of July 1, 2015 was:**

If you feel your assessment is too high, you have the right to seek a reduction in the future. For further information, please talk to your assessor or go to www.cattco.org/real_property. Please note that the period for filing complaints

on the above assessment has passed.

Exemption	Value	Tax Purpose	Full Value Estimate	Exemption	Value	Tax Purpose	Full Value Estimate

PROPERTY TAXE Taxing Purpose	<u>ES</u>	Total Tax Levy	% Change From <u>Prior Year</u>	Taxable Assessed Value or Units	Rates per \$1000 or per Unit	Tax Amount	
County Tax - 2017		54,596,538	2.2	46,800.00	12.854959	601.61	
Town Tax - 2017		486,474	0.5	46,800.00	4.152014	194.31	
Arcade Fire	TOTAL	45,669	-13.8	46,800.00	.542396	25.38	
If 65 or over, and this is your primary residence, you may be							
eligible for a Sr. Citizen exemption. You must apply by 3/1.							
For more informatio	For more information, call your assessor at 716/492-0961						

Property description(s): 29 6 3

Penalty/Interest	<u>Amount</u>	Total Due
0.00	821.30	821.30
8.21	821.30	829.51
16.43	821.30	837.73
	0.00 8.21	0.00 821.30 8.21 821.30

TOTAL TAXES DUE

\$821.30

Apply For Third Party Notification By: 12/15/2017

Taxes paid by _____CA CH

CHECK BOX [] AND RETURN ENTIRE BILL FOR RECEIPT

Bill No. 000995 2017 TOWN & COUNTY TAXES 044200 14.001-3-10.3 RECEIVER'S STUB Town of: Freedom 821.30 Bank Code Pay By: 01/31/2017 0.00 821.30 School: Yorkshire/pioneer 02/28/2017 8.21 821.30 829.51 Property Address: 11175 Fox Rd TOTAL TAXES DUE 821.30 03/31/2017 16.43 837.73 \$821.30

Previty Auto Wrecking, Inc. 11075 Galen Hill Rd Freedom, NY 14065



* For Fiscal Year 01/01/2017 to 12/31/2017

* Warrant Date 01/01/2017

Bill No. Sequence No. Page No. 000996 1017

1017 1 of 1

MAKE CHECKS PAYABLE TO:

Freedom Tax Collector 1188 Eagle Street POB 89 Sandusky, NY 14133

716-492-0961 ext 1

TO PAY IN PERSON

Sat 9:00AM - Noon

1188 Eagle St Mon 9:00AM-1PM Wed noon-3PM (Jan only) Thurs 12-3PM (Jan only) & 6-8 Fri 9:00AM-1PM

Previty Jason J 11156 Rte 98 Freedom, NY 14065 SWIS S/B/L ADDRESS & LEGAL DESCRIPTION & CK DIGIT

044200 14.001-3-8.1 Address: 11156 Rte 98 **Town of:** Freedom

School: Yorkshire/pioneer

NYS Tax & Finance School District Code:

210 - 1 Family Res Roll Sect. 1

Parcel Acreage: 2.50 Account No. 0679 Bank Code 017

106,400

Estimated State Aid:

CNTY 21,300,484

TOWN 92,000

PROPERTY TAXPAYER'S BILL OF RIGHTS

The Total Assessed Value of this property is:

For more information, call your assessor at 716/492-0961

The **Uniform Percentage of Value** used to establish assessments in your municipality was: 100.00
The assessor estimates the **Full Market Value** of this property **as of July 1, 2015 was:** 106,400

If you feel your assessment is too high, you have the right to seek a reduction in the future. For further information, please talk to your assessor or go to www.cattco.org/real_property. Please note that the period for filing complaints on the above assessment has passed.

Exemption Value Tax Purpose Full Value Estimate Exemption Value Tax Purpose Full Value Estimate

PROPERTY TAXES Taxing Purpose		Total Tax Levy	% Change From <u>Prior Year</u>	Taxable Assessed Value or Units	Rates per \$1000 or per Unit	Tax Amount
County Tax - 2017		54,596,538	2.2	106,400.00	12.854959	1,367.77
Town Tax - 2017		486,474	0.5	106,400.00	4.152014	441.77
Arcade Fire	TOTAL	45,669	-13.8	106,400.00	.542396	57.71
If 65 or over, and this is your primary residence, you may be						
eligible for a Sr. Citizen exemption. You must apply by 3/1.						

Property description(s): 29 06 03

Penaity/Interest	Amount	<u> 1 otai Due</u>	-	
0.00	1,867.25	1,867.25		
18.67	1,867.25	1,885.92		
37.35	1,867.25	1,904.60		
	0.00 18.67	0.00 1,867.25 18.67 1,867.25	0.00 1,867.25 1,867.25 18.67 1,867.25 1,885.92	

TOTAL TAXES DUE

\$1,867.25

Apply For Third Party Notification By: 12/15/2017

Taxes paid by _____CA CH

CHECK BOX [] AND RETURN ENTIRE BILL FOR RECEIPT

Bill No. 000996 2017 TOWN & COUNTY TAXES 044200 14.001-3-8.1 RECEIVER'S STUB Town of: Freedom Pay By: 01/31/2017 Bank Code 017 0.00 1.867.25 1.867.25 School: Yorkshire/pioneer 02/28/2017 18.67 1,867.25 1,885.92 Property Address: 11156 Rte 98 TOTAL TAXES DUE 03/31/2017 37.35 1,867.25 1,904.60 \$1,867.25

Previty Jason J 11156 Rte 98 Freedom, NY 14065



* For Fiscal Year 01/01/2017 to 12/31/2017

* Warrant Date 01/01/2017

Bill No. Sequence No.

000997

1018

Page No. 1 of 1

MAKE CHECKS PAYABLE TO:

Freedom Tax Collector 1188 Eagle Street POB 89 Sandusky, NY 14133

716-492-0961 ext 1

TO PAY IN PERSON

1188 Eagle St Mon 9:00AM-1PM Wed noon-3PM (Jan only) Thurs 12-3PM (Jan only) & 6-8

Fri 9:00AM-1PM Sat 9:00AM - Noon

Previty John Sr Coons Kathy Previty's Auto Wrecking 11075 Galen Hill Rd Freedom, NY 14065

SWIS S/B/L ADDRESS & LEGAL DESCRIPTION & CK DIGIT

14.005-2-22 044200 Address: 11428 Main St Town of: Freedom

Yorkshire/pioneer School:

NYS Tax & Finance School District Code: 210 - 1 Family Res Roll Sect. 1

Parcel Dimensions:

66,000

100.00

66,000

Account No.

71.80 X 164.00

Bank Code

Estimated State Aid:

CNTY 21,300,484

TOWN 92,000

PROPERTY TAXPAYER'S BILL OF RIGHTS

The Total Assessed Value of this property is:

For more information, call your assessor at 716/492-0961

The Uniform Percentage of Value used to establish assessments in your municipality was: The assessor estimates the Full Market Value of this property as of July 1, 2015 was:

If you feel your assessment is too high, you have the right to seek a reduction in the future. For further information, please talk to your assessor or go to www.cattco.org/real_property. Please note that the period for filing complaints on the above assessment has passed.

Value Tax Purpose Full Value Estimate Value Exemption Exemption Tax Purpose Full Value Estimate

PROPERTY TAX	<u>ES</u>		% Change From	Taxable Assessed Value or Units	Rates per_\$1000		
Taxing Purpose		Total Tax Levy	<u>Prior Year</u>		<u>or per Unit</u>	Tax Amount	
County Tax - 2017		54,596,538	2.2	66,000.00	12.854959	848.43	
Town Tax - 2017		486,474	0.5	66,000.00	4.152014	274.03	
Arcade Fire	TOTAL	45,669	-13.8	66,000.00	.542396	35.80	
Light	TOTAL	2,500	0.0	66,000.00	.249813	16.49	
If 65 or over, and this is your primary residence, you may be							
eligible for a Sr. Citizen exemption. You must apply by 3/1.							

Property description(s): 38 06 03

Penaity/Interest	<u>Amount</u>	<u> 1 otai Due</u>
0.00	1,174.75	1,174.75
11.75	1,174.75	1,186.50
23.50	1,174.75	1,198.25
	0.00 11.75	0.00 1,174.75 11.75 1,174.75

TOTAL TAXES DUE

\$1,174.75

Apply For Third Party Notification By: 12/15/2017

CHECK BOX [] AND RETURN ENTIRE BILL FOR RECEIPT

Bill No. 000997 2017 TOWN & COUNTY TAXES 044200 RECEIVER'S STUB 14.005-2-22 Town of: Freedom Pay By: 01/31/2017 **Bank Code** 0.00 1.174.75 1.174.75 School: Yorkshire/pioneer 02/28/2017 11.75 1,174.75 1,186.50 Property Address: 11428 Main St TOTAL TAXES DUE 03/31/2017 1,174.75 1,198.25 23.50 \$1,174.75

Previty John Sr Coons Kathy Previty's Auto Wrecking 11075 Galen Hill Rd Freedom, NY 14065



* For Fiscal Year 01/01/2017 to 12/31/2017

* Warrant Date 01/01/2017

Bill No. Sequence No.

000998 1019

Page No.

1 of 1

MAKE CHECKS PAYABLE TO:

Freedom Tax Collector 1188 Eagle Street POB 89 Sandusky, NY 14133

716-492-0961 ext 1

TO PAY IN PERSON

1188 Eagle St Mon 9:00AM-1PM Wed noon-3PM (Jan only) Thurs 12-3PM (Jan only) & 6-8 Fri 9:00AM-1PM

Sat 9:00AM - Noon

Previty Ronald A Sr. Previty Lori Lee 11081 Galen Hill Rd Freedom, NY 14065

SWIS S/B/L ADDRESS & LEGAL DESCRIPTION & CK DIGIT

14.001-3-23 044200 Address: Rte 98

Town of: Freedom

School: Yorkshire/pioneer

NYS Tax & Finance School District Code:

322 - Rural vac>10 Roll Sect. 1 32.68

Parcel Acreage: Account No.

Estimated State Aid:

Bank Code

CNTY 21,300,484 TOWN 92,000

PROPERTY TAXPAYER'S BILL OF RIGHTS

The Total Assessed Value of this property is:

37.500 The Uniform Percentage of Value used to establish assessments in your municipality was: 100.00 The assessor estimates the Full Market Value of this property as of July 1, 2015 was: 37.500

If you feel your assessment is too high, you have the right to seek a reduction in the future. For further information, please talk to your assessor or go to www.cattco.org/real_property. Please note that the period for filing complaints

on the above assessment has passed.

For more information, call your assessor at 716/492-0961

Value Tax Purpose Full Value Estimate Value Exemption Exemption Tax Purpose Full Value Estimate

PROPERTY TAXES Taxing Purpose		Total Tax Levy	% Change From <u>Prior Year</u>	Taxable Assessed Value or Units	Rates per \$1000 or per Unit	Tax Amount
County Tax - 2017		54,596,538	2.2	37,500.00	12.854959	482.06
Town Tax - 2017		486,474	0.5	37,500.00	4.152014	155.70
Arcade Fire	TOTAL	45,669	-13.8	37,500.00	.542396	20.34
If 65 or over, and this is your primary residence, you may be						
eligible for a Sr. Citize	en exemption.	You must apply by 3/1.				

Property description(s): 29 06 03

Penaity/Interest	<u>Amount</u>	<u> 1 otai Due</u>
0.00	658.10	658.10
6.58	658.10	664.68
13.16	658.10	671.26
	0.00 6.58	0.00 658.10 6.58 658.10

TOTAL TAXES DUE

\$658.10

Apply For Third Party Notification By: 12/15/2017

CHECK BOX [] AND RETURN ENTIRE BILL FOR RECEIPT

Bill No. 000998 2017 TOWN & COUNTY TAXES 044200 RECEIVER'S STUB 14.001-3-23 Town of: Freedom Pay By: 01/31/2017 Bank Code 0.00 658.10 658.10 School: Yorkshire/pioneer 02/28/2017 6.58 658.10 664.68 Property Address: TOTAL TAXES DUE Rte 98 03/31/2017 658.10 671.26 13.16 \$658.10

Previty Ronald A Sr. Previty Lori Lee 11081 Galen Hill Rd Freedom, NY 14065



* For Fiscal Year 01/01/2017 to 12/31/2017

* Warrant Date 01/01/2017

Bill No. Sequence No. Page No.

000999

1020 1 of 1

MAKE CHECKS PAYABLE TO:

Freedom Tax Collector 1188 Eagle Street POB 89 Sandusky, NY 14133

716-492-0961 ext 1

TO PAY IN PERSON

1188 Eagle St Mon 9:00AM-1PM Wed noon-3PM (Jan only) Thurs 12-3PM (Jan only) & 6-8

Fri 9:00AM-1PM Sat 9:00AM - Noon

Previty Ronald A. Sr Previty Lori Lee 11081 Galen Hill Rd Freedom, NY 14065

SWIS S/B/L ADDRESS & LEGAL DESCRIPTION & CK DIGIT

14.001-3-21.2 044200

Address: 11081 Galen Hill Rd

Town of: Freedom

School: Yorkshire/pioneer

NYS Tax & Finance School District Code:

140,600

100.00

140,600

210 - 1 Family Res Roll Sect. 1 **Parcel Dimensions:** 173.00 X 145.00

Account No.

Bank Code

Estimated State Aid:

CNTY 21,300,484

TOWN 92,000

PROPERTY TAXPAYER'S BILL OF RIGHTS

The Total Assessed Value of this property is:

The Uniform Percentage of Value used to establish assessments in your municipality was:

The assessor estimates the Full Market Value of this property as of July 1, 2015 was:

If you feel your assessment is too high, you have the right to seek a reduction in the future. For further information, please talk to your assessor or go to www.cattco.org/real_property. Please note that the period for filing complaints

on the above assessment has passed.

For more information, call your assessor at 716/492-0961

Value Tax Purpose Full Value Estimate Value Exemption Exemption Tax Purpose Full Value Estimate

PROPERTY TAXE	<u>S</u>		% Change From	Taxable Assessed Value or Units	Rates per \$1000	
Taxing Purpose		Total Tax Levy	Prior Year	Tunusci i zisesseu Vuitue or einius	or per Unit	Tax Amount
County Tax - 2017		54,596,538	2.2	140,600.00	12.854959	1,807.41
Town Tax - 2017		486,474	0.5	140,600.00	4.152014	583.77
Famersville Fire	TOTAL	18,920	-6.8	140,600.00	.922197	129.66
If 65 or over, and this is your primary residence, you may be						
eligible for a Sr. Citiz	zen exemption.	You must apply by 3/1.				

Property description(s): 29 06 03

PENALTY SCHEDULE	Penaity/Interest	<u>Amount</u>	Total Due
Due By: 01/31/2017	0.00	2,520.84	2,520.84
02/28/2017	25.21	2,520.84	2,546.05
03/31/2017	50.42	2,520.84	2,571.26

TOTAL TAXES DUE

\$2,520.84

Apply For Third Party Notification By: 12/15/2017



CHECK BOX [] AND RETURN ENTIRE BILL FOR RECEIPT

Bill No. 000999 2017 TOWN & COUNTY TAXES 044200 14.001-3-21.2 RECEIVER'S STUB Freedom Town of: Pay By: 01/31/2017 **Bank Code** 0.00 2,520.84 2,520.84 School: Yorkshire/pioneer 02/28/2017 25.21 2,520.84 2,546.05 Property Address: 11081 Galen Hill Rd TOTAL TAXES DUE 03/31/2017 50.42 2,520.84 2,571.26 \$2,520.84

Previty Ronald A. Sr Previty Lori Lee 11081 Galen Hill Rd Freedom, NY 14065



* For Fiscal Year 01/01/2017 to 12/31/2017

* Warrant Date 01/01/2017

Bill No. Sequence No.

1.34

001000

Roll Sect. 1

Page No. 1 of 1

1021

SWIS S/B/L ADDRESS & LEGAL DESCRIPTION & CK DIGIT

MAKE CHECKS PAYABLE TO:

Freedom Tax Collector 1188 Eagle Street POB 89 Sandusky, NY 14133

716-492-0961 ext 1

TO PAY IN PERSON 1188 Eagle St Mon 9:00AM-1PM Wed noon-3PM (Jan only) Thurs 12-3PM (Jan only) & 6-8

Fri 9:00AM-1PM Sat 9:00AM - Noon

PREVITY RONALD A., SR. PREVITY LORI LEE 11081 Galen Hill Rd

Freedom, NY 14065

Estimated State Aid:

210 - 1 Family Res

Parcel Acreage:

Account No.

Bank Code

14.001-3-16

Freedom

11150 Galen Hill Rd

Yorkshire/pioneer

NYS Tax & Finance School District Code:

67,300

100.00

67,300

CNTY 21,300,484 TOWN 92,000

044200

Address:

Town of:

School:

PROPERTY TAXPAYER'S BILL OF RIGHTS The Total Assessed Value of this property is:

The Uniform Percentage of Value used to establish assessments in your municipality was:

The assessor estimates the Full Market Value of this property as of July 1, 2015 was:

If you feel your assessment is too high, you have the right to seek a reduction in the future. For further information, please talk to your assessor or go to www.cattco.org/real_property. Please note that the period for filing complaints on the above assessment has passed.

Value Tax Purpose Full Value Estimate Value Exemption Exemption Tax Purpose Full Value Estimate

PROPERTY TAXES	<u>S</u>		% Change From	Taxable Assessed Value or Units	Rates per \$1000	
Taxing Purpose		Total Tax Levy	Prior Year		or per Unit	Tax Amount
County Tax - 2017		54,596,538	2.2	67,300.00	12.854959	865.14
Town Tax - 2017		486,474	0.5	67,300.00	4.152014	279.43
Famersville Fire	TOTAL	18,920	-6.8	67,300.00	.922197	62.06
If 65 or over, and this is your primary residence, you may be						
eligible for a Sr. Citizen exemption. You must apply by 3/1.						
For more information, call your assessor at 716/492-0961						

Property description(s): 29 06 03

1 charty/interest	Amount	<u> 1 otal Due</u>
0.00	1,206.63	1,206.63
12.07	1,206.63	1,218.70
24.13	1,206.63	1,230.76
	0.00 12.07	12.07 1,206.63

TOTAL TAXES DUE

\$1,206.63

Apply For Third Party Notification By: 12/15/2017

CHECK BOX [] AND RETURN ENTIRE BILL FOR RECEIPT

Bill No. 001000 2017 TOWN & COUNTY TAXES 044200 RECEIVER'S STUB 14.001-3-16 Town of: Freedom Pay By: 01/31/2017 **Bank Code** 0.00 1,206.63 1,206.63 School: Yorkshire/pioneer 02/28/2017 12.07 1,206.63 1,218.70 Property Address: 11150 Galen Hill Rd TOTAL TAXES DUE 03/31/2017 24.13 1,206.63 1,230.76 \$1,206.63

PREVITY RONALD A., SR. PREVITY LORI LEE 11081 Galen Hill Rd Freedom, NY 14065



* For Fiscal Year 01/01/2017 to 12/31/2017

* Warrant Date 01/01/2017

Bill No. Sequence No.

001001

Page No.

1022 1 of 1

MAKE CHECKS PAYABLE TO:

Freedom Tax Collector 1188 Eagle Street POB 89 Sandusky, NY 14133

716-492-0961 ext 1

TO PAY IN PERSON

1188 Eagle St Mon 9:00AM-1PM Wed noon-3PM (Jan only) Thurs 12-3PM (Jan only) & 6-8 Fri 9:00AM-1PM

Sat 9:00AM - Noon

Previty Sr A Previty Lori Lee 11081 Galen Hill Rd Freedom, NY 14065

SWIS S/B/L ADDRESS & LEGAL DESCRIPTION & CK DIGIT

14.001-3-22.2 044200 Address: Galen Hill Rd Town of: Freedom

School: Yorkshire/pioneer

NYS Tax & Finance School District Code:

433 - Auto body Roll Sect. 1 16.63

Parcel Acreage: Account No.

Bank Code

CNTY 21,300,484 **Estimated State Aid:** 214,600

100.00

214,600

TOWN 92,000

PROPERTY TAXPAYER'S BILL OF RIGHTS

The Total Assessed Value of this property is:

The Uniform Percentage of Value used to establish assessments in your municipality was: The assessor estimates the Full Market Value of this property as of July 1, 2015 was:

If you feel your assessment is too high, you have the right to seek a reduction in the future. For further information, please talk to your assessor or go to www.cattco.org/real_property. Please note that the period for filing complaints on the above assessment has passed.

For more information, call your assessor at 716/492-0961

Value Tax Purpose Full Value Estimate Value Exemption Exemption Tax Purpose Full Value Estimate

PROPERTY TAXE	<u>S</u>	Takal Tan I ama	% Change From	Taxable Assessed Value or Units	Rates per \$1000	T A4
Taxing Purpose		Total Tax Levy	Prior Year		<u>or per Unit</u>	Tax Amount
County Tax - 2017		54,596,538	2.2	214,600.00	12.854959	2,758.67
Town Tax - 2017		486,474	0.5	214,600.00	4.152014	891.02
Famersville Fire	TOTAL	18,920	-6.8	214,600.00	.922197	197.90
If 65 or over, and this is your primary residence, you may be						
eligible for a Sr. Citiz	en exemption	. You must apply by 3/1.				

Property description(s): 29 06 03

PENALTY SCHEDULE	Penaity/Interest	<u>Amount</u>	Total Due
Due By: 01/31/2017	0.00	3,847.59	3,847.59
02/28/2017	38.48	3,847.59	3,886.07
03/31/2017	76.95	3,847.59	3,924.54

TOTAL TAXES DUE

\$3,847.59

Apply For Third Party Notification By: 12/15/2017

CHECK BOX [] AND RETURN ENTIRE BILL FOR RECEIPT

Bill No. 001001 2017 TOWN & COUNTY TAXES 044200 14.001-3-22.2 RECEIVER'S STUB Town of: Freedom Pay By: 01/31/2017 **Bank Code** 0.00 3.847.59 3.847.59 School: Yorkshire/pioneer 02/28/2017 38.48 3,847.59 3,886.07 Property Address: Galen Hill Rd TOTAL TAXES DUE 03/31/2017 76.95 3,847.59 3,924.54 \$3,847.59

Previty Sr A Previty Lori Lee 11081 Galen Hill Rd Freedom, NY 14065



* For Fiscal Year 01/01/2017 to 12/31/2017

* Warrant Date 01/01/2017

Bill No. Sequence No.

001002

Page No.

1023

1 of 1

MAKE CHECKS PAYABLE TO:

Freedom Tax Collector 1188 Eagle Street POB 89 Sandusky, NY 14133

716-492-0961 ext 1

TO PAY IN PERSON

1188 Eagle St Mon 9:00AM-1PM Wed noon-3PM (Jan only) Thurs 12-3PM (Jan only) & 6-8 Fri 9:00AM-1PM

Sat 9:00AM - Noon

Provencher Wilfred Provencher Claire 4360 N Indian Head Hernando, FL 34442

SWIS S/B/L ADDRESS & LEGAL DESCRIPTION & CK DIGIT

044200 6.003-4-7 Address: Sunset Ln Town of: Freedom

Yorkshire/pioneer School:

NYS Tax & Finance School District Code:

6,000

6,000

100.00

314 - Rural vac<10 Roll Sect. 1 **Parcel Dimensions:** 190.00 X 230.00

Account No.

Bank Code

Estimated State Aid:

CNTY 21,300,484

TOWN 92,000

PROPERTY TAXPAYER'S BILL OF RIGHTS

The Total Assessed Value of this property is:

The Uniform Percentage of Value used to establish assessments in your municipality was: The assessor estimates the Full Market Value of this property as of July 1, 2015 was:

If you feel your assessment is too high, you have the right to seek a reduction in the future. For further information, please talk to your assessor or go to www.cattco.org/real_property. Please note that the period for filing complaints on the above assessment has passed.

Value Tax Purpose Full Value Estimate Value Exemption Exemption Tax Purpose Full Value Estimate

PROPERTY TAXES		% Change From	Taxable Assessed Value or Units	Rates per \$1000	
Taxing Purpose	Total Tax Levy	Prior Year		or per Unit	Tax Amount
County Tax - 2017	54,596,538	2.2	6,000.00	12.854959	77.13
Town Tax - 2017	486,474	0.5	6,000.00	4.152014	24.91
Arcade Fire TOTAL	45,669	-13.8	6,000.00	.542396	3.25
If 65 or over, and this is your prim	ary residence, you may be				
eligible for a Sr. Citizen exemption	n. You must apply by 3/1.				
For more information, call your as	sessor at 716/492-0961				

Property description(s): 32 06 03 Roger Abell Sub Div Lot 5

PENALTY SCHEDULE	Penalty/Interest	Amount	Total Due
Due By: 01/31/2017	0.00	105.29	105.29
02/28/2017	1.05	105.29	106.34
03/31/2017	2.11	105.29	107.40

TOTAL TAXES DUE

\$105.29

Apply For Third Party Notification By: 12/15/2017

CHECK BOX [] AND RETURN ENTIRE BILL FOR RECEIPT

Bill No. 001002 2017 TOWN & COUNTY TAXES RECEIVER'S STUB 044200 6.003-4-7 Town of: Freedom Pay By: 01/31/2017 **Bank Code** 0.00 105.29 105.29 School: Yorkshire/pioneer 02/28/2017 1.05 105.29 106.34 Property Address: TOTAL TAXES DUE Sunset Ln 03/31/2017 105.29 107.40 2.11 \$105.29

Provencher Wilfred Provencher Claire 4360 N Indian Head Hernando, FL 34442



* For Fiscal Year 01/01/2017 to 12/31/2017

* Warrant Date 01/01/2017

Bill No. Sequence No.

Page No.

001003

1024 1 of 1

MAKE CHECKS PAYABLE TO:

Freedom Tax Collector 1188 Eagle Street POB 89 Sandusky, NY 14133

716-492-0961 ext 1

TO PAY IN PERSON

Sat 9:00AM - Noon

1188 Eagle St Mon 9:00AM-1PM Wed noon-3PM (Jan only) Thurs 12-3PM (Jan only) & 6-8 Fri 9:00AM-1PM

Provencher Wilfred Provencher Claire 4360 N Indian Head Hernando, FL 34440

SWIS S/B/L ADDRESS & LEGAL DESCRIPTION & CK DIGIT

6.003-4-8 044200

Address: 11954 Sunset Ln

Town of: Freedom

School: Yorkshire/pioneer

NYS Tax & Finance School District Code:

62,700

100.00

62,700

260 - Seasonal res Roll Sect. 1

Parcel Dimensions: 190.00 X 230.00

Account No.

Bank Code

Estimated State Aid:

CNTY 21,300,484

TOWN 92,000

PROPERTY TAXPAYER'S BILL OF RIGHTS

The Total Assessed Value of this property is:

The Uniform Percentage of Value used to establish assessments in your municipality was:

The assessor estimates the Full Market Value of this property as of July 1, 2015 was:

If you feel your assessment is too high, you have the right to seek a reduction in the future. For further information, please talk to your assessor or go to www.cattco.org/real_property. Please note that the period for filing complaints

on the above assessment has passed.

For more information, call your assessor at 716/492-0961

Value Tax Purpose Full Value Estimate Value Exemption Exemption Tax Purpose Full Value Estimate

PROPERTY TAXI	E <u>S</u>		% Change From	Taxable Assessed Value or Units	Rates per \$1000	
Taxing Purpose		Total Tax Levy	Prior Year		or per Unit	Tax Amount
County Tax - 2017		54,596,538	2.2	62,700.00	12.854959	806.01
Town Tax - 2017		486,474	0.5	62,700.00	4.152014	260.33
Arcade Fire	TOTAL	45,669	-13.8	62,700.00	.542396	34.01
If 65 or over, and this is your primary residence, you may be						
eligible for a Sr. Cit	izen exemption.	You must apply by 3/1.				

Property description(s): 32 06 03 Roger Abell Sub Div Lot 6

PENALTY SCHEDULE	Penalty/Interest	Amount	Total Due	
Due By: 01/31/2017	0.00	1,100.35	1,100.35	
02/28/2017	11.00	1,100.35	1,111.35	
03/31/2017	22.01	1,100.35	1,122.36	

TOTAL TAXES DUE

\$1,100.35

Apply For Third Party Notification By: 12/15/2017

CHECK BOX [] AND RETURN ENTIRE BILL FOR RECEIPT

Bill No. 001003 2017 TOWN & COUNTY TAXES RECEIVER'S STUB 044200 6.003-4-8 Town of: Freedom Pay By: 01/31/2017 **Bank Code** 0.00 1.100.35 1.100.35 School: Yorkshire/pioneer 02/28/2017 11.00 1,100.35 1,111.35 Property Address: TOTAL TAXES DUE 11954 Sunset Ln 03/31/2017 22.01 1,100.35 1,122.36 \$1,100.35

Provencher Wilfred Provencher Claire 4360 N Indian Head Hernando, FL 34440



* For Fiscal Year 01/01/2017 to 12/31/2017

* Warrant Date 01/01/2017

Bill No. Sequence No.

Page No.

001004 1025

1025 1 of 1

MAKE CHECKS PAYABLE TO:

Freedom Tax Collector 1188 Eagle Street POB 89 Sandusky, NY 14133

716-492-0961 ext 1

TO PAY IN PERSON

1188 Eagle St Mon 9:00AM-1PM Wed noon-3PM (Jan only) Thurs 12-3PM (Jan only) & 6-8 Fri 9:00AM-1PM Sat 9:00AM - Noon

Prutsman James Jr 5498 Java Lake Rd Arcade, NY 14009

SWIS S/B/L ADDRESS & LEGAL DESCRIPTION & CK DIGIT

044200 14.005-1-47 Address: 1342 Eagle St **Town of:** Freedom

School: Yorkshire/pioneer

NYS Tax & Finance School District Code: 210 - 1 Family Res Roll Sect. 1

Parcel Dimensions: 66.00 X 140.00

53.500

100.00

53.500

Account No. 0407

Bank Code

Estimated State Aid:

CNTY 21,300,484

TOWN 92,000

PROPERTY TAXPAYER'S BILL OF RIGHTS

For more information, call your assessor at 716/492-0961

The Total Assessed Value of this property is:

The Uniform Percentage of Value used to establish assessments in your municipality was:

The assessor estimates the Full Market Value of this property as of July 1, 2015 was:

If you feel your assessment is too high, you have the right to seek a reduction in the future. For further information, please talk to your assessor or go to www.cattco.org/real_property. Please note that the period for filing complaints on the above assessment has passed.

Exemption Value Tax Purpose Full Value Estimate Exemption Value Tax Purpose Full Value Estimate

PROPERTY TAXES		% Change From Taxable Assessed Value or Units	Rates per \$1000			
Taxing Purpose		Total Tax Levy	Prior Year	Tunusci i zisesseu Vuitue or einius	or per Unit	Tax Amount
County Tax - 2017		54,596,538	2.2	53,500.00	12.854959	687.74
Town Tax - 2017		486,474	0.5	53,500.00	4.152014	222.13
Arcade Fire	TOTAL	45,669	-13.8	53,500.00	.542396	29.02
Light	TOTAL	2,500	0.0	53,500.00	.249813	13.36
If 65 or over, and this is your primary residence, you may be						
eligible for a Sr. Cit	izen exemption	You must apply by 3/1.				

Property description(s): 38 06 03

Penaity/Interest	<u>Amount</u>	<u> 1 otai Due</u>
0.00	952.25	952.25
9.52	952.25	961.77
19.05	952.25	971.30
	0.00 9.52	0.00 952.25 9.52 952.25

TOTAL TAXES DUE

\$952.25

Apply For Third Party Notification By: 12/15/2017

Taxes paid by _____CA CH

CHECK BOX [] AND RETURN ENTIRE BILL FOR RECEIPT

Bill No. 001004 2017 TOWN & COUNTY TAXES 044200 RECEIVER'S STUB 14.005-1-47 Freedom Town of: Pay By: 01/31/2017 Bank Code 0.00 952.25 952.25 School: Yorkshire/pioneer 02/28/2017 9.52 952.25 961.77 Property Address: TOTAL TAXES DUE 1342 Eagle St 03/31/2017 19.05 952.25 971.30 \$952.25

Prutsman James Jr 5498 Java Lake Rd Arcade, NY 14009



* For Fiscal Year 01/01/2017 to 12/31/2017

* Warrant Date 01/01/2017

Bill No. Sequence No.

001005 1026

1 of 1

Page No.

MAKE CHECKS PAYABLE TO:

Freedom Tax Collector 1188 Eagle Street POB 89 Sandusky, NY 14133

716-492-0961 ext 1

TO PAY IN PERSON

1188 Eagle St Mon 9:00AM-1PM Wed noon-3PM (Jan only) Thurs 12-3PM (Jan only) & 6-8

Fri 9:00AM-1PM Sat 9:00AM - Noon

Pryor George Martha Ann 10393 Galen Hill Rd Freedom, NY 14065

SWIS S/B/L ADDRESS & LEGAL DESCRIPTION & CK DIGIT

23.001-1-8.1 044200

Address: 10393 Galen Hill Rd

Town of: Freedom

School: Yorkshire/pioneer

NYS Tax & Finance School District Code:

210 - 1 Family Res Roll Sect. 1 4.60

Parcel Acreage: Account No.

Bank Code

CNTY 21,300,484 **Estimated State Aid:** 113,200

100.00

113,200

TOWN 92,000

PROPERTY TAXPAYER'S BILL OF RIGHTS

The Total Assessed Value of this property is:

For more information, call your assessor at 716/492-0961

The Uniform Percentage of Value used to establish assessments in your municipality was: The assessor estimates the Full Market Value of this property as of July 1, 2015 was:

If you feel your assessment is too high, you have the right to seek a reduction in the future. For further information, please talk to your assessor or go to www.cattco.org/real_property. Please note that the period for filing complaints on the above assessment has passed.

Value Tax Purpose Full Value Estimate Value Exemption Exemption Tax Purpose Full Value Estimate

PROPERTY TAXES <u>Taxing Purpose</u>	<u>S</u>	Total Tax Levy	% Change From <u>Prior Year</u>	Taxable Assessed Value or Units	Rates per \$1000 or per Unit	Tax Amount
County Tax - 2017		54,596,538	2.2	113,200.00	12.854959	1,455.18
Town Tax - 2017		486,474	0.5	113,200.00	4.152014	470.01
Famersville Fire	TOTAL	18,920	-6.8	113,200.00	.922197	104.39
If 65 or over, and this is your primary residence, you may be eligible for a Sr. Citizen exemption. You must apply by 3/1.						

Property description(s): 26 06 03

Penalty/Interest	<u>Amount</u>	Total Due	
0.00	2,029.58	2,029.58	
20.30	2,029.58	2,049.88	
40.59	2,029.58	2,070.17	
	20.30	0.00 2,029.58 20.30 2,029.58	

TOTAL TAXES DUE

\$2,029.58

Apply For Third Party Notification By: 12/15/2017

CHECK BOX [] AND RETURN ENTIRE BILL FOR RECEIPT

Bill No. 001005 2017 TOWN & COUNTY TAXES 044200 23.001-1-8.1 RECEIVER'S STUB Town of: Freedom Pay By: 01/31/2017 **Bank Code** 0.00 2.029.58 2.029.58 School: Yorkshire/pioneer 02/28/2017 20.30 2,029.58 2,049.88 Property Address: 10393 Galen Hill Rd TOTAL TAXES DUE 03/31/2017 40.59 2,029.58 2,070.17 \$2,029.58

Pryor George Martha Ann 10393 Galen Hill Rd Freedom, NY 14065



* For Fiscal Year 01/01/2017 to 12/31/2017

* Warrant Date 01/01/2017

Bill No. Sequence No.

51.20

001006

1027

Page No. 1 of 1

MAKE CHECKS PAYABLE TO:

Freedom Tax Collector 1188 Eagle Street POB 89 Sandusky, NY 14133

716-492-0961 ext 1

TO PAY IN PERSON

1188 Eagle St Mon 9:00AM-1PM Wed noon-3PM (Jan only) Thurs 12-3PM (Jan only) & 6-8 Fri 9:00AM-1PM

Sat 9:00AM - Noon

Ptak Carl D 9513 East Main Road Ripley, NY 14775

SWIS S/B/L ADDRESS & LEGAL DESCRIPTION & CK DIGIT

13.002-1-24.1 044200 Address: Marble Springs Rd

Town of: Freedom

School: Yorkshire/pioneer

NYS Tax & Finance School District Code:

48,600

100.00

48,600

322 - Rural vac>10 Roll Sect. 1

Parcel Acreage: Account No.

0272

Bank Code

Estimated State Aid:

CNTY 21,300,484

TOWN 92,000

PROPERTY TAXPAYER'S BILL OF RIGHTS

The Total Assessed Value of this property is:

The Uniform Percentage of Value used to establish assessments in your municipality was:

The assessor estimates the Full Market Value of this property as of July 1, 2015 was:

If you feel your assessment is too high, you have the right to seek a reduction in the future. For further information, please talk to your assessor or go to www.cattco.org/real_property. Please note that the period for filing complaints on the above assessment has passed.

Value Tax Purpose Full Value Estimate Value Exemption Exemption Tax Purpose Full Value Estimate

PROPERTY TAXES		% Change From	Taxable Assessed Value or Units	Rates per \$1000	
Taxing Purpose	Total Tax Levy	Prior Year		or per Unit	Tax Amount
County Tax - 2017	54,596,538	2.2	48,600.00	12.854959	624.75
Town Tax - 2017	486,474	0.5	48,600.00	4.152014	201.79
Delevan Fire TOTAL	10,000	0.0	48,600.00	.422232	20.52
If 65 or over, and this is your pr	rimary residence, you may be				
eligible for a Sr. Citizen exemp	tion. You must apply by 3/1.				
For more information, call your	assessor at 716/492-0961				

Property description(s): 29 06 04

Penaity/Interest	<u>Amount</u>	<u> 1 otai Due</u>
0.00	847.06	847.06
8.47	847.06	855.53
16.94	847.06	864.00
	0.00 8.47	0.00 847.06 8.47 847.06

TOTAL TAXES DUE

\$847.06

\$847.06

Apply For Third Party Notification By: 12/15/2017

CHECK BOX [] AND RETURN ENTIRE BILL FOR RECEIPT

Bill No. 001006 2017 TOWN & COUNTY TAXES 044200 13.002-1-24.1 RECEIVER'S STUB Town of: Freedom Pay By: 01/31/2017 **Bank Code** 0.00 847.06 847.06 School: Yorkshire/pioneer 02/28/2017 8.47 847.06 855.53 Property Address: TOTAL TAXES DUE Marble Springs Rd 03/31/2017 16.94 847.06 864.00

Ptak Carl D 9513 East Main Road Ripley, NY 14775



* For Fiscal Year 01/01/2017 to 12/31/2017

* Warrant Date 01/01/2017

Bill No. Sequence No.

9.70

001007

Page No.

1028 1 of 1

MAKE CHECKS PAYABLE TO:

Freedom Tax Collector 1188 Eagle Street POB 89 Sandusky, NY 14133

716-492-0961 ext 1

TO PAY IN PERSON

1188 Eagle St Mon 9:00AM-1PM Wed noon-3PM (Jan only) Thurs 12-3PM (Jan only) & 6-8

Fri 9:00AM-1PM Sat 9:00AM - Noon

Ptak Donald T

11133 Marble Springs Road Delevan, NY 14042

SWIS S/B/L ADDRESS & LEGAL DESCRIPTION & CK DIGIT

13.002-1-24.2 044200

Address: 11133 Marble Springs Rd

Town of: Freedom

School: Yorkshire/pioneer

NYS Tax & Finance School District Code:

210 - 1 Family Res Roll Sect. 1

Parcel Acreage: Account No.

Bank Code

CNTY 21,300,484 **Estimated State Aid:**

91,000

100.00

91,000

TOWN 92,000

PROPERTY TAXPAYER'S BILL OF RIGHTS

The Total Assessed Value of this property is:

The Uniform Percentage of Value used to establish assessments in your municipality was:

The assessor estimates the Full Market Value of this property as of July 1, 2015 was:

If you feel your assessment is too high, you have the right to seek a reduction in the future. For further information, please talk to your assessor or go to www.cattco.org/real_property. Please note that the period for filing complaints

on the above assessment has passed.

For more information, call your assessor at 716/492-0961

Value Tax Purpose Full Value Estimate Value Exemption Exemption Tax Purpose Full Value Estimate

PROPERTY TAXES Taxing Purpose	<u>S</u>	Total Tax Levy	% Change From <u>Prior Year</u>	Taxable Assessed Value or Units	Rates per \$1000 or per Unit	Tax Amount
County Tax - 2017		54,596,538	2.2	91,000.00	12.854959	1,169.80
Town Tax - 2017		486,474	0.5	91,000.00	4.152014	377.83
Delevan Fire	TOTAL	10,000	0.0	91,000.00	.422232	38.42
If 65 or over, and this is your primary residence, you may be						
eligible for a Sr. Citizen exemption. You must apply by 3/1.						

Property description(s): 29 06 04

Penalty/Interest	<u>Amount</u>	Total Due
0.00	1,586.05	1,586.05
15.86	1,586.05	1,601.91
31.72	1,586.05	1,617.77
	0.00 15.86	0.00 1,586.05 15.86 1,586.05

TOTAL TAXES DUE

\$1,586.05

Apply For Third Party Notification By: 12/15/2017

11133 Marble Springs Rd

CHECK BOX [] AND RETURN ENTIRE BILL FOR RECEIPT

2017 TOWN & COUNTY TAXES RECEIVER'S STUB Freedom Town of: School: Yorkshire/pioneer

Pay By: 01/31/2017 0.00 1.586.05 02/28/2017 15.86 1,586.05

1,586.05 1,601.91 03/31/2017 31.72 1,586.05 1,617.77

TOTAL TAXES DUE

044200 13.002-1-24.2

Bill No.

Bank Code

\$1,586.05

001007

Ptak Donald T 11133 Marble Springs Road Delevan, NY 14042

Property Address:



* For Fiscal Year 01/01/2017 to 12/31/2017

* Warrant Date 01/01/2017

Bill No. Sequence No.

001008

1029

Page No. 1 of 1

MAKE CHECKS PAYABLE TO:

Freedom Tax Collector 1188 Eagle Street POB 89 Sandusky, NY 14133

716-492-0961 ext 1

1188 Eagle St Mon 9:00AM-1PM Wed noon-3PM (Jan only) Thurs 12-3PM (Jan only) & 6-8

TO PAY IN PERSON

Fri 9:00AM-1PM Sat 9:00AM - Noon

PUFFER STANLEY J. 1055 Blue St

Delevan, NY 14042

SWIS S/B/L ADDRESS & LEGAL DESCRIPTION & CK DIGIT

14.003-1-28 044200 Address: 10551 Blue St Town of: Freedom

Yorkshire/pioneer School:

NYS Tax & Finance School District Code:

149,900

100.00

149,900

210 - 1 Family Res Roll Sect. 1 **Parcel Dimensions:** 200.00 X 217.80

Account No. 0443 **Bank Code** 081

Estimated State Aid:

CNTY 21,300,484

TOWN 92,000

PROPERTY TAXPAYER'S BILL OF RIGHTS

The Total Assessed Value of this property is:

The Uniform Percentage of Value used to establish assessments in your municipality was: The assessor estimates the Full Market Value of this property as of July 1, 2015 was:

If you feel your assessment is too high, you have the right to seek a reduction in the future. For further information, please talk to your assessor or go to www.cattco.org/real_property. Please note that the period for filing complaints

on the above assessment has passed.

For more information, call your assessor at 716/492-0961

Value Tax Purpose Full Value Estimate Value Exemption Exemption Tax Purpose Full Value Estimate

PROPERTY TAXE	<u>S</u>		% Change From	Taxable Assessed Value or Units	Rates per \$1000	
Taxing Purpose		Total Tax Levy	Prior Year	Tunusci i zisesseu Vuitue or einius	or per Unit	Tax Amount
County Tax - 2017		54,596,538	2.2	149,900.00	12.854959	1,926.96
Town Tax - 2017		486,474	0.5	149,900.00	4.152014	622.39
Famersville Fire	TOTAL	18,920	-6.8	149,900.00	.922197	138.24
If 65 or over, and this is your primary residence, you may be						
eligible for a Sr. Citiz	zen exemption.	You must apply by 3/1.				

Property description(s): 03 06 04

Penalty/Interest	<u>Amount</u>	Total Due
0.00	2,687.59	2,687.59
26.88	2,687.59	2,714.47
53.75	2,687.59	2,741.34
	0.00 26.88	26.88 2,687.59

TOTAL TAXES DUE

\$2,687.59

Apply For Third Party Notification By: 12/15/2017

CHECK BOX [] AND RETURN ENTIRE BILL FOR RECEIPT

Bill No. 001008 2017 TOWN & COUNTY TAXES 044200 RECEIVER'S STUB 14.003-1-28 Town of: Freedom Pay By: 01/31/2017 Bank Code 081 0.00 2.687.59 2,687.59 School: Yorkshire/pioneer 02/28/2017 26.88 2,687.59 2,714.47 Property Address: 10551 Blue St TOTAL TAXES DUE 03/31/2017 53.75 2,687.59 2,741.34 \$2,687.59

PUFFER STANLEY J. 1055 Blue St Delevan, NY 14042



* For Fiscal Year 01/01/2017 to 12/31/2017

* Warrant Date 01/01/2017

Bill No. Sequence No.

001009 1030

Page No.

1 of 1

MAKE CHECKS PAYABLE TO:

Freedom Tax Collector 1188 Eagle Street POB 89 Sandusky, NY 14133

TO PAY IN PERSON

1188 Eagle St Mon 9:00AM-1PM Wed noon-3PM (Jan only) Thurs 12-3PM (Jan only) & 6-8

Fri 9:00AM-1PM Sat 9:00AM - Noon

716-492-0961 ext 1

Queensland Properties LLC

207 Court St Little Valley, NY 14755

SWIS S/B/L ADDRESS & LEGAL DESCRIPTION & CK DIGIT

5.004-1-13 044200

Address: Bixby Hill Rd (Off)

Town of: Freedom

School: Yorkshire/pioneer

NYS Tax & Finance School District Code:

64,300

100.00

64,300

322 - Rural vac>10 Roll Sect. 1

Parcel Acreage:

97.68

Account No. 0081

Estimated State Aid:

Bank Code

CNTY 21,300,484

TOWN 92,000

PROPERTY TAXPAYER'S BILL OF RIGHTS

The Total Assessed Value of this property is:

For more information, call your assessor at 716/492-0961

The Uniform Percentage of Value used to establish assessments in your municipality was:

The assessor estimates the Full Market Value of this property as of July 1, 2015 was:

If you feel your assessment is too high, you have the right to seek a reduction in the future. For further information, please talk to your assessor or go to www.cattco.org/real_property. Please note that the period for filing complaints on the above assessment has passed.

Value Tax Purpose Full Value Estimate Value Exemption Exemption Tax Purpose Full Value Estimate

PROPERTY TAXE Taxing Purpose	<u>s</u>	Total Tax Levy	% Change From <u>Prior Year</u>	Taxable Assessed Value or Units	Rates per \$1000 or per Unit	Tax Amount
County Tax - 2017		54,596,538	2.2	64,300.00	12.854959	826.57
Town Tax - 2017		486,474	0.5	64,300.00	4.152014	266.97
Arcade Fire	TOTAL	45,669	-13.8	64,300.00	.542396	34.88
If 65 or over, and this is your primary residence, you may be						
eligible for a Sr. Citizen exemption. You must apply by 3/1.						

Property description(s): 24 06 04

Penaity/Interest	Amount	<u> 1 otai Due</u>
0.00	1,128.42	1,128.42
11.28	1,128.42	1,139.70
22.57	1,128.42	1,150.99
	0.00 11.28	0.00 1,128.42 11.28 1,128.42

TOTAL TAXES DUE

\$1,128.42

Apply For Third Party Notification By: 12/15/2017

CHECK BOX [] AND RETURN ENTIRE BILL FOR RECEIPT

Bill No. 001009 2017 TOWN & COUNTY TAXES 044200 RECEIVER'S STUB 5.004-1-13 Town of: Freedom Pay By: 01/31/2017 **Bank Code** 0.00 1.128.42 1.128.42 School: Yorkshire/pioneer 02/28/2017 11.28 1,128.42 1,139.70 Property Address: Bixby Hill Rd (Off) TOTAL TAXES DUE 03/31/2017 22.57 1,128.42 1,150.99 \$1,128.42

Queensland Properties LLC 207 Court St Little Valley, NY 14755



* For Fiscal Year 01/01/2017 to 12/31/2017

* Warrant Date 01/01/2017

Bill No. Sequence No.

001010 1031

1 of 1

Page No.

MAKE CHECKS PAYABLE TO:

Freedom Tax Collector 1188 Eagle Street POB 89 Sandusky, NY 14133

716-492-0961 ext 1

TO PAY IN PERSON

1188 Eagle St Mon 9:00AM-1PM Wed noon-3PM (Jan only) Thurs 12-3PM (Jan only) & 6-8

Fri 9:00AM-1PM Sat 9:00AM - Noon

Raiders Mc Inc PO Box 61 Delevan, NY 14042 SWIS S/B/L ADDRESS & LEGAL DESCRIPTION & CK DIGIT

13.002-1-3.2 044200

Address: 11256 Bixby Hill Rd

Town of: Freedom

School: Yorkshire/pioneer

NYS Tax & Finance School District Code:

61.800

100.00

61.800

557 - Outdr sport Roll Sect. 1 4.90

Parcel Acreage: Account No. 1050

Bank Code

Estimated State Aid:

CNTY 21,300,484

TOWN 92,000

PROPERTY TAXPAYER'S BILL OF RIGHTS

The Total Assessed Value of this property is:

The Uniform Percentage of Value used to establish assessments in your municipality was: The assessor estimates the Full Market Value of this property as of July 1, 2015 was:

If you feel your assessment is too high, you have the right to seek a reduction in the future. For further information, please talk to your assessor or go to www.cattco.org/real_property. Please note that the period for filing complaints on the above assessment has passed.

For more information, call your assessor at 716/492-0961

Value Tax Purpose Full Value Estimate Value Exemption Exemption Tax Purpose Full Value Estimate

PROPERTY TAXES			% Change From	Taxable Assessed Value or Units	Rates per \$1000	
Taxing Purpose		Total Tax Levy	Prior Year		or per Unit	Tax Amount
County Tax - 2017		54,596,538	2.2	61,800.00	12.854959	794.44
Town Tax - 2017		486,474	0.5	61,800.00	4.152014	256.59
Delevan Fire	TOTAL	10,000	0.0	61,800.00	.422232	26.09
If 65 or over, and this is your primary residence, you may be						
eligible for a Sr. Citizen exemption. You must apply by 3/1.						

Property description(s): 22 06 04

Penaity/Interest	Amount	<u> 1 otai Due</u>
0.00	1,077.12	1,077.12
10.77	1,077.12	1,087.89
21.54	1,077.12	1,098.66
	0.00 10.77	0.00 1,077.12 10.77 1,077.12

TOTAL TAXES DUE

\$1,077.12

Apply For Third Party Notification By: 12/15/2017

CHECK BOX [] AND RETURN ENTIRE BILL FOR RECEIPT

Bill No. 001010 2017 TOWN & COUNTY TAXES 044200 13.002-1-3.2 RECEIVER'S STUB Freedom Town of: 1,077.12 Bank Code Pay By: 01/31/2017 0.00 1.077.12 School: Yorkshire/pioneer 02/28/2017 10.77 1,077.12 1,087.89 Property Address: 11256 Bixby Hill Rd TOTAL TAXES DUE 03/31/2017 21.54 1.077.12 1,098.66 \$1,077.12

Raiders Mc Inc PO Box 61 Delevan, NY 14042



* For Fiscal Year 01/01/2017 to 12/31/2017

* Warrant Date 01/01/2017

Bill No. Sequence No.

001011

Page No. 1 of 1

1032

MAKE CHECKS PAYABLE TO:

Freedom Tax Collector 1188 Eagle Street POB 89 Sandusky, NY 14133

716-492-0961 ext 1

TO PAY IN PERSON

Sat 9:00AM - Noon

1188 Eagle St Mon 9:00AM-1PM Wed noon-3PM (Jan only) Thurs 12-3PM (Jan only) & 6-8 Fri 9:00AM-1PM

Rasmusson Dorothy A 1253 Eagle St Sandusky, NY 14133

SWIS S/B/L ADDRESS & LEGAL DESCRIPTION & CK DIGIT

14.005-2-41 044200 Address: 1253 Eagle St Town of: Freedom

School: Yorkshire/pioneer

NYS Tax & Finance School District Code:

86,600

100.00

86,600

210 - 1 Family Res Roll Sect. 1 **Parcel Dimensions:** 230.00 X 150.00

Account No. 0286 **Bank Code** 017

Estimated State Aid:

CNTY 21,300,484

TOWN 92,000

PROPERTY TAXPAYER'S BILL OF RIGHTS

The Total Assessed Value of this property is:

The Uniform Percentage of Value used to establish assessments in your municipality was: The assessor estimates the Full Market Value of this property as of July 1, 2015 was:

If you feel your assessment is too high, you have the right to seek a reduction in the future. For further information, please talk to your assessor or go to www.cattco.org/real_property. Please note that the period for filing complaints on the above assessment has passed.

For more information, call your assessor at 716/492-0961

Value Tax Purpose Full Value Estimate Value Exemption Exemption Tax Purpose Full Value Estimate

PROPERTY TAXE Taxing Purpose	<u>ES</u>	Total Tax Levy	% Change From <u>Prior Year</u>	Taxable Assessed Value or Units	Rates per \$1000 or per Unit	Tax Amount	
County Tax - 2017		54,596,538	2.2	86,600.00	12.854959	1,113.24	
Town Tax - 2017		486,474	0.5	86,600.00	4.152014	359.56	
Arcade Fire	TOTAL	45,669	-13.8	86,600.00	.542396	46.97	
If 65 or over, and this is your primary residence, you may be							
eligible for a Sr. Citizen exemption. You must apply by 3/1.							

Property description(s): 38 06 03

Penaity/Interest	Amount	<u> 1 otai Due</u>
0.00	1,519.77	1,519.77
15.20	1,519.77	1,534.97
30.40	1,519.77	1,550.17
	0.00 15.20	0.00 1,519.77 15.20 1,519.77

TOTAL TAXES DUE

\$1,519.77

Apply For Third Party Notification By: 12/15/2017

CHECK BOX [] AND RETURN ENTIRE BILL FOR RECEIPT

Bill No. 001011 2017 TOWN & COUNTY TAXES 044200 14.005-2-41 RECEIVER'S STUB Freedom Town of: Pay By: 01/31/2017 Bank Code 017 0.00 1.519.77 1,519,77 School: Yorkshire/pioneer 02/28/2017 15.20 1,519.77 1,534.97 Property Address: TOTAL TAXES DUE 1253 Eagle St 03/31/2017 30.40 1,519.77 1,550.17 \$1,519.77

Rasmusson Dorothy A 1253 Eagle St Sandusky, NY 14133



* For Fiscal Year 01/01/2017 to 12/31/2017

* Warrant Date 01/01/2017

Bill No. Sequence No.

001012 1033

Page No.

1 of 1

MAKE CHECKS PAYABLE TO:

Freedom Tax Collector 1188 Eagle Street POB 89 Sandusky, NY 14133

716-492-0961 ext 1

TO PAY IN PERSON

Sat 9:00AM - Noon

1188 Eagle St Mon 9:00AM-1PM Wed noon-3PM (Jan only) Thurs 12-3PM (Jan only) & 6-8 Fri 9:00AM-1PM

Rea Tammi R. 10229 Pigeon Hill Rd Delevan, NY 14042

SWIS S/B/L ADDRESS & LEGAL DESCRIPTION & CK DIGIT

22.002-1-22 044200 Address: 10229 Co Rd 73 Town of: Freedom

Yorkshire/pioneer School:

NYS Tax & Finance School District Code: 210 - 1 Family Res Roll Sect. 1

85,000

Parcel Dimensions: 246.00 X 140.00

Account No.

Bank Code

Estimated State Aid:

CNTY 21,300,484

TOWN 92,000

PROPERTY TAXPAYER'S BILL OF RIGHTS

The Total Assessed Value of this property is:

The Uniform Percentage of Value used to establish assessments in your municipality was: 100.00 The assessor estimates the Full Market Value of this property as of July 1, 2015 was: 85,000

If you feel your assessment is too high, you have the right to seek a reduction in the future. For further information, please talk to your assessor or go to www.cattco.org/real_property. Please note that the period for filing complaints on the above assessment has passed.

Exemption	Value	Tax Purpose	Full Value Estimate	<u>Exemption</u>	Value	Tax Purpose	Full Value Estimate
-----------	-------	-------------	---------------------	------------------	-------	-------------	---------------------

PROPERTY TAXES		% Change From	Taxable Assessed Value or Units	Rates per \$1000	
Taxing Purpose	Total Tax Levy	<u>Prior Year</u>		<u>or per Unit</u>	Tax Amount
County Tax - 2017	54,596,538	2.2	85,000.00	12.854959	1,092.67
Town Tax - 2017	486,474	0.5	85,000.00	4.152014	352.92
School Relevy					825.11
Delevan Fire T	OTAL 10,000	0.0	85,000.00	.422232	35.89
If 65 or over, and this is y	your primary residence, you may be				
eligible for a Sr. Citizen e	exemption. You must apply by 3/1.				
For more information, call your assessor at 716/492-0961					
Taxes from one or more prior levies remain due and owing.					
For payment information	contact the County Treasurers				

Office at 716/701-3296 or 716/938-2290.

CONTINUED FAILURE TO PAY ALL OF THE TAXES LEVIED AGAINST THE

PROPERTY WILL RESULT IN THE LOSS OF YOUR PROPERTY.

Property description(s): 18 06 04

PENALTY SCHEDULE	Penalty/Interest	Amount	Total Due	TOTAL TAYED DIE
Due By: 01/31/2017	0.00	2,306.59	2,306.59	TOTAL TAXES DUE
02/28/2017	23.07	2,306.59	2,329.66	
03/31/2017	46.13	2,306.59	2,352.72	

\$2,306.59

** Prior Taxes Due **

Apply For Third Party Notification By: 12/15/2017

CHECK BOX [] AND RETURN ENTIRE BILL FOR RECEIPT

Bill No. 001012 2017 TOWN & COUNTY TAXES 044200 22.002-1-22 RECEIVER'S STUB Town of: Freedom Pay By: 01/31/2017 **Bank Code** 0.00 2.306.59 2,306.59 School: Yorkshire/pioneer 02/28/2017 23.07 2,306.59 2,329.66 Property Address: 10229 Co Rd 73 TOTAL TAXES DUE 2,352.72 03/31/2017 2,306.59 46.13 \$2,306.59

Rea Tammi R. 10229 Pigeon Hill Rd Delevan, NY 14042



* For Fiscal Year 01/01/2017 to 12/31/2017

* Warrant Date 01/01/2017

Bill No. Sequence No.

001013

Page No.

1034 1 of 1

MAKE CHECKS PAYABLE TO:

Freedom Tax Collector 1188 Eagle Street POB 89 Sandusky, NY 14133

716-492-0961 ext 1

TO PAY IN PERSON

1188 Eagle St Mon 9:00AM-1PM Wed noon-3PM (Jan only) Thurs 12-3PM (Jan only) & 6-8 Fri 9:00AM-1PM

Sat 9:00AM - Noon

Rebman Jeffrev T Rebman Kimberly C 10030 Blue St Delevan, NY 14042

SWIS S/B/L ADDRESS & LEGAL DESCRIPTION & CK DIGIT

23.001-1-14.6 044200

Address: Sandbank Rd (Off)

Town of: Freedom

School: Yorkshire/pioneer

NYS Tax & Finance School District Code:

19,900

100.00

19,900

322 - Rural vac>10 Roll Sect. 1

17.67

Parcel Acreage:

Account No.

Bank Code

Estimated State Aid:

CNTY 21,300,484

TOWN 92,000

PROPERTY TAXPAYER'S BILL OF RIGHTS

The Total Assessed Value of this property is:

The Uniform Percentage of Value used to establish assessments in your municipality was: The assessor estimates the Full Market Value of this property as of July 1, 2015 was:

If you feel your assessment is too high, you have the right to seek a reduction in the future. For further information, please talk to your assessor or go to www.cattco.org/real_property. Please note that the period for filing complaints on the above assessment has passed.

Value Tax Purpose Full Value Estimate Value Exemption Exemption Tax Purpose Full Value Estimate

PROPERTY TAXES	<u>\$</u>		% Change From	Taxable Assessed Value or Units	Rates per \$1000		
Taxing Purpose		Total Tax Levy	<u>Prior Year</u>		<u>or per Unit</u>	Tax Amount	
County Tax - 2017		54,596,538	2.2	19,900.00	12.854959	255.81	
Town Tax - 2017		486,474	0.5	19,900.00	4.152014	82.63	
Famersville Fire	TOTAL	18,920	-6.8	19,900.00	.922197	18.35	
If 65 or over, and this is your primary residence, you may be							
eligible for a Sr. Citizen exemption. You must apply by 3/1.							
For more information, call your assessor at 716/492-0961							

Property description(s): 33 06 03

Penaity/Interest	<u>Amount</u>	<u> 1 otai Due</u>
0.00	356.79	356.79
3.57	356.79	360.36
7.14	356.79	363.93
	0.00 3.57	0.00 356.79 3.57 356.79

TOTAL TAXES DUE

\$356.79

Apply For Third Party Notification By: 12/15/2017

CHECK BOX [] AND RETURN ENTIRE BILL FOR RECEIPT

Bill No. 001013 2017 TOWN & COUNTY TAXES 044200 23.001-1-14.6 RECEIVER'S STUB Town of: Freedom Pay By: 01/31/2017 **Bank Code** 0.00 356.79 356.79 School: Yorkshire/pioneer 02/28/2017 3.57 356.79 360.36 Property Address: Sandbank Rd (Off) TOTAL TAXES DUE 03/31/2017 7.14 356.79 363.93 \$356.79

Rebman Jeffrey T Rebman Kimberly C 10030 Blue St Delevan, NY 14042



* For Fiscal Year 01/01/2017 to 12/31/2017

* Warrant Date 01/01/2017

Bill No. Sequence No.

001014 1035

Page No.

1 of 1

MAKE CHECKS PAYABLE TO:

Freedom Tax Collector 1188 Eagle Street POB 89 Sandusky, NY 14133

716-492-0961 ext 1

TO PAY IN PERSON

1188 Eagle St Mon 9:00AM-1PM Wed noon-3PM (Jan only) Thurs 12-3PM (Jan only) & 6-8 Fri 9:00AM-1PM

Sat 9:00AM - Noon

Rebman Jeffrev T Rebman Kimberly 10030 Blue St Delevan, NY 14042

SWIS S/B/L ADDRESS & LEGAL DESCRIPTION & CK DIGIT

23.001-1-15 044200 Address: 10030 Blue St Town of: Freedom

School: Yorkshire/pioneer

NYS Tax & Finance School District Code:

162,200

100.00

162,200

240 - Rural res Roll Sect. 1 Parcel Acreage: 66.28

Account No. 0446 **Bank Code** 032

Estimated State Aid:

CNTY 21,300,484 TOWN 92,000

PROPERTY TAXPAYER'S BILL OF RIGHTS

The Total Assessed Value of this property is:

The Uniform Percentage of Value used to establish assessments in your municipality was: The assessor estimates the Full Market Value of this property as of July 1, 2015 was:

If you feel your assessment is too high, you have the right to seek a reduction in the future. For further information, please talk to your assessor or go to www.cattco.org/real_property. Please note that the period for filing complaints on the above assessment has passed.

Exemption	<u>Value</u> <u>Tax Purpose</u>	Full Value Estimate	Exemption	Value	Tax Purpose	Full Value Estimate
Vetwar Cts	12,000 CO/TOWN/SCH	12,000	Ag Dist	14,540	O CO/TOWN/SCH	I 14,540

PROPERTY TAXE Taxing Purpose	<u>ES</u>	Total Tax Levy	% Change From <u>Prior Year</u>	Taxable Assessed Value or Units	Rates per \$1000 or per Unit	Tax Amount
County Tax - 2017		54,596,538	2.2	135,660.00	12.854959	1,743.90
Town Tax - 2017		486,474	0.5	135,660.00	4.152014	563.26
Famersville Fire	TOTAL	18,920	-6.8	162,200.00	.922197	149.58
If 65 or over, and this is your primary residence, you may be						
eligible for a Sr. Citi	izen exemption	You must apply by 3/1				

MAY BE SUBJECT TO PAYMENT UNDER AG DIST LAW UNTIL 2020

For more information, call your assessor at 716/492-0961

Property description(s): 33 06 03

renaity/interest	Amount	1 otal Due
0.00	2,456.74	2,456.74
24.57	2,456.74	2,481.31
49.13	2,456.74	2,505.87
	0.00 24.57	24.57 2,456.74

TOTAL TAXES DUE

\$2,456.74

Apply For Third Party Notification By: 12/15/2017

CHECK BOX [] AND RETURN ENTIRE BILL FOR RECEIPT

Bill No. 001014 2017 TOWN & COUNTY TAXES 044200 23.001-1-15 RECEIVER'S STUB Town of: Freedom Pay By: 01/31/2017 Bank Code 032 0.00 2,456,74 2,456,74 School: Yorkshire/pioneer 02/28/2017 24.57 2,456.74 2,481.31 Property Address: 10030 Blue St TOTAL TAXES DUE 03/31/2017 49.13 2,456.74 2,505.87 \$2,456.74

Rebman Jeffrey T Rebman Kimberly 10030 Blue St Delevan, NY 14042



* For Fiscal Year 01/01/2017 to 12/31/2017

* Warrant Date 01/01/2017

Bill No. Sequence No.

001015 1036

Page No.

1 of 1

MAKE CHECKS PAYABLE TO:

Freedom Tax Collector 1188 Eagle Street POB 89 Sandusky, NY 14133

716-492-0961 ext 1

Vetwar Cts

TO PAY IN PERSON

Sat 9:00AM - Noon

1188 Eagle St Mon 9:00AM-1PM Wed noon-3PM (Jan only) Thurs 12-3PM (Jan only) & 6-8 Fri 9:00AM-1PM

Redden Richard Redden Amy 2314 Elton Řd Delevan, NY 14042

SWIS S/B/L ADDRESS & LEGAL DESCRIPTION & CK DIGIT

22.002-2-14 044200 Address: 2314 Elton Rd Town of: Freedom

Yorkshire/pioneer School:

NYS Tax & Finance School District Code:

133,300

100.00

133,300

210 - 1 Family Res Roll Sect. 1 **Parcel Dimensions:** 140.00 X 195.00

Account No. 0107 **Bank Code** 032

Estimated State Aid:

CNTY 21,300,484

TOWN 92,000

PROPERTY TAXPAYER'S BILL OF RIGHTS

The Total Assessed Value of this property is:

For more information, call your assessor at 716/492-0961

The Uniform Percentage of Value used to establish assessments in your municipality was: The assessor estimates the Full Market Value of this property as of July 1, 2015 was:

12,000 CO/TOWN/SCH

If you feel your assessment is too high, you have the right to seek a reduction in the future. For further information, please talk to your assessor or go to www.cattco.org/real_property. Please note that the period for filing complaints

12,000

on the above assessment has passed. Value Tax Purpose Full Value Estimate Value Exemption Exemption Tax Purpose Full Value Estimate

PROPERTY TAXE	E <u>S</u>		% Change From	Taxable Assessed Value or Units	Rates per \$1000		
Taxing Purpose		Total Tax Levy	Prior Year	Tunus Tabbesseu Vuide 62 Cinus	or per Unit	Tax Amount	
County Tax - 2017		54,596,538	2.2	121,300.00	12.854959	1,559.31	
Town Tax - 2017		486,474	0.5	121,300.00	4.152014	503.64	
Delevan Fire	TOTAL	10,000	0.0	133,300.00	.422232	56.28	
If 65 or over, and this is your primary residence, you may be							
eligible for a Sr. Citi	eligible for a Sr. Citizen exemption. You must apply by 3/1.						

Property description(s): 17 06 04

PENALTY SCHEDU	LE <u>Penaity/Interest</u>	<u>Amount</u>	Total Due
Due By: 01/31/2017	0.00	2,119.23	2,119.23
02/28/2017	21.19	2,119.23	2,140.42
03/31/2017	42.38	2,119.23	2,161.61

TOTAL TAXES DUE

\$2,119.23

Apply For Third Party Notification By: 12/15/2017

CHECK BOX [] AND RETURN ENTIRE BILL FOR RECEIPT

Bill No. 001015 2017 TOWN & COUNTY TAXES 044200 22.002-2-14 RECEIVER'S STUB Town of: Freedom Pay By: 01/31/2017 Bank Code 032 0.00 2.119.23 2.119.23 School: Yorkshire/pioneer 02/28/2017 21.19 2,119.23 2,140.42 Property Address: 2314 Elton Rd TOTAL TAXES DUE 03/31/2017 42.38 2,119.23 2,161.61 \$2,119.23

Redden Richard Redden Amv 2314 Elton Rd Delevan, NY 14042



* For Fiscal Year 01/01/2017 to 12/31/2017

* Warrant Date 01/01/2017

Bill No. Sequence No.

1.90

Page No.

001016 1037

1 of 1

SWIS S/B/L ADDRESS & LEGAL DESCRIPTION & CK DIGIT

MAKE CHECKS PAYABLE TO:

Freedom Tax Collector 1188 Eagle Street POB 89 Sandusky, NY 14133

716-492-0961 ext 1

TO PAY IN PERSON

1188 Eagle St Mon 9:00AM-1PM Wed noon-3PM (Jan only) Thurs 12-3PM (Jan only) & 6-8

Fri 9:00AM-1PM Sat 9:00AM - Noon

Regan Brian M 11588 Bixby Hill Rd Arcade, NY 14009

5.004-1-32 044200

Address: 11588 Bixby Hill Rd

Town of: Freedom

School: Yorkshire/pioneer

NYS Tax & Finance School District Code:

96,100

100.00

96,100

210 - 1 Family Res Roll Sect. 1

Parcel Acreage:

Account No.

Bank Code

Estimated State Aid:

CNTY 21,300,484

TOWN 92,000

PROPERTY TAXPAYER'S BILL OF RIGHTS

The Total Assessed Value of this property is:

The Uniform Percentage of Value used to establish assessments in your municipality was: The assessor estimates the Full Market Value of this property as of July 1, 2015 was:

If you feel your assessment is too high, you have the right to seek a reduction in the future. For further information, please talk to your assessor or go to www.cattco.org/real_property. Please note that the period for filing complaints on the above assessment has passed.

For more information, call your assessor at 716/492-0961

Value Tax Purpose Full Value Estimate Value Exemption Exemption Tax Purpose Full Value Estimate

PROPERTY TAX Taxing Purpose	<u>ES</u>	Total Tax Levy	% Change From <u>Prior Year</u>	Taxable Assessed Value or Units	Rates per \$1000 or per Unit	Tax Amount
County Tax - 2017		54,596,538	2.2	96,100.00	12.854959	1,235.36
Town Tax - 2017		486,474	0.5	96,100.00	4.152014	399.01
Delevan Fire	TOTAL	10,000	0.0	96,100.00	.422232	40.58
If 65 or over, and this is your primary residence, you may be						
eligible for a Sr. Ci	tizen exemption	You must apply by 3/1.				

Property description(s): 23 06 04

Penalty/Interest	<u>Amount</u>	Total Due
0.00	1,674.95	1,674.95
16.75	1,674.95	1,691.70
33.50	1,674.95	1,708.45
	0.00 16.75	0.00 1,674.95 16.75 1,674.95

TOTAL TAXES DUE

\$1,674.95

001016

5.004-1-32

\$1,674.95

Apply For Third Party Notification By: 12/15/2017

Freedom

1,708.45

CHECK BOX [] AND RETURN ENTIRE BILL FOR RECEIPT

Bill No. 2017 TOWN & COUNTY TAXES 044200 RECEIVER'S STUB Pay By: 01/31/2017 **Bank Code** 0.00 1.674.95 1.674.95 Yorkshire/pioneer 02/28/2017 16.75 1,674.95 1,691.70 11588 Bixby Hill Rd TOTAL TAXES DUE

33.50

03/31/2017

Regan Brian M 11588 Bixby Hill Rd Arcade, NY 14009

Town of:

School:

Property Address:



1,674.95

* For Fiscal Year 01/01/2017 to 12/31/2017

MAKE CHECKS PAYABLE TO:

* Warrant Date 01/01/2017

Bill No. Sequence No.

Page No.

001017 1038

1 of 1

SWIS S/B/L ADDRESS & LEGAL DESCRIPTION & CK DIGIT TO PAY IN PERSON

Freedom Tax Collector 1188 Eagle Street POB 89

Sandusky, NY 14133

716-492-0961 ext 1

1188 Eagle St Mon 9:00AM-1PM Wed noon-3PM (Jan only) Thurs 12-3PM (Jan only) & 6-8 Fri 9:00AM-1PM

Sat 9:00AM - Noon

Reigle Jeffrey M Reigle Kelly . M 11565 NYS Rte. 98 Freedom, NY 14065

14.005-1-1.2 044200 Address: 11565 Rte 98 Town of: Freedom School:

Yorkshire/pioneer

NYS Tax & Finance School District Code: Roll Sect. 1

210 - 1 Family Res Parcel Acreage: 1.20

Account No.

Bank Code

CNTY 21,300,484 **Estimated State Aid:**

45,000

TOWN 92,000

PROPERTY TAXPAYER'S BILL OF RIGHTS

The Total Assessed Value of this property is:

The Uniform Percentage of Value used to establish assessments in your municipality was: 100.00 The assessor estimates the Full Market Value of this property as of July 1, 2015 was: 45,000

If you feel your assessment is too high, you have the right to seek a reduction in the future. For further information, please talk to your assessor or go to www.cattco.org/real_property. Please note that the period for filing complaints on the above assessment has passed.

Value Tax Purpose Full Value Estimate Value Exemption Exemption Tax Purpose Full Value Estimate

PROPERTY TA Taxing Purpose		Total Tax Levy	% Change From <u>Prior Year</u>	Taxable Assessed Value or Units	Rates per \$1000 or per Unit	Tax Amount
County Tax - 201	7	54,596,538	2.2	45,000.00	12.854959	578.47
Town Tax - 2017		486,474	0.5	45,000.00	4.152014	186.84
School Relevy						668.86
Arcade Fire	TOTAL	45,669	-13.8	45,000.00	.542396	24.41
Light	TOTAL	2,500	0.0	45,000.00	.249813	11.24
If 65 or over, and	this is your prima	ry residence, you may be				

eligible for a Sr. Citizen exemption. You must apply by 3/1. For more information, call your assessor at 716/492-0961 Taxes from one or more prior levies remain due and owing.

For payment information contact the County Treasurers

Office at 716/701-3296 or 716/938-2290.

CONTINUED FAILURE TO PAY ALL OF THE TAXES LEVIED AGAINST THE

PROPERTY WILL RESULT IN THE LOSS OF YOUR PROPERTY.

Property description(s): 39& 6 6 3 & 4

Penaity/Interest	Amount	Total Due
0.00	1,469.82	1,469.82
14.70	1,469.82	1,484.52
29.40	1,469.82	1,499.22
	0.00 14.70	14.70 1,469.82

TOTAL TAXES DUE

\$1,469.82

001017

\$1,469.82

** Prior Taxes Due **

Bill No.

Apply For Third Party Notification By: 12/15/2017

CHECK BOX [] AND RETURN ENTIRE BILL FOR RECEIPT

2017 TOWN & COUNTY TAXES 044200 14.005-1-1.2 RECEIVER'S STUB Town of: Freedom 1,469.82 Bank Code Pay By: 01/31/2017 0.00 1,469.82 School: Yorkshire/pioneer 02/28/2017 14.70 1,469.82 1,484.52 Property Address: 11565 Rte 98 TOTAL TAXES DUE 03/31/2017 29.40 1,469.82 1,499.22

Reigle Jeffrey M Reigle Kelly . M 11565 NYS Rte. 98 Freedom, NY 14065



* For Fiscal Year 01/01/2017 to 12/31/2017

* Warrant Date 01/01/2017

Bill No. Sequence No.

001018

Page No. 1 of 1

1039

MAKE CHECKS PAYABLE TO:

Freedom Tax Collector 1188 Eagle Street POB 89 Sandusky, NY 14133

716-492-0961 ext 1

TO PAY IN PERSON

1188 Eagle St Mon 9:00AM-1PM Wed noon-3PM (Jan only) Thurs 12-3PM (Jan only) & 6-8

Fri 9:00AM-1PM Sat 9:00AM - Noon

Reinhard David 11727 Rte 98 Freedom, NY 14065

SWIS S/B/L ADDRESS & LEGAL DESCRIPTION & CK DIGIT

6.003-1-26.1 044200 Address: 11735 Rte 98 Town of: Freedom

Yorkshire/pioneer School:

NYS Tax & Finance School District Code:

25,200

100.00

25,200

312 - Vac w/imprv Roll Sect. 1 **Parcel Dimensions:** 200.00 X 398.00

Account No.

Bank Code

Estimated State Aid:

CNTY 21,300,484

TOWN 92,000

PROPERTY TAXPAYER'S BILL OF RIGHTS

The Total Assessed Value of this property is:

The Uniform Percentage of Value used to establish assessments in your municipality was:

The assessor estimates the Full Market Value of this property as of July 1, 2015 was:

If you feel your assessment is too high, you have the right to seek a reduction in the future. For further information, please talk to your assessor or go to www.cattco.org/real_property. Please note that the period for filing complaints on the above assessment has passed.

Value Tax Purpose Full Value Estimate Value Exemption Exemption Tax Purpose Full Value Estimate

PROPERTY TAXES		% Change From	Taxable Assessed Value or Units	Rates per \$1000	
Taxing Purpose	Total Tax Levy	Prior Year		or per Unit	Tax Amount
County Tax - 2017	54,596,538	2.2	25,200.00	12.854959	323.94
Town Tax - 2017	486,474	0.5	25,200.00	4.152014	104.63
Arcade Fire TOTAL	45,669	-13.8	25,200.00	.542396	13.67
If 65 or over, and this is your primary residence, you may be					
eligible for a Sr. Citizen exemption. You must apply by 3/1.					
For more information, call your	assessor at 716/492-0961				

Property description(s): 07 06 04

Penalty/Interest	<u>Amount</u>	Total Due
0.00	442.24	442.24
4.42	442.24	446.66
8.84	442.24	451.08
	0.00 4.42	0.00 442.24 4.42 442.24

TOTAL TAXES DUE

\$442.24

Apply For Third Party Notification By: 12/15/2017

CHECK BOX [] AND RETURN ENTIRE BILL FOR RECEIPT

Bill No. 001018 2017 TOWN & COUNTY TAXES 044200 6.003-1-26.1 RECEIVER'S STUB Town of: Freedom Pay By: 01/31/2017 **Bank Code** 0.00 442.24 442.24 School: Yorkshire/pioneer 02/28/2017 4.42 442.24 446.66 Property Address: 11735 Rte 98 TOTAL TAXES DUE 03/31/2017 442.24 451.08 8.84 \$442.24

Reinhard David 11727 Rte 98 Freedom, NY 14065



* For Fiscal Year 01/01/2017 to 12/31/2017

* Warrant Date 01/01/2017

Bill No. Sequence No.

1.90

001019 1040

Page No.

1 of 1

MAKE CHECKS PAYABLE TO:

Freedom Tax Collector 1188 Eagle Street POB 89 Sandusky, NY 14133

716-492-0961 ext 1

TO PAY IN PERSON

1188 Eagle St Mon 9:00AM-1PM Wed noon-3PM (Jan only) Thurs 12-3PM (Jan only) & 6-8

Fri 9:00AM-1PM Sat 9:00AM - Noon

Reino David 9475 Older Hill Rd Frankliville, NY 14737

SWIS S/B/L ADDRESS & LEGAL DESCRIPTION & CK DIGIT

22.002-1-6.2 044200

Address: 10459 Marble Springs Rd

Town of: Freedom

School: Yorkshire/pioneer

NYS Tax & Finance School District Code:

30,000

100.00

30,000

210 - 1 Family Res Roll Sect. 1

Parcel Acreage: Account No.

Bank Code

Estimated State Aid:

CNTY 21,300,484

TOWN 92,000

PROPERTY TAXPAYER'S BILL OF RIGHTS

The Total Assessed Value of this property is:

The Uniform Percentage of Value used to establish assessments in your municipality was: The assessor estimates the Full Market Value of this property as of July 1, 2015 was:

If you feel your assessment is too high, you have the right to seek a reduction in the future. For further information, please talk to your assessor or go to www.cattco.org/real_property. Please note that the period for filing complaints on the above assessment has passed.

For more information, call your assessor at 716/492-0961

Value Tax Purpose Full Value Estimate Value Exemption Exemption Tax Purpose Full Value Estimate

PROPERTY TAXES	<u>S</u>	TO 4 1 TO	% Change From	Taxable Assessed Value or Units	Rates per \$1000	70° A 4
Taxing Purpose		Total Tax Levy	Prior Year		<u>or per Unit</u>	Tax Amount
County Tax - 2017		54,596,538	2.2	30,000.00	12.854959	385.65
Town Tax - 2017		486,474	0.5	30,000.00	4.152014	124.56
Delevan Fire	TOTAL	10,000	0.0	30,000.00	.422232	12.67
If 65 or over, and this is your primary residence, you may be						
eligible for a Sr. Citizen exemption. You must apply by 3/1.						

Property description(s): 18 06 04

PENALTY SCHEDULE	Penaity/Interest	<u>Amount</u>	Total Due
Due By: 01/31/2017	0.00	522.88	522.88
02/28/2017	5.23	522.88	528.11
03/31/2017	10.46	522.88	533.34

TOTAL TAXES DUE

\$522.88

Apply For Third Party Notification By: 12/15/2017

CHECK BOX [] AND RETURN ENTIRE BILL FOR RECEIPT

Bill No. 001019 2017 TOWN & COUNTY TAXES 044200 22.002-1-6.2 RECEIVER'S STUB Freedom Town of: Pay By: 01/31/2017 **Bank Code** 0.00 522.88 522.88 School: Yorkshire/pioneer 02/28/2017 5.23 522.88 528.11 Property Address: 10459 Marble Springs Rd TOTAL TAXES DUE 03/31/2017 10.46 522.88 533.34 \$522.88

Reino David 9475 Older Hill Rd Frankliville, NY 14737



* For Fiscal Year 01/01/2017 to 12/31/2017

* Warrant Date 01/01/2017

Bill No. Sequence No.

24.65

001020

Page No.

1041 1 of 1

MAKE CHECKS PAYABLE TO:

Freedom Tax Collector 1188 Eagle Street POB 89 Sandusky, NY 14133

716-492-0961 ext 1

TO PAY IN PERSON

1188 Eagle St Mon 9:00AM-1PM Wed noon-3PM (Jan only) Thurs 12-3PM (Jan only) & 6-8

Fri 9:00AM-1PM Sat 9:00AM - Noon

Revnolds Kenneth Reynolds Gloria J 11574 Rte 98 Freedom, NY 14065 SWIS S/B/L ADDRESS & LEGAL DESCRIPTION & CK DIGIT

044200 6.003-3-7.1

Address: 11574 Rte. 98 Rd

Town of: Freedom

School: Yorkshire/pioneer

NYS Tax & Finance School District Code:

110,600

100.00

110,600

240 - Rural res Roll Sect. 1

Parcel Acreage: Account No.

Bank Code

Estimated State Aid:

CNTY 21,300,484

TOWN 92,000

PROPERTY TAXPAYER'S BILL OF RIGHTS

The Total Assessed Value of this property is:

The Uniform Percentage of Value used to establish assessments in your municipality was: The assessor estimates the Full Market Value of this property as of July 1, 2015 was:

If you feel your assessment is too high, you have the right to seek a reduction in the future. For further information, please talk to your assessor or go to www.cattco.org/real_property. Please note that the period for filing complaints on the above assessment has passed.

Value Tax Purpose Full Value Estimate Value Exemption Exemption Tax Purpose Full Value Estimate

PROPERTY TAX	KES		% Change From	Taxable Assessed Value or Units	Rates per \$1000				
Taxing Purpose		Total Tax Levy	Prior Year		or per Unit	Tax Amount			
County Tax - 2017	,	54,596,538	2.2	110,600.00	12.854959	1,421.76			
Town Tax - 2017		486,474	0.5	110,600.00	4.152014	459.21			
Arcade Fire	TOTAL	45,669	-13.8	110,600.00	.542396	59.99			
Light	TOTAL	2,500	0.0	110,600.00	.249813	27.63			
If 65 or over, and t	If 65 or over, and this is your primary residence, you may be								
eligible for a Sr. C	itizen exemption.	You must apply by 3/1.							

Property description(s): 39 06 03

For more information, call your assessor at 716/492-0961

Ff 630.00

PENALTY SCHEDULE		Penalty/Interest	<u>Amount</u>	Total Due
Due By:	01/31/2017	0.00	1,968.59	1,968.59
	02/28/2017	19.69	1,968.59	1,988.28
	03/31/2017	39.37	1,968.59	2,007.96

TOTAL TAXES DUE

\$1,968.59

Apply For Third Party Notification By: 12/15/2017

11574 Rte. 98 Rd

CHECK BOX [] AND RETURN ENTIRE BILL FOR RECEIPT

2017 TOWN & COUNTY TAXES RECEIVER'S STUB Town of: Freedom School: Yorkshire/pioneer

Pay By: 01/31/2017 0.00 1.968.59 02/28/2017 19.69

03/31/2017

1.968.59 1,968.59 1,988.28 39.37 1,968.59 2,007.96 Bill No. 001020 044200 6.003-3-7.1

Bank Code

TOTAL TAXES DUE

\$1,968.59

Reynolds Kenneth Reynolds Gloria J 11574 Rte 98 Freedom, NY 14065

Property Address:



* For Fiscal Year 01/01/2017 to 12/31/2017

* Warrant Date 01/01/2017

Bill No. Sequence No.

001021

Page No.

1042 1 of 1

TO PAY IN PERSON

MAKE CHECKS PAYABLE TO:

Freedom Tax Collector 1188 Eagle Street POB 89 Sandusky, NY 14133

716-492-0961 ext 1

1188 Eagle St Mon 9:00AM-1PM Wed noon-3PM (Jan only) Thurs 12-3PM (Jan only) & 6-8

Fri 9:00AM-1PM Sat 9:00AM - Noon

Revnolds Travis A Reynolds Lisa M 1470 Jones Rd

Freedom, NY 14065-9411

SWIS S/B/L ADDRESS & LEGAL DESCRIPTION & CK DIGIT

6.003-3-7.2 044200 Address: 1470 Jones Rd Town of: Freedom

Yorkshire/pioneer School:

NYS Tax & Finance School District Code:

95,000

210 - 1 Family Res Roll Sect. 1 1.10

Parcel Acreage: Account No. 1295 **Bank Code** 017

Estimated State Aid:

CNTY 21,300,484

TOWN 92,000

PROPERTY TAXPAYER'S BILL OF RIGHTS

The Total Assessed Value of this property is:

The Uniform Percentage of Value used to establish assessments in your municipality was: 100.00 The assessor estimates the Full Market Value of this property as of July 1, 2015 was: 95,000

If you feel your assessment is too high, you have the right to seek a reduction in the future. For further information, please talk to your assessor or go to www.cattco.org/real_property. Please note that the period for filing complaints on the above assessment has passed.

For more information, call your assessor at 716/492-0961

Value Tax Purpose Full Value Estimate Value Exemption Exemption Tax Purpose Full Value Estimate

PROPERTY TAX Taxing Purpose	<u>ES</u>	Total Tax Levy	% Change From <u>Prior Year</u>	Taxable Assessed Value or Units	Rates per \$1000 or per Unit	Tax Amount			
County Tax - 2017		54,596,538	2.2	95,000.00	12.854959	1,221.22			
Town Tax - 2017		486,474	0.5	95,000.00	4.152014	394.44			
Arcade Fire	TOTAL	45,669	-13.8	95,000.00	.542396	51.53			
Light	TOTAL	2,500	0.0	95,000.00	.249813	23.73			
If 65 or over, and th	If 65 or over, and this is your primary residence, you may be								
eligible for a Sr. Cit	eligible for a Sr. Citizen exemption. You must apply by 3/1.								

Property description(s): 39 06 03

Ff 270.00

PENALTY SCHEDULE	Penalty/Interest	Amount	Total Due	
Due By: 01/31/2017	0.00	1,690.92	1,690.92	
02/28/2017	16.91	1,690.92	1,707.83	
03/31/2017	33.82	1,690.92	1,724.74	

TOTAL TAXES DUE

\$1,690.92

001021

6.003-3-7.2

Bill No.

044200

Bank Code 017

Apply For Third Party Notification By: 12/15/2017

1470 Jones Rd

CHECK BOX [] AND RETURN ENTIRE BILL FOR RECEIPT

2017 TOWN & COUNTY TAXES RECEIVER'S STUB Freedom Town of: School: Yorkshire/pioneer

Pay By: 01/31/2017 0.00 1,690,92 1,690,92 02/28/2017 16.91 1,690.92 1,707.83 03/31/2017

TOTAL TAXES DUE 1,690.92 33.82 1,724.74 \$1,690.92

Reynolds Travis A Reynolds Lisa M 1470 Jones Rd Freedom, NY 14065-9411

Property Address:



* For Fiscal Year 01/01/2017 to 12/31/2017

* Warrant Date 01/01/2017

Bill No. Sequence No.

001022 1043

Page No.

1 of 1

MAKE CHECKS PAYABLE TO:

Freedom Tax Collector 1188 Eagle Street POB 89 Sandusky, NY 14133

716-492-0961 ext 1

TO PAY IN PERSON

1188 Eagle St Mon 9:00AM-1PM Wed noon-3PM (Jan only) Thurs 12-3PM (Jan only) & 6-8 Fri 9:00AM-1PM

Sat 9:00AM - Noon

Rhoads Russell 11925 North Rd Freedom, NY 14065

SWIS S/B/L ADDRESS & LEGAL DESCRIPTION & CK DIGIT

6.004-1-4.12 044200 Address: 11925 North Rd Town of: Freedom

Yorkshire/pioneer School:

NYS Tax & Finance School District Code:

67,800

270 - Mfg housing Roll Sect. 1

5.60

Parcel Acreage: Account No.

Bank Code

Estimated State Aid:

CNTY 21,300,484

TOWN 92,000

PROPERTY TAXPAYER'S BILL OF RIGHTS

The Total Assessed Value of this property is:

The Uniform Percentage of Value used to establish assessments in your municipality was: 100.00 The assessor estimates the Full Market Value of this property as of July 1, 2015 was: 67,800

If you feel your assessment is too high, you have the right to seek a reduction in the future. For further information, please talk to your assessor or go to www.cattco.org/real_property. Please note that the period for filing complaints on the above assessment has passed.

Value Tax Purpose Full Value Estimate Value Exemption Exemption Tax Purpose Full Value Estimate

PROPERTY TAXE	E <u>S</u>		% Change From	Taxable Assessed Value or Units	Rates per \$1000		
Taxing Purpose		Total Tax Levy	Prior Year	Tunuse Tablessed Value of Chills	or per Unit	Tax Amount	
County Tax - 2017		54,596,538	2.2	67,800.00	12.854959	871.57	
Town Tax - 2017		486,474	0.5	67,800.00	4.152014	281.51	
Arcade Fire	TOTAL	45,669	-13.8	67,800.00	.542396	36.77	
If 65 or over, and the	If 65 or over, and this is your primary residence, you may be						
eligible for a Sr. Citizen exemption. You must apply by 3/1.							
For more informatio	n, call your asse	essor at 716/492-0961					

Property description(s): 16 06 03

Ff 170.60

PENALTY SCHEDULE	Penalty/Interest	Amount	Total Due
Due By: 01/31/2017	0.00	1,189.85	1,189.85
02/28/2017	11.90	1,189.85	1,201.75
03/31/2017	23.80	1,189.85	1,213.65

TOTAL TAXES DUE

\$1,189.85

Apply For Third Party Notification By: 12/15/2017

CHECK BOX [] AND RETURN ENTIRE BILL FOR RECEIPT

Bill No. 001022 2017 TOWN & COUNTY TAXES 044200 6.004-1-4.12 RECEIVER'S STUB Town of: Freedom Pay By: 01/31/2017 **Bank Code** 0.00 1.189.85 1.189.85 School: Yorkshire/pioneer 02/28/2017 11.90 1,189.85 1,201.75 Property Address: 11925 North Rd TOTAL TAXES DUE 1,189.85 03/31/2017 23.80 1,213.65 \$1,189.85

Rhoads Russell 11925 North Rd Freedom, NY 14065



* For Fiscal Year 01/01/2017 to 12/31/2017

Bill No. Sequence No.

001023 1044 1 of 1

Page No.

* Warrant Date 01/01/2017

MAKE CHECKS PAYABLE TO:

Freedom Tax Collector 1188 Eagle Street POB 89 Sandusky, NY 14133

716-492-0961 ext 1

TO PAY IN PERSON

1188 Eagle St Mon 9:00AM-1PM Wed noon-3PM (Jan only) Thurs 12-3PM (Jan only) & 6-8

Fri 9:00AM-1PM Sat 9:00AM - Noon

Rice Richard J Rice Janet A 6304 Genesee St Lancaster, NY 14086 SWIS S/B/L ADDRESS & LEGAL DESCRIPTION & CK DIGIT

14.002-1-2.6 044200 Address: North Rd Town of: Freedom

Yorkshire/pioneer School:

NYS Tax & Finance School District Code:

38,900

100.00

38,900

322 - Rural vac>10 Roll Sect. 1 Parcel Acreage: 35.00

Account No. 1552

Bank Code

Estimated State Aid:

CNTY 21,300,484

TOWN 92,000

PROPERTY TAXPAYER'S BILL OF RIGHTS

The Total Assessed Value of this property is:

The Uniform Percentage of Value used to establish assessments in your municipality was: The assessor estimates the Full Market Value of this property as of July 1, 2015 was:

If you feel your assessment is too high, you have the right to seek a reduction in the future. For further information, please talk to your assessor or go to www.cattco.org/real_property. Please note that the period for filing complaints

on the above assessment has passed.

For more information, call your assessor at 716/492-0961

Value Tax Purpose Full Value Estimate Value Exemption Exemption Tax Purpose Full Value Estimate

PROPERTY TAX Taxing Purpose		Total Tax Levy	% Change From <u>Prior Year</u>	Taxable Assessed Value or Units	Rates per \$1000 or per Unit	Tax Amount		
County Tax - 2017	7	54,596,538	2.2	38,900.00	12.854959	500.06		
Town Tax - 2017		486,474	0.5	38,900.00	4.152014	161.51		
Arcade Fire	TOTAL	45,669	-13.8	38,900.00	.542396	21.10		
If 65 or over, and	If 65 or over, and this is your primary residence, you may be							
eligible for a Sr. C	Citizen exemption	You must apply by 3/1.						

Property description(s): 14/15 06 03

Penalty/Interest	<u>Amount</u>	Total Due
0.00	682.67	682.67
6.83	682.67	689.50
13.65	682.67	696.32
	0.00 6.83	0.00 682.67 6.83 682.67

TOTAL TAXES DUE

\$682.67

Apply For Third Party Notification By: 12/15/2017

CHECK BOX [] AND RETURN ENTIRE BILL FOR RECEIPT

Bill No. 001023 2017 TOWN & COUNTY TAXES 044200 14.002-1-2.6 RECEIVER'S STUB Town of: Freedom Pay By: 01/31/2017 **Bank Code** 0.00 682.67 682.67 School: Yorkshire/pioneer 02/28/2017 6.83 682.67 689.50 Property Address: TOTAL TAXES DUE North Rd 03/31/2017 682.67 696.32 13.65 \$682.67

Rice Richard J Rice Janet A 6304 Genesee St Lancaster, NY 14086



* For Fiscal Year 01/01/2017 to 12/31/2017

* Warrant Date 01/01/2017

Bill No. Sequence No.

001024 1045

Page No. 1 of 1

MAKE CHECKS PAYABLE TO:

Freedom Tax Collector 1188 Eagle Street POB 89 Sandusky, NY 14133

716-492-0961 ext 1

TO PAY IN PERSON

1188 Eagle St Mon 9:00AM-1PM Wed noon-3PM (Jan only) Thurs 12-3PM (Jan only) & 6-8

Fri 9:00AM-1PM Sat 9:00AM - Noon

Richards Todd Richards Leanne

11269 Brown School House Rd

Freedom, NY 14065

SWIS S/B/L ADDRESS & LEGAL DESCRIPTION & CK DIGIT

13.002-1-20.6 044200

Address: 11269 Brown School house Rd

Town of: Freedom

School: Yorkshire/pioneer

NYS Tax & Finance School District Code:

210 - 1 Family Res Roll Sect. 1

Parcel Acreage: 3.25 Account No. 1499

125,000

100.00

Bank Code 089

Estimated State Aid:

CNTY 21,300,484

TOWN 92,000

PROPERTY TAXPAYER'S BILL OF RIGHTS

The Total Assessed Value of this property is:

The Uniform Percentage of Value used to establish assessments in your municipality was: The assessor estimates the Full Market Value of this property as of July 1, 2015 was: 125,000

If you feel your assessment is too high, you have the right to seek a reduction in the future. For further information, please talk to your assessor or go to www.cattco.org/real_property. Please note that the period for filing complaints

on the above assessment has passed.

Exemption	Value	Tax Purpose	Full Value Estimate	Exemption	Value	Tax Purpose	Full Value Estimate
------------------	-------	-------------	---------------------	------------------	-------	-------------	---------------------

PROPERTY TAXES <u>Taxing Purpose</u>	Total Tax Levy	% Change From <u>Prior Year</u>	Taxable Assessed Value or Units	Rates per \$1000 or per Unit	Tax Amount				
County Tax - 2017	54,596,538	2.2	125,000.00	12.854959	1,606.87				
Town Tax - 2017	486,474	0.5	125,000.00	4.152014	519.00				
Arcade Fire TOTAL	45,669	-13.8	125,000.00	.542396	67.80				
If 65 or over, and this is your prima	ry residence, you may be								
eligible for a Sr. Citizen exemption.	eligible for a Sr. Citizen exemption. You must apply by 3/1.								
For more information, call your asse	essor at 716/492-0961								

PENALTY SCHEDULE	Penalty/Interest	Amount	Total Due	TOTAL TAXES DUE	\$2,193.67
Due By: 01/31/2017	0.00	2,193.67	2,193.67	IUIAL IAAES DUE	\$2,193.07
02/28/2017	21.94	2,193.67	2,215.61		
03/31/2017	13 87	2 103 67	2 237 54		

Apply For Third Party Notification By: 12/15/2017

CHECK BOX [] AND RETURN ENTIRE BILL FOR RECEIPT

Bill No. 001024 2017 TOWN & COUNTY TAXES 044200 13.002-1-20.6 RECEIVER'S STUB Town of: Freedom Pay By: 01/31/2017 Bank Code 089 0.00 2.193.67 2.193.67 School: Yorkshire/pioneer 02/28/2017 21.94 2,193.67 2,215.61 Property Address: 11269 Brown School house Rd TOTAL TAXES DUE 2,193.67 2,237.54 03/31/2017 43.87 \$2,193.67

Richards Todd Richards Leanne 11269 Brown School House Rd Freedom, NY 14065



* For Fiscal Year 01/01/2017 to 12/31/2017

* Warrant Date 01/01/2017

Bill No. Sequence No.

001025 1046

Page No. 1 of 1

MAKE CHECKS PAYABLE TO:

Freedom Tax Collector 1188 Eagle Street POB 89 Sandusky, NY 14133

TO PAY IN PERSON

Sat 9:00AM - Noon

1188 Eagle St Mon 9:00AM-1PM Wed noon-3PM (Jan only) Thurs 12-3PM (Jan only) & 6-8 Fri 9:00AM-1PM

716-492-0961 ext 1

Richards Todd Richards Leanne

11269 Brown School House Rd

Freedom, NY 14065

SWIS S/B/L ADDRESS & LEGAL DESCRIPTION & CK DIGIT

13.002-1-20.7 044200

Address: Brown School House Rd

Town of: Freedom

Yorkshire/pioneer School:

NYS Tax & Finance School District Code:

36,600

100.00

36,600

312 - Vac w/imprv Roll Sect. 1

Parcel Acreage: 8.60 Account No. 1507 **Bank Code** 089

Estimated State Aid:

CNTY 21,300,484

TOWN 92,000

PROPERTY TAXPAYER'S BILL OF RIGHTS

The Total Assessed Value of this property is:

The Uniform Percentage of Value used to establish assessments in your municipality was: The assessor estimates the Full Market Value of this property as of July 1, 2015 was:

If you feel your assessment is too high, you have the right to seek a reduction in the future. For further information, please talk to your assessor or go to www.cattco.org/real_property. Please note that the period for filing complaints

on the above assessment has passed.

For more information, call your assessor at 716/492-0961

Value Tax Purpose Full Value Estimate Value Exemption Exemption Tax Purpose Full Value Estimate

PROPERTY TAX Taxing Purpose		Total Tax Levy	% Change From <u>Prior Year</u>	Taxable Assessed Value or Units	Rates per \$1000 or per Unit	Tax Amount		
County Tax - 2017	7	54,596,538	2.2	36,600.00	12.854959	470.49		
Town Tax - 2017		486,474	0.5	36,600.00	4.152014	151.96		
Arcade Fire	TOTAL	45,669	-13.8	36,600.00	.542396	19.85		
If 65 or over, and	If 65 or over, and this is your primary residence, you may be							
eligible for a Sr. C	itizen exemption	You must apply by 3/1						

PENALTY SCHEDULE	Penalty/Interest	Amount	Total Due	
Due By: 01/31/2017	0.00	642.30	642.30	
02/28/2017	6.42	642.30	648.72	
03/31/2017	12.85	642.30	655.15	

TOTAL TAXES DUE

\$642.30

Apply For Third Party Notification By: 12/15/2017

CHECK BOX [] AND RETURN ENTIRE BILL FOR RECEIPT

Bill No. 001025 2017 TOWN & COUNTY TAXES 044200 13.002-1-20.7 RECEIVER'S STUB Town of: Freedom Pay By: 01/31/2017 Bank Code 089 0.00 642.30 642.30 School: Yorkshire/pioneer 02/28/2017 6.42 642.30 648.72 Property Address: Brown School House Rd TOTAL TAXES DUE 03/31/2017 12.85 642.30 655.15 \$642.30

Richards Todd Richards Leanne 11269 Brown School House Rd Freedom, NY 14065



* For Fiscal Year 01/01/2017 to 12/31/2017

* Warrant Date 01/01/2017

Bill No. Sequence No.

001026

Page No.

1047 1 of 1

MAKE CHECKS PAYABLE TO:

Freedom Tax Collector 1188 Eagle Street POB 89 Sandusky, NY 14133

716-492-0961 ext 1

TO PAY IN PERSON

Sat 9:00AM - Noon

1188 Eagle St Mon 9:00AM-1PM Wed noon-3PM (Jan only) Thurs 12-3PM (Jan only) & 6-8 Fri 9:00AM-1PM

Richart Robert Maggione Wendy 5021 Kraus Rd Clarence, NY 14031

SWIS S/B/L ADDRESS & LEGAL DESCRIPTION & CK DIGIT

23.002-1-4 044200 Address: Osmum Rd Town of: Freedom Cuba-Rush Cent School:

NYS Tax & Finance School District Code:

322 - Rural vac>10 Roll Sect. 1

24.45

Parcel Acreage: Account No.

Bank Code

CNTY 21,300,484 **Estimated State Aid:** 31.900

100.00

31.900

TOWN 92,000

PROPERTY TAXPAYER'S BILL OF RIGHTS

The Total Assessed Value of this property is:

The Uniform Percentage of Value used to establish assessments in your municipality was:

The assessor estimates the Full Market Value of this property as of July 1, 2015 was:

If you feel your assessment is too high, you have the right to seek a reduction in the future. For further information, please talk to your assessor or go to www.cattco.org/real_property. Please note that the period for filing complaints on the above assessment has passed.

Value Tax Purpose Full Value Estimate Value Exemption Exemption Tax Purpose Full Value Estimate

PROPERTY TAXE	<u>s</u>		% Change From	Taxable Assessed Value or Units	Rates per \$1000		
Taxing Purpose		Total Tax Levy	<u>Prior Year</u>		<u>or per Unit</u>	Tax Amount	
County Tax - 2017		54,596,538	2.2	31,900.00	12.854959	410.07	
Town Tax - 2017		486,474	0.5	31,900.00	4.152014	132.45	
School Relevy						505.02	
Famersville Fire	TOTAL	18,920	-6.8	31,900.00	.922197	29.42	
If 65 or over, and this is your primary residence, you may be							
eligible for a Sr. Citiz	zen exemption.	You must apply by 3/1.					
For more information	i, call your asse	essor at 716/492-0961					

Property description(s): 02 06 03

PENALTY SCHEDULE		Penalty/Interest	Amount	Total Due
Due By:	01/31/2017	0.00	1,076.96	1,076.96
	02/28/2017	10.77	1,076.96	1,087.73
	03/31/2017	21.54	1,076.96	1,098.50

TOTAL TAXES DUE

\$1,076.96

Apply For Third Party Notification By: 12/15/2017

CHECK BOX [] AND RETURN ENTIRE BILL FOR RECEIPT

Bill No. 001026 2017 TOWN & COUNTY TAXES 044200 RECEIVER'S STUB 23.002-1-4 Freedom Town of: Pay By: 01/31/2017 **Bank Code** 0.00 1.076.96 1.076.96 School: Cuba-Rush Cent 02/28/2017 10.77 1,076.96 1,087.73 Property Address: Osmum Rd TOTAL TAXES DUE 03/31/2017 21.54 1,076.96 1,098.50 \$1,076.96

Richart Robert Maggione Wendy 5021 Kraus Rd Clarence, NY 14031



* For Fiscal Year 01/01/2017 to 12/31/2017

* Warrant Date 01/01/2017

Bill No. Sequence No.

001027

1048

Page No. 1 of 1

MAKE CHECKS PAYABLE TO:

Freedom Tax Collector 1188 Eagle Street POB 89 Sandusky, NY 14133

716-492-0961 ext 1

TO PAY IN PERSON

1188 Eagle St Mon 9:00AM-1PM Wed noon-3PM (Jan only) Thurs 12-3PM (Jan only) & 6-8 Fri 9:00AM-1PM

Sat 9:00AM - Noon

Ritter Larry A Ritter April K 11605 Ritter Ln Freedom, NY 14065

PROPERTY TAXPAYER'S BILL OF RIGHTS

For more information, call your assessor at 716/492-0961

SWIS S/B/L ADDRESS & LEGAL DESCRIPTION & CK DIGIT

6.003-2-40.10 044200 Address: 11605 Ritter Ln Town of: Freedom

Yorkshire/pioneer School:

NYS Tax & Finance School District Code:

210 - 1 Family Res Roll Sect. 1 4.45

Parcel Acreage: Account No.

Bank Code

CNTY 21,300,484 **Estimated State Aid:**

100,800

100.00

100,800

TOWN 92,000

The Total Assessed Value of this property is: The Uniform Percentage of Value used to establish assessments in your municipality was: The assessor estimates the Full Market Value of this property as of July 1, 2015 was:

If you feel your assessment is too high, you have the right to seek a reduction in the future. For further information, please talk to your assessor or go to www.cattco.org/real_property. Please note that the period for filing complaints on the above assessment has passed.

Value Tax Purpose Full Value Estimate Value Exemption Exemption Tax Purpose Full Value Estimate

PROPERTY TAXES <u>Taxing Purpose</u>	<u>Total Tax I</u>	% Change Fron <u>Prior Year</u>	m Taxable Assessed Value or Units	Rates per \$1000 or per Unit	Tax Amount					
County Tax - 2017	54,596	5,538 2.2	100,800.00	12.854959	1,295.78					
Town Tax - 2017	486	5,474 0.5	100,800.00	4.152014	418.52					
School Relevy					1,059.95					
Arcade Fire T	OTAL 45	5,669 -13.8	100,800.00	.542396	54.67					
If 65 or over, and this is your primary residence, you may be										
eligible for a Sr. Citizen of	eligible for a Sr. Citizen exemption. You must apply by 3/1.									

Property description(s): 07 06 04

PENALTY SCHEDULE	Penaity/Interest	<u>Amount</u>	<u> 1 otal Due</u>
Due By: 01/31/2017	0.00	2,828.92	2,828.92
02/28/2017	28.29	2,828.92	2,857.21
03/31/2017	56.58	2,828.92	2,885.50

TOTAL TAXES DUE

\$2,828.92

Apply For Third Party Notification By: 12/15/2017

CHECK BOX [] AND RETURN ENTIRE BILL FOR RECEIPT

Bill No. 001027 2017 TOWN & COUNTY TAXES 044200 6.003-2-40.10 RECEIVER'S STUB Town of: Freedom Pay By: 01/31/2017 Bank Code 0.00 2,828,92 2,828.92 School: Yorkshire/pioneer 02/28/2017 28.29 2,828.92 2,857.21 Property Address: 11605 Ritter Ln TOTAL TAXES DUE 03/31/2017 2,828.92 2,885.50 56.58 \$2,828.92

Ritter Larry A Ritter April K 11605 Ritter Ln Freedom, NY 14065



* For Fiscal Year 01/01/2017 to 12/31/2017

Bill No. Sequence No.

001028

Page No.

1049 1 of 1

MAKE CHECKS PAYABLE TO:

* Warrant Date 01/01/2017

Freedom Tax Collector 1188 Eagle Street POB 89 Sandusky, NY 14133

716-492-0961 ext 1

TO PAY IN PERSON

Sat 9:00AM - Noon

1188 Eagle St Mon 9:00AM-1PM Wed noon-3PM (Jan only) Thurs 12-3PM (Jan only) & 6-8 Fri 9:00AM-1PM

Ritter Marvin Jr Ritter Lorraine 11611 Ritter Ln Freedom, NY 14065 SWIS S/B/L ADDRESS & LEGAL DESCRIPTION & CK DIGIT

6.003-2-40.7 044200 Address: 11611 Ritter Ln Town of: Freedom

Yorkshire/pioneer School:

NYS Tax & Finance School District Code:

78,900

100.00

78,900

210 - 1 Family Res Roll Sect. 1

Parcel Acreage: 1.48 Account No. 1041 **Bank Code** 017

Estimated State Aid:

CNTY 21,300,484

TOWN 92,000

PROPERTY TAXPAYER'S BILL OF RIGHTS

The Total Assessed Value of this property is:

The Uniform Percentage of Value used to establish assessments in your municipality was: The assessor estimates the Full Market Value of this property as of July 1, 2015 was:

If you feel your assessment is too high, you have the right to seek a reduction in the future. For further information, please talk to your assessor or go to www.cattco.org/real_property. Please note that the period for filing complaints on the above assessment has passed.

Value Tax Purpose Full Value Estimate Value Exemption Exemption Tax Purpose Full Value Estimate

PROPERTY TAX Taxing Purpose	ES	Total Tax Levy	% Change From Prior Year	Taxable Assessed Value or Units	Rates per \$1000 or per Unit	Tax Amount		
C + T 2017		54.506.520	2.2	70,000,00	12.05.4050	1.014.26		
County Tax - 2017		54,596,538	2.2	78,900.00	12.854959	1,014.26		
Town Tax - 2017		486,474	0.5	78,900.00	4.152014	327.59		
Arcade Fire	TOTAL	45,669	-13.8	78,900.00	.542396	42.80		
If 65 or over, and th	If 65 or over, and this is your primary residence, you may be							
eligible for a Sr. Citizen exemption. You must apply by 3/1.								
For more information	For more information, call your assessor at 716/492-0961							

Property description(s): 07 06 04

PENALTY SCHEDULE	Penalty/Interest	<u>Amount</u>	Total Due	
Due By: 01/31/2017	0.00	1,384.65	1,384.65	
02/28/2017	13.85	1,384.65	1,398.50	
03/31/2017	27.69	1,384.65	1,412.34	

TOTAL TAXES DUE

\$1,384.65

Apply For Third Party Notification By: 12/15/2017

CHECK BOX [] AND RETURN ENTIRE BILL FOR RECEIPT

Bill No. 001028 2017 TOWN & COUNTY TAXES 044200 6.003-2-40.7 RECEIVER'S STUB Town of: Freedom Pay By: 01/31/2017 Bank Code 017 0.00 1.384.65 1.384.65 School: Yorkshire/pioneer 02/28/2017 13.85 1,384.65 1,398.50 Property Address: 11611 Ritter Ln TOTAL TAXES DUE 03/31/2017 27.69 1,384.65 1,412.34 \$1,384.65

Ritter Marvin Jr Ritter Lorraine 11611 Ritter Ln Freedom, NY 14065



* For Fiscal Year 01/01/2017 to 12/31/2017

* Warrant Date 01/01/2017

Bill No. Sequence No.

001029 1050

Page No.

1 of 1

MAKE CHECKS PAYABLE TO:

Freedom Tax Collector 1188 Eagle Street POB 89 Sandusky, NY 14133

716-492-0961 ext 1

TO PAY IN PERSON

1188 Eagle St Mon 9:00AM-1PM Wed noon-3PM (Jan only) Thurs 12-3PM (Jan only) & 6-8

Fri 9:00AM-1PM Sat 9:00AM - Noon

Roberts Lori Murdoch Stephen 465 74th St. Niagara Falls, NY 14304

SWIS S/B/L ADDRESS & LEGAL DESCRIPTION & CK DIGIT

14.004-1-18.6 044200

Address: 10575 E County Line/Tower Rd

Town of: Freedom Cuba-Rush Cent School:

NYS Tax & Finance School District Code:

48,200

100.00

48,200

322 - Rural vac>10 Roll Sect. 1

50.50

Parcel Acreage: Account No.

Bank Code

Estimated State Aid:

CNTY 21,300,484

TOWN 92,000

PROPERTY TAXPAYER'S BILL OF RIGHTS

The Total Assessed Value of this property is:

The Uniform Percentage of Value used to establish assessments in your municipality was: The assessor estimates the Full Market Value of this property as of July 1, 2015 was:

If you feel your assessment is too high, you have the right to seek a reduction in the future. For further information, please talk to your assessor or go to www.cattco.org/real_property. Please note that the period for filing complaints on the above assessment has passed.

For more information, call your assessor at 716/492-0961

Value Tax Purpose Full Value Estimate Value Exemption Exemption Tax Purpose Full Value Estimate

PROPERTY TAX Taxing Purpose	ŒS	Total Tax Levy	% Change From <u>Prior Year</u>	Taxable Assessed Value or Units	Rates per \$1000 or per Unit	Tax Amount
County Tax - 2017		54,596,538	2.2	48,200.00	12.854959	619.61
Town Tax - 2017		486,474	0.5	48,200.00	4.152014	200.13
Arcade Fire	TOTAL	45,669	-13.8	48,200.00	.542396	26.14
If 65 or over, and this is your primary residence, you may be						
eligible for a Sr. Ci	itizen exemption	You must apply by 3/1				

Property description(s): 03 06 03 Ff 1137.00

PENALTY SCHEDULE	Penalty/Interest	<u>Amount</u>	Total Due
Due By: 01/31/2017	0.00	845.88	845.88
02/28/2017	8.46	845.88	854.34
03/31/2017	16.92	845.88	862.80

TOTAL TAXES DUE

\$845.88

Apply For Third Party Notification By: 12/15/2017

CHECK BOX [] AND RETURN ENTIRE BILL FOR RECEIPT

Bill No. 001029 2017 TOWN & COUNTY TAXES 044200 14.004-1-18.6 RECEIVER'S STUB Freedom Town of: Pay By: 01/31/2017 **Bank Code** 0.00 845.88 845.88 School: Cuba-Rush Cent 02/28/2017 8.46 845.88 854.34 Property Address: TOTAL TAXES DUE 10575 E County Line/Tower Rd 03/31/2017 16.92 845.88 862.80 \$845.88

Roberts Lori Murdoch Stephen 465 74th St. Niagara Falls, NY 14304



* For Fiscal Year 01/01/2017 to 12/31/2017

* Warrant Date 01/01/2017

Bill No. Sequence No.

001030

Page No. 1 of 1

1051

MAKE CHECKS PAYABLE TO:

Freedom Tax Collector 1188 Eagle Street POB 89 Sandusky, NY 14133

716-492-0961 ext 1

TO PAY IN PERSON

1188 Eagle St Mon 9:00AM-1PM Wed noon-3PM (Jan only) Thurs 12-3PM (Jan only) & 6-8 Fri 9:00AM-1PM

Sat 9:00AM - Noon

Roberts Lori 465 74th St

Niagara Falls, NY 14304

SWIS S/B/L ADDRESS & LEGAL DESCRIPTION & CK DIGIT

14.004-1-18.11 044200

Address: E County Line /Tower Rd

Town of: Freedom Cuba-Rush Cent School:

NYS Tax & Finance School District Code:

15,500

100.00

15.500

314 - Rural vac<10 Roll Sect. 1

Parcel Acreage: 5.40

Account No.

Bank Code

Estimated State Aid:

CNTY 21,300,484

TOWN 92,000

PROPERTY TAXPAYER'S BILL OF RIGHTS

The Total Assessed Value of this property is:

The Uniform Percentage of Value used to establish assessments in your municipality was: The assessor estimates the Full Market Value of this property as of July 1, 2015 was:

If you feel your assessment is too high, you have the right to seek a reduction in the future. For further information, please talk to your assessor or go to www.cattco.org/real_property. Please note that the period for filing complaints on the above assessment has passed.

Exemption	<u>Value</u>	Tax Purpose	Full Value Estimate	Exemption	Value	Tax Purpose	Full Value Estimate
------------------	--------------	-------------	---------------------	------------------	-------	-------------	---------------------

PROPERTY TAX	<u>ES</u>		% Change From	Taxable Assessed Value or Units	Rates per \$1000			
Taxing Purpose		Total Tax Levy	Prior Year		or per Unit	Tax Amount		
County Tax - 2017		54,596,538	2.2	15,500.00	12.854959	199.25		
Town Tax - 2017		486,474	0.5	15,500.00	4.152014	64.36		
Arcade Fire	TOTAL	45,669	-13.8	15,500.00	.542396	8.41		
If 65 or over, and this is your primary residence, you may be								
eligible for a Sr. Citizen exemption. You must apply by 3/1.								
For more information	For more information, call your assessor at 716/492-0961							

Property description(s): 02/	03 06 03 L/p	704-557	Ff 660.00	
PENALTY SCHEDULE	Penalty/Interest	Amount	Total Due	TOTAL TAXES
Due By: 01/31/2017	0.00	272.02	272.02	TOTAL TAXES
02/28/2017	2.72	272.02	274.74	
03/31/2017	5.44	272.02	277.46	

S DUE \$272.02

Apply For Third Party Notification By: 12/15/2017

CHECK BOX [] AND RETURN ENTIRE BILL FOR RECEIPT

Bill No. 001030 2017 TOWN & COUNTY TAXES 044200 14.004-1-18.11 RECEIVER'S STUB Freedom Town of: Pay By: 01/31/2017 **Bank Code** 0.00 272.02 272.02 School: Cuba-Rush Cent 02/28/2017 2.72 272.02 274.74 Property Address: TOTAL TAXES DUE E County Line /Tower Rd 03/31/2017 5.44 272.02 277.46 \$272.02

Roberts Lori 465 74th St

Niagara Falls, NY 14304



* For Fiscal Year 01/01/2017 to 12/31/2017

* Warrant Date 01/01/2017

Bill No. Sequence No.

001031 1052

Page No. 1 of 1

MAKE CHECKS PAYABLE TO:

Freedom Tax Collector 1188 Eagle Street POB 89 Sandusky, NY 14133

716-492-0961 ext 1

TO PAY IN PERSON

1188 Eagle St Mon 9:00AM-1PM Wed noon-3PM (Jan only) Thurs 12-3PM (Jan only) & 6-8

Fri 9:00AM-1PM Sat 9:00AM - Noon

Roblee Dale E 10485 Sandbank Rd Freedom, NY 14065

SWIS S/B/L ADDRESS & LEGAL DESCRIPTION & CK DIGIT

23.001-1-5.2 044200

Address: 10485 Sandbank Rd

Town of: Freedom

School: Yorkshire/pioneer

NYS Tax & Finance School District Code:

111,500

100.00

111,500

210 - 1 Family Res Roll Sect. 1

Parcel Acreage: 4.55 Account No. 1205 **Bank Code** 017

Estimated State Aid:

CNTY 21,300,484

TOWN 92,000

PROPERTY TAXPAYER'S BILL OF RIGHTS

The Total Assessed Value of this property is:

The Uniform Percentage of Value used to establish assessments in your municipality was: The assessor estimates the Full Market Value of this property as of July 1, 2015 was:

If you feel your assessment is too high, you have the right to seek a reduction in the future. For further information, please talk to your assessor or go to www.cattco.org/real_property. Please note that the period for filing complaints on the above assessment has passed.

Value Tax Purpose Full Value Estimate Value Exemption Exemption Tax Purpose Full Value Estimate

PROPERTY TAXES Taxing Purpose	<u>Total Tax Levy</u>	% Change From <u>Prior Year</u>	Taxable Assessed Value or Units	Rates per \$1000 or per Unit	Tax Amount
County Tax - 2017	54,596,538	2.2	111,500.00	12.854959	1,433.33
Town Tax - 2017	486,474	0.5	111,500.00	4.152014	462.95
Famersville Fire TOTAL	18,920	-6.8	111,500.00	.922197	102.82
If 65 or over, and this is your p	rimary residence, you may be				
eligible for a Sr. Citizen exemp	tion. You must apply by 3/1.				
For more information, call you	assessor at 716/492-0961				

Property description(s): 34 06 03

renaity/interest	Amount	1 otai Due
0.00	1,999.10	1,999.10
19.99	1,999.10	2,019.09
39.98	1,999.10	2,039.08
	19.99	0.00 1,999.10 1,999.10

TOTAL TAXES DUE

\$1,999.10

Apply For Third Party Notification By: 12/15/2017

CHECK BOX [] AND RETURN ENTIRE BILL FOR RECEIPT

Bill No. 001031 2017 TOWN & COUNTY TAXES 044200 23.001-1-5.2 RECEIVER'S STUB Town of: Freedom Pay By: 01/31/2017 Bank Code 017 0.00 1,999.10 1,999.10 School: Yorkshire/pioneer 02/28/2017 19.99 1,999.10 2,019.09 Property Address: TOTAL TAXES DUE 10485 Sandbank Rd 03/31/2017 39.98 1,999.10 2,039.08 \$1,999.10

Roblee Dale E 10485 Sandbank Rd Freedom, NY 14065



* For Fiscal Year 01/01/2017 to 12/31/2017

* Warrant Date 01/01/2017

Bill No. Sequence No.

001032 1053 1 of 1

Page No.

MAKE CHECKS PAYABLE TO:

Freedom Tax Collector 1188 Eagle Street POB 89 Sandusky, NY 14133

716-492-0961 ext 1

TO PAY IN PERSON

1188 Eagle St Mon 9:00AM-1PM Wed noon-3PM (Jan only) Thurs 12-3PM (Jan only) & 6-8 Fri 9:00AM-1PM

Sat 9:00AM - Noon

Roblee Deannne, Margaret L Schwab Dairy Farm Property Schwab Dairy Farm Prop. LLC 10090 Pigeon Hill Road Delevan, NY 14042

SWIS S/B/L ADDRESS & LEGAL DESCRIPTION & CK DIGIT

22.002-2-5.1 044200 Address: 2140 Elton Rd Town of: Freedom

Yorkshire/pioneer School:

NYS Tax & Finance School District Code: 314 - Rural vac<10 Roll Sect. 1

Parcel Acreage: 2.75

Account No.

Bank Code

CNTY 21,300,484 **Estimated State Aid:** 11.000

TOWN 92,000

PROPERTY TAXPAYER'S BILL OF RIGHTS The Total Assessed Value of this property is:

The Uniform Percentage of Value used to establish assessments in your municipality was: 100.00 The assessor estimates the Full Market Value of this property as of July 1, 2015 was: 11.000

If you feel your assessment is too high, you have the right to seek a reduction in the future. For further information, please talk to your assessor or go to www.cattco.org/real_property. Please note that the period for filing complaints on the above assessment has passed.

Value Tax Purpose Full Value Estimate Value Exemption Exemption Tax Purpose Full Value Estimate

PROPERTY TAXE	<u>S</u>		% Change From	Taxable Assessed Value or Units	Rates per \$1000	
Taxing Purpose		Total Tax Levy	Prior Year		or per Unit	Tax Amount
County Tax - 2017		54,596,538	2.2	11,000.00	12.854959	141.40
Town Tax - 2017		486,474	0.5	11,000.00	4.152014	45.67
Delevan Fire	TOTAL	10,000	0.0	11,000.00	.422232	4.64
If 65 or over, and this	s is your prima	ry residence, you may be				
eligible for a Sr. Citi:	zen exemption	. You must apply by 3/1.				
For more information	n call your ass	essor at 716/492-0961				

Property description(s): 09 06 04

Penaity/Interest	Amount	<u> 1 otai Due</u>
0.00	191.71	191.71
1.92	191.71	193.63
3.83	191.71	195.54
	0.00 1.92	0.00 191.71 1.92 191.71

TOTAL TAXES DUE

\$191.71

Apply For Third Party Notification By: 12/15/2017

CHECK BOX [] AND RETURN ENTIRE BILL FOR RECEIPT

Bill No. 001032 2017 TOWN & COUNTY TAXES 044200 22.002-2-5.1 RECEIVER'S STUB Town of: Freedom 191.71 Bank Code Pay By: 01/31/2017 0.00 191.71 School: Yorkshire/pioneer 02/28/2017 1.92 191.71 193.63 Property Address: 2140 Elton Rd TOTAL TAXES DUE 03/31/2017 191.71 195.54 3.83 \$191.71

Roblee Deannne, Margaret L Schwab Dairy Farm Property Schwab Dairy Farm Prop. LLC 10090 Pigeon Hill Road Delevan, NY 14042



* For Fiscal Year 01/01/2017 to 12/31/2017

* Warrant Date 01/01/2017

Bill No. Sequence No.

001033

1054 1 of 1

Page No.

5.05

MAKE CHECKS PAYABLE TO:

Freedom Tax Collector 1188 Eagle Street POB 89 Sandusky, NY 14133

716-492-0961 ext 1

TO PAY IN PERSON

1188 Eagle St Mon 9:00AM-1PM Wed noon-3PM (Jan only) Thurs 12-3PM (Jan only) & 6-8

Fri 9:00AM-1PM Sat 9:00AM - Noon

Roblee Donald C Roblee Dale 10455 Sandbank Rd Freedom, NY 14065 SWIS S/B/L ADDRESS & LEGAL DESCRIPTION & CK DIGIT

23.001-1-5.1 044200

Address: 10455 Sandbank Rd

Town of: Freedom

School: Yorkshire/pioneer

NYS Tax & Finance School District Code:

14,900

100.00

14,900

314 - Rural vac<10 Roll Sect. 1

Account No.

Estimated State Aid:

Parcel Acreage:

Bank Code

CNTY 21,300,484

TOWN 92,000

PROPERTY TAXPAYER'S BILL OF RIGHTS

The Total Assessed Value of this property is:

The Uniform Percentage of Value used to establish assessments in your municipality was: The assessor estimates the Full Market Value of this property as of July 1, 2015 was:

If you feel your assessment is too high, you have the right to seek a reduction in the future. For further information, please talk to your assessor or go to www.cattco.org/real_property. Please note that the period for filing complaints on the above assessment has passed.

Value Tax Purpose Full Value Estimate Value Exemption Exemption Tax Purpose Full Value Estimate

PROPERTY TAXE	<u>S</u>		% Change From	Taxable Assessed Value or Units	Rates per \$1000	
Taxing Purpose		Total Tax Levy	Prior Year	Tunuse Tablessed Value of Chills	or per Unit	Tax Amount
County Tax - 2017		54,596,538	2.2	14,900.00	12.854959	191.54
Town Tax - 2017		486,474	0.5	14,900.00	4.152014	61.87
Famersville Fire	TOTAL	18,920	-6.8	14,900.00	.922197	13.74
If 65 or over, and this is your primary residence, you may be						
eligible for a Sr. Citizen exemption. You must apply by 3/1.						
For more information	n, call your ass	essor at 716/492-0961				

Property description(s): 34 06 03

Penaity/Interest	<u>Amount</u>	<u> 1 otai Due</u>
0.00	267.15	267.15
2.67	267.15	269.82
5.34	267.15	272.49
	0.00 2.67	2.67 267.15

TOTAL TAXES DUE

\$267.15

Apply For Third Party Notification By: 12/15/2017

CHECK BOX [] AND RETURN ENTIRE BILL FOR RECEIPT

Bill No. 001033 2017 TOWN & COUNTY TAXES 044200 23.001-1-5.1 RECEIVER'S STUB Town of: Freedom Pay By: 01/31/2017 **Bank Code** 0.00 267.15 267.15 School: Yorkshire/pioneer 02/28/2017 2.67 267.15 269.82 Property Address: 10455 Sandbank Rd TOTAL TAXES DUE 03/31/2017 267.15 272.49 5.34 \$267.15

Roblee Donald C Roblee Dale 10455 Sandbank Rd Freedom, NY 14065



* For Fiscal Year 01/01/2017 to 12/31/2017

* Warrant Date 01/01/2017

Bill No. Sequence No.

001034 1055

Page No.

1 of 1

MAKE CHECKS PAYABLE TO:

Freedom Tax Collector 1188 Eagle Street POB 89 Sandusky, NY 14133

716-492-0961 ext 1

TO PAY IN PERSON

1188 Eagle St Mon 9:00AM-1PM Wed noon-3PM (Jan only) Thurs 12-3PM (Jan only) & 6-8 Fri 9:00AM-1PM Sat 9:00AM - Noon

Roblee Jory M Roblee Kevin P 10019 Galen Hill Rd Freedom, NY 14065

SWIS S/B/L ADDRESS & LEGAL DESCRIPTION & CK DIGIT

14.003-1-11.2 044200 Address: Sandbank Rd Town of: Freedom

Yorkshire/pioneer School: NYS Tax & Finance School District Code:

> 105 - Vac farmland Roll Sect. 1

> > 36,800

100.00

36,800

Parcel Acreage: 25.00 Account No. 1586

Estimated State Aid:

Bank Code

CNTY 21,300,484 TOWN 92,000

PROPERTY TAXPAYER'S BILL OF RIGHTS

The Total Assessed Value of this property is:

The Uniform Percentage of Value used to establish assessments in your municipality was:

The assessor estimates the Full Market Value of this property as of July 1, 2015 was:

If you feel your assessment is too high, you have the right to seek a reduction in the future. For further information, please talk to your assessor or go to www.cattco.org/real_property. Please note that the period for filing complaints on the above assessment has passed.

Value Tax Purpose Full Value Estimate Value Exemption Exemption Tax Purpose Full Value Estimate

PROPERTY TAXES	<u>S</u>		% Change From	Taxable Assessed Value or Units	Rates per \$1000	
Taxing Purpose		Total Tax Levy	Prior Year		or per Unit	Tax Amount
County Tax - 2017		54,596,538	2.2	36,800.00	12.854959	473.06
Town Tax - 2017		486,474	0.5	36,800.00	4.152014	152.79
Famersville Fire	TOTAL	18,920	-6.8	36,800.00	.922197	33.94
If 65 or over, and this is your primary residence, you may be						
eligible for a Sr. Citizen exemption. You must apply by 3/1.						
For more information	, call your ass	sessor at 716/492-0961				

Property description(s): 27/35 06 03

PENALTY SCHEDULE	renaity/interest	Amount	1 otal Due
Due By: 01/31/2017	0.00	659.79	659.79
02/28/2017	6.60	659.79	666.39
03/31/2017	13.20	659.79	672.99

TOTAL TAXES DUE

\$659.79

Apply For Third Party Notification By: 12/15/2017

CHECK BOX [] AND RETURN ENTIRE BILL FOR RECEIPT

Bill No. 001034 2017 TOWN & COUNTY TAXES 044200 14.003-1-11.2 RECEIVER'S STUB Town of: Freedom Pay By: 01/31/2017 **Bank Code** 0.00 659.79 659.79 School: Yorkshire/pioneer 02/28/2017 6.60 659.79 666.39 Property Address: Sandbank Rd TOTAL TAXES DUE 03/31/2017 659.79 672.99 13.20 \$659.79

Roblee Jory M Roblee Kevin P 10019 Galen Hill Rd Freedom, NY 14065



* For Fiscal Year 01/01/2017 to 12/31/2017

* Warrant Date 01/01/2017

Bill No. Sequence No.

001035

Page No. 1 of 1

1056

MAKE CHECKS PAYABLE TO:

Freedom Tax Collector 1188 Eagle Street POB 89 Sandusky, NY 14133

716-492-0961 ext 1

TO PAY IN PERSON

1188 Eagle St Mon 9:00AM-1PM Wed noon-3PM (Jan only) Thurs 12-3PM (Jan only) & 6-8 Fri 9:00AM-1PM

Sat 9:00AM - Noon

Roblee Kenneth J Roblee Gloria 10075 Galen Hill Rd Freedom, NY 14065

SWIS S/B/L ADDRESS & LEGAL DESCRIPTION & CK DIGIT

23.001-1-13 044200

Address: 10075 Galen Hill Rd

Town of: Freedom Cuba-Rush Cent School:

NYS Tax & Finance School District Code:

113 - Cattle farm Roll Sect. 1

Parcel Acreage: 93.76

Account No. 0231

Bank Code

CNTY 21,300,484 **Estimated State Aid:**

146,600

100.00

146,600

TOWN 92,000

PROPERTY TAXPAYER'S BILL OF RIGHTS

The Total Assessed Value of this property is:

The Uniform Percentage of Value used to establish assessments in your municipality was:

The assessor estimates the Full Market Value of this property as of July 1, 2015 was:

If you feel your assessment is too high, you have the right to seek a reduction in the future. For further information, please talk to your assessor or go to www.cattco.org/real_property. Please note that the period for filing complaints

on the above assessment has passed.

For more information, call your assessor at 716/492-0961

Value Tax Purpose Full Value Estimate Value Exemption Exemption Tax Purpose Full Value Estimate

PROPERTY TAXES <u>Taxing Purpose</u>	Total Tax Levy	% Change From <u>Prior Year</u>	Taxable Assessed Value or Units	Rates per \$1000 or per Unit	Tax Amount
County Tax - 2017	54,596,538	2.2	146,600.00	12.854959	1,884.54
Town Tax - 2017	486,474	0.5	146,600.00	4.152014	608.69
School Relevy					1,858.50
Famersville Fire TO	OTAL 18,920	-6.8	146,600.00	.922197	135.19
If 65 or over, and this is y	our primary residence, you may be				
eligible for a Sr. Citizen e	xemption. You must apply by 3/1.				

Property description(s): 25 06 03

PENALTY SCHEDULE	Penaity/Interest	<u>Amount</u>	Total Due
Due By: 01/31/2017	0.00	4,486.92	4,486.92
02/28/2017	44.87	4,486.92	4,531.79
03/31/2017	89.74	4,486.92	4,576.66

TOTAL TAXES DUE

\$4,486.92

Apply For Third Party Notification By: 12/15/2017

10075 Galen Hill Rd

CHECK BOX [] AND RETURN ENTIRE BILL FOR RECEIPT

2017 TOWN & COUNTY TAXES RECEIVER'S STUB Freedom Town of: Pay By: 01/31/2017 4,486,92 School: Cuba-Rush Cent

0.00 02/28/2017 44.87

03/31/2017

4,486.92 89.74 4,486.92 4,486,92 4,531.79

4,576.66

001035 23.001-1-13

044200 **Bank Code**

Bill No.

TOTAL TAXES DUE

\$4,486.92

Roblee Kenneth J Roblee Gloria 10075 Galen Hill Rd Freedom, NY 14065

Property Address:



* For Fiscal Year 01/01/2017 to 12/31/2017

* Warrant Date 01/01/2017

Bill No. Sequence No.

001036

1057

Page No. 1 of 1

MAKE CHECKS PAYABLE TO:

Freedom Tax Collector 1188 Eagle Street POB 89 Sandusky, NY 14133

716-492-0961 ext 1

TO PAY IN PERSON

1188 Eagle St Mon 9:00AM-1PM Wed noon-3PM (Jan only) Thurs 12-3PM (Jan only) & 6-8 Fri 9:00AM-1PM

Sat 9:00AM - Noon

Roblee Kevin P Roblee Frances M 10019 Galen Hill Rd Freedom, NY 14065

SWIS S/B/L ADDRESS & LEGAL DESCRIPTION & CK DIGIT

23.001-1-10 044200 Address: Galen Hill Rd Town of: Freedom Cuba-Rush Cent School:

NYS Tax & Finance School District Code:

9,500

9,500

100.00

314 - Rural vac<10 Roll Sect. 1 Parcel Acreage: 1.87

Account No.

Bank Code

Estimated State Aid:

CNTY 21,300,484

TOWN 92,000

PROPERTY TAXPAYER'S BILL OF RIGHTS

The Total Assessed Value of this property is:

The Uniform Percentage of Value used to establish assessments in your municipality was: The assessor estimates the Full Market Value of this property as of July 1, 2015 was:

If you feel your assessment is too high, you have the right to seek a reduction in the future. For further information, please talk to your assessor or go to www.cattco.org/real_property. Please note that the period for filing complaints

on the above assessment has passed.

Value Tax Purpose Full Value Estimate Value Exemption Exemption Tax Purpose Full Value Estimate

PROPERTY TAXES	<u>S</u>		% Change From	Taxable Assessed Value or Units	Rates per \$1000	
Taxing Purpose		Total Tax Levy	Prior Year		or per Unit	Tax Amount
County Tax - 2017		54,596,538	2.2	9,500.00	12.854959	122.12
Town Tax - 2017		486,474	0.5	9,500.00	4.152014	39.44
Famersville Fire	TOTAL	18,920	-6.8	9,500.00	.922197	8.76
If 65 or over, and this is your primary residence, you may be						
eligible for a Sr. Citizen exemption. You must apply by 3/1.						
For more information	, call your ass	sessor at 716/492-0961				

Property description(s): 25 06 03

Penaity/Interest	<u>Amount</u>	<u> 1 otai Due</u>
0.00	170.32	170.32
1.70	170.32	172.02
3.41	170.32	173.73
	0.00 1.70	0.00 170.32 1.70 170.32

TOTAL TAXES DUE

\$170.32

Apply For Third Party Notification By: 12/15/2017

CHECK BOX [] AND RETURN ENTIRE BILL FOR RECEIPT

Bill No. 001036 2017 TOWN & COUNTY TAXES 044200 23.001-1-10 RECEIVER'S STUB Freedom Town of: 170.32 Bank Code Pay By: 01/31/2017 0.00 170.32 School: Cuba-Rush Cent 02/28/2017 1.70 170.32 172.02 Property Address: Galen Hill Rd TOTAL TAXES DUE 03/31/2017 3.41 170.32 173.73 \$170.32

Roblee Kevin P Roblee Frances M 10019 Galen Hill Rd Freedom, NY 14065



* For Fiscal Year 01/01/2017 to 12/31/2017

* Warrant Date 01/01/2017

Bill No. Sequence No.

1.02

001037

Page No.

1058 1 of 1

MAKE CHECKS PAYABLE TO:

Freedom Tax Collector 1188 Eagle Street POB 89 Sandusky, NY 14133

716-492-0961 ext 1

TO PAY IN PERSON

Sat 9:00AM - Noon

1188 Eagle St Mon 9:00AM-1PM Wed noon-3PM (Jan only) Thurs 12-3PM (Jan only) & 6-8 Fri 9:00AM-1PM

Roblee Kevin P Roblee Frances M 10019 Galen Hill Rd Freedom, NY 14065

SWIS S/B/L ADDRESS & LEGAL DESCRIPTION & CK DIGIT

23.001-1-12 044200

Address: 10019 Galen Hill Rd

Town of: Freedom Cuba-Rush Cent School:

NYS Tax & Finance School District Code:

129,900

100.00

129,900

210 - 1 Family Res Roll Sect. 1

Parcel Acreage: Account No.

Estimated State Aid:

Bank Code

CNTY 21,300,484

TOWN 92,000

PROPERTY TAXPAYER'S BILL OF RIGHTS

The Total Assessed Value of this property is:

For more information, call your assessor at 716/492-0961

The Uniform Percentage of Value used to establish assessments in your municipality was:

The assessor estimates the Full Market Value of this property as of July 1, 2015 was:

If you feel your assessment is too high, you have the right to seek a reduction in the future. For further information, please talk to your assessor or go to www.cattco.org/real_property. Please note that the period for filing complaints on the above assessment has passed.

Value Tax Purpose Full Value Estimate Value Exemption Exemption Tax Purpose Full Value Estimate

PROPERTY TAXES <u>Taxing Purpose</u>	<u>S</u>	Total Tax Levy	% Change From <u>Prior Year</u>	Taxable Assessed Value or Units	Rates per \$1000 or per Unit	Tax Amount
County Tax - 2017		54,596,538	2.2	129,900.00	12.854959	1,669.86
Town Tax - 2017		486,474	0.5	129,900.00	4.152014	539.35
Famersville Fire	TOTAL	18,920	-6.8	129,900.00	.922197	119.79
If 65 or over, and this is your primary residence, you may be eligible for a Sr. Citizen exemption. You must apply by 3/1.						

Property description(s): 25 06 04

PENALTY SCI	IEDULE <u>Per</u>	<u>iaity/interest</u>	<u>Amount</u>	Total Due
Due By: 01/31/2	2017	0.00	2,329.00	2,329.00
02/28/	2017	23.29	2,329.00	2,352.29
03/31/	2017	46.58	2,329.00	2,375.58

TOTAL TAXES DUE

\$2,329.00

Apply For Third Party Notification By: 12/15/2017

CHECK BOX [] AND RETURN ENTIRE BILL FOR RECEIPT

Freedom Town of:

School: Cuba-Rush Cent Property Address: 10019 Galen Hill Rd

Roblee Kevin P Roblee Frances M 10019 Galen Hill Rd Freedom, NY 14065

2017 TOWN & COUNTY TAXES RECEIVER'S STUB Pay By: 01/31/2017 0.00 2,329.00

02/28/2017 23.29 2,329.00 03/31/2017 46.58

2,329.00 2,352.29 2,329.00 2,375.58

Bill No. 001037 044200 23.001-1-12

Bank Code

TOTAL TAXES DUE

\$2,329.00



* For Fiscal Year 01/01/2017 to 12/31/2017

* Warrant Date 01/01/2017

Bill No. Sequence No.

001038

Page No. 1 of 1

1059

MAKE CHECKS PAYABLE TO:

Freedom Tax Collector 1188 Eagle Street POB 89 Sandusky, NY 14133

716-492-0961 ext 1

TO PAY IN PERSON

Sat 9:00AM - Noon

1188 Eagle St Mon 9:00AM-1PM Wed noon-3PM (Jan only) Thurs 12-3PM (Jan only) & 6-8 Fri 9:00AM-1PM

Rogers Jeff D Stacey Rogers 45 Haskell Ave Arcade, NY 14009

SWIS S/B/L ADDRESS & LEGAL DESCRIPTION & CK DIGIT

6.003-5-3 044200 Address: 899 Bray Rd Town of: Freedom

School: Yorkshire/pioneer

NYS Tax & Finance School District Code:

102,500

100.00

102,500

210 - 1 Family Res Roll Sect. 1 2.75

Parcel Acreage: Account No. 0705 **Bank Code** 017

Estimated State Aid:

CNTY 21,300,484

TOWN 92,000

PROPERTY TAXPAYER'S BILL OF RIGHTS

The Total Assessed Value of this property is:

For more information, call your assessor at 716/492-0961

The Uniform Percentage of Value used to establish assessments in your municipality was: The assessor estimates the Full Market Value of this property as of July 1, 2015 was:

If you feel your assessment is too high, you have the right to seek a reduction in the future. For further information, please talk to your assessor or go to www.cattco.org/real_property. Please note that the period for filing complaints

on the above assessment has passed. Value Tax Purpose Full Value Estimate Value Exemption Exemption Tax Purpose Full Value Estimate

PROPERTY TAXES Taxing Purpose	<u>S</u>	Total Tax Levy	% Change From <u>Prior Year</u>	Taxable Assessed Value or Units	Rates per \$1000 or per Unit	Tax Amount
County Tax - 2017		54,596,538	2.2	102,500.00	12.854959	1,317.63
Town Tax - 2017		486,474	0.5	102,500.00	4.152014	425.58
Arcade Fire	TOTAL	45,669	-13.8	102,500.00	.542396	55.60
If 65 or over, and this is your primary residence, you may be						
eligible for a Sr. Citiz	zen exemption.	You must apply by 3/1.				

Property description(s): 31 06 03

PENALTY SCHEDULE	renaity/interest	Amount	<u> 1 otal Due</u>
Due By: 01/31/2017	0.00	1,798.81	1,798.81
02/28/2017	17.99	1,798.81	1,816.80
03/31/2017	35.98	1,798.81	1,834.79

TOTAL TAXES DUE

\$1,798.81

Apply For Third Party Notification By: 12/15/2017

CHECK BOX [] AND RETURN ENTIRE BILL FOR RECEIPT

Bill No. 001038 2017 TOWN & COUNTY TAXES 044200 RECEIVER'S STUB 6.003-5-3 Freedom Town of: Pay By: 01/31/2017 Bank Code 017 0.00 1.798.81 1.798.81 School: Yorkshire/pioneer 02/28/2017 17.99 1,798.81 1,816.80 Property Address: 899 Bray Rd TOTAL TAXES DUE 03/31/2017 35.98 1,798.81 1,834.79 \$1,798.81

Rogers Jeff D Stacey Rogers 45 Haskell Ave Arcade, NY 14009



* For Fiscal Year 01/01/2017 to 12/31/2017

* Warrant Date 01/01/2017

Bill No. Sequence No.

001039

1060

Page No. 1 of 1

MAKE CHECKS PAYABLE TO:

Freedom Tax Collector 1188 Eagle Street POB 89 Sandusky, NY 14133

716-492-0961 ext 1

TO PAY IN PERSON

Sat 9:00AM - Noon

1188 Eagle St Mon 9:00AM-1PM Wed noon-3PM (Jan only) Thurs 12-3PM (Jan only) & 6-8 Fri 9:00AM-1PM

Rogers John J Sr Rogers Linda L 3961 Monroe Ave Hamburg, NY 14075

SWIS S/B/L ADDRESS & LEGAL DESCRIPTION & CK DIGIT

6.003-3-13 044200 Address: Sparks Rd Town of: Freedom

School: Yorkshire/pioneer

NYS Tax & Finance School District Code:

270 - Mfg housing Roll Sect. 1 13.90

39,500

100.00

39,500

Parcel Acreage: Account No.

Bank Code

Estimated State Aid:

CNTY 21,300,484

TOWN 92,000

PROPERTY TAXPAYER'S BILL OF RIGHTS

For more information, call your assessor at 716/492-0961

The Total Assessed Value of this property is: The Uniform Percentage of Value used to establish assessments in your municipality was:

The assessor estimates the Full Market Value of this property as of July 1, 2015 was:

If you feel your assessment is too high, you have the right to seek a reduction in the future. For further information, please talk to your assessor or go to www.cattco.org/real_property. Please note that the period for filing complaints on the above assessment has passed.

Value Tax Purpose Full Value Estimate Value Exemption Exemption Tax Purpose Full Value Estimate

PROPERTY TAX Taxing Purpose	KES	Total Tax Levy	% Change From <u>Prior Year</u>	Taxable Assessed Value or Units	Rates per \$1000 or per Unit	Tax Amount
County Tax - 2017	,	54,596,538	2.2	39,500.00	12.854959	507.77
Town Tax - 2017		486,474	0.5	39,500.00	4.152014	164.00
Arcade Fire	TOTAL	45,669	-13.8	39,500.00	.542396	21.42
If 65 or over, and this is your primary residence, you may be						
eligible for a Sr. C	itizen exemption	You must apply by 3/1.				

Property description(s): 39 06 03

Penalty/Interest	<u>Amount</u>	Total Due
0.00	693.19	693.19
6.93	693.19	700.12
13.86	693.19	707.05
	0.00 6.93	0.00 693.19 6.93 693.19

TOTAL TAXES DUE

\$693.19

Apply For Third Party Notification By: 12/15/2017

CHECK BOX [] AND RETURN ENTIRE BILL FOR RECEIPT

Bill No. 001039 2017 TOWN & COUNTY TAXES 044200 RECEIVER'S STUB 6.003-3-13 Town of: Freedom Pay By: 01/31/2017 **Bank Code** 0.00 693.19 693.19 School: Yorkshire/pioneer 02/28/2017 6.93 693.19 700.12 Property Address: TOTAL TAXES DUE Sparks Rd 03/31/2017 13.86 693.19 707.05 \$693.19

Rogers John J Sr Rogers Linda L 3961 Monroe Ave Hamburg, NY 14075



* For Fiscal Year 01/01/2017 to 12/31/2017

* Warrant Date 01/01/2017

Bill No. Sequence No.

Page No.

001040

1061 1 of 1

MAKE CHECKS PAYABLE TO:

Freedom Tax Collector 1188 Eagle Street POB 89 Sandusky, NY 14133

716-492-0961 ext 1

TO PAY IN PERSON

Sat 9:00AM - Noon

1188 Eagle St Mon 9:00AM-1PM Wed noon-3PM (Jan only) Thurs 12-3PM (Jan only) & 6-8 Fri 9:00AM-1PM

Roll Harvey L. Roll Dona Rae PO Box 73 Sandusky, NY 14133 SWIS S/B/L ADDRESS & LEGAL DESCRIPTION & CK DIGIT

044200 14.005-2-40 Address: 1271 Eagle St Town of: Freedom

School: Yorkshire/pioneer

NYS Tax & Finance School District Code:

51.900

100.00

210 - 1 Family Res Roll Sect. 1 **Parcel Dimensions:** 110.00 X 180.00

Account No.

Bank Code

Estimated State Aid:

CNTY 21,300,484

TOWN 92,000

PROPERTY TAXPAYER'S BILL OF RIGHTS

The Total Assessed Value of this property is:

For more information, call your assessor at 716/492-0961

The Uniform Percentage of Value used to establish assessments in your municipality was: The assessor estimates the Full Market Value of this property as of July 1, 2015 was:

51.900 If you feel your assessment is too high, you have the right to seek a reduction in the future. For further information, please talk to your assessor or go to www.cattco.org/real_property. Please note that the period for filing complaints on the above assessment has passed.

Value Tax Purpose Full Value Estimate Value Exemption Exemption Tax Purpose Full Value Estimate

PROPERTY TAX	<u>ES</u>		% Change From	Taxable Assessed Value or Units	Rates per \$1000	
Taxing Purpose		Total Tax Levy	<u>Prior Year</u>		<u>or per Unit</u>	Tax Amount
County Tax - 2017		54,596,538	2.2	51,900.00	12.854959	667.17
Town Tax - 2017		486,474	0.5	51,900.00	4.152014	215.49
Arcade Fire	TOTAL	45,669	-13.8	51,900.00	.542396	28.15
Light	TOTAL	2,500	0.0	51,900.00	.249813	12.97
If 65 or over, and the	nis is your prima	ry residence, you may be				
eligible for a Sr. Citizen exemption. You must apply by 3/1.						

Property description(s): 38 06 03

Penaity/Interest	<u>Amount</u>	<u> 1 otai Due</u>
0.00	923.78	923.78
9.24	923.78	933.02
18.48	923.78	942.26
	0.00 9.24	0.00 923.78 9.24 923.78

TOTAL TAXES DUE

\$923.78

Apply For Third Party Notification By: 12/15/2017

CHECK BOX [] AND RETURN ENTIRE BILL FOR RECEIPT

Bill No. 2017 TOWN & COUNTY TAXES 001040 044200 RECEIVER'S STUB 14.005-2-40 Freedom Town of: Pay By: 01/31/2017 **Bank Code** 0.00 923.78 923.78 School: Yorkshire/pioneer 02/28/2017 9.24 923.78 933.02 Property Address: TOTAL TAXES DUE 1271 Eagle St 03/31/2017 18.48 923.78 942.26 \$923.78

Roll Harvey L. Roll Dona Rae PO Box 73 Sandusky, NY 14133



* For Fiscal Year 01/01/2017 to 12/31/2017

* Warrant Date 01/01/2017

Bill No. Sequence No.

Page No.

001041 1062

1 of 1

MAKE CHECKS PAYABLE TO:

Freedom Tax Collector 1188 Eagle Street POB 89 Sandusky, NY 14133

716-492-0961 ext 1

TO PAY IN PERSON

Sat 9:00AM - Noon

1188 Eagle St Mon 9:00AM-1PM Wed noon-3PM (Jan only) Thurs 12-3PM (Jan only) & 6-8 Fri 9:00AM-1PM

Roll Lawrence R Roll Linda L 1680 Green Rd Freedom, NY 14065

SWIS S/B/L ADDRESS & LEGAL DESCRIPTION & CK DIGIT

6.003-2-43 044200 Address: 1680 Green Rd Town of: Freedom

Yorkshire/pioneer School:

NYS Tax & Finance School District Code:

123,000

210 - 1 Family Res Roll Sect. 1 1.73

Parcel Acreage: Account No.

Bank Code

Estimated State Aid:

CNTY 21,300,484

TOWN 92,000

PROPERTY TAXPAYER'S BILL OF RIGHTS

The Total Assessed Value of this property is:

For more information, call your assessor at 716/492-0961

The Uniform Percentage of Value used to establish assessments in your municipality was: 100.00 The assessor estimates the Full Market Value of this property as of July 1, 2015 was: 123,000

If you feel your assessment is too high, you have the right to seek a reduction in the future. For further information, please talk to your assessor or go to www.cattco.org/real_property. Please note that the period for filing complaints on the above assessment has passed.

Value Tax Purpose Full Value Estimate Value Exemption Exemption Tax Purpose Full Value Estimate

PROPERTY TAXES Taxing Purpose		Total Tax Levy	% Change From <u>Prior Year</u>	Taxable Assessed Value or Units	Rates per \$1000 or per Unit	Tax Amount
County Tax - 2017		54,596,538	2.2	123,000.00	12.854959	1,581.16
Town Tax - 2017		486,474	0.5	123,000.00	4.152014	510.70
Arcade Fire	TOTAL	45,669	-13.8	123,000.00	.542396	66.71
If 65 or over, and this is your primary residence, you may be						
eligible for a Sr. Citizen exemption. You must apply by 3/1.						

Property description(s): 07 06 03

Penaity/Interest	<u>Amount</u>	<u> 1 otai Due</u>
0.00	2,158.57	2,158.57
21.59	2,158.57	2,180.16
43.17	2,158.57	2,201.74
	0.00 21.59	0.00 2,158.57 21.59 2,158.57

TOTAL TAXES DUE

\$2,158.57

Apply For Third Party Notification By: 12/15/2017

CHECK BOX [] AND RETURN ENTIRE BILL FOR RECEIPT

Bill No. 2017 TOWN & COUNTY TAXES 001041 044200 RECEIVER'S STUB 6.003-2-43 Town of: Freedom Pay By: 01/31/2017 **Bank Code** 0.00 2.158.57 2.158.57 School: Yorkshire/pioneer 02/28/2017 21.59 2,158.57 2,180.16 Property Address: 1680 Green Rd TOTAL TAXES DUE 03/31/2017 2,158.57 2,201.74 43.17 \$2,158.57

Roll Lawrence R Roll Linda L 1680 Green Rd Freedom, NY 14065



* For Fiscal Year 01/01/2017 to 12/31/2017

* Warrant Date 01/01/2017

Bill No. Sequence No. Page No.

001042 1063

1 of 1

MAKE CHECKS PAYABLE TO:

Freedom Tax Collector 1188 Eagle Street POB 89 Sandusky, NY 14133

716-492-0961 ext 1

TO PAY IN PERSON

1188 Eagle St Mon 9:00AM-1PM Wed noon-3PM (Jan only) Thurs 12-3PM (Jan only) & 6-8

Fri 9:00AM-1PM Sat 9:00AM - Noon

Ronan Alice R

11664 Brown School House Freedom, NY 14065

SWIS S/B/L ADDRESS & LEGAL DESCRIPTION & CK DIGIT

5.004-1-24.2 044200

Address: 11664 Brown School House Rd

Town of: Freedom

School: Yorkshire/pioneer

NYS Tax & Finance School District Code:

201,400

100.00

201,400

210 - 1 Family Res Roll Sect. 1

Parcel Acreage: 7.60

Account No.

Estimated State Aid:

Bank Code

CNTY 21,300,484

TOWN 92,000

PROPERTY TAXPAYER'S BILL OF RIGHTS

The Total Assessed Value of this property is:

The Uniform Percentage of Value used to establish assessments in your municipality was: The assessor estimates the Full Market Value of this property as of July 1, 2015 was:

If you feel your assessment is too high, you have the right to seek a reduction in the future. For further information, please talk to your assessor or go to www.cattco.org/real_property. Please note that the period for filing complaints on the above assessment has passed.

Value Tax Purpose Full Value Estimate Value Exemption Exemption Tax Purpose Full Value Estimate

PROPERTY TAXE	E <u>S</u>		% Change From	Taxable Assessed Value or Units	Rates per \$1000	
Taxing Purpose		Total Tax Levy	Prior Year	Tunus Tissessed (und of cinis	or per Unit	Tax Amount
County Tax - 2017		54,596,538	2.2	201,400.00	12.854959	2,588.99
Town Tax - 2017		486,474	0.5	201,400.00	4.152014	836.22
Arcade Fire	TOTAL	45,669	-13.8	201,400.00	.542396	109.24
If 65 or over, and this is your primary residence, you may be						
eligible for a Sr. Citizen exemption. You must apply by 3/1.						
For more information	n, call your ass	essor at 716/492-0961				

Property description(s): 15 06 04

Penalty/Interest	Amount	<u> 1 otal Due</u>
0.00	3,534.45	3,534.45
35.34	3,534.45	3,569.79
70.69	3,534.45	3,605.14
	0.00 35.34	35.34 3,534.45

TOTAL TAXES DUE

\$3,534.45

Apply For Third Party Notification By: 12/15/2017

CHECK BOX [] AND RETURN ENTIRE BILL FOR RECEIPT

Bill No. 001042 2017 TOWN & COUNTY TAXES 044200 5.004-1-24.2 RECEIVER'S STUB Town of: Freedom Pay By: 01/31/2017 **Bank Code** 0.00 3,534,45 3,534,45 School: Yorkshire/pioneer 02/28/2017 35.34 3,534.45 3,569.79 Property Address: 11664 Brown School House Rd TOTAL TAXES DUE 70.69 03/31/2017 3,534.45 3,605.14 \$3,534.45

Ronan Alice R 11664 Brown School House Freedom, NY 14065



* For Fiscal Year 01/01/2017 to 12/31/2017

* Warrant Date 01/01/2017

Bill No. Sequence No.

001043 1064

Page No. 1 of 1

MAKE CHECKS PAYABLE TO:

Freedom Tax Collector 1188 Eagle Street POB 89 Sandusky, NY 14133

716-492-0961 ext 1

TO PAY IN PERSON

1188 Eagle St Mon 9:00AM-1PM Wed noon-3PM (Jan only) Thurs 12-3PM (Jan only) & 6-8 Fri 9:00AM-1PM

Sat 9:00AM - Noon

Root William H Root Karen J 1107 Bray Rd Arcade, NY 14009

SWIS S/B/L ADDRESS & LEGAL DESCRIPTION & CK DIGIT

6.003-5-1.1 044200 Address: 1107 Bray Rd Town of: Freedom

School: Yorkshire/pioneer

NYS Tax & Finance School District Code: Roll Sect. 1

240 - Rural res Parcel Acreage: 96.36

221,700

100.00

Account No. 0509

Bank Code

Estimated State Aid:

CNTY 21,300,484

TOWN 92,000

PROPERTY TAXPAYER'S BILL OF RIGHTS

The Total Assessed Value of this property is:

For more information, call your assessor at 716/492-0961

The Uniform Percentage of Value used to establish assessments in your municipality was: The assessor estimates the Full Market Value of this property as of July 1, 2015 was:

221,700 If you feel your assessment is too high, you have the right to seek a reduction in the future. For further information, please talk to your assessor or go to www.cattco.org/real_property. Please note that the period for filing complaints on the above assessment has passed.

Value Tax Purpose Full Value Estimate Value Exemption Exemption Tax Purpose Full Value Estimate

PROPERTY TAX Taxing Purpose	KES	Total Tax Levy	% Change From <u>Prior Year</u>	Taxable Assessed Value or Units	Rates per \$1000 or per Unit	Tax Amount
County Tax - 2017		54,596,538	2.2	221,700.00	12.854959	2,849.94
Town Tax - 2017		486,474	0.5	221,700.00	4.152014	920.50
Arcade Fire	TOTAL	45,669	-13.8	221,700.00	.542396	120.25
If 65 or over, and t	his is your prima	ary residence, you may be				
eligible for a Sr. C	itizen exemption	. You must apply by 3/1.				

Property description(s): 32 06 03

Freedom

Yorkshire/pioneer

1107 Bray Rd

PENALTY SCHEDULE	Penalty/Interest	<u>Amount</u>	Total Due	
Due By: 01/31/2017	0.00	3,890.69	3,890.69	
02/28/2017	38.91	3,890.69	3,929.60	
03/31/2017	77.81	3.890.69	3.968.50	

TOTAL TAXES DUE

\$3,890.69

CHECK BOX [] AND RETURN ENTIRE BILL FOR RECEIPT

2017 TOWN & COUNTY TAXES RECEIVER'S STUB

Pay By: 01/31/2017 0.00

3.890.69 02/28/2017 38.91 3,890.69 03/31/2017 77.81 3,890.69 3,890.69 3,929.60 3,968.50 Bill No. 001043 044200 6.003-5-1.1

Bank Code

TOTAL TAXES DUE

\$3,890.69

Root William H Root Karen J 1107 Bray Rd Arcade, NY 14009

Property Address:

Town of:

School:



Apply For Third Party Notification By: 12/15/2017

* For Fiscal Year 01/01/2017 to 12/31/2017

* Warrant Date 01/01/2017

Bill No. Sequence No.

Page No.

001044 1065

1 of 1

MAKE CHECKS PAYABLE TO:

Freedom Tax Collector 1188 Eagle Street POB 89 Sandusky, NY 14133

716-492-0961 ext 1

TO PAY IN PERSON

Sat 9:00AM - Noon

1188 Eagle St Mon 9:00AM-1PM Wed noon-3PM (Jan only) Thurs 12-3PM (Jan only) & 6-8 Fri 9:00AM-1PM

Rosier James 11882 North Rd Freedom, NY 14065

SWIS S/B/L ADDRESS & LEGAL DESCRIPTION & CK DIGIT

6.003-5-2.3 044200 Address: Bray Rd Town of: Freedom

School: Yorkshire/pioneer

NYS Tax & Finance School District Code:

21,400

100.00

21,400

322 - Rural vac>10 Roll Sect. 1

10.05

Parcel Acreage: Account No.

Estimated State Aid:

Bank Code

CNTY 21,300,484

TOWN 92,000

PROPERTY TAXPAYER'S BILL OF RIGHTS

The Total Assessed Value of this property is:

For more information, call your assessor at 716/492-0961

The Uniform Percentage of Value used to establish assessments in your municipality was: The assessor estimates the Full Market Value of this property as of July 1, 2015 was:

If you feel your assessment is too high, you have the right to seek a reduction in the future. For further information, please talk to your assessor or go to www.cattco.org/real_property. Please note that the period for filing complaints on the above assessment has passed.

Value Tax Purpose Full Value Estimate Value Exemption Exemption Tax Purpose Full Value Estimate

PROPERTY TAXES Taxing Purpose		Total Tax Levy	% Change From <u>Prior Year</u>	Taxable Assessed Value or Units	Rates per \$1000 or per Unit	Tax Amount
County Tax - 2017		54,596,538	2.2	21,400.00	12.854959	275.10
Town Tax - 2017		486,474	0.5	21,400.00	4.152014	88.85
Arcade Fire	TOTAL	45,669	-13.8	21,400.00	.542396	11.61
If 65 or over, and this is your primary residence, you may be						
eligible for a Sr. Citizen exemption. You must apply by 3/1.						

Property description(s): 31 06 03

Penaity/Interest	<u>Amount</u>	<u> 1 otai Due</u>
0.00	375.56	375.56
3.76	375.56	379.32
7.51	375.56	383.07
	0.00 3.76	0.00 375.56 3.76 375.56

TOTAL TAXES DUE

\$375.56

Apply For Third Party Notification By: 12/15/2017

CHECK BOX [] AND RETURN ENTIRE BILL FOR RECEIPT

Bill No. 2017 TOWN & COUNTY TAXES 001044 044200 RECEIVER'S STUB 6.003-5-2.3 Freedom Town of: Pay By: 01/31/2017 **Bank Code** 0.00 375.56 375.56 School: Yorkshire/pioneer 02/28/2017 3.76 375.56 379.32 Property Address: TOTAL TAXES DUE Bray Rd 03/31/2017 7.51 375.56 383.07 \$375.56

Rosier James 11882 North Rd Freedom, NY 14065



* For Fiscal Year 01/01/2017 to 12/31/2017

* Warrant Date 01/01/2017

Bill No. Sequence No.

9.50

001045 1066

Page No.

1 of 1

MAKE CHECKS PAYABLE TO:

Freedom Tax Collector 1188 Eagle Street POB 89 Sandusky, NY 14133

716-492-0961 ext 1

TO PAY IN PERSON

Sat 9:00AM - Noon

1188 Eagle St Mon 9:00AM-1PM Wed noon-3PM (Jan only) Thurs 12-3PM (Jan only) & 6-8 Fri 9:00AM-1PM

Rosier James Erhart Brandi 11882 North Rd Freedom, NY 14065

SWIS S/B/L ADDRESS & LEGAL DESCRIPTION & CK DIGIT

6.004-1-5.1 044200 Address: 11882 North Rd Town of: Freedom

Yorkshire/pioneer School:

NYS Tax & Finance School District Code:

123,000

100.00

123,000

210 - 1 Family Res Roll Sect. 1

Parcel Acreage: Account No.

Bank Code

Estimated State Aid:

CNTY 21,300,484

TOWN 92,000

PROPERTY TAXPAYER'S BILL OF RIGHTS

The Total Assessed Value of this property is:

The Uniform Percentage of Value used to establish assessments in your municipality was: The assessor estimates the Full Market Value of this property as of July 1, 2015 was:

If you feel your assessment is too high, you have the right to seek a reduction in the future. For further information, please talk to your assessor or go to www.cattco.org/real_property. Please note that the period for filing complaints on the above assessment has passed.

Exemption	Value	Tax Purpose	Full Value Estimate	Exemption	Value	Tax Purpose	Full Value Estimate
------------------	-------	-------------	---------------------	------------------	-------	-------------	---------------------

PROPERTY TAXES		% Change From	Taxable Assessed Value or Units	Rates per \$1000			
Taxing Purpose	Total Tax Levy	Prior Year		or per Unit	Tax Amount		
County Tax - 2017	54,596,538	2.2	123,000.00	12.854959	1,581.16		
Town Tax - 2017	486,474	0.5	123,000.00	4.152014	510.70		
Arcade Fire TOTAL	45,669	-13.8	123,000.00	.542396	66.71		
If 65 or over, and this is your prir	If 65 or over, and this is your primary residence, you may be						
eligible for a Sr. Citizen exemption	on. You must apply by 3/1.						
For more information, call your a	ssessor at 716/492-0961						

Property description(s): 08/16 06 03

PENALTY SCHEDULE	Penaity/Interest	<u>Amount</u>	Total Due
Due By: 01/31/2017	0.00	2,158.57	2,158.57
02/28/2017	21.59	2,158.57	2,180.16
03/31/2017	43.17	2,158.57	2,201.74

TOTAL TAXES DUE

\$2,158.57

Apply For Third Party Notification By: 12/15/2017

CHECK BOX [] AND RETURN ENTIRE BILL FOR RECEIPT

Bill No. 2017 TOWN & COUNTY TAXES 001045 044200 RECEIVER'S STUB 6.004-1-5.1 Town of: Freedom Pay By: 01/31/2017 **Bank Code** 0.00 2.158.57 2.158.57 School: Yorkshire/pioneer 02/28/2017 21.59 2,158.57 2,180.16 Property Address: 11882 North Rd TOTAL TAXES DUE 03/31/2017 2,158.57 2,201.74 43.17 \$2,158.57

Rosier James Erhart Brandi 11882 North Rd Freedom, NY 14065



* For Fiscal Year 01/01/2017 to 12/31/2017

* Warrant Date 01/01/2017

Bill No. Sequence No.

001046 1067

Page No. 1 of 1

MAKE CHECKS PAYABLE TO:

Freedom Tax Collector 1188 Eagle Street POB 89 Sandusky, NY 14133

Wed noon-3PM (Jan only) Thurs 12-3PM (Jan only) & 6-8 Fri 9:00AM-1PM 716-492-0961 ext 1 Sat 9:00AM - Noon

> Rosier Matthew C Rosier Melissa J 1829 Clear Meadow Dr Freedom, NY 14065

SWIS S/B/L ADDRESS & LEGAL DESCRIPTION & CK DIGIT

5.004-1-15.32 044200

Address: 1829 Clear Meadow Dr

Town of: Freedom

School: Yorkshire/pioneer

NYS Tax & Finance School District Code:

210 - 1 Family Res Roll Sect. 1

Parcel Acreage: 5.10 1545 Account No. **Bank Code** 045

Estimated State Aid:

CNTY 21,300,484

TOWN 92,000

PROPERTY TAXPAYER'S BILL OF RIGHTS

The Total Assessed Value of this property is: 168,600 The Uniform Percentage of Value used to establish assessments in your municipality was: 100.00 The assessor estimates the Full Market Value of this property as of July 1, 2015 was: 168,600

TO PAY IN PERSON

1188 Eagle St Mon 9:00AM-1PM

If you feel your assessment is too high, you have the right to seek a reduction in the future. For further information, please talk to your assessor or go to www.cattco.org/real_property. Please note that the period for filing complaints

on the above assessment has passed.

Value Tax Purpose Full Value Estimate Value Exemption Exemption Tax Purpose Full Value Estimate

PROPERTY TAXES			% Change From	Taxable Assessed Value or Units	Rates per \$1000		
Taxing Purpose	Total 7	<u>Γax Levy</u>	Prior Year		or per Unit	Tax Amount	
County Tax - 2017	5-	4,596,538	2.2	168,600.00	12.854959	2,167.35	
Town Tax - 2017		486,474	0.5	168,600.00	4.152014	700.03	
Arcade Fire	TOTAL	45,669	-13.8	168,600.00	.542396	91.45	
If 65 or over, and this is your primary residence, you may be							
eligible for a Sr. Citizen	eligible for a Sr. Citizen exemption. You must apply by 3/1.						
For more information, c	all your assessor at 716	5/492-0961					

PENALTY SCHEDULE	Penalty/Interest	Amount	Total Due	TOTAL TAVECDIE
Due By: 01/31/2017	0.00	2,958.83	2,958.83	TOTAL TAXES DUE
02/28/2017	29.59	2,958.83	2,988.42	
03/31/2017	59.18	2,958.83	3,018.01	

\$2,958.83

Apply For Third Party Notification By: 12/15/2017

CHECK BOX [] AND RETURN ENTIRE BILL FOR RECEIPT

Bill No. 001046 2017 TOWN & COUNTY TAXES 044200 5.004-1-15.32 RECEIVER'S STUB Town of: Freedom Pay By: 01/31/2017 Bank Code 045 0.00 2,958.83 2,958.83 School: Yorkshire/pioneer 02/28/2017 29.59 2,958.83 2,988.42 Property Address: TOTAL TAXES DUE 1829 Clear Meadow Dr 03/31/2017 59.18 2,958.83 3,018.01 \$2,958.83

Rosier Matthew C Rosier Melissa I 1829 Clear Meadow Dr Freedom, NY 14065



* For Fiscal Year 01/01/2017 to 12/31/2017

* Warrant Date 01/01/2017

Bill No. Sequence No.

001047

Page No.

1068

1 of 1

MAKE CHECKS PAYABLE TO:

Freedom Tax Collector 1188 Eagle Street POB 89 Sandusky, NY 14133

Wed noon-3PM (Jan only) Thurs 12-3PM (Jan only) & 6-8 Fri 9:00AM-1PM

716-492-0961 ext 1

Rosier Timothy G Rosier Beth M 10251 Maple Grove Rd Delevan, NY 14042

SWIS S/B/L ADDRESS & LEGAL DESCRIPTION & CK DIGIT

22.002-3-4.35 044200

Address: 10251 Maple Grove Rd

Town of: Freedom

School: Yorkshire/pioneer

NYS Tax & Finance School District Code:

240 - Rural res Roll Sect. 1

Parcel Acreage: 15.35

Account No. 1532 **Bank Code** 017

Estimated State Aid:

CNTY 21,300,484

TOWN 92,000

PROPERTY TAXPAYER'S BILL OF RIGHTS The Total Assessed Value of this property is:

193,700 The Uniform Percentage of Value used to establish assessments in your municipality was: 100.00 The assessor estimates the Full Market Value of this property as of July 1, 2015 was: 193,700

TO PAY IN PERSON

Sat 9:00AM - Noon

1188 Eagle St Mon 9:00AM-1PM

If you feel your assessment is too high, you have the right to seek a reduction in the future. For further information, please talk to your assessor or go to www.cattco.org/real_property. Please note that the period for filing complaints

on the above assessment has passed.

For more information, call your assessor at 716/492-0961

Value Tax Purpose Full Value Estimate Value Exemption Exemption Tax Purpose Full Value Estimate

PROPERTY TAXES Taxing Purpose	<u>S</u>	Total Tax Levy	% Change From <u>Prior Year</u>	Taxable Assessed Value or Units	Rates per \$1000 or per Unit	Tax Amount
County Tax - 2017		54,596,538	2.2	193,700.00	12.854959	2,490.01
Town Tax - 2017		486,474	0.5	193,700.00	4.152014	804.25
Delevan Fire	TOTAL	10,000	0.0	193,700.00	.422232	81.79
If 65 or over, and this is your primary residence, you may be eligible for a Sr. Citizen exemption. You must apply by 3/1.						

Property description(s): 2/10 06 04

PENALTY SCHEDULE	Penalty/Interest	Amount	Total Due
Due By: 01/31/2017	0.00	3,376.05	3,376.05
02/28/2017	33.76	3,376.05	3,409.81
03/31/2017	67.52	3,376.05	3,443.57

TOTAL TAXES DUE

\$3,376.05

Apply For Third Party Notification By: 12/15/2017

CHECK BOX [] AND RETURN ENTIRE BILL FOR RECEIPT

Bill No. 001047 2017 TOWN & COUNTY TAXES 044200 22.002-3-4.35 RECEIVER'S STUB Town of: Freedom Pay By: 01/31/2017 Bank Code 017 0.00 3.376.05 3,376.05 School: Yorkshire/pioneer 02/28/2017 33.76 3,376.05 3,409.81 Property Address: 10251 Maple Grove Rd TOTAL TAXES DUE 03/31/2017 67.52 3,443.57 3.376.05 \$3,376.05

Rosier Timothy G Rosier Beth M 10251 Maple Grove Rd Delevan, ÑY 14042



* For Fiscal Year 01/01/2017 to 12/31/2017

* Warrant Date 01/01/2017

Bill No. Sequence No.

001048

Page No.

1069 1 of 1

MAKE CHECKS PAYABLE TO:

Freedom Tax Collector 1188 Eagle Street POB 89 Sandusky, NY 14133

716-492-0961 ext 1

TO PAY IN PERSON

1188 Eagle St Mon 9:00AM-1PM Wed noon-3PM (Jan only) Thurs 12-3PM (Jan only) & 6-8

Fri 9:00AM-1PM Sat 9:00AM - Noon

ROSIER TIMOTHY G. ROSIER BETH M. 10251 Maple Grove Rd Delevan, NY 14042

SWIS S/B/L ADDRESS & LEGAL DESCRIPTION & CK DIGIT

044200 22.002-3-4.1 Address: Maple Grove Rd

Town of: Freedom

School: Yorkshire/pioneer

NYS Tax & Finance School District Code: 322 - Rural vac>10 Roll Sect. 1

Parcel Acreage: 18.95

23,600

100.00

Account No.

Estimated State Aid:

Bank Code

CNTY 21,300,484

TOWN 92,000

PROPERTY TAXPAYER'S BILL OF RIGHTS

The Total Assessed Value of this property is:

The Uniform Percentage of Value used to establish assessments in your municipality was:

The assessor estimates the Full Market Value of this property as of July 1, 2015 was: 23,600 If you feel your assessment is too high, you have the right to seek a reduction in the future. For further information, please talk to your assessor or go to www.cattco.org/real_property. Please note that the period for filing complaints

on the above assessment has passed.

For more information, call your assessor at 716/492-0961

Value Tax Purpose Full Value Estimate Value Exemption Exemption Tax Purpose Full Value Estimate

PROPERTY TAXES		% Change From Taxable Assessed Value or Units	Rates per \$1000			
Taxing Purpose		Total Tax Levy	Prior Year		or per Unit	Tax Amount
County Tax - 2017		54,596,538	2.2	23,600.00	12.854959	303.38
Town Tax - 2017		486,474	0.5	23,600.00	4.152014	97.99
Famersville Fire	TOTAL	18,920	-6.8	23,600.00	.922197	21.76
If 65 or over, and this is your primary residence, you may be						
eligible for a Sr. Citiz	en exemption	You must apply by 3/1.				

Property description(s): 2/10 06 04

PENALTY SCHEDULE	Penaity/Interest	Amount	Total Due
Due By: 01/31/2017	0.00	423.13	423.13
02/28/2017	4.23	423.13	427.36
03/31/2017	8.46	423.13	431.59

TOTAL TAXES DUE

\$423.13

Apply For Third Party Notification By: 12/15/2017

CHECK BOX [] AND RETURN ENTIRE BILL FOR RECEIPT

Bill No. 001048 2017 TOWN & COUNTY TAXES 044200 22.002-3-4.1 RECEIVER'S STUB Town of: Freedom 423.13 Bank Code Pay By: 01/31/2017 0.00 423.13 School: Yorkshire/pioneer 02/28/2017 4.23 423.13 427.36 Property Address: TOTAL TAXES DUE Maple Grove Rd 03/31/2017 423.13 431.59 8.46 \$423.13

ROSIER TIMOTHY G. ROSIER BETH M. 10251 Maple Grove Rd Delevan, ÑY 14042



* For Fiscal Year 01/01/2017 to 12/31/2017

* Warrant Date 01/01/2017

Bill No. Sequence No.

001049 1070

Page No.

1 of 1

MAKE CHECKS PAYABLE TO:

Freedom Tax Collector 1188 Eagle Street POB 89 Sandusky, NY 14133

716-492-0961 ext 1

TO PAY IN PERSON

Sat 9:00AM - Noon

1188 Eagle St Mon 9:00AM-1PM Wed noon-3PM (Jan only) Thurs 12-3PM (Jan only) & 6-8 Fri 9:00AM-1PM

Ross William Ross Jane 276 Mill Rd

West Seneca, NY 14224

SWIS S/B/L ADDRESS & LEGAL DESCRIPTION & CK DIGIT

14.003-1-17.3 044200 Address: 1296 Cross Rd Town of: Freedom

Yorkshire/pioneer School:

NYS Tax & Finance School District Code:

107,600

100.00

107,600

210 - 1 Family Res Roll Sect. 1 Parcel Acreage: 6.75

Account No.

Bank Code

Estimated State Aid:

CNTY 21,300,484

TOWN 92,000

PROPERTY TAXPAYER'S BILL OF RIGHTS

The Total Assessed Value of this property is:

The Uniform Percentage of Value used to establish assessments in your municipality was: The assessor estimates the Full Market Value of this property as of July 1, 2015 was:

If you feel your assessment is too high, you have the right to seek a reduction in the future. For further information, please talk to your assessor or go to www.cattco.org/real_property. Please note that the period for filing complaints on the above assessment has passed.

For more information, call your assessor at 716/492-0961

Value Tax Purpose Full Value Estimate Value Exemption Exemption Tax Purpose Full Value Estimate

PROPERTY TAXES			% Change From	Taxable Assessed Value or Units	Rates per \$1000		
Taxing Purpose		Total Tax Levy	Prior Year		or per Unit	Tax Amount	
County Tax - 2017		54,596,538	2.2	107,600.00	12.854959	1,383.19	
Town Tax - 2017		486,474	0.5	107,600.00	4.152014	446.76	
Famersville Fire	TOTAL	18,920	-6.8	107,600.00	.922197	99.23	
If 65 or over, and this is your primary residence, you may be							
eligible for a Sr. Citize	n exemption.	You must apply by 3/1.					

PENALT	Y SCHEDULE	Penalty/Interest	Amount	Total Due
Due By:	01/31/2017	0.00	1,929.18	1,929.18
	02/28/2017	19.29	1,929.18	1,948.47
	03/31/2017	38.58	1,929.18	1,967.76

TOTAL TAXES DUE

\$1,929.18

Apply For Third Party Notification By: 12/15/2017

CHECK BOX [] AND RETURN ENTIRE BILL FOR RECEIPT

Bill No. 2017 TOWN & COUNTY TAXES 001049 044200 14.003-1-17.3 RECEIVER'S STUB Freedom Town of: Pay By: 01/31/2017 **Bank Code** 0.00 1,929,18 1,929.18 School: Yorkshire/pioneer 02/28/2017 19.29 1,929.18 1,948.47 Property Address: 1296 Cross Rd TOTAL TAXES DUE 1,967.76 03/31/2017 38.58 1,929.18 \$1,929.18

Ross William Ross Jane 276 Mill Rd West Seneca, NY 14224



* For Fiscal Year 01/01/2017 to 12/31/2017

* Warrant Date 01/01/2017

Bill No. Sequence No.

001050 1071

Page No. 1 of 1

MAKE CHECKS PAYABLE TO:

Freedom Tax Collector 1188 Eagle Street POB 89 Sandusky, NY 14133

716-492-0961 ext 1

TO PAY IN PERSON

1188 Eagle St Mon 9:00AM-1PM Wed noon-3PM (Jan only) Thurs 12-3PM (Jan only) & 6-8 Fri 9:00AM-1PM Sat 9:00AM - Noon

Roth David E Roth Susan R

2741 Old New York Rd Deland, FL 32720

SWIS S/B/L ADDRESS & LEGAL DESCRIPTION & CK DIGIT

23.001-1-19.9 044200 Address: Sandbank Rd Town of: Freedom

Yorkshire/pioneer School:

NYS Tax & Finance School District Code:

314 - Rural vac<10 Roll Sect. 1 Parcel Acreage: 9.45

20,600

100.00

20,600

Account No.

Bank Code

CNTY 21,300,484 **Estimated State Aid:**

TOWN 92,000

PROPERTY TAXPAYER'S BILL OF RIGHTS

The Total Assessed Value of this property is:

The Uniform Percentage of Value used to establish assessments in your municipality was: The assessor estimates the Full Market Value of this property as of July 1, 2015 was:

If you feel your assessment is too high, you have the right to seek a reduction in the future. For further information, please talk to your assessor or go to www.cattco.org/real_property. Please note that the period for filing complaints on the above assessment has passed.

Value Tax Purpose Full Value Estimate Value Exemption Exemption Tax Purpose Full Value Estimate

PROPERTY TAXE Taxing Purpose	<u>S</u>	Total Tax Levy	% Change From <u>Prior Year</u>	Taxable Assessed Value or Units	Rates per \$1000 or per Unit	Tax Amount
County Tax - 2017		54,596,538	2.2	20,600.00	12.854959	264.81
Town Tax - 2017		486,474	0.5	20,600.00	4.152014	85.53
School Relevy						306.17
Famersville Fire	TOTAL	18,920	-6.8	20,600.00	.922197	19.00
If 65 or over, and this	s is your prima	ry residence, you may be				

eligible for a Sr. Citizen exemption. You must apply by 3/1. For more information, call your assessor at 716/492-0961 Taxes from one or more prior levies remain due and owing. For payment information contact the County Treasurers

Office at 716/701-3296 or 716/938-2290.

CONTINUED FAILURE TO PAY ALL OF THE TAXES LEVIED AGAINST THE

PROPERTY WILL RESULT IN THE LOSS OF YOUR PROPERTY.

PENALTY SCHEDULE	Penalty/Interest	Amount	Total Due
Due By: 01/31/2017	0.00	675.51	675.51
02/28/2017	6.76	675.51	682.27
03/31/2017	13.51	675.51	689.02

TOTAL TAXES DUE

\$675.51

001050

Apply For Third Party Notification By: 12/15/2017

Sandbank Rd

CHECK BOX [] AND RETURN ENTIRE BILL FOR RECEIPT

2017 TOWN & COUNTY TAXES RECEIVER'S STUB Freedom Town of: Pay By: 01/31/2017 0.00 School: Yorkshire/pioneer

675.51 675.51 02/28/2017 6.76 675.51 682.27 03/31/2017 675.51 689.02 13.51

044200 23.001-1-19.9 **Bank Code** TOTAL TAXES DUE

Bill No.

\$675.51 ** Prior Taxes Due **

Roth David E Roth Susan R 2741 Old New York Rd Deland, FL 32720

Property Address:



* For Fiscal Year 01/01/2017 to 12/31/2017

* Warrant Date 01/01/2017

Bill No. Sequence No.

001051 1072

Page No. 1 of 1

MAKE CHECKS PAYABLE TO:

Freedom Tax Collector 1188 Eagle Street POB 89 Sandusky, NY 14133

716-492-0961 ext 1

TO PAY IN PERSON

1188 Eagle St Mon 9:00AM-1PM Wed noon-3PM (Jan only) Thurs 12-3PM (Jan only) & 6-8

Fri 9:00AM-1PM Sat 9:00AM - Noon

Rozeski Anthony Rozeski Marcia M 1597 Edmunds Rd Freedom, NY 14065

SWIS S/B/L ADDRESS & LEGAL DESCRIPTION & CK DIGIT

14.003-1-3.2 044200 Address: 1597 Edmunds Rd

Town of: Freedom

School: Yorkshire/pioneer

NYS Tax & Finance School District Code:

193,500

100.00

193,500

240 - Rural res Roll Sect. 1

Parcel Acreage: 27.65

1099 Account No.

Bank Code

Estimated State Aid:

CNTY 21,300,484

TOWN 92,000

PROPERTY TAXPAYER'S BILL OF RIGHTS

The Total Assessed Value of this property is:

The Uniform Percentage of Value used to establish assessments in your municipality was: The assessor estimates the Full Market Value of this property as of July 1, 2015 was:

If you feel your assessment is too high, you have the right to seek a reduction in the future. For further information, please talk to your assessor or go to www.cattco.org/real_property. Please note that the period for filing complaints

on the above assessment has passed.

For more information, call your assessor at 716/492-0961

Value Tax Purpose Full Value Estimate Value Exemption Exemption Tax Purpose Full Value Estimate

PROPERTY TAXE	E <u>S</u>		% Change From	Taxable Assessed Value or Units	Rates per \$1000	
Taxing Purpose		Total Tax Levy	Prior Year		or per Unit	Tax Amount
County Tax - 2017		54,596,538	2.2	193,500.00	12.854959	2,487.43
Town Tax - 2017		486,474	0.5	193,500.00	4.152014	803.41
Arcade Fire	TOTAL	45,669	-13.8	193,500.00	.542396	104.95
If 65 or over, and this is your primary residence, you may be						
eligible for a Sr. Citizen exemption. You must apply by 3/1.						

Property description(s): 04 06 04

PENALTY SCHEDULE	Penalty/Interest	Amount	<u> 1 otal Due</u>
Due By: 01/31/2017	0.00	3,395.79	3,395.79
02/28/2017	33.96	3,395.79	3,429.75
03/31/2017	67.92	3,395.79	3,463.71

TOTAL TAXES DUE

\$3,395.79

Apply For Third Party Notification By: 12/15/2017

CHECK BOX [] AND RETURN ENTIRE BILL FOR RECEIPT

Bill No. 2017 TOWN & COUNTY TAXES 001051 044200 14.003-1-3.2 RECEIVER'S STUB Town of: Freedom Pay By: 01/31/2017 **Bank Code** 0.00 3,395,79 3,395,79 School: Yorkshire/pioneer 02/28/2017 33.96 3,395.79 3,429.75 Property Address: 1597 Edmunds Rd TOTAL TAXES DUE 03/31/2017 67.92 3,395.79 3,463.71 \$3,395.79

Rozeski Anthony Rozeski Marcia M 1597 Edmunds Rd Freedom, NY 14065



* For Fiscal Year 01/01/2017 to 12/31/2017

* Warrant Date 01/01/2017

Bill No. Sequence No.

001052 1073

Page No.

1 of 1

MAKE CHECKS PAYABLE TO:

Freedom Tax Collector 1188 Eagle Street POB 89 Sandusky, NY 14133

716-492-0961 ext 1

TO PAY IN PERSON

1188 Eagle St Mon 9:00AM-1PM Wed noon-3PM (Jan only) Thurs 12-3PM (Jan only) & 6-8

Fri 9:00AM-1PM Sat 9:00AM - Noon

Rule David E 444 W Main St Arcade, NY 14009

SWIS S/B/L ADDRESS & LEGAL DESCRIPTION & CK DIGIT

13.004-1-22.2 044200

Address: 2500 Stone Quarry Rd

Town of: Freedom

School: Yorkshire/pioneer

NYS Tax & Finance School District Code:

87,300

100.00

312 - Vac w/imprv Roll Sect. 1

Parcel Acreage: Account No.

95.93

Bank Code

Estimated State Aid:

CNTY 21,300,484

TOWN 92,000

PROPERTY TAXPAYER'S BILL OF RIGHTS

The Total Assessed Value of this property is:

The Uniform Percentage of Value used to establish assessments in your municipality was: The assessor estimates the Full Market Value of this property as of July 1, 2015 was:

87,300 If you feel your assessment is too high, you have the right to seek a reduction in the future. For further information, please talk to your assessor or go to www.cattco.org/real_property. Please note that the period for filing complaints

on the above assessment has passed.

For more information, call your assessor at 716/492-0961

Value Tax Purpose Full Value Estimate Value Exemption Exemption Tax Purpose Full Value Estimate

PROPERTY TAXI Taxing Purpose	<u>ES</u>	Total Tax Levy	% Change From <u>Prior Year</u>	Taxable Assessed Value or Units	Rates per \$1000 or per Unit	Tax Amount
County Tax - 2017		54,596,538	2.2	87,300.00	12.854959	1,122.24
Town Tax - 2017		486,474	0.5	87,300.00	4.152014	362.47
Delevan Fire	TOTAL	10,000	0.0	87,300.00	.422232	36.86
If 65 or over, and this is your primary residence, you may be						
eligible for a Sr. Citizen exemption. You must apply by 3/1.						

PENALTY SCHEDULE	Penalty/Interest	Amount	Total Due	TOTAL TAXES DIE
Due By: 01/31/2017	0.00	1,521.57	1,521.57	TOTAL TAXES DUE
02/28/2017	15.22	1,521.57	1,536.79	
03/31/2017	30.43	1.521.57	1.552.00	

\$1,521.57

Apply For Third Party Notification By: 12/15/2017

CHECK BOX [] AND RETURN ENTIRE BILL FOR RECEIPT

Bill No. 001052 2017 TOWN & COUNTY TAXES 044200 13.004-1-22.2 RECEIVER'S STUB Freedom Town of: Pay By: 01/31/2017 **Bank Code** 0.00 1.521.57 1,521.57 School: Yorkshire/pioneer 02/28/2017 15.22 1,521.57 1,536.79 Property Address: 2500 Stone Quarry Rd TOTAL TAXES DUE 03/31/2017 30.43 1,521.57 1,552.00 \$1,521.57

Rule David E 444 W Main St Arcade, NY 14009



* For Fiscal Year 01/01/2017 to 12/31/2017

* Warrant Date 01/01/2017

Bill No. Sequence No.

10.62

001053 1074

Page No.

1 of 1

MAKE CHECKS PAYABLE TO:

Freedom Tax Collector 1188 Eagle Street POB 89 Sandusky, NY 14133

716-492-0961 ext 1

TO PAY IN PERSON

1188 Eagle St Mon 9:00AM-1PM Wed noon-3PM (Jan only) Thurs 12-3PM (Jan only) & 6-8 Fri 9:00AM-1PM

Sat 9:00AM - Noon

Rule David-Donald 6 Bixby Hill Rd Arcade, NY 14009

SWIS S/B/L ADDRESS & LEGAL DESCRIPTION & CK DIGIT

13.004-1-19 044200

Address: Delevan-Elton Rd

Town of: Freedom

Yorkshire/pioneer School:

NYS Tax & Finance School District Code:

720 - Mine/quarry Roll Sect. 1

Parcel Acreage: Account No.

Bank Code

CNTY 21,300,484 **Estimated State Aid:**

44,000

100.00

44,000

TOWN 92,000

PROPERTY TAXPAYER'S BILL OF RIGHTS

The Total Assessed Value of this property is:

For more information, call your assessor at 716/492-0961

The Uniform Percentage of Value used to establish assessments in your municipality was:

The assessor estimates the Full Market Value of this property as of July 1, 2015 was:

If you feel your assessment is too high, you have the right to seek a reduction in the future. For further information, please talk to your assessor or go to www.cattco.org/real_property. Please note that the period for filing complaints on the above assessment has passed.

Value Tax Purpose Full Value Estimate Value Exemption Exemption Tax Purpose Full Value Estimate

PROPERTY TAXI	E <u>S</u>		% Change From	Taxable Assessed Value or Units	Rates per \$1000	
Taxing Purpose		Total Tax Levy	Prior Year	Tunus 1255esseu (unue 62 emis	or per Unit	Tax Amount
County Tax - 2017		54,596,538	2.2	44,000.00	12.854959	565.62
Town Tax - 2017		486,474	0.5	44,000.00	4.152014	182.69
Delevan Fire	TOTAL	10,000	0.0	44,000.00	.422232	18.58
If 65 or over, and this is your primary residence, you may be						
eligible for a Sr. Citizen exemption. You must apply by 3/1.						

Property description(s): 27 06 04

PENALTY SCHEDULE	Penalty/Interest	Amount	Total Due
Due By: 01/31/2017	0.00	766.89	766.89
02/28/2017	7.67	766.89	774.56
03/31/2017	15.34	766.89	782.23

TOTAL TAXES DUE

\$766.89

Apply For Third Party Notification By: 12/15/2017

CHECK BOX [] AND RETURN ENTIRE BILL FOR RECEIPT

Bill No. 001053 2017 TOWN & COUNTY TAXES 044200 RECEIVER'S STUB 13.004-1-19 Freedom Town of: Pay By: 01/31/2017 **Bank Code** 0.00 766.89 766.89 School: Yorkshire/pioneer 02/28/2017 7.67 766.89 774.56 Property Address: Delevan-Elton Rd TOTAL TAXES DUE 03/31/2017 15.34 766.89 782.23 \$766.89

Rule David-Donald 6 Bixby Hill Rd Arcade, NY 14009



* For Fiscal Year 01/01/2017 to 12/31/2017

* Warrant Date 01/01/2017

Bill No. Sequence No.

001054 1075

Page No. 1 of 1

MAKE CHECKS PAYABLE TO:

Freedom Tax Collector 1188 Eagle Street POB 89 Sandusky, NY 14133

716-492-0961 ext 1

TO PAY IN PERSON

Sat 9:00AM - Noon

1188 Eagle St Mon 9:00AM-1PM Wed noon-3PM (Jan only) Thurs 12-3PM (Jan only) & 6-8 Fri 9:00AM-1PM

Rule Dean L 5914 Java Lake Rd Arcade, NY 14009

SWIS S/B/L ADDRESS & LEGAL DESCRIPTION & CK DIGIT

13.004-1-22.1 044200 Address: Co Rd 23 Rd Town of: Freedom Yorkshire/pioneer School:

NYS Tax & Finance School District Code:

26,800

100.00

26,800

260 - Seasonal res Roll Sect. 1 Parcel Acreage: 2.50

Account No. 5041

Bank Code

Estimated State Aid:

CNTY 21,300,484

TOWN 92,000

Full Value Estimate

PROPERTY TAXPAYER'S BILL OF RIGHTS

The Total Assessed Value of this property is:

The Uniform Percentage of Value used to establish assessments in your municipality was: The assessor estimates the Full Market Value of this property as of July 1, 2015 was:

If you feel your assessment is too high, you have the right to seek a reduction in the future. For further information, please talk to your assessor or go to www.cattco.org/real_property. Please note that the period for filing complaints on the above assessment has passed.

Value Tax Purpose Full Value Estimate Value Exemption Exemption Tax Purpose

PROPERTY TAXE	<u>s</u>		% Change From	Taxable Assessed Value or Units	Rates per \$1000	
Taxing Purpose		Total Tax Levy	<u>Prior Year</u>		<u>or per Unit</u>	Tax Amount
County Tax - 2017		54,596,538	2.2	26,800.00	12.854959	344.51
Town Tax - 2017		486,474	0.5	26,800.00	4.152014	111.27
Delevan Fire	TOTAL	10,000	0.0	26,800.00	.422232	11.32
If 65 or over, and this is your primary residence, you may be						
eligible for a Sr. Citizen exemption. You must apply by 3/1.						
For more information, call your assessor at 716/492-0961						

PENALTY SCHEDULE	Penalty/Interest	Amount	Total Due	TOTAL TAXES DUE	\$467.10
Due By: 01/31/2017	0.00	467.10	467.10	IOIAL IAXES DUE	\$407.10
02/28/2017	4.67	467.10	471.77		
03/31/2017	9 34	467 10	476 44		

Apply For Third Party Notification By: 12/15/2017

CHECK BOX [] AND RETURN ENTIRE BILL FOR RECEIPT

Bill No. 001054 2017 TOWN & COUNTY TAXES 044200 13.004-1-22.1 RECEIVER'S STUB Town of: Freedom Pay By: 01/31/2017 Bank Code 0.00 467.10 467.10 School: Yorkshire/pioneer 02/28/2017 4.67 467.10 471.77 Property Address: Co Rd 23 Rd TOTAL TAXES DUE 03/31/2017 9.34 467.10 476.44 \$467.10

Rule Dean L 5914 Java Lake Rd Arcade, NY 14009



* For Fiscal Year 01/01/2017 to 12/31/2017

* Warrant Date 01/01/2017

Bill No. Sequence No.

001055 1076

Page No.

1 of 1

MAKE CHECKS PAYABLE TO:

Freedom Tax Collector 1188 Eagle Street POB 89 Sandusky, NY 14133

716-492-0961 ext 1

TO PAY IN PERSON

1188 Eagle St Mon 9:00AM-1PM Wed noon-3PM (Jan only) Thurs 12-3PM (Jan only) & 6-8 Fri 9:00AM-1PM

Sat 9:00AM - Noon

Rule Donald L Rule Rebecca W 376 Freedom Rd Freedom, NY 14065

SWIS S/B/L ADDRESS & LEGAL DESCRIPTION & CK DIGIT

044200 14.002-2-33.1 Address: 376 Freedom Rd Town of: Freedom

Yorkshire/pioneer School:

NYS Tax & Finance School District Code:

112 - Dairy farm Roll Sect. 1 Parcel Acreage: 136.80

Account No.

Bank Code

Estimated State Aid:

240,300

100.00

240,300

CNTY 21,300,484

TOWN 92,000

PROPERTY TAXPAYER'S BILL OF RIGHTS

The Total Assessed Value of this property is:

The Uniform Percentage of Value used to establish assessments in your municipality was: The assessor estimates the Full Market Value of this property as of July 1, 2015 was:

If you feel your assessment is too high, you have the right to seek a reduction in the future. For further information, please talk to your assessor or go to www.cattco.org/real_property. Please note that the period for filing complaints

on the above assessment has passed.

Exemption	<u>Value Tax Purpose Full Value Estimate</u>	Exemption	<u>Value </u>
Ag Bldg	11,300 CO/TOWN/SCH 11,300	Ag Bldg	22,800 CO/TOWN/SCH 22,800
Ag Dist	50,140 CO/TOWN/SCH 50,140		

PROPERTY TAXE Taxing Purpose	<u>SS</u>	<u>Total Tax Levy</u>	% Change From <u>Prior Year</u>	Taxable Assessed Value or Units	Rates per \$1000 or per Unit	Tax Amount
County Tax - 2017		54,596,538	2.2	156,060.00	12.854959	2,006.14
Town Tax - 2017		486,474	0.5	156,060.00	4.152014	647.96
Arcade Fire	TOTAL	45,669	-13.8	240,300.00	.542396	130.34
If 65 or over, and this is your primary residence, you may be						
eligible for a Sr. Citizen exemption. You must apply by 3/1.						

MAY BE SUBJECT TO PAYMENT UNDER RPTL 483 UNTIL 2023

For more information, call your assessor at 716/492-0961

Property description(s): 06/13/14 06 03

Penalty/Interest	<u>Amount</u>	Total Due
0.00	2,784.44	2,784.44
27.84	2,784.44	2,812.28
55.69	2,784.44	2,840.13
	0.00 27.84	0.00 2,784.44 27.84 2,784.44

TOTAL TAXES DUE

\$2,784.44

Apply For Third Party Notification By: 12/15/2017

CHECK BOX [] AND RETURN ENTIRE BILL FOR RECEIPT

Bill No. 001055 2017 TOWN & COUNTY TAXES 044200 14.002-2-33.1 RECEIVER'S STUB Town of: Freedom Pay By: 01/31/2017 **Bank Code** 0.00 2,784,44 2,784,44 School: Yorkshire/pioneer 02/28/2017 27.84 2,784.44 2,812.28 Property Address: 376 Freedom Rd TOTAL TAXES DUE 03/31/2017 55.69 2,784.44 2,840.13 \$2,784.44

Rule Donald L Rule Rebecca W 376 Freedom Rd Freedom, NY 14065



* For Fiscal Year 01/01/2017 to 12/31/2017

* Warrant Date 01/01/2017

Bill No. Sequence No.

001056 1077

Page No.

1 of 1

MAKE CHECKS PAYABLE TO:

Freedom Tax Collector 1188 Eagle Street POB 89 Sandusky, NY 14133

716-492-0961 ext 1

TO PAY IN PERSON

1188 Eagle St Mon 9:00AM-1PM Wed noon-3PM (Jan only) Thurs 12-3PM (Jan only) & 6-8

Fri 9:00AM-1PM Sat 9:00AM - Noon

Rule Donald L Rule Rebecca W 376 Freedom Rd Freedom, NY 14065 SWIS S/B/L ADDRESS & LEGAL DESCRIPTION & CK DIGIT

14.002-2-33.3 044200 Address: Freedom Rd Town of: Freedom

Yorkshire/pioneer School:

NYS Tax & Finance School District Code:

105 - Vac farmland Roll Sect. 1 Parcel Acreage: 10.92

19,900

100.00

19,900

Account No.

Bank Code

Estimated State Aid:

CNTY 21,300,484

TOWN 92,000

PROPERTY TAXPAYER'S BILL OF RIGHTS

The Total Assessed Value of this property is:

The Uniform Percentage of Value used to establish assessments in your municipality was: The assessor estimates the Full Market Value of this property as of July 1, 2015 was:

If you feel your assessment is too high, you have the right to seek a reduction in the future. For further information, please talk to your assessor or go to www.cattco.org/real_property. Please note that the period for filing complaints on the above assessment has passed.

Value Tax Purpose Full Value Estimate Value Exemption Exemption Tax Purpose Full Value Estimate Ag Dist 10,018 CO/TOWN/SCH 10,018

PROPERTY TAXI	E <u>S</u>		% Change From	Taxable Assessed Value or Units	Rates per \$1000	
Taxing Purpose		Total Tax Levy	Prior Year		or per Unit	Tax Amount
County Tax - 2017		54,596,538	2.2	9,882.00	12.854959	127.03
Town Tax - 2017		486,474	0.5	9,882.00	4.152014	41.03
Arcade Fire	TOTAL	45,669	-13.8	19,900.00	.542396	10.79
If 65 or over, and this is your primary residence, you may be						
eligible for a Sr. Citizen exemption. You must apply by 3/1.						

MAY BE SUBJECT TO PAYMENT UNDER AG DIST LAW UNTIL 2020

For more information, call your assessor at 716/492-0961

Property description(s): 06/13/14 06 03

PENALTY SCHEDULE	Penalty/Interest	<u>Amount</u>	Total Due
Due By: 01/31/2017	0.00	178.85	178.85
02/28/2017	1.79	178.85	180.64
03/31/2017	3.58	178.85	182.43

TOTAL TAXES DUE

\$178.85

Apply For Third Party Notification By: 12/15/2017

CHECK BOX [] AND RETURN ENTIRE BILL FOR RECEIPT

Bill No. 2017 TOWN & COUNTY TAXES 001056 044200 14.002-2-33.3 RECEIVER'S STUB Town of: Freedom Pay By: 01/31/2017 **Bank Code** 0.00 178.85 178.85 School: Yorkshire/pioneer 02/28/2017 1.79 178.85 180.64 Property Address: Freedom Rd TOTAL TAXES DUE 03/31/2017 3.58 178.85 182.43 \$178.85

Rule Donald L Rule Rebecca W 376 Freedom Rd Freedom, NY 14065



* For Fiscal Year 01/01/2017 to 12/31/2017

* Warrant Date 01/01/2017

Bill No. Sequence No.

Page No.

001057 1078

1 of 1

Roll Sect. 1

MAKE CHECKS PAYABLE TO:

Freedom Tax Collector 1188 Eagle Street POB 89 Sandusky, NY 14133

716-492-0961 ext 1

TO PAY IN PERSON

1188 Eagle St Mon 9:00AM-1PM Wed noon-3PM (Jan only) Thurs 12-3PM (Jan only) & 6-8 Fri 9:00AM-1PM

Sat 9:00AM - Noon

Rung James A Jr Rung Victoria 1642 Green Rd Freedom, NY 14065

SWIS S/B/L ADDRESS & LEGAL DESCRIPTION & CK DIGIT

6.003-2-41.2 044200 Address: 1642 Green Rd Town of: Freedom

Yorkshire/pioneer School:

NYS Tax & Finance School District Code:

69,100

100.00

69,100

210 - 1 Family Res Parcel Acreage: 1.95 Account No. 1440 **Bank Code** 032

Estimated State Aid:

CNTY 21,300,484

TOWN 92,000

PROPERTY TAXPAYER'S BILL OF RIGHTS

The Total Assessed Value of this property is:

For more information, call your assessor at 716/492-0961

The Uniform Percentage of Value used to establish assessments in your municipality was: The assessor estimates the Full Market Value of this property as of July 1, 2015 was:

If you feel your assessment is too high, you have the right to seek a reduction in the future. For further information, please talk to your assessor or go to www.cattco.org/real_property. Please note that the period for filing complaints on the above assessment has passed.

Value Tax Purpose Full Value Estimate Value Exemption Exemption Tax Purpose Full Value Estimate

PROPERTY TAX Taxing Purpose		Total Tax Levy	% Change From <u>Prior Year</u>	Taxable Assessed Value or Units	Rates per \$1000 or per Unit	Tax Amount
County Tax - 2017	7	54,596,538	2.2	69,100.00	12.854959	888.28
Town Tax - 2017		486,474	0.5	69,100.00	4.152014	286.90
Arcade Fire	TOTAL	45,669	-13.8	69,100.00	.542396	37.48
If 65 or over, and this is your primary residence, you may be						
eligible for a Sr. Citizen exemption. You must apply by 3/1.						

Property description(s): 7 6 4

<u>t Iotai Due</u>	Amount	Penaity/Interest	PENALTY SCHEDULE
$\frac{1}{2.66}$ $\frac{1000000}{1,212.66}$ TO	1,212.66	0.00	Due By: 01/31/2017
2.66 1,224.79	1,212.66	12.13	02/28/2017
2.66 1,236.91	1,212.66	24.25	03/31/2017
2.66 1,224.79	1,212.66	12.13	02/28/2017

OTAL TAXES DUE \$1,212.66

Apply For Third Party Notification By: 12/15/2017

CHECK BOX [] AND RETURN ENTIRE BILL FOR RECEIPT

Bill No. 001057 2017 TOWN & COUNTY TAXES 044200 6.003-2-41.2 RECEIVER'S STUB Town of: Freedom Pay By: 01/31/2017 Bank Code 032 0.00 1,212,66 1,212.66 School: Yorkshire/pioneer 02/28/2017 12.13 1,212.66 1,224.79 Property Address: 1642 Green Rd TOTAL TAXES DUE 03/31/2017 24.25 1,212.66 1,236.91 \$1,212.66

Rung James A Jr Rung Victoria 1642 Green Rd Freedom, NY 14065



* For Fiscal Year 01/01/2017 to 12/31/2017

* Warrant Date 01/01/2017

Bill No. Sequence No.

001058 1079

Page No.

1 of 1

MAKE CHECKS PAYABLE TO:

Freedom Tax Collector 1188 Eagle Street POB 89 Sandusky, NY 14133

716-492-0961 ext 1

TO PAY IN PERSON

Sat 9:00AM - Noon

1188 Eagle St Mon 9:00AM-1PM Wed noon-3PM (Jan only) Thurs 12-3PM (Jan only) & 6-8 Fri 9:00AM-1PM

Russell Thomas A Russell Judith 11691 North Rd Freedom, NY 14065

SWIS S/B/L ADDRESS & LEGAL DESCRIPTION & CK DIGIT

6.004-1-43.5 044200 Address: 11691 North Rd Town of: Freedom

Yorkshire/pioneer School:

NYS Tax & Finance School District Code: Roll Sect. 1

210 - 1 Family Res Parcel Acreage: 7.87 Account No. 0810 **Bank Code** 012

Estimated State Aid:

CNTY 21,300,484

TOWN 92,000

PROPERTY TAXPAYER'S BILL OF RIGHTS

The Total Assessed Value of this property is: 113,300 The Uniform Percentage of Value used to establish assessments in your municipality was: 100.00 The assessor estimates the Full Market Value of this property as of July 1, 2015 was: 113,300

If you feel your assessment is too high, you have the right to seek a reduction in the future. For further information, please talk to your assessor or go to www.cattco.org/real_property. Please note that the period for filing complaints

on the above assessment has passed.

Exemption	<u>Value</u> <u>Tax Purpose</u>	Full Value Estimate	<u>Exemption</u>	Value	Tax Purpose	Full Value Estimate
Vetwar Cts	12.000 CO/TOWN/SCH	12.000				

PROPERTY TAXI Taxing Purpose	<u>ES</u>	Total Tax Levy	% Change From <u>Prior Year</u>	Taxable Assessed Value or Units	Rates per \$1000 or per Unit	Tax Amount
County Tax - 2017		54,596,538	2.2	101,300.00	12.854959	1,302.21
Town Tax - 2017		486,474	0.5	101,300.00	4.152014	420.60
Arcade Fire	TOTAL	45,669	-13.8	113,300.00	.542396	61.45
If 65 or over, and this is your primary residence, you may be						
eligible for a Sr. Citizen exemption. You must apply by 3/1.						
For more information, call your assessor at 716/492-0961						

Property description(s): 15 06 03

TOTA

AL TAXES DUE

\$1,784.26

Apply For Third Party Notification By: 12/15/2017

CHECK BOX [] AND RETURN ENTIRE BILL FOR RECEIPT

Bill No. 001058 2017 TOWN & COUNTY TAXES 044200 6.004-1-43.5 RECEIVER'S STUB Town of: Freedom Pay By: 01/31/2017 Bank Code 012 0.00 1.784.26 1,784.26 School: Yorkshire/pioneer 02/28/2017 17.84 1,784.26 1,802.10 Property Address: 11691 North Rd TOTAL TAXES DUE 03/31/2017 1,784.26 1,819.95 35.69 \$1,784.26

Russell Thomas A Russell Judith 11691 North Rd Freedom, NY 14065



* For Fiscal Year 01/01/2017 to 12/31/2017

* Warrant Date 01/01/2017

Bill No. Sequence No.

001059 1080

Page No. 1 of 1

MAKE CHECKS PAYABLE TO:

Freedom Tax Collector 1188 Eagle Street POB 89 Sandusky, NY 14133

716-492-0961 ext 1

TO PAY IN PERSON

Wed noon-3PM (Jan only)

Fri 9:00AM-1PM

Sat 9:00AM - Noon

1188 Eagle St Mon 9:00AM-1PM

Thurs 12-3PM (Jan only) & 6-8

13.004-1-13 044200

Address: 10744 Marble Springs Rd

Town of: Freedom

School: Yorkshire/pioneer

NYS Tax & Finance School District Code:

65,200

100.00

210 - 1 Family Res Roll Sect. 1

SWIS S/B/L ADDRESS & LEGAL DESCRIPTION & CK DIGIT

Parcel Acreage: Account No.

6.15

Bank Code

Estimated State Aid:

CNTY 21,300,484

TOWN 92,000

PROPERTY TAXPAYER'S BILL OF RIGHTS

Ruth Veronica M

12140 Transit Line Rd Springville, NY 14141-9217

The Total Assessed Value of this property is:

The Uniform Percentage of Value used to establish assessments in your municipality was:

The assessor estimates the Full Market Value of this property as of July 1, 2015 was:

65,200 If you feel your assessment is too high, you have the right to seek a reduction in the future. For further information, please talk to your assessor or go to www.cattco.org/real_property. Please note that the period for filing complaints

on the above assessment has passed.

For more information, call your assessor at 716/492-0961

Value Tax Purpose Full Value Estimate Value Exemption Exemption Tax Purpose Full Value Estimate

PROPERTY TAXE	<u>S</u>		% Change From	Taxable Assessed Value or Units	Rates per \$1000	
Taxing Purpose		Total Tax Levy	Prior Year		<u>or per Unit</u>	Tax Amount
County Tax - 2017		54,596,538	2.2	65,200.00	12.854959	838.14
Town Tax - 2017		486,474	0.5	65,200.00	4.152014	270.71
Delevan Fire	TOTAL	10,000	0.0	65,200.00	.422232	27.53
If 65 or over, and this is your primary residence, you may be						
eligible for a Sr. Citizen exemption. You must apply by 3/1.						

Property description(s): 19 06 03

Penalty/Interest	<u>Amount</u>	Total Due	
0.00	1,136.38	1,136.38	
11.36	1,136.38	1,147.74	
22.73	1,136.38	1,159.11	
	0.00 11.36	0.00 1,136.38 11.36 1,136.38	

TOTAL TAXES DUE

\$1,136.38

Apply For Third Party Notification By: 12/15/2017

CHECK BOX [] AND RETURN ENTIRE BILL FOR RECEIPT

2017 TOWN & COUNTY TAXES RECEIVER'S STUB

Pay By: 01/31/2017 0.00 1.136.38 02/28/2017 11.36 1,136.38 03/31/2017 22.73 1,136.38

1.136.38 1,147.74 1,159.11

Bill No. 001059 044200 13.004-1-13

Bank Code

TOTAL TAXES DUE

\$1,136.38

Ruth Veronica M 12140 Transit Line Rd Springville, NY 14141-9217

Town of:

School:

Property Address:

Freedom

Yorkshire/pioneer

10744 Marble Springs Rd



* For Fiscal Year 01/01/2017 to 12/31/2017

* Warrant Date 01/01/2017

Bill No. Sequence No.

2.00

Page No.

001060 1081

1 of 1

SWIS S/B/L ADDRESS & LEGAL DESCRIPTION & CK DIGIT

MAKE CHECKS PAYABLE TO:

Freedom Tax Collector 1188 Eagle Street POB 89 Sandusky, NY 14133

716-492-0961 ext 1

TO PAY IN PERSON

1188 Eagle St Mon 9:00AM-1PM Wed noon-3PM (Jan only) Thurs 12-3PM (Jan only) & 6-8

Fri 9:00AM-1PM Sat 9:00AM - Noon

Rvdza Paul J Rydza Phyllis L 8410 SW 21st St Davie, FL 33324

6.004-1-4.8 044200

Address: North Rd Town of: Freedom

Yorkshire/pioneer School:

NYS Tax & Finance School District Code:

322 - Rural vac>10 Roll Sect. 1

9,700

9,700

100.00

Parcel Acreage: Account No.

Bank Code

Estimated State Aid:

CNTY 21,300,484

TOWN 92,000

PROPERTY TAXPAYER'S BILL OF RIGHTS

The Total Assessed Value of this property is:

The Uniform Percentage of Value used to establish assessments in your municipality was:

The assessor estimates the Full Market Value of this property as of July 1, 2015 was: If you feel your assessment is too high, you have the right to seek a reduction in the future. For further information, please talk to your assessor or go to www.cattco.org/real_property. Please note that the period for filing complaints

on the above assessment has passed.

Value Tax Purpose Full Value Estimate Value Exemption Exemption Tax Purpose Full Value Estimate

PROPERTY TAXE	<u> S</u>		% Change From	Taxable Assessed Value or Units	Rates per \$1000	
Taxing Purpose		Total Tax Levy	Prior Year		or per Unit	Tax Amount
County Tax - 2017		54,596,538	2.2	9,700.00	12.854959	124.69
Town Tax - 2017		486,474	0.5	9,700.00	4.152014	40.27
Arcade Fire	TOTAL	45,669	-13.8	9,700.00	.542396	5.26
If 65 or over, and this is your primary residence, you may be						
eligible for a Sr. Citizen exemption. You must apply by 3/1.						
For more information, call your assessor at 716/492-0961						

Property description(s): 16 06 03

Penalty/Interest	<u>Amount</u>	<u> 1 otai Due</u>
0.00	170.22	170.22
1.70	170.22	171.92
3.40	170.22	173.62
	0.00 1.70	0.00 170.22 1.70 170.22

TOTAL TAXES DUE

\$170.22

Apply For Third Party Notification By: 12/15/2017

CHECK BOX [] AND RETURN ENTIRE BILL FOR RECEIPT

Bill No. 001060 2017 TOWN & COUNTY TAXES 044200 RECEIVER'S STUB 6.004-1-4.8 Town of: Freedom 170.22 Bank Code Pay By: 01/31/2017 0.00 170.22 School: Yorkshire/pioneer 02/28/2017 1.70 170.22 171.92 Property Address: TOTAL TAXES DUE North Rd 3.40 170.22 03/31/2017 173.62 \$170.22

Rydza Paul J Rydza Phyllis L 8410 SW 21st St Davie, FL 33324



* For Fiscal Year 01/01/2017 to 12/31/2017

* Warrant Date 01/01/2017

Bill No. Sequence No.

Page No.

001061

1082 1 of 1

SWIS S/B/L ADDRESS & LEGAL DESCRIPTION & CK DIGIT

MAKE CHECKS PAYABLE TO:

Freedom Tax Collector 1188 Eagle Street POB 89 Sandusky, NY 14133

716-492-0961 ext 1

TO PAY IN PERSON 1188 Eagle St Mon 9:00AM-1PM

Wed noon-3PM (Jan only) Thurs 12-3PM (Jan only) & 6-8

Fri 9:00AM-1PM Sat 9:00AM - Noon

Sack Steven W 11740 Rt 98 Freedom, NY 14065

6.003-1-23 044200

Address: 11740 Rte 98 Town of: Freedom

Yorkshire/pioneer School:

NYS Tax & Finance School District Code:

52,300

100.00

52,300

270 - Mfg housing Roll Sect. 1 **Parcel Dimensions:** 100.00 X 317.00

Account No.

Bank Code

Estimated State Aid:

CNTY 21,300,484

TOWN 92,000

PROPERTY TAXPAYER'S BILL OF RIGHTS

The Total Assessed Value of this property is:

The Uniform Percentage of Value used to establish assessments in your municipality was: The assessor estimates the Full Market Value of this property as of July 1, 2015 was:

If you feel your assessment is too high, you have the right to seek a reduction in the future. For further information, please talk to your assessor or go to www.cattco.org/real_property. Please note that the period for filing complaints

on the above assessment has passed.

For more information, call your assessor at 716/492-0961

Value Tax Purpose Full Value Estimate Value Exemption Exemption Tax Purpose Full Value Estimate

PROPERTY TAXES		% Change From Taxable Assessed Value or Units		Rates per \$1000		
Taxing Purpose		Total Tax Levy	Prior Year		or per Unit	Tax Amount
County Tax - 2017		54,596,538	2.2	52,300.00	12.854959	672.31
Town Tax - 2017		486,474	0.5	52,300.00	4.152014	217.15
Arcade Fire	TOTAL	45,669	-13.8	52,300.00	.542396	28.37
If 65 or over, and this is your primary residence, you may be						
eligible for a Sr. Citizen exemption. You must apply by 3/1.						

Property description(s): 07 06 04

PENALTY SCHEDULE	Penaity/Interest	<u>Amount</u>	Total Due
Due By: 01/31/2017	0.00	917.83	917.83
02/28/2017	9.18	917.83	927.01
03/31/2017	18.36	917.83	936.19

TOTAL TAXES DUE

\$917.83

Apply For Third Party Notification By: 12/15/2017

CHECK BOX [] AND RETURN ENTIRE BILL FOR RECEIPT

Bill No. 001061 2017 TOWN & COUNTY TAXES 044200 RECEIVER'S STUB 6.003-1-23 Town of: Freedom Pay By: 01/31/2017 **Bank Code** 0.00 917.83 917.83 School: Yorkshire/pioneer 02/28/2017 9.18 917.83 927.01 Property Address: 11740 Rte 98 TOTAL TAXES DUE 03/31/2017 18.36 917.83 936.19 \$917.83

Sack Steven W 11740 Rt 98 Freedom, NY 14065



* For Fiscal Year 01/01/2017 to 12/31/2017

* Warrant Date 01/01/2017

Bill No. Sequence No.

001062 1083

Page No. 1 of 1

MAKE CHECKS PAYABLE TO:

Freedom Tax Collector 1188 Eagle Street POB 89 Sandusky, NY 14133

716-492-0961 ext 1

TO PAY IN PERSON

Sat 9:00AM - Noon

1188 Eagle St Mon 9:00AM-1PM Wed noon-3PM (Jan only) Thurs 12-3PM (Jan only) & 6-8 Fri 9:00AM-1PM

Sampson Aaron Slazak Elizabeth PO Box 4

Chaffee, NY 14030

SWIS S/B/L ADDRESS & LEGAL DESCRIPTION & CK DIGIT

044200 23.002-2-14 Address: Gilmor Rd (Off)

Town of: Freedom

School: Yorkshire/pioneer

NYS Tax & Finance School District Code:

11.600

100.00

11.600

322 - Rural vac>10 Roll Sect. 1

28.94

Parcel Acreage:

Account No.

Bank Code

Estimated State Aid:

CNTY 21,300,484

TOWN 92,000

PROPERTY TAXPAYER'S BILL OF RIGHTS

The Total Assessed Value of this property is:

The Uniform Percentage of Value used to establish assessments in your municipality was: The assessor estimates the Full Market Value of this property as of July 1, 2015 was:

If you feel your assessment is too high, you have the right to seek a reduction in the future. For further information, please talk to your assessor or go to www.cattco.org/real_property. Please note that the period for filing complaints on the above assessment has passed.

Value Tax Purpose Full Value Estimate Value Exemption Exemption Tax Purpose Full Value Estimate

PROPERTY TAXE	<u>s</u>		% Change From	Taxable Assessed Value or Units	Rates per \$1000	
Taxing Purpose		Total Tax Levy	Prior Year		or per Unit	Tax Amount
County Tax - 2017		54,596,538	2.2	11,600.00	12.854959	149.12
Town Tax - 2017		486,474	0.5	11,600.00	4.152014	48.16
Famersville Fire	TOTAL	18,920	-6.8	11,600.00	.922197	10.70
If 65 or over, and this	s is your prima	ary residence, you may be				
eligible for a Sr. Citiz	zen exemption	. You must apply by 3/1.				
For more information	ı, call your ass	sessor at 716/492-0961				

Property description(s): 17 06 03

PENALTY SCHEDULE	Penaity/Interest	<u>Amount</u>	Total Due
Due By: 01/31/2017	0.00	207.98	207.98
02/28/2017	2.08	207.98	210.06
03/31/2017	4.16	207.98	212.14

TOTAL TAXES DUE

\$207.98

Apply For Third Party Notification By: 12/15/2017

CHECK BOX [] AND RETURN ENTIRE BILL FOR RECEIPT

Bill No. 2017 TOWN & COUNTY TAXES 001062 044200 23.002-2-14 RECEIVER'S STUB Town of: Freedom Pay By: 01/31/2017 Bank Code 0.00 207.98 207.98 School: Yorkshire/pioneer 02/28/2017 2.08 207.98 210.06 Property Address: Gilmor Rd (Off) TOTAL TAXES DUE 03/31/2017 4.16 207.98 212.14 \$207.98

Sampson Aaron Slazak Elizabeth PO Box 4 Chaffee, NY 14030



* For Fiscal Year 01/01/2017 to 12/31/2017

* Warrant Date 01/01/2017

Bill No. Sequence No.

001063

1084

Page No. 1 of 1

MAKE CHECKS PAYABLE TO:

Freedom Tax Collector 1188 Eagle Street POB 89 Sandusky, NY 14133

716-492-0961 ext 1

TO PAY IN PERSON

1188 Eagle St Mon 9:00AM-1PM Wed noon-3PM (Jan only) Thurs 12-3PM (Jan only) & 6-8

Fri 9:00AM-1PM Sat 9:00AM - Noon

Sampson Gary K Sampson Charlotte 11707 Rte 98

Freedom, NY 14065-9788

SWIS S/B/L ADDRESS & LEGAL DESCRIPTION & CK DIGIT

6.003-2-5 044200 Address: 11707 Rte 98 Town of: Freedom

Yorkshire/pioneer School:

NYS Tax & Finance School District Code:

24,200

100.00

24,200

270 - Mfg housing Roll Sect. 1 **Parcel Dimensions:** 100.00 X 420.70

Account No.

Bank Code

Estimated State Aid:

CNTY 21,300,484

TOWN 92,000

PROPERTY TAXPAYER'S BILL OF RIGHTS

The Total Assessed Value of this property is:

For more information, call your assessor at 716/492-0961

The Uniform Percentage of Value used to establish assessments in your municipality was: The assessor estimates the Full Market Value of this property as of July 1, 2015 was:

If you feel your assessment is too high, you have the right to seek a reduction in the future. For further information, please talk to your assessor or go to www.cattco.org/real_property. Please note that the period for filing complaints on the above assessment has passed.

Value Tax Purpose Full Value Estimate Value Exemption Exemption Tax Purpose Full Value Estimate

PROPERTY TAXE Taxing Purpose	<u>S</u>	Total Tax Levy	% Change From <u>Prior Year</u>	Taxable Assessed Value or Units	Rates per \$1000 or per Unit	Tax Amount
County Tax - 2017		54,596,538	2.2	24,200.00	12.854959	311.09
Town Tax - 2017		486,474	0.5	24,200.00	4.152014	100.48
Arcade Fire	TOTAL	45,669	-13.8	24,200.00	.542396	13.13
If 65 or over, and thi	s is your prima	ry residence, you may be				
eligible for a Sr. Citi	zen exemption.	You must apply by 3/1.				

Property description(s): 07 06 04

PENALTY SCHEDULE	Penalty/Interest	<u>Amount</u>	Total Due
Due By: 01/31/2017	0.00	424.70	424.70
02/28/2017	4.25	424.70	428.95
03/31/2017	8.49	424.70	433.19

TOTAL TAXES DUE

\$424.70

Apply For Third Party Notification By: 12/15/2017

CHECK BOX [] AND RETURN ENTIRE BILL FOR RECEIPT

Bill No. 001063 2017 TOWN & COUNTY TAXES RECEIVER'S STUB 044200 6.003-2-5 Town of: Freedom Pay By: 01/31/2017 **Bank Code** 0.00 424.70 424.70 School: Yorkshire/pioneer 02/28/2017 4.25 424.70 428.95 Property Address: 11707 Rte 98 TOTAL TAXES DUE 03/31/2017 8.49 424.70 433.19 \$424.70

Sampson Gary K Sampson Charlotte 11707 Rte 98 Freedom, NY 14065-9788



* For Fiscal Year 01/01/2017 to 12/31/2017

* Warrant Date 01/01/2017

Bill No. Sequence No. Page No.

001064 1085

1 of 1

MAKE CHECKS PAYABLE TO:

Freedom Tax Collector 1188 Eagle Street POB 89 Sandusky, NY 14133

716-492-0961 ext 1

TO PAY IN PERSON

1188 Eagle St Mon 9:00AM-1PM Wed noon-3PM (Jan only) Thurs 12-3PM (Jan only) & 6-8

Fri 9:00AM-1PM Sat 9:00AM - Noon

Sampson Wendall 271 Park St Arcade, NY 14009

SWIS S/B/L ADDRESS & LEGAL DESCRIPTION & CK DIGIT

5.004-1-8 044200

Address: 11994 Bixby Hill Rd

Town of: Freedom

School: Yorkshire/pioneer

NYS Tax & Finance School District Code:

9,200

100.00

314 - Rural vac<10 Roll Sect. 1

1.70

Parcel Acreage:

Account No.

Bank Code

Estimated State Aid:

CNTY 21,300,484

TOWN 92,000

PROPERTY TAXPAYER'S BILL OF RIGHTS

The Total Assessed Value of this property is:

The Uniform Percentage of Value used to establish assessments in your municipality was:

The assessor estimates the Full Market Value of this property as of July 1, 2015 was:

9,200 If you feel your assessment is too high, you have the right to seek a reduction in the future. For further information, please talk to your assessor or go to www.cattco.org/real_property. Please note that the period for filing complaints

on the above assessment has passed.

For more information, call your assessor at 716/492-0961

Value Tax Purpose Full Value Estimate Value Exemption Exemption Tax Purpose Full Value Estimate

PROPERTY TAX Taxing Purpose	<u>ES</u>	Total Tax Levy	% Change From <u>Prior Year</u>	Taxable Assessed Value or Units	Rates per \$1000 or per Unit	Tax Amount
County Tax - 2017		54,596,538	2.2	9,200.00	12.854959	118.27
Town Tax - 2017		486,474	0.5	9,200.00	4.152014	38.20
Arcade Fire	TOTAL	45,669	-13.8	9,200.00	.542396	4.99
If 65 or over, and the	nis is your prima	ry residence, you may be				
eligible for a Sr. Ci	tizen exemption.	You must apply by 3/1.				

Property description(s): 24 06 04

PENALTY	SCHEDULE	Penaity/Interest	<u>Amount</u>	Total Due
Due By: 0	1/31/2017	0.00	161.46	161.46
0	2/28/2017	1.61	161.46	163.07
0	3/31/2017	3.23	161.46	164.69

TOTAL TAXES DUE

\$161.46

Apply For Third Party Notification By: 12/15/2017

CHECK BOX [] AND RETURN ENTIRE BILL FOR RECEIPT

Bill No. 001064 2017 TOWN & COUNTY TAXES RECEIVER'S STUB 044200 5.004-1-8 Freedom Town of: Pay By: 01/31/2017 **Bank Code** 0.00 161.46 161.46 School: Yorkshire/pioneer 02/28/2017 1.61 161.46 163.07 Property Address: 11994 Bixby Hill Rd TOTAL TAXES DUE 03/31/2017 161.46 164.69 3.23 \$161.46

Sampson Wendall 271 Park St Arcade, NY 14009



* For Fiscal Year 01/01/2017 to 12/31/2017

* Warrant Date 01/01/2017

Bill No. Sequence No.

Page No.

001065

1086 1 of 1

MAKE CHECKS PAYABLE TO:

Freedom Tax Collector 1188 Eagle Street POB 89 Sandusky, NY 14133

716-492-0961 ext 1

TO PAY IN PERSON

1188 Eagle St Mon 9:00AM-1PM Wed noon-3PM (Jan only) Thurs 12-3PM (Jan only) & 6-8

Fri 9:00AM-1PM Sat 9:00AM - Noon

Sampson Wendall 271 Park St Arcade, NY 14009

SWIS S/B/L ADDRESS & LEGAL DESCRIPTION & CK DIGIT

044200 5.004-1-9.3 Address: Bixby Hill Rd Town of: Freedom

School: Yorkshire/pioneer

NYS Tax & Finance School District Code:

41,500

100.00

41,500

322 - Rural vac>10 Roll Sect. 1 39.35

Parcel Acreage: 5045

Account No.

Bank Code

CNTY 21,300,484 **Estimated State Aid:**

TOWN 92,000

PROPERTY TAXPAYER'S BILL OF RIGHTS

The Total Assessed Value of this property is:

The Uniform Percentage of Value used to establish assessments in your municipality was: The assessor estimates the Full Market Value of this property as of July 1, 2015 was:

If you feel your assessment is too high, you have the right to seek a reduction in the future. For further information, please talk to your assessor or go to www.cattco.org/real_property. Please note that the period for filing complaints on the above assessment has passed.

Value Tax Purpose Full Value Estimate Value Exemption Exemption Tax Purpose Full Value Estimate

PROPERTY TAXES <u>Taxing Purpose</u>	Total Tax Levy	% Change From <u>Prior Year</u>	Taxable Assessed Value or Units	Rates per \$1000 or per Unit	Tax Amount
County Tax - 2017	54,596,538	2.2	41,500.00	12.854959	533.48
Town Tax - 2017	486,474	0.5	41,500.00	4.152014	172.31
Arcade Fire TO	TAL 45,669	-13.8	41,500.00	.542396	22.51
If 65 or over, and this is yo	our primary residence, you may be				
eligible for a Sr. Citizen ex	emption. You must apply by 3/1.				
For more information, call	your assessor at 716/492-0961				

PENALTY SCHEDULE	Penalty/Interest	Amount	Total Due	TOTAL TAYES DIE	¢720 20
Due By: 01/31/2017	0.00	728.30	728.30	TOTAL TAXES DUE	\$728.30
02/28/2017	7.28	728.30	735.58		
03/31/2017	14.57	728 30	7/12/87		

Apply For Third Party Notification By: 12/15/2017

CHECK BOX [] AND RETURN ENTIRE BILL FOR RECEIPT

Bill No. 001065 2017 TOWN & COUNTY TAXES 044200 5.004-1-9.3 RECEIVER'S STUB Freedom Town of: Pay By: 01/31/2017 **Bank Code** 0.00 728.30 728.30 School: Yorkshire/pioneer 02/28/2017 7.28 728.30 735.58 Property Address: Bixby Hill Rd TOTAL TAXES DUE 03/31/2017 14.57 728.30 742.87 \$728.30

Sampson Wendall 271 Park St Arcade, NY 14009



* For Fiscal Year 01/01/2017 to 12/31/2017

* Warrant Date 01/01/2017

Bill No. Sequence No.

Page No.

001066

1087 1 of 1

SWIS S/B/L ADDRESS & LEGAL DESCRIPTION & CK DIGIT TO PAY IN PERSON

MAKE CHECKS PAYABLE TO: Freedom Tax Collector 1188 Eagle Street POB 89

Sandusky, NY 14133

716-492-0961 ext 1

1188 Eagle St Mon 9:00AM-1PM Wed noon-3PM (Jan only) Thurs 12-3PM (Jan only) & 6-8

Fri 9:00AM-1PM Sat 9:00AM - Noon School:

Town of:

044200

Address:

NYS Tax & Finance School District Code:

331 - Com vac w/im

5.004-1-9.2

Freedom

Bixby Hill Rd

Yorkshire/pioneer

Roll Sect. 1

Parcel Acreage:

14.24

Account No. **Bank Code**

CNTY 21,300,484

Sampson Wendall H Sampson Cindy L 271 Park St Arcade, NY 14009

Estimated State Aid:

TOWN 92,000

PROPERTY TAXPAYER'S BILL OF RIGHTS The Total Assessed Value of this property is:

The Uniform Percentage of Value used to establish assessments in your municipality was: The assessor estimates the Full Market Value of this property as of July 1, 2015 was:

100.00 103,800

103.800

If you feel your assessment is too high, you have the right to seek a reduction in the future. For further information, please talk to your assessor or go to www.cattco.org/real_property. Please note that the period for filing complaints on the above assessment has passed.

For more information, call your assessor at 716/492-0961

Value Tax Purpose Full Value Estimate Value Exemption Exemption Tax Purpose Full Value Estimate

PROPERTY TAX Taxing Purpose	<u>ŒS</u>	Total Tax Levy	% Change From <u>Prior Year</u>	Taxable Assessed Value or Units	Rates per \$1000 or per Unit	Tax Amount
County Tax - 2017		54,596,538	2.2	103,800.00	12.854959	1,334.34
Town Tax - 2017		486,474	0.5	103,800.00	4.152014	430.98
Arcade Fire	TOTAL	45,669	-13.8	103,800.00	.542396	56.30
If 65 or over, and the	his is your prima	ry residence, you may be				
eligible for a Sr. Ci	tizen exemption.	You must apply by 3/1.				

PENALTY SCHEDULE Penalty		Penalty/Interest	Amount	Total Due	7
Due By:	01/31/2017	0.00	1,821.62	1,821.62	T
	02/28/2017	18.22	1,821.62	1,839.84	
	03/31/2017	36.43	1,821.62	1,858.05	

TOTAL TAXES DUE

\$1,821.62

Apply For Third Party Notification By: 12/15/2017

CHECK BOX [] AND RETURN ENTIRE BILL FOR RECEIPT

Bill No. 001066 2017 TOWN & COUNTY TAXES 044200 5.004-1-9.2 RECEIVER'S STUB Freedom Town of: Pay By: 01/31/2017 **Bank Code** 0.00 1.821.62 1.821.62 School: Yorkshire/pioneer 02/28/2017 18.22 1,821.62 1,839.84 Property Address: Bixby Hill Rd TOTAL TAXES DUE 03/31/2017 36.43 1,821.62 1,858.05 \$1,821.62

Sampson Wendall H Sampson Cindy L 271 Park St Arcade, NY 14009



* For Fiscal Year 01/01/2017 to 12/31/2017

* Warrant Date 01/01/2017

Bill No. Sequence No.

001067

Page No.

1089 1 of 1

MAKE CHECKS PAYABLE TO:

Freedom Tax Collector 1188 Eagle Street POB 89 Sandusky, NY 14133

716-492-0961 ext 1

TO PAY IN PERSON

1188 Eagle St Mon 9:00AM-1PM Wed noon-3PM (Jan only) Thurs 12-3PM (Jan only) & 6-8 Fri 9:00AM-1PM

Sat 9:00AM - Noon

SINK DUANE A. 1815 CHENEY ROAD FREEDOM, NY 14065

SWIS S/B/L ADDRESS & LEGAL DESCRIPTION & CK DIGIT

13.002-1-17.3 044200 Address: 1815 Cheney Rd Town of: Freedom

School: Yorkshire/pioneer

NYS Tax & Finance School District Code: 210 - 1 Family Res Roll Sect. 1

Parcel Dimensions: 100.00 X 412.00

72,200

Account No.

Bank Code

Estimated State Aid:

CNTY 21,300,484

TOWN 92,000

PROPERTY TAXPAYER'S BILL OF RIGHTS

The Total Assessed Value of this property is:

The Uniform Percentage of Value used to establish assessments in your municipality was: 100.00 The assessor estimates the Full Market Value of this property as of July 1, 2015 was: 72,200

If you feel your assessment is too high, you have the right to seek a reduction in the future. For further information, please talk to your assessor or go to www.cattco.org/real_property. Please note that the period for filing complaints

on the above assessment has passed.

Exemption	Value	Tax Purpose	Full Value Estimate	Exemption	Value	Tax Purpose	Full Value Estimate
------------------	-------	-------------	---------------------	------------------	-------	-------------	---------------------

PROPERTY TAXES			% Change From	Taxable Assessed Value or Units	Rates per \$1000	
Taxing Purpose		Total Tax Levy	Prior Year		or per Unit	Tax Amount
County Tax - 2017		54,596,538	2.2	72,200.00	12.854959	928.13
Town Tax - 2017		486,474	0.5	72,200.00	4.152014	299.78
School Relevy						634.85
Arcade Fire	TOTAL	45,669	-13.8	72,200.00	.542396	39.16
If 65 or over, and this is your primary residence, you may be						
eligible for a Sr. Citizen exemption. You must apply by 3/1.						
For more information,	call your asses	ssor at 716/492-0961				

Property description(s): 14 06 04

PENALTY SCHEDULE	renaity/interest	Amount	1 otal Due
Due By: 01/31/2017	0.00	1,901.92	1,901.92
02/28/2017	19.02	1,901.92	1,920.94
03/31/2017	38.04	1,901.92	1,939.96

TOTAL TAXES DUE

\$1,901.92

Apply For Third Party Notification By: 12/15/2017

CHECK BOX [] AND RETURN ENTIRE BILL FOR RECEIPT

Bill No. 001067 2017 TOWN & COUNTY TAXES 044200 13.002-1-17.3 RECEIVER'S STUB Freedom Town of: 1,901.92 Bank Code Pay By: 01/31/2017 0.00 1.901.92 School: Yorkshire/pioneer 02/28/2017 19.02 1,901.92 1,920.94 Property Address: TOTAL TAXES DUE 1815 Cheney Rd 03/31/2017 38.04 1,901.92 1,939.96 \$1,901.92

SINK DUANE A. 1815 CHENEY ROAD FREEDOM, NY 14065



* For Fiscal Year 01/01/2017 to 12/31/2017

MAKE CHECKS PAYABLE TO:

Freedom Tax Collector

Sandusky, NY 14133

716-492-0961 ext 1

1188 Eagle Street POB 89

* Warrant Date 01/01/2017

1188 Eagle St Mon 9:00AM-1PM

Thurs 12-3PM (Jan only) & 6-8

Wed noon-3PM (Jan only)

Fri 9:00AM-1PM

Sat 9:00AM - Noon

Bill No. Sequence No.

001068

Page No.

1090 1 of 1

SWIS S/B/L ADDRESS & LEGAL DESCRIPTION & CK DIGIT TO PAY IN PERSON

> 14.003-1-37.2 044200

Address: 10777 Maple Grove Rd

Town of: Freedom

School: Yorkshire/pioneer

NYS Tax & Finance School District Code:

103,100

100.00

103,100

240 - Rural res Roll Sect. 1

26.85

Parcel Acreage: Account No.

Estimated State Aid:

0931

Bank Code

CNTY 21,300,484

TOWN 92,000

Sanio Paul H Sanio Thomas L 10777 Maple Grove Rd Freedom, NY 14065

PROPERTY TAXPAYER'S BILL OF RIGHTS

The Total Assessed Value of this property is:

The Uniform Percentage of Value used to establish assessments in your municipality was:

The assessor estimates the Full Market Value of this property as of July 1, 2015 was:

If you feel your assessment is too high, you have the right to seek a reduction in the future. For further information, please talk to your assessor or go to www.cattco.org/real_property. Please note that the period for filing complaints on the above assessment has passed.

Value Tax Purpose Full Value Estimate Value Exemption Exemption Tax Purpose Full Value Estimate 900 COUNTY/TOWN Vet C/t 900

PROPERTY TAXI	E <u>S</u>		% Change From	Taxable Assessed Value or Units	Rates per \$1000			
Taxing Purpose		Total Tax Levy	Prior Year	Tunuse Tablessed Value of Chills	or per Unit	Tax Amount		
County Tax - 2017		54,596,538	2.2	102,200.00	12.854959	1,313.78		
Town Tax - 2017		486,474	0.5	102,200.00	4.152014	424.34		
Arcade Fire	TOTAL	45,669	-13.8	103,100.00	.542396	55.92		
If 65 or over, and this is your primary residence, you may be								
eligible for a Sr. Citizen exemption. You must apply by 3/1.								
For more information	For more information, call your assessor at 716/492-0961							

Property description(s): 04/36 06 04

PENALTY SCI	HEDULE	Penaity/Interest	<u>Amount</u>	Total Due
Due By: 01/31/	2017	0.00	1,794.04	1,794.04
02/28/	2017	17.94	1,794.04	1,811.98
03/31/	2017	35.88	1,794.04	1,829.92

TOTAL TAXES DUE

\$1,794.04

Apply For Third Party Notification By: 12/15/2017

CHECK BOX [] AND RETURN ENTIRE BILL FOR RECEIPT

Bill No. 001068 2017 TOWN & COUNTY TAXES 044200 14.003-1-37.2 RECEIVER'S STUB Town of: Freedom Pay By: 01/31/2017 **Bank Code** 0.00 1,794.04 1,794.04 School: Yorkshire/pioneer 02/28/2017 17.94 1,794.04 1,811.98 Property Address: 10777 Maple Grove Rd TOTAL TAXES DUE 1,794.04 03/31/2017 35.88 1,829.92 \$1,794.04

Sanio Paul H Sanio Thomas L 10777 Maple Grove Rd Freedom, NY 14065



* For Fiscal Year 01/01/2017 to 12/31/2017

* Warrant Date 01/01/2017

Bill No. Sequence No.

001069 1091 1 of 1

Page No.

MAKE CHECKS PAYABLE TO:

Freedom Tax Collector 1188 Eagle Street POB 89 Sandusky, NY 14133

716-492-0961 ext 1

TO PAY IN PERSON

1188 Eagle St Mon 9:00AM-1PM Wed noon-3PM (Jan only) Thurs 12-3PM (Jan only) & 6-8

Fri 9:00AM-1PM Sat 9:00AM - Noon

Santoff Robert M 1060 Eagle St Arcade, NY 14009 SWIS S/B/L ADDRESS & LEGAL DESCRIPTION & CK DIGIT

6.003-5-16.2 044200 Address: 1060 Eagle St Town of: Freedom

School: Yorkshire/pioneer

NYS Tax & Finance School District Code:

70,700

100.00

70,700

210 - 1 Family Res Roll Sect. 1 **Parcel Dimensions:** 100.00 X 238.00

Account No.

Bank Code

Estimated State Aid:

CNTY 21,300,484

TOWN 92,000

PROPERTY TAXPAYER'S BILL OF RIGHTS

The Total Assessed Value of this property is:

For more information, call your assessor at 716/492-0961

The Uniform Percentage of Value used to establish assessments in your municipality was:

The assessor estimates the Full Market Value of this property as of July 1, 2015 was:

If you feel your assessment is too high, you have the right to seek a reduction in the future. For further information, please talk to your assessor or go to www.cattco.org/real_property. Please note that the period for filing complaints on the above assessment has passed.

Value Tax Purpose Full Value Estimate Value Exemption Exemption Tax Purpose Full Value Estimate

PROPERTY TAXI	E <u>S</u>		% Change From	Taxable Assessed Value or Units	Rates per \$1000			
Taxing Purpose		Total Tax Levy	Prior Year		or per Unit	Tax Amount		
County Tax - 2017		54,596,538	2.2	70,700.00	12.854959	908.85		
Town Tax - 2017		486,474	0.5	70,700.00	4.152014	293.55		
Arcade Fire	TOTAL	45,669	-13.8	70,700.00	.542396	38.35		
If 65 or over, and this is your primary residence, you may be								
eligible for a Sr. Cit	eligible for a Sr. Citizen exemption. You must apply by 3/1.							

Property description(s): 31 06 03

Penaity/Interest	Amount	<u> 1 otai Due</u>
0.00	1,240.75	1,240.75
12.41	1,240.75	1,253.16
24.82	1,240.75	1,265.57
	0.00 12.41	0.00 1,240.75 12.41 1,240.75

TOTAL TAXES DUE

\$1,240.75

Apply For Third Party Notification By: 12/15/2017

CHECK BOX [] AND RETURN ENTIRE BILL FOR RECEIPT

Bill No. 001069 2017 TOWN & COUNTY TAXES 044200 6.003-5-16.2 RECEIVER'S STUB Freedom Town of: Pay By: 01/31/2017 **Bank Code** 0.00 1,240.75 1,240.75 School: Yorkshire/pioneer 02/28/2017 12.41 1,240.75 1,253.16 Property Address: TOTAL TAXES DUE 1060 Eagle St 1,240.75 03/31/2017 24.82 1,265.57 \$1,240.75

Santoff Robert M 1060 Eagle St Arcade, NY 14009



* For Fiscal Year 01/01/2017 to 12/31/2017

* Warrant Date 01/01/2017

Bill No. Sequence No.

001070

1092 Page No. 1 of 1

MAKE CHECKS PAYABLE TO:

Freedom Tax Collector 1188 Eagle Street POB 89 Sandusky, NY 14133

716-492-0961 ext 1

TO PAY IN PERSON

Sat 9:00AM - Noon

1188 Eagle St Mon 9:00AM-1PM Wed noon-3PM (Jan only) Thurs 12-3PM (Jan only) & 6-8 Fri 9:00AM-1PM

Sargent Joseph P Jr. Sargent Susan Merrill 540 Norton Ln Arnold, MD 21012

SWIS S/B/L ADDRESS & LEGAL DESCRIPTION & CK DIGIT

044200 14.005-1-20 Address: 11473 Rte 98 Town of: Freedom

Yorkshire/pioneer School:

NYS Tax & Finance School District Code:

180,400

100.00

180,400

280 - Res Multiple Roll Sect. 1 Parcel Acreage: 1.90

Account No.

Bank Code

Estimated State Aid:

CNTY 21,300,484

TOWN 92,000

PROPERTY TAXPAYER'S BILL OF RIGHTS

The Total Assessed Value of this property is:

The Uniform Percentage of Value used to establish assessments in your municipality was: The assessor estimates the Full Market Value of this property as of July 1, 2015 was:

If you feel your assessment is too high, you have the right to seek a reduction in the future. For further information, please talk to your assessor or go to www.cattco.org/real_property. Please note that the period for filing complaints

on the above assessment has passed.

For more information, call your assessor at 716/492-0961

Value Tax Purpose Full Value Estimate Value Exemption Exemption Tax Purpose Full Value Estimate

PROPERTY TAX	<u>ES</u>		% Change From	Taxable Assessed Value or Units	Rates per \$1000		
Taxing Purpose		Total Tax Levy	Prior Year		or per Unit	Tax Amount	
County Tax - 2017		54,596,538	2.2	180,400.00	12.854959	2,319.03	
Town Tax - 2017		486,474	0.5	180,400.00	4.152014	749.02	
Arcade Fire	TOTAL	45,669	-13.8	180,400.00	.542396	97.85	
Light	TOTAL	2,500	0.0	180,400.00	.249813	45.07	
If 65 or over, and this is your primary residence, you may be							
eligible for a Sr. Citizen exemption. You must apply by 3/1.							

Property description(s): 38 06 03

Ff 170.00

Penalty/Interest	<u>Amount</u>	Total Due
0.00	3,210.97	3,210.97
32.11	3,210.97	3,243.08
64.22	3,210.97	3,275.19
	0.00 32.11	0.00 3,210.97 32.11 3,210.97

TOTAL TAXES DUE

64.22

\$3,210.97

\$3,210.97

Apply For Third Party Notification By: 12/15/2017

3,275.19

CHECK BOX [] AND RETURN ENTIRE BILL FOR RECEIPT

Bill No. 2017 TOWN & COUNTY TAXES 001070 044200 RECEIVER'S STUB 14.005-1-20 Town of: Freedom Pay By: 01/31/2017 **Bank Code** 0.00 3.210.97 3.210.97 School: Yorkshire/pioneer 02/28/2017 32.11 3,210.97 3,243.08 Property Address: 11473 Rte 98 TOTAL TAXES DUE

03/31/2017

Sargent Joseph P Jr. Sargent Susan Merrill 540 Norton Ln Arnold, MD 21012



3,210.97

* For Fiscal Year 01/01/2017 to 12/31/2017

* Warrant Date 01/01/2017

Bill No. Sequence No.

001071

Page No.

1093

1 of 1

MAKE CHECKS PAYABLE TO:

Freedom Tax Collector 1188 Eagle Street POB 89 Sandusky, NY 14133

716-492-0961 ext 1

TO PAY IN PERSON

1188 Eagle St Mon 9:00AM-1PM Wed noon-3PM (Jan only) Thurs 12-3PM (Jan only) & 6-8 Fri 9:00AM-1PM

Sat 9:00AM - Noon

Saunders Jov S Saunders Carlton C 11828 Rte. 98 Freedom, NY 14065

SWIS S/B/L ADDRESS & LEGAL DESCRIPTION & CK DIGIT

6.003-1-5 044200 Address: 11828 Rte 98 Town of: Freedom

School: Yorkshire/pioneer

NYS Tax & Finance School District Code:

158,200

100.00

158,200

240 - Rural res Roll Sect. 1 20.92

Parcel Acreage: Account No. 0522

Estimated State Aid:

Bank Code

CNTY 21,300,484

TOWN 92,000

PROPERTY TAXPAYER'S BILL OF RIGHTS

The Total Assessed Value of this property is:

The Uniform Percentage of Value used to establish assessments in your municipality was: The assessor estimates the Full Market Value of this property as of July 1, 2015 was:

If you feel your assessment is too high, you have the right to seek a reduction in the future. For further information,

please talk to your assessor or go to www.cattco.org/real_property. Please note that the period for filing complaints

on the above assessment has passed.

For more information, call your assessor at 716/492-0961

Value Tax Purpose Full Value Estimate Value Exemption Exemption Tax Purpose Full Value Estimate

PROPERTY TAXES Taxing Purpose		Total Tax Levy	% Change From <u>Prior Year</u>	Taxable Assessed Value or Units	Rates per \$1000 or per Unit	Tax Amount	
County Tax - 2017		54,596,538	2.2	158,200.00	12.854959	2,033.65	
Town Tax - 2017		486,474	0.5	158,200.00	4.152014	656.85	
Arcade Fire	TOTAL	45,669	-13.8	158,200.00	.542396	85.81	
If 65 or over, and this is your primary residence, you may be							
eligible for a Sr. Citizen exemption. You must apply by 3/1.							

Property description(s): 08 06 04

<u>Penalty/Interest</u>	<u>Amount</u>	<u> 1 otai Due</u>
0.00	2,776.31	2,776.31
27.76	2,776.31	2,804.07
55.53	2,776.31	2,831.84
	0.00 27.76	0.00 2,776.31 27.76 2,776.31

TOTAL TAXES DUE

55.53

\$2,776.31

001071

6.003-1-5

\$2,776.31

Apply For Third Party Notification By: 12/15/2017

2,831.84

CHECK BOX [] AND RETURN ENTIRE BILL FOR RECEIPT

Bill No. 2017 TOWN & COUNTY TAXES RECEIVER'S STUB 044200 Town of: Freedom Pay By: 01/31/2017 **Bank Code** 0.00 2,776.31 2,776.31 School: Yorkshire/pioneer 02/28/2017 27.76 2,776.31 2,804.07 Property Address: 11828 Rte 98 TOTAL TAXES DUE

03/31/2017

Saunders Joy S Saunders Carlton C 11828 Rte. 98 Freedom, NY 14065



2,776.31

* For Fiscal Year 01/01/2017 to 12/31/2017

* Warrant Date 01/01/2017

Bill No. Sequence No.

001072 1094

Page No. 1 of 1

MAKE CHECKS PAYABLE TO:

Freedom Tax Collector 1188 Eagle Street POB 89 Sandusky, NY 14133

716-492-0961 ext 1

TO PAY IN PERSON

1188 Eagle St Mon 9:00AM-1PM Wed noon-3PM (Jan only) Thurs 12-3PM (Jan only) & 6-8

Fri 9:00AM-1PM Sat 9:00AM - Noon

Savage Paul Sr Savage Dolores PO Box 135 Freedom, NY 14065 SWIS S/B/L ADDRESS & LEGAL DESCRIPTION & CK DIGIT

23.002-2-3.2 044200 Address: 10220 Osmun Rd

Town of: Freedom Cuba-Rush Cent School:

NYS Tax & Finance School District Code:

47,900

100.00

47,900

271 - Mfg housings Roll Sect. 1 **Parcel Dimensions:**

360.00 X 163.00

Account No. 1130

Bank Code

Estimated State Aid:

CNTY 21,300,484

TOWN 92,000

PROPERTY TAXPAYER'S BILL OF RIGHTS

The Total Assessed Value of this property is:

The Uniform Percentage of Value used to establish assessments in your municipality was: The assessor estimates the Full Market Value of this property as of July 1, 2015 was:

If you feel your assessment is too high, you have the right to seek a reduction in the future. For further information, please talk to your assessor or go to www.cattco.org/real_property. Please note that the period for filing complaints

on the above assessment has passed.

Value Tax Purpose Full Value Estimate Value Exemption Exemption Tax Purpose Full Value Estimate

PROPERTY TAXES	<u>S</u>		% Change From	Taxable Assessed Value or Units	Rates per \$1000			
Taxing Purpose		Total Tax Levy	Prior Year	Tunus 1255esseu (unue 62 emis	or per Unit	Tax Amount		
County Tax - 2017		54,596,538	2.2	47,900.00	12.854959	615.75		
Town Tax - 2017		486,474	0.5	47,900.00	4.152014	198.88		
Famersville Fire	TOTAL	18,920	-6.8	47,900.00	.922197	44.17		
If 65 or over, and this is your primary residence, you may be								
eligible for a Sr. Citiz	eligible for a Sr. Citizen exemption. You must apply by 3/1.							

Property description(s): 17 06 03 L/p 915-1197 PENALTY SCHEDULE Penalty/Interest Amount Due By: 01/31/2017 0.00

Freedom

Cuba-Rush Cent

10220 Osmun Rd

For more information, call your assessor at 716/492-0961

858.80 02/28/2017 858.80 8.59 03/31/2017 17.18 858.80 TOTAL TAXES DUE

\$858.80

Apply For Third Party Notification By: 12/15/2017

CHECK BOX [] AND RETURN ENTIRE BILL FOR RECEIPT

2017 TOWN & COUNTY TAXES RECEIVER'S STUB

Pay By: 01/31/2017

02/28/2017

03/31/2017

Total Due

858.80

867.39

875.98

0.00 858.80 8.59 858.80 17.18 858.80 Bill No. 044200 23.002-2-3.2

867.39

875.98

001072

Bank Code 858.80

TOTAL TAXES DUE

\$858.80

Savage Paul Sr Savage Dolores PO Box 135 Freedom, NY 14065

Town of:

School:

Property Address:



* For Fiscal Year 01/01/2017 to 12/31/2017

* Warrant Date 01/01/2017

Bill No. Sequence No.

001073 1095

Page No. 1 of 1

MAKE CHECKS PAYABLE TO:

Freedom Tax Collector 1188 Eagle Street POB 89 Sandusky, NY 14133

716-492-0961 ext 1

TO PAY IN PERSON

1188 Eagle St Mon 9:00AM-1PM Wed noon-3PM (Jan only) Thurs 12-3PM (Jan only) & 6-8

Fri 9:00AM-1PM Sat 9:00AM - Noon

Savage Paul Sr Savage Dolores 10200 Osmun Rd PO Box 135 Freedom, NY 14065

SWIS S/B/L ADDRESS & LEGAL DESCRIPTION & CK DIGIT

23.002-2-3.3 044200 Address: 10200 Osmun Rd Town of: Freedom

Yorkshire/pioneer School:

NYS Tax & Finance School District Code:

39,100

270 - Mfg housing Roll Sect. 1 1.25

Parcel Acreage: Account No.

Bank Code

Estimated State Aid:

CNTY 21,300,484

TOWN 92,000

PROPERTY TAXPAYER'S BILL OF RIGHTS The Total Assessed Value of this property is:

The Uniform Percentage of Value used to establish assessments in your municipality was: 100.00 The assessor estimates the Full Market Value of this property as of July 1, 2015 was: 39,100

If you feel your assessment is too high, you have the right to seek a reduction in the future. For further information, please talk to your assessor or go to www.cattco.org/real_property. Please note that the period for filing complaints on the above assessment has passed.

Value Tax Purpose Full Value Estimate Value Exemption Exemption Tax Purpose Full Value Estimate

PROPERTY TAXE	<u>S</u>		% Change From	Taxable Assessed Value or Units	Rates per \$1000			
Taxing Purpose		Total Tax Levy	Prior Year	Tunuse Tablessed Value of Chills	or per Unit	Tax Amount		
County Tax - 2017		54,596,538	2.2	39,100.00	12.854959	502.63		
Town Tax - 2017		486,474	0.5	39,100.00	4.152014	162.34		
Famersville Fire	TOTAL	18,920	-6.8	39,100.00	.922197	36.06		
If 65 or over, and this is your primary residence, you may be								
eligible for a Sr. Citizen exemption. You must apply by 3/1.								
For more information	For more information, call your assessor at 716/492-0961							

Property description(s): 09/17 06 03

PENALT	Y SCHEDULE	Penaity/Interest	<u>Amount</u>	Total Due
Due By:	01/31/2017	0.00	701.03	701.03
	02/28/2017	7.01	701.03	708.04
	03/31/2017	14.02	701.03	715.05

TOTAL TAXES DUE

\$701.03

Apply For Third Party Notification By: 12/15/2017

CHECK BOX [] AND RETURN ENTIRE BILL FOR RECEIPT

Bill No. 001073 2017 TOWN & COUNTY TAXES 044200 23.002-2-3.3 RECEIVER'S STUB Town of: Freedom 701.03 Bank Code Pay By: 01/31/2017 0.00 701.03 School: Yorkshire/pioneer 02/28/2017 7.01 701.03 708.04 Property Address: 10200 Osmun Rd TOTAL TAXES DUE 03/31/2017 14.02 701.03 715.05 \$701.03

Savage Paul Sr Savage Dolores 10200 Osmun Rd PO Box 135 Freedom, NY 14065



* For Fiscal Year 01/01/2017 to 12/31/2017

* Warrant Date 01/01/2017

Bill No. Sequence No.

001074 1096

nence No. 1096 Page No. 1 of 1

MAKE CHECKS PAYABLE TO:

Freedom Tax Collector 1188 Eagle Street POB 89 Sandusky, NY 14133

716-492-0961 ext 1

TO PAY IN PERSON

1188 Eagle St Mon 9:00AM-1PM Wed noon-3PM (Jan only) Thurs 12-3PM (Jan only) & 6-8 Fri 9:00AM-1PM

Sat 9:00AM - Noon

SWIS S/B/L ADDRESS & LEGAL DESCRIPTION & CK DIGIT 044200 6.003-1-28

044200 6.003-1-28 Address: 11791 Rte 98 **Town of:** Freedom

School: Yorkshire/pioneer

NYS Tax & Finance School District Code: 210 - 1 Family Res Roll Sect. 1

108,900

100.00

108,900

Parcel Dimensions: 245.00 X 167.00

Account No. 0585 **Bank Code** 017

Estimated State Aid:

CNTY 21,300,484

TOWN 92,000

PROPERTY TAXPAYER'S BILL OF RIGHTS

Sawicki Matthew S

Freedom, NY 14065

Sawicki Shelby A 11791 Rte 98

The Total Assessed Value of this property is:

The **Uniform Percentage of Value** used to establish assessments in your municipality was:

The assessor estimates the **Full Market Value** of this property **as of July 1, 2015 was:**

If you feel your assessment is too high, you have the right to seek a reduction in the future. For further information, please talk to your assessor or go to www.cattco.org/real_property. Please note that the period for filing complaints on the above assessment has passed.

Exemption Value Tax Purpose Full Value Estimate Exemption Value Tax Purpose Full Value Estimate

PROPERTY TAXES		m . 1m . r	% Change From	Taxable Assessed Value or Units	Rates per \$1000	T
Taxing Purpose		Total Tax Levy	Prior Year		<u>or per Unit</u>	Tax Amount
County Tax - 2017		54,596,538	2.2	108,900.00	12.854959	1,399.91
Town Tax - 2017		486,474	0.5	108,900.00	4.152014	452.15
Arcade Fire	TOTAL	45,669	-13.8	108,900.00	.542396	59.07
If 65 or over, and this is your primary residence, you may be						
eligible for a Sr. Citizen exemption. You must apply by 3/1.						

Property description(s): 07 06 04 Life Use

For more information, call your assessor at 716/492-0961

PENALTY SCHEDULE	Penalty/Interest	Amount	Total Due	
Due By: 01/31/2017	0.00	1,911.13	1,911.13	
02/28/2017	19.11	1,911.13	1,930.24	
03/31/2017	38.22	1,911.13	1,949.35	

TOTAL TAXES DUE

\$1,911.13

Apply For Third Party Notification By: 12/15/2017

Taxes paid by _____CA CH

CHECK BOX [] AND RETURN ENTIRE BILL FOR RECEIPT

Bill No. 001074 2017 TOWN & COUNTY TAXES 044200 RECEIVER'S STUB 6.003-1-28 Town of: Freedom Pay By: 01/31/2017 Bank Code 017 0.00 1.911.13 1.911.13 School: Yorkshire/pioneer 02/28/2017 19.11 1,911.13 1,930.24 Property Address: 11791 Rte 98 TOTAL TAXES DUE 03/31/2017 38.22 1,911.13 1,949.35 \$1,911.13

Sawicki Matthew S Sawicki Shelby A 11791 Rte 98 Freedom, NY 14065



* For Fiscal Year 01/01/2017 to 12/31/2017

* Warrant Date 01/01/2017

Bill No. Sequence No.

Page No.

001075

1097 1 of 1

MAKE CHECKS PAYABLE TO:

Freedom Tax Collector 1188 Eagle Street POB 89 Sandusky, NY 14133

716-492-0961 ext 1

TO PAY IN PERSON 1188 Eagle St Mon 9:00AM-1PM Wed noon-3PM (Jan only) Thurs 12-3PM (Jan only) & 6-8

Fri 9:00AM-1PM Sat 9:00AM - Noon

Sawyer Frank G Sawyer Patti A

11248 Brown School House Freedom, NY 14065

SWIS S/B/L ADDRESS & LEGAL DESCRIPTION & CK DIGIT

13.002-1-20.2 044200

Address: 11248 Brown School House Rd

Town of: Freedom

School: Yorkshire/pioneer

NYS Tax & Finance School District Code:

210 - 1 Family Res Roll Sect. 1

Parcel Dimensions: 220.00 X 120.00

98,900

100.00

98,900

Account No.

Bank Code

Estimated State Aid:

CNTY 21,300,484

TOWN 92,000

PROPERTY TAXPAYER'S BILL OF RIGHTS

The Total Assessed Value of this property is:

For more information, call your assessor at 716/492-0961

The Uniform Percentage of Value used to establish assessments in your municipality was: The assessor estimates the Full Market Value of this property as of July 1, 2015 was:

If you feel your assessment is too high, you have the right to seek a reduction in the future. For further information, please talk to your assessor or go to www.cattco.org/real_property. Please note that the period for filing complaints on the above assessment has passed.

Value Tax Purpose Full Value Estimate Value Exemption Exemption Tax Purpose Full Value Estimate Cw_15_vet/ 12,000 COUNTY 12,000

PROPERTY TAX Taxing Purpose		Total Tax Levy	% Change From <u>Prior Year</u>	Taxable Assessed Value or Units	Rates per \$1000 or per Unit	Tax Amount	
County Tax - 2017	7	54,596,538	2.2	86,900.00	12.854959	1,117.10	
Town Tax - 2017		486,474	0.5	98,900.00	4.152014	410.63	
Arcade Fire	TOTAL	45,669	-13.8	98,900.00	.542396	53.64	
If 65 or over, and this is your primary residence, you may be							
eligible for a Sr. C	eligible for a Sr. Citizen exemption. You must apply by 3/1						

Property description(s): 13 06 04

PENALTY SCHEDULE	renaity/interest	Amount	<u> 1 otai Due</u>
Due By: 01/31/2017	0.00	1,581.37	1,581.37
02/28/2017	15.81	1,581.37	1,597.18
03/31/2017	31.63	1,581.37	1,613.00

TOTAL TAXES DUE

\$1,581.37

Apply For Third Party Notification By: 12/15/2017

CHECK BOX [] AND RETURN ENTIRE BILL FOR RECEIPT

Bill No. 001075 2017 TOWN & COUNTY TAXES 044200 13.002-1-20.2 RECEIVER'S STUB Town of: Freedom Pay By: 01/31/2017 **Bank Code** 0.00 1.581.37 1.581.37 School: Yorkshire/pioneer 02/28/2017 15.81 1,581.37 1,597.18 Property Address: 11248 Brown School House Rd TOTAL TAXES DUE 03/31/2017 1,581.37 1,613.00 31.63 \$1,581.37

Sawyer Frank G Sawyer Patti A 11248 Brown School House Freedom, NY 14065



* For Fiscal Year 01/01/2017 to 12/31/2017

* Warrant Date 01/01/2017

Bill No. Sequence No.

001076

Page No.

1098 1 of 1

MAKE CHECKS PAYABLE TO:

Freedom Tax Collector 1188 Eagle Street POB 89 Sandusky, NY 14133

716-492-0961 ext 1

TO PAY IN PERSON

1188 Eagle St Mon 9:00AM-1PM Wed noon-3PM (Jan only) Thurs 12-3PM (Jan only) & 6-8

Fri 9:00AM-1PM Sat 9:00AM - Noon

Scarantino Francis G 7993 Feddick Rd Hamburg, NY 14075 SWIS S/B/L ADDRESS & LEGAL DESCRIPTION & CK DIGIT

14.004-1-18.8 044200 Address: 93 Baird Rd Town of: Freedom Cuba-Rush Cent School:

NYS Tax & Finance School District Code:

122,000

100.00

122,000

240 - Rural res 16.05 Roll Sect. 1

Parcel Acreage: Account No.

Bank Code

Estimated State Aid:

CNTY 21,300,484 TOWN 92,000

PROPERTY TAXPAYER'S BILL OF RIGHTS

The Total Assessed Value of this property is:

The Uniform Percentage of Value used to establish assessments in your municipality was:

The assessor estimates the Full Market Value of this property as of July 1, 2015 was:

If you feel your assessment is too high, you have the right to seek a reduction in the future. For further information, please talk to your assessor or go to www.cattco.org/real_property. Please note that the period for filing complaints

on the above assessment has passed.

For more information, call your assessor at 716/492-0961

Value Tax Purpose Full Value Estimate Value Exemption Exemption Tax Purpose Full Value Estimate

PROPERTY TAXE	<u>S</u>		% Change From	Taxable Assessed Value or Units	Rates per \$1000	
Taxing Purpose		Total Tax Levy	Prior Year		or per Unit	Tax Amount
County Tax - 2017		54,596,538	2.2	122,000.00	12.854959	1,568.31
Town Tax - 2017		486,474	0.5	122,000.00	4.152014	506.55
Arcade Fire	TOTAL	45,669	-13.8	122,000.00	.542396	66.17
If 65 or over, and this is your primary residence, you may be						
eligible for a Sr. Citizen exemption. You must apply by 3/1.						

Property description(s): 03 06 03

Penalty/Interest	<u>Amount</u>	Total Due
0.00	2,141.03	2,141.03
21.41	2,141.03	2,162.44
42.82	2,141.03	2,183.85
	21.41	0.00 2,141.03 21.41 2,141.03

TOTAL TAXES DUE

\$2,141.03

Apply For Third Party Notification By: 12/15/2017

CHECK BOX [] AND RETURN ENTIRE BILL FOR RECEIPT

Bill No. 001076 2017 TOWN & COUNTY TAXES 044200 14.004-1-18.8 RECEIVER'S STUB Freedom Town of: Pay By: 01/31/2017 **Bank Code** 0.00 2.141.03 2.141.03 School: Cuba-Rush Cent 02/28/2017 21.41 2,141.03 2,162.44 Property Address: 93 Baird Rd TOTAL TAXES DUE 03/31/2017 42.82 2,141.03 2,183.85 \$2,141.03

Scarantino Francis G 7993 Feddick Rd Hamburg, NY 14075



* For Fiscal Year 01/01/2017 to 12/31/2017

* Warrant Date 01/01/2017

Bill No. Sequence No.

001077

Page No. 1 of 1

1099

MAKE CHECKS PAYABLE TO:

Freedom Tax Collector 1188 Eagle Street POB 89 Sandusky, NY 14133

716-492-0961 ext 1

TO PAY IN PERSON

1188 Eagle St Mon 9:00AM-1PM Wed noon-3PM (Jan only) Thurs 12-3PM (Jan only) & 6-8 Fri 9:00AM-1PM

Sat 9:00AM - Noon

Schentag Jerome J 100 Crosby Blvd Eggertsville, NY 14226

SWIS S/B/L ADDRESS & LEGAL DESCRIPTION & CK DIGIT

6.004-1-19 044200 Address: Scotch Rd Town of: Freedom

Yorkshire/pioneer School:

NYS Tax & Finance School District Code:

314 - Rural vac<10 Roll Sect. 1 Parcel Acreage: 1.09

Account No.

Bank Code

CNTY 21,300,484 **Estimated State Aid:** 6,200

100.00

6,200

TOWN 92,000

PROPERTY TAXPAYER'S BILL OF RIGHTS

The Total Assessed Value of this property is:

The Uniform Percentage of Value used to establish assessments in your municipality was: The assessor estimates the Full Market Value of this property as of July 1, 2015 was:

If you feel your assessment is too high, you have the right to seek a reduction in the future. For further information, please talk to your assessor or go to www.cattco.org/real_property. Please note that the period for filing complaints

on the above assessment has passed.

Value Tax Purpose Full Value Estimate Value Exemption Exemption Tax Purpose Full Value Estimate

PROPERTY TAXES			% Change From	Taxable Assessed Value or Units	Rates per \$1000	
Taxing Purpose		Total Tax Levy	Prior Year		or per Unit	Tax Amount
County Tax - 2017		54,596,538	2.2	6,200.00	12.854959	79.70
Town Tax - 2017		486,474	0.5	6,200.00	4.152014	25.74
Arcade Fire	TOTAL	45,669	-13.8	6,200.00	.542396	3.36
If 65 or over, and this is	your primary	residence, you may be				
eligible for a Sr. Citizen exemption. You must apply by 3/1.						
For more information, call your assessor at 716/492-0961						

Property description(s): 07 06 03 Blooming Hill Sd Lot 15

PENALTY SCHEDULE	Penalty/Interest	<u>Amount</u>	Total Due
Due By: 01/31/2017	0.00	108.80	108.80
02/28/2017	1.09	108.80	109.89
03/31/2017	2.18	108.80	110.98

TOTAL TAXES DUE

2.18

\$108.80

001077

\$108.80

6.004-1-19

044200

TOTAL TAXES DUE

Apply For Third Party Notification By: 12/15/2017

110.98

CHECK BOX [] AND RETURN ENTIRE BILL FOR RECEIPT

Bill No. 2017 TOWN & COUNTY TAXES RECEIVER'S STUB Town of: Freedom Pay By: 01/31/2017 **Bank Code** 0.00 108.80 108.80 School: Yorkshire/pioneer 02/28/2017 1.09 108.80 109.89 Property Address: Scotch Rd

03/31/2017

Schentag Jerome J 100 Crosby Blvd Eggertsville, NY 14226

108.80

* For Fiscal Year 01/01/2017 to 12/31/2017

* Warrant Date 01/01/2017

Bill No. Sequence No.

001078 1100 1 of 1

Page No.

MAKE CHECKS PAYABLE TO:

Freedom Tax Collector

Sandusky, NY 14133

716-492-0961 ext 1

1188 Eagle Street POB 89

TO PAY IN PERSON

1188 Eagle St Mon 9:00AM-1PM Wed noon-3PM (Jan only)

Thurs 12-3PM (Jan only) & 6-8

Fri 9:00AM-1PM Sat 9:00AM - Noon

SCHMEELKE KEITH H. 4109 Woodard Rd Delevan, NY 14042

SWIS S/B/L ADDRESS & LEGAL DESCRIPTION & CK DIGIT

6.003-2-39 044200 Address: 11629 Rte 98 Town of: Freedom

School: Yorkshire/pioneer

NYS Tax & Finance School District Code:

123,600

210 - 1 Family Res Roll Sect. 1 Parcel Acreage: 2.65

Account No.

Bank Code

Estimated State Aid:

CNTY 21,300,484

TOWN 92,000

PROPERTY TAXPAYER'S BILL OF RIGHTS

The Total Assessed Value of this property is:

The Uniform Percentage of Value used to establish assessments in your municipality was: 100.00 The assessor estimates the Full Market Value of this property as of July 1, 2015 was: 123,600

If you feel your assessment is too high, you have the right to seek a reduction in the future. For further information, please talk to your assessor or go to www.cattco.org/real_property. Please note that the period for filing complaints

on the above assessment has passed.

on the above asse	ssment nas passeu.					
Exemption	Value Tax Purpose	Full Value Estimate	<u>Exemption</u>	<u>Value</u>	Tax Purpose	Full Value Estimate

PROPERTY TAX	<u>ES</u>		% Change From	Taxable Assessed Value or Units	Rates per \$1000			
Taxing Purpose		Total Tax Levy	Prior Year		or per Unit	Tax Amount		
County Tax - 2017		54,596,538	2.2	123,600.00	12.854959	1,588.87		
Town Tax - 2017		486,474	0.5	123,600.00	4.152014	513.19		
Arcade Fire	TOTAL	45,669	-13.8	123,600.00	.542396	67.04		
Light	TOTAL	2,500	0.0	123,600.00	.249813	30.88		
If 65 or over, and this is your primary residence, you may be								
eligible for a Sr. Ci	eligible for a Sr. Citizen exemption. You must apply by 3/1.							
For more informati	For more information, call your assessor at 716/492-0961							

Property description(s): 07 06 03

PENALTY SCHEDULE	Penaity/Interest	Amount	<u> 1 otai Due</u>	T
Due By: 01/31/2017	0.00	2,199.98	2,199.98	T
02/28/2017	22.00	2,199.98	2,221.98	
03/31/2017	44.00	2,199.98	2,243.98	

OTAL TAXES DUE

\$2,199.98

001078

6.003-2-39

Apply For Third Party Notification By: 12/15/2017

Yorkshire/pioneer

11629 Rte 98

CHECK BOX [] AND RETURN ENTIRE BILL FOR RECEIPT

2017 TOWN & COUNTY TAXES RECEIVER'S STUB Freedom

Pay By: 01/31/2017 0.00 2.199.98 2.199.98 02/28/2017 22.00 2,199.98

2,221.98 TOTAL TAXES DUE 03/31/2017 44.00 2,199.98 2,243.98

\$2,199.98

Bill No.

Bank Code

044200

SCHMEELKE KEITH H. 4109 Woodard Rd Delevan, NY 14042

Town of:

School:

Property Address:



* For Fiscal Year 01/01/2017 to 12/31/2017

* Warrant Date 01/01/2017

Bill No. Sequence No.

001079 1101

Page No. 1 of 1

MAKE CHECKS PAYABLE TO:

Freedom Tax Collector 1188 Eagle Street POB 89 Sandusky, NY 14133

716-492-0961 ext 1

TO PAY IN PERSON

1188 Eagle St Mon 9:00AM-1PM Wed noon-3PM (Jan only) Thurs 12-3PM (Jan only) & 6-8 Fri 9:00AM-1PM

Sat 9:00AM - Noon

Schmidt Alicia M 782 Hughes St. Arcade, NY 14009

SWIS S/B/L ADDRESS & LEGAL DESCRIPTION & CK DIGIT

6.004-1-48.3 044200 Address: 782 Hughes Rd Town of: Freedom

School: Yorkshire/pioneer

NYS Tax & Finance School District Code:

144,000

100.00

144,000

210 - 1 Family Res Roll Sect. 1

Parcel Acreage: 3.75 Account No. 0966 **Bank Code** 017

Estimated State Aid:

CNTY 21,300,484

TOWN 92,000

PROPERTY TAXPAYER'S BILL OF RIGHTS

The Total Assessed Value of this property is:

The Uniform Percentage of Value used to establish assessments in your municipality was: The assessor estimates the Full Market Value of this property as of July 1, 2015 was:

If you feel your assessment is too high, you have the right to seek a reduction in the future. For further information, please talk to your assessor or go to www.cattco.org/real_property. Please note that the period for filing complaints on the above assessment has passed.

Value Tax Purpose Full Value Estimate Value Exemption Exemption Tax Purpose Full Value Estimate

PROPERTY TAXE	E <u>S</u>		% Change From	Taxable Assessed Value or Units	Rates per \$1000	
Taxing Purpose		Total Tax Levy	Prior Year	Tunuse Tablessed Value of Chills	or per Unit	Tax Amount
County Tax - 2017		54,596,538	2.2	144,000.00	12.854959	1,851.11
Town Tax - 2017		486,474	0.5	144,000.00	4.152014	597.89
Arcade Fire	TOTAL	45,669	-13.8	144,000.00	.542396	78.11
If 65 or over, and this is your primary residence, you may be						
eligible for a Sr. Citizen exemption. You must apply by 3/1.						
For more information, call your assessor at 716/492-0961						

Property description(s): 23 06 03

EDULE <u>renaity/into</u>	erest Amount	10tal Due
0.0	0 2,527.1	2,527.11
017 25.2	7 2,527.1	1 2,552.38
017 50.5	4 2,527.1	1 2,577.65
	0.0 0.0 0.17 0.17 25.2	017 0.00 2,527.11 017 25.27 2,527.11

TOTAL TAXES DUE

\$2,527.11

Apply For Third Party Notification By: 12/15/2017

CHECK BOX [] AND RETURN ENTIRE BILL FOR RECEIPT

Bill No. 001079 2017 TOWN & COUNTY TAXES 044200 6.004-1-48.3 RECEIVER'S STUB Town of: Freedom Pay By: 01/31/2017 Bank Code 017 0.00 2,527.11 2,527.11 School: Yorkshire/pioneer 02/28/2017 25.27 2,527.11 2,552.38 Property Address: TOTAL TAXES DUE 782 Hughes Rd 03/31/2017 50.54 2,527.11 2,577.65 \$2,527.11

Schmidt Alicia M 782 Hughes St. Arcade, NY 14009



* For Fiscal Year 01/01/2017 to 12/31/2017

* Warrant Date 01/01/2017

Bill No. Sequence No.

001080 1102

nence No. 1102 Page No. 1 of 1

MAKE CHECKS PAYABLE TO:

Freedom Tax Collector 1188 Eagle Street POB 89 Sandusky, NY 14133

716-492-0961 ext 1

TO PAY IN PERSON

1188 Eagle St Mon 9:00AM-1PM Wed noon-3PM (Jan only) Thurs 12-3PM (Jan only) & 6-8

Fri 9:00AM-1PM Sat 9:00AM - Noon

Schmidt Eric Schmidt Bruce 181 Clark St Kenmore, NY 14223

PROPERTY TAXPAYER'S BILL OF RIGHTS

For more information, call your assessor at 716/492-0961

SWIS S/B/L ADDRESS & LEGAL DESCRIPTION & CK DIGIT

044200 23.002-2-10.2 Address: 88 NYS Rte. 243 **Town of:** Freedom

School: Cuba-Rush Cent

NYS Tax & Finance School District Code:

121,100

260 - Seasonal res Roll Sect. 1

30.00

Parcel Acreage: Account No. 1512

Bank Code

Estimated State Aid: CNTY 21,300,484

TOWN 92,000

The Total Assessed Value of this property is:

The **Uniform Percentage of Value** used to establish assessments in your municipality was: 100.00
The assessor estimates the **Full Market Value** of this property **as of July 1, 2015 was:** 121,100

If you feel your assessment is too high, you have the right to seek a reduction in the future. For further information, please talk to your assessor or go to www.cattco.org/real_property. Please note that the period for filing complaints on the above assessment has passed.

<u>Exemption</u> <u>Value</u> <u>Tax Purpose</u> <u>Full Value Estimate</u> <u>Exemption</u> <u>Value</u> <u>Tax Purpose</u> <u>Full Value Estimate</u>

PROPERTY TAXES		% Change From	Taxable Assessed Value or Units	Rates per \$1000		
Taxing Purpose		Total Tax Levy	Prior Year		or per Unit	Tax Amount
County Tax - 2017		54,596,538	2.2	121,100.00	12.854959	1,556.74
Town Tax - 2017		486,474	0.5	121,100.00	4.152014	502.81
Famersville Fire	TOTAL	18,920	-6.8	121,100.00	.922197	111.68
If 65 or over, and this is your primary residence, you may be						
eligible for a Sr. Citizen exemption. You must apply by 3/1.						

PENALTY SCHEDULE	Penalty/Interest	Amount	Total Due	TOTAL TAVES DUE	¢2 171 22
Due By: 01/31/2017	0.00	2,171.23	2,171.23	TOTAL TAXES DUE	\$2,171.23
02/28/2017	21.71	2,171.23	2,192.94		
03/31/2017	13.12	2 171 23	2 214 65		

Apply For Third Party Notification By: 12/15/2017

Taxes paid by_____CA_CH

CHECK BOX [] AND RETURN ENTIRE BILL FOR RECEIPT

Bill No. 001080 2017 TOWN & COUNTY TAXES 044200 23.002-2-10.2 RECEIVER'S STUB Freedom Town of: Pay By: 01/31/2017 **Bank Code** 0.00 2.171.23 2.171.23 School: Cuba-Rush Cent 02/28/2017 21.71 2,171.23 2,192.94 Property Address: 88 NYS Rte. 243 TOTAL TAXES DUE 2,171.23 2,214.65 03/31/2017 43.42 \$2,171.23

Schmidt Eric Schmidt Bruce 181 Clark St Kenmore, NY 14223



* For Fiscal Year 01/01/2017 to 12/31/2017

* Warrant Date 01/01/2017

Bill No. Sequence No.

20.33

001081

1103

Page No. 1 of 1

MAKE CHECKS PAYABLE TO:

Freedom Tax Collector 1188 Eagle Street POB 89 Sandusky, NY 14133

716-492-0961 ext 1

TO PAY IN PERSON

Sat 9:00AM - Noon

1188 Eagle St Mon 9:00AM-1PM Wed noon-3PM (Jan only) Thurs 12-3PM (Jan only) & 6-8 Fri 9:00AM-1PM

Schmidt Eric Schmidt Bruce 181 Clark St Kenmore, NY 14223 SWIS S/B/L ADDRESS & LEGAL DESCRIPTION & CK DIGIT

23.002-2-10.3 044200 Address: 88 NYS Rte. 243

Town of: Freedom Cuba-Rush Cent School:

NYS Tax & Finance School District Code:

29,000

100.00

29,000

322 - Rural vac>10 Roll Sect. 1

Parcel Acreage: Account No.

Bank Code

Estimated State Aid:

CNTY 21,300,484

TOWN 92,000

PROPERTY TAXPAYER'S BILL OF RIGHTS

The Total Assessed Value of this property is:

The Uniform Percentage of Value used to establish assessments in your municipality was: The assessor estimates the Full Market Value of this property as of July 1, 2015 was:

If you feel your assessment is too high, you have the right to seek a reduction in the future. For further information, please talk to your assessor or go to www.cattco.org/real_property. Please note that the period for filing complaints on the above assessment has passed.

Value Tax Purpose Full Value Estimate Value Exemption Exemption Tax Purpose Full Value Estimate

PROPERTY TAXES Taxing Purpose	<u>1</u>	Total Tax Levy	% Change From Prior Year	Taxable Assessed Value or Units	Rates per \$1000 or per Unit	Tax Amount
Taxing Turpose		Total Tax Devy	11101 Icui		or per cint	1 da 2 mount
County Tax - 2017		54,596,538	2.2	29,000.00	12.854959	372.79
Town Tax - 2017		486,474	0.5	29,000.00	4.152014	120.41
Famersville Fire	TOTAL	18,920	-6.8	29,000.00	.922197	26.74
If 65 or over, and this	is your prima	ary residence, you may be				
eligible for a Sr. Citizen exemption. You must apply by 3/1.						
For more information,	call your ass	sessor at 716/492-0961				

PENALTY SCHEDULE	Penalty/Interest	Amount	Total Due	TOTAL TAXES DUE
Due By: 01/31/2017	0.00	519.94	519.94	TOTAL TAXES DUE
02/28/2017	5.20	519.94	525.14	
03/31/2017	10.40	519.94	530.34	

\$519.94

Apply For Third Party Notification By: 12/15/2017

CHECK BOX [] AND RETURN ENTIRE BILL FOR RECEIPT

Bill No. 001081 2017 TOWN & COUNTY TAXES 044200 23.002-2-10.3 RECEIVER'S STUB Freedom Town of: Pay By: 01/31/2017 **Bank Code** 0.00 519.94 519.94 School: Cuba-Rush Cent 02/28/2017 5.20 519.94 525.14 Property Address: 88 NYS Rte. 243 TOTAL TAXES DUE 03/31/2017 10.40 519.94 530.34 \$519.94

Schmidt Eric Schmidt Bruce 181 Clark St Kenmore, NY 14223



* For Fiscal Year 01/01/2017 to 12/31/2017

* Warrant Date 01/01/2017

Bill No. Sequence No.

001082

Page No.

1104 1 of 1

MAKE CHECKS PAYABLE TO:

Freedom Tax Collector 1188 Eagle Street POB 89 Sandusky, NY 14133

716-492-0961 ext 1

TO PAY IN PERSON

1188 Eagle St Mon 9:00AM-1PM Wed noon-3PM (Jan only) Thurs 12-3PM (Jan only) & 6-8

Fri 9:00AM-1PM Sat 9:00AM - Noon

Schultz Carol J 255 Parkside Ave Buffalo, NY 14214

SWIS S/B/L ADDRESS & LEGAL DESCRIPTION & CK DIGIT

6.004-1-23 044200 Address: Scotch Rd Town of: Freedom

Yorkshire/pioneer School:

NYS Tax & Finance School District Code:

312 - Vac w/imprv Roll Sect. 1 Parcel Acreage: 1.24

Account No.

Bank Code

Estimated State Aid:

10,000

100.00

10,000

CNTY 21,300,484

TOWN 92,000

PROPERTY TAXPAYER'S BILL OF RIGHTS

The Total Assessed Value of this property is:

The Uniform Percentage of Value used to establish assessments in your municipality was: The assessor estimates the Full Market Value of this property as of July 1, 2015 was:

If you feel your assessment is too high, you have the right to seek a reduction in the future. For further information, please talk to your assessor or go to www.cattco.org/real_property. Please note that the period for filing complaints on the above assessment has passed.

Value Tax Purpose Full Value Estimate Value Exemption Exemption Tax Purpose Full Value Estimate

PROPERTY TAXE	E <u>S</u>		% Change From	Taxable Assessed Value or Units	Rates per \$1000		
Taxing Purpose		Total Tax Levy	Prior Year	Tunuse Tablessed Value of Chills	or per Unit	Tax Amount	
County Tax - 2017		54,596,538	2.2	10,000.00	12.854959	128.55	
Town Tax - 2017		486,474	0.5	10,000.00	4.152014	41.52	
Arcade Fire	TOTAL	45,669	-13.8	10,000.00	.542396	5.42	
If 65 or over, and the	If 65 or over, and this is your primary residence, you may be						
eligible for a Sr. Citizen exemption. You must apply by 3/1.							
For more informatio	n, call your asse	essor at 716/492-0961					

Property description(s): 07 06 03 Blooming Hill Sd Lot 41

PENALTY SCHEDULE	Penalty/Interest	Amount	Total Due
Due By: 01/31/2017	0.00	175.49	175.49
02/28/2017	1.75	175.49	177.24
03/31/2017	3.51	175.49	179.00

TOTAL TAXES DUE

\$175.49

Apply For Third Party Notification By: 12/15/2017

CHECK BOX [] AND RETURN ENTIRE BILL FOR RECEIPT

Bill No. 001082 2017 TOWN & COUNTY TAXES 044200 RECEIVER'S STUB 6.004-1-23 Town of: Freedom Pay By: 01/31/2017 **Bank Code** 0.00 175.49 175.49 School: Yorkshire/pioneer 02/28/2017 1.75 175.49 177.24 Property Address: TOTAL TAXES DUE Scotch Rd 03/31/2017 3.51 175.49 179.00 \$175.49

Schultz Carol J 255 Parkside Ave Buffalo, NY 14214



* For Fiscal Year 01/01/2017 to 12/31/2017

* Warrant Date 01/01/2017

Bill No. Sequence No.

001083

Page No.

1105 1 of 1

MAKE CHECKS PAYABLE TO:

Freedom Tax Collector 1188 Eagle Street POB 89 Sandusky, NY 14133

716-492-0961 ext 1

TO PAY IN PERSON

Sat 9:00AM - Noon

1188 Eagle St Mon 9:00AM-1PM Wed noon-3PM (Jan only) Thurs 12-3PM (Jan only) & 6-8 Fri 9:00AM-1PM

Schuster Roberta 11611 Nys Rte 98 Freedom, NY 14065

SWIS S/B/L ADDRESS & LEGAL DESCRIPTION & CK DIGIT

6.003-2-37.2 044200 Address: 11611 Rte 98 Town of: Freedom

School: Yorkshire/pioneer

NYS Tax & Finance School District Code:

210 - 1 Family Res Roll Sect. 1 Parcel Acreage: 1.10

88,700

100.00

88,700

Account No. 0743 **Bank Code** 017

Estimated State Aid:

CNTY 21,300,484

TOWN 92,000

PROPERTY TAXPAYER'S BILL OF RIGHTS

For more information, call your assessor at 716/492-0961

The Total Assessed Value of this property is: The Uniform Percentage of Value used to establish assessments in your municipality was: The assessor estimates the Full Market Value of this property as of July 1, 2015 was:

If you feel your assessment is too high, you have the right to seek a reduction in the future. For further information, please talk to your assessor or go to www.cattco.org/real_property. Please note that the period for filing complaints on the above assessment has passed.

Value Tax Purpose Full Value Estimate Value Exemption Exemption Tax Purpose Full Value Estimate

PROPERTY TAX	<u>ES</u>		% Change From	Taxable Assessed Value or Units	Rates per \$1000	
Taxing Purpose		Total Tax Levy	Prior Year		or per Unit	Tax Amount
County Tax - 2017		54,596,538	2.2	88,700.00	12.854959	1,140.23
Town Tax - 2017		486,474	0.5	88,700.00	4.152014	368.28
Arcade Fire	TOTAL	45,669	-13.8	88,700.00	.542396	48.11
Light	TOTAL	2,500	0.0	88,700.00	.249813	22.16
If 65 or over, and this is your primary residence, you may be						
eligible for a Sr. Citizen exemption. You must apply by 3/1.						

Property description(s): 07 06 04

PENALTY SCHEDULE	renaity/interest	Amount	1 otal Due
Due By: 01/31/2017	0.00	1,578.78	1,578.78
02/28/2017	15.79	1,578.78	1,594.57
03/31/2017	31.58	1,578.78	1,610.36

TOTAL TAXES DUE

\$1,578.78

Apply For Third Party Notification By: 12/15/2017

CHECK BOX [] AND RETURN ENTIRE BILL FOR RECEIPT

Bill No. 001083 2017 TOWN & COUNTY TAXES 044200 6.003-2-37.2 RECEIVER'S STUB Town of: Freedom Pay By: 01/31/2017 Bank Code 017 0.00 1.578.78 1,578.78 School: Yorkshire/pioneer 02/28/2017 15.79 1,578.78 1,594.57 Property Address: 11611 Rte 98 TOTAL TAXES DUE 03/31/2017 31.58 1,578.78 1,610.36 \$1,578.78

Schuster Roberta 11611 Nys Rte 98 Freedom, NY 14065



* For Fiscal Year 01/01/2017 to 12/31/2017

* Warrant Date 01/01/2017

Bill No. Sequence No.

001084 1106

Page No.

1 of 1

MAKE CHECKS PAYABLE TO:

Freedom Tax Collector 1188 Eagle Street POB 89 Sandusky, NY 14133

716-492-0961 ext 1

TO PAY IN PERSON

1188 Eagle St Mon 9:00AM-1PM Wed noon-3PM (Jan only) Thurs 12-3PM (Jan only) & 6-8 Fri 9:00AM-1PM

Sat 9:00AM - Noon

Schwab Dairy Farm Propert 10090 Pigeon Hill Rd Delevan, NY 14042

SWIS S/B/L ADDRESS & LEGAL DESCRIPTION & CK DIGIT

044200 22,002-2-4

Address: Delevan-Elton Rd

Town of: Freedom

Yorkshire/pioneer School:

NYS Tax & Finance School District Code:

105 - Vac farmland Roll Sect. 1

41.32

Parcel Acreage:

Account No.

Bank Code

CNTY 21,300,484 **Estimated State Aid:**

48,600

TOWN 92,000

PROPERTY TAXPAYER'S BILL OF RIGHTS

The Total Assessed Value of this property is:

The Uniform Percentage of Value used to establish assessments in your municipality was: 100.00 The assessor estimates the Full Market Value of this property as of July 1, 2015 was: 48,600

If you feel your assessment is too high, you have the right to seek a reduction in the future. For further information, please talk to your assessor or go to www.cattco.org/real_property. Please note that the period for filing complaints on the above assessment has passed.

For more information, call your assessor at 716/492-0961

Exemption	Value <u>Tax Purpose</u> <u>Full Value Estim</u>	ate <u>Exemption</u>	<u>Value</u> <u>Tax Purpose</u>	Full Value Estimate
Ag Dist	16.174 CO/TOWN/SCH 16.174			

PROPERTY TAXES	<u>S</u>		% Change From	Taxable Assessed Value or Units	Rates per \$1000	
Taxing Purpose		Total Tax Levy	Prior Year		or per Unit	Tax Amount
County Tax - 2017		54,596,538	2.2	32,426.00	12.854959	416.83
Town Tax - 2017		486,474	0.5	32,426.00	4.152014	134.63
Delevan Fire	TOTAL	10,000	0.0	48,600.00	.422232	20.52
If 65 or over, and this is your primary residence, you may be						
eligible for a Sr. Citiz	en exemption.	You must apply by 3/1.				

MAY BE SUBJECT TO PAYMENT UNDER AG DIST LAW UNTIL 2020

Property description(s): 09 06 04

PENALTY SCHEDULE	Penalty/Interest	Amount	Total Due	TO
Due By: 01/31/2017	0.00	571.98	571.98	TO
02/28/2017	5.72	571.98	577.70	
03/31/2017	11.44	571.98	583.42	

OTAL TAXES DUE

\$571.98

Apply For Third Party Notification By: 12/15/2017

CHECK BOX [] AND RETURN ENTIRE BILL FOR RECEIPT

		2017 TC	OWN & COUNTY	TAXES		Bill No.	001084
Town of:	Freedom	REC	EIVER'S STUB			044200	22.002-2-4
School:	Yorkshire/pioneer	Pay By: 01/31/2	2017 0.00	571.98	571.98	Bank Code	
Property Address:	Delevan-Elton Rd	02/28/2	2017 5.72	571.98	577.70	TOTAL T	CAXES DUE
1 ,		03/31/2	2017 11.44	571.98	583.42		\$571.98

Schwab Dairy Farm Propert 10090 Pigeon Hill Rd Delevan, NY 14042



* For Fiscal Year 01/01/2017 to 12/31/2017

Schwab Dairy Farm Propert

10090 Pigeon Hill Rd Delevan, NY 14042

PROPERTY TAXPAYER'S BILL OF RIGHTS

MAKE CHECKS PAYABLE TO:

Freedom Tax Collector

Sandusky, NY 14133

716-492-0961 ext 1

1188 Eagle Street POB 89

* Warrant Date 01/01/2017

1188 Eagle St Mon 9:00AM-1PM

Thurs 12-3PM (Jan only) & 6-8

Wed noon-3PM (Jan only)

Fri 9:00AM-1PM

Sat 9:00AM - Noon

Bill No. Sequence No.

001085 1107

Page No. 1 of 1

SWIS S/B/L ADDRESS & LEGAL DESCRIPTION & CK DIGIT TO PAY IN PERSON

> 22.002-2-9.1 044200 Address: Pigeon Hill Rd Town of: Freedom

School: Yorkshire/pioneer

NYS Tax & Finance School District Code:

17,300

105 - Vac farmland Roll Sect. 1 Parcel Acreage: 8.79

Account No.

Bank Code

CNTY 21,300,484

TOWN 92,000

Estimated State Aid:

The Total Assessed Value of this property is: The Uniform Percentage of Value used to establish assessments in your municipality was:

100.00 The assessor estimates the Full Market Value of this property as of July 1, 2015 was: 17,300 If you feel your assessment is too high, you have the right to seek a reduction in the future. For further information,

please talk to your assessor or go to www.cattco.org/real_property. Please note that the period for filing complaints on the above assessment has passed.

Value Tax Purpose Full Value Estimate Value Exemption Exemption Tax Purpose Full Value Estimate Ag Dist 9,940 CO/TOWN/SCH 9,940

PROPERTY TAXE	E <u>S</u>		% Change From	Taxable Assessed Value or Units	Rates per \$1000	
Taxing Purpose		Total Tax Levy	Prior Year		or per Unit	Tax Amount
County Tax - 2017		54,596,538	2.2	7,360.00	12.854959	94.61
Town Tax - 2017		486,474	0.5	7,360.00	4.152014	30.56
Delevan Fire	TOTAL	10,000	0.0	17,300.00	.422232	7.30
If 65 or over, and this is your primary residence, you may be						
eligible for a Sr. Citi	zen exemption	You must apply by 3/1.				

MAY BE SUBJECT TO PAYMENT UNDER AG DIST LAW UNTIL 2020

For more information, call your assessor at 716/492-0961

Property description(s): 17 06 04

PENALTY SCHEDULE	Penaity/Interest	<u>Amount</u>	Total Due
Due By: 01/31/2017	0.00	132.47	132.47
02/28/2017	1.32	132.47	133.79
03/31/2017	2.65	132.47	135.12

TOTAL TAXES DUE

\$132.47

Apply For Third Party Notification By: 12/15/2017

CHECK BOX [] AND RETURN ENTIRE BILL FOR RECEIPT

Bill No. 2017 TOWN & COUNTY TAXES 001085 044200 22.002-2-9.1 RECEIVER'S STUB Town of: Freedom Pay By: 01/31/2017 **Bank Code** 0.00 132.47 132.47 School: Yorkshire/pioneer 02/28/2017 1.32 132.47 133.79 Property Address: TOTAL TAXES DUE Pigeon Hill Rd 03/31/2017 132.47 135.12 2.65 \$132.47

Schwab Dairy Farm Propert 10090 Pigeon Hill Rd Delevan, NY 14042



* For Fiscal Year 01/01/2017 to 12/31/2017

* Warrant Date 01/01/2017

Bill No. Sequence No.

001086

Page No.

1108 1 of 2

MAKE CHECKS PAYABLE TO:

Freedom Tax Collector 1188 Eagle Street POB 89 Sandusky, NY 14133

TO PAY IN PERSON

1188 Eagle St Mon 9:00AM-1PM Wed noon-3PM (Jan only) Thurs 12-3PM (Jan only) & 6-8

Fri 9:00AM-1PM

Sat 9:00AM - Noon 716-492-0961 ext 1

> Schwab Dairy Farm Propert 10090 Pigeon Hill Rd Delevan, NY 14042

SWIS S/B/L ADDRESS & LEGAL DESCRIPTION & CK DIGIT

22.002-2-10.1 044200

Address: 2226 Pigeon Hill Rd

Town of: Freedom

School: Yorkshire/pioneer

NYS Tax & Finance School District Code:

112 - Dairy farm Roll Sect. 1

Parcel Acreage: 240.80

Account No. 0526

Bank Code

Estimated State Aid:

CNTY 21,300,484

TOWN 92,000

PROPERTY TAXPAYER'S BILL OF RIGHTS

The Total Assessed Value of this property is:

1.950,600

The Uniform Percentage of Value used to establish assessments in your municipality was: 100.00 The assessor estimates the Full Market Value of this property as of July 1, 2015 was: 1,950,600

If you feel your assessment is too high, you have the right to seek a reduction in the future. For further information, please talk to your assessor or go to www.cattco.org/real_property. Please note that the period for filing complaints on the above assessment has passed.

Exemption	Value <u>Tax Purpose</u> <u>Full Value Estimate</u>	<u>Exemption</u>	<u>Value Tax Purpose Fu</u>	ll Value Estimate
Ag Bldg	22,400 CO/TOWN/SCH 22,400	Ag Bldg	20,000 CO/TOWN/SCH	20,000
Ag Bldg	300,000 CO/TOWN/SCH 300,000	Ag Bldg	49,300 CO/TOWN/SCH	49,300
Ag Dist	66,893 CO/TOWN/SCH 66,893	Silo T/c/s	35,500 CO/TOWN/SCH	35,500

PROPERTY TAXE	<u>S</u>		% Change From	Taxable Assessed Value or Units	Rates per \$1000		
Taxing Purpose		Total Tax Levy	Prior Year		or per Unit	Tax Amount	
County Tax - 2017		54,596,538	2.2	856,507.00	12.854959	11,010.36	
Town Tax - 2017		486,474	0.5	856,507.00	4.152014	3,556.23	
Delevan Fire	TOTAL	10,000	0.0	1950,600.00	.422232	823.61	
If 65 or over, and this is your primary residence, you may be							
eligible for a Sr. Citiz	eligible for a Sr. Citizen exemption. You must apply by 3/1.						

Property description(s): 17/18/25 06 04

For more information, call your assessor at 716/492-0961

PENALTY SCHEDULE Penalty/Interest Amount

Due By:

Town of:

Property Address:

Total Due

Apply For Third Party Notification By: 12/15/2017

CHECK BOX [] AND RETURN ENTIRE BILL FOR RECEIPT

2017 TOWN & COUNTY TAXES RECEIVER'S STUB

School: Yorkshire/pioneer

2226 Pigeon Hill Rd

Pay By:

Bill No. 001086 044200 22.002-2-10.1

Bank Code

TOTAL TAXES DUE

\$15,390.20

Schwab Dairy Farm Propert 10090 Pigeon Hill Rd Delevan, NY 14042

Freedom



* For Fiscal Year 01/01/2017 to 12/31/2017

* Warrant Date 01/01/2017

Bill No. Sequence No.

001086 1109

Page No. 2 of 2

MAKE CHECKS PAYABLE TO:

Freedom Tax Collector 1188 Eagle Street POB 89 Sandusky, NY 14133

716-492-0961 ext 1

TO PAY IN PERSON

1188 Eagle St Mon 9:00AM-1PM Wed noon-3PM (Jan only) Thurs 12-3PM (Jan only) & 6-8 Fri 9:00AM-1PM

Sat 9:00AM - Noon

Schwab Dairy Farm Propert 10090 Pigeon Hill Rd Delevan, NY 14042

SWIS S/B/L ADDRESS & LEGAL DESCRIPTION & CK DIGIT

22.002-2-10.1 044200

Address: 2226 Pigeon Hill Rd

Town of: Freedom

School: Yorkshire/pioneer

NYS Tax & Finance School District Code:

112 - Dairy farm Roll Sect. 1

240.80

Parcel Acreage: Account No. 0526

Bank Code

CNTY 21,300,484 **Estimated State Aid:** 1.950,600

100.00

1,950,600

TOWN 92,000

PROPERTY TAXPAYER'S BILL OF RIGHTS

The Total Assessed Value of this property is:

The Uniform Percentage of Value used to establish assessments in your municipality was: The assessor estimates the Full Market Value of this property as of July 1, 2015 was:

If you feel your assessment is too high, you have the right to seek a reduction in the future. For further information, please talk to your assessor or go to www.cattco.org/real_property. Please note that the period for filing complaints on the above assessment has passed.

Exemption

Value Tax Purpose

Full Value Estimate

Exemption

Value Tax Purpose Full Value Estimate

Silo T/c/s

600,000 CO/TOWN/SCH

600,000

PROPERTY TAXES

Taxing Purpose

Total Tax Levy

% Change From **Prior Year**

Taxable Assessed Value or Units

Rates per \$1000 or per Unit

Tax Amount

MAY BE SUBJECT TO PAYMENT UNDER RPTL 483 UNTIL 2022

Property description(s): 17/18/25 06 04 PENALTY SCHEDULE Penalty/Interest

Due By: 01/31/2017 02/28/2017 03/31/2017

Town of:

School:

Property Address:

0.00 153.90 307.80 Amount 15,390,20 15,390.20 15,390.20 **Total Due** 15,390.20 15,544.10 15,698.00

TOTAL TAXES DUE

\$15,390.20

Apply For Third Party Notification By: 12/15/2017

CHECK BOX [] AND RETURN ENTIRE BILL FOR RECEIPT

2017 TOWN & COUNTY TAXES

RECEIVER'S STUB

15,390,20

001086 044200 22.002-2-10.1

Bank Code

Bill No.

Pay By: 01/31/2017 0.00 15,390.20

02/28/2017 153.90 15,390.20 15,544.10 03/31/2017 307.80 15,390.20 15,698.00

\$15,390.20

TOTAL TAXES DUE

Schwab Dairy Farm Propert 10090 Pigeon Hill Rd Delevan, NY 14042

Freedom

Yorkshire/pioneer

2226 Pigeon Hill Rd



* For Fiscal Year 01/01/2017 to 12/31/2017

* Warrant Date 01/01/2017

Bill No. Sequence No.

001087 1110

Page No. 1 of 1

MAKE CHECKS PAYABLE TO:

Freedom Tax Collector 1188 Eagle Street POB 89 Sandusky, NY 14133

716-492-0961 ext 1

TO PAY IN PERSON

Sat 9:00AM - Noon

1188 Eagle St Mon 9:00AM-1PM Wed noon-3PM (Jan only) Thurs 12-3PM (Jan only) & 6-8 Fri 9:00AM-1PM

Schwab Dairy Farm Property

10090 Pigeon Hill Rd Delevan, NY 14042

SWIS S/B/L ADDRESS & LEGAL DESCRIPTION & CK DIGIT

22.002-3-14.1 044200

Address: 11890 Delevan-Elton Rd

Town of: Freedom

School: Yorkshire/pioneer

NYS Tax & Finance School District Code:

157,700

100.00

157,700

112 - Dairy farm Roll Sect. 1

Parcel Acreage: 142.15

Account No.

Bank Code

Estimated State Aid:

CNTY 21,300,484

TOWN 92,000

PROPERTY TAXPAYER'S BILL OF RIGHTS

The Total Assessed Value of this property is:

The Uniform Percentage of Value used to establish assessments in your municipality was: The assessor estimates the Full Market Value of this property as of July 1, 2015 was:

If you feel your assessment is too high, you have the right to seek a reduction in the future. For further information, please talk to your assessor or go to www.cattco.org/real_property. Please note that the period for filing complaints on the above assessment has passed.

Value Tax Purpose Full Value Estimate Value Exemption Exemption Tax Purpose Full Value Estimate Ag Dist 46,996 CO/TOWN/SCH 46,996

PROPERTY TAXES Taxing Purpose	<u>S</u>	Total Tax Levy	% Change From Prior Year	Taxable Assessed Value or Units	Rates per \$1000 or per Unit	Tax Amount
Taxing I til post		Total Tax Ecvy	THUI Icai		or per cint	1 ax Amount
County Tax - 2017		54,596,538	2.2	110,704.00	12.854959	1,423.10
Town Tax - 2017		486,474	0.5	110,704.00	4.152014	459.64
Delevan Fire	TOTAL	10,000	0.0	157,700.00	.422232	66.59
If 65 or over, and this is your primary residence, you may be						
eligible for a Sr. Citizen exemption. You must apply by 3/1.						

MAY BE SUBJECT TO PAYMENT UNDER AG DIST LAW UNTIL 2020

For more information, call your assessor at 716/492-0961

Property description(s): 09 06 03

Penalty/Interest	<u>Amount</u>	Total Due
0.00	1,949.33	1,949.33
19.49	1,949.33	1,968.82
38.99	1,949.33	1,988.32
	0.00 19.49	0.00 1,949.33 19.49 1,949.33

TOTAL TAXES DUE

\$1,949.33

Apply For Third Party Notification By: 12/15/2017

Yorkshire/pioneer

11890 Delevan-Elton Rd

CHECK BOX [] AND RETURN ENTIRE BILL FOR RECEIPT

2017 TOWN & COUNTY TAXES RECEIVER'S STUB Town of: Freedom

Pay By: 01/31/2017 0.00 1,949.33

02/28/2017 19.49 1,949.33 03/31/2017 38.99 1,949.33 1,988.32

Bank Code 1,949,33 1,968.82

Bill No.

TOTAL TAXES DUE

044200 22.002-3-14.1

\$1,949.33

001087

Schwab Dairy Farm Property 10090 Pigeon Hill Rd Delevan, NY 14042

School:

Property Address:



* For Fiscal Year 01/01/2017 to 12/31/2017

* Warrant Date 01/01/2017

Bill No. Sequence No.

001088 1111

Page No.

1 of 1

MAKE CHECKS PAYABLE TO:

Freedom Tax Collector 1188 Eagle Street POB 89 Sandusky, NY 14133

716-492-0961 ext 1

TO PAY IN PERSON 1188 Eagle St Mon 9:00AM-1PM

Wed noon-3PM (Jan only) Thurs 12-3PM (Jan only) & 6-8

Fri 9:00AM-1PM Sat 9:00AM - Noon

Schwab Dairy Farm, LLC 10091 Pigeon Hill Rd Delevan, NY 14042

SWIS S/B/L ADDRESS & LEGAL DESCRIPTION & CK DIGIT

22.002-1-28 044200

Address: 2568 Lime Lake-Elton Rd

Town of: Freedom

School: Yorkshire/pioneer

NYS Tax & Finance School District Code:

87,000

100.00

87,000

105 - Vac farmland Roll Sect. 1

Parcel Acreage:

Account No.

Bank Code

CNTY 21,300,484 **Estimated State Aid:**

99.51

TOWN 92,000

PROPERTY TAXPAYER'S BILL OF RIGHTS

The Total Assessed Value of this property is:

The Uniform Percentage of Value used to establish assessments in your municipality was:

The assessor estimates the Full Market Value of this property as of July 1, 2015 was:

If you feel your assessment is too high, you have the right to seek a reduction in the future. For further information, please talk to your assessor or go to www.cattco.org/real_property. Please note that the period for filing complaints on the above assessment has passed.

Value Tax Purpose Full Value Estimate Value Exemption Exemption Tax Purpose Full Value Estimate Ag Dist 20,837 CO/TOWN/SCH 20,837

PROPERTY TAXE Taxing Purpose	<u>S</u>	Total Tax Levy	% Change From <u>Prior Year</u>	Taxable Assessed Value or Units	Rates per \$1000 or per Unit	Tax Amount	
County Tax - 2017		54,596,538	2.2	66,163.00	12.854959	850.52	
Town Tax - 2017		486,474	0.5	66,163.00	4.152014	274.71	
Delevan Fire	TOTAL	10,000	0.0	87,000.00	.422232	36.73	
If 65 or over, and this is your primary residence, you may be							
eligible for a Sr. Citiz	eligible for a Sr. Citizen exemption. You must apply by 3/1.						

MAY BE SUBJECT TO PAYMENT UNDER AG DIST LAW UNTIL 2020

For more information, call your assessor at 716/492-0961

Property description(s): 25/26 06 04

Penalty/Interest	<u>Amount</u>	Total Due
0.00	1,161.96	1,161.96
11.62	1,161.96	1,173.58
23.24	1,161.96	1,185.20
	0.00 11.62	0.00 1,161.96 11.62 1,161.96

TOTAL TAXES DUE

\$1,161.96

Apply For Third Party Notification By: 12/15/2017

CHECK BOX [] AND RETURN ENTIRE BILL FOR RECEIPT

Bill No. 001088 2017 TOWN & COUNTY TAXES 044200 RECEIVER'S STUB 22.002-1-28 Town of: Freedom Pay By: 01/31/2017 **Bank Code** 0.00 1.161.96 1.161.96 School: Yorkshire/pioneer 02/28/2017 11.62 1,161.96 1,173.58 Property Address: 2568 Lime Lake-Elton Rd TOTAL TAXES DUE 03/31/2017 1,161.96 1,185.20 23.24 \$1,161.96

Schwab Dairy Farm,LLC 10091 Pigeon Hill Rd Delevan, NY 14042



* For Fiscal Year 01/01/2017 to 12/31/2017

* Warrant Date 01/01/2017

Bill No. Sequence No.

001089 1112

Page No.

1112 1 of 1

MAKE CHECKS PAYABLE TO:

Freedom Tax Collector 1188 Eagle Street POB 89 Sandusky, NY 14133

716-492-0961 ext 1

TO PAY IN PERSON

1188 Eagle St Mon 9:00AM-1PM Wed noon-3PM (Jan only) Thurs 12-3PM (Jan only) & 6-8 Fri 9:00AM-1PM

Fri 9:00AM-1PM Sat 9:00AM - Noon

Schwab Daniel 11655 Sparks Rd Freedom, NY 14065

SWIS S/B/L ADDRESS & LEGAL DESCRIPTION & CK DIGIT

044200 6.003-2-30.1 Address: 11655 Sparks Rd **Town of:** Freedom

School: Yorkshire/pioneer

NYS Tax & Finance School District Code:

270 - Mfg housing Roll Sect. 1

26,200

100.00

26,200

1.70

Parcel Acreage:

Account No. 0843

Bank Code

Estimated State Aid:

CNTY 21,300,484

TOWN 92,000

PROPERTY TAXPAYER'S BILL OF RIGHTS

The Total Assessed Value of this property is:

The **Uniform Percentage of Value** used to establish assessments in your municipality was:

The assessor estimates the **Full Market Value** of this property **as of July 1, 2015 was:**

If you feel your assessment is too high, you have the right to seek a reduction in the future. For further information, please talk to your assessor or go to www.cattco.org/real_property. Please note that the period for filing complaints on the above assessment has passed.

Exemption	<u>Value Tax Purpose</u> <u>Full Value Estimat</u>	<u>Exemption</u>	<u>Value Tax Purpose</u> <u>Full Value Estimate</u>
Vetdis Cts	6,550 CO/TOWN/SCH 6,550	Vetcom Cts	6,550 CO/TOWN/SCH 6,550

PROPERTY TAXES		% Change From	Taxable Assessed Value or Units	Rates per \$1000			
Taxing Purpose	Total Tax Levy	Prior Year		or per Unit	Tax Amount		
County Tax - 2017	54,596,538	2.2	13,100.00	12.854959	168.40		
Town Tax - 2017	486,474	0.5	13,100.00	4.152014	54.39		
Arcade Fire TOTAL	45,669	-13.8	26,200.00	.542396	14.21		
If 65 or over, and this is your primary residence, you may be							
eligible for a Sr. Citizen exemption. You must apply by 3/1.							
For more information, call your a	For more information, call your assessor at 716/492-0961						

Property description(s): 07 06 04

PENALTY SCHEDULE	Penaity/Interest	<u>Amount</u>	Total Due
Due By: 01/31/2017	0.00	237.00	237.00
02/28/2017	2.37	237.00	239.37
03/31/2017	4.74	237.00	241.74

TOTAL TAXES DUE

\$237.00

Apply For Third Party Notification By: 12/15/2017

Taxes paid by _____CA CH

CHECK BOX [] AND RETURN ENTIRE BILL FOR RECEIPT

Bill No. 001089 2017 TOWN & COUNTY TAXES 044200 6.003-2-30.1 RECEIVER'S STUB Town of: Freedom 237.00 Bank Code Pay By: 01/31/2017 0.00 237.00 School: Yorkshire/pioneer 02/28/2017 2.37 237.00 239.37 Property Address: 11655 Sparks Rd TOTAL TAXES DUE 03/31/2017 4.74 241.74 237.00 \$237.00

Schwab Daniel 11655 Sparks Rd Freedom, NY 14065



* For Fiscal Year 01/01/2017 to 12/31/2017

* Warrant Date 01/01/2017

Bill No. Sequence No.

001090 1113

Page No. 1 of 1

MAKE CHECKS PAYABLE TO:

Freedom Tax Collector 1188 Eagle Street POB 89 Sandusky, NY 14133

716-492-0961 ext 1

TO PAY IN PERSON

Sat 9:00AM - Noon

1188 Eagle St Mon 9:00AM-1PM Wed noon-3PM (Jan only) Thurs 12-3PM (Jan only) & 6-8 Fri 9:00AM-1PM

Schwab Erin S. 2308 Elton Road Delevan, NY 14042

SWIS S/B/L ADDRESS & LEGAL DESCRIPTION & CK DIGIT

22.002-2-10.3 044200

Address: 2308 Delevan-Elton Rd

Town of: Freedom

School: Yorkshire/pioneer

NYS Tax & Finance School District Code:

111.600

100.00

111,600

210 - 1 Family Res Roll Sect. 1 **Parcel Dimensions:** 140.00 X 205.00

Account No.

Bank Code

Estimated State Aid:

CNTY 21,300,484

TOWN 92,000

PROPERTY TAXPAYER'S BILL OF RIGHTS

The Total Assessed Value of this property is:

The Uniform Percentage of Value used to establish assessments in your municipality was: The assessor estimates the Full Market Value of this property as of July 1, 2015 was:

If you feel your assessment is too high, you have the right to seek a reduction in the future. For further information, please talk to your assessor or go to www.cattco.org/real_property. Please note that the period for filing complaints

on the above assessment has passed.

For more information, call your assessor at 716/492-0961

Value Tax Purpose Full Value Estimate Value Exemption Exemption Tax Purpose Full Value Estimate

PROPERTY TAXES Taxing Purpose	<u>S</u>	Total Tax Levy	% Change From <u>Prior Year</u>	Taxable Assessed Value or Units	Rates per \$1000 or per Unit	Tax Amount
County Tax - 2017		54,596,538	2.2	111,600.00	12.854959	1,434.61
Town Tax - 2017		486,474	0.5	111,600.00	4.152014	463.36
Delevan Fire	TOTAL	10,000	0.0	111,600.00	.422232	47.12
If 65 or over, and this is your primary residence, you may be eligible for a Sr. Citizen exemption. You must apply by 3/1.						

Property description(s): 17 06 04

PENALTY S	CHEDULE	Penalty/Interest	Amount	Total Due
Due By: 01/	31/2017	0.00	1,945.09	1,945.09
02/	28/2017	19.45	1,945.09	1,964.54
03/	31/2017	38.90	1,945.09	1,983.99

TOTAL TAXES DUE

\$1,945.09

Apply For Third Party Notification By: 12/15/2017

CHECK BOX [] AND RETURN ENTIRE BILL FOR RECEIPT

Bill No. 001090 2017 TOWN & COUNTY TAXES 044200 22.002-2-10.3 RECEIVER'S STUB Town of: Freedom Pay By: 01/31/2017 **Bank Code** 0.00 1,945.09 1.945.09 School: Yorkshire/pioneer 02/28/2017 19.45 1,945.09 1,964.54 Property Address: 2308 Delevan-Elton Rd TOTAL TAXES DUE 03/31/2017 38.90 1,945.09 1,983.99 \$1,945.09

Schwab Erin S. 2308 Elton Road Delevan, NY 14042



* For Fiscal Year 01/01/2017 to 12/31/2017

* Warrant Date 01/01/2017

Bill No. Sequence No.

1.65

001091 1114

Page No.

1 of 1

MAKE CHECKS PAYABLE TO:

Freedom Tax Collector 1188 Eagle Street POB 89 Sandusky, NY 14133

716-492-0961 ext 1

TO PAY IN PERSON

Sat 9:00AM - Noon

1188 Eagle St Mon 9:00AM-1PM Wed noon-3PM (Jan only) Thurs 12-3PM (Jan only) & 6-8 Fri 9:00AM-1PM

Schwab Garv E Schwab Darla J Schwab Dairy Farms 2226 Pigeon Hill Rd Delevan, NY 14042

SWIS S/B/L ADDRESS & LEGAL DESCRIPTION & CK DIGIT

22.002-2-13 044200

Address: 10089 Pigeon Hill Rd

Town of: Freedom

School: Yorkshire/pioneer

NYS Tax & Finance School District Code:

97,200

100.00

97,200

210 - 1 Family Res Roll Sect. 1

Parcel Acreage: Account No.

Estimated State Aid:

Bank Code

CNTY 21,300,484

TOWN 92,000

PROPERTY TAXPAYER'S BILL OF RIGHTS

The Total Assessed Value of this property is:

For more information, call your assessor at 716/492-0961

The Uniform Percentage of Value used to establish assessments in your municipality was: The assessor estimates the Full Market Value of this property as of July 1, 2015 was:

If you feel your assessment is too high, you have the right to seek a reduction in the future. For further information, please talk to your assessor or go to www.cattco.org/real_property. Please note that the period for filing complaints on the above assessment has passed.

Value Tax Purpose Full Value Estimate Value Exemption Exemption Tax Purpose Full Value Estimate

PROPERTY TAXES	<u>S</u>		% Change From	Taxable Assessed Value or Units	Rates per \$1000	
Taxing Purpose		Total Tax Levy	Prior Year	Tulium 1 1 1 1 1 1 1 1 1 1 1 1 1 1 1 1 1 1 1	or per Unit	Tax Amount
County Tax - 2017		54,596,538	2.2	97,200.00	12.854959	1,249.50
Town Tax - 2017		486,474	0.5	97,200.00	4.152014	403.58
Delevan Fire	TOTAL	10,000	0.0	97,200.00	.422232	41.04
If 65 or over, and this is your primary residence, you may be						
eligible for a Sr. Citizen exemption. You must apply by 3/1.						

Property description(s): 17 06 04

CHEDULE <u>re</u>	naity/interest	Amount	Total Due
31/2017	0.00	1,694.12	1,694.12
28/2017	16.94	1,694.12	1,711.06
31/2017	33.88	1,694.12	1,728.00
	31/2017 28/2017	0.00 0.8/2017 0.00 16.94	0.00 1,694.12 16.94 1,694.12 16.94 1

TOTAL TAXES DUE

\$1,694.12

\$1,694.12

Apply For Third Party Notification By: 12/15/2017

CHECK BOX [] AND RETURN ENTIRE BILL FOR RECEIPT

Bill No. 001091 2017 TOWN & COUNTY TAXES 044200 RECEIVER'S STUB 22.002-2-13 Town of: Freedom Pay By: 01/31/2017 **Bank Code** 0.00 1.694.12 1,694.12 School: Yorkshire/pioneer 02/28/2017 16.94 1,694.12 1,711.06 Property Address: 10089 Pigeon Hill Rd TOTAL TAXES DUE 1,694.12 03/31/2017 1,728.00 33.88

Schwab Gary E Schwab Darla J Schwab Dairy Farms 2226 Pigeon Hill Rd Delevan, NY 14042



* For Fiscal Year 01/01/2017 to 12/31/2017

* Warrant Date 01/01/2017

Bill No. Sequence No.

001092 1115

Page No.

1 of 1

MAKE CHECKS PAYABLE TO:

Freedom Tax Collector 1188 Eagle Street POB 89 Sandusky, NY 14133

716-492-0961 ext 1

TO PAY IN PERSON

1188 Eagle St Mon 9:00AM-1PM Wed noon-3PM (Jan only) Thurs 12-3PM (Jan only) & 6-8 Fri 9:00AM-1PM

Sat 9:00AM - Noon

Schwab Jason E 10089 Pidgeon Hill Rd Delevan, NY 14042

SWIS S/B/L ADDRESS & LEGAL DESCRIPTION & CK DIGIT

22.002-1-26 044200 Address: 2421 Strong Rd Town of: Freedom

School: Yorkshire/pioneer

NYS Tax & Finance School District Code:

240 - Rural res Roll Sect. 1

Parcel Acreage: 102.40 Account No. 0295

Bank Code

CNTY 21,300,484 **Estimated State Aid:**

246,100

100.00

246,100

TOWN 92,000

PROPERTY TAXPAYER'S BILL OF RIGHTS

The Total Assessed Value of this property is:

The Uniform Percentage of Value used to establish assessments in your municipality was: The assessor estimates the Full Market Value of this property as of July 1, 2015 was:

If you feel your assessment is too high, you have the right to seek a reduction in the future. For further information, please talk to your assessor or go to www.cattco.org/real_property. Please note that the period for filing complaints on the above assessment has passed.

Value Tax Purpose Full Value Estimate Value Exemption Exemption Tax Purpose Full Value Estimate Ag Dist 28,706 CO/TOWN/SCH 28,706

PROPERTY TAX Taxing Purpose	<u>ES</u>	Total Tax Levy	% Change From <u>Prior Year</u>	Taxable Assessed Value or Units	Rates per \$1000 or per Unit	Tax Amount
County Tax - 2017		54,596,538	2.2	217,394.00	12.854959	2,794.59
Town Tax - 2017		486,474	0.5	217,394.00	4.152014	902.62
Delevan Fire	TOTAL	10,000	0.0	246,100.00	.422232	103.91
If 65 or over, and this is your primary residence, you may be						
eligible for a Sr. Cit	izen exemption	You must apply by 3/1				

MAY BE SUBJECT TO PAYMENT UNDER AG DIST LAW UNTIL 2020

For more information, call your assessor at 716/492-0961

Property description(s): 25 06 04

PENALTY SCHEDUL	E Penalty/Interest	Amount	Total Due
Due By: 01/31/2017	0.00	3,801.12	3,801.12
02/28/2017	38.01	3,801.12	3,839.13
03/31/2017	76.02	3,801.12	3,877.14

TOTAL TAXES DUE

\$3,801.12

Apply For Third Party Notification By: 12/15/2017

CHECK BOX [] AND RETURN ENTIRE BILL FOR RECEIPT

Bill No. 001092 2017 TOWN & COUNTY TAXES 044200 RECEIVER'S STUB 22.002-1-26 Town of: Freedom Pay By: 01/31/2017 **Bank Code** 0.00 3.801.12 3,801.12 School: Yorkshire/pioneer 02/28/2017 38.01 3,801.12 3,839.13 Property Address: TOTAL TAXES DUE 2421 Strong Rd 03/31/2017 76.02 3,801.12 3,877.14 \$3,801.12

Schwab Jason E 10089 Pidgeon Hill Rd Delevan, NY 14042



* For Fiscal Year 01/01/2017 to 12/31/2017

* Warrant Date 01/01/2017

Bill No. Sequence No.

26.10

001093 1116

Page No. 1 of 1

MAKE CHECKS PAYABLE TO:

Freedom Tax Collector 1188 Eagle Street POB 89 Sandusky, NY 14133

716-492-0961 ext 1

TO PAY IN PERSON

Sat 9:00AM - Noon

1188 Eagle St Mon 9:00AM-1PM Wed noon-3PM (Jan only) Thurs 12-3PM (Jan only) & 6-8 Fri 9:00AM-1PM

Schwab Jason E 10089 Pidgeon Hill Rd Delevan, NY 14042

SWIS S/B/L ADDRESS & LEGAL DESCRIPTION & CK DIGIT

22.002-2-2.1 044200

Address: Cheeseman Hill Rd

Town of: Freedom

Yorkshire/pioneer School:

NYS Tax & Finance School District Code:

38,100

100.00

38,100

322 - Rural vac>10 Roll Sect. 1

Parcel Acreage: Account No.

Bank Code

Estimated State Aid:

CNTY 21,300,484

TOWN 92,000

PROPERTY TAXPAYER'S BILL OF RIGHTS

The Total Assessed Value of this property is:

The Uniform Percentage of Value used to establish assessments in your municipality was:

The assessor estimates the Full Market Value of this property as of July 1, 2015 was:

If you feel your assessment is too high, you have the right to seek a reduction in the future. For further information, please talk to your assessor or go to www.cattco.org/real_property. Please note that the period for filing complaints on the above assessment has passed.

Value Tax Purpose Full Value Estimate Value Exemption Exemption Tax Purpose Full Value Estimate Ag Dist 23,123 CO/TOWN/SCH 23,123

PROPERTY TAXE	<u>S</u>		% Change From	Taxable Assessed Value or Units	Rates per \$1000	
Taxing Purpose		Total Tax Levy	Prior Year		or per Unit	Tax Amount
County Tax - 2017		54,596,538	2.2	14,977.00	12.854959	192.53
Town Tax - 2017		486,474	0.5	14,977.00	4.152014	62.18
Delevan Fire	TOTAL	10,000	0.0	38,100.00	.422232	16.09
If 65 or over, and this is your primary residence, you may be						
eligible for a Sr. Citizen exemption. You must apply by 3/1.						
For more information	n, call your asse	essor at 716/492-0961				

MAY BE SUBJECT TO PAYMENT UNDER AG DIST LAW UNTIL 2020

Property description(s): 18 06 04

PENALTY SCHEDULE	Penaity/Interest	<u>Amount</u>	Total Due
Due By: 01/31/2017	0.00	270.80	270.80
02/28/2017	2.71	270.80	273.51
03/31/2017	5.42	270.80	276.22

TOTAL TAXES DUE

\$270.80

Apply For Third Party Notification By: 12/15/2017

CHECK BOX [] AND RETURN ENTIRE BILL FOR RECEIPT

2017 TOWN & COUNTY TAXES RECEIVER'S STUB

02/28/2017

03/31/2017

Pay By: 01/31/2017

0.00 2.71

5.42

270.80 270.80 270.80 273.51 270.80 276.22

Bill No. 001093 044200 22.002-2-2.1

Bank Code

TOTAL TAXES DUE

\$270.80

Schwab Jason E 10089 Pidgeon Hill Rd Delevan, NY 14042

Freedom

Yorkshire/pioneer

Cheeseman Hill Rd

Town of:

School:

Property Address:



* For Fiscal Year 01/01/2017 to 12/31/2017

* Warrant Date 01/01/2017

Bill No. Sequence No.

001094

Page No. 1 of 1

1117

MAKE CHECKS PAYABLE TO:

Freedom Tax Collector 1188 Eagle Street POB 89 Sandusky, NY 14133

716-492-0961 ext 1

TO PAY IN PERSON

1188 Eagle St Mon 9:00AM-1PM Wed noon-3PM (Jan only) Thurs 12-3PM (Jan only) & 6-8

Fri 9:00AM-1PM Sat 9:00AM - Noon

Schwab Joseph L Schwab Lori J 4582 Hunting Trl Lake Worth, FL 33467

SWIS S/B/L ADDRESS & LEGAL DESCRIPTION & CK DIGIT

5.004-1-15.14 044200

Address: 1971 Clear Meadow Ln

Town of: Freedom

School: Yorkshire/pioneer

NYS Tax & Finance School District Code:

210 - 1 Family Res Roll Sect. 1

Parcel Acreage: 5.01

Account No.

Bank Code

CNTY 21,300,484 **Estimated State Aid:** 160,900

100.00

160,900

TOWN 92,000

PROPERTY TAXPAYER'S BILL OF RIGHTS

The Total Assessed Value of this property is:

The Uniform Percentage of Value used to establish assessments in your municipality was: The assessor estimates the Full Market Value of this property as of July 1, 2015 was:

If you feel your assessment is too high, you have the right to seek a reduction in the future. For further information,

please talk to your assessor or go to www.cattco.org/real_property. Please note that the period for filing complaints on the above assessment has passed.

Value Tax Purpose Full Value Estimate Value Exemption Exemption Tax Purpose Full Value Estimate

PROPERTY TAXE Taxing Purpose	<u>ES</u>	Total Tax Levy	% Change From <u>Prior Year</u>	Taxable Assessed Value or Units	Rates per \$1000 or per Unit	Tax Amount
County Tax - 2017		54,596,538	2.2	160,900.00	12.854959	2,068.36
Town Tax - 2017		486,474	0.5	160,900.00	4.152014	668.06
Arcade Fire	TOTAL	45,669	-13.8	160,900.00	.542396	87.27
If 65 or over, and this is your primary residence, you may be						

eligible for a Sr. Citizen exemption. You must apply by 3/1. For more information, call your assessor at 716/492-0961

Property description(s): 15 06 04

Penaity/Interest	Amount	<u> 1 otal Due</u>	,
0.00	2,823.69	2,823.69	
28.24	2,823.69	2,851.93	
56.47	2,823.69	2,880.16	
	0.00 28.24	0.00 2,823.69 28.24 2,823.69	0.00 2,823.69 2,823.69 28.24 2,823.69 2,851.93

TOTAL TAXES DUE

\$2,823.69

Apply For Third Party Notification By: 12/15/2017

CHECK BOX [] AND RETURN ENTIRE BILL FOR RECEIPT

2017 TOWN & COUNTY TAXES RECEIVER'S STUB

Pay By: 01/31/2017

02/28/2017

03/31/2017

0.00 2,823.69 28.24 2,823.69 56.47 2,823.69 2,823.69 2,851.93

2,880.16

001094 044200 5.004-1-15.14

Bank Code

Bill No.

TOTAL TAXES DUE

\$2,823.69

Schwab Joseph L Schwab Lori J 4582 Hunting Trl Lake Worth, FL 33467

Freedom

Yorkshire/pioneer

1971 Clear Meadow Ln

Town of:

School:

Property Address:



* For Fiscal Year 01/01/2017 to 12/31/2017

MAKE CHECKS PAYABLE TO:

Freedom Tax Collector

Sandusky, NY 14133

716-492-0961 ext 1

1188 Eagle Street POB 89

* Warrant Date 01/01/2017

Bill No. Sequence No.

001095 1118

Page No. 1 of 1

SWIS S/B/L ADDRESS & LEGAL DESCRIPTION & CK DIGIT

13.002-1-27.7 044200 Address: Cheney Rd Town of: Freedom

School: Yorkshire/pioneer

NYS Tax & Finance School District Code:

314 - Rural vac<10 Roll Sect. 1 Parcel Acreage: 1.88

Account No.

Bank Code

CNTY 21,300,484

Estimated State Aid:

TOWN 92,000

9,500

PROPERTY TAXPAYER'S BILL OF RIGHTS The Total Assessed Value of this property is:

For more information, call your assessor at 716/492-0961

Schwan Brandon

Zavarella Brittany M. 3855 Bartz Rd

Strykersville, NY 14145

The Uniform Percentage of Value used to establish assessments in your municipality was: 100.00 The assessor estimates the Full Market Value of this property as of July 1, 2015 was: 9,500

TO PAY IN PERSON

Wed noon-3PM (Jan only)

Fri 9:00AM-1PM

Sat 9:00AM - Noon

1188 Eagle St Mon 9:00AM-1PM

Thurs 12-3PM (Jan only) & 6-8

If you feel your assessment is too high, you have the right to seek a reduction in the future. For further information, please talk to your assessor or go to www.cattco.org/real_property. Please note that the period for filing complaints on the above assessment has passed.

Value Tax Purpose Full Value Estimate Value Exemption Exemption Tax Purpose Full Value Estimate

PROPERTY TAX	<u>ES</u>		% Change From	Taxable Assessed Value or Units	Rates per \$1000	
Taxing Purpose		Total Tax Levy	Prior Year		or per Unit	Tax Amount
County Tax - 2017		54,596,538	2.2	9,500.00	12.854959	122.12
Town Tax - 2017		486,474	0.5	9,500.00	4.152014	39.44
Arcade Fire	TOTAL	45,669	-13.8	9,500.00	.542396	5.15
If 65 or over, and this is your primary residence, you may be						
eligible for a Sr. Cit	tizen exemption.	You must apply by 3/1.				

Property description(s): 14 06 04

PENALTY SCHEDULE	Penaity/Interest	<u>Amount</u>	<u> 1 otal Due</u>	TOTAL TAVES DIE
Due By: 01/31/2017	0.00	166.71	166.71	TOTAL TAXES DUE
02/28/2017	1.67	166.71	168.38	
03/31/2017	3.33	166.71	170.04	

\$166.71

Apply For Third Party Notification By: 12/15/2017

CHECK BOX [] AND RETURN ENTIRE BILL FOR RECEIPT

Bill No. 001095 2017 TOWN & COUNTY TAXES 044200 13.002-1-27.7 RECEIVER'S STUB Town of: Freedom Pay By: 01/31/2017 **Bank Code** 0.00 166.71 166.71 School: Yorkshire/pioneer 02/28/2017 1.67 166.71 168.38 Property Address: TOTAL TAXES DUE Cheney Rd 03/31/2017 166.71 170.04 3.33 \$166.71

Schwan Brandon Zavarella Brittany M. 3855 Bartz Rd Strykersville, NY 14145



* For Fiscal Year 01/01/2017 to 12/31/2017

* Warrant Date 01/01/2017

Bill No. Sequence No.

001096 1119

Page No.

1 of 1

MAKE CHECKS PAYABLE TO:

Freedom Tax Collector 1188 Eagle Street POB 89 Sandusky, NY 14133

716-492-0961 ext 1

TO PAY IN PERSON

Sat 9:00AM - Noon

1188 Eagle St Mon 9:00AM-1PM Wed noon-3PM (Jan only) Thurs 12-3PM (Jan only) & 6-8 Fri 9:00AM-1PM

Schwan Heather 11385 Rte. 98 Rd Freedom, NY 14065

SWIS S/B/L ADDRESS & LEGAL DESCRIPTION & CK DIGIT

6.003-2-17 044200 Address: 11658 Rte 98 Town of: Freedom

School: Yorkshire/pioneer

NYS Tax & Finance School District Code:

60,000

100.00

60,000

210 - 1 Family Res Roll Sect. 1 **Parcel Dimensions:**

Account No.

80.00 X 150.00

Bank Code

Estimated State Aid:

CNTY 21,300,484

TOWN 92,000

PROPERTY TAXPAYER'S BILL OF RIGHTS

The Total Assessed Value of this property is:

For more information, call your assessor at 716/492-0961

The Uniform Percentage of Value used to establish assessments in your municipality was: The assessor estimates the Full Market Value of this property as of July 1, 2015 was:

If you feel your assessment is too high, you have the right to seek a reduction in the future. For further information, please talk to your assessor or go to www.cattco.org/real_property. Please note that the period for filing complaints on the above assessment has passed.

Value Tax Purpose Full Value Estimate Value Exemption Exemption Tax Purpose Full Value Estimate

PROPERTY TAXES	<u>S</u>		% Change From	Taxable Assessed Value or Units	Rates per \$1000	
Taxing Purpose		Total Tax Levy	Prior Year		or per Unit	Tax Amount
County Tax - 2017		54,596,538	2.2	60,000.00	12.854959	771.30
Town Tax - 2017		486,474	0.5	60,000.00	4.152014	249.12
School Relevy						891.80
Arcade Fire	TOTAL	45,669	-13.8	60,000.00	.542396	32.54
Light	TOTAL	2,500	0.0	60,000.00	.249813	14.99
If 65 or over, and this is your primary residence, you may be						
eligible for a Sr. Citizen exemption. You must apply by 3/1.						

Property description(s): 07 06 04

PENALTY SCHEDULE	renaity/interest	Amount	Total Due
Due By: 01/31/2017	0.00	1,959.75	1,959.75
02/28/2017	19.60	1,959.75	1,979.35
03/31/2017	39.20	1,959.75	1,998.95

TOTAL TAXES DUE

\$1,959.75

Apply For Third Party Notification By: 12/15/2017

CHECK BOX [] AND RETURN ENTIRE BILL FOR RECEIPT

Bill No. 001096 2017 TOWN & COUNTY TAXES RECEIVER'S STUB 044200 6.003-2-17 Town of: Freedom Pay By: 01/31/2017 **Bank Code** 0.00 1.959.75 1.959.75 School: Yorkshire/pioneer 02/28/2017 19.60 1,959.75 1,979.35 Property Address: 11658 Rte 98 TOTAL TAXES DUE 03/31/2017 39.20 1,959.75 1,998.95 \$1,959.75

Schwan Heather 11385 Rte. 98 Rd Freedom, NY 14065



* For Fiscal Year 01/01/2017 to 12/31/2017

* Warrant Date 01/01/2017

Bill No. Sequence No. Page No.

001097 1120

1 of 1

MAKE CHECKS PAYABLE TO:

Freedom Tax Collector

Sandusky, NY 14133

716-492-0961 ext 1

1188 Eagle Street POB 89

TO PAY IN PERSON

1188 Eagle St Mon 9:00AM-1PM Wed noon-3PM (Jan only) Thurs 12-3PM (Jan only) & 6-8

Fri 9:00AM-1PM Sat 9:00AM - Noon

SCHWARTZ DEAN SCHWARTZ MICHELLE

11354 Brown Schoolhouse Rd

Freedom, NY 14065

SWIS S/B/L ADDRESS & LEGAL DESCRIPTION & CK DIGIT

13.002-1-5.2 044200

Address: 11354 Brown School House Rd

Town of: Freedom

School: Yorkshire/pioneer

NYS Tax & Finance School District Code:

210 - 1 Family Res Roll Sect. 1

Parcel Acreage: 9.50

Account No.

Bank Code

Estimated State Aid:

91,100

100.00

91,100

CNTY 21,300,484

TOWN 92,000

PROPERTY TAXPAYER'S BILL OF RIGHTS

The Total Assessed Value of this property is:

The Uniform Percentage of Value used to establish assessments in your municipality was: The assessor estimates the Full Market Value of this property as of July 1, 2015 was:

If you feel your assessment is too high, you have the right to seek a reduction in the future. For further information, please talk to your assessor or go to www.cattco.org/real_property. Please note that the period for filing complaints

on the above assessment has passed.

For more information, call your assessor at 716/492-0961

Value Tax Purpose Full Value Estimate Value Exemption Exemption Tax Purpose Full Value Estimate

PROPERTY TAX Taxing Purpose	<u>ŒS</u>	Total Tax Levy	% Change From <u>Prior Year</u>	Taxable Assessed Value or Units	Rates per \$1000 or per Unit	Tax Amount
County Tax - 2017		54,596,538	2.2	91,100.00	12.854959	1,171.09
Town Tax - 2017		486,474	0.5	91,100.00	4.152014	378.25
Arcade Fire	TOTAL	45,669	-13.8	91,100.00	.542396	49.41
If 65 or over, and t	his is your prima	ry residence, you may be				
eligible for a Sr. Ci	itizen exemption	You must apply by 3/1.				

Property description(s): 14 06 04

Penalty/Interest	<u>Amount</u>	Total Due
0.00	1,598.75	1,598.75
15.99	1,598.75	1,614.74
31.98	1,598.75	1,630.73
	0.00 15.99	0.00 1,598.75 15.99 1,598.75

TOTAL TAXES DUE

\$1,598.75

Apply For Third Party Notification By: 12/15/2017

CHECK BOX [] AND RETURN ENTIRE BILL FOR RECEIPT

Bill No. 001097 2017 TOWN & COUNTY TAXES 044200 13.002-1-5.2 RECEIVER'S STUB Freedom Town of: Pay By: 01/31/2017 **Bank Code** 0.00 1.598.75 1,598.75 School: Yorkshire/pioneer 02/28/2017 15.99 1,598.75 1,614.74 Property Address: 11354 Brown School House Rd TOTAL TAXES DUE 03/31/2017 31.98 1,598.75 1,630.73 \$1,598.75

SCHWARTZ DEAN SCHWARTZ MICHELLE 11354 Brown Schoolhouse Rd Freedom, NY 14065



* For Fiscal Year 01/01/2017 to 12/31/2017

* Warrant Date 01/01/2017

Bill No. Sequence No.

Page No.

001098

1121 1 of 1

MAKE CHECKS PAYABLE TO:

Freedom Tax Collector 1188 Eagle Street POB 89 Sandusky, NY 14133

716-492-0961 ext 1

TO PAY IN PERSON

1188 Eagle St Mon 9:00AM-1PM Wed noon-3PM (Jan only) Thurs 12-3PM (Jan only) & 6-8

Fri 9:00AM-1PM Sat 9:00AM - Noon

Schweickert Henry Schweicert Jennifer 10345 Marble Springs Rd Delevan, NY 14042

SWIS S/B/L ADDRESS & LEGAL DESCRIPTION & CK DIGIT

044200 22.002-1-9

Address: 10345 Marble Springs Rd

Town of: Freedom

School: Yorkshire/pioneer

NYS Tax & Finance School District Code:

210 - 1 Family Res Roll Sect. 1 **Parcel Dimensions:** 122.40 X 195.00

Account No. 0224

Bank Code

CNTY 21,300,484 **Estimated State Aid:**

28,000

TOWN 92,000

PROPERTY TAXPAYER'S BILL OF RIGHTS

The Total Assessed Value of this property is:

The Uniform Percentage of Value used to establish assessments in your municipality was: 100.00 The assessor estimates the Full Market Value of this property as of July 1, 2015 was: 28,000

If you feel your assessment is too high, you have the right to seek a reduction in the future. For further information, please talk to your assessor or go to www.cattco.org/real_property. Please note that the period for filing complaints

on the above assessment has passed. Value Tay Purpose

on the above assessment has passed.							
Exemption	Value	Tax Purpose	Full Value Estimate	Exemption	Value	Tax Purpose	Full Value Estimate

PROPERTY TAXE Taxing Purpose	E <u>S</u>	Total Tax Levy	% Change From <u>Prior Year</u>	Taxable Assessed Value or Units	Rates per \$1000 or per Unit	Tax Amount
County Tax - 2017		54,596,538	2.2	28,000.00	12.854959	359.94
Town Tax - 2017		486,474	0.5	28,000.00	4.152014	116.26
School Relevy						416.17
Delevan Fire	TOTAL	10,000	0.0	28,000.00	.422232	11.82
If 65 or over, and thi	is is your prima	ry residence, you may be				

eligible for a Sr. Citizen exemption. You must apply by 3/1. For more information, call your assessor at 716/492-0961 Taxes from one or more prior levies remain due and owing. For payment information contact the County Treasurers

Office at 716/701-3296 or 716/938-2290.

CONTINUED FAILURE TO PAY ALL OF THE TAXES LEVIED AGAINST THE

PROPERTY WILL RESULT IN THE LOSS OF YOUR PROPERTY.

Property description(s): 18 06 04

PENALTY SCHEDULE	Penalty/Interest	Amount	Total Due	TOTAL TANK
Due By: 01/31/2017	0.00	904.19	904.19	TOTAL TAXI
02/28/2017	9.04	904.19	913.23	
03/31/2017	18.08	904.19	922.27	

ES DUE

18.08

\$904.19

001098

\$904.19

** Prior Taxes Due **

22.002-1-9

Apply For Third Party Notification By: 12/15/2017

922.27

CHECK BOX [] AND RETURN ENTIRE BILL FOR RECEIPT

Bill No. 2017 TOWN & COUNTY TAXES RECEIVER'S STUB 044200 Freedom Town of: Pay By: 01/31/2017 **Bank Code** 0.00 904.19 904.19 School: Yorkshire/pioneer 02/28/2017 9.04 904.19 913.23 TOTAL TAXES DUE Property Address: 10345 Marble Springs Rd

03/31/2017

Schweickert Henry Schweicert Jennifer 10345 Marble Springs Rd Delevan, NY 14042

904.19

* For Fiscal Year 01/01/2017 to 12/31/2017

* Warrant Date 01/01/2017

Bill No. Sequence No.

001099 1122

1 of 1

Page No.

MAKE CHECKS PAYABLE TO:

Freedom Tax Collector 1188 Eagle Street POB 89 Sandusky, NY 14133

716-492-0961 ext 1

TO PAY IN PERSON

Sat 9:00AM - Noon

1188 Eagle St Mon 9:00AM-1PM Wed noon-3PM (Jan only) Thurs 12-3PM (Jan only) & 6-8 Fri 9:00AM-1PM

Seagrave Kimberly M 19 Bray Rd

Arcade, NY 14009

SWIS S/B/L ADDRESS & LEGAL DESCRIPTION & CK DIGIT

6.004-1-10.2 044200 Address: 19 Bray Rd Town of: Freedom

School: Yorkshire/pioneer

NYS Tax & Finance School District Code:

127,000

100.00

127,000

210 - 1 Family Res Roll Sect. 1 Parcel Acreage: 10.00

Account No.

Bank Code

Estimated State Aid:

CNTY 21,300,484

TOWN 92,000

PROPERTY TAXPAYER'S BILL OF RIGHTS

The Total Assessed Value of this property is:

The Uniform Percentage of Value used to establish assessments in your municipality was: The assessor estimates the Full Market Value of this property as of July 1, 2015 was:

If you feel your assessment is too high, you have the right to seek a reduction in the future. For further information, please talk to your assessor or go to www.cattco.org/real_property. Please note that the period for filing complaints on the above assessment has passed.

For more information, call your assessor at 716/492-0961

Value Tax Purpose Full Value Estimate Value Exemption Exemption Tax Purpose Full Value Estimate

PROPERTY TAXES			% Change From	Taxable Assessed Value or Units	Rates per \$1000	
Taxing Purpose		Total Tax Levy	Prior Year		or per Unit	Tax Amount
County Tax - 2017		54,596,538	2.2	127,000.00	12.854959	1,632.58
Town Tax - 2017		486,474	0.5	127,000.00	4.152014	527.31
Arcade Fire	TOTAL	45,669	-13.8	127,000.00	.542396	68.88
If 65 or over, and this is your primary residence, you may be						
eligible for a Sr. Citizen exemption. You must apply by 3/1.						

Property description(s): 08 06 03

renaity/interest	Amount	<u> 10tai Due</u>
0.00	2,228.77	2,228.77
22.29	2,228.77	2,251.06
44.58	2,228.77	2,273.35
	0.00 22.29	0.00 2,228.77 22.29 2,228.77

TOTAL TAXES DUE

\$2,228.77

Apply For Third Party Notification By: 12/15/2017

CHECK BOX [] AND RETURN ENTIRE BILL FOR RECEIPT

Bill No. 001099 2017 TOWN & COUNTY TAXES 044200 6.004-1-10.2 RECEIVER'S STUB Freedom Town of: Pay By: 01/31/2017 **Bank Code** 0.00 2,228,77 2,228,77 School: Yorkshire/pioneer 02/28/2017 22.29 2,228.77 2,251.06 Property Address: TOTAL TAXES DUE 19 Bray Rd 03/31/2017 44.58 2,273.35 2.228.77 \$2,228.77

Seagrave Kimberly M 19 Bray Rd Arcade, NY 14009



* For Fiscal Year 01/01/2017 to 12/31/2017

* Warrant Date 01/01/2017

Bill No. Sequence No.

001100 1123

Roll Sect. 1

Page No.

1 of 1

MAKE CHECKS PAYABLE TO:

Freedom Tax Collector 1188 Eagle Street POB 89 Sandusky, NY 14133

716-492-0961 ext 1

TO PAY IN PERSON

1188 Eagle St Mon 9:00AM-1PM Wed noon-3PM (Jan only) Thurs 12-3PM (Jan only) & 6-8 Fri 9:00AM-1PM

Sat 9:00AM - Noon

Semrau James R Sr Semrau Anne L 263 Bray Rd Arcade, NY 14009

SWIS S/B/L ADDRESS & LEGAL DESCRIPTION & CK DIGIT

6.004-1-4.31 044200 Address: 263 Bray Rd Town of: Freedom

School: Yorkshire/pioneer

NYS Tax & Finance School District Code:

107,200

100.00

107,200

210 - 1 Family Res Parcel Acreage: 5.15 1414

Account No. **Bank Code** 012

Estimated State Aid:

CNTY 21,300,484

TOWN 92,000

PROPERTY TAXPAYER'S BILL OF RIGHTS

The Total Assessed Value of this property is:

The Uniform Percentage of Value used to establish assessments in your municipality was: The assessor estimates the Full Market Value of this property as of July 1, 2015 was:

If you feel your assessment is too high, you have the right to seek a reduction in the future. For further information, please talk to your assessor or go to www.cattco.org/real_property. Please note that the period for filing complaints on the above assessment has passed.

For more information, call your assessor at 716/492-0961

Value Tax Purpose Full Value Estimate Value Exemption Exemption Tax Purpose Full Value Estimate Cw_15_vet/ 12,000 COUNTY 12,000

PROPERTY TAXES Taxing Purpose		Total Tax Levy	% Change From <u>Prior Year</u>	Taxable Assessed Value or Units	Rates per \$1000 or per Unit	Tax Amount
County Tax - 2017		54,596,538	2.2	95,200.00	12.854959	1,223.79
Town Tax - 2017		486,474	0.5	107,200.00	4.152014	445.10
Arcade Fire	TOTAL	45,669	-13.8	107,200.00	.542396	58.14
If 65 or over, and this is your primary residence, you may be						
eligible for a Sr. Citizen exemption. You must apply by 3/1.						

Property description(s): 16 6 3

PENALTY SCHEDULE	Penalty/Interest	<u>Amount</u>	Total Due
Due By: 01/31/2017	0.00	1,727.03	1,727.03
02/28/2017	17.27	1,727.03	1,744.30
03/31/2017	34.54	1,727.03	1,761.57

TOTAL TAXES DUE

\$1,727.03

Apply For Third Party Notification By: 12/15/2017

CHECK BOX [] AND RETURN ENTIRE BILL FOR RECEIPT

Bill No. 001100 2017 TOWN & COUNTY TAXES 044200 6.004-1-4.31 RECEIVER'S STUB Freedom Town of: Pay By: 01/31/2017 Bank Code 012 0.00 1,727.03 1,727.03 School: Yorkshire/pioneer 02/28/2017 17.27 1,727.03 1,744.30 Property Address: 263 Bray Rd TOTAL TAXES DUE 1,727.03 03/31/2017 34.54 1,761.57 \$1,727.03

Semrau James R Sr Semrau Anne L 263 Bray Rd Arcade, NY 14009



* For Fiscal Year 01/01/2017 to 12/31/2017

* Warrant Date 01/01/2017

Bill No. Sequence No.

001101 1124

Page No. 1 of 1

MAKE CHECKS PAYABLE TO:

Freedom Tax Collector 1188 Eagle Street POB 89 Sandusky, NY 14133

716-492-0961 ext 1

TO PAY IN PERSON

Sat 9:00AM - Noon

1188 Eagle St Mon 9:00AM-1PM Wed noon-3PM (Jan only) Thurs 12-3PM (Jan only) & 6-8 Fri 9:00AM-1PM

Setlock William J Setlock Jean M 219 Freedom Rd Freedom, NY 14065

SWIS S/B/L ADDRESS & LEGAL DESCRIPTION & CK DIGIT

14.002-2-13.4 044200 Address: 219 Freedom Rd Town of: Freedom

Yorkshire/pioneer School:

NYS Tax & Finance School District Code:

27,100

100.00

27,100

270 - Mfg housing Roll Sect. 1 **Parcel Dimensions:** 150.00 X 300.00

Account No. 0868 **Bank Code** 012

Estimated State Aid:

CNTY 21,300,484

TOWN 92,000

PROPERTY TAXPAYER'S BILL OF RIGHTS

The Total Assessed Value of this property is:

For more information, call your assessor at 716/492-0961

The Uniform Percentage of Value used to establish assessments in your municipality was: The assessor estimates the Full Market Value of this property as of July 1, 2015 was:

If you feel your assessment is too high, you have the right to seek a reduction in the future. For further information, please talk to your assessor or go to www.cattco.org/real_property. Please note that the period for filing complaints on the above assessment has passed.

Value Tax Purpose Full Value Estimate Value Exemption Exemption Tax Purpose Full Value Estimate 4,065 CO/TOWN/SCH Vetwar Cts 4,065

PROPERTY TAXES Taxing Purpose		Total Tax Levy	% Change From <u>Prior Year</u>	Taxable Assessed Value or Units	Rates per \$1000 or per Unit	Tax Amount
County Tax - 2017		54,596,538	2.2	23,035.00	12.854959	296.11
Town Tax - 2017		486,474	0.5	23,035.00	4.152014	95.64
Arcade Fire	TOTAL	45,669	-13.8	27,100.00	.542396	14.70
If 65 or over, and this is your primary residence, you may be						
eligible for a Sr. Citizen exemption. You must apply by 3/1.						

Property description(s): 05 06 03

Penalty/Interest	<u>Amount</u>	Total Due
0.00	406.45	406.45
4.06	406.45	410.51
8.13	406.45	414.58
	0.00 4.06	0.00 406.45 4.06 406.45

TOTAL TAXES DUE

\$406.45

Apply For Third Party Notification By: 12/15/2017

CHECK BOX [] AND RETURN ENTIRE BILL FOR RECEIPT

Bill No. 001101 2017 TOWN & COUNTY TAXES 044200 14.002-2-13.4 RECEIVER'S STUB Town of: Freedom Pay By: 01/31/2017 Bank Code 012 0.00 406.45 406.45 School: Yorkshire/pioneer 02/28/2017 4.06 406.45 410.51 Property Address: 219 Freedom Rd TOTAL TAXES DUE 03/31/2017 406.45 414.58 8.13 \$406.45

Setlock William J Setlock Jean M 219 Freedom Rd Freedom, NY 14065



* For Fiscal Year 01/01/2017 to 12/31/2017

* Warrant Date 01/01/2017

Bill No. Sequence No.

001102 1125

Page No.

1 of 1

MAKE CHECKS PAYABLE TO:

Freedom Tax Collector 1188 Eagle Street POB 89 Sandusky, NY 14133

716-492-0961 ext 1

TO PAY IN PERSON

1188 Eagle St Mon 9:00AM-1PM Wed noon-3PM (Jan only) Thurs 12-3PM (Jan only) & 6-8 Fri 9:00AM-1PM

Sat 9:00AM - Noon

Shanley Colleen V 11657 Rte 98 Freedom, NY 14065

SWIS S/B/L ADDRESS & LEGAL DESCRIPTION & CK DIGIT

6.003-2-12 044200 Address: 11647 Rte 98 Town of: Freedom

School: Yorkshire/pioneer

NYS Tax & Finance School District Code:

108,900

210 - 1 Family Res Roll Sect. 1 Parcel Acreage: 1.10

Account No. 0181 **Bank Code** 017

Estimated State Aid:

CNTY 21,300,484

TOWN 92,000

PROPERTY TAXPAYER'S BILL OF RIGHTS

The Total Assessed Value of this property is:

The Uniform Percentage of Value used to establish assessments in your municipality was: 100.00 The assessor estimates the Full Market Value of this property as of July 1, 2015 was: 108,900

If you feel your assessment is too high, you have the right to seek a reduction in the future. For further information, please talk to your assessor or go to www.cattco.org/real_property. Please note that the period for filing complaints

on the above assessment has passed.

For more information, call your assessor at 716/492-0961

Value Tax Purpose Full Value Estimate Value Exemption Exemption Tax Purpose Full Value Estimate

PROPERTY TA Taxing Purpose		Total Tax Levy	% Change From <u>Prior Year</u>	Taxable Assessed Value or Units	Rates per \$1000 or per Unit	Tax Amount		
County Tax - 201	7	54,596,538	2.2	108,900.00	12.854959	1,399.91		
Town Tax - 2017		486,474	0.5	108,900.00	4.152014	452.15		
Arcade Fire	TOTAL	45,669	-13.8	108,900.00	.542396	59.07		
Light	TOTAL	2,500	0.0	108,900.00	.249813	27.20		
If 65 or over, and this is your primary residence, you may be								
eligible for a Sr. C	eligible for a Sr. Citizen exemption. You must apply by 3/1.							

Property description(s): 07 06 04

PENALTY SCHEDULE	renaity/interest	Amount	Total Due
Due By: 01/31/2017	0.00	1,938.33	1,938.33
02/28/2017	19.38	1,938.33	1,957.71
03/31/2017	38.77	1,938.33	1,977.10

TOTAL TAXES DUE

\$1,938.33

Apply For Third Party Notification By: 12/15/2017

CHECK BOX [] AND RETURN ENTIRE BILL FOR RECEIPT

Bill No. 001102 2017 TOWN & COUNTY TAXES 044200 RECEIVER'S STUB 6.003-2-12 Town of: Freedom Pay By: 01/31/2017 Bank Code 017 0.00 1.938.33 1.938.33 School: Yorkshire/pioneer 02/28/2017 19.38 1,938.33 1,957.71 Property Address: 11647 Rte 98 TOTAL TAXES DUE 03/31/2017 38.77 1,938.33 1,977.10 \$1,938.33

Shanley Colleen V 11657 Rte 98 Freedom, NY 14065



* For Fiscal Year 01/01/2017 to 12/31/2017

* Warrant Date 01/01/2017

Bill No. Sequence No.

001103

Page No.

1126 1 of 1

MAKE CHECKS PAYABLE TO:

Freedom Tax Collector 1188 Eagle Street POB 89 Sandusky, NY 14133

716-492-0961 ext 1

TO PAY IN PERSON

1188 Eagle St Mon 9:00AM-1PM Wed noon-3PM (Jan only) Thurs 12-3PM (Jan only) & 6-8

Fri 9:00AM-1PM Sat 9:00AM - Noon

Shannon James V Shannon Mary M 10717 Marble Springs Rd

Delevan, NY 14042

SWIS S/B/L ADDRESS & LEGAL DESCRIPTION & CK DIGIT

13.004-1-15.2 044200

Address: 10717 Marble Springs Rd

Town of: Freedom

School: Yorkshire/pioneer

NYS Tax & Finance School District Code:

240 - Rural res Roll Sect. 1

Parcel Acreage: 124.00

Account No. 1266

Bank Code

CNTY 21,300,484 **Estimated State Aid:**

299,900

TOWN 92,000

PROPERTY TAXPAYER'S BILL OF RIGHTS

The Total Assessed Value of this property is:

The Uniform Percentage of Value used to establish assessments in your municipality was: 100.00 The assessor estimates the Full Market Value of this property as of July 1, 2015 was: 299,900

If you feel your assessment is too high, you have the right to seek a reduction in the future. For further information, please talk to your assessor or go to www.cattco.org/real_property. Please note that the period for filing complaints on the above assessment has passed.

Exemption	<u>Value Tax Purpose</u> <u>Full Value Estima</u>	<u>Exemption</u>	<u>Value</u> <u>Tax Purpose</u>	Full Value Estimate
Vetcom Cts	20,000 CO/TOWN/SCH 20,000	Ag Dist	18,540 CO/TOWN/SCH	18,540

PROPERTY TAXE	<u>S</u>		% Change From	Taxable Assessed Value or Units	Rates per \$1000	
Taxing Purpose		Total Tax Levy	Prior Year		or per Unit	Tax Amount
County Tax - 2017		54,596,538	2.2	261,360.00	12.854959	3,359.77
Town Tax - 2017		486,474	0.5	261,360.00	4.152014	1,085.17
Delevan Fire	TOTAL	10,000	0.0	299,900.00	.422232	126.63
If 65 or over, and this is your primary residence, you may be						
eligible for a Sr. Citizen exemption. You must apply by 3/1.						
For more information, call your assessor at 716/492-0961						

MAY BE SUBJECT TO PAYMENT UNDER AG DIST LAW UNTIL 2020

Property description(s): 27 06 04

renaity/interest	Amount	Total Due	TO
0.00	4,571.57	4,571.57	TO
45.72	4,571.57	4,617.29	
91.43	4,571.57	4,663.00	
	0.00 45.72	0.00 4,571.57 45.72 4,571.57	0.00 4,571.57 4,571.57 45.72 4,571.57 4,617.29

OTAL TAXES DUE

\$4,571.57

Apply For Third Party Notification By: 12/15/2017

CHECK BOX [] AND RETURN ENTIRE BILL FOR RECEIPT

Bill No. 001103 2017 TOWN & COUNTY TAXES 044200 13.004-1-15.2 RECEIVER'S STUB Town of: Freedom Pay By: 01/31/2017 **Bank Code** 0.00 4.571.57 4.571.57 School: Yorkshire/pioneer 02/28/2017 45.72 4,571.57 4,617.29 Property Address: 10717 Marble Springs Rd TOTAL TAXES DUE 03/31/2017 91.43 4,571.57 4,663.00 \$4,571.57

Shannon James V Shannon Mary M 10717 Marble Springs Rd Delevan, NY 14042



* For Fiscal Year 01/01/2017 to 12/31/2017

* Warrant Date 01/01/2017

Bill No. Sequence No.

001104 1127

Page No.

1 of 1

MAKE CHECKS PAYABLE TO:

Freedom Tax Collector 1188 Eagle Street POB 89 Sandusky, NY 14133

716-492-0961 ext 1

TO PAY IN PERSON

Wed noon-3PM (Jan only)

Fri 9:00AM-1PM

Sat 9:00AM - Noon

1188 Eagle St Mon 9:00AM-1PM

Thurs 12-3PM (Jan only) & 6-8

22.002-2-1.4 044200

Address: Marble Springs Rd

Town of: Freedom

School: Yorkshire/pioneer

NYS Tax & Finance School District Code:

73,800

SWIS S/B/L ADDRESS & LEGAL DESCRIPTION & CK DIGIT

322 - Rural vac>10 Roll Sect. 1

Parcel Acreage:

81.00

Account No.

Bank Code

Estimated State Aid:

CNTY 21,300,484

TOWN 92,000

PROPERTY TAXPAYER'S BILL OF RIGHTS

Shannon James V

Shannon Mary M 10717 Marble Springs Rd

Delevan, NY 14042

The Total Assessed Value of this property is:

The Uniform Percentage of Value used to establish assessments in your municipality was:

100.00 The assessor estimates the Full Market Value of this property as of July 1, 2015 was: 73,800

If you feel your assessment is too high, you have the right to seek a reduction in the future. For further information, please talk to your assessor or go to www.cattco.org/real_property. Please note that the period for filing complaints on the above assessment has passed.

Value Tax Purpose Full Value Estimate Value Exemption Exemption Tax Purpose Full Value Estimate Ag Dist 6,805 CO/TOWN/SCH 6,805

PROPERTY TAXES		% Change From Taxable Assessed Va	Taxable Assessed Value or Units	Rates per \$1000		
Taxing Purpose		Total Tax Levy	Prior Year		or per Unit	Tax Amount
County Tax - 2017		54,596,538	2.2	66,995.00	12.854959	861.22
Town Tax - 2017		486,474	0.5	66,995.00	4.152014	278.16
Delevan Fire	TOTAL	10,000	0.0	73,800.00	.422232	31.16
If 65 or over, and this is your primary residence, you may be						
eligible for a Sr. Citizen exemption. You must apply by 3/1.						

03/31/2017

MAY BE SUBJECT TO PAYMENT UNDER AG DIST LAW UNTIL 2020

For more information, call your assessor at 716/492-0961

Property description(s): 18,19 6 4

PENALTY SCHEDULE	Penaity/Interest	<u>Amount</u>	Total Due
Due By: 01/31/2017	0.00	1,170.54	1,170.54
02/28/2017	11.71	1,170.54	1,182.25
03/31/2017	23.41	1,170.54	1,193.95

TOTAL TAXES DUE

23.41

\$1,170.54

\$1,170.54

Apply For Third Party Notification By: 12/15/2017

1,193.95

CHECK BOX [] AND RETURN ENTIRE BILL FOR RECEIPT

Bill No. 001104 2017 TOWN & COUNTY TAXES 044200 22.002-2-1.4 RECEIVER'S STUB Pay By: 01/31/2017 **Bank Code** 0.00 1.170.54 1.170.54 02/28/2017 11.71 1,170.54 1,182.25 TOTAL TAXES DUE 1,170.54

Shannon James V Shannon Mary M 10717 Marble Springs Rd Delevan, NY 14042

Freedom

Yorkshire/pioneer

Marble Springs Rd

Town of:

School:

Property Address:



* For Fiscal Year 01/01/2017 to 12/31/2017

* Warrant Date 01/01/2017

Bill No. Sequence No.

4.90

001105 1128

Page No.

1 of 1

MAKE CHECKS PAYABLE TO:

Freedom Tax Collector 1188 Eagle Street POB 89 Sandusky, NY 14133

716-492-0961 ext 1

TO PAY IN PERSON

Sat 9:00AM - Noon

1188 Eagle St Mon 9:00AM-1PM Wed noon-3PM (Jan only) Thurs 12-3PM (Jan only) & 6-8 Fri 9:00AM-1PM

Sharp Ronald D 11660 Bixby Hill Rd Arcade, NY 14009

SWIS S/B/L ADDRESS & LEGAL DESCRIPTION & CK DIGIT

5.004-1-11.5 044200

Address: 11660 Bixby Hill Rd

Town of: Freedom

School: Yorkshire/pioneer

NYS Tax & Finance School District Code:

270 - Mfg housing Roll Sect. 1

39,300

100.00

39,300

Parcel Acreage: Account No.

Bank Code

Estimated State Aid:

CNTY 21,300,484

TOWN 92,000

PROPERTY TAXPAYER'S BILL OF RIGHTS

The Total Assessed Value of this property is:

The Uniform Percentage of Value used to establish assessments in your municipality was: The assessor estimates the Full Market Value of this property as of July 1, 2015 was:

If you feel your assessment is too high, you have the right to seek a reduction in the future. For further information, please talk to your assessor or go to www.cattco.org/real_property. Please note that the period for filing complaints

on the above assessment has passed.

For more information, call your assessor at 716/492-0961

Value Tax Purpose Full Value Estimate Value Exemption Exemption Tax Purpose Full Value Estimate

PROPERTY TAXES <u>Taxing Purpose</u>	<u>Tot</u>	al Tax Levy	% Change From <u>Prior Year</u>	Taxable Assessed Value or Units	Rates per \$1000 or per Unit	Tax Amount	
County Tax - 2017		54,596,538	2.2	39,300.00	12.854959	505.20	
Town Tax - 2017		486,474	0.5	39,300.00	4.152014	163.17	
School Relevy						145.86	
Arcade Fire 7	ГОТАL	45,669	-13.8	39,300.00	.542396	21.32	
If 65 or over, and this is your primary residence, you may be							
eligible for a Sr. Citizen exemption. You must apply by 3/1.							

Property description(s): 23 06 04

Penalty/Interest	Amount	<u> 1 otal Due</u>
0.00	835.55	835.55
8.36	835.55	843.91
16.71	835.55	852.26
	0.00 8.36	0.00 835.55 8.36 835.55

TOTAL TAXES DUE

\$835.55

Apply For Third Party Notification By: 12/15/2017

CHECK BOX [] AND RETURN ENTIRE BILL FOR RECEIPT

Bill No. 001105 2017 TOWN & COUNTY TAXES 044200 5.004-1-11.5 RECEIVER'S STUB Freedom Town of: Pay By: 01/31/2017 **Bank Code** 0.00 835.55 835.55 School: Yorkshire/pioneer 02/28/2017 8.36 835.55 843.91 Property Address: 11660 Bixby Hill Rd TOTAL TAXES DUE 03/31/2017 16.71 835.55 852.26 \$835.55

Sharp Ronald D 11660 Bixby Hill Rd Arcade, NY 14009



* For Fiscal Year 01/01/2017 to 12/31/2017

* Warrant Date 01/01/2017

Bill No. Sequence No.

3.00

001106 1129

Page No.

1129 1 of 1

MAKE CHECKS PAYABLE TO:

Freedom Tax Collector 1188 Eagle Street POB 89 Sandusky, NY 14133

716-492-0961 ext 1

TO PAY IN PERSON

Sat 9:00AM - Noon

1188 Eagle St Mon 9:00AM-1PM Wed noon-3PM (Jan only) Thurs 12-3PM (Jan only) & 6-8 Fri 9:00AM-1PM

Sheehee Joel 11041 McMurray Rd Freedom, NY 14065

SWIS S/B/L ADDRESS & LEGAL DESCRIPTION & CK DIGIT

044200 14.002-2-12.3 Address: 11041 McMurry Rd

Town of: Freedom

School: Yorkshire/pioneer

NYS Tax & Finance School District Code:

210 - 1 Family Res Roll Sect. 1

Parcel Acreage:

Account No. 1169

Bank Code

Estimated State Aid: CNTY 21,300,484

92,000

100.00

92,000

TOWN 92,000

PROPERTY TAXPAYER'S BILL OF RIGHTS

The Total Assessed Value of this property is:

The Uniform Percentage of Value used to establish assessments in your municipality was:

The assessor estimates the Full Market Value of this property as of July 1, 2015 was:

If you feel your assessment is too high, you have the right to seek a reduction in the future. For further information, please talk to your assessor or go to www.cattco.org/real_property. Please note that the period for filing complaints on the above assessment has passed.

Exemption Value Tax Purpose Full Value Estimate Exemption Value Tax Purpose Full Value Estimate

PROPERTY TAXE	E <u>S</u>		% Change From	Taxable Assessed Value or Units	Rates per \$1000	
Taxing Purpose		Total Tax Levy	Prior Year	Tunus Tabbesseu Vunue of Chins	or per Unit	Tax Amount
County Tax - 2017		54,596,538	2.2	92,000.00	12.854959	1,182.66
Town Tax - 2017		486,474	0.5	92,000.00	4.152014	381.99
School Relevy						1,367.41
Arcade Fire	TOTAL	45,669	-13.8	92,000.00	.542396	49.90
If 65 or over, and this is your primary residence, you may be						
eligible for a Sr. Citizen exemption. You must apply by 3/1.						
For more information, call your assessor at 716/492-0961						

Property description(s): 05 06 03

Penaity/Interest	Amount	<u> 1 otal Due</u>
0.00	2,981.96	2,981.96
29.82	2,981.96	3,011.78
59.64	2,981.96	3,041.60
	0.00 29.82	0.00 2,981.96 29.82 2,981.96

TOTAL TAXES DUE

\$2,981.96

Apply For Third Party Notification By: 12/15/2017

11041 McMurry Rd

Taxes paid by _____CA CH

CHECK BOX [] AND RETURN ENTIRE BILL FOR RECEIPT

 Pay By:
 01/31/2017
 0.00
 2,981.96
 2,981.96

 02/28/2017
 29.82
 2,981.96
 3,011.78

 03/31/2017
 59.64
 2,981.96
 3,041.60

TOTAL TAXES DUE

044200 14.002-2-12.3

Bill No.

Bank Code

\$2,981.96

001106

Sheehee Joel 11041 McMurray Rd Freedom, NY 14065

Property Address:



* For Fiscal Year 01/01/2017 to 12/31/2017

* Warrant Date 01/01/2017

Bill No. Sequence No.

001107 1130

No. 1 of 1

Page No.

MAKE CHECKS PAYABLE TO:

Freedom Tax Collector 1188 Eagle Street POB 89 Sandusky, NY 14133

716-492-0961 ext 1

TO PAY IN PERSON

Sat 9:00AM - Noon

1188 Eagle St Mon 9:00AM-1PM Wed noon-3PM (Jan only) Thurs 12-3PM (Jan only) & 6-8 Fri 9:00AM-1PM

Sherwood Craig M 2180 Cheesman Hill Rd Delevan, NY 14042

SWIS S/B/L ADDRESS & LEGAL DESCRIPTION & CK DIGIT

044200 22.002-2-2.3

Address: 2180 Cheeseman Hill Rd

Town of: Freedom

School: Yorkshire/pioneer

NYS Tax & Finance School District Code:

59,800

100.00

59,800

210 - 1 Family Res **Roll Sect.** 1 **Parcel Dimensions:** 260.89 X 183.96

Account No. 0023 **Bank Code** 017

Estimated State Aid:

CNTY 21,300,484

TOWN 92,000

PROPERTY TAXPAYER'S BILL OF RIGHTS

The Total Assessed Value of this property is:

For more information, call your assessor at 716/492-0961

The Uniform Percentage of Value used to establish assessments in your municipality was:
The assessor estimates the Full Market Value of this property as of July 1, 2015 was:

If you feel your assessment is too high, you have the right to seek a reduction in the future. For further information, please talk to your assessor or go to www.cattco.org/real_property. Please note that the period for filing complaints on the above assessment has passed.

Exemption Value Tax Purpose Full Value Estimate Exemption Value Tax Purpose Full Value Estimate

PROPERTY TAX Taxing Purpose	<u>ŒS</u>	Total Tax Levy	% Change From <u>Prior Year</u>	Taxable Assessed Value or Units	Rates per \$1000 or per Unit	Tax Amount
County Tax - 2017		54,596,538	2.2	59,800.00	12.854959	768.73
Town Tax - 2017		486,474	0.5	59,800.00	4.152014	248.29
Delevan Fire	TOTAL	10,000	0.0	59,800.00	.422232	25.25
If 65 or over, and this is your primary residence, you may be						
eligible for a Sr. Ci	itizen exemption	. You must apply by 3/1.				

Property description(s): 18 06 04

Penaity/Interest	Amount	<u> 1 otai Due</u>
0.00	1,042.27	1,042.27
10.42	1,042.27	1,052.69
20.85	1,042.27	1,063.12
	0.00 10.42	0.00 1,042.27 10.42 1,042.27

TOTAL TAXES DUE

\$1,042.27

Apply For Third Party Notification By: 12/15/2017

Taxes paid by _____CA CH

CHECK BOX [] AND RETURN ENTIRE BILL FOR RECEIPT

Bill No. 001107 2017 TOWN & COUNTY TAXES 044200 22.002-2-2.3 RECEIVER'S STUB Town of: Freedom Pay By: 01/31/2017 Bank Code 017 0.00 1.042.27 1.042.27 School: Yorkshire/pioneer 02/28/2017 10.42 1,042.27 1,052.69 Property Address: 2180 Cheeseman Hill Rd TOTAL TAXES DUE 03/31/2017 20.85 1,042.27 1,063.12 \$1,042.27

Sherwood Craig M 2180 Cheesman Hill Rd Delevan, NY 14042



* For Fiscal Year 01/01/2017 to 12/31/2017

* Warrant Date 01/01/2017

Bill No. Sequence No.

001108 1131

1 of 1

Page No.

MAKE CHECKS PAYABLE TO:

Freedom Tax Collector 1188 Eagle Street POB 89 Sandusky, NY 14133

716-492-0961 ext 1

TO PAY IN PERSON

Sat 9:00AM - Noon

1188 Eagle St Mon 9:00AM-1PM Wed noon-3PM (Jan only) Thurs 12-3PM (Jan only) & 6-8 Fri 9:00AM-1PM

Sherwood Mark A Sherwood Wendy 11385 Nys Rte 98 Freedom, NY 14065

SWIS S/B/L ADDRESS & LEGAL DESCRIPTION & CK DIGIT

14.005-2-11.1 044200

Address: Rte 98 Town of: Freedom

School: Yorkshire/pioneer

NYS Tax & Finance School District Code:

312 - Vac w/imprv Roll Sect. 1 **Parcel Dimensions:** 27.00 X 185.00

Account No.

Bank Code

CNTY 21,300,484 **Estimated State Aid:** 11,400

100.00

11,400

TOWN 92,000

PROPERTY TAXPAYER'S BILL OF RIGHTS

The Total Assessed Value of this property is: The Uniform Percentage of Value used to establish assessments in your municipality was:

For more information, call your assessor at 716/492-0961

The assessor estimates the Full Market Value of this property as of July 1, 2015 was:

If you feel your assessment is too high, you have the right to seek a reduction in the future. For further information, please talk to your assessor or go to www.cattco.org/real_property. Please note that the period for filing complaints on the above assessment has passed.

Value Tax Purpose Full Value Estimate Value Exemption Exemption Tax Purpose Full Value Estimate

PROPERTY TAXES		% Change From	% Change From Taxable Assessed Value or Units			
Taxing Purpose		Total Tax Levy	Prior Year		Rates per \$1000 or per Unit	Tax Amount
County Tax - 2017	•	54,596,538	2.2	11,400.00	12.854959	146.55
Town Tax - 2017		486,474	0.5	11,400.00	4.152014	47.33
Arcade Fire	TOTAL	45,669	-13.8	11,400.00	.542396	6.18
Light	TOTAL	2,500	0.0	11,400.00	.249813	2.85
If 65 or over, and this is your primary residence, you may be						
eligible for a Sr. Ci	itizen exemption.	You must apply by 3/1.				

Property description(s): 38 06 03

renaity/interest	Amount	<u> 1 otai Due</u>
0.00	202.91	202.91
2.03	202.91	204.94
4.06	202.91	206.97
	0.00 2.03	0.00 202.91 2.03 202.91

TOTAL TAXES DUE

\$202.91

Apply For Third Party Notification By: 12/15/2017

CHECK BOX [] AND RETURN ENTIRE BILL FOR RECEIPT

Bill No. 001108 2017 TOWN & COUNTY TAXES 044200 14.005-2-11.1 RECEIVER'S STUB Town of: Freedom Pay By: 01/31/2017 **Bank Code** 0.00 202.91 202.91 School: Yorkshire/pioneer 02/28/2017 2.03 202.91 204.94 Property Address: TOTAL TAXES DUE Rte 98 03/31/2017 202.91 206.97 4.06 \$202.91

Sherwood Mark A Sherwood Wendy 11385 Nvs Rte 98 Freedom, NY 14065



* For Fiscal Year 01/01/2017 to 12/31/2017

* Warrant Date 01/01/2017

Bill No. Sequence No.

001109 1132

Page No. 1 of 1

MAKE CHECKS PAYABLE TO:

Freedom Tax Collector 1188 Eagle Street POB 89 Sandusky, NY 14133

716-492-0961 ext 1

TO PAY IN PERSON

Sat 9:00AM - Noon

1188 Eagle St Mon 9:00AM-1PM Wed noon-3PM (Jan only) Thurs 12-3PM (Jan only) & 6-8 Fri 9:00AM-1PM

Sherwood Mark A 11385 Nys Rte 98 Freedom, NY 14065

SWIS S/B/L ADDRESS & LEGAL DESCRIPTION & CK DIGIT

044200 14.005-2-12 Address: 11385 Rte 98 Freedom

School: Yorkshire/pioneer

NYS Tax & Finance School District Code:

210 - 1 Family Res **Roll Sect.** 1 **Parcel Dimensions:** 70.00 X 90.00

Account No. 0290 Bank Code 017

Estimated State Aid:

CNTY 21,300,484

TOWN 92,000

PROPERTY TAXPAYER'S BILL OF RIGHTS

For more information, call your assessor at 716/492-0961

The Total Assessed Value of this property is: 70,300
The **Uniform Percentage of Value** used to establish assessments in your municipality was: 100.00
The assessor estimates the **Full Market Value** of this property **as of July 1, 2015 was:** 70,300

If you feel your assessment is too high, you have the right to seek a reduction in the future. For further information, please talk to your assessor or go to www.cattco.org/real_property. Please note that the period for filing complaints on the above assessment has passed.

Exemption Value Tax Purpose Full Value Estimate Exemption Value Tax Purpose Full Value Estimate

PROPERTY TAX	KES		% Change From	Taxable Assessed Value or Units	Rates per \$1000	
Taxing Purpose		Total Tax Levy	<u>Prior Year</u>		<u>or per Unit</u>	Tax Amount
County Tax - 2017		54,596,538	2.2	70,300.00	12.854959	903.70
Town Tax - 2017		486,474	0.5	70,300.00	4.152014	291.89
Arcade Fire	TOTAL	45,669	-13.8	70,300.00	.542396	38.13
Light	TOTAL	2,500	0.0	70,300.00	.249813	17.56
If 65 or over, and t	his is your prima	ry residence, you may be				
eligible for a Sr. Ci	itizen exemption	You must apply by 3/1.				

Property description(s): 38 06 03

PENALTY SCHEDULE	renaity/interest	Amount	10tal Due	
Due By: 01/31/2017	0.00	1,251.28	1,251.28	
02/28/2017	12.51	1,251.28	1,263.79	
03/31/2017	25.03	1,251.28	1,276.31	

TOTAL TAXES DUE

\$1,251.28

Apply For Third Party Notification By: 12/15/2017

Taxes paid by _____CA CH

CHECK BOX [] AND RETURN ENTIRE BILL FOR RECEIPT

Bill No. 001109 2017 TOWN & COUNTY TAXES 044200 14.005-2-12 RECEIVER'S STUB Town of: Freedom Pay By: 01/31/2017 Bank Code 017 0.00 1.251.28 1.251.28 School: Yorkshire/pioneer 02/28/2017 12.51 1,251.28 1,263.79 Property Address: 11385 Rte 98 TOTAL TAXES DUE 03/31/2017 25.03 1,251.28 1,276.31 \$1,251.28

Sherwood Mark A 11385 Nys Rte 98 Freedom, NY 14065



* For Fiscal Year 01/01/2017 to 12/31/2017

* Warrant Date 01/01/2017

Bill No. Sequence No.

001110

Page No.

1133 1 of 1

MAKE CHECKS PAYABLE TO:

Freedom Tax Collector 1188 Eagle Street POB 89 Sandusky, NY 14133

716-492-0961 ext 1

TO PAY IN PERSON

1188 Eagle St Mon 9:00AM-1PM Wed noon-3PM (Jan only) Thurs 12-3PM (Jan only) & 6-8

Fri 9:00AM-1PM Sat 9:00AM - Noon

Sherwood Michael H Sherwood Edna M 1630 Green Rd Freedom, NY 14065

SWIS S/B/L ADDRESS & LEGAL DESCRIPTION & CK DIGIT

6.003-2-41.1 044200 Address: 1630 Green Rd Town of: Freedom

Yorkshire/pioneer School:

NYS Tax & Finance School District Code: Roll Sect. 1

210 - 1 Family Res Parcel Acreage: 1.55

101,700

100.00

101,700

Account No.

Bank Code

CNTY 21,300,484 **Estimated State Aid:**

TOWN 92,000

PROPERTY TAXPAYER'S BILL OF RIGHTS

The Total Assessed Value of this property is:

The Uniform Percentage of Value used to establish assessments in your municipality was: The assessor estimates the Full Market Value of this property as of July 1, 2015 was:

If you feel your assessment is too high, you have the right to seek a reduction in the future. For further information, please talk to your assessor or go to www.cattco.org/real_property. Please note that the period for filing complaints on the above assessment has passed.

For more information, call your assessor at 716/492-0961

Value Tax Purpose Full Value Estimate Value Exemption Exemption Tax Purpose Full Value Estimate 12,000 CO/TOWN/SCH Vetwar Cts 12,000

PROPERTY TAXI	E <u>S</u>		% Change From	Taxable Assessed Value or Units	Rates per \$1000	
Taxing Purpose		Total Tax Levy	Prior Year		or per Unit	Tax Amount
County Tax - 2017		54,596,538	2.2	89,700.00	12.854959	1,153.09
Town Tax - 2017		486,474	0.5	89,700.00	4.152014	372.44
Arcade Fire	TOTAL	45,669	-13.8	101,700.00	.542396	55.16
If 65 or over, and this is your primary residence, you may be						
eligible for a Sr. Citizen exemption. You must apply by 3/1.						

Property description(s): 07 06 04

Penalty/Interest	<u>Amount</u>	Total Due
0.00	1,580.69	1,580.69
15.81	1,580.69	1,596.50
31.61	1,580.69	1,612.30
	0.00 15.81	0.00 1,580.69 15.81 1,580.69

TOTAL TAXES DUE

\$1,580.69

Apply For Third Party Notification By: 12/15/2017

CHECK BOX [] AND RETURN ENTIRE BILL FOR RECEIPT

Bill No. 001110 2017 TOWN & COUNTY TAXES 044200 6.003-2-41.1 RECEIVER'S STUB Freedom Town of: Pay By: 01/31/2017 **Bank Code** 0.00 1.580.69 1,580.69 School: Yorkshire/pioneer 02/28/2017 15.81 1,580.69 1,596.50 Property Address: 1630 Green Rd TOTAL TAXES DUE 03/31/2017 31.61 1,580.69 1,612.30 \$1,580.69

Sherwood Michael H Sherwood Edna M 1630 Green Rd Freedom, NY 14065



* For Fiscal Year 01/01/2017 to 12/31/2017

Bill No. Sequence No.

001111 1134

1 of 1

Page No.

* Warrant Date 01/01/2017

MAKE CHECKS PAYABLE TO:

Freedom Tax Collector 1188 Eagle Street POB 89 Sandusky, NY 14133

716-492-0961 ext 1

TO PAY IN PERSON

1188 Eagle St Mon 9:00AM-1PM Wed noon-3PM (Jan only) Thurs 12-3PM (Jan only) & 6-8 Fri 9:00AM-1PM

Sat 9:00AM - Noon

Shingler Jean M Shingler Nancy J 709 Freedom Řd Freedom, NY 14065

SWIS S/B/L ADDRESS & LEGAL DESCRIPTION & CK DIGIT

14.002-3-16 044200 Address: 709 Freedom Rd Town of: Freedom

Yorkshire/pioneer School:

NYS Tax & Finance School District Code:

94,100

100.00

210 - 1 Family Res Roll Sect. 1 **Parcel Dimensions:** 150.00 X 140.00

Account No.

Bank Code

Estimated State Aid:

CNTY 21,300,484

TOWN 92,000

PROPERTY TAXPAYER'S BILL OF RIGHTS

The Total Assessed Value of this property is:

The Uniform Percentage of Value used to establish assessments in your municipality was:

The assessor estimates the Full Market Value of this property as of July 1, 2015 was:

94,100 If you feel your assessment is too high, you have the right to seek a reduction in the future. For further information,

please talk to your assessor or go to www.cattco.org/real_property. Please note that the period for filing complaints on the above assessment has passed.

Value Tax Purpose Full Value Estimate Value Exemption Exemption Tax Purpose Full Value Estimate 12,000 CO/TOWN/SCH Vetwar Cts 12,000

PROPERTY TAXE	<u>ES</u>		% Change From	Taxable Assessed Value or Units	Rates per \$1000	
Taxing Purpose		Total Tax Levy	Prior Year		or per Unit	Tax Amount
County Tax - 2017		54,596,538	2.2	82,100.00	12.854959	1,055.39
Town Tax - 2017		486,474	0.5	82,100.00	4.152014	340.88
Arcade Fire	TOTAL	45,669	-13.8	94,100.00	.542396	51.04
If 65 or over, and this is your primary residence, you may be						
eligible for a Sr. Citizen exemption. You must apply by 3/1.						
For more information	For more information, call your assessor at 716/492-0961					

Property description(s): 21 06 03

PENALTY SCHEDULE	Penaity/Interest	Amount	<u> 1 otal Due</u>
Due By: 01/31/2017	0.00	1,447.31	1,447.31
02/28/2017	14.47	1,447.31	1,461.78
03/31/2017	28.95	1,447.31	1,476.26

TOTAL TAXES DUE

\$1,447.31

Apply For Third Party Notification By: 12/15/2017

CHECK BOX [] AND RETURN ENTIRE BILL FOR RECEIPT

Bill No. 001111 2017 TOWN & COUNTY TAXES 044200 RECEIVER'S STUB 14.002-3-16 Town of: Freedom Pay By: 01/31/2017 **Bank Code** 0.00 1,447.31 1,447.31 School: Yorkshire/pioneer 02/28/2017 14.47 1,447.31 1,461.78 Property Address: 709 Freedom Rd TOTAL TAXES DUE 03/31/2017 28.95 1.447.31 1,476.26 \$1,447.31

Shingler Jean M Shingler Nancy J 709 Freedom Rd Freedom, NY 14065



* For Fiscal Year 01/01/2017 to 12/31/2017

* Warrant Date 01/01/2017

Bill No. Sequence No.

Page No.

001112

1135 1 of 1

MAKE CHECKS PAYABLE TO:

Freedom Tax Collector 1188 Eagle Street POB 89 Sandusky, NY 14133

716-492-0961 ext 1

TO PAY IN PERSON

Sat 9:00AM - Noon

1188 Eagle St Mon 9:00AM-1PM Wed noon-3PM (Jan only) Thurs 12-3PM (Jan only) & 6-8 Fri 9:00AM-1PM

Shuman Dan C 699 Freedom Rd Freedom, NY 14065

SWIS S/B/L ADDRESS & LEGAL DESCRIPTION & CK DIGIT

14.002-3-14 044200 Address: 699 Freedom Rd Town of: Freedom

School: Yorkshire/pioneer

NYS Tax & Finance School District Code:

95,800

100.00

95,800

210 - 1 Family Res Roll Sect. 1 **Parcel Dimensions:** 200.00 X 140.00

Account No.

Bank Code

Estimated State Aid:

CNTY 21,300,484

TOWN 92,000

PROPERTY TAXPAYER'S BILL OF RIGHTS

The Total Assessed Value of this property is:

The Uniform Percentage of Value used to establish assessments in your municipality was: The assessor estimates the Full Market Value of this property as of July 1, 2015 was:

If you feel your assessment is too high, you have the right to seek a reduction in the future. For further information, please talk to your assessor or go to www.cattco.org/real_property. Please note that the period for filing complaints on the above assessment has passed.

Value Tax Purpose Full Value Estimate Value Exemption Exemption Tax Purpose Full Value Estimate

PROPERTY TAXI Taxing Purpose	<u>ES</u>	Total Tax Levy	% Change From <u>Prior Year</u>	Taxable Assessed Value or Units	Rates per \$1000 or per Unit	Tax Amount	
County Tax - 2017		54,596,538	2.2	95,800.00	12.854959	1,231.51	
Town Tax - 2017		486,474	0.5	95,800.00	4.152014	397.76	
Arcade Fire	TOTAL	45,669	-13.8	95,800.00	.542396	51.96	
If 65 or over, and this is your primary residence, you may be							
eligible for a Sr. Citizen exemption. You must apply by 3/1.							
For more informatio	n, call your asse	For more information, call your assessor at 716/492-0961					

Property description(s): 21 06 03

PENALTY SCHEDULE		Penaity/Interest	<u>Amount</u>	Total Due
Due By:	01/31/2017	0.00	1,681.23	1,681.23
	02/28/2017	16.81	1,681.23	1,698.04
	03/31/2017	33.62	1,681.23	1,714.85

TOTAL TAXES DUE

\$1,681.23

Apply For Third Party Notification By: 12/15/2017

CHECK BOX [] AND RETURN ENTIRE BILL FOR RECEIPT

Bill No. 001112 2017 TOWN & COUNTY TAXES 044200 RECEIVER'S STUB 14.002-3-14 Town of: Freedom Pay By: 01/31/2017 **Bank Code** 0.00 1.681.23 1.681.23 School: Yorkshire/pioneer 02/28/2017 16.81 1,681.23 1,698.04 Property Address: 699 Freedom Rd TOTAL TAXES DUE 03/31/2017 1,681.23 1,714.85 33.62 \$1,681.23

Shuman Dan C 699 Freedom Rd Freedom, NY 14065



* For Fiscal Year 01/01/2017 to 12/31/2017

* Warrant Date 01/01/2017

Bill No. Sequence No.

001113

Page No.

1136 1 of 1

MAKE CHECKS PAYABLE TO:

Freedom Tax Collector 1188 Eagle Street POB 89 Sandusky, NY 14133

716-492-0961 ext 1

TO PAY IN PERSON

1188 Eagle St Mon 9:00AM-1PM Wed noon-3PM (Jan only) Thurs 12-3PM (Jan only) & 6-8 Fri 9:00AM-1PM

Sat 9:00AM - Noon

Shutt Cynthia A 1363 Eagle St PO Box 21 Sandusky, NY 14133

SWIS S/B/L ADDRESS & LEGAL DESCRIPTION & CK DIGIT

14.005-2-34.1 044200 Address: 1363 Eagle St Town of: Freedom

School: Yorkshire/pioneer NYS Tax & Finance School District Code:

> 210 - 1 Family Res Roll Sect. 1 **Parcel Dimensions:** 108.16 X 173.00

Account No.

Bank Code

Estimated State Aid:

59,200

100.00

59,200

CNTY 21,300,484

TOWN 92,000

PROPERTY TAXPAYER'S BILL OF RIGHTS

The Total Assessed Value of this property is:

For more information, call your assessor at 716/492-0961

The Uniform Percentage of Value used to establish assessments in your municipality was: The assessor estimates the Full Market Value of this property as of July 1, 2015 was:

If you feel your assessment is too high, you have the right to seek a reduction in the future. For further information, please talk to your assessor or go to www.cattco.org/real_property. Please note that the period for filing complaints on the above assessment has passed.

Value Tax Purpose Full Value Estimate Value Exemption Exemption Tax Purpose Full Value Estimate

PROPERTY TAX	<u>ES</u>		% Change From	Taxable Assessed Value or Units	Rates per \$1000	
Taxing Purpose		Total Tax Levy	Prior Year		or per Unit	Tax Amount
County Tax - 2017		54,596,538	2.2	59,200.00	12.854959	761.01
Town Tax - 2017		486,474	0.5	59,200.00	4.152014	245.80
Arcade Fire	TOTAL	45,669	-13.8	59,200.00	.542396	32.11
Light	TOTAL	2,500	0.0	59,200.00	.249813	14.79
If 65 or over, and this is your primary residence, you may be						
eligible for a Sr. Citizen exemption. You must apply by 3/1.						

Property description(s): 38 06 03

Penalty/Interest	Amount	<u> 1 otai Due</u>
0.00	1,053.71	1,053.71
10.54	1,053.71	1,064.25
21.07	1,053.71	1,074.78
	0.00 10.54	0.00 1,053.71 10.54 1,053.71

TOTAL TAXES DUE

\$1,053.71

Apply For Third Party Notification By: 12/15/2017

CHECK BOX [] AND RETURN ENTIRE BILL FOR RECEIPT

Bill No. 001113 2017 TOWN & COUNTY TAXES 044200 14.005-2-34.1 RECEIVER'S STUB Freedom Town of: Pay By: 01/31/2017 **Bank Code** 0.00 1.053.71 1.053.71 School: Yorkshire/pioneer 02/28/2017 10.54 1,053.71 1,064.25 Property Address: TOTAL TAXES DUE 1363 Eagle St 03/31/2017 21.07 1,053.71 1,074.78 \$1,053.71

Shutt Cynthia A 1363 Eagle St PO Box 21 Sandusky, NY 14133



* For Fiscal Year 01/01/2017 to 12/31/2017

* Warrant Date 01/01/2017

Bill No. Sequence No.

001114 1137

Page No.

1 of 1

MAKE CHECKS PAYABLE TO:

Freedom Tax Collector 1188 Eagle Street POB 89 Sandusky, NY 14133

716-492-0961 ext 1

TO PAY IN PERSON

Sat 9:00AM - Noon

1188 Eagle St Mon 9:00AM-1PM Wed noon-3PM (Jan only) Thurs 12-3PM (Jan only) & 6-8 Fri 9:00AM-1PM

Siddle Chet T Siddle Amy L 1677 Cheney Rd Freedom, NY 14065

SWIS S/B/L ADDRESS & LEGAL DESCRIPTION & CK DIGIT

6.003-4-6 044200

11979 Sunrise Ln Address:

Town of: Freedom

Yorkshire/pioneer School:

NYS Tax & Finance School District Code:

31,200

100.00

31,200

312 - Vac w/imprv Roll Sect. 1

Parcel Acreage: Account No.

1.03

Bank Code

Estimated State Aid:

CNTY 21,300,484

TOWN 92,000

PROPERTY TAXPAYER'S BILL OF RIGHTS

The Total Assessed Value of this property is:

The Uniform Percentage of Value used to establish assessments in your municipality was: The assessor estimates the Full Market Value of this property as of July 1, 2015 was:

If you feel your assessment is too high, you have the right to seek a reduction in the future. For further information, please talk to your assessor or go to www.cattco.org/real_property. Please note that the period for filing complaints

on the above assessment has passed.

For more information, call your assessor at 716/492-0961

Value Tax Purpose Full Value Estimate Value Exemption Exemption Tax Purpose Full Value Estimate

PROPERTY TAXI	E <u>S</u>		% Change From	Taxable Assessed Value or Units	Rates per \$1000	
Taxing Purpose		Total Tax Levy	Prior Year		or per Unit	Tax Amount
County Tax - 2017		54,596,538	2.2	31,200.00	12.854959	401.07
Town Tax - 2017		486,474	0.5	31,200.00	4.152014	129.54
Arcade Fire	TOTAL	45,669	-13.8	31,200.00	.542396	16.92
If 65 or over, and this is your primary residence, you may be						
eligible for a Sr. Citizen exemption. You must apply by 3/1.						

Roger Abell Sub Div Property description(s): 32 06 03

Penalty/Interest	<u>Amount</u>	Total Due
0.00	547.53	547.53
5.48	547.53	553.01
10.95	547.53	558.48
	0.00 5.48	0.00 547.53 5.48 547.53

TOTAL TAXES DUE

\$547.53

Apply For Third Party Notification By: 12/15/2017

CHECK BOX [] AND RETURN ENTIRE BILL FOR RECEIPT

Bill No. 001114 2017 TOWN & COUNTY TAXES RECEIVER'S STUB 044200 6.003-4-6 Town of: Freedom Pay By: 01/31/2017 **Bank Code** 0.00 547.53 547.53 School: Yorkshire/pioneer 02/28/2017 5.48 547.53 553.01 Property Address: 11979 Sunrise Ln TOTAL TAXES DUE 03/31/2017 10.95 547.53 558.48 \$547.53

Siddle Chet T Siddle Amv L 1677 Cheney Rd Freedom, NY 14065



* For Fiscal Year 01/01/2017 to 12/31/2017

* Warrant Date 01/01/2017

Bill No. Sequence No.

32.60

001115

Page No.

1138 1 of 1

MAKE CHECKS PAYABLE TO:

Freedom Tax Collector 1188 Eagle Street POB 89 Sandusky, NY 14133

716-492-0961 ext 1

TO PAY IN PERSON

1188 Eagle St Mon 9:00AM-1PM Wed noon-3PM (Jan only) Thurs 12-3PM (Jan only) & 6-8

Fri 9:00AM-1PM Sat 9:00AM - Noon

Siddle Chet T Siddle Amy L 1677 Cheney Rd Freedom, NY 14065 SWIS S/B/L ADDRESS & LEGAL DESCRIPTION & CK DIGIT

14.001-1-2 044200 Address: 1677 Cheney Rd Town of: Freedom

School: Yorkshire/pioneer

NYS Tax & Finance School District Code:

189,000

100.00

189,000

240 - Rural res Roll Sect. 1

Parcel Acreage: Account No. 0538

Bank Code

Estimated State Aid:

CNTY 21,300,484

TOWN 92,000

PROPERTY TAXPAYER'S BILL OF RIGHTS

The Total Assessed Value of this property is:

The Uniform Percentage of Value used to establish assessments in your municipality was: The assessor estimates the Full Market Value of this property as of July 1, 2015 was:

If you feel your assessment is too high, you have the right to seek a reduction in the future. For further information, please talk to your assessor or go to www.cattco.org/real_property. Please note that the period for filing complaints

on the above assessment has passed.

Value Tax Purpose Full Value Estimate Value Exemption Exemption Tax Purpose Full Value Estimate

PROPERTY TAX Taxing Purpose		Total Tax Levy	% Change From <u>Prior Year</u>	Taxable Assessed Value or Units	Rates per \$1000 or per Unit	Tax Amount
County Tax - 2017	7	54,596,538	2.2	189,000.00	12.854959	2,429.59
Town Tax - 2017		486,474	0.5	189,000.00	4.152014	784.73
Arcade Fire	TOTAL	45,669	-13.8	189,000.00	.542396	102.51
If 65 or over, and	this is your prima	ary residence, you may be				
eligible for a Sr. C	itizen exemption	. You must apply by 3/1.				

Property description(s): 06 06 04 38.50 A D

For more information, call your assessor at 716/492-0961

Due By: 01/31/2017 0.00 3,316.83 3,3	16.83
02/28/2017 33.17 3,316.83 3,35	50.00
03/31/2017 66.34 3,316.83 3,36	83.17

TOTAL TAXES DUE

\$3,316.83

Apply For Third Party Notification By: 12/15/2017

CHECK BOX [] AND RETURN ENTIRE BILL FOR RECEIPT

Bill No. 001115 2017 TOWN & COUNTY TAXES 044200 RECEIVER'S STUB 14.001-1-2 Town of: Freedom Pay By: 01/31/2017 **Bank Code** 0.00 3.316.83 3.316.83 School: Yorkshire/pioneer 02/28/2017 33.17 3,316.83 3,350.00 Property Address: 1677 Cheney Rd TOTAL TAXES DUE 03/31/2017 66.34 3.316.83 3,383.17 \$3,316.83

Siddle Chet T Siddle Amv L 1677 Cheney Rd Freedom, NY 14065



* For Fiscal Year 01/01/2017 to 12/31/2017

* Warrant Date 01/01/2017

Bill No. Sequence No.

001116 1139

Page No.

1 of 1

MAKE CHECKS PAYABLE TO:

Freedom Tax Collector 1188 Eagle Street POB 89 Sandusky, NY 14133

716-492-0961 ext 1

TO PAY IN PERSON

1188 Eagle St Mon 9:00AM-1PM Wed noon-3PM (Jan only) Thurs 12-3PM (Jan only) & 6-8

Fri 9:00AM-1PM Sat 9:00AM - Noon

Siddle Justin L Siddle Tanya M 10569 Osmun Rd

Farmersville Sta., NY 14060

SWIS S/B/L ADDRESS & LEGAL DESCRIPTION & CK DIGIT

14.004-1-25.2 044200 Address: 10569 Osmun Rd

Town of: Freedom

Yorkshire/pioneer School:

NYS Tax & Finance School District Code:

210 - 1 Family Res Roll Sect. 1

8.85

Parcel Acreage:

Account No.

Bank Code

Estimated State Aid:

CNTY 21,300,484

TOWN 92,000

PROPERTY TAXPAYER'S BILL OF RIGHTS

The Total Assessed Value of this property is:

For more information, call your assessor at 716/492-0961

The Uniform Percentage of Value used to establish assessments in your municipality was: The assessor estimates the Full Market Value of this property as of July 1, 2015 was:

If you feel your assessment is too high, you have the right to seek a reduction in the future. For further information, please talk to your assessor or go to www.cattco.org/real_property. Please note that the period for filing complaints on the above assessment has passed.

Value Tax Purpose Full Value Estimate Exemption

Value Exemption Tax Purpose Full Value Estimate

128,000

100.00

128,000

PROPERTY TAXES Taxing Purpose	<u>S</u>	Total Tax Levy	% Change From <u>Prior Year</u>	Taxable Assessed Value or Units	Rates per \$1000 or per Unit	Tax Amount
County Tax - 2017		54,596,538	2.2	128,000.00	12.854959	1,645.43
Town Tax - 2017		486,474	0.5	128,000.00	4.152014	531.46
Famersville Fire	TOTAL	18,920	-6.8	128,000.00	.922197	118.04
If 65 or over, and this	is your prima	ary residence, you may be				
eligible for a Sr. Citizen exemption. You must apply by 3/1.						

Property description(s): 11 06 03

Penalty/Interest	<u>Amount</u>	Total Due
0.00	2,294.93	2,294.93
22.95	2,294.93	2,317.88
45.90	2,294.93	2,340.83
	22.95	0.00 2,294.93 22.95 2,294.93

TOTAL TAXES DUE

\$2,294.93

Apply For Third Party Notification By: 12/15/2017

CHECK BOX [] AND RETURN ENTIRE BILL FOR RECEIPT

2017 TOWN & COUNTY TAXES

03/31/2017

RECEIVER'S STUB Pay By: 01/31/2017 0.00 2,294,93 02/28/2017 22.95 2,294.93

45.90

2,294,93 2,317.88 2,340.83

Bill No. 001116 044200 14.004-1-25.2

Bank Code

TOTAL TAXES DUE

\$2,294.93

Siddle Justin L Siddle Tanva M 10569 Osmun Rd Farmersville Sta., NY 14060

Freedom

Yorkshire/pioneer

10569 Osmun Rd

Town of:

School:

Property Address:



2,294.93

* For Fiscal Year 01/01/2017 to 12/31/2017

* Warrant Date 01/01/2017

Bill No. Sequence No.

001117 1140

Page No. 1 of

1140 1 of 1

MAKE CHECKS PAYABLE TO:

Freedom Tax Collector 1188 Eagle Street POB 89 Sandusky, NY 14133

716-492-0961 ext 1

TO PAY IN PERSON

1188 Eagle St Mon 9:00AM-1PM Wed noon-3PM (Jan only) Thurs 12-3PM (Jan only) & 6-8

Fri 9:00AM-1PM Sat 9:00AM - Noon

Siddle Shawn Siddle Julie 10570 Osmun Rd

Farmersville Station.NY 14060

SWIS S/B/L ADDRESS & LEGAL DESCRIPTION & CK DIGIT

044200 14.004-1-25.1 Address: Osmun Rd **Town of:** Freedom

School: Yorkshire/pioneer

NYS Tax & Finance School District Code:

322 - Rural vac>10 **Roll Sect.** 1

35.45

Parcel Acreage: Account No. 0193

Bank Code

Estimated State Aid: CNTY 21,300,484

39,200

100.00

39,200

TOWN 92,000

PROPERTY TAXPAYER'S BILL OF RIGHTS

For more information, call your assessor at 716/492-0961

The Total Assessed Value of this property is:
The **Uniform Percentage of Value** used to establish assessments in your municipality was:

The assessor estimates the Full Market Value of this property as of July 1, 2015 was:

If you feel your assessment is too high, you have the right to seek a reduction in the future. For further information, please talk to your assessor or go to www.cattco.org/real_property. Please note that the period for filing complaints on the above assessment has passed.

<u>Exemption</u> <u>Value</u> <u>Tax Purpose</u> <u>Full Value Estimate</u> <u>Exemption</u> <u>Value</u> <u>Tax Purpose</u> <u>Full Value Estimate</u>

PROPERTY TAXE	<u>S</u>	m.4.1m. r.	% Change From	Taxable Assessed Value or Units	Rates per \$1000	70° A 4
Taxing Purpose		Total Tax Levy	<u>Prior Year</u>		<u>or per Unit</u>	Tax Amount
County Tax - 2017		54,596,538	2.2	39,200.00	12.854959	503.91
Town Tax - 2017		486,474	0.5	39,200.00	4.152014	162.76
Famersville Fire	TOTAL	18,920	-6.8	39,200.00	.922197	36.15
If 65 or over, and this is your primary residence, you may be						
eligible for a Sr. Citizen exemption. You must apply by 3/1.						

Property description(s): 11 06 03

Penalty/Interest	<u>Amount</u>	Total Due
0.00	702.82	702.82
7.03	702.82	709.85
14.06	702.82	716.88
	0.00 7.03	0.00 702.82 7.03 702.82

TOTAL TAXES DUE

\$702.82

Apply For Third Party Notification By: 12/15/2017

Taxes paid by _____CA CH

CHECK BOX [] AND RETURN ENTIRE BILL FOR RECEIPT

Bill No. 001117 2017 TOWN & COUNTY TAXES 044200 14.004-1-25.1 RECEIVER'S STUB Town of: Freedom 702.82 Bank Code Pay By: 01/31/2017 0.00 702.82 School: Yorkshire/pioneer 02/28/2017 7.03 702.82 709.85 Property Address: TOTAL TAXES DUE Osmun Rd 03/31/2017 702.82 716.88 14.06 \$702.82

Siddle Shawn Siddle Julie 10570 Osmun Rd Farmersville Station,NY 14060



* For Fiscal Year 01/01/2017 to 12/31/2017

* Warrant Date 01/01/2017

Bill No. Sequence No.

001118 1141

Page No. 1 of 1

MAKE CHECKS PAYABLE TO:

Freedom Tax Collector 1188 Eagle Street POB 89 Sandusky, NY 14133

716-492-0961 ext 1

TO PAY IN PERSON

1188 Eagle St Mon 9:00AM-1PM Wed noon-3PM (Jan only) Thurs 12-3PM (Jan only) & 6-8

Fri 9:00AM-1PM Sat 9:00AM - Noon

Siddle Shawn K Siddle Julie A 10571 Osmun Rd

Farmersville Sta. NY 14060

SWIS S/B/L ADDRESS & LEGAL DESCRIPTION & CK DIGIT

14.004-1-27.2 044200 Address: 10571 Osmun Rd

Town of: Freedom

School: Yorkshire/pioneer

NYS Tax & Finance School District Code: 312 - Vac w/imprv Roll Sect. 1

Parcel Acreage: 27.00 Account No. 0265 **Bank Code** 014

CNTY 21,300,484 **Estimated State Aid:** 42,500

100.00

42,500

TOWN 92,000

PROPERTY TAXPAYER'S BILL OF RIGHTS

The Total Assessed Value of this property is:

The Uniform Percentage of Value used to establish assessments in your municipality was: The assessor estimates the Full Market Value of this property as of July 1, 2015 was:

If you feel your assessment is too high, you have the right to seek a reduction in the future. For further information, please talk to your assessor or go to www.cattco.org/real_property. Please note that the period for filing complaints

on the above assessment has passed.

Value Tax Purpose Full Value Estimate Value Exemption Exemption Tax Purpose Full Value Estimate

PROPERTY TAXI Taxing Purpose	<u>ES</u>	Total Tax Levy	% Change From <u>Prior Year</u>	Taxable Assessed Value or Units	Rates per \$1000 or per Unit	Tax Amount
County Tax - 2017		54,596,538	2.2	42,500.00	12.854959	546.34
Town Tax - 2017		486,474	0.5	42,500.00	4.152014	176.46
Famersville Fire	TOTAL	18,920	-6.8	42,500.00	.922197	39.19
If 65 or over, and this is your primary residence, you may be						
eligible for a Sr. Cit	izen exemption	You must apply by 3/1.				

Property description(s): 19 06 03 L/p 937-231

For more information, call your assessor at 716/492-0961

PENALTY SCHEDULE	Penalty/Interest	<u>Amount</u>	Total Due
Due By: 01/31/2017	0.00	761.99	761.99
02/28/2017	7.62	761.99	769.61
03/31/2017	15.24	761.99	777.23

TOTAL TAXES DUE

\$761.99

Apply For Third Party Notification By: 12/15/2017

CHECK BOX [] AND RETURN ENTIRE BILL FOR RECEIPT

Bill No. 2017 TOWN & COUNTY TAXES 001118 044200 14.004-1-27.2 RECEIVER'S STUB Town of: Freedom Pay By: 01/31/2017 Bank Code 014 0.00 761.99 761.99 School: Yorkshire/pioneer 02/28/2017 7.62 761.99 769.61 Property Address: 10571 Osmun Rd TOTAL TAXES DUE 03/31/2017 15.24 761.99 777.23 \$761.99

Siddle Shawn K Siddle Julie A 10571 Osmun Rd Farmersville Sta, NY 14060



* For Fiscal Year 01/01/2017 to 12/31/2017

* Warrant Date 01/01/2017

Bill No. Sequence No.

001119 1142

Page No. 1 of 1

MAKE CHECKS PAYABLE TO:

Freedom Tax Collector 1188 Eagle Street POB 89 Sandusky, NY 14133

716-492-0961 ext 1

TO PAY IN PERSON

Sat 9:00AM - Noon

1188 Eagle St Mon 9:00AM-1PM Wed noon-3PM (Jan only) Thurs 12-3PM (Jan only) & 6-8 Fri 9:00AM-1PM

Siddle Shawn K Siddle Julie A 10571 Osmun Rd Farmersville, NY 14060

SWIS S/B/L ADDRESS & LEGAL DESCRIPTION & CK DIGIT

14.004-1-27.3 044200 Address: 10571 Osmun Rd Town of: Freedom

School: Yorkshire/pioneer

NYS Tax & Finance School District Code: 210 - 1 Family Res Roll Sect. 1

121,900

100.00

121,900

Parcel Dimensions: 211.46 X 181.00

Account No. 1113 **Bank Code** 023

Estimated State Aid:

CNTY 21,300,484

TOWN 92,000

PROPERTY TAXPAYER'S BILL OF RIGHTS

The Total Assessed Value of this property is:

The Uniform Percentage of Value used to establish assessments in your municipality was: The assessor estimates the Full Market Value of this property as of July 1, 2015 was:

If you feel your assessment is too high, you have the right to seek a reduction in the future. For further information, please talk to your assessor or go to www.cattco.org/real_property. Please note that the period for filing complaints on the above assessment has passed.

Value Tax Purpose Full Value Estimate Value Exemption Exemption Tax Purpose Full Value Estimate

PROPERTY TAXES			% Change From	Taxable Assessed Value or Units	Rates per \$1000	
Taxing Purpose		Total Tax Levy	Prior Year		or per Unit	Tax Amount
County Tax - 2017		54,596,538	2.2	121,900.00	12.854959	1,567.02
Town Tax - 2017		486,474	0.5	121,900.00	4.152014	506.13
Famersville Fire	TOTAL	18,920	-6.8	121,900.00	.922197	112.42
If 65 or over, and this is your primary residence, you may be						
eligible for a Sr. Citizen exemption. You must apply by 3/1.						
For more information, c	all your asses	sor at 716/492-0961				

Property description(s): 19 06 03

Penaity/Interest	<u>Amount</u>	<u> 1 otai Due</u>
0.00	2,185.57	2,185.57
21.86	2,185.57	2,207.43
43.71	2,185.57	2,229.28
	0.00 21.86	0.00 2,185.57 21.86 2,185.57

TOTAL TAXES DUE

\$2,185.57

Apply For Third Party Notification By: 12/15/2017

CHECK BOX [] AND RETURN ENTIRE BILL FOR RECEIPT

Bill No. 001119 2017 TOWN & COUNTY TAXES 044200 14.004-1-27.3 RECEIVER'S STUB Town of: Freedom Pay By: 01/31/2017 Bank Code 023 0.00 2.185.57 2.185.57 School: Yorkshire/pioneer 02/28/2017 21.86 2,185.57 2,207.43 Property Address: 10571 Osmun Rd TOTAL TAXES DUE 03/31/2017 2,185.57 2,229.28 43.71 \$2,185.57

Siddle Shawn K Siddle Julie A 10571 Osmun Rd Farmersville, NY 14060



* For Fiscal Year 01/01/2017 to 12/31/2017

* Warrant Date 01/01/2017

Bill No. Sequence No.

001120

Page No.

1143 1 of 1

MAKE CHECKS PAYABLE TO:

Freedom Tax Collector 1188 Eagle Street POB 89 Sandusky, NY 14133

716-492-0961 ext 1

TO PAY IN PERSON

Sat 9:00AM - Noon

1188 Eagle St Mon 9:00AM-1PM Wed noon-3PM (Jan only) Thurs 12-3PM (Jan only) & 6-8 Fri 9:00AM-1PM

Simmons Judith 1676 Green Rd Freedom, NY 14065

SWIS S/B/L ADDRESS & LEGAL DESCRIPTION & CK DIGIT

6.003-2-42.2 044200 Address: 1676 Green Rd Town of: Freedom

School: Yorkshire/pioneer

NYS Tax & Finance School District Code:

100,000

100.00

100,000

411 - Apartment Roll Sect. 1

Parcel Acreage: 5.25 Account No. 1070 **Bank Code** 012

Estimated State Aid:

CNTY 21,300,484 TOWN 92,000

PROPERTY TAXPAYER'S BILL OF RIGHTS

The Total Assessed Value of this property is:

The Uniform Percentage of Value used to establish assessments in your municipality was: The assessor estimates the Full Market Value of this property as of July 1, 2015 was:

If you feel your assessment is too high, you have the right to seek a reduction in the future. For further information, please talk to your assessor or go to www.cattco.org/real_property. Please note that the period for filing complaints

on the above assessment has passed.

For more information, call your assessor at 716/492-0961

Value Tax Purpose Full Value Estimate Value Exemption Exemption Tax Purpose Full Value Estimate

PROPERTY TAX Taxing Purpose		Total Tax Levy	% Change From <u>Prior Year</u>	Taxable Assessed Value or Units	Rates per \$1000 or per Unit	Tax Amount
County Tax - 2017	7	54,596,538	2.2	100,000.00	12.854959	1,285.50
Town Tax - 2017		486,474	0.5	100,000.00	4.152014	415.20
Arcade Fire	TOTAL	45,669	-13.8	100,000.00	.542396	54.24
If 65 or over, and this is your primary residence, you may be						
eligible for a Sr. C	itizen exemption	You must apply by 3/1				

Property description(s): 07 06 04

PENALTY SCHEDULE	Penaity/Interest	<u>Amount</u>	Total Due
Due By: 01/31/2017	0.00	1,754.94	1,754.94
02/28/2017	17.55	1,754.94	1,772.49
03/31/2017	35.10	1,754.94	1,790.04

TOTAL TAXES DUE

\$1,754.94

Apply For Third Party Notification By: 12/15/2017

CHECK BOX [] AND RETURN ENTIRE BILL FOR RECEIPT

Bill No. 001120 2017 TOWN & COUNTY TAXES 044200 6.003-2-42.2 RECEIVER'S STUB Town of: Freedom Pay By: 01/31/2017 Bank Code 012 0.00 1.754.94 1.754.94 School: Yorkshire/pioneer 02/28/2017 17.55 1,754.94 1,772.49 Property Address: 1676 Green Rd TOTAL TAXES DUE 1,754.94 03/31/2017 35.10 1,790.04 \$1,754.94

Simmons Judith 1676 Green Rd Freedom, NY 14065



* For Fiscal Year 01/01/2017 to 12/31/2017

* Warrant Date 01/01/2017

Bill No. Sequence No.

001121 1144

1 of 1

Page No.

MAKE CHECKS PAYABLE TO:

Freedom Tax Collector 1188 Eagle Street POB 89 Sandusky, NY 14133

716-492-0961 ext 1

TO PAY IN PERSON

1188 Eagle St Mon 9:00AM-1PM Wed noon-3PM (Jan only) Thurs 12-3PM (Jan only) & 6-8

Fri 9:00AM-1PM Sat 9:00AM - Noon

Simons Matthew W Simons Jolene M 11750 Route 98 Freedom, NY 14065 SWIS S/B/L ADDRESS & LEGAL DESCRIPTION & CK DIGIT

6.003-1-21 044200 Address: 11750 Rte 98 Town of: Freedom

School: Yorkshire/pioneer

NYS Tax & Finance School District Code:

87,200

100.00

87,200

210 - 1 Family Res Roll Sect. 1 **Parcel Dimensions:** 110.00 X 317.00

Account No.

Bank Code

Estimated State Aid:

CNTY 21,300,484

TOWN 92,000

PROPERTY TAXPAYER'S BILL OF RIGHTS

The Total Assessed Value of this property is:

For more information, call your assessor at 716/492-0961

The Uniform Percentage of Value used to establish assessments in your municipality was: The assessor estimates the Full Market Value of this property as of July 1, 2015 was:

If you feel your assessment is too high, you have the right to seek a reduction in the future. For further information, please talk to your assessor or go to www.cattco.org/real_property. Please note that the period for filing complaints on the above assessment has passed.

Value Tax Purpose Full Value Estimate Value Exemption Exemption Tax Purpose Full Value Estimate

PROPERTY TAXES Taxing Purpose	Total Tax Levy	% Change From <u>Prior Year</u>	Taxable Assessed Value or Units	Rates per \$1000 or per Unit	Tax Amount
County Tax - 2017	54,596,538	2.2	87,200.00	12.854959	1,120.95
Town Tax - 2017	486,474	0.5	87,200.00	4.152014	362.06
Arcade Fire TOT.	AL 45,669	-13.8	87,200.00	.542396	47.30
If 65 or over, and this is your primary residence, you may be					
eligible for a Sr. Citizen exemption. You must apply by 3/1.					

Property description(s): 07 06 04

PENALTY SCHEDULE	renaity/interest	Amount	<u> 10tai Due</u>
Due By: 01/31/2017	0.00	1,530.31	1,530.31
02/28/2017	15.30	1,530.31	1,545.61
03/31/2017	30.61	1,530.31	1,560.92

TOTAL TAXES DUE

\$1,530.31

\$1,530.31

Apply For Third Party Notification By: 12/15/2017

CHECK BOX [] AND RETURN ENTIRE BILL FOR RECEIPT

Bill No. 001121 2017 TOWN & COUNTY TAXES 044200 RECEIVER'S STUB 6.003-1-21 Town of: Freedom Pay By: 01/31/2017 **Bank Code** 0.00 1.530.31 1,530.31 School: Yorkshire/pioneer 02/28/2017 15.30 1,530.31 1,545.61 Property Address: 11750 Rte 98 TOTAL TAXES DUE 03/31/2017 30.61 1,530.31 1,560.92

Simons Matthew W Simons Jolene M 11750 Route 98 Freedom, NY 14065



* For Fiscal Year 01/01/2017 to 12/31/2017

* Warrant Date 01/01/2017

Bill No. Sequence No.

001122 1145

Page No.

1 of 1

MAKE CHECKS PAYABLE TO:

Freedom Tax Collector 1188 Eagle Street POB 89 Sandusky, NY 14133

716-492-0961 ext 1

TO PAY IN PERSON

1188 Eagle St Mon 9:00AM-1PM Wed noon-3PM (Jan only) Thurs 12-3PM (Jan only) & 6-8

Fri 9:00AM-1PM Sat 9:00AM - Noon

Sisson Guv D Sisson Ellen M 2582 California Hill Rd Delevan, NY 14042

SWIS S/B/L ADDRESS & LEGAL DESCRIPTION & CK DIGIT

13.002-1-25.1 044200

Address: Co Rd 73 (California Rd)

Town of: Freedom

School: Yorkshire/pioneer

NYS Tax & Finance School District Code:

322 - Rural vac>10 Roll Sect. 1

30.55

Parcel Acreage:

Account No.

Bank Code

CNTY 21,300,484 **Estimated State Aid:**

36,200

100.00

36,200

TOWN 92,000

PROPERTY TAXPAYER'S BILL OF RIGHTS

The Total Assessed Value of this property is:

The Uniform Percentage of Value used to establish assessments in your municipality was: The assessor estimates the Full Market Value of this property as of July 1, 2015 was:

If you feel your assessment is too high, you have the right to seek a reduction in the future. For further information, please talk to your assessor or go to www.cattco.org/real_property. Please note that the period for filing complaints on the above assessment has passed.

Value Tax Purpose Full Value Estimate Value Exemption Exemption Tax Purpose Full Value Estimate

PROPERTY TAXE Taxing Purpose	E <u>S</u>	Total Tax Levy	% Change From <u>Prior Year</u>	Taxable Assessed Value or Units	Rates per \$1000 or per Unit	Tax Amount
County Tax - 2017		54,596,538	2.2	36,200.00	12.854959	465.35
Town Tax - 2017		486,474	0.5	36,200.00	4.152014	150.30
Delevan Fire If 65 or over, and thi	TOTAL s is your prima	10,000 ry residence, you may be	0.0	36,200.00	.422232	15.28

eligible for a Sr. Citizen exemption. You must apply by 3/1. For more information, call your assessor at 716/492-0961

MAY BE SUBJECT TO PAYMENT UNDER AG DIST LAW UNTIL 2023

Property description(s): 29 6 4

PENALTY SCHEDULE	Penalty/Interest	Amount	Total Due	TOTAL TAVECDIE
Due By: 01/31/2017	0.00	630.93	630.93	TOTAL TAXES DUE
02/28/2017	6.31	630.93	637.24	
03/31/2017	12.62	630.93	643.55	

\$630.93

Apply For Third Party Notification By: 12/15/2017

CHECK BOX [] AND RETURN ENTIRE BILL FOR RECEIPT

Bill No. 001122 2017 TOWN & COUNTY TAXES 044200 13.002-1-25.1 RECEIVER'S STUB Town of: Freedom Pay By: 01/31/2017 **Bank Code** 0.00 630.93 630.93 School: Yorkshire/pioneer 02/28/2017 6.31 630.93 637.24 Property Address: Co Rd 73 (California Rd) TOTAL TAXES DUE 03/31/2017 630.93 643.55 12.62 \$630.93

Sisson Guy D Sisson Ellen M 2582 California Hill Rd Delevan, NY 14042



* For Fiscal Year 01/01/2017 to 12/31/2017

* Warrant Date 01/01/2017

Bill No. Sequence No.

2.65

001123 1146

Page No. 1 of 1

MAKE CHECKS PAYABLE TO:

Freedom Tax Collector 1188 Eagle Street POB 89 Sandusky, NY 14133

716-492-0961 ext 1

TO PAY IN PERSON

1188 Eagle St Mon 9:00AM-1PM Wed noon-3PM (Jan only) Thurs 12-3PM (Jan only) & 6-8

Fri 9:00AM-1PM Sat 9:00AM - Noon

Sisson Guv D Sisson Ellen 2592 California Rd Delevan, NY 14042 SWIS S/B/L ADDRESS & LEGAL DESCRIPTION & CK DIGIT

13.002-1-26.2 044200

Address: 2592 California Hill Rd

Town of: Freedom

School: Yorkshire/pioneer

NYS Tax & Finance School District Code:

283 - Res w/Comuse Roll Sect. 1

Parcel Acreage:

Account No.

Bank Code

CNTY 21,300,484 **Estimated State Aid:** 671,200

100.00

671,200

TOWN 92,000

PROPERTY TAXPAYER'S BILL OF RIGHTS

The Total Assessed Value of this property is:

The Uniform Percentage of Value used to establish assessments in your municipality was: The assessor estimates the Full Market Value of this property as of July 1, 2015 was:

If you feel your assessment is too high, you have the right to seek a reduction in the future. For further information, please talk to your assessor or go to www.cattco.org/real_property. Please note that the period for filing complaints on the above assessment has passed.

Value Tax Purpose Full Value Estimate Value Exemption Exemption Tax Purpose Full Value Estimate

PROPERTY TAXI	ES		% Change From	Taxable Assessed Value or Units	Rates per \$1000	
Taxing Purpose		Total Tax Levy	Prior Year	Tunus Tissessed (und of cinis	or per Unit	Tax Amount
County Tax - 2017		54,596,538	2.2	671,200.00	12.854959	8,628.25
Town Tax - 2017		486,474	0.5	671,200.00	4.152014	2,786.83
Delevan Fire	TOTAL	10,000	0.0	671,200.00	.422232	283.40
If 65 or over, and this is your primary residence, you may be						
eligible for a Sr. Cit	izen exemption.	You must apply by 3/1.				
For more information	n call vour acce	ssor at 716/492-0961				

Property description(s): 30 06 04

SCHEDULE	Penaity/Interest	Amount	<u> 1 otai Due</u>
01/31/2017	0.00	11,698.48	11,698.48
02/28/2017	116.98	11,698.48	11,815.46
03/31/2017	233.97	11,698.48	11,932.45
	01/31/2017 02/28/2017	01/31/2017 0.00 02/28/2017 116.98	01/31/2017 0.00 11,698.48 02/28/2017 116.98 11,698.48

TOTAL TAXES DUE

\$11,698.48

Apply For Third Party Notification By: 12/15/2017

CHECK BOX [] AND RETURN ENTIRE BILL FOR RECEIPT

Bill No. 001123 2017 TOWN & COUNTY TAXES 044200 13.002-1-26.2 RECEIVER'S STUB Town of: Freedom Pay By: 01/31/2017 **Bank Code** 0.00 11,698,48 11,698,48 School: Yorkshire/pioneer 02/28/2017 116.98 11,698.48 11,815.46 Property Address: 2592 California Hill Rd TOTAL TAXES DUE 03/31/2017 233.97 11,698.48 11,932.45 \$11,698.48

Sisson Guy D Sisson Ellen 2592 California Rd Delevan, NY 14042



* For Fiscal Year 01/01/2017 to 12/31/2017

* Warrant Date 01/01/2017

Bill No. Sequence No.

001124 1147

Page No. 1 of 1

MAKE CHECKS PAYABLE TO:

Freedom Tax Collector 1188 Eagle Street POB 89 Sandusky, NY 14133

716-492-0961 ext 1

TO PAY IN PERSON

Sat 9:00AM - Noon

1188 Eagle St Mon 9:00AM-1PM Wed noon-3PM (Jan only) Thurs 12-3PM (Jan only) & 6-8 Fri 9:00AM-1PM

Sisson Guv D Sisson Ellen M 2592 California Rd Delevan, NY 14042

SWIS S/B/L ADDRESS & LEGAL DESCRIPTION & CK DIGIT

13.002-1-26.3 044200 Address: California Hill Rd

Town of: Freedom

Yorkshire/pioneer School:

NYS Tax & Finance School District Code: 314 - Rural vac<10 Roll Sect. 1

Parcel Acreage: 9.30

Account No.

Bank Code

Estimated State Aid:

CNTY 21,300,484

TOWN 92,000

PROPERTY TAXPAYER'S BILL OF RIGHTS The Total Assessed Value of this property is:

20,500 The Uniform Percentage of Value used to establish assessments in your municipality was: 100.00 The assessor estimates the Full Market Value of this property as of July 1, 2015 was: 20,500

If you feel your assessment is too high, you have the right to seek a reduction in the future. For further information, please talk to your assessor or go to www.cattco.org/real_property. Please note that the period for filing complaints on the above assessment has passed.

Value Tax Purpose Full Value Estimate Value Exemption Exemption Tax Purpose Full Value Estimate

PROPERTY TAXE Taxing Purpose	<u>s</u>	Total Tax Levy	% Change From Prior Year	Taxable Assessed Value or Units	Rates per \$1000 or per Unit	Tax Amount
						
County Tax - 2017		54,596,538	2.2	20,500.00	12.854959	263.53
Town Tax - 2017		486,474	0.5	20,500.00	4.152014	85.12
Delevan Fire	TOTAL	10,000	0.0	20,500.00	.422232	8.66
If 65 or over, and this is your primary residence, you may be						
eligible for a Sr. Citizen exemption. You must apply by 3/1.						
For more information, call your assessor at 716/492-0961						

Property description(s): 30 04 06

renaity/interest	Amount	1 otai Due
0.00	357.31	357.31
3.57	357.31	360.88
7.15	357.31	364.46
	3.57	0.00 357.31 3.57 357.31

TOTAL TAXES DUE

\$357.31

Apply For Third Party Notification By: 12/15/2017

CHECK BOX [] AND RETURN ENTIRE BILL FOR RECEIPT

Bill No. 2017 TOWN & COUNTY TAXES 001124 044200 13.002-1-26.3 RECEIVER'S STUB Town of: Freedom Pay By: 01/31/2017 **Bank Code** 0.00 357.31 357.31 School: Yorkshire/pioneer 02/28/2017 3.57 357.31 360.88 Property Address: California Hill Rd TOTAL TAXES DUE 03/31/2017 7.15 357.31 364.46 \$357.31

Sisson Guy D Sisson Ellen M 2592 California Rd Delevan, NY 14042



* For Fiscal Year 01/01/2017 to 12/31/2017

* Warrant Date 01/01/2017

Bill No. Sequence No.

1.85

001125

Page No.

1148 1 of 1

MAKE CHECKS PAYABLE TO:

Freedom Tax Collector 1188 Eagle Street POB 89 Sandusky, NY 14133

716-492-0961 ext 1

TO PAY IN PERSON

1188 Eagle St Mon 9:00AM-1PM Wed noon-3PM (Jan only) Thurs 12-3PM (Jan only) & 6-8

Fri 9:00AM-1PM Sat 9:00AM - Noon

Sisson Guv D Sisson Ellen

2582 California Hill Rd Deleva, NY 14042

SWIS S/B/L ADDRESS & LEGAL DESCRIPTION & CK DIGIT

13.002-1-26.4 044200

Address: Co Rd 73 (Off) Calif Hl

Town of: Freedom

School: Yorkshire/pioneer

NYS Tax & Finance School District Code:

438 - Parking lot Roll Sect. 1

Parcel Acreage:

Account No.

Bank Code

CNTY 21,300,484 **Estimated State Aid:**

9,400

100.00

TOWN 92,000

PROPERTY TAXPAYER'S BILL OF RIGHTS

The Total Assessed Value of this property is:

The Uniform Percentage of Value used to establish assessments in your municipality was: The assessor estimates the Full Market Value of this property as of July 1, 2015 was:

9,400 If you feel your assessment is too high, you have the right to seek a reduction in the future. For further information, please talk to your assessor or go to www.cattco.org/real_property. Please note that the period for filing complaints

on the above assessment has passed.

For more information, call your assessor at 716/492-0961

Value Tax Purpose Full Value Estimate Value Exemption Exemption Tax Purpose Full Value Estimate

PROPERTY TAXES	<u>S</u>	Tatal Tan I am	% Change From	Taxable Assessed Value or Units	Rates per \$1000	T A
Taxing Purpose		Total Tax Levy	Prior Year		<u>or per Unit</u>	Tax Amount
County Tax - 2017		54,596,538	2.2	9,400.00	12.854959	120.84
Town Tax - 2017		486,474	0.5	9,400.00	4.152014	39.03
Delevan Fire	TOTAL	10,000	0.0	9,400.00	.422232	3.97
If 65 or over, and this is your primary residence, you may be						
eligible for a Sr. Citizen exemption. You must apply by 3/1.						

Property description(s): 30 06 04

Penalty/Interest	<u>Amount</u>	Total Due
0.00	163.84	163.84
1.64	163.84	165.48
3.28	163.84	167.12
	0.00 1.64	0.00 163.84 1.64 163.84

TOTAL TAXES DUE

\$163.84

Apply For Third Party Notification By: 12/15/2017

CHECK BOX [] AND RETURN ENTIRE BILL FOR RECEIPT

Bill No. 001125 2017 TOWN & COUNTY TAXES 044200 13.002-1-26.4 RECEIVER'S STUB Town of: Freedom Pay By: 01/31/2017 Bank Code 0.00 163.84 163.84 School: Yorkshire/pioneer 02/28/2017 1.64 163.84 165.48 Property Address: Co Rd 73 (Off) Calif Hl TOTAL TAXES DUE 167.12 03/31/2017 163.84 3.28 \$163.84

Sisson Guy D Sisson Ellen 2582 California Hill Rd Deleva, NY 14042



* For Fiscal Year 01/01/2017 to 12/31/2017

* Warrant Date 01/01/2017

Bill No. Sequence No.

001126

Page No.

1149 1 of 1

MAKE CHECKS PAYABLE TO: Freedom Tax Collector

1188 Eagle Street POB 89 Sandusky, NY 14133

716-492-0961 ext 1

TO PAY IN PERSON

1188 Eagle St Mon 9:00AM-1PM Wed noon-3PM (Jan only) Thurs 12-3PM (Jan only) & 6-8

Fri 9:00AM-1PM Sat 9:00AM - Noon

Sisson Lawrence D PO Box 1

Delevan, NY 14042

SWIS S/B/L ADDRESS & LEGAL DESCRIPTION & CK DIGIT

13.002-1-27.4 044200 Address: 1766 Cheney Rd

Town of: Freedom

School: Yorkshire/pioneer

NYS Tax & Finance School District Code:

59,600

100.00

59,600

270 - Mfg housing Roll Sect. 1

Parcel Acreage: 1.88

Account No.

Estimated State Aid:

Bank Code

CNTY 21,300,484

TOWN 92,000

PROPERTY TAXPAYER'S BILL OF RIGHTS

The Total Assessed Value of this property is:

The Uniform Percentage of Value used to establish assessments in your municipality was:

The assessor estimates the Full Market Value of this property as of July 1, 2015 was:

If you feel your assessment is too high, you have the right to seek a reduction in the future. For further information, please talk to your assessor or go to www.cattco.org/real_property. Please note that the period for filing complaints

on the above assessment has passed.

For more information, call your assessor at 716/492-0961

Value Tax Purpose Full Value Estimate Value Full Value Estimate Exemption Exemption Tax Purpose

PROPERTY TAXE Taxing Purpose	<u>SS</u>	Total Tax Levy	% Change From <u>Prior Year</u>	Taxable Assessed Value or Units	Rates per \$1000 or per Unit	Tax Amount
County Tax - 2017		54,596,538	2.2	59,600.00	12.854959	766.16
Town Tax - 2017		486,474	0.5	59,600.00	4.152014	247.46
Arcade Fire	TOTAL	45,669	-13.8	59,600.00	.542396	32.33
If 65 or over, and this is your primary residence, you may be						
eligible for a Sr. Citizen exemption. You must apply by 3/1.						

Property description(s): 14 06 04

PENALTY SCHEDULE	Penalty/Interest	<u>Amount</u>	Total Due
Due By: 01/31/2017	0.00	1,045.95	1,045.95
02/28/2017	10.46	1,045.95	1,056.41
03/31/2017	20.92	1,045.95	1,066.87

TOTAL TAXES DUE

\$1,045.95

001126

\$1,045.95

044200 13.002-1-27.4

TOTAL TAXES DUE

Bill No.

Bank Code

Apply For Third Party Notification By: 12/15/2017

1766 Cheney Rd

CHECK BOX [] AND RETURN ENTIRE BILL FOR RECEIPT

2017 TOWN & COUNTY TAXES RECEIVER'S STUB Freedom Town of: Pay By: 01/31/2017 0.00 1.045.95 School: Yorkshire/pioneer

1.045.95 02/28/2017 10.46 1,045.95 1,056.41 03/31/2017 20.92 1,045.95 1,066.87

Sisson Lawrence D PO Box 1 Delevan, NY 14042

Property Address:



* For Fiscal Year 01/01/2017 to 12/31/2017

* Warrant Date 01/01/2017

Bill No. Sequence No.

001127

Page No.

1150 1 of 1

MAKE CHECKS PAYABLE TO:

Freedom Tax Collector 1188 Eagle Street POB 89 Sandusky, NY 14133

716-492-0961 ext 1

TO PAY IN PERSON

1188 Eagle St Mon 9:00AM-1PM Wed noon-3PM (Jan only) Thurs 12-3PM (Jan only) & 6-8 Fri 9:00AM-1PM

Sat 9:00AM - Noon

Sisson Lawrence D PO Box 1

Delevan, NY 14042

SWIS S/B/L ADDRESS & LEGAL DESCRIPTION & CK DIGIT

044200 13.002-1-27.6 Address: Cheney Rd Town of: Freedom

School: Yorkshire/pioneer

NYS Tax & Finance School District Code:

9,500

9,500

100.00

Roll Sect. 1 314 - Rural vac<10 1.88

Parcel Acreage: Account No.

Bank Code

Estimated State Aid:

CNTY 21,300,484

TOWN 92,000

PROPERTY TAXPAYER'S BILL OF RIGHTS

The Total Assessed Value of this property is:

The Uniform Percentage of Value used to establish assessments in your municipality was: The assessor estimates the Full Market Value of this property as of July 1, 2015 was:

If you feel your assessment is too high, you have the right to seek a reduction in the future. For further information, please talk to your assessor or go to www.cattco.org/real_property. Please note that the period for filing complaints on the above assessment has passed.

Exemption	Value	Tax Purpose	Full Value Estimate	Exemption	Value	Tax Purpose	Full Value Estimate
------------------	-------	-------------	---------------------	------------------	-------	-------------	---------------------

PROPERTY TAXES		% Change From	Taxable Assessed Value or Units	Rates per \$1000		
Taxing Purpose	Total Tax Levy	Prior Year		or per Unit	Tax Amount	
County Tax - 2017	54,596,538	2.2	9,500.00	12.854959	122.12	
Town Tax - 2017	486,474	0.5	9,500.00	4.152014	39.44	
Arcade Fire TOTAL	45,669	-13.8	9,500.00	.542396	5.15	
If 65 or over, and this is your primary residence, you may be						
eligible for a Sr. Citizen exemption. You must apply by 3/1.						
For more information, call your	r assessor at 716/492-0961					

Property description(s): 14 06 04

PENALTY SCHEDULE	Penalty/Interest	<u>Amount</u>	Total Due	TOTAL TAVECDIE
Due By: 01/31/2017	0.00	166.71	166.71	TOTAL TAXES DUE
02/28/2017	1.67	166.71	168.38	
03/31/2017	3.33	166.71	170.04	

\$166.71

Apply For Third Party Notification By: 12/15/2017

CHECK BOX [] AND RETURN ENTIRE BILL FOR RECEIPT

Bill No. 2017 TOWN & COUNTY TAXES 001127 044200 13.002-1-27.6 RECEIVER'S STUB Freedom Town of: Pay By: 01/31/2017 **Bank Code** 0.00 166.71 166.71 School: Yorkshire/pioneer 02/28/2017 1.67 166.71 168.38 Property Address: TOTAL TAXES DUE Cheney Rd 03/31/2017 166.71 170.04 3.33 \$166.71

Sisson Lawrence D PO Box 1 Delevan, NY 14042



* For Fiscal Year 01/01/2017 to 12/31/2017

* Warrant Date 01/01/2017

Bill No. Sequence No.

001128 1151

Page No. 1 of 1

MAKE CHECKS PAYABLE TO:

Freedom Tax Collector 1188 Eagle Street POB 89 Sandusky, NY 14133

716-492-0961 ext 1

TO PAY IN PERSON

1188 Eagle St Mon 9:00AM-1PM Wed noon-3PM (Jan only) Thurs 12-3PM (Jan only) & 6-8 Fri 9:00AM-1PM

Sat 9:00AM - Noon

Skinner Evan A Steffenhagen Laura L 1047 Hughes Rd Arcade, NY 14009

SWIS S/B/L ADDRESS & LEGAL DESCRIPTION & CK DIGIT

14.001-2-10 044200 Address: 1047 Hughes Rd Town of: Freedom

School: Yorkshire/pioneer

NYS Tax & Finance School District Code: 210 - 1 Family Res Roll Sect. 1

Parcel Acreage: 3.32 0680

Account No. **Bank Code** 024

Estimated State Aid:

CNTY 21,300,484

TOWN 92,000

PROPERTY TAXPAYER'S BILL OF RIGHTS The Total Assessed Value of this property is:

For more information, call your assessor at 716/492-0961

110,400 The Uniform Percentage of Value used to establish assessments in your municipality was: 100.00 The assessor estimates the Full Market Value of this property as of July 1, 2015 was: 110,400

If you feel your assessment is too high, you have the right to seek a reduction in the future. For further information, please talk to your assessor or go to www.cattco.org/real_property. Please note that the period for filing complaints on the above assessment has passed.

Value Tax Purpose Full Value Estimate Value Exemption Exemption Tax Purpose Full Value Estimate

PROPERTY TAX Taxing Purpose		Total Tax Levy	% Change From <u>Prior Year</u>	Taxable Assessed Value or Units	Rates per \$1000 or per Unit	Tax Amount
County Tax - 2017	7	54,596,538	2.2	110,400.00	12.854959	1,419.19
Town Tax - 2017		486,474	0.5	110,400.00	4.152014	458.38
Arcade Fire	TOTAL	45,669	-13.8	110,400.00	.542396	59.88
If 65 or over, and t	this is your prima	ry residence, you may be				
eligible for a Sr. C	itizen exemption	You must apply by 3/1				

Property description(s): 30 06 03

Penaity/Interest	<u>Amount</u>	<u> 1 otai Due</u>
0.00	1,937.45	1,937.45
19.37	1,937.45	1,956.82
38.75	1,937.45	1,976.20
	0.00 19.37	0.00 1,937.45 19.37 1,937.45

TOTAL TAXES DUE

\$1,937.45

Apply For Third Party Notification By: 12/15/2017

CHECK BOX [] AND RETURN ENTIRE BILL FOR RECEIPT

Bill No. 001128 2017 TOWN & COUNTY TAXES 044200 14.001-2-10 RECEIVER'S STUB Town of: Freedom Pay By: 01/31/2017 Bank Code 024 0.00 1.937.45 1.937.45 School: Yorkshire/pioneer 02/28/2017 19.37 1,937.45 1,956.82 Property Address: TOTAL TAXES DUE 1047 Hughes Rd 03/31/2017 38.75 1,937.45 1,976.20 \$1,937.45

Skinner Evan A Steffenhagen Laura L 1047 Hughes Rd Arcade, NY 14009



* For Fiscal Year 01/01/2017 to 12/31/2017

* Warrant Date 01/01/2017

Bill No. Sequence No. Page No.

001129 1152

1 of 1

MAKE CHECKS PAYABLE TO:

Freedom Tax Collector 1188 Eagle Street POB 89 Sandusky, NY 14133

716-492-0961 ext 1

TO PAY IN PERSON

Sat 9:00AM - Noon

1188 Eagle St Mon 9:00AM-1PM Wed noon-3PM (Jan only) Thurs 12-3PM (Jan only) & 6-8 Fri 9:00AM-1PM

Skretny Elaine S 10261 Blue St Delevan, NY 14042

SWIS S/B/L ADDRESS & LEGAL DESCRIPTION & CK DIGIT

23.001-1-1.1 044200 Address: 10261 Blue St Town of: Freedom

Yorkshire/pioneer School:

NYS Tax & Finance School District Code:

56,500

100.00

56,500

270 - Mfg housing Roll Sect. 1 34.05

Parcel Acreage: Account No.

Bank Code

Estimated State Aid:

CNTY 21,300,484

TOWN 92,000

PROPERTY TAXPAYER'S BILL OF RIGHTS

The Total Assessed Value of this property is:

The Uniform Percentage of Value used to establish assessments in your municipality was:

The assessor estimates the Full Market Value of this property as of July 1, 2015 was:

If you feel your assessment is too high, you have the right to seek a reduction in the future. For further information, please talk to your assessor or go to www.cattco.org/real_property. Please note that the period for filing complaints on the above assessment has passed.

Exemption	Value	Tax Purpose	Full Value Estimate	Exemption	Value	Tax Purpose	Full Value Estimate
Ag Distout	7,320	CO/TOWN/SC	Н 7,320				

PROPERTY TAXES Taxing Purpose	<u>Total Tax Levy</u>	% Change From <u>Prior Year</u>	Taxable Assessed Value or Units	Rates per \$1000 or per Unit	Tax Amount	
County Tax - 2017	54,596,538	2.2	49,180.00	12.854959	632.21	
Town Tax - 2017	486,474	0.5	49,180.00	4.152014	204.20	
Famersville Fire TC	OTAL 18,920	-6.8	56,500.00	.922197	52.10	
If 65 or over, and this is your primary residence, you may be eligible for a Sr. Citizen exemption. You must apply by 3/1.						

MAY BE SUBJECT TO PAYMENT UNDER AG DIST LAW UNTIL 2023

For more information, call your assessor at 716/492-0961

Property description(s): 01/02 06 04

PENALTY SCHEDULE	Penaity/Interest	<u>Amount</u>	Total Due
Due By: 01/31/2017	0.00	888.51	888.51
02/28/2017	8.89	888.51	897.40
03/31/2017	17.77	888.51	906.28

TOTAL TAXES DUE

\$888.51

Apply For Third Party Notification By: 12/15/2017

Yorkshire/pioneer

10261 Blue St

CHECK BOX [] AND RETURN ENTIRE BILL FOR RECEIPT

2017 TOWN & COUNTY TAXES RECEIVER'S STUB Freedom

Pay By: 01/31/2017 0.00 888.51 888.51 02/28/2017 8.89 888.51 897.40 03/31/2017 17.77 888.51 906.28

TOTAL TAXES DUE

044200 23.001-1-1.1

Bill No.

Bank Code

\$888.51

001129

Skretny Elaine S 10261 Blue St Delevan, NY 14042

Town of:

School:

Property Address:



* For Fiscal Year 01/01/2017 to 12/31/2017

* Warrant Date 01/01/2017

Bill No. Sequence No.

001130

Page No.

MAKE CHECKS PAYABLE TO:

Freedom Tax Collector 1188 Eagle Street POB 89 Sandusky, NY 14133

716-492-0961 ext 1

TO PAY IN PERSON

Sat 9:00AM - Noon

1188 Eagle St Mon 9:00AM-1PM Wed noon-3PM (Jan only) Thurs 12-3PM (Jan only) & 6-8 Fri 9:00AM-1PM

Slocum David W PO Box 157

Farmersville Station, NY 14060

SWIS S/B/L ADDRESS & LEGAL DESCRIPTION & CK DIGIT

044200 23.002-2-13.1 Address: Gilmor Rd Town of: Freedom

Yorkshire/pioneer School:

NYS Tax & Finance School District Code:

105 - Vac farmland Roll Sect. 1

145.90

Parcel Acreage:

Account No. 0586

Bank Code

CNTY 21,300,484 **Estimated State Aid:**

160,000

100.00

160,000

TOWN 92,000

PROPERTY TAXPAYER'S BILL OF RIGHTS

The Total Assessed Value of this property is:

The Uniform Percentage of Value used to establish assessments in your municipality was: The assessor estimates the Full Market Value of this property as of July 1, 2015 was:

If you feel your assessment is too high, you have the right to seek a reduction in the future. For further information, please talk to your assessor or go to www.cattco.org/real_property. Please note that the period for filing complaints

on the above assessment has passed.

Exemption	<u>Value</u> <u>Tax Purpose</u> <u>F</u>	Full Value Estimate	Exemption	Value	Tax Purpose	Full Value Estimate
Ag Dist	31,650 CO/TOWN/SCH	31,650				

PROPERTY TAXES	<u>s</u>		% Change From	Taxable Assessed Value or Units	Rates per \$1000	
Taxing Purpose		Total Tax Levy	Prior Year		or per Unit	Tax Amount
County Tax - 2017		54,596,538	2.2	128,350.00	12.854959	1,649.93
Town Tax - 2017		486,474	0.5	128,350.00	4.152014	532.91
Famersville Fire	TOTAL	18,920	-6.8	160,000.00	.922197	147.55
If 65 or over, and this	is your prima	ry residence, you may be				
eligible for a Sr. Citizen exemption. You must apply by 3/1.						
For more information	, call your ass	essor at 716/492-0961				

MAY BE SUBJECT TO PAYMENT UNDER AG DIST LAW UNTIL 2020

Property description(s): 17 06 03 NYS Appro.map 2018

renaity/interest	Amount	<u> 10tai Due</u>
0.00	2,330.39	2,330.39
23.30	2,330.39	2,353.69
46.61	2,330.39	2,377.00
	0.00 23.30	23.30 2,330.39

TOTAL TAXES DUE

\$2,330.39

Apply For Third Party Notification By: 12/15/2017

CHECK BOX [] AND RETURN ENTIRE BILL FOR RECEIPT

Bill No. 001130 2017 TOWN & COUNTY TAXES 044200 23.002-2-13.1 RECEIVER'S STUB Town of: Freedom Pay By: 01/31/2017 **Bank Code** 0.00 2,330,39 2.330.39 School: Yorkshire/pioneer 02/28/2017 23.30 2,330.39 2,353.69 Property Address: TOTAL TAXES DUE Gilmor Rd 03/31/2017 2,330.39 2,377.00 46.61 \$2,330.39

Slocum David W PO Box 157

Farmersville Station.NY 14060



* For Fiscal Year 01/01/2017 to 12/31/2017

* Warrant Date 01/01/2017

Bill No. Sequence No.

13.85

001131 1154

Page No. 1 of 1

MAKE CHECKS PAYABLE TO: Freedom Tax Collector

716-492-0961 ext 1

Sandusky, NY 14133

1188 Eagle Street POB 89

TO PAY IN PERSON

1188 Eagle St Mon 9:00AM-1PM Wed noon-3PM (Jan only) Thurs 12-3PM (Jan only) & 6-8 Fri 9:00AM-1PM

Sat 9:00AM - Noon

Smith Colby D 11686 North Rd Freedom, NY 14065

SWIS S/B/L ADDRESS & LEGAL DESCRIPTION & CK DIGIT

6.004-1-40.2 044200 Address: 11686 North Rd Town of: Freedom

School: Yorkshire/pioneer

NYS Tax & Finance School District Code:

82,500

240 - Rural res Roll Sect. 1

Parcel Acreage: Account No. 0990

Bank Code

Estimated State Aid:

CNTY 21,300,484

TOWN 92,000

PROPERTY TAXPAYER'S BILL OF RIGHTS

The Total Assessed Value of this property is:

The Uniform Percentage of Value used to establish assessments in your municipality was: 100.00 The assessor estimates the Full Market Value of this property as of July 1, 2015 was: 82,500

If you feel your assessment is too high, you have the right to seek a reduction in the future. For further information, please talk to your assessor or go to www.cattco.org/real_property. Please note that the period for filing complaints on the above assessment has passed.

Value Tax Purpose Full Value Estimate Value Exemption Exemption Tax Purpose Full Value Estimate

PROPERTY TAXI	ES		% Change From	Taxable Assessed Value or Units	Rates per \$1000	
Taxing Purpose		Total Tax Levy	Prior Year	Tunuse Tablessed Value of Chills	or per Unit	Tax Amount
County Tax - 2017		54,596,538	2.2	82,500.00	12.854959	1,060.53
Town Tax - 2017		486,474	0.5	82,500.00	4.152014	342.54
Arcade Fire	TOTAL	45,669	-13.8	82,500.00	.542396	44.75
If 65 or over, and th	is is your prima	ry residence, you may be				
eligible for a Sr. Citizen exemption. You must apply by 3/1.						
For more information	on, call your asso	essor at 716/492-0961				

Property description(s): 15 06 03

PENALII	SCHEDULE	renaity/interest	Amount	Total Due
Due By:	01/31/2017	0.00	1,447.82	1,447.82
(02/28/2017	14.48	1,447.82	1,462.30
(03/31/2017	28.96	1,447.82	1,476.78

TOTAL TAXES DUE

\$1,447.82

Apply For Third Party Notification By: 12/15/2017

CHECK BOX [] AND RETURN ENTIRE BILL FOR RECEIPT

Bill No. 001131 2017 TOWN & COUNTY TAXES 044200 6.004-1-40.2 RECEIVER'S STUB Town of: Freedom Pay By: 01/31/2017 **Bank Code** 0.00 1.447.82 1,447.82 School: Yorkshire/pioneer 02/28/2017 14.48 1,447.82 1,462.30 Property Address: 11686 North Rd TOTAL TAXES DUE 03/31/2017 28.96 1,447.82 1,476.78 \$1,447.82

Smith Colby D 11686 North Rd Freedom, NY 14065



* For Fiscal Year 01/01/2017 to 12/31/2017

* Warrant Date 01/01/2017

Bill No. Sequence No.

Page No.

001132 1155

1 of 1

MAKE CHECKS PAYABLE TO:

Freedom Tax Collector 1188 Eagle Street POB 89 Sandusky, NY 14133

716-492-0961 ext 1

TO PAY IN PERSON

Sat 9:00AM - Noon

1188 Eagle St Mon 9:00AM-1PM Wed noon-3PM (Jan only) Thurs 12-3PM (Jan only) & 6-8 Fri 9:00AM-1PM

Smith Corev S. Smith Brittany E. 706 Freedom Rd Freedom, NY 14065

SWIS S/B/L ADDRESS & LEGAL DESCRIPTION & CK DIGIT

14.002-1-12 044200 Address: 706 Freedom Rd Town of: Freedom

Yorkshire/pioneer School:

NYS Tax & Finance School District Code:

49,400

100.00

49,400

210 - 1 Family Res Roll Sect. 1 **Parcel Dimensions:** 268.00 X 133.00

0279 Account No. **Bank Code** 005

Estimated State Aid:

CNTY 21,300,484

TOWN 92,000

PROPERTY TAXPAYER'S BILL OF RIGHTS

The Total Assessed Value of this property is:

For more information, call your assessor at 716/492-0961

The Uniform Percentage of Value used to establish assessments in your municipality was: The assessor estimates the Full Market Value of this property as of July 1, 2015 was:

If you feel your assessment is too high, you have the right to seek a reduction in the future. For further information, please talk to your assessor or go to www.cattco.org/real_property. Please note that the period for filing complaints on the above assessment has passed.

Value Tax Purpose Full Value Estimate Value Exemption Exemption Tax Purpose Full Value Estimate

PROPERTY TAXI Taxing Purpose	E <u>S</u>	Total Tax Levy	% Change From <u>Prior Year</u>	Taxable Assessed Value or Units	Rates per \$1000 or per Unit	Tax Amount
County Tax - 2017		54,596,538	2.2	49,400.00	12.854959	635.03
Town Tax - 2017		486,474	0.5	49,400.00	4.152014	205.11
Arcade Fire	TOTAL	45,669	-13.8	49,400.00	.542396	26.79
If 65 or over, and this is your primary residence, you may be						
eligible for a Sr. Cit	izen exemption.	You must apply by 3/1.				

Property description(s): 21 06 05

Penalty/Interest	<u>Amount</u>	Total Due
0.00	866.93	866.93
8.67	866.93	875.60
17.34	866.93	884.27
	0.00 8.67	0.00 866.93 8.67 866.93

TOTAL TAXES DUE

\$866.93

Apply For Third Party Notification By: 12/15/2017

CHECK BOX [] AND RETURN ENTIRE BILL FOR RECEIPT

Bill No. 001132 2017 TOWN & COUNTY TAXES 044200 14.002-1-12 RECEIVER'S STUB Town of: Freedom Pay By: 01/31/2017 Bank Code 005 0.00 866.93 866.93 School: Yorkshire/pioneer 02/28/2017 8.67 866.93 875.60 Property Address: 706 Freedom Rd TOTAL TAXES DUE 03/31/2017 17.34 866.93 884.27 \$866.93

Smith Corey S. Smith Brittany E. 706 Freedom Rd Freedom, NY 14065



* For Fiscal Year 01/01/2017 to 12/31/2017

* Warrant Date 01/01/2017

Bill No. Sequence No.

001133 1156

Page No.

1 of 1

MAKE CHECKS PAYABLE TO:

Freedom Tax Collector 1188 Eagle Street POB 89 Sandusky, NY 14133

716-492-0961 ext 1

TO PAY IN PERSON

1188 Eagle St Mon 9:00AM-1PM Wed noon-3PM (Jan only) Thurs 12-3PM (Jan only) & 6-8

Fri 9:00AM-1PM Sat 9:00AM - Noon

Smith Frances 56 Potter Rd Machias, NY 14101 SWIS S/B/L ADDRESS & LEGAL DESCRIPTION & CK DIGIT

14.002-2-8.1 044200 Address: Freedom Rd Town of: Freedom

Yorkshire/pioneer School:

NYS Tax & Finance School District Code: 322 - Rural vac>10 Roll Sect. 1

Parcel Acreage: 69.10

57,600

100.00

57,600

Account No.

Bank Code

Estimated State Aid:

CNTY 21,300,484

TOWN 92,000

PROPERTY TAXPAYER'S BILL OF RIGHTS

The Total Assessed Value of this property is:

The Uniform Percentage of Value used to establish assessments in your municipality was: The assessor estimates the Full Market Value of this property as of July 1, 2015 was:

If you feel your assessment is too high, you have the right to seek a reduction in the future. For further information, please talk to your assessor or go to www.cattco.org/real_property. Please note that the period for filing complaints

on the above assessment has passed.

For more information, call your assessor at 716/492-0961

Value Tax Purpose Full Value Estimate Value Exemption Exemption Tax Purpose Full Value Estimate

PROPERTY TAX Taxing Purpose	KES	Total Tax Levy	% Change From <u>Prior Year</u>	Taxable Assessed Value or Units	Rates per \$1000 or per Unit	Tax Amount		
County Tax - 2017	,	54,596,538	2.2	57,600.00	12.854959	740.45		
Town Tax - 2017		486,474	0.5	57,600.00	4.152014	239.16		
Arcade Fire	TOTAL	45,669	-13.8	57,600.00	.542396	31.24		
If 65 or over, and this is your primary residence, you may be								
eligible for a Sr. C	eligible for a Sr. Citizen exemption. You must apply by 3/1.							

Property description(s): 05 06 03

SCHEDULE	Penaity/Interest	Amount	<u> 1 otai Due</u>
/31/2017	0.00	1,010.85	1,010.85
/28/2017	10.11	1,010.85	1,020.96
/31/2017	20.22	1,010.85	1,031.07
	/ 31/2017 /28/2017	0.00 /31/2017 0.00 /28/2017 10.11	731/2017 0.00 1,010.85 728/2017 10.11 1,010.85

TOTAL TAXES DUE

\$1,010.85

Apply For Third Party Notification By: 12/15/2017

Freedom

Yorkshire/pioneer

Freedom Rd

CHECK BOX [] AND RETURN ENTIRE BILL FOR RECEIPT

2017 TOWN & COUNTY TAXES RECEIVER'S STUB

Pay By: 01/31/2017 0.00 1.010.85 1.010.85 02/28/2017 10.11 1,010.85 03/31/2017 20.22 1,010.85

1,020.96 1,031.07

Bill No. 001133 044200 14.002-2-8.1

Bank Code

TOTAL TAXES DUE

\$1,010.85

Smith Frances 56 Potter Rd Machias, NY 14101

Town of:

School:

Property Address:



* For Fiscal Year 01/01/2017 to 12/31/2017

* Warrant Date 01/01/2017

Bill No. Sequence No.

001134 1157

Page No.

1 of 1

MAKE CHECKS PAYABLE TO:

Freedom Tax Collector 1188 Eagle Street POB 89 Sandusky, NY 14133

716-492-0961 ext 1

TO PAY IN PERSON

1188 Eagle St Mon 9:00AM-1PM Wed noon-3PM (Jan only) Thurs 12-3PM (Jan only) & 6-8

Fri 9:00AM-1PM Sat 9:00AM - Noon

Smith Francis J Smith Robin L PO Box 411 Delevan, NY 14042

SWIS S/B/L ADDRESS & LEGAL DESCRIPTION & CK DIGIT

13.002-1-2.2 044200

Address: 11415 Bixby Hill Rd

Town of: Freedom

School: Yorkshire/pioneer

NYS Tax & Finance School District Code:

210 - 1 Family Res Roll Sect. 1

Parcel Acreage: 7.70

Account No.

Bank Code

CNTY 21,300,484 **Estimated State Aid:** 106,500

100.00

TOWN 92,000

PROPERTY TAXPAYER'S BILL OF RIGHTS The Total Assessed Value of this property is:

The Uniform Percentage of Value used to establish assessments in your municipality was: The assessor estimates the Full Market Value of this property as of July 1, 2015 was: 106,500

If you feel your assessment is too high, you have the right to seek a reduction in the future. For further information, please talk to your assessor or go to www.cattco.org/real_property. Please note that the period for filing complaints

on the above assessment has passed.

Value Tax Purpose Full Value Estimate Value Exemption Exemption Tax Purpose Full Value Estimate

PROPERTY TAXE	<u>s</u>		% Change From	Taxable Assessed Value or Units	Rates per \$1000	
Taxing Purpose		Total Tax Levy	Prior Year		or per Unit	Tax Amount
County Tax - 2017		54,596,538	2.2	106,500.00	12.854959	1,369.05
Town Tax - 2017		486,474	0.5	106,500.00	4.152014	442.19
Delevan Fire	TOTAL	10,000	0.0	106,500.00	.422232	44.97
If 65 or over, and this is your primary residence, you may be						
eligible for a Sr. Citizen exemption. You must apply by 3/1.						
For more information	For more information, call your assessor at 716/492-0961					

Property description(s): 30 06 04

Ff 261.50

PENALTY SCHEDULE Penalty/Interest Amount **Total Due** Due By: 01/31/2017 0.00 1.856.21 1.856.21 1.874.77 02/28/2017 1,856.21 18.56 03/31/2017 37.12 1,856.21 1,893.33

TOTAL TAXES DUE

\$1,856.21

Apply For Third Party Notification By: 12/15/2017

Freedom

Yorkshire/pioneer

11415 Bixby Hill Rd

CHECK BOX [] AND RETURN ENTIRE BILL FOR RECEIPT

2017 TOWN & COUNTY TAXES RECEIVER'S STUB

Pay By: 01/31/2017 0.00 1.856.21

1.856.21 02/28/2017 18.56 1,856.21 1,874.77 03/31/2017 37.12 1,856.21 1,893.33

Bill No. 001134 044200 13.002-1-2.2

Bank Code

TOTAL TAXES DUE

\$1,856.21

Smith Francis J Smith Robin L PO Box 411 Delevan, NY 14042

Town of:

School:

Property Address:



* For Fiscal Year 01/01/2017 to 12/31/2017

* Warrant Date 01/01/2017

Bill No. Sequence No.

Page No.

001135

1158 1 of 1

MAKE CHECKS PAYABLE TO:

Freedom Tax Collector 1188 Eagle Street POB 89 Sandusky, NY 14133

716-492-0961 ext 1

TO PAY IN PERSON

Sat 9:00AM - Noon

1188 Eagle St Mon 9:00AM-1PM Wed noon-3PM (Jan only) Thurs 12-3PM (Jan only) & 6-8 Fri 9:00AM-1PM

Smith Garv A 383 Bray Rd Arcade, NY 14009

SWIS S/B/L ADDRESS & LEGAL DESCRIPTION & CK DIGIT

6.004-1-4.2 044200 Address: 383 Bray Rd Town of: Freedom

School: Yorkshire/pioneer

NYS Tax & Finance School District Code: 210 - 1 Family Res Roll Sect. 1

84,700

100.00

84,700

Parcel Dimensions: 145.00 X 225.00

Account No. 0927 017 **Bank Code**

Estimated State Aid:

CNTY 21,300,484

TOWN 92,000

PROPERTY TAXPAYER'S BILL OF RIGHTS

The Total Assessed Value of this property is: The Uniform Percentage of Value used to establish assessments in your municipality was:

The assessor estimates the Full Market Value of this property as of July 1, 2015 was:

If you feel your assessment is too high, you have the right to seek a reduction in the future. For further information, please talk to your assessor or go to www.cattco.org/real_property. Please note that the period for filing complaints on the above assessment has passed.

Value Tax Purpose Full Value Estimate Value Exemption Exemption Tax Purpose Full Value Estimate

PROPERTY TAXE	<u> </u>		% Change From	Taxable Assessed Value or Units	Rates per \$1000	
Taxing Purpose		Total Tax Levy	Prior Year		or per Unit	Tax Amount
County Tax - 2017		54,596,538	2.2	84,700.00	12.854959	1,088.82
Town Tax - 2017		486,474	0.5	84,700.00	4.152014	351.68
Arcade Fire	TOTAL	45,669	-13.8	84,700.00	.542396	45.94
If 65 or over, and this is your primary residence, you may be						
eligible for a Sr. Citizen exemption. You must apply by 3/1.						
For more information	n, call your asse	essor at 716/492-0961				

Property description(s): 16 06 03

PENALTY SCHEDULE	Penaity/Interest	<u>Amount</u>	Total Due
Due By: 01/31/2017	0.00	1,486.44	1,486.44
02/28/2017	14.86	1,486.44	1,501.30
03/31/2017	29.73	1,486.44	1,516.17

TOTAL TAXES DUE

\$1,486.44

Apply For Third Party Notification By: 12/15/2017

CHECK BOX [] AND RETURN ENTIRE BILL FOR RECEIPT

Bill No. 001135 2017 TOWN & COUNTY TAXES 044200 RECEIVER'S STUB 6.004-1-4.2 Freedom Town of: Pay By: 01/31/2017 Bank Code 017 0.00 1,486,44 1,486,44 School: Yorkshire/pioneer 02/28/2017 14.86 1,486.44 1,501.30 Property Address: 383 Bray Rd TOTAL TAXES DUE 03/31/2017 29.73 1,486.44 1,516.17 \$1,486.44

Smith Gary A 383 Bray Rd Arcade, NY 14009



* For Fiscal Year 01/01/2017 to 12/31/2017

* Warrant Date 01/01/2017

Bill No. Sequence No.

Page No.

001136

1159 1 of 1

MAKE CHECKS PAYABLE TO:

Freedom Tax Collector 1188 Eagle Street POB 89 Sandusky, NY 14133

1188 Eagle St Mon 9:00AM-1PM Wed noon-3PM (Jan only) Thurs 12-3PM (Jan only) & 6-8

TO PAY IN PERSON

Town of: School:

044200

Address:

Freedom Yorkshire/pioneer

22.002-2-8.5

716-492-0961 ext 1

Fri 9:00AM-1PM Sat 9:00AM - Noon

NYS Tax & Finance School District Code:

159,900

SWIS S/B/L ADDRESS & LEGAL DESCRIPTION & CK DIGIT

1953 Cheeseman Hill Rd

210 - 1 Family Res

Roll Sect. 1

Parcel Acreage:

2.80

Account No.

Bank Code

Estimated State Aid:

CNTY 21,300,484

TOWN 92,000

PROPERTY TAXPAYER'S BILL OF RIGHTS

Smith Gary L

1953 Cheesman Hill Rd Delevan, NY 14042

The Total Assessed Value of this property is:

For more information, call your assessor at 716/492-0961

The Uniform Percentage of Value used to establish assessments in your municipality was: 100.00 The assessor estimates the Full Market Value of this property as of July 1, 2015 was: 159,900

If you feel your assessment is too high, you have the right to seek a reduction in the future. For further information, please talk to your assessor or go to www.cattco.org/real_property. Please note that the period for filing complaints on the above assessment has passed.

Value Tax Purpose Full Value Estimate Value Exemption Exemption Tax Purpose Full Value Estimate

PROPERTY TAXES Taxing Purpose	<u>S</u>	Total Tax Levy	% Change From <u>Prior Year</u>	Taxable Assessed Value or Units	Rates per \$1000 or per Unit	Tax Amount
County Tax - 2017		54,596,538	2.2	159,900.00	12.854959	2,055.51
Town Tax - 2017		486,474	0.5	159,900.00	4.152014	663.91
Delevan Fire	TOTAL	10,000	0.0	159,900.00	.422232	67.51
If 65 or over, and this is your primary residence, you may be						
eligible for a Sr. Citizen exemption. You must apply by 3/1.						

Property description(s): 10 06 04

Ff 332.00

PENALTY SCHEDULE	Penalty/Interest	Amount	Total Due	
Due By: 01/31/2017	0.00	2,786.93	2,786.93	
02/28/2017	27.87	2,786.93	2,814.80	
03/31/2017	55.74	2,786.93	2,842.67	

TOTAL TAXES DUE

0.00

27.87

55.74

\$2,786.93

Apply For Third Party Notification By: 12/15/2017

2,786,93

2,786.93

2,786.93

CHECK BOX [] AND RETURN ENTIRE BILL FOR RECEIPT

2017 TOWN & COUNTY TAXES RECEIVER'S STUB

Bill No. 001136 044200 22.002-2-8.5

School: Property Address:

Town of:

Freedom Yorkshire/pioneer

1953 Cheeseman Hill Rd

Pay By: 01/31/2017 02/28/2017

03/31/2017

2,786,93 2,814.80 2,842.67

Bank Code

\$2,786.93

TOTAL TAXES DUE

Smith Gary L

1953 Cheesman Hill Rd Delevan, NY 14042



* For Fiscal Year 01/01/2017 to 12/31/2017

* Warrant Date 01/01/2017

Bill No. Sequence No.

Page No.

001137 1160

1 of 1

TO PAY IN PERSON

MAKE CHECKS PAYABLE TO:

Freedom Tax Collector 1188 Eagle Street POB 89 Sandusky, NY 14133

716-492-0961 ext 1

1188 Eagle St Mon 9:00AM-1PM Wed noon-3PM (Jan only) Thurs 12-3PM (Jan only) & 6-8

Fri 9:00AM-1PM Sat 9:00AM - Noon

Smith Jane E 8951 Boston State Rd Boston, NY 14025

SWIS S/B/L ADDRESS & LEGAL DESCRIPTION & CK DIGIT

6.003-2-31.1 044200

Address: Rte 98 Town of: Freedom

School: Yorkshire/pioneer

NYS Tax & Finance School District Code:

8,500

8,500

100.00

314 - Rural vac<10 Roll Sect. 1

Parcel Acreage:

Account No.

Bank Code

CNTY 21,300,484 **Estimated State Aid:**

1.30

TOWN 92,000

PROPERTY TAXPAYER'S BILL OF RIGHTS

The Total Assessed Value of this property is:

The Uniform Percentage of Value used to establish assessments in your municipality was:

The assessor estimates the Full Market Value of this property as of July 1, 2015 was:

If you feel your assessment is too high, you have the right to seek a reduction in the future. For further information, please talk to your assessor or go to www.cattco.org/real_property. Please note that the period for filing complaints on the above assessment has passed.

Value Tax Purpose Full Value Estimate Value Exemption Exemption Tax Purpose Full Value Estimate

PROPERTY TAXE	E <u>S</u>		% Change From	Taxable Assessed Value or Units	Rates per \$1000		
Taxing Purpose		Total Tax Levy	Prior Year	Tunus Tissessed (und of cinis	or per Unit	Tax Amount	
County Tax - 2017		54,596,538	2.2	8,500.00	12.854959	109.27	
Town Tax - 2017		486,474	0.5	8,500.00	4.152014	35.29	
Arcade Fire	TOTAL	45,669	-13.8	8,500.00	.542396	4.61	
If 65 or over, and this is your primary residence, you may be							
eligible for a Sr. Citizen exemption. You must apply by 3/1.							
For more informatio	n, call your asso	For more information, call your assessor at 716/492-0961					

Property description(s): 07 06 04

Penalty/Interest	<u>Amount</u>	Total Due
0.00	149.17	149.17
1.49	149.17	150.66
2.98	149.17	152.15
	0.00 1.49	0.00 149.17 1.49 149.17

TOTAL TAXES DUE

\$149.17

Apply For Third Party Notification By: 12/15/2017

CHECK BOX [] AND RETURN ENTIRE BILL FOR RECEIPT

Bill No. 001137 2017 TOWN & COUNTY TAXES 044200 6.003-2-31.1 RECEIVER'S STUB Town of: Freedom Pay By: 01/31/2017 **Bank Code** 0.00 149.17 149.17 School: Yorkshire/pioneer 02/28/2017 1.49 149.17 150.66 Property Address: TOTAL TAXES DUE Rte 98 03/31/2017 2.98 149.17 152.15 \$149.17

Smith Jane E 8951 Boston State Rd Boston, NY 14025



* For Fiscal Year 01/01/2017 to 12/31/2017

* Warrant Date 01/01/2017

Bill No. Sequence No.

001138 1161

Page No.

1 of 1

MAKE CHECKS PAYABLE TO:

Freedom Tax Collector 1188 Eagle Street POB 89 Sandusky, NY 14133

716-492-0961 ext 1

TO PAY IN PERSON

Sat 9:00AM - Noon

1188 Eagle St Mon 9:00AM-1PM Wed noon-3PM (Jan only) Thurs 12-3PM (Jan only) & 6-8 Fri 9:00AM-1PM

Smith Joshua Smith Melanie 966 Hughes Rd Arcade, NY 14009

SWIS S/B/L ADDRESS & LEGAL DESCRIPTION & CK DIGIT

6.003-5-7.2 044200 Address: 966 Hughes Rd Town of: Freedom

School: Yorkshire/pioneer

NYS Tax & Finance School District Code:

210,200

100.00

210,200

240 - Rural res Roll Sect. 1

Parcel Acreage: 24.80 Account No. 1526 **Bank Code** 017

Estimated State Aid:

CNTY 21,300,484

TOWN 92,000

PROPERTY TAXPAYER'S BILL OF RIGHTS

The Total Assessed Value of this property is:

The Uniform Percentage of Value used to establish assessments in your municipality was: The assessor estimates the Full Market Value of this property as of July 1, 2015 was:

If you feel your assessment is too high, you have the right to seek a reduction in the future. For further information, please talk to your assessor or go to www.cattco.org/real_property. Please note that the period for filing complaints on the above assessment has passed.

Value Tax Purpose Full Value Estimate Value Exemption Exemption Tax Purpose Full Value Estimate

PROPERTY TAXI	E <u>S</u>		% Change From	Taxable Assessed Value or Units	Rates per \$1000	
Taxing Purpose		Total Tax Levy	Prior Year	Tunuse Tablessed Value of Chills	or per Unit	Tax Amount
County Tax - 2017		54,596,538	2.2	210,200.00	12.854959	2,702.11
Town Tax - 2017		486,474	0.5	210,200.00	4.152014	872.75
Arcade Fire	TOTAL	45,669	-13.8	210,200.00	.542396	114.01
If 65 or over, and this is your primary residence, you may be						
eligible for a Sr. Citizen exemption. You must apply by 3/1.						
For more information	on, call your asso	essor at 716/492-0961				

Property description(s): 31 06 03

<u>Penaity/Interest</u>	<u>Amount</u>	<u> 1 otai Due</u>
0.00	3,688.87	3,688.87
36.89	3,688.87	3,725.76
73.78	3,688.87	3,762.65
	0.00 36.89	0.00 3,688.87 36.89 3,688.87

TOTAL TAXES DUE

\$3,688.87

Apply For Third Party Notification By: 12/15/2017

CHECK BOX [] AND RETURN ENTIRE BILL FOR RECEIPT

Bill No. 001138 2017 TOWN & COUNTY TAXES 044200 RECEIVER'S STUB 6.003-5-7.2 Town of: Freedom Pay By: 01/31/2017 Bank Code 017 0.00 3,688.87 3,688.87 School: Yorkshire/pioneer 02/28/2017 36.89 3,688.87 3,725.76 Property Address: TOTAL TAXES DUE 966 Hughes Rd 03/31/2017 3,688.87 3,762.65 73.78 \$3,688.87

Smith Joshua Smith Melanie 966 Hughes Rd Arcade, NY 14009



* For Fiscal Year 01/01/2017 to 12/31/2017

* Warrant Date 01/01/2017

Bill No. Sequence No.

001139

Page No. 1 of 1

1162

MAKE CHECKS PAYABLE TO:

Freedom Tax Collector 1188 Eagle Street POB 89 Sandusky, NY 14133

716-492-0961 ext 1

TO PAY IN PERSON

1188 Eagle St Mon 9:00AM-1PM Wed noon-3PM (Jan only) Thurs 12-3PM (Jan only) & 6-8 Fri 9:00AM-1PM

Sat 9:00AM - Noon

Smith Kenneth Smith Rhoda 11667 Sparks Rd Freedom, NY 14065

SWIS S/B/L ADDRESS & LEGAL DESCRIPTION & CK DIGIT

6.003-2-29.2 044200 Address: Sparks Rd Town of: Freedom

School: Yorkshire/pioneer

NYS Tax & Finance School District Code:

9,000

9,000

100.00

314 - Rural vac<10 Roll Sect. 1 Parcel Acreage: 1.60

Account No.

Bank Code

Estimated State Aid:

CNTY 21,300,484

TOWN 92,000

PROPERTY TAXPAYER'S BILL OF RIGHTS

The Total Assessed Value of this property is:

The Uniform Percentage of Value used to establish assessments in your municipality was: The assessor estimates the Full Market Value of this property as of July 1, 2015 was:

If you feel your assessment is too high, you have the right to seek a reduction in the future. For further information, please talk to your assessor or go to www.cattco.org/real_property. Please note that the period for filing complaints on the above assessment has passed.

Value Tax Purpose Full Value Estimate Value Exemption Exemption Tax Purpose Full Value Estimate

PROPERTY TAXI	ES		% Change From	Taxable Assessed Value or Units	Rates per \$1000	
Taxing Purpose		Total Tax Levy	Prior Year	Tunuse Tablessed Value of Chills	or per Unit	Tax Amount
County Tax - 2017		54,596,538	2.2	9,000.00	12.854959	115.69
Town Tax - 2017		486,474	0.5	9,000.00	4.152014	37.37
Arcade Fire	TOTAL	45,669	-13.8	9,000.00	.542396	4.88
If 65 or over, and this is your primary residence, you may be						
eligible for a Sr. Citizen exemption. You must apply by 3/1.						
For more information, call your assessor at 716/492-0961						

Property description(s): 07 06 04

Penalty/Interest	<u>Amount</u>	Total Due
0.00	157.94	157.94
1.58	157.94	159.52
3.16	157.94	161.10
	0.00 1.58	0.00 157.94 1.58 157.94

TOTAL TAXES DUE

\$157.94

Apply For Third Party Notification By: 12/15/2017

CHECK BOX [] AND RETURN ENTIRE BILL FOR RECEIPT

Bill No. 001139 2017 TOWN & COUNTY TAXES 044200 6.003-2-29.2 RECEIVER'S STUB Freedom Town of: Pay By: 01/31/2017 Bank Code 0.00 157.94 157.94 School: Yorkshire/pioneer 02/28/2017 1.58 157.94 159.52 Property Address: TOTAL TAXES DUE Sparks Rd 03/31/2017 157.94 161.10 3.16 \$157.94

Smith Kenneth Smith Rhoda 11667 Sparks Rd Freedom, NY 14065



* For Fiscal Year 01/01/2017 to 12/31/2017

* Warrant Date 01/01/2017

Bill No. Sequence No.

001140 1163 1 of 1

Page No.

MAKE CHECKS PAYABLE TO:

Freedom Tax Collector 1188 Eagle Street POB 89 Sandusky, NY 14133

716-492-0961 ext 1

TO PAY IN PERSON

Sat 9:00AM - Noon

1188 Eagle St Mon 9:00AM-1PM Wed noon-3PM (Jan only) Thurs 12-3PM (Jan only) & 6-8 Fri 9:00AM-1PM

Smith Kenneth Smith Rhoda 11667 Sparks Rd Freedom, NY 14065

SWIS S/B/L ADDRESS & LEGAL DESCRIPTION & CK DIGIT

6.003-2-30.2 044200 Address: 11667 Sparks Rd Town of: Freedom

School: Yorkshire/pioneer

NYS Tax & Finance School District Code:

210 - 1 Family Res Roll Sect. 1

1.40

Parcel Acreage: Account No.

77,500

Bank Code

CNTY 21,300,484 **Estimated State Aid:**

TOWN 92,000

PROPERTY TAXPAYER'S BILL OF RIGHTS The Total Assessed Value of this property is:

The Uniform Percentage of Value used to establish assessments in your municipality was: 100.00 The assessor estimates the Full Market Value of this property as of July 1, 2015 was: 77,500

If you feel your assessment is too high, you have the right to seek a reduction in the future. For further information, please talk to your assessor or go to www.cattco.org/real_property. Please note that the period for filing complaints on the above assessment has passed.

For more information, call your assessor at 716/492-0961

Value Tax Purpose Full Value Estimate Value Exemption Exemption Tax Purpose Full Value Estimate

PROPERTY TAX	<u>ES</u>		% Change From	Taxable Assessed Value or Units	Rates per \$1000	
Taxing Purpose		Total Tax Levy	Prior Year		or per Unit	Tax Amount
County Tax - 2017		54,596,538	2.2	77,500.00	12.854959	996.26
Town Tax - 2017		486,474	0.5	77,500.00	4.152014	321.78
Arcade Fire	TOTAL	45,669	-13.8	77,500.00	.542396	42.04
If 65 or over, and this is your primary residence, you may be						
eligible for a Sr. Citizen exemption. You must apply by 3/1.						

Property description(s): 07 06 04

Penalty/Interest	<u>Amount</u>	Total Due
0.00	1,360.08	1,360.08
13.60	1,360.08	1,373.68
27.20	1,360.08	1,387.28
	0.00 13.60	0.00 1,360.08 13.60 1,360.08

TOTAL TAXES DUE

\$1,360.08

Apply For Third Party Notification By: 12/15/2017

CHECK BOX [] AND RETURN ENTIRE BILL FOR RECEIPT

Bill No. 001140 2017 TOWN & COUNTY TAXES 044200 6.003-2-30.2 RECEIVER'S STUB Town of: Freedom Pay By: 01/31/2017 **Bank Code** 0.00 1.360.08 1.360.08 School: Yorkshire/pioneer 02/28/2017 13.60 1,360.08 1,373.68 Property Address: TOTAL TAXES DUE 11667 Sparks Rd 03/31/2017 27.20 1,360.08 1,387.28 \$1,360.08

Smith Kenneth Smith Rhoda 11667 Sparks Rd Freedom, NY 14065



* For Fiscal Year 01/01/2017 to 12/31/2017

* Warrant Date 01/01/2017

Bill No. Sequence No.

001141

Page No.

1164 1 of 1

MAKE CHECKS PAYABLE TO:

Freedom Tax Collector 1188 Eagle Street POB 89 Sandusky, NY 14133

716-492-0961 ext 1

TO PAY IN PERSON

1188 Eagle St Mon 9:00AM-1PM Wed noon-3PM (Jan only) Thurs 12-3PM (Jan only) & 6-8 Fri 9:00AM-1PM

Sat 9:00AM - Noon

Smith Kristie L 199 Freedom Rd Freedom, NY 14065

SWIS S/B/L ADDRESS & LEGAL DESCRIPTION & CK DIGIT

14.002-2-12.6 044200 Address: 199 Freedom Rd Town of: Freedom

Yorkshire/pioneer School:

NYS Tax & Finance School District Code: 210 - 1 Family Res Roll Sect. 1

Parcel Acreage: 1.90 Account No.

80.500

Bank Code

Estimated State Aid:

CNTY 21,300,484

TOWN 92,000

PROPERTY TAXPAYER'S BILL OF RIGHTS

The Total Assessed Value of this property is:

For more information, call your assessor at 716/492-0961

The Uniform Percentage of Value used to establish assessments in your municipality was: 100.00 The assessor estimates the Full Market Value of this property as of July 1, 2015 was: 80.500

If you feel your assessment is too high, you have the right to seek a reduction in the future. For further information, please talk to your assessor or go to www.cattco.org/real_property. Please note that the period for filing complaints on the above assessment has passed.

Value Tax Purpose Full Value Estimate Value Exemption Exemption Tax Purpose Full Value Estimate

PROPERTY TAXES <u>Taxing Purpose</u>	<u>1</u>	Total Tax Levy	% Change From <u>Prior Year</u>	Taxable Assessed Value or Units	Rates per \$1000 or per Unit	Tax Amount	
County Tax - 2017		54,596,538	2.2	80,500.00	12.854959	1,034.82	
Town Tax - 2017		486,474	0.5	80,500.00	4.152014	334.24	
School Relevy						758.22	
Arcade Fire	TOTAL	45,669	-13.8	80,500.00	.542396	43.66	
If 65 or over, and this is your primary residence, you may be							
eligible for a Sr. Citizen exemption. You must apply by 3/1.							

Property description(s): 05 06 03

Penalty/Interest	Amount	<u> 1 otal Due</u>
0.00	2,170.94	2,170.94
21.71	2,170.94	2,192.65
43.42	2,170.94	2,214.36
	21.71	0.00 2,170.94 21.71 2,170.94

TOTAL TAXES DUE

\$2,170.94

Apply For Third Party Notification By: 12/15/2017

CHECK BOX [] AND RETURN ENTIRE BILL FOR RECEIPT

Bill No. 001141 2017 TOWN & COUNTY TAXES 044200 14.002-2-12.6 RECEIVER'S STUB Town of: Freedom Pay By: 01/31/2017 **Bank Code** 0.00 2.170.94 2.170.94 School: Yorkshire/pioneer 02/28/2017 21.71 2,170.94 2,192.65 Property Address: 199 Freedom Rd TOTAL TAXES DUE 03/31/2017 2,170.94 2,214.36 43.42 \$2,170.94

Smith Kristie L 199 Freedom Rd Freedom, NY 14065



* For Fiscal Year 01/01/2017 to 12/31/2017

* Warrant Date 01/01/2017

Bill No. Sequence No.

18.30

001142 1165 1 of 1

Page No.

MAKE CHECKS PAYABLE TO:

Freedom Tax Collector 1188 Eagle Street POB 89 Sandusky, NY 14133

716-492-0961 ext 1

TO PAY IN PERSON

1188 Eagle St Mon 9:00AM-1PM Wed noon-3PM (Jan only) Thurs 12-3PM (Jan only) & 6-8 Fri 9:00AM-1PM

Sat 9:00AM - Noon

Smith Lincoln K Smith Jane M 11040 Mc Murray Rd Freedom, NY 14065

SWIS S/B/L ADDRESS & LEGAL DESCRIPTION & CK DIGIT

14.002-2-8.2 044200

Address: 11040 McMurry Rd

Town of: Freedom

School: Yorkshire/pioneer

NYS Tax & Finance School District Code:

240 - Rural res Roll Sect. 1

Parcel Acreage: Account No.

Bank Code

CNTY 21,300,484 **Estimated State Aid:** 125,600

100.00

125,600

TOWN 92,000

PROPERTY TAXPAYER'S BILL OF RIGHTS

The Total Assessed Value of this property is:

The Uniform Percentage of Value used to establish assessments in your municipality was: The assessor estimates the Full Market Value of this property as of July 1, 2015 was:

If you feel your assessment is too high, you have the right to seek a reduction in the future. For further information, please talk to your assessor or go to www.cattco.org/real_property. Please note that the period for filing complaints on the above assessment has passed.

Value Tax Purpose Full Value Estimate Value Exemption Exemption Tax Purpose Full Value Estimate

PROPERTY TAXE	<u>s</u>		% Change From	Taxable Assessed Value or Units	Rates per \$1000	
Taxing Purpose		Total Tax Levy	Prior Year		or per Unit	Tax Amount
County Tax - 2017		54,596,538	2.2	125,600.00	12.854959	1,614.58
Town Tax - 2017		486,474	0.5	125,600.00	4.152014	521.49
Arcade Fire	TOTAL	45,669	-13.8	125,600.00	.542396	68.12
If 65 or over, and this is your primary residence, you may be						
eligible for a Sr. Citizen exemption. You must apply by 3/1.						
For more information, call your assessor at 716/492-0961						

Property description(s): 05 06 03

PENALTY SCHEDULE	Penalty/Interest	<u>Amount</u>	Total Due
Due By: 01/31/2017	0.00	2,204.19	2,204.19
02/28/2017	22.04	2,204.19	2,226.23
03/31/2017	44.08	2,204.19	2,248.27

TOTAL TAXES DUE

\$2,204.19

Apply For Third Party Notification By: 12/15/2017

CHECK BOX [] AND RETURN ENTIRE BILL FOR RECEIPT

Bill No. 001142 2017 TOWN & COUNTY TAXES 044200 14.002-2-8.2 RECEIVER'S STUB Freedom Town of: Pay By: 01/31/2017 **Bank Code** 0.00 2,204,19 2,204,19 School: Yorkshire/pioneer 02/28/2017 22.04 2,204.19 2,226.23 Property Address: TOTAL TAXES DUE 11040 McMurry Rd 03/31/2017 44.08 2,204.19 2,248.27 \$2,204.19

Smith Lincoln K Smith Jane M 11040 Mc Murray Rd Freedom, NY 14065



* For Fiscal Year 01/01/2017 to 12/31/2017

* Warrant Date 01/01/2017

Bill No. Sequence No.

001143

Page No.

1166 1 of 1

MAKE CHECKS PAYABLE TO:

TO PAY IN PERSON

Freedom Tax Collector 1188 Eagle Street POB 89 Sandusky, NY 14133

716-492-0961 ext 1

1188 Eagle St Mon 9:00AM-1PM Wed noon-3PM (Jan only) Thurs 12-3PM (Jan only) & 6-8

Fri 9:00AM-1PM Sat 9:00AM - Noon

Smith Marolyn S Nuwer James T 10380 Osmun Rd

Farmersville Station.NY 14060

SWIS S/B/L ADDRESS & LEGAL DESCRIPTION & CK DIGIT

23.002-1-1.3 044200 Address: 10380 Osmun Rd Town of: Freedom

School: Yorkshire/pioneer

NYS Tax & Finance School District Code:

85,000

210 - 1 Family Res Roll Sect. 1 Parcel Acreage: 4.85

Account No. 1436 **Bank Code** 032

Estimated State Aid:

CNTY 21,300,484

TOWN 92,000

PROPERTY TAXPAYER'S BILL OF RIGHTS

The Total Assessed Value of this property is:

The Uniform Percentage of Value used to establish assessments in your municipality was: 100.00 The assessor estimates the Full Market Value of this property as of July 1, 2015 was: 85,000

If you feel your assessment is too high, you have the right to seek a reduction in the future. For further information, please talk to your assessor or go to www.cattco.org/real_property. Please note that the period for filing complaints

on the above assessment has passed.

Exemption	<u>Value Tax Purpose</u> <u>Full Valu</u>	ue Estimate Exemption	<u>Value</u> <u>Tax Purpose</u>	Full Value Estimate
Vetcom Cts	20,000 CO/TOWN/SCH 20	0,000 Aged C/t	13,000 COUNTY	13,000
Aged C/t	13,000 TOWN 13	3,000		

PROPERTY TAXES	<u>S</u>		% Change From	Taxable Assessed Value or Units	Rates per \$1000	
Taxing Purpose		Total Tax Levy	Prior Year		or per Unit	Tax Amount
County Tax - 2017		54,596,538	2.2	52,000.00	12.854959	668.46
Town Tax - 2017		486,474	0.5	52,000.00	4.152014	215.90
Famersville Fire	TOTAL	18,920	-6.8	85,000.00	.922197	78.39
If 65 or over, and this is your primary residence, you may be						
eligible for a Sr. Citizen exemption. You must apply by 3/1.						
For more information, call your assessor at 716/492-0961						

Property description(s): 10 6 3

PENALTY SCHEDULE	Penalty/Interest	Amount	Total Due	Tr.
Due By: 01/31/2017	0.00	962.75	962.75	T(
02/28/2017	9.63	962.75	972.38	
03/31/2017	19.26	962.75	982.01	

OTAL TAXES DUE \$962.75

Apply For Third Party Notification By: 12/15/2017

CHECK BOX [] AND RETURN ENTIRE BILL FOR RECEIPT

Bill No. 001143 2017 TOWN & COUNTY TAXES 044200 23.002-1-1.3 RECEIVER'S STUB Town of: Freedom Pay By: 01/31/2017 Bank Code 032 0.00 962.75 962.75 School: Yorkshire/pioneer 02/28/2017 9.63 962.75 972.38 Property Address: 10380 Osmun Rd TOTAL TAXES DUE 03/31/2017 19.26 962.75 982.01 \$962.75

Smith Marolyn S Nuwer James T 10380 Osmun Rd Farmersville Station, NY 14060



* For Fiscal Year 01/01/2017 to 12/31/2017

* Warrant Date 01/01/2017

Bill No. Sequence No.

001144 1167

1 of 1

Page No.

MAKE CHECKS PAYABLE TO:

Freedom Tax Collector 1188 Eagle Street POB 89 Sandusky, NY 14133

716-492-0961 ext 1

TO PAY IN PERSON

1188 Eagle St Mon 9:00AM-1PM Wed noon-3PM (Jan only) Thurs 12-3PM (Jan only) & 6-8

Fri 9:00AM-1PM Sat 9:00AM - Noon

Smith Nathan B.

Smith Jamie L. 10288 Rte 98

Farmersville Station.NY 14060

SWIS S/B/L ADDRESS & LEGAL DESCRIPTION & CK DIGIT

23.002-2-2 044200 Address: 10288 Rte 98 Town of: Freedom

Yorkshire/pioneer School:

NYS Tax & Finance School District Code:

61.600

100.00

61.600

210 - 1 Family Res Roll Sect. 1 5.37

Parcel Acreage: Account No.

Estimated State Aid:

Bank Code

CNTY 21,300,484

TOWN 92,000

PROPERTY TAXPAYER'S BILL OF RIGHTS

The Total Assessed Value of this property is:

The Uniform Percentage of Value used to establish assessments in your municipality was: The assessor estimates the Full Market Value of this property as of July 1, 2015 was:

If you feel your assessment is too high, you have the right to seek a reduction in the future. For further information, please talk to your assessor or go to www.cattco.org/real_property. Please note that the period for filing complaints

on the above assessment has passed.

For more information, call your assessor at 716/492-0961

Value Tax Purpose Full Value Estimate Value Exemption Exemption Tax Purpose Full Value Estimate

PROPERTY TAXE Taxing Purpose	<u> </u>	Total Tax Levy	% Change From Prior Year	Taxable Assessed Value or Units	Rates per \$1000 or per Unit	Tax Amount
Turing Turpose		Total Tax Devy	11101 1011		or per eme	Tux mount
County Tax - 2017		54,596,538	2.2	61,600.00	12.854959	791.87
Town Tax - 2017		486,474	0.5	61,600.00	4.152014	255.76
Famersville Fire	TOTAL	18,920	-6.8	61,600.00	.922197	56.81
If 65 or over, and this is your primary residence, you may be						
eligible for a Sr. Citi	zen exemption.	You must apply by 3/1.				

Property description(s): 17 06 03

Penaity/Interest	Amount	Total Due
0.00	1,104.44	1,104.44
11.04	1,104.44	1,115.48
22.09	1,104.44	1,126.53
	0.00 11.04	11.04 1,104.44

TOTAL TAXES DUE

0.00

22.09

\$1,104.44

Apply For Third Party Notification By: 12/15/2017

CHECK BOX [] AND RETURN ENTIRE BILL FOR RECEIPT

2017 TOWN & COUNTY TAXES RECEIVER'S STUB Town of: Freedom Pay By: 01/31/2017 School: Yorkshire/pioneer 11.04

02/28/2017 03/31/2017 1.104.44 1,104.44 1,104.44 1.104.44 1,115.48

1,126.53

001144 23.002-2-2

044200 **Bank Code**

Bill No.

TOTAL TAXES DUE \$1,104.44


Smith Nathan B. Smith Jamie L.

10288 Rte 98

Property Address:

Farmersville Station, NY 14060

10288 Rte 98



* For Fiscal Year 01/01/2017 to 12/31/2017

* Warrant Date 01/01/2017

Bill No. Sequence No.

001145

Page No.

1168 1 of 1

MAKE CHECKS PAYABLE TO:

Freedom Tax Collector 1188 Eagle Street POB 89 Sandusky, NY 14133

716-492-0961 ext 1

TO PAY IN PERSON

1188 Eagle St Mon 9:00AM-1PM Wed noon-3PM (Jan only) Thurs 12-3PM (Jan only) & 6-8

Fri 9:00AM-1PM Sat 9:00AM - Noon

Smith Richard E PO Box 64

Sandusky, NY 14133

SWIS S/B/L ADDRESS & LEGAL DESCRIPTION & CK DIGIT

14.005-1-28 044200 Address: 11492 Rte 98 Town of: Freedom

Yorkshire/pioneer School:

NYS Tax & Finance School District Code:

66,000

100.00

66,000

210 - 1 Family Res Roll Sect. 1 **Parcel Dimensions:** 84.00 X 269.00

Account No.

Bank Code

Estimated State Aid:

CNTY 21,300,484

TOWN 92,000

PROPERTY TAXPAYER'S BILL OF RIGHTS

The Total Assessed Value of this property is:

The Uniform Percentage of Value used to establish assessments in your municipality was:

The assessor estimates the Full Market Value of this property as of July 1, 2015 was:

If you feel your assessment is too high, you have the right to seek a reduction in the future. For further information, please talk to your assessor or go to www.cattco.org/real_property. Please note that the period for filing complaints

on the above assessment has passed.

For more information, call your assessor at 716/492-0961

Value Tax Purpose Full Value Estimate Value Exemption Exemption Tax Purpose Full Value Estimate

PROPERTY TAX	ES		% Change From	Taxable Assessed Value or Units	Rates per \$1000	
Taxing Purpose		Total Tax Levy	Prior Year	Tunuse Tablessed Value of Chills	or per Unit	Tax Amount
County Tax - 2017		54,596,538	2.2	66,000.00	12.854959	848.43
Town Tax - 2017		486,474	0.5	66,000.00	4.152014	274.03
Arcade Fire	TOTAL	45,669	-13.8	66,000.00	.542396	35.80
Light	TOTAL	2,500	0.0	66,000.00	.249813	16.49
If 65 or over, and this is your primary residence, you may be						
eligible for a Sr. Citizen exemption. You must apply by 3/1.						

Property description(s): 38 06 03

Penalty/Interest	<u>Amount</u>	Total Due
0.00	1,174.75	1,174.75
11.75	1,174.75	1,186.50
23.50	1,174.75	1,198.25
	0.00 11.75	0.00 1,174.75 11.75 1,174.75

TOTAL TAXES DUE

\$1,174.75

Apply For Third Party Notification By: 12/15/2017

CHECK BOX [] AND RETURN ENTIRE BILL FOR RECEIPT

Bill No. 001145 2017 TOWN & COUNTY TAXES 044200 RECEIVER'S STUB 14.005-1-28 Town of: Freedom Pay By: 01/31/2017 **Bank Code** 0.00 1.174.75 1.174.75 School: Yorkshire/pioneer 02/28/2017 11.75 1,174.75 1,186.50 Property Address: 11492 Rte 98 TOTAL TAXES DUE 03/31/2017 1,174.75 1,198.25 23.50 \$1,174.75

Smith Richard E PO Box 64 Sandusky, NY 14133



* For Fiscal Year 01/01/2017 to 12/31/2017

MAKE CHECKS PAYABLE TO:

* Warrant Date 01/01/2017

Bill No. Sequence No. Page No.

001146 1169

1 of 1

Freedom Tax Collector 1188 Eagle Street POB 89 Sandusky, NY 14133

716-492-0961 ext 1

TO PAY IN PERSON 1188 Eagle St Mon 9:00AM-1PM

Wed noon-3PM (Jan only) Thurs 12-3PM (Jan only) & 6-8

Fri 9:00AM-1PM Sat 9:00AM - Noon

Smith Ronald L 2543 Stone Quarry Rd Delevan, NY 14042

SWIS S/B/L ADDRESS & LEGAL DESCRIPTION & CK DIGIT

13.004-1-24 044200

Address: 2543 Stone Quarry Rd

Town of: Freedom

School: Yorkshire/pioneer

NYS Tax & Finance School District Code:

114,000

100.00

114,000

210 - 1 Family Res Roll Sect. 1 **Parcel Dimensions:** 200.00 X 125.00

Account No.

Estimated State Aid:

Bank Code

CNTY 21,300,484

TOWN 92,000

PROPERTY TAXPAYER'S BILL OF RIGHTS

The Total Assessed Value of this property is:

For more information, call your assessor at 716/492-0961

The Uniform Percentage of Value used to establish assessments in your municipality was:

The assessor estimates the Full Market Value of this property as of July 1, 2015 was:

If you feel your assessment is too high, you have the right to seek a reduction in the future. For further information, please talk to your assessor or go to www.cattco.org/real_property. Please note that the period for filing complaints on the above assessment has passed.

Value Tax Purpose Full Value Estimate Value Exemption Exemption Tax Purpose Full Value Estimate 12,000 CO/TOWN/SCH Vetwar Cts 12,000

PROPERTY TAXE	<u>S</u>		% Change From	Taxable Assessed Value or Units	Rates per \$1000	
Taxing Purpose		Total Tax Levy	Prior Year		or per Unit	Tax Amount
County Tax - 2017		54,596,538	2.2	102,000.00	12.854959	1,311.21
Town Tax - 2017		486,474	0.5	102,000.00	4.152014	423.51
Delevan Fire	TOTAL	10,000	0.0	114,000.00	.422232	48.13
If 65 or over, and this is your primary residence, you may be						
eligible for a Sr. Citizen exemption. You must apply by 3/1.						

Property description(s): 27 06 04

PENALTY SCHEDULE	Penaity/Interest	<u>Amount</u>	Total Due
Due By: 01/31/2017	0.00	1,782.85	1,782.85
02/28/2017	17.83	1,782.85	1,800.68
03/31/2017	35.66	1,782.85	1,818.51

TOTAL TAXES DUE

35.66

\$1,782.85

001146

\$1,782.85

Apply For Third Party Notification By: 12/15/2017

1,818.51

CHECK BOX [] AND RETURN ENTIRE BILL FOR RECEIPT

Bill No. 2017 TOWN & COUNTY TAXES 044200 RECEIVER'S STUB 13.004-1-24 Freedom Town of: Pay By: 01/31/2017 **Bank Code** 0.00 1.782.85 1.782.85 School: Yorkshire/pioneer 02/28/2017 17.83 1,782.85 1,800.68 Property Address: 2543 Stone Quarry Rd TOTAL TAXES DUE

03/31/2017

Smith Ronald L 2543 Stone Quarry Rd Delevan, NY 14042



1,782.85

* For Fiscal Year 01/01/2017 to 12/31/2017

* Warrant Date 01/01/2017

Bill No. Sequence No.

001147 1170

Page No. 1 of 1

MAKE CHECKS PAYABLE TO:

Freedom Tax Collector 1188 Eagle Street POB 89 Sandusky, NY 14133

716-492-0961 ext 1

TO PAY IN PERSON

Sat 9:00AM - Noon

1188 Eagle St Mon 9:00AM-1PM Wed noon-3PM (Jan only) Thurs 12-3PM (Jan only) & 6-8 Fri 9:00AM-1PM

Smith Rusty D 11020 Mc Murray Rd Freedom, NY 14065

SWIS S/B/L ADDRESS & LEGAL DESCRIPTION & CK DIGIT

14.002-2-8.3 044200

Address: 11020 Mc Murray Rd

Town of: Freedom

School: Yorkshire/pioneer

NYS Tax & Finance School District Code:

128,100

100.00

128,100

210 - 1 Family Res Roll Sect. 1

Parcel Acreage:

3.05

Account No.

Bank Code

Estimated State Aid:

CNTY 21,300,484

TOWN 92,000

PROPERTY TAXPAYER'S BILL OF RIGHTS

The Total Assessed Value of this property is:

The Uniform Percentage of Value used to establish assessments in your municipality was: The assessor estimates the Full Market Value of this property as of July 1, 2015 was:

If you feel your assessment is too high, you have the right to seek a reduction in the future. For further information, please talk to your assessor or go to www.cattco.org/real_property. Please note that the period for filing complaints on the above assessment has passed.

For more information, call your assessor at 716/492-0961

Value Tax Purpose Full Value Estimate Value Exemption Exemption Tax Purpose Full Value Estimate Cw_15_vet/ 12,000 COUNTY 12,000

PROPERTY TAXES Taxing Purpose		Total Tax Levy	% Change From <u>Prior Year</u>	Taxable Assessed Value or Units	Rates per \$1000 or per Unit	Tax Amount
County Tax - 2017		54,596,538	2.2	116,100.00	12.854959	1,492.46
Town Tax - 2017		486,474	0.5	128,100.00	4.152014	531.87
Arcade Fire	TOTAL	45,669	-13.8	128,100.00	.542396	69.48
If 65 or over, and this is your primary residence, you may be						
eligible for a Sr. Citizen exemption. You must apply by 3/1.						

PENALTY SCHEDULE	Penalty/Interest	Amount	Total Due	TOTAL TAVECDIE
Due By: 01/31/2017	0.00	2,093.81	2,093.81	TOTAL TAXES DUE
02/28/2017	20.94	2,093.81	2,114.75	
03/31/2017	41.88	2,093.81	2,135.69	

\$2,093.81

Apply For Third Party Notification By: 12/15/2017

CHECK BOX [] AND RETURN ENTIRE BILL FOR RECEIPT

2017 TOWN & COUNTY TAXES RECEIVER'S STUB

03/31/2017

Pay By: 01/31/2017 0.00 2.093.81 2.093.81 02/28/2017 20.94

41.88

2,093.81 2,114.75 2,093.81 2,135.69

TOTAL TAXES DUE

044200 14.002-2-8.3

Bill No.

Bank Code

\$2,093.81

001147

Smith Rusty D 11020 Mc Murray Rd Freedom, NY 14065

Town of:

School:

Property Address:

Freedom

Yorkshire/pioneer

11020 Mc Murray Rd



* For Fiscal Year 01/01/2017 to 12/31/2017

* Warrant Date 01/01/2017

Bill No. Sequence No.

001148

Page No.

1171 1 of 1

MAKE CHECKS PAYABLE TO:

Freedom Tax Collector 1188 Eagle Street POB 89 Sandusky, NY 14133

716-492-0961 ext 1

TO PAY IN PERSON

1188 Eagle St Mon 9:00AM-1PM Wed noon-3PM (Jan only) Thurs 12-3PM (Jan only) & 6-8

Fri 9:00AM-1PM Sat 9:00AM - Noon

Smith Sharon 353 Freedom Rd Freedom, NY 14065

SWIS S/B/L ADDRESS & LEGAL DESCRIPTION & CK DIGIT

14.002-2-24 044200 Address: 353 Freedom Rd

Town of: Freedom

Yorkshire/pioneer School:

NYS Tax & Finance School District Code: 210 - 1 Family Res Roll Sect. 1

Parcel Dimensions: 140.00 X 197.70

76,300

100.00

76,300

Account No.

Bank Code

Estimated State Aid:

CNTY 21,300,484

TOWN 92,000

PROPERTY TAXPAYER'S BILL OF RIGHTS

The Total Assessed Value of this property is:

The Uniform Percentage of Value used to establish assessments in your municipality was:

The assessor estimates the Full Market Value of this property as of July 1, 2015 was: If you feel your assessment is too high, you have the right to seek a reduction in the future. For further information, please talk to your assessor or go to www.cattco.org/real_property. Please note that the period for filing complaints

on the above assessment has passed.

For more information, call your assessor at 716/492-0961

Value Tax Purpose Full Value Estimate Value Exemption Exemption Tax Purpose Full Value Estimate

PROPERTY TAXI Taxing Purpose	<u>ES</u>	Total Tax Levy	% Change From <u>Prior Year</u>	Taxable Assessed Value or Units	Rates per \$1000 or per Unit	Tax Amount
County Tax - 2017		54,596,538	2.2	76,300.00	12.854959	980.83
Town Tax - 2017		486,474	0.5	76,300.00	4.152014	316.80
Arcade Fire	TOTAL	45,669	-13.8	76,300.00	.542396	41.38
If 65 or over, and this is your primary residence, you may be						
eligible for a Sr. Citizen exemption. You must apply by 3/1.						

Property description(s): 13 06 03

PENALTY SCHEDULE	renaity/interest	Amount	Total Due
Due By: 01/31/2017	0.00	1,339.01	1,339.01
02/28/2017	13.39	1,339.01	1,352.40
03/31/2017	26.78	1,339.01	1,365.79

TOTAL TAXES DUE

26.78

\$1,339.01

001148

\$1,339.01

Apply For Third Party Notification By: 12/15/2017

1,365.79

CHECK BOX [] AND RETURN ENTIRE BILL FOR RECEIPT

Bill No. 2017 TOWN & COUNTY TAXES 044200 RECEIVER'S STUB 14.002-2-24 Town of: Freedom Pay By: 01/31/2017 **Bank Code** 0.00 1.339.01 1,339.01 School: Yorkshire/pioneer 02/28/2017 13.39 1,339.01 1,352.40 Property Address: 353 Freedom Rd TOTAL TAXES DUE

03/31/2017

Smith Sharon 353 Freedom Rd Freedom, NY 14065



1,339.01

* For Fiscal Year 01/01/2017 to 12/31/2017

* Warrant Date 01/01/2017

Bill No. Sequence No. Page No.

001149 1172

1 of 1

MAKE CHECKS PAYABLE TO:

Freedom Tax Collector 1188 Eagle Street POB 89 Sandusky, NY 14133

716-492-0961 ext 1

TO PAY IN PERSON

Sat 9:00AM - Noon

1188 Eagle St Mon 9:00AM-1PM Wed noon-3PM (Jan only) Thurs 12-3PM (Jan only) & 6-8 Fri 9:00AM-1PM

Smith Sharon A Guzman Danielle 353 Freedom Rd Freedom, NY 14065

SWIS S/B/L ADDRESS & LEGAL DESCRIPTION & CK DIGIT

6.004-1-44.1 044200 Address: 11654 North Rd Town of: Freedom

School: Yorkshire/pioneer

NYS Tax & Finance School District Code:

115,200

100.00

115,200

240 - Rural res Roll Sect. 1 Parcel Acreage: 19.50

Account No. 0008

Bank Code

Estimated State Aid:

CNTY 21,300,484

TOWN 92,000

PROPERTY TAXPAYER'S BILL OF RIGHTS

The Total Assessed Value of this property is:

The Uniform Percentage of Value used to establish assessments in your municipality was: The assessor estimates the Full Market Value of this property as of July 1, 2015 was:

If you feel your assessment is too high, you have the right to seek a reduction in the future. For further information, please talk to your assessor or go to www.cattco.org/real_property. Please note that the period for filing complaints on the above assessment has passed.

Value Tax Purpose Full Value Estimate Value Exemption Exemption Tax Purpose Full Value Estimate

PROPERTY TAXI	<u>ES</u>		% Change From	Taxable Assessed Value or Units	Rates per \$1000	
Taxing Purpose		Total Tax Levy	Prior Year		or per Unit	Tax Amount
County Tax - 2017		54,596,538	2.2	115,200.00	12.854959	1,480.89
Town Tax - 2017		486,474	0.5	115,200.00	4.152014	478.31
Arcade Fire	TOTAL	45,669	-13.8	115,200.00	.542396	62.48
If 65 or over, and this is your primary residence, you may be						
eligible for a Sr. Citizen exemption. You must apply by 3/1.						
For more information, call your assessor at 716/492-0961						

Property description(s): 15 06 03

Ff 376.80

PENALTY SCHEDULE	Penalty/Interest	Amount	Total Due
Due By: 01/31/2017	0.00	2,021.68	2,021.68
02/28/2017	20.22	2,021.68	2,041.90
03/31/2017	40.43	2,021.68	2,062.11

TOTAL TAXES DUE

\$2,021.68

Apply For Third Party Notification By: 12/15/2017

CHECK BOX [] AND RETURN ENTIRE BILL FOR RECEIPT

2017 TOWN & COUNTY TAXES RECEIVER'S STUB

001149 044200 6.004-1-44.1

Town of: Freedom School: Yorkshire/pioneer

Pay By: 01/31/2017

2.021.68 2,021.68 **Bank Code**

Bill No.

Property Address: 11654 North Rd

0.00 2.021.68 02/28/2017 20.22 2,041.90 03/31/2017 40.43 2,021.68 2,062.11

TOTAL TAXES DUE \$2,021.68

Smith Sharon A Guzman Danielle 353 Freedom Rd Freedom, NY 14065



* For Fiscal Year 01/01/2017 to 12/31/2017

* Warrant Date 01/01/2017

Bill No. Sequence No.

001150

Page No.

1173 1 of 1

MAKE CHECKS PAYABLE TO:

Freedom Tax Collector 1188 Eagle Street POB 89 Sandusky, NY 14133

716-492-0961 ext 1

TO PAY IN PERSON

1188 Eagle St Mon 9:00AM-1PM Wed noon-3PM (Jan only) Thurs 12-3PM (Jan only) & 6-8 Fri 9:00AM-1PM

Sat 9:00AM - Noon

Smith Terry C Smith Lori A 186 Freedom Rd Freedom, NY 14065

SWIS S/B/L ADDRESS & LEGAL DESCRIPTION & CK DIGIT

14.002-2-14 044200 Address: 186 Freedom Rd Town of: Freedom

Yorkshire/pioneer School:

NYS Tax & Finance School District Code:

82,500

100.00

82,500

210 - 1 Family Res Roll Sect. 1

Parcel Acreage: Account No.

Bank Code

CNTY 21,300,484 **Estimated State Aid:**

4.13

TOWN 92,000

PROPERTY TAXPAYER'S BILL OF RIGHTS

The Total Assessed Value of this property is:

The Uniform Percentage of Value used to establish assessments in your municipality was:

The assessor estimates the Full Market Value of this property as of July 1, 2015 was:

If you feel your assessment is too high, you have the right to seek a reduction in the future. For further information, please talk to your assessor or go to www.cattco.org/real_property. Please note that the period for filing complaints on the above assessment has passed.

Value Tax Purpose Full Value Estimate Value Exemption Exemption Tax Purpose Full Value Estimate

PROPERTY TAXI	ES		% Change From	Taxable Assessed Value or Units	Rates per \$1000	
Taxing Purpose		Total Tax Levy	Prior Year	Tunuse Tablessed Value of Chills	or per Unit	Tax Amount
County Tax - 2017		54,596,538	2.2	82,500.00	12.854959	1,060.53
Town Tax - 2017		486,474	0.5	82,500.00	4.152014	342.54
Arcade Fire	TOTAL	45,669	-13.8	82,500.00	.542396	44.75
If 65 or over, and th	If 65 or over, and this is your primary residence, you may be					
eligible for a Sr. Citizen exemption. You must apply by 3/1.						
For more information	For more information, call your assessor at 716/492-0961					

Property description(s): 05 06 03

Penalty/Interest	<u>Amount</u>	<u> 1 otai Due</u>
0.00	1,447.82	1,447.82
14.48	1,447.82	1,462.30
28.96	1,447.82	1,476.78
	0.00 14.48	0.00 1,447.82 14.48 1,447.82

TOTAL TAXES DUE

\$1,447.82

Apply For Third Party Notification By: 12/15/2017

CHECK BOX [] AND RETURN ENTIRE BILL FOR RECEIPT

Bill No. 001150 2017 TOWN & COUNTY TAXES 044200 RECEIVER'S STUB 14.002-2-14 Town of: Freedom Pay By: 01/31/2017 **Bank Code** 0.00 1.447.82 1,447.82 School: Yorkshire/pioneer 02/28/2017 14.48 1,447.82 1,462.30 Property Address: 186 Freedom Rd TOTAL TAXES DUE 03/31/2017 28.96 1.447.82 1,476.78 \$1,447.82

Smith Terry C Smith Lori A 186 Freedom Rd Freedom, NY 14065



* For Fiscal Year 01/01/2017 to 12/31/2017

* Warrant Date 01/01/2017

Bill No. Sequence No.

30.05

001151 1174

Page No.

1 of 1

MAKE CHECKS PAYABLE TO:

Freedom Tax Collector 1188 Eagle Street POB 89 Sandusky, NY 14133

716-492-0961 ext 1

TO PAY IN PERSON

Sat 9:00AM - Noon

1188 Eagle St Mon 9:00AM-1PM Wed noon-3PM (Jan only) Thurs 12-3PM (Jan only) & 6-8 Fri 9:00AM-1PM

Smith Thomas J Jr Smith Phyllis 11774 Bixby Hill Rd Arcade, NY 14009

SWIS S/B/L ADDRESS & LEGAL DESCRIPTION & CK DIGIT

5.004-1-11.2 044200

Address: 11774 Bixby Hill Rd

Town of: Freedom

School: Yorkshire/pioneer

NYS Tax & Finance School District Code:

210 - 1 Family Res Roll Sect. 1

Parcel Acreage:

Account No.

Bank Code

CNTY 21,300,484 **Estimated State Aid:** 124,800

100.00

124,800

TOWN 92,000

PROPERTY TAXPAYER'S BILL OF RIGHTS

The Total Assessed Value of this property is:

The Uniform Percentage of Value used to establish assessments in your municipality was: The assessor estimates the Full Market Value of this property as of July 1, 2015 was:

If you feel your assessment is too high, you have the right to seek a reduction in the future. For further information, please talk to your assessor or go to www.cattco.org/real_property. Please note that the period for filing complaints on the above assessment has passed.

Value Tax Purpose Full Value Estimate Value Exemption Exemption Tax Purpose Full Value Estimate

PROPERTY TAXES		% Change From	Taxable Assessed Value or Units	Rates per \$1000		
Taxing Purpose		Total Tax Levy	Prior Year	Tunuse Tablessed Value of Chills	or per Unit	Tax Amount
County Tax - 2017		54,596,538	2.2	124,800.00	12.854959	1,604.30
Town Tax - 2017		486,474	0.5	124,800.00	4.152014	518.17
Arcade Fire	TOTAL	45,669	-13.8	124,800.00	.542396	67.69
If 65 or over, and this is your primary residence, you may be						
eligible for a Sr. Citizen exemption. You must apply by 3/1.						
For more information, call your assessor at 716/492-0961						

Property description(s): 23 06 04

renaity/interest	Amount	Total Due	
0.00	2,190.16	2,190.16	
21.90	2,190.16	2,212.06	
43.80	2,190.16	2,233.96	
	0.00 21.90	0.00 2,190.16 21.90 2,190.16	

TOTAL TAXES DUE

\$2,190.16

Apply For Third Party Notification By: 12/15/2017

CHECK BOX [] AND RETURN ENTIRE BILL FOR RECEIPT

Bill No. 001151 2017 TOWN & COUNTY TAXES 044200 5.004-1-11.2 RECEIVER'S STUB Town of: Freedom **Bank Code** Pay By: 01/31/2017 0.00 2.190.16 2,190,16 School: Yorkshire/pioneer 02/28/2017 21.90 2,190.16 2,212.06 Property Address: 11774 Bixby Hill Rd TOTAL TAXES DUE 03/31/2017 2,190.16 2,233.96 43.80 \$2,190.16

Smith Thomas J Jr Smith Phyllis 11774 Bixby Hill Rd Arcade, NY 14009



* For Fiscal Year 01/01/2017 to 12/31/2017

* Warrant Date 01/01/2017

Bill No. Sequence No.

001152

Page No. 1 of 1

1175

MAKE CHECKS PAYABLE TO:

Freedom Tax Collector 1188 Eagle Street POB 89 Sandusky, NY 14133

716-492-0961 ext 1

TO PAY IN PERSON

1188 Eagle St Mon 9:00AM-1PM Wed noon-3PM (Jan only) Thurs 12-3PM (Jan only) & 6-8

Fri 9:00AM-1PM Sat 9:00AM - Noon

Smith, Haier Jane Gauger E

8951 Boston State Rd Boston, NY 14025

SWIS S/B/L ADDRESS & LEGAL DESCRIPTION & CK DIGIT

044200 6.003-2-32 Address: Rte 98 Town of: Freedom

Yorkshire/pioneer School:

NYS Tax & Finance School District Code:

9,600

314 - Rural vac<10 Roll Sect. 1

1.95

Parcel Acreage:

Account No.

Bank Code

Estimated State Aid:

CNTY 21,300,484

TOWN 92,000

PROPERTY TAXPAYER'S BILL OF RIGHTS

The Total Assessed Value of this property is:

For more information, call your assessor at 716/492-0961

The Uniform Percentage of Value used to establish assessments in your municipality was:

100.00 The assessor estimates the Full Market Value of this property as of July 1, 2015 was: 9,600

If you feel your assessment is too high, you have the right to seek a reduction in the future. For further information, please talk to your assessor or go to www.cattco.org/real_property. Please note that the period for filing complaints on the above assessment has passed.

Value Tax Purpose Full Value Estimate Value Exemption Exemption Tax Purpose Full Value Estimate

PROPERTY TAXE Taxing Purpose	<u>S</u>	Total Tax Levy	% Change From Prior Year	Taxable Assessed Value or Units	Rates per \$1000 or per Unit	Tax Amount
County Tax - 2017		54,596,538	2.2	9.600.00	12.854959	123.41
County Tax - 2017		34,390,338	2.2	9,000.00	12.834939	123.41
Town Tax - 2017		486,474	0.5	9,600.00	4.152014	39.86
Arcade Fire	TOTAL	45,669	-13.8	9,600.00	.542396	5.21
Light	TOTAL	2,500	0.0	9,600.00	.249813	2.40
If 65 or over, and this is your primary residence, you may be						
eligible for a Sr. Citizen exemption. You must apply by 3/1.						

Property description(s): 07 06 04

PENALTY SCHEDULE	Penalty/Interest	Amount	Total Due
Due By: 01/31/2017	0.00	170.88	170.88
02/28/2017	1.71	170.88	172.59
03/31/2017	3.42	170.88	174.30

TOTAL TAXES DUE

\$170.88

Apply For Third Party Notification By: 12/15/2017

CHECK BOX [] AND RETURN ENTIRE BILL FOR RECEIPT

Bill No. 2017 TOWN & COUNTY TAXES 001152 044200 RECEIVER'S STUB 6.003-2-32 Town of: Freedom Pay By: 01/31/2017 **Bank Code** 0.00 170.88 170.88 School: Yorkshire/pioneer 02/28/2017 1.71 170.88 172.59 Property Address: Rte 98 TOTAL TAXES DUE 03/31/2017 3.42 170.88 174.30 \$170.88

Smith, Haier Jane Gauger E 8951 Boston State Rd Boston, NY 14025



* For Fiscal Year 01/01/2017 to 12/31/2017

* Warrant Date 01/01/2017

Bill No. Sequence No.

001153

Page No.

1176 1 of 1

MAKE CHECKS PAYABLE TO:

Freedom Tax Collector 1188 Eagle Street POB 89 Sandusky, NY 14133

716-492-0961 ext 1

TO PAY IN PERSON

1188 Eagle St Mon 9:00AM-1PM Wed noon-3PM (Jan only) Thurs 12-3PM (Jan only) & 6-8

Fri 9:00AM-1PM Sat 9:00AM - Noon

Snyder John A Snyder Joanne 10617 Rte 98

Farmersville Sta, NY 14060

SWIS S/B/L ADDRESS & LEGAL DESCRIPTION & CK DIGIT

14.004-1-29 044200 Address: 10617 Rte 98 Town of: Freedom

School: Yorkshire/pioneer

NYS Tax & Finance School District Code:

210 - 1 Family Res Roll Sect. 1 7.72

Parcel Acreage: Account No.

Bank Code

CNTY 21,300,484 **Estimated State Aid:**

160,000

100.00

160,000

TOWN 92,000

PROPERTY TAXPAYER'S BILL OF RIGHTS

The Total Assessed Value of this property is:

The Uniform Percentage of Value used to establish assessments in your municipality was: The assessor estimates the Full Market Value of this property as of July 1, 2015 was:

If you feel your assessment is too high, you have the right to seek a reduction in the future. For further information, please talk to your assessor or go to www.cattco.org/real_property. Please note that the period for filing complaints

on the above assessment has passed.

For more information, call your assessor at 716/492-0961

Value Tax Purpose Full Value Estimate Value Exemption Exemption Tax Purpose Full Value Estimate

PROPERTY TAXE Taxing Purpose	E <u>S</u>	Total Tax Levy	% Change From <u>Prior Year</u>	Taxable Assessed Value or Units	Rates per \$1000 or per Unit	Tax Amount		
County Tax - 2017		54,596,538	2.2	160,000.00	12.854959	2,056.79		
Town Tax - 2017		486,474	0.5	160,000.00	4.152014	664.32		
Famersville Fire	TOTAL	18,920	-6.8	160,000.00	.922197	147.55		
If 65 or over, and this is your primary residence, you may be								
eligible for a Sr. Citi	eligible for a Sr. Citizen exemption. You must apply by 3/1.							

Property description(s): 19 06 03

Penalty/Interest	<u>Amount</u>	Total Due
0.00	2,868.66	2,868.66
28.69	2,868.66	2,897.35
57.37	2,868.66	2,926.03
	28.69	0.00 2,868.66 28.69 2,868.66

TOTAL TAXES DUE

\$2,868.66

001153

14.004-1-29

Apply For Third Party Notification By: 12/15/2017

CHECK BOX [] AND RETURN ENTIRE BILL FOR RECEIPT

2017 TOWN & COUNTY TAXES RECEIVER'S STUB Town of: Freedom School: Yorkshire/pioneer

Pay By: 01/31/2017 0.00 2.868.66 2,868.66 02/28/2017 28.69 2,868.66 2,897.35 03/31/2017

TOTAL TAXES DUE

Bill No.

044200

Bank Code

57.37 2,868.66 2,926.03 \$2,868.66

Snyder John A Snyder Joanne 10617 Rte 98 Farmersville Sta, NY 14060

10617 Rte 98

Property Address:



* For Fiscal Year 01/01/2017 to 12/31/2017

* Warrant Date 01/01/2017

Bill No. Sequence No.

001154

Page No.

1177 1 of 1

MAKE CHECKS PAYABLE TO:

Freedom Tax Collector 1188 Eagle Street POB 89 Sandusky, NY 14133

716-492-0961 ext 1

TO PAY IN PERSON

1188 Eagle St Mon 9:00AM-1PM Wed noon-3PM (Jan only)

Thurs 12-3PM (Jan only) & 6-8

Fri 9:00AM-1PM Sat 9:00AM - Noon

Snyder John A

Snyder Joanne 10617 Rte 98 Crystal Lk Farmersville Sta. NY 14060 SWIS S/B/L ADDRESS & LEGAL DESCRIPTION & CK DIGIT

14.019-1-9 044200

Address: 10630 Crystal Lake Rd

Town of: Freedom

School: Yorkshire/pioneer

NYS Tax & Finance School District Code:

311 - Res vac land Roll Sect. 1 **Parcel Dimensions:**

Account No.

31.00 X 60.00

Bank Code

CNTY 21,300,484 **Estimated State Aid:** 4,000

100.00

4,000

TOWN 92,000

PROPERTY TAXPAYER'S BILL OF RIGHTS

The Total Assessed Value of this property is:

The Uniform Percentage of Value used to establish assessments in your municipality was:

The assessor estimates the Full Market Value of this property as of July 1, 2015 was:

If you feel your assessment is too high, you have the right to seek a reduction in the future. For further information, please talk to your assessor or go to www.cattco.org/real_property. Please note that the period for filing complaints on the above assessment has passed.

Value Tax Purpose Full Value Estimate Value Exemption Exemption Tax Purpose Full Value Estimate

PROPERTY TAXES	<u>S</u>		% Change From	Taxable Assessed Value or Units	Rates per \$1000			
Taxing Purpose		Total Tax Levy	Prior Year	Tunuse Tablessed Value of Chills	or per Unit	Tax Amount		
County Tax - 2017		54,596,538	2.2	4,000.00	12.854959	51.42		
Town Tax - 2017		486,474	0.5	4,000.00	4.152014	16.61		
Famersville Fire	TOTAL	18,920	-6.8	4,000.00	.922197	3.69		
If 65 or over, and this	If 65 or over, and this is your primary residence, you may be							
eligible for a Sr. Citizen exemption. You must apply by 3/1.								
For more information	For more information, call your assessor at 716/492-0961							

Property description(s): 19 06 03

renaity/interest	Amount	Total Due
0.00	71.72	71.72
0.72	71.72	72.44
1.43	71.72	73.15
	0.00 0.72	0.00 71.72 0.72 71.72

TOTAL TAXES DUE

\$71.72

Apply For Third Party Notification By: 12/15/2017

CHECK BOX [] AND RETURN ENTIRE BILL FOR RECEIPT

Bill No. 001154 2017 TOWN & COUNTY TAXES 044200 RECEIVER'S STUB 14.019-1-9 Freedom Town of: Pay By: 01/31/2017 Bank Code 0.00 71.72 71.72 School: Yorkshire/pioneer 02/28/2017 0.72 71.72 72.44 Property Address: 10630 Crystal Lake Rd TOTAL TAXES DUE 03/31/2017 1.43 71.72 73.15 \$71.72

Snyder John A Snyder Joanne 10617 Rte 98 Crystal Lk Farmersville Sta, NY 14060



* For Fiscal Year 01/01/2017 to 12/31/2017

* Warrant Date 01/01/2017

Bill No. Sequence No.

001155

Page No.

1178 1 of 1

MAKE CHECKS PAYABLE TO:

Freedom Tax Collector 1188 Eagle Street POB 89 Sandusky, NY 14133

716-492-0961 ext 1

TO PAY IN PERSON

Sat 9:00AM - Noon

1188 Eagle St Mon 9:00AM-1PM Wed noon-3PM (Jan only) Thurs 12-3PM (Jan only) & 6-8 Fri 9:00AM-1PM

Snyder Rebecca Tov J 10534 Blue St Delevan, NY 14042

SWIS S/B/L ADDRESS & LEGAL DESCRIPTION & CK DIGIT

044200 14.003-1-27.8 Address: Cross Rd (Off) Town of: Freedom

School: Yorkshire/pioneer

NYS Tax & Finance School District Code: 314 - Rural vac<10 Roll Sect. 1

1.500

1.500

100.00

Parcel Dimensions: 203.00 X 195.00

Account No.

Bank Code

Estimated State Aid:

CNTY 21,300,484

TOWN 92,000

PROPERTY TAXPAYER'S BILL OF RIGHTS

The Total Assessed Value of this property is:

The Uniform Percentage of Value used to establish assessments in your municipality was: The assessor estimates the Full Market Value of this property as of July 1, 2015 was:

If you feel your assessment is too high, you have the right to seek a reduction in the future. For further information, please talk to your assessor or go to www.cattco.org/real_property. Please note that the period for filing complaints

on the above assessment has passed.

Exemption	Value	Tax Purpose	Full Value Estimate	Exemption	Value	Tax Purpose	Full Value Estimate
------------------	-------	-------------	---------------------	------------------	-------	-------------	---------------------

PROPERTY TAXES		% Change From	Taxable Assessed Value or Units	Rates per \$1000		
Taxing Purpose	Total Tax Levy	Prior Year		<u>or per Unit</u>	Tax Amount	
County Tax - 2017	54,596,538	2.2	1,500.00	12.854959	19.28	
Town Tax - 2017	486,474	0.5	1,500.00	4.152014	6.23	
School Relevy					22.30	
Famersville Fire TC	OTAL 18,920	-6.8	1,500.00	.922197	1.38	
If 65 or over, and this is your primary residence, you may be						
eligible for a Sr. Citizen exemption. You must apply by 3/1.						
For more information, call	l your assessor at 716/492-0961	1				

Property description(s): 35 06 03

PENALTY SCHEDULE		<u>Penaity/Interest</u>	Amount	Total Due
Due By: 01/31/	2017	0.00	49.19	49.19
02/28/	2017	0.49	49.19	49.68
03/31/	2017	0.98	49.19	50.17

TOTAL TAXES DUE

\$49.19

Apply For Third Party Notification By: 12/15/2017

CHECK BOX [] AND RETURN ENTIRE BILL FOR RECEIPT

Bill No. 2017 TOWN & COUNTY TAXES 001155 044200 14.003-1-27.8 RECEIVER'S STUB Freedom Town of: Pay By: 01/31/2017 Bank Code 0.00 49.19 49.19 School: Yorkshire/pioneer 02/28/2017 0.49 49.19 49.68 Property Address: Cross Rd (Off) TOTAL TAXES DUE 49.19 03/31/2017 0.98 50.17 \$49.19

Snyder Rebecca Toy J 10534 Blue St Delevan, NY 14042



* For Fiscal Year 01/01/2017 to 12/31/2017

* Warrant Date 01/01/2017

Bill No. Sequence No.

001156

Page No.

1179 1 of 1

MAKE CHECKS PAYABLE TO:

Freedom Tax Collector 1188 Eagle Street POB 89 Sandusky, NY 14133

716-492-0961 ext 1

TO PAY IN PERSON

Sat 9:00AM - Noon

1188 Eagle St Mon 9:00AM-1PM Wed noon-3PM (Jan only) Thurs 12-3PM (Jan only) & 6-8 Fri 9:00AM-1PM

Snyder Rebecca J 10534 Blue St Delevan, NY 14042

SWIS S/B/L ADDRESS & LEGAL DESCRIPTION & CK DIGIT

14.003-1-27.1 044200 Address: 10534 Blue St Town of: Freedom

Yorkshire/pioneer School:

NYS Tax & Finance School District Code: 314 - Rural vac<10 Roll Sect. 1

Parcel Acreage: 11.35

22,700

100.00

22,700

Account No. 0220

Bank Code

Estimated State Aid:

CNTY 21,300,484

TOWN 92,000

PROPERTY TAXPAYER'S BILL OF RIGHTS

The Total Assessed Value of this property is:

The Uniform Percentage of Value used to establish assessments in your municipality was: The assessor estimates the Full Market Value of this property as of July 1, 2015 was:

If you feel your assessment is too high, you have the right to seek a reduction in the future. For further information, please talk to your assessor or go to www.cattco.org/real_property. Please note that the period for filing complaints on the above assessment has passed.

Value Tax Purpose Full Value Estimate Value Exemption Exemption Tax Purpose Full Value Estimate

PROPERTY TAXE Taxing Purpose	<u> </u>	Total Tax Levy	% Change From <u>Prior Year</u>	Taxable Assessed Value or Units	Rates per \$1000 or per Unit	Tax Amount	
County Tax - 2017		54,596,538	2.2	22,700.00	12.854959	291.81	
Town Tax - 2017		486,474	0.5	22,700.00	4.152014	94.25	
School Relevy						337.39	
Famersville Fire	TOTAL	18,920	-6.8	22,700.00	.922197	20.93	
If 65 or over, and this is your primary residence, you may be							
eligible for a Sr. Citizen exemption. You must apply by 3/1.							

Property description(s): 35 06 03 Ff 1085.00

For more information, call your assessor at 716/492-0961

PENALTY SCHEDULE	Penalty/Interest	<u>Amount</u>	Total Due
Due By: 01/31/2017	0.00	744.38	744.38
02/28/2017	7.44	744.38	751.82
03/31/2017	14.89	744.38	759.27
03/31/2017	14.89	744.38	75

TOTAL TAXES DUE

\$744.38

Apply For Third Party Notification By: 12/15/2017

CHECK BOX [] AND RETURN ENTIRE BILL FOR RECEIPT

Bill No. 001156 2017 TOWN & COUNTY TAXES 044200 14.003-1-27.1 RECEIVER'S STUB Town of: Freedom Pay By: 01/31/2017 **Bank Code** 0.00 744.38 744.38 School: Yorkshire/pioneer 02/28/2017 7.44 744.38 751.82 Property Address: 10534 Blue St TOTAL TAXES DUE 03/31/2017 14.89 744.38 759.27 \$744.38

Snyder Rebecca J 10534 Blue St Delevan, NY 14042



* For Fiscal Year 01/01/2017 to 12/31/2017

* Warrant Date 01/01/2017

Bill No. Sequence No.

Page No.

001157 1180

1 of 1

TO PAY IN PERSON

MAKE CHECKS PAYABLE TO:

Freedom Tax Collector 1188 Eagle Street POB 89 Sandusky, NY 14133

716-492-0961 ext 1

1188 Eagle St Mon 9:00AM-1PM Wed noon-3PM (Jan only) Thurs 12-3PM (Jan only) & 6-8 Fri 9:00AM-1PM

Sat 9:00AM - Noon

SNYDER RICHARD J. 179 E Main St Apt 3 Arcade, NY 14009

SWIS S/B/L ADDRESS & LEGAL DESCRIPTION & CK DIGIT

14.003-1-27.10 044200 Address: 1400 Cross Rd Town of: Freedom

Yorkshire/pioneer School:

NYS Tax & Finance School District Code:

314 - Rural vac<10 Roll Sect. 1 Parcel Acreage: 9.55

Account No. **Bank Code**

Estimated State Aid:

CNTY 21,300,484

TOWN 92,000

PROPERTY TAXPAYER'S BILL OF RIGHTS

The Total Assessed Value of this property is: 20,800 The Uniform Percentage of Value used to establish assessments in your municipality was: 100.00 The assessor estimates the Full Market Value of this property as of July 1, 2015 was: 20,800

If you feel your assessment is too high, you have the right to seek a reduction in the future. For further information, please talk to your assessor or go to www.cattco.org/real_property. Please note that the period for filing complaints

on the above assessment has passed.

For more information, call your assessor at 716/492-0961

Value Tax Purpose Full Value Estimate Value Exemption Exemption Tax Purpose Full Value Estimate

PROPERTY TAXE Taxing Purpose	<u>SS</u>	Total Tax Levy	% Change From <u>Prior Year</u>	Taxable Assessed Value or Units	Rates per \$1000 or per Unit	Tax Amount			
County Tax - 2017		54,596,538	2.2	20,800.00	12.854959	267.38			
Town Tax - 2017		486,474	0.5	20,800.00	4.152014	86.36			
Famersville Fire	TOTAL	18,920	-6.8	20,800.00	.922197	19.18			
If 65 or over, and thi	If 65 or over, and this is your primary residence, you may be								
eligible for a Sr. Citi	eligible for a Sr. Citizen exemption. You must apply by 3/1								

Property description(s): 35 06 03

PENALTY SCHEDULE	Penalty/Interest	<u>Amount</u>	Total Due
Due By: 01/31/2017	0.00	372.92	372.92
02/28/2017	3.73	372.92	376.65
03/31/2017	7.46	372.92	380.38

TOTAL TAXES DUE

\$372.92

Apply For Third Party Notification By: 12/15/2017

CHECK BOX [] AND RETURN ENTIRE BILL FOR RECEIPT

Bill No. 001157 2017 TOWN & COUNTY TAXES 044200 14.003-1-27.10 RECEIVER'S STUB Freedom Town of: Pay By: 01/31/2017 **Bank Code** 0.00 372.92 372.92 School: Yorkshire/pioneer 02/28/2017 3.73 372.92 376.65 Property Address: TOTAL TAXES DUE 1400 Cross Rd 03/31/2017 7.46 372.92 380.38 \$372.92

SNYDER RICHARD J. 179 E Main St Apt 3 Arcade, NY 14009



* For Fiscal Year 01/01/2017 to 12/31/2017

* Warrant Date 01/01/2017

Bill No. Sequence No.

001158 1181

Page No.

1 of 1

MAKE CHECKS PAYABLE TO:

Freedom Tax Collector 1188 Eagle Street POB 89 Sandusky, NY 14133

716-492-0961 ext 1

TO PAY IN PERSON

Sat 9:00AM - Noon

1188 Eagle St Mon 9:00AM-1PM Wed noon-3PM (Jan only) Thurs 12-3PM (Jan only) & 6-8 Fri 9:00AM-1PM

Snyder Robert J Snyder Rebecca J 10534 Blue St Delevan, NY 14042

SWIS S/B/L ADDRESS & LEGAL DESCRIPTION & CK DIGIT

14.003-1-27.6 044200 Address: 10534 Blue St Town of: Freedom

Yorkshire/pioneer School:

NYS Tax & Finance School District Code:

54,800

283 - Res w/Comuse Roll Sect. 1 **Parcel Dimensions:** 589.30 X 0.00

Account No. 1286

Bank Code

Estimated State Aid:

CNTY 21,300,484

TOWN 92,000

PROPERTY TAXPAYER'S BILL OF RIGHTS

The Total Assessed Value of this property is:

The Uniform Percentage of Value used to establish assessments in your municipality was: 100.00 The assessor estimates the Full Market Value of this property as of July 1, 2015 was: 54,800

If you feel your assessment is too high, you have the right to seek a reduction in the future. For further information, please talk to your assessor or go to www.cattco.org/real_property. Please note that the period for filing complaints

on the above assessment has passed.

Value Tax Purpose Full Value Estimate Value Exemption Exemption Tax Purpose Full Value Estimate

PROPERTY TAXE	<u>S</u>		% Change From	Taxable Assessed Value or Units	Rates per \$1000	
Taxing Purpose		Total Tax Levy	Prior Year		<u>or per Unit</u>	Tax Amount
County Tax - 2017		54,596,538	2.2	54,800.00	12.854959	704.45
Town Tax - 2017		486,474	0.5	54,800.00	4.152014	227.53
School Relevy						13.94
Famersville Fire	TOTAL	18,920	-6.8	54,800.00	.922197	50.54
If 65 or over, and this is your primary residence, you may be						
eligible for a Sr. Citizen exemption. You must apply by 3/1.						
For more information	i, call your asso	essor at 716/492-0961				

Property description(s): 35 06 03

Penaity/Interest	Amount	<u> 1 otai Due</u>
0.00	996.46	996.46
9.96	996.46	1,006.42
19.93	996.46	1,016.39
	0.00 9.96	0.00 996.46 9.96 996.46

TOTAL TAXES DUE

\$996.46

Apply For Third Party Notification By: 12/15/2017

CHECK BOX [] AND RETURN ENTIRE BILL FOR RECEIPT

Bill No. 001158 2017 TOWN & COUNTY TAXES 044200 14.003-1-27.6 RECEIVER'S STUB Town of: Freedom Pay By: 01/31/2017 **Bank Code** 0.00 996.46 996.46 School: Yorkshire/pioneer 02/28/2017 9.96 996.46 1,006.42 Property Address: 10534 Blue St TOTAL TAXES DUE 03/31/2017 19.93 996.46 1,016.39 \$996.46

Snyder Robert J Snyder Rebecca J 10534 Blue St Delevan, NY 14042



* For Fiscal Year 01/01/2017 to 12/31/2017

* Warrant Date 01/01/2017

Bill No. Sequence No.

001159

Page No.

1182 1 of 1

MAKE CHECKS PAYABLE TO:

Freedom Tax Collector 1188 Eagle Street POB 89 Sandusky, NY 14133

716-492-0961 ext 1

TO PAY IN PERSON

1188 Eagle St Mon 9:00AM-1PM Wed noon-3PM (Jan only) Thurs 12-3PM (Jan only) & 6-8 Fri 9:00AM-1PM

Sat 9:00AM - Noon

Sobczak Robert J Sobczak Amanda N 11645 Rte. 98 Freedom, NY 14065

SWIS S/B/L ADDRESS & LEGAL DESCRIPTION & CK DIGIT

6.003-2-13 044200 Address: 11645 Rte 98 Town of: Freedom

Yorkshire/pioneer School:

NYS Tax & Finance School District Code:

108,700

100.00

108,700

210 - 1 Family Res Roll Sect. 1 1.20

Parcel Acreage: Account No.

Estimated State Aid:

Bank Code

CNTY 21,300,484

TOWN 92,000

PROPERTY TAXPAYER'S BILL OF RIGHTS

The Total Assessed Value of this property is:

The Uniform Percentage of Value used to establish assessments in your municipality was:

The assessor estimates the Full Market Value of this property as of July 1, 2015 was:

If you feel your assessment is too high, you have the right to seek a reduction in the future. For further information, please talk to your assessor or go to www.cattco.org/real_property. Please note that the period for filing complaints on the above assessment has passed.

For more information, call your assessor at 716/492-0961

Value Tax Purpose Full Value Estimate Value Exemption Exemption Tax Purpose Full Value Estimate

PROPERTY TAX	<u>ES</u>		% Change From	Taxable Assessed Value or Units	Rates per \$1000	
Taxing Purpose		Total Tax Levy	Prior Year		or per Unit	Tax Amount
County Tax - 2017		54,596,538	2.2	108,700.00	12.854959	1,397.33
Town Tax - 2017		486,474	0.5	108,700.00	4.152014	451.32
Arcade Fire	TOTAL	45,669	-13.8	108,700.00	.542396	58.96
Light	TOTAL	2,500	0.0	108,700.00	.249813	27.15
If 65 or over, and this is your primary residence, you may be						
eligible for a Sr. Citizen exemption. You must apply by 3/1.						

Property description(s): 07 06 04

PENALTY SCHEDULE	Penaity/Interest	<u>Amount</u>	<u> 1 otai Due</u>
Due By: 01/31/2017	0.00	1,934.76	1,934.76
02/28/2017	19.35	1,934.76	1,954.11
03/31/2017	38.70	1,934.76	1,973.46

TOTAL TAXES DUE

\$1,934.76

Apply For Third Party Notification By: 12/15/2017

CHECK BOX [] AND RETURN ENTIRE BILL FOR RECEIPT

Bill No. 001159 2017 TOWN & COUNTY TAXES 044200 RECEIVER'S STUB 6.003-2-13 Town of: Freedom Pay By: 01/31/2017 **Bank Code** 0.00 1.934.76 1.934.76 School: Yorkshire/pioneer 02/28/2017 19.35 1,934.76 1,954.11 Property Address: 11645 Rte 98 TOTAL TAXES DUE 03/31/2017 38.70 1,934.76 1,973.46 \$1,934.76

Sobczak Robert J Sobczak Amanda N 11645 Rte. 98 Freedom, NY 14065



* For Fiscal Year 01/01/2017 to 12/31/2017

* Warrant Date 01/01/2017

Bill No. Sequence No.

001160

Page No.

1183 1 of 1

MAKE CHECKS PAYABLE TO:

Freedom Tax Collector 1188 Eagle Street POB 89 Sandusky, NY 14133

716-492-0961 ext 1

TO PAY IN PERSON

1188 Eagle St Mon 9:00AM-1PM Wed noon-3PM (Jan only) Thurs 12-3PM (Jan only) & 6-8

Fri 9:00AM-1PM Sat 9:00AM - Noon

Sorci Joseph Sorci Denise 1766 Cheeseman Rd Delevan, NY 14042

SWIS S/B/L ADDRESS & LEGAL DESCRIPTION & CK DIGIT

22.002-3-4.6 044200

Address: 1766 Cheeseman Hill Rd

Town of: Freedom

School: Yorkshire/pioneer

NYS Tax & Finance School District Code:

240 - Rural res Roll Sect. 1

Parcel Acreage: Account No.

200,300

100.00

200,300

Bank Code

CNTY 21,300,484 **Estimated State Aid:**

10.45

TOWN 92,000

PROPERTY TAXPAYER'S BILL OF RIGHTS

The Total Assessed Value of this property is:

The Uniform Percentage of Value used to establish assessments in your municipality was: The assessor estimates the Full Market Value of this property as of July 1, 2015 was:

If you feel your assessment is too high, you have the right to seek a reduction in the future. For further information, please talk to your assessor or go to www.cattco.org/real_property. Please note that the period for filing complaints

on the above assessment has passed.

For more information, call your assessor at 716/492-0961

Value Tax Purpose Full Value Estimate Value Exemption Exemption Tax Purpose Full Value Estimate

PROPERTY TAX Taxing Purpose	ŒS	Total Tax Levy	% Change From <u>Prior Year</u>	Taxable Assessed Value or Units	Rates per \$1000 or per Unit	Tax Amount		
County Tax - 2017		54,596,538	2.2	200,300.00	12.854959	2,574.85		
Town Tax - 2017		486,474	0.5	200,300.00	4.152014	831.65		
Delevan Fire	TOTAL	10,000	0.0	200,300.00	.422232	84.57		
If 65 or over, and this is your primary residence, you may be								
eligible for a Sr. Ci	eligible for a Sr. Citizen exemption. You must apply by 3/1.							

Property description(s): 10 06 04

PENALTY SCHEDULE	Penalty/Interest	Amount	Total Due
Due By: 01/31/2017	0.00	3,491.07	3,491.07
02/28/2017	34.91	3,491.07	3,525.98
03/31/2017	69.82	3,491.07	3,560.89

TOTAL TAXES DUE

\$3,491.07

Apply For Third Party Notification By: 12/15/2017

Freedom

Yorkshire/pioneer

1766 Cheeseman Hill Rd

CHECK BOX [] AND RETURN ENTIRE BILL FOR RECEIPT

2017 TOWN & COUNTY TAXES RECEIVER'S STUB

Pay By: 01/31/2017 0.00

3,491.07 02/28/2017 34.91 3,491.07 03/31/2017 69.82 3,491.07

3,491.07 3,525.98 3,560.89

044200 22.002-3-4.6 **Bank Code**

Bill No.

TOTAL TAXES DUE

\$3,491.07

001160

Sorci Joseph Sorci Denise 1766 Cheeseman Rd Delevan, NY 14042

Town of:

School:

Property Address:



* For Fiscal Year 01/01/2017 to 12/31/2017

* Warrant Date 01/01/2017

Bill No. Sequence No.

001161

Page No.

1184 1 of 1

MAKE CHECKS PAYABLE TO:

Freedom Tax Collector 1188 Eagle Street POB 89 Sandusky, NY 14133

716-492-0961 ext 1

TO PAY IN PERSON

Sat 9:00AM - Noon

1188 Eagle St Mon 9:00AM-1PM Wed noon-3PM (Jan only) Thurs 12-3PM (Jan only) & 6-8 Fri 9:00AM-1PM

Souder Matthew T 4393 Four Rod Rd

East Aurora, NY 14052

SWIS S/B/L ADDRESS & LEGAL DESCRIPTION & CK DIGIT

23.001-1-6 044200

Address: 10368 Sandbank Rd

Town of: Freedom

School: Yorkshire/pioneer

NYS Tax & Finance School District Code:

72,800

100.00

72,800

210 - 1 Family Res Roll Sect. 1 **Parcel Dimensions:**

Account No.

153.00 X 260.00

Bank Code

Estimated State Aid:

CNTY 21,300,484

TOWN 92,000

PROPERTY TAXPAYER'S BILL OF RIGHTS

The Total Assessed Value of this property is:

The Uniform Percentage of Value used to establish assessments in your municipality was: The assessor estimates the Full Market Value of this property as of July 1, 2015 was:

If you feel your assessment is too high, you have the right to seek a reduction in the future. For further information,

please talk to your assessor or go to www.cattco.org/real_property. Please note that the period for filing complaints on the above assessment has passed.

Value Tax Purpose Full Value Estimate Value Exemption Exemption Tax Purpose Full Value Estimate

PROPERTY TAXE	<u>S</u>		% Change From	Taxable Assessed Value or Units	Rates per \$1000		
Taxing Purpose		Total Tax Levy	Prior Year	Tunus Tissessed (und of cinis	or per Unit	Tax Amount	
County Tax - 2017		54,596,538	2.2	72,800.00	12.854959	935.84	
Town Tax - 2017		486,474	0.5	72,800.00	4.152014	302.27	
Famersville Fire	TOTAL	18,920	-6.8	72,800.00	.922197	67.14	
If 65 or over, and this is your primary residence, you may be							
eligible for a Sr. Citizen exemption. You must apply by 3/1.							
For more information	call vour acce	ssor at 716/492-0961					

Property description(s): 34 06 03

PENALTY SCHEDULI	Penalty/Interest	<u>Amount</u>	Total Due
Due By: 01/31/2017	0.00	1,305.25	1,305.25
02/28/2017	13.05	1,305.25	1,318.30
03/31/2017	26.11	1,305.25	1,331.36

TOTAL TAXES DUE

\$1,305.25

Apply For Third Party Notification By: 12/15/2017

10368 Sandbank Rd

CHECK BOX [] AND RETURN ENTIRE BILL FOR RECEIPT

2017 TOWN & COUNTY TAXES RECEIVER'S STUB Freedom Yorkshire/pioneer

Pay By: 01/31/2017 0.00 1.305.25 02/28/2017

03/31/2017

1.305.25 13.05 1,305.25 1,318.30 1,305.25 1,331.36 26.11

Bill No. 001161 044200 23.001-1-6

Bank Code

TOTAL TAXES DUE \$1,305.25

Souder Matthew T 4393 Four Rod Rd East Aurora, NY 14052

Town of:

School:

Property Address:



* For Fiscal Year 01/01/2017 to 12/31/2017

* Warrant Date 01/01/2017

Bill No. Sequence No.

1.41

001162

Page No.

1185 1 of 1

MAKE CHECKS PAYABLE TO:

Freedom Tax Collector 1188 Eagle Street POB 89 Sandusky, NY 14133

716-492-0961 ext 1

TO PAY IN PERSON

1188 Eagle St Mon 9:00AM-1PM Wed noon-3PM (Jan only) Thurs 12-3PM (Jan only) & 6-8

Fri 9:00AM-1PM Sat 9:00AM - Noon

Southern Tier Property Mang.

Beike Wendy Scott & Wendy Beicke 11493 Broadway Alden, NY 14004

SWIS S/B/L ADDRESS & LEGAL DESCRIPTION & CK DIGIT

22.002-3-4.26 044200

Address: 1492 Maple Grove Rd

Town of: Freedom

School: Yorkshire/pioneer

NYS Tax & Finance School District Code:

260 - Seasonal res Roll Sect. 1

Tax Purpose

Parcel Acreage:

Account No.

Bank Code

Estimated State Aid:

Value

CNTY 21,300,484

Full Value Estimate

TOWN 92,000

PROPERTY TAXPAYER'S BILL OF RIGHTS The Total Assessed Value of this property is:

77,900 The Uniform Percentage of Value used to establish assessments in your municipality was: 100.00 The assessor estimates the Full Market Value of this property as of July 1, 2015 was: 77,900

Full Value Estimate

If you feel your assessment is too high, you have the right to seek a reduction in the future. For further information, please talk to your assessor or go to www.cattco.org/real_property. Please note that the period for filing complaints on the above assessment has passed.

Value Tax Purpose Exemption

PROPERTY TAXES		% Change From	Taxable Assessed Value or Units	Rates per \$1000			
Taxing Purpose	Total Tax Levy	Prior Year		or per Unit	Tax Amount		
County Tax - 2017	54,596,538	2.2	77,900.00	12.854959	1,001.40		
Town Tax - 2017	486,474	0.5	77,900.00	4.152014	323.44		
Famersville Fire TOTAL	18,920	-6.8	77,900.00	.922197	71.84		
If 65 or over, and this is your primary residence, you may be							
eligible for a Sr. Citizen exemption. You must apply by 3/1.							
For more information, call your asse	essor at 716/492-0961						

Property description(s): 01/02 06 04

PENALTY SCI	HEDULE Pena	aity/interest	Amount	Total Due
Due By: 01/31/	2017	0.00	1,396.68	1,396.68
02/28/	2017	13.97	1,396.68	1,410.65
03/31/	2017	27.93	1,396.68	1,424.61

TOTAL TAXES DUE

Exemption

\$1,396.68

Apply For Third Party Notification By: 12/15/2017

CHECK BOX [] AND RETURN ENTIRE BILL FOR RECEIPT

Bill No. 001162 2017 TOWN & COUNTY TAXES 044200 22.002-3-4.26 RECEIVER'S STUB Freedom Town of: Pay By: 01/31/2017 **Bank Code** 0.00 1.396.68 1,396.68 School: Yorkshire/pioneer 02/28/2017 13.97 1,396.68 1,410.65 Property Address: TOTAL TAXES DUE 1492 Maple Grove Rd 03/31/2017 27.93 1,396.68 1,424.61 \$1,396.68

Southern Tier Property Mang. Beike Wendy Scott & Wendy Beicke 11493 Broadway Alden, NY 14004



* For Fiscal Year 01/01/2017 to 12/31/2017

PROPERTY TAXPAYER'S BILL OF RIGHTS

For more information, call your assessor at 716/492-0961

* Warrant Date 01/01/2017

Bill No. Sequence No.

001163

Page No.

1186 1 of 1

MAKE CHECKS PAYABLE TO:

Freedom Tax Collector 1188 Eagle Street POB 89 Sandusky, NY 14133

716-492-0961 ext 1

TO PAY IN PERSON

1188 Eagle St Mon 9:00AM-1PM Wed noon-3PM (Jan only) Thurs 12-3PM (Jan only) & 6-8 Fri 9:00AM-1PM

Sat 9:00AM - Noon

Southern Tier Property Mang. Beicke Wendy S Scott & Wendy Beicke 11493 Broadway Alden, NY 14004

SWIS S/B/L ADDRESS & LEGAL DESCRIPTION & CK DIGIT

22.002-3-4.28 044200 Address: Maple Grove Rd Town of: Freedom

School: Yorkshire/pioneer

NYS Tax & Finance School District Code:

314 - Rural vac<10 Roll Sect. 1 Parcel Acreage: 1.24

Account No.

Bank Code

CNTY 21,300,484 **Estimated State Aid:** 8,400

TOWN 92,000

The Total Assessed Value of this property is: The Uniform Percentage of Value used to establish assessments in your municipality was:

100.00 The assessor estimates the Full Market Value of this property as of July 1, 2015 was: 8,400

If you feel your assessment is too high, you have the right to seek a reduction in the future. For further information, please talk to your assessor or go to www.cattco.org/real_property. Please note that the period for filing complaints on the above assessment has passed.

Value Tax Purpose Full Value Estimate Value Exemption Exemption Tax Purpose Full Value Estimate

PROPERTY TAXE Taxing Purpose	E <u>S</u>	Total Tax Levy	% Change From <u>Prior Year</u>	Taxable Assessed Value or Units	Rates per \$1000 or per Unit	Tax Amount	
County Tax - 2017		54,596,538	2.2	8,400.00	12.854959	107.98	
Town Tax - 2017		486,474	0.5	8,400.00	4.152014	34.88	
Famersville Fire	TOTAL	18,920	-6.8	8,400.00	.922197	7.75	
If 65 or over, and this is your primary residence, you may be							
eligible for a Sr. Citizen exemption. You must apply by 3/1.							

Property description(s): 01/02 06 04

PENALTY SCHEDULE	Penalty/Interest	Amount	Total Due	TCOT
Due By: 01/31/2017	0.00	150.61	150.61	TOT
02/28/2017	1.51	150.61	152.12	
03/31/2017	3.01	150.61	153.62	

TAL TAXES DUE

\$150.61

Apply For Third Party Notification By: 12/15/2017

CHECK BOX [] AND RETURN ENTIRE BILL FOR RECEIPT

Bill No. 001163 2017 TOWN & COUNTY TAXES 044200 22.002-3-4.28 RECEIVER'S STUB Town of: Freedom Pay By: 01/31/2017 **Bank Code** 0.00 150.61 150.61 School: Yorkshire/pioneer 02/28/2017 1.51 150.61 152.12 Property Address: Maple Grove Rd TOTAL TAXES DUE 03/31/2017 3.01 150.61 153.62 \$150.61

Southern Tier Property Mang. Beicke Wendy S Scott & Wendy Beicke 11493 Broadway Alden, NY 14004



* For Fiscal Year 01/01/2017 to 12/31/2017

* Warrant Date 01/01/2017

Bill No. Sequence No.

001164 1187

Page No.

1187 1 of 1

MAKE CHECKS PAYABLE TO:

Freedom Tax Collector 1188 Eagle Street POB 89 Sandusky, NY 14133

716-492-0961 ext 1

TO PAY IN PERSON

1188 Eagle St Mon 9:00AM-1PM Wed noon-3PM (Jan only) Thurs 12-3PM (Jan only) & 6-8 Fri 9:00AM-1PM

Fri 9:00AM-1PM Sat 9:00AM - Noon

Sowyrda Gregory P Sowyrda Candace 153 East Ave West Seneca, NY 14224

SWIS S/B/L ADDRESS & LEGAL DESCRIPTION & CK DIGIT

044200 22.002-3-4.11

Address: 1561 Maple Grove Rd

Town of: Freedom

School: Yorkshire/pioneer

NYS Tax & Finance School District Code:

54,700

100.00

54,700

260 - Seasonal res **Roll Sect.** 1 **Parcel Dimensions:** 225.50 X 154.40

Account No. 1341

Bank Code

Estimated State Aid:

CNTY 21,300,484

TOWN 92,000

PROPERTY TAXPAYER'S BILL OF RIGHTS

The Total Assessed Value of this property is:

The **Uniform Percentage of Value** used to establish assessments in your municipality was: The assessor estimates the **Full Market Value** of this property **as of July 1, 2015 was:**

If you feel your assessment is too high, you have the right to seek a reduction in the future. For further information, please talk to your assessor or go to www.cattco.org/real_property. Please note that the period for filing complaints on the above assessment has passed.

Exemption Value Tax Purpose Full Value Estimate Exemption Value Tax Purpose Full Value Estimate

PROPERTY TAXES		% Change From Tax	Taxable Assessed Value or Units	Rates per \$1000		
Taxing Purpose		Total Tax Levy	Prior Year	Tunuse Tablessed Value of Chills	or per Unit	Tax Amount
County Tax - 2017		54,596,538	2.2	54,700.00	12.854959	703.17
Town Tax - 2017		486,474	0.5	54,700.00	4.152014	227.12
Famersville Fire	TOTAL	18,920	-6.8	54,700.00	.922197	50.44
If 65 or over, and this is your primary residence, you may be						
eligible for a Sr. Citizen exemption. You must apply by 3/1.						
For more information, call your assessor at 716/492-0961						

Property description(s): 01/02 06 04

PENALT	Y SCHEDULE	Penalty/Interest	<u>Amount</u>	Total Due
Due By:	01/31/2017	0.00	980.73	980.73
	02/28/2017	9.81	980.73	990.54
	03/31/2017	19.61	980.73	1,000.34

TOTAL TAXES DUE

\$980.73

Apply For Third Party Notification By: 12/15/2017

Taxes paid by _____CA CH

CHECK BOX [] AND RETURN ENTIRE BILL FOR RECEIPT

Bill No. 001164 2017 TOWN & COUNTY TAXES 044200 22.002-3-4.11 RECEIVER'S STUB Town of: Freedom Pay By: 01/31/2017 **Bank Code** 0.00 980.73 980.73 School: Yorkshire/pioneer 02/28/2017 9.81 980.73 990.54 Property Address: TOTAL TAXES DUE 1561 Maple Grove Rd 19.61 03/31/2017 980.73 1,000.34 \$980.73

Sowyrda Gregory P Sowyrda Candace 153 East Ave West Seneca, NY 14224



* For Fiscal Year 01/01/2017 to 12/31/2017

* Warrant Date 01/01/2017

Bill No. Sequence No.

001165 1188

Page No. 1 of 1

MAKE CHECKS PAYABLE TO:

Freedom Tax Collector 1188 Eagle Street POB 89 Sandusky, NY 14133

716-492-0961 ext 1

TO PAY IN PERSON

1188 Eagle St Mon 9:00AM-1PM Wed noon-3PM (Jan only) Thurs 12-3PM (Jan only) & 6-8 Fri 9:00AM-1PM

Sat 9:00AM - Noon

Sparks William J Sr Sparks Mary 120 Gettysburg Kenmore, NY 14223

SWIS S/B/L ADDRESS & LEGAL DESCRIPTION & CK DIGIT

6.004-1-41.2 044200 Address: 11782 North Rd Town of: Freedom

School: Yorkshire/pioneer

NYS Tax & Finance School District Code:

11.000

312 - Vac w/imprv Roll Sect. 1 Parcel Acreage: 2.25

Account No.

Bank Code

CNTY 21,300,484 **Estimated State Aid:**

TOWN 92,000

PROPERTY TAXPAYER'S BILL OF RIGHTS

The Total Assessed Value of this property is:

For more information, call your assessor at 716/492-0961

The Uniform Percentage of Value used to establish assessments in your municipality was: 100.00 The assessor estimates the Full Market Value of this property as of July 1, 2015 was: 11.000

If you feel your assessment is too high, you have the right to seek a reduction in the future. For further information, please talk to your assessor or go to www.cattco.org/real_property. Please note that the period for filing complaints on the above assessment has passed.

Value Tax Purpose Full Value Estimate Value Exemption Exemption Tax Purpose Full Value Estimate

PROPERTY TAXE	E <u>S</u>		% Change From	Taxable Assessed Value or Units	Rates per \$1000	
Taxing Purpose		Total Tax Levy	Prior Year		or per Unit	Tax Amount
County Tax - 2017		54,596,538	2.2	11,000.00	12.854959	141.40
Town Tax - 2017		486,474	0.5	11,000.00	4.152014	45.67
Arcade Fire	TOTAL	45,669	-13.8	11,000.00	.542396	5.97
If 65 or over, and this is your primary residence, you may be						
eligible for a Sr. Citizen exemption. You must apply by 3/1.						

Property description(s): 15 06 03

Penalty/Interest	<u>Amount</u>	<u> 1 otai Due</u>
0.00	193.04	193.04
1.93	193.04	194.97
3.86	193.04	196.90
	0.00 1.93	0.00 193.04 1.93 193.04

TOTAL TAXES DUE

\$193.04

Apply For Third Party Notification By: 12/15/2017

CHECK BOX [] AND RETURN ENTIRE BILL FOR RECEIPT

Bill No. 001165 2017 TOWN & COUNTY TAXES 044200 6.004-1-41.2 RECEIVER'S STUB Town of: Freedom Pay By: 01/31/2017 **Bank Code** 0.00 193.04 193.04 School: Yorkshire/pioneer 02/28/2017 1.93 193.04 194.97 Property Address: TOTAL TAXES DUE 11782 North Rd 03/31/2017 3.86 193.04 196.90 \$193.04

Sparks William J Sr Sparks Mary 120 Gettysburg Kenmore, NY 14223



* For Fiscal Year 01/01/2017 to 12/31/2017

* Warrant Date 01/01/2017

Bill No. Sequence No.

84.40

001166

Page No. 1 of 1

1189

MAKE CHECKS PAYABLE TO:

Freedom Tax Collector 1188 Eagle Street POB 89 Sandusky, NY 14133

716-492-0961 ext 1

TO PAY IN PERSON

Sat 9:00AM - Noon

1188 Eagle St Mon 9:00AM-1PM Wed noon-3PM (Jan only) Thurs 12-3PM (Jan only) & 6-8 Fri 9:00AM-1PM

Spaulding Steven Spaulding Judy 20 Grove St Delevan, NY 14042

SWIS S/B/L ADDRESS & LEGAL DESCRIPTION & CK DIGIT

6.004-1-1.1 044200 Address: Eagle St Town of: Freedom

School: Yorkshire/pioneer

NYS Tax & Finance School District Code:

322 - Rural vac>10 Roll Sect. 1

Parcel Acreage:

Account No.

Bank Code

CNTY 21,300,484 **Estimated State Aid:** 65,200

100.00

TOWN 92,000

PROPERTY TAXPAYER'S BILL OF RIGHTS

The Total Assessed Value of this property is:

The Uniform Percentage of Value used to establish assessments in your municipality was: The assessor estimates the Full Market Value of this property as of July 1, 2015 was:

65,200 If you feel your assessment is too high, you have the right to seek a reduction in the future. For further information, please talk to your assessor or go to www.cattco.org/real_property. Please note that the period for filing complaints

on the above assessment has passed.

For more information, call your assessor at 716/492-0961

Value Tax Purpose Full Value Estimate Value Exemption Exemption Tax Purpose Full Value Estimate

PROPERTY TAX Taxing Purpose		Total Tax Levy	% Change From <u>Prior Year</u>	Taxable Assessed Value or Units	Rates per \$1000 or per Unit	<u>Tax Amount</u>
County Tax - 2017	7	54,596,538	2.2	65,200.00	12.854959	838.14
Town Tax - 2017		486,474	0.5	65,200.00	4.152014	270.71
Arcade Fire	TOTAL	45,669	-13.8	65,200.00	.542396	35.36
If 65 or over, and this is your primary residence, you may be						
eligible for a Sr. C	itizen exemption	You must apply by 3/1				

Property description(s): 24 06 03

PENALTY SCHEDULE	renaity/interest	Amount	<u> 10tai Due</u>
Due By: 01/31/2017	0.00	1,144.21	1,144.21
02/28/2017	11.44	1,144.21	1,155.65
03/31/2017	22.88	1,144.21	1,167.09

TOTAL TAXES DUE

\$1,144.21

Apply For Third Party Notification By: 12/15/2017

CHECK BOX [] AND RETURN ENTIRE BILL FOR RECEIPT

Bill No. 001166 2017 TOWN & COUNTY TAXES 044200 RECEIVER'S STUB 6.004-1-1.1 Town of: Freedom Pay By: 01/31/2017 **Bank Code** 0.00 1.144.21 1.144.21 School: Yorkshire/pioneer 02/28/2017 11.44 1,144.21 1,155.65 Property Address: TOTAL TAXES DUE Eagle St 1,167.09 03/31/2017 22.88 1,144.21 \$1,144.21

Spaulding Steven Spaulding Judy 20 Grove St Delevan, NY 14042



* For Fiscal Year 01/01/2017 to 12/31/2017

* Warrant Date 01/01/2017

Bill No. Sequence No.

001167 1190

Page No. 1 of 1

MAKE CHECKS PAYABLE TO:

Freedom Tax Collector 1188 Eagle Street POB 89 Sandusky, NY 14133

716-492-0961 ext 1

TO PAY IN PERSON

1188 Eagle St Mon 9:00AM-1PM Wed noon-3PM (Jan only) Thurs 12-3PM (Jan only) & 6-8

Fri 9:00AM-1PM Sat 9:00AM - Noon

Spencer Lorna J

1931 Cheeseman Hill Rd Delevan, NY 14042

SWIS S/B/L ADDRESS & LEGAL DESCRIPTION & CK DIGIT

22.002-3-4.2 044200

Address: 1931 Cheeseman Hill Rd

Town of: Freedom

Yorkshire/pioneer School:

NYS Tax & Finance School District Code:

210 - 1 Family Res Roll Sect. 1

Parcel Acreage: 5.74

Account No.

Bank Code

CNTY 21,300,484 **Estimated State Aid:**

245,100

TOWN 92,000

PROPERTY TAXPAYER'S BILL OF RIGHTS

The Total Assessed Value of this property is:

The Uniform Percentage of Value used to establish assessments in your municipality was: 100.00 The assessor estimates the Full Market Value of this property as of July 1, 2015 was: 245,100

If you feel your assessment is too high, you have the right to seek a reduction in the future. For further information, please talk to your assessor or go to www.cattco.org/real_property. Please note that the period for filing complaints on the above assessment has passed.

For more information, call your assessor at 716/492-0961

Value Tax Purpose Full Value Estimate Value Exemption Exemption Tax Purpose Full Value Estimate

PROPERTY TAXE Taxing Purpose	<u>S</u>	Total Tax Levy	% Change From <u>Prior Year</u>	Taxable Assessed Value or Units	Rates per \$1000 or per Unit	Tax Amount
County Tax - 2017		54,596,538	2.2	245,100.00	12.854959	3,150.75
Town Tax - 2017		486,474	0.5	245,100.00	4.152014	1,017.66
Delevan Fire	TOTAL	10,000	0.0	245,100.00	.422232	103.49
If 65 or over, and this is your primary residence, you may be						
eligible for a Sr. Citizen exemption. You must apply by 3/1.						

Property description(s): 10 06 04

Penalty/Interest	<u>Amount</u>	Total Due
0.00	4,271.90	4,271.90
42.72	4,271.90	4,314.62
85.44	4,271.90	4,357.34
	0.00 42.72	0.00 4,271.90 42.72 4,271.90

TOTAL TAXES DUE

\$4,271.90

Apply For Third Party Notification By: 12/15/2017

CHECK BOX [] AND RETURN ENTIRE BILL FOR RECEIPT

Bill No. 001167 2017 TOWN & COUNTY TAXES 044200 22.002-3-4.2 RECEIVER'S STUB Freedom Town of: Pay By: 01/31/2017 **Bank Code** 0.00 4.271.90 4.271.90 School: Yorkshire/pioneer 02/28/2017 42.72 4,271.90 4,314.62 Property Address: TOTAL TAXES DUE 1931 Cheeseman Hill Rd 4,271.90 03/31/2017 85.44 4,357.34 \$4,271.90

Spencer Lorna J 1931 Cheeseman Hill Rd Delevan, NY 14042



* For Fiscal Year 01/01/2017 to 12/31/2017

* Warrant Date 01/01/2017

Bill No. Sequence No.

Page No.

001168 1191

1 of 1

MAKE CHECKS PAYABLE TO:

Freedom Tax Collector 1188 Eagle Street POB 89 Sandusky, NY 14133

716-492-0961 ext 1

TO PAY IN PERSON

Sat 9:00AM - Noon

1188 Eagle St Mon 9:00AM-1PM Wed noon-3PM (Jan only) Thurs 12-3PM (Jan only) & 6-8 Fri 9:00AM-1PM

Sporysz Robert J Sporysz Patricia 279 Bray Rd Arcade, NY 14009

SWIS S/B/L ADDRESS & LEGAL DESCRIPTION & CK DIGIT

6.004-1-4.5 044200 Address: 279 Bray Rd Town of: Freedom

School: Yorkshire/pioneer

NYS Tax & Finance School District Code:

94,000

100.00

94,000

210 - 1 Family Res Roll Sect. 1 Parcel Acreage: 5.15

Account No.

Estimated State Aid:

Bank Code

CNTY 21,300,484

TOWN 92,000

PROPERTY TAXPAYER'S BILL OF RIGHTS

The Total Assessed Value of this property is:

The Uniform Percentage of Value used to establish assessments in your municipality was:

The assessor estimates the Full Market Value of this property as of July 1, 2015 was:

If you feel your assessment is too high, you have the right to seek a reduction in the future. For further information, please talk to your assessor or go to www.cattco.org/real_property. Please note that the period for filing complaints

on the above assessment has passed.

For more information, call your assessor at 716/492-0961

Value Tax Purpose Full Value Estimate Value Exemption Exemption Tax Purpose Full Value Estimate

PROPERTY TAXE	E <u>S</u>		% Change From	Taxable Assessed Value or Units	Rates per \$1000	
Taxing Purpose		Total Tax Levy	Prior Year		or per Unit	Tax Amount
County Tax - 2017		54,596,538	2.2	94,000.00	12.854959	1,208.37
Town Tax - 2017		486,474	0.5	94,000.00	4.152014	390.29
Arcade Fire	TOTAL	45,669	-13.8	94,000.00	.542396	50.99
If 65 or over, and this is your primary residence, you may be						
eligible for a Sr. Citizen exemption. You must apply by 3/1.						

Property description(s): 16 06 03

Penalty/Interest	Amount	Total Due
0.00	1,649.65	1,649.65
16.50	1,649.65	1,666.15
32.99	1,649.65	1,682.64
	0.00 16.50	16.50 1,649.65

TOTAL TAXES DUE

32.99

\$1,649.65

Apply For Third Party Notification By: 12/15/2017

279 Bray Rd

CHECK BOX [] AND RETURN ENTIRE BILL FOR RECEIPT

2017 TOWN & COUNTY TAXES RECEIVER'S STUB Freedom Yorkshire/pioneer

Pay By: 01/31/2017 0.00 02/28/2017 16.50

03/31/2017

1,649.65 1,649.65 1,649.65 1,649.65 1,666.15

1,682.64

Bill No. 001168 044200 6.004-1-4.5

Bank Code

TOTAL TAXES DUE \$1,649.65

Sporysz Robert J Sporysz Patricia 279 Bray Rd Arcade, NY 14009

Property Address:

Town of:

School:



* For Fiscal Year 01/01/2017 to 12/31/2017

* Warrant Date 01/01/2017

Bill No. Sequence No.

001169 1192

1 of 1

Page No.

MAKE CHECKS PAYABLE TO:

Freedom Tax Collector 1188 Eagle Street POB 89 Sandusky, NY 14133

716-492-0961 ext 1

TO PAY IN PERSON

1188 Eagle St Mon 9:00AM-1PM Wed noon-3PM (Jan only) Thurs 12-3PM (Jan only) & 6-8

Fri 9:00AM-1PM Sat 9:00AM - Noon

St. John Kris E 8900 Tonawanda Crk Clarence, NY 14032

SWIS S/B/L ADDRESS & LEGAL DESCRIPTION & CK DIGIT

14.004-1-21.5 044200 Address: 437 Baird Rd Town of: Freedom

School: Yorkshire/pioneer

NYS Tax & Finance School District Code:

245,400

100.00

245,400

240 - Rural res Roll Sect. 1 Parcel Acreage: 49.30

Account No. 1026

Bank Code

Estimated State Aid:

CNTY 21,300,484

TOWN 92,000

PROPERTY TAXPAYER'S BILL OF RIGHTS

The Total Assessed Value of this property is:

The Uniform Percentage of Value used to establish assessments in your municipality was:

The assessor estimates the Full Market Value of this property as of July 1, 2015 was:

If you feel your assessment is too high, you have the right to seek a reduction in the future. For further information, please talk to your assessor or go to www.cattco.org/real_property. Please note that the period for filing complaints on the above assessment has passed.

Value Tax Purpose Full Value Estimate Value Exemption Exemption Tax Purpose Full Value Estimate

PROPERTY TAXI	E <u>S</u>		% Change From	Taxable Assessed Value or Units	Rates per \$1000	
Taxing Purpose		Total Tax Levy	Prior Year	Tunuse Tablessed Value of Chills	or per Unit	Tax Amount
County Tax - 2017		54,596,538	2.2	245,400.00	12.854959	3,154.61
Town Tax - 2017		486,474	0.5	245,400.00	4.152014	1,018.90
Arcade Fire	TOTAL	45,669	-13.8	245,400.00	.542396	133.10
If 65 or over, and this is your primary residence, you may be						
eligible for a Sr. Citizen exemption. You must apply by 3/1.						
For more information, call your assessor at 716/492-0961						

Property description(s): 11 06 03

PENALTY SCHEDULE	Penaity/Interest	<u>Amount</u>	Total Due
Due By: 01/31/2017	0.00	4,306.61	4,306.61
02/28/2017	43.07	4,306.61	4,349.68
03/31/2017	86.13	4,306.61	4,392.74

TOTAL TAXES DUE

\$4,306.61

Apply For Third Party Notification By: 12/15/2017

437 Baird Rd

CHECK BOX [] AND RETURN ENTIRE BILL FOR RECEIPT

2017 TOWN & COUNTY TAXES RECEIVER'S STUB Town of: Freedom School: Yorkshire/pioneer

Pay By: 01/31/2017 02/28/2017 03/31/2017

0.00 4,306.61 43.07 4,306.61 4,306.61 86.13

4.306.61 4,349.68 4,392.74

Bill No. 001169 044200 14.004-1-21.5

Bank Code

TOTAL TAXES DUE

\$4,306.61

St. John Kris E 8900 Tonawanda Crk Clarence, NY 14032

Property Address:



* For Fiscal Year 01/01/2017 to 12/31/2017

* Warrant Date 01/01/2017

Bill No. Sequence No.

001170 1193

Page No.

1 of 1

MAKE CHECKS PAYABLE TO:

Freedom Tax Collector 1188 Eagle Street POB 89 Sandusky, NY 14133

716-492-0961 ext 1

TO PAY IN PERSON

Sat 9:00AM - Noon

1188 Eagle St Mon 9:00AM-1PM Wed noon-3PM (Jan only) Thurs 12-3PM (Jan only) & 6-8 Fri 9:00AM-1PM

St. John, Gwendolyn, as Truste

10700 Osmun Rd

Farmersville Station, NY 14060

SWIS S/B/L ADDRESS & LEGAL DESCRIPTION & CK DIGIT

14.004-1-21.1 044200 Address: 10700 Osmun Rd Town of: Freedom

Yorkshire/pioneer School:

NYS Tax & Finance School District Code:

210 - 1 Family Res Roll Sect. 1

2.00

Parcel Acreage:

Account No.

Bank Code

CNTY 21,300,484 **Estimated State Aid:**

108,000

TOWN 92,000

PROPERTY TAXPAYER'S BILL OF RIGHTS

The Total Assessed Value of this property is:

The Uniform Percentage of Value used to establish assessments in your municipality was: 100.00 The assessor estimates the Full Market Value of this property as of July 1, 2015 was: 108,000

If you feel your assessment is too high, you have the right to seek a reduction in the future. For further information, please talk to your assessor or go to www.cattco.org/real_property. Please note that the period for filing complaints

on the above assessment has passed.

For more information, call your assessor at 716/492-0961

Value Tax Purpose Full Value Estimate Value Exemption Exemption Tax Purpose Full Value Estimate 1,972 COUNTY/TOWN Vet C/t 1,972

PROPERTY TAXES Taxing Purpose	<u>S</u>	Total Tax Levy	% Change From Prior Year	Taxable Assessed Value or Units	Rates per \$1000 or per Unit	Tax Amount
Taxing I til post		Total Tax Levy	THUI Tear		or per cint	Tax Amount
County Tax - 2017		54,596,538	2.2	106,028.00	12.854959	1,362.99
Town Tax - 2017		486,474	0.5	106,028.00	4.152014	440.23
Famersville Fire	TOTAL	18,920	-6.8	108,000.00	.922197	99.60
If 65 or over, and this is your primary residence, you may be						
eligible for a Sr. Citizen exemption. You must apply by 3/1.						

Property description(s): 11 06 03

PENALTY SCHEDULE	Penaity/Interest	Amount	<u> 1 otal Due</u>
Due By: 01/31/2017	0.00	1,902.82	1,902.82
02/28/2017	19.03	1,902.82	1,921.85
03/31/2017	38.06	1,902.82	1,940.88

TOTAL TAXES DUE

\$1,902.82

Apply For Third Party Notification By: 12/15/2017

CHECK BOX [] AND RETURN ENTIRE BILL FOR RECEIPT

Bill No. 2017 TOWN & COUNTY TAXES 001170 044200 14.004-1-21.1 RECEIVER'S STUB Town of: Freedom 1,902.82 Bank Code Pay By: 01/31/2017 0.00 1.902.82 School: Yorkshire/pioneer 02/28/2017 19.03 1,902.82 1,921.85 Property Address: 10700 Osmun Rd TOTAL TAXES DUE 03/31/2017 38.06 1,902.82 1,940.88 \$1,902.82

St. John, Gwendolyn, as Truste 10700 Osmun Rd

Farmersville Station.NY 14060



* For Fiscal Year 01/01/2017 to 12/31/2017

* Warrant Date 01/01/2017

Bill No. Sequence No.

001171 1194 1 of 1

Page No.

MAKE CHECKS PAYABLE TO:

Freedom Tax Collector 1188 Eagle Street POB 89 Sandusky, NY 14133

716-492-0961 ext 1

TO PAY IN PERSON

Sat 9:00AM - Noon

1188 Eagle St Mon 9:00AM-1PM Wed noon-3PM (Jan only) Thurs 12-3PM (Jan only) & 6-8 Fri 9:00AM-1PM

Stangl Robert J 10952 Route 98 Freedom, NY 14065

SWIS S/B/L ADDRESS & LEGAL DESCRIPTION & CK DIGIT

044200 14.004-1-4.2 Address: 10952 Rte 98 Town of: Freedom

Yorkshire/pioneer School:

NYS Tax & Finance School District Code: 312 - Vac w/imprv Roll Sect. 1

Parcel Dimensions: 340.00 X 125.00

8,500

100.00

Account No.

Bank Code

Estimated State Aid:

CNTY 21,300,484

TOWN 92,000

PROPERTY TAXPAYER'S BILL OF RIGHTS

The Total Assessed Value of this property is:

The Uniform Percentage of Value used to establish assessments in your municipality was: The assessor estimates the Full Market Value of this property as of July 1, 2015 was:

8,500 If you feel your assessment is too high, you have the right to seek a reduction in the future. For further information, please talk to your assessor or go to www.cattco.org/real_property. Please note that the period for filing complaints

on the above assessment has passed.

For more information, call your assessor at 716/492-0961

Value Tax Purpose Full Value Estimate Value Exemption Exemption Tax Purpose Full Value Estimate

PROPERTY TAXES Taxing Purpose	<u>S</u>	Total Tax Levy	% Change From <u>Prior Year</u>	Taxable Assessed Value or Units	Rates per \$1000 or per Unit	Tax Amount
County Tax - 2017		54,596,538	2.2	8,500.00	12.854959	109.27
Town Tax - 2017		486,474	0.5	8,500.00	4.152014	35.29
Famersville Fire	TOTAL	18,920	-6.8	8,500.00	.922197	7.84
If 65 or over, and this is your primary residence, you may be eligible for a Sr. Citizen exemption. You must apply by 3/1.						

Property description(s): 20 06 03

PENALTY SCHEDULE	Penalty/Interest	Amount	Total Due
Due By: 01/31/2017	0.00	152.40	152.40
02/28/2017	1.52	152.40	153.92
03/31/2017	3.05	152.40	155.45

TOTAL TAXES DUE

\$152.40

Apply For Third Party Notification By: 12/15/2017

CHECK BOX [] AND RETURN ENTIRE BILL FOR RECEIPT

Bill No. 2017 TOWN & COUNTY TAXES 001171 044200 14.004-1-4.2 RECEIVER'S STUB Town of: Freedom Pay By: 01/31/2017 Bank Code 0.00 152.40 152.40 School: Yorkshire/pioneer 02/28/2017 1.52 152.40 153.92 Property Address: 10952 Rte 98 TOTAL TAXES DUE 03/31/2017 3.05 152.40 155.45 \$152.40

Stangl Robert J 10952 Route 98 Freedom, NY 14065



* For Fiscal Year 01/01/2017 to 12/31/2017

* Warrant Date 01/01/2017

Bill No. Sequence No.

001172

Page No.

1195 1 of 1

MAKE CHECKS PAYABLE TO:

Freedom Tax Collector 1188 Eagle Street POB 89 Sandusky, NY 14133

716-492-0961 ext 1

TO PAY IN PERSON

1188 Eagle St Mon 9:00AM-1PM Wed noon-3PM (Jan only) Thurs 12-3PM (Jan only) & 6-8 Fri 9:00AM-1PM

Sat 9:00AM - Noon

Starkev Peter Starkey Mary Ann 115 Kenton Pl Hamburg, NY 14075

SWIS S/B/L ADDRESS & LEGAL DESCRIPTION & CK DIGIT

22.002-3-4.14 044200 Address: Maple Grove Rd Town of: Freedom

School: Yorkshire/pioneer

NYS Tax & Finance School District Code:

65,000

100.00

65,000

260 - Seasonal res Roll Sect. 1 **Parcel Dimensions:** 84.70 X 296.50

Account No.

Bank Code

Estimated State Aid:

CNTY 21,300,484

TOWN 92,000

PROPERTY TAXPAYER'S BILL OF RIGHTS

The Total Assessed Value of this property is:

For more information, call your assessor at 716/492-0961

The Uniform Percentage of Value used to establish assessments in your municipality was: The assessor estimates the Full Market Value of this property as of July 1, 2015 was:

If you feel your assessment is too high, you have the right to seek a reduction in the future. For further information, please talk to your assessor or go to www.cattco.org/real_property. Please note that the period for filing complaints on the above assessment has passed.

Value Tax Purpose Full Value Estimate Value Exemption Exemption Tax Purpose Full Value Estimate

PROPERTY TAXES Taxing Purpose	<u> </u>	Total Tax Levy	% Change From <u>Prior Year</u>	Taxable Assessed Value or Units	Rates per \$1000 or per Unit	Tax Amount
County Tax - 2017		54,596,538	2.2	65,000.00	12.854959	835.57
Town Tax - 2017		486,474	0.5	65,000.00	4.152014	269.88
Famersville Fire	TOTAL	18,920	-6.8	65,000.00	.922197	59.94
If 65 or over, and this is your primary residence, you may be						
eligible for a Sr. Citizen exemption. You must apply by 3/1.						

Property description(s): 01/02 06 04

Penaity/Interest	<u>Amount</u>	<u> 1 otai Due</u>
0.00	1,165.39	1,165.39
11.65	1,165.39	1,177.04
23.31	1,165.39	1,188.70
	0.00 11.65	0.00 1,165.39 11.65 1,165.39

TOTAL TAXES DUE

\$1,165.39

Apply For Third Party Notification By: 12/15/2017

CHECK BOX [] AND RETURN ENTIRE BILL FOR RECEIPT

Bill No. 001172 2017 TOWN & COUNTY TAXES 044200 22.002-3-4.14 RECEIVER'S STUB Town of: Freedom Pay By: 01/31/2017 **Bank Code** 0.00 1.165.39 1.165.39 School: Yorkshire/pioneer 02/28/2017 11.65 1,165.39 1,177.04 Property Address: TOTAL TAXES DUE Maple Grove Rd 03/31/2017 1,165.39 1,188.70 23.31 \$1,165.39

Starkey Peter Starkey Mary Ann 115 Kenton Pl Hamburg, NY 14075



* For Fiscal Year 01/01/2017 to 12/31/2017

* Warrant Date 01/01/2017

Bill No. Sequence No.

001173

Page No.

1196 1 of 1

MAKE CHECKS PAYABLE TO:

Freedom Tax Collector 1188 Eagle Street POB 89 Sandusky, NY 14133

716-492-0961 ext 1

TO PAY IN PERSON

Sat 9:00AM - Noon

1188 Eagle St Mon 9:00AM-1PM Wed noon-3PM (Jan only) Thurs 12-3PM (Jan only) & 6-8 Fri 9:00AM-1PM

Steckmeyer Berth A 11114 Galen Hill Rd Freedom, NY 14065

SWIS S/B/L ADDRESS & LEGAL DESCRIPTION & CK DIGIT

14.001-3-19 044200

Address: 11114 Galen Hill Rd

Town of: Freedom

School: Yorkshire/pioneer

NYS Tax & Finance School District Code:

77,200

100.00

77,200

210 - 1 Family Res Roll Sect. 1

Parcel Acreage: 1.80 Account No. 0225 **Bank Code** 012

Estimated State Aid:

CNTY 21,300,484

TOWN 92,000

PROPERTY TAXPAYER'S BILL OF RIGHTS

The Total Assessed Value of this property is:

The Uniform Percentage of Value used to establish assessments in your municipality was: The assessor estimates the Full Market Value of this property as of July 1, 2015 was:

If you feel your assessment is too high, you have the right to seek a reduction in the future. For further information, please talk to your assessor or go to www.cattco.org/real_property. Please note that the period for filing complaints on the above assessment has passed.

Value Tax Purpose Full Value Estimate Value Exemption Exemption Tax Purpose Full Value Estimate

PROPERTY TAXES	<u>S</u>		% Change From	Taxable Assessed Value or Units	Rates per \$1000	
Taxing Purpose		Total Tax Levy	Prior Year		or per Unit	Tax Amount
County Tax - 2017		54,596,538	2.2	77,200.00	12.854959	992.40
Town Tax - 2017		486,474	0.5	77,200.00	4.152014	320.54
Famersville Fire	TOTAL	18,920	-6.8	77,200.00	.922197	71.19
If 65 or over, and this is your primary residence, you may be						
eligible for a Sr. Citizen exemption. You must apply by 3/1.						
For more information, call your assessor at 716/492-0961						

Property description(s): 29 06 03

LE <u>Penaity/Interest</u>	<u>Amount</u>	<u> 1 otai Due</u>
0.00	1,384.13	1,384.13
13.84	1,384.13	1,397.97
27.68	1,384.13	1,411.81
	0.00 13.84	0.00 1,384.13 13.84 1,384.13

TOTAL TAXES DUE

\$1,384.13

Apply For Third Party Notification By: 12/15/2017

CHECK BOX [] AND RETURN ENTIRE BILL FOR RECEIPT

Bill No. 001173 2017 TOWN & COUNTY TAXES 044200 14.001-3-19 RECEIVER'S STUB Town of: Freedom Pay By: 01/31/2017 Bank Code 012 0.00 1.384.13 1.384.13 School: Yorkshire/pioneer 02/28/2017 13.84 1,384.13 1,397.97 Property Address: 11114 Galen Hill Rd TOTAL TAXES DUE 03/31/2017 27.68 1,384.13 1,411.81 \$1,384.13

Steckmeyer Berth A 11114 Galen Hill Rd Freedom, NY 14065



* For Fiscal Year 01/01/2017 to 12/31/2017

* Warrant Date 01/01/2017

Bill No. Sequence No.

001174

Page No.

1197 1 of 1

MAKE CHECKS PAYABLE TO:

Freedom Tax Collector 1188 Eagle Street POB 89 Sandusky, NY 14133

716-492-0961 ext 1

TO PAY IN PERSON

1188 Eagle St Mon 9:00AM-1PM Wed noon-3PM (Jan only) Thurs 12-3PM (Jan only) & 6-8

Fri 9:00AM-1PM Sat 9:00AM - Noon

Stewart Donald E Stewart Falyn E 356 Hudson St Buffalo, NY 14201

SWIS S/B/L ADDRESS & LEGAL DESCRIPTION & CK DIGIT

044200 13.004-1-8.1

Address: 2011 Edmunds Rd

Town of: Freedom

Yorkshire/pioneer School:

NYS Tax & Finance School District Code:

27,000

100.00

312 - Vac w/imprv Roll Sect. 1

Parcel Acreage: Account No.

16.00

Bank Code

Estimated State Aid:

CNTY 21,300,484

TOWN 92,000

PROPERTY TAXPAYER'S BILL OF RIGHTS

The Total Assessed Value of this property is:

The Uniform Percentage of Value used to establish assessments in your municipality was: The assessor estimates the Full Market Value of this property as of July 1, 2015 was:

27,000 If you feel your assessment is too high, you have the right to seek a reduction in the future. For further information, please talk to your assessor or go to www.cattco.org/real_property. Please note that the period for filing complaints

on the above assessment has passed.

Value Tax Purpose Full Value Estimate Value Tax Purpose Full Value Estimate Exemption Exemption

PROPERTY TAXE	E <u>S</u>		% Change From	Taxable Assessed Value or Units	Rates per \$1000	
Taxing Purpose		Total Tax Levy	Prior Year	Tunuse Tablessed Value of Chills	or per Unit	Tax Amount
County Tax - 2017		54,596,538	2.2	27,000.00	12.854959	347.08
Town Tax - 2017		486,474	0.5	27,000.00	4.152014	112.10
Arcade Fire	TOTAL	45,669	-13.8	27,000.00	.542396	14.64
If 65 or over, and this is your primary residence, you may be						
eligible for a Sr. Citizen exemption. You must apply by 3/1.						
For more information, call your assessor at 716/492-0961						

Property description(s): 12 06 04

PENALTY SCHEDULE	Penalty/Interest	<u>Amount</u>	Total Due
Due By: 01/31/2017	0.00	473.82	473.82
02/28/2017	4.74	473.82	478.56
03/31/2017	9.48	473.82	483.30

TOTAL TAXES DUE

\$473.82

Apply For Third Party Notification By: 12/15/2017

CHECK BOX [] AND RETURN ENTIRE BILL FOR RECEIPT

		2017 TOWN & 0		XES		Bill No.	001174
Town of:	Freedom	RECEIVER'S	S STUB			044200	13.004-1-8.1
School:	Yorkshire/pioneer	Pay By: 01/31/2017	0.00	473.82	473.82	Bank Code	
Property Address:	2011 Edmunds Rd	02/28/2017	4.74	473.82	478.56	TOTAL T	AXES DUE
1 Toperty Address. 201	2011 Edinands Rd	03/31/2017	9.48	473.82	483.30	TOTAL	\$473.82

Stewart Donald E Stewart Falvn E 356 Hudson St Buffalo, NY 14201



* For Fiscal Year 01/01/2017 to 12/31/2017

* Warrant Date 01/01/2017

Bill No. Sequence No.

3.38

001175

Page No.

1198 1 of 1

MAKE CHECKS PAYABLE TO:

Freedom Tax Collector

Sandusky, NY 14133

716-492-0961 ext 1

1188 Eagle Street POB 89

TO PAY IN PERSON

1188 Eagle St Mon 9:00AM-1PM Wed noon-3PM (Jan only) Thurs 12-3PM (Jan only) & 6-8

Fri 9:00AM-1PM

Sat 9:00AM - Noon

Stewart Donald E Stewart Falyn E 356 Hudson Buffalo, NY 14201 SWIS S/B/L ADDRESS & LEGAL DESCRIPTION & CK DIGIT

13.004-1-8.2 044200

Address: 1997 Edmunds Rd

Town of: Freedom

Yorkshire/pioneer School:

NYS Tax & Finance School District Code:

312 - Vac w/imprv Roll Sect. 1

13.000

100.00

Parcel Acreage: Account No.

Bank Code

Estimated State Aid:

CNTY 21,300,484

TOWN 92,000

PROPERTY TAXPAYER'S BILL OF RIGHTS

The Total Assessed Value of this property is:

For more information, call your assessor at 716/492-0961

The Uniform Percentage of Value used to establish assessments in your municipality was:

The assessor estimates the Full Market Value of this property as of July 1, 2015 was:

13.000 If you feel your assessment is too high, you have the right to seek a reduction in the future. For further information, please talk to your assessor or go to www.cattco.org/real_property. Please note that the period for filing complaints on the above assessment has passed.

Value Tax Purpose Full Value Estimate Value Exemption Exemption Tax Purpose Full Value Estimate

PROPERTY TAX Taxing Purpose		Total Tax Levy	% Change From <u>Prior Year</u>	Taxable Assessed Value or Units	Rates per \$1000 or per Unit	Tax Amount
County Tax - 2017	7	54,596,538	2.2	13,000.00	12.854959	167.11
Town Tax - 2017		486,474	0.5	13,000.00	4.152014	53.98
Arcade Fire	TOTAL	45,669	-13.8	13,000.00	.542396	7.05
If 65 or over, and this is your primary residence, you may be						
eligible for a Sr. C	Citizen exemption	You must apply by 3/1.				

Property description(s): 12 06 04

Penalty/Interest	<u>Amount</u>	Total Due
0.00	228.14	228.14
2.28	228.14	230.42
4.56	228.14	232.70
	0.00 2.28	0.00 228.14 2.28 228.14

TOTAL TAXES DUE

\$228.14

Apply For Third Party Notification By: 12/15/2017

CHECK BOX [] AND RETURN ENTIRE BILL FOR RECEIPT

Bill No. 001175 2017 TOWN & COUNTY TAXES 044200 13.004-1-8.2 RECEIVER'S STUB Town of: Freedom Pay By: 01/31/2017 **Bank Code** 0.00 228.14 228.14 School: Yorkshire/pioneer 02/28/2017 2.28 228.14 230.42 Property Address: 1997 Edmunds Rd TOTAL TAXES DUE 03/31/2017 4.56 228.14 232.70 \$228.14

Stewart Donald E Stewart Falyn E 356 Hudson Buffalo, NY 14201



* For Fiscal Year 01/01/2017 to 12/31/2017

* Warrant Date 01/01/2017

Bill No. Sequence No.

001176 1199

Page No.

1 of 1

MAKE CHECKS PAYABLE TO:

Freedom Tax Collector 1188 Eagle Street POB 89 Sandusky, NY 14133

716-492-0961 ext 1

TO PAY IN PERSON

Sat 9:00AM - Noon

1188 Eagle St Mon 9:00AM-1PM Wed noon-3PM (Jan only) Thurs 12-3PM (Jan only) & 6-8 Fri 9:00AM-1PM

Stewart Donald E Stewart Falyn E 356 Hudson St Buffalo, NY 14201

SWIS S/B/L ADDRESS & LEGAL DESCRIPTION & CK DIGIT

13.004-1-8.3 044200 Address: 2021 Edmunds Rd

Town of: Freedom

School: Yorkshire/pioneer

NYS Tax & Finance School District Code: 312 - Vac w/imprv Roll Sect. 1

33,100

Parcel Acreage:

19.90

Account No.

Bank Code

Estimated State Aid:

CNTY 21,300,484

TOWN 92,000

PROPERTY TAXPAYER'S BILL OF RIGHTS The Total Assessed Value of this property is:

The Uniform Percentage of Value used to establish assessments in your municipality was: 100.00 The assessor estimates the Full Market Value of this property as of July 1, 2015 was: 33,100

If you feel your assessment is too high, you have the right to seek a reduction in the future. For further information, please talk to your assessor or go to www.cattco.org/real_property. Please note that the period for filing complaints on the above assessment has passed.

Value Tax Purpose Full Value Estimate Value Exemption Exemption Tax Purpose Full Value Estimate

PROPERTY TAXE	E <u>S</u>		% Change From	Taxable Assessed Value or Units	Rates per \$1000			
Taxing Purpose		Total Tax Levy	Prior Year	Tunuse Tablessed Value of Chills	or per Unit	Tax Amount		
County Tax - 2017		54,596,538	2.2	33,100.00	12.854959	425.50		
Town Tax - 2017		486,474	0.5	33,100.00	4.152014	137.43		
Arcade Fire	TOTAL	45,669	-13.8	33,100.00	.542396	17.95		
If 65 or over, and this is your primary residence, you may be								
eligible for a Sr. Citizen exemption. You must apply by 3/1.								
For more information, call your assessor at 716/492-0961								

Property description(s): 12 06 04

PENALTY SCHEDULE	Penalty/Interest	Amount	Total Due
Due By: 01/31/2017	0.00	580.88	580.88
02/28/2017	5.81	580.88	586.69
03/31/2017	11.62	580.88	592.50

TOTAL TAXES DUE

\$580.88

Apply For Third Party Notification By: 12/15/2017

CHECK BOX [] AND RETURN ENTIRE BILL FOR RECEIPT

Bill No. 001176 2017 TOWN & COUNTY TAXES 044200 13.004-1-8.3 RECEIVER'S STUB Town of: Freedom Pay By: 01/31/2017 **Bank Code** 0.00 580.88 580.88 School: Yorkshire/pioneer 02/28/2017 5.81 580.88 586.69 Property Address: 2021 Edmunds Rd TOTAL TAXES DUE 03/31/2017 11.62 580.88 592.50 \$580.88

Stewart Donald E Stewart Falyn E 356 Hudson St Buffalo, NY 14201



* For Fiscal Year 01/01/2017 to 12/31/2017

* Warrant Date 01/01/2017

Bill No. Sequence No.

001177 1200

Page No.

1200 1 of 1

MAKE CHECKS PAYABLE TO:

Freedom Tax Collector 1188 Eagle Street POB 89 Sandusky, NY 14133

716-492-0961 ext 1

TO PAY IN PERSON

Sat 9:00AM - Noon

1188 Eagle St Mon 9:00AM-1PM Wed noon-3PM (Jan only) Thurs 12-3PM (Jan only) & 6-8 Fri 9:00AM-1PM

Stief Janet 1316 Eagle St Arcade, NY 14009

SWIS S/B/L ADDRESS & LEGAL DESCRIPTION & CK DIGIT

044200 14.005-1-49 Address: 1316 Eagle St **Town of:** Freedom

School: Yorkshire/pioneer

NYS Tax & Finance School District Code:

55.500

100.00

55.500

210 - 1 Family Res **Roll Sect.** 1 **Parcel Dimensions:** 202.70 X 126.00

Account No. 0093 **Bank Code** 017

Estimated State Aid:

CNTY 21,300,484

TOWN 92,000

PROPERTY TAXPAYER'S BILL OF RIGHTS

For more information, call your assessor at 716/492-0961

The Total Assessed Value of this property is:
The **Uniform Percentage of Value** used to establish assessments in your municipality was:
The assessor estimates the **Full Market Value** of this property **as of July 1, 2015 was:**

If you feel your assessment is too high, you have the right to seek a reduction in the future. For further information, please talk to your assessor or go to www.cattco.org/real_property. Please note that the period for filing complaints on the above assessment has passed.

<u>Exemption</u> <u>Value</u> <u>Tax Purpose</u> <u>Full Value Estimate</u> <u>Exemption</u> <u>Value</u> <u>Tax Purpose</u> <u>Full Value Estimate</u>

PROPERTY TAX	ES		% Change From	Taxable Assessed Value or Units	Rates per \$1000		
Taxing Purpose		Total Tax Levy	Prior Year		or per Unit	Tax Amount	
County Tax - 2017		54,596,538	2.2	55,500.00	12.854959	713.45	
Town Tax - 2017		486,474	0.5	55,500.00	4.152014	230.44	
Arcade Fire	TOTAL	45,669	-13.8	55,500.00	.542396	30.10	
Light	TOTAL	2,500	0.0	55,500.00	.249813	13.86	
If 65 or over, and this is your primary residence, you may be							
eligible for a Sr. Citizen exemption. You must apply by 3/1.							

Property description(s): 38 06 03

PENALTY SCHEDULE	Penaity/Interest	<u>Amount</u>	Total Due
Due By: 01/31/2017	0.00	987.85	987.85
02/28/2017	9.88	987.85	997.73
03/31/2017	19.76	987.85	1,007.61

TOTAL TAXES DUE

\$987.85

Apply For Third Party Notification By: 12/15/2017

Taxes paid by _____CA CH

CHECK BOX [] AND RETURN ENTIRE BILL FOR RECEIPT

Bill No. 2017 TOWN & COUNTY TAXES 001177 044200 14.005-1-49 RECEIVER'S STUB Freedom Town of: Pay By: 01/31/2017 Bank Code 017 0.00 987.85 987.85 School: Yorkshire/pioneer 02/28/2017 9.88 987.85 997.73 Property Address: TOTAL TAXES DUE 1316 Eagle St 03/31/2017 19.76 987.85 1,007.61 \$987.85

Stief Janet 1316 Eagle St Arcade, NY 14009



* For Fiscal Year 01/01/2017 to 12/31/2017

* Warrant Date 01/01/2017

Bill No. Sequence No.

001178 1201

Page No.

1 of 1

MAKE CHECKS PAYABLE TO:

Freedom Tax Collector 1188 Eagle Street POB 89 Sandusky, NY 14133

716-492-0961 ext 1

TO PAY IN PERSON

1188 Eagle St Mon 9:00AM-1PM Wed noon-3PM (Jan only) Thurs 12-3PM (Jan only) & 6-8

Fri 9:00AM-1PM Sat 9:00AM - Noon

Stifer Lorenz Stifter Caroline 1675 Siloam Rd Delevan, NY 14042

SWIS S/B/L ADDRESS & LEGAL DESCRIPTION & CK DIGIT

044200 22.002-3-11.2 Address: Maple Grove Rd Town of: Freedom

School: Yorkshire/pioneer

NYS Tax & Finance School District Code: 270 - Mfg housing Roll Sect. 1

Parcel Dimensions: 100.00 X 145.00

13,600

Account No.

Bank Code

Estimated State Aid:

CNTY 21,300,484

TOWN 92,000

PROPERTY TAXPAYER'S BILL OF RIGHTS

The Total Assessed Value of this property is:

For more information, call your assessor at 716/492-0961

The Uniform Percentage of Value used to establish assessments in your municipality was: 100.00 The assessor estimates the Full Market Value of this property as of July 1, 2015 was: 13,600

If you feel your assessment is too high, you have the right to seek a reduction in the future. For further information, please talk to your assessor or go to www.cattco.org/real_property. Please note that the period for filing complaints on the above assessment has passed.

Value Tax Purpose Full Value Estimate Value Exemption Exemption Tax Purpose Full Value Estimate

PROPERTY TAXE	<u>S</u>		% Change From	Taxable Assessed Value or Units	Rates per \$1000		
Taxing Purpose		Total Tax Levy	Prior Year		or per Unit	Tax Amount	
County Tax - 2017		54,596,538	2.2	13,600.00	12.854959	174.83	
Town Tax - 2017		486,474	0.5	13,600.00	4.152014	56.47	
Famersville Fire	TOTAL	18,920	-6.8	13,600.00	.922197	12.54	
If 65 or over, and this is your primary residence, you may be							
eligible for a Sr. Citizen exemption. You must apply by 3/1.							

Property description(s): 01 06 04

PENALTY SCHEDULE	Penalty/Interest	Amount	Total Due	
Due By: 01/31/2017	0.00	243.84	243.84	
02/28/2017	2.44	243.84	246.28	
03/31/2017	4.88	243.84	248.72	

TOTAL TAXES DUE

\$243,84

Apply For Third Party Notification By: 12/15/2017

CHECK BOX [] AND RETURN ENTIRE BILL FOR RECEIPT

Bill No. 2017 TOWN & COUNTY TAXES 001178 044200 22.002-3-11.2 RECEIVER'S STUB Freedom Town of: Pay By: 01/31/2017 **Bank Code** 0.00 243.84 243.84 School: Yorkshire/pioneer 02/28/2017 2.44 243.84 246.28 Property Address: Maple Grove Rd TOTAL TAXES DUE 248.72 03/31/2017 4.88 243.84 \$243.84

Stifer Lorenz Stifter Caroline 1675 Siloam Rd Delevan, NY 14042



* For Fiscal Year 01/01/2017 to 12/31/2017

* Warrant Date 01/01/2017

Bill No. Sequence No.

001179 1202

Page No. 1 of 1

MAKE CHECKS PAYABLE TO:

Freedom Tax Collector 1188 Eagle Street POB 89 Sandusky, NY 14133

716-492-0961 ext 1

TO PAY IN PERSON

Sat 9:00AM - Noon

1188 Eagle St Mon 9:00AM-1PM Wed noon-3PM (Jan only) Thurs 12-3PM (Jan only) & 6-8 Fri 9:00AM-1PM

Stifter Lorenz 1675 Siloam Rd Delevan, NY 14042

SWIS S/B/L ADDRESS & LEGAL DESCRIPTION & CK DIGIT

044200 22.002-3-11.3 Address: Maple Grove Rd Town of: Freedom

School:

Yorkshire/pioneer

NYS Tax & Finance School District Code: 270 - Mfg housing Roll Sect. 1

13,200

100.00

13,200

Parcel Dimensions: 100.00 X 145.00

Account No. 1211

Bank Code

Estimated State Aid:

CNTY 21,300,484

TOWN 92,000

PROPERTY TAXPAYER'S BILL OF RIGHTS

The Total Assessed Value of this property is:

The Uniform Percentage of Value used to establish assessments in your municipality was: The assessor estimates the Full Market Value of this property as of July 1, 2015 was:

If you feel your assessment is too high, you have the right to seek a reduction in the future. For further information, please talk to your assessor or go to www.cattco.org/real_property. Please note that the period for filing complaints on the above assessment has passed.

Exemption	Value	Tax Purpose	Full Value Estimate	Exemption	Value	Tax Purpose	Full Value Estimate
------------------	-------	-------------	---------------------	------------------	-------	-------------	---------------------

PROPERTY TAXES Taxing Purpose	Total Tax Levy	% Change From <u>Prior Year</u>	Taxable Assessed Value or Units	Rates per \$1000 or per Unit	Tax Amount		
County Tax - 2017	54,596,538	2.2	13,200.00	12.854959	169.69		
Town Tax - 2017	486,474	0.5	13,200.00	4.152014	54.81		
Famersville Fire TOTAL	18,920	-6.8	13,200.00	.922197	12.17		
If 65 or over, and this is your primary residence, you may be							
eligible for a Sr. Citizen exemption. You must apply by 3/1.							
For more information, call your	assessor at 716/492-0961						

Property description(s): 01 06 04

Penaity/Interest	Amount	<u> 1 otai Due</u>
0.00	236.67	236.67
2.37	236.67	239.04
4.73	236.67	241.40
	0.00 2.37	0.00 236.67 2.37 236.67

TOTAL TAXES DUE

\$236.67

Apply For Third Party Notification By: 12/15/2017

CHECK BOX [] AND RETURN ENTIRE BILL FOR RECEIPT

Bill No. 001179 2017 TOWN & COUNTY TAXES 044200 22.002-3-11.3 RECEIVER'S STUB Freedom Town of: Pay By: 01/31/2017 **Bank Code** 0.00 236.67 236.67 School: Yorkshire/pioneer 02/28/2017 2.37 236.67 239.04 Property Address: Maple Grove Rd TOTAL TAXES DUE 03/31/2017 4.73 241.40 236.67 \$236.67

Stifter Lorenz 1675 Siloam Rd Delevan, NY 14042



* For Fiscal Year 01/01/2017 to 12/31/2017

* Warrant Date 01/01/2017

Bill No. Sequence No.

001180

Page No.

1203 1 of 1

MAKE CHECKS PAYABLE TO:

Freedom Tax Collector 1188 Eagle Street POB 89 Sandusky, NY 14133

716-492-0961 ext 1

TO PAY IN PERSON

1188 Eagle St Mon 9:00AM-1PM Wed noon-3PM (Jan only) Thurs 12-3PM (Jan only) & 6-8 Fri 9:00AM-1PM

Sat 9:00AM - Noon

Stifter Lorenz 1675 Siloam Rd Delevan, NY 14042

SWIS S/B/L ADDRESS & LEGAL DESCRIPTION & CK DIGIT

22.002-3-11.4 044200

Address: 10032 Maple Grove Rd

Town of: Freedom

School: Yorkshire/pioneer

NYS Tax & Finance School District Code:

14.300

100.00

14.300

270 - Mfg housing Roll Sect. 1 **Parcel Dimensions:** 100.00 X 145.00

1212

Account No.

Bank Code

Estimated State Aid:

CNTY 21,300,484

TOWN 92,000

PROPERTY TAXPAYER'S BILL OF RIGHTS

The Total Assessed Value of this property is:

The Uniform Percentage of Value used to establish assessments in your municipality was: The assessor estimates the Full Market Value of this property as of July 1, 2015 was:

If you feel your assessment is too high, you have the right to seek a reduction in the future. For further information, please talk to your assessor or go to www.cattco.org/real_property. Please note that the period for filing complaints

on the above assessment has passed.

For more information, call your assessor at 716/492-0961

Value Tax Purpose Full Value Estimate Value Exemption Exemption Tax Purpose Full Value Estimate

PROPERTY TAXES Taxing Purpose	<u>S</u>	Total Tax Levy	% Change From <u>Prior Year</u>	Taxable Assessed Value or Units	Rates per \$1000 or per Unit	Tax Amount
County Tax - 2017		54,596,538	2.2	14,300.00	12.854959	183.83
Town Tax - 2017		486,474	0.5	14,300.00	4.152014	59.37
Famersville Fire	TOTAL	18,920	-6.8	14,300.00	.922197	13.19
If 65 or over, and this is your primary residence, you may be						
eligible for a Sr. Citizen exemption. You must apply by 3/1.						

Property description(s): 01 06 04

PENALTY SCHEDULE	Penaity/Interest	<u>Amount</u>	Total Due
Due By: 01/31/2017	0.00	256.39	256.39
02/28/2017	2.56	256.39	258.95
03/31/2017	5.13	256.39	261.52

TOTAL TAXES DUE

\$256.39

Apply For Third Party Notification By: 12/15/2017

CHECK BOX [] AND RETURN ENTIRE BILL FOR RECEIPT

Bill No. 001180 2017 TOWN & COUNTY TAXES 044200 22.002-3-11.4 RECEIVER'S STUB Freedom Town of: Pay By: 01/31/2017 **Bank Code** 0.00 256.39 256.39 School: Yorkshire/pioneer 02/28/2017 2.56 256.39 258.95 Property Address: 10032 Maple Grove Rd TOTAL TAXES DUE 03/31/2017 5.13 256.39 261.52 \$256.39

Stifter Lorenz 1675 Siloam Rd Delevan, NY 14042



* For Fiscal Year 01/01/2017 to 12/31/2017

* Warrant Date 01/01/2017

Bill No. Sequence No.

001181 1204

Page No. 1 of 1

MAKE CHECKS PAYABLE TO:

Freedom Tax Collector 1188 Eagle Street POB 89 Sandusky, NY 14133

716-492-0961 ext 1

TO PAY IN PERSON

Sat 9:00AM - Noon

1188 Eagle St Mon 9:00AM-1PM Wed noon-3PM (Jan only) Thurs 12-3PM (Jan only) & 6-8 Fri 9:00AM-1PM

Stifter Lorenz-Caroline 1675 Siloam Rd Delevan, NY 14042

SWIS S/B/L ADDRESS & LEGAL DESCRIPTION & CK DIGIT

22.002-3-11.1 044200 Address: 1675 Siloam Rd Town of: Freedom

Yorkshire/pioneer School:

NYS Tax & Finance School District Code: 280 - Res Multiple Roll Sect. 1

Parcel Acreage: 52.00

206,800

100.00

206,800

Account No.

Bank Code

CNTY 21,300,484 **Estimated State Aid:**

TOWN 92,000

PROPERTY TAXPAYER'S BILL OF RIGHTS

The Total Assessed Value of this property is:

The Uniform Percentage of Value used to establish assessments in your municipality was: The assessor estimates the Full Market Value of this property as of July 1, 2015 was:

If you feel your assessment is too high, you have the right to seek a reduction in the future. For further information, please talk to your assessor or go to www.cattco.org/real_property. Please note that the period for filing complaints on the above assessment has passed.

Value Tax Purpose Full Value Estimate Value Exemption Exemption Tax Purpose Full Value Estimate

PROPERTY TAXE Taxing Purpose	<u>SS</u>	Total Tax Levy	% Change From <u>Prior Year</u>	Taxable Assessed Value or Units	Rates per \$1000 or per Unit	Tax Amount
County Tax - 2017		54,596,538	2.2	206,800.00	12.854959	2,658.41
Town Tax - 2017		486,474	0.5	206,800.00	4.152014	858.64
Famersville Fire	TOTAL	18,920	-6.8	206,800.00	.922197	190.71
If 65 or over, and this is your primary residence, you may be						
eligible for a Sr. Citi	zen exemption	You must apply by 3/1				

Property description(s): 01 06 04 2 Trailers

For more information, call your assessor at 716/492-0961

PENALTI SCHEDULE	r enaity/interest	Amount	Total Due
Due By: 01/31/2017	0.00	3,707.76	3,707.76
02/28/2017	37.08	3,707.76	3,744.84
03/31/2017	74.16	3,707.76	3,781.92

TOTAL TAXES DUE

\$3,707.76

Apply For Third Party Notification By: 12/15/2017

CHECK BOX [] AND RETURN ENTIRE BILL FOR RECEIPT

Bill No. 001181 2017 TOWN & COUNTY TAXES 044200 22.002-3-11.1 RECEIVER'S STUB Town of: Freedom Pay By: 01/31/2017 **Bank Code** 0.00 3,707,76 3,707.76 School: Yorkshire/pioneer 02/28/2017 37.08 3,707.76 3,744.84 Property Address: 1675 Siloam Rd TOTAL TAXES DUE 03/31/2017 74.16 3,707.76 3,781.92 \$3,707.76

Stifter Lorenz-Caroline 1675 Siloam Rd Delevan, NY 14042



* For Fiscal Year 01/01/2017 to 12/31/2017

* Warrant Date 01/01/2017

Bill No. Sequence No.

Page No.

001182

1205 1 of 1

Roll Sect. 1

MAKE CHECKS PAYABLE TO:

Freedom Tax Collector 1188 Eagle Street POB 89 Sandusky, NY 14133

716-492-0961 ext 1

TO PAY IN PERSON

1188 Eagle St Mon 9:00AM-1PM Wed noon-3PM (Jan only) Thurs 12-3PM (Jan only) & 6-8

Fri 9:00AM-1PM Sat 9:00AM - Noon

Stiles Christopher D Stiles Bridget N 11906 North Rd Freedom, NY 14065

SWIS S/B/L ADDRESS & LEGAL DESCRIPTION & CK DIGIT

6.004-1-4.25 044200 Address: 11906 North Rd Town of: Freedom

School: Yorkshire/pioneer

NYS Tax & Finance School District Code:

134,700

100.00

134,700

210 - 1 Family Res Parcel Acreage: 4.90 Account No. 1276 **Bank Code** 017

Estimated State Aid:

CNTY 21,300,484

TOWN 92,000

PROPERTY TAXPAYER'S BILL OF RIGHTS

The Total Assessed Value of this property is:

The Uniform Percentage of Value used to establish assessments in your municipality was: The assessor estimates the Full Market Value of this property as of July 1, 2015 was:

If you feel your assessment is too high, you have the right to seek a reduction in the future. For further information, please talk to your assessor or go to www.cattco.org/real_property. Please note that the period for filing complaints on the above assessment has passed.

For more information, call your assessor at 716/492-0961

Value Tax Purpose Full Value Estimate Value Exemption Exemption Tax Purpose Full Value Estimate

PROPERTY TAX	<u>ES</u>		% Change From	Taxable Assessed Value or Units	Rates per \$1000	
Taxing Purpose		Total Tax Levy	Prior Year		or per Unit	Tax Amount
County Tax - 2017		54,596,538	2.2	134,700.00	12.854959	1,731.56
Town Tax - 2017		486,474	0.5	134,700.00	4.152014	559.28
Arcade Fire	TOTAL	45,669	-13.8	134,700.00	.542396	73.06
If 65 or over, and this is your primary residence, you may be						
eligible for a Sr. Cit	tizen exemption.	You must apply by 3/1.				

Property description(s): 16 06 03

Ff 174.00

PENALTY SCHEDULE	Penalty/Interest	Amount	Total Due	
Due By: 01/31/2017	0.00	2,363.90	2,363.90	
02/28/2017	23.64	2,363.90	2,387.54	
03/31/2017	47.28	2,363.90	2,411.18	

TOTAL TAXES DUE

47.28

\$2,363.90

001182

\$2,363.90

Apply For Third Party Notification By: 12/15/2017

2,411.18

CHECK BOX [] AND RETURN ENTIRE BILL FOR RECEIPT

Bill No. 2017 TOWN & COUNTY TAXES 044200 6.004-1-4.25 RECEIVER'S STUB Town of: Freedom Pay By: 01/31/2017 Bank Code 017 0.00 2,363,90 2,363,90 School: Yorkshire/pioneer 02/28/2017 23.64 2,363.90 2,387.54 Property Address: TOTAL TAXES DUE 11906 North Rd

03/31/2017

Stiles Christopher D Stiles Bridget N 11906 North Rd Freedom, NY 14065



2,363.90

* For Fiscal Year 01/01/2017 to 12/31/2017

* Warrant Date 01/01/2017

Bill No. Sequence No.

001183

1206

Page No. 1 of 1

MAKE CHECKS PAYABLE TO:

Freedom Tax Collector 1188 Eagle Street POB 89 Sandusky, NY 14133

716-492-0961 ext 1

TO PAY IN PERSON

Sat 9:00AM - Noon

1188 Eagle St Mon 9:00AM-1PM Wed noon-3PM (Jan only) Thurs 12-3PM (Jan only) & 6-8 Fri 9:00AM-1PM

Stiles Sharon A Esposito Rodney 1384 Eagle St Arcade, NY 14009 SWIS S/B/L ADDRESS & LEGAL DESCRIPTION & CK DIGIT

14.005-1-42 044200 Address: 1380 Eagle St Town of: Freedom

School: Yorkshire/pioneer

NYS Tax & Finance School District Code: 280 - Res Multiple Roll Sect. 1

Parcel Dimensions: 165.00 X 90.00

Account No.

Bank Code

Estimated State Aid:

CNTY 21,300,484

TOWN 92,000

PROPERTY TAXPAYER'S BILL OF RIGHTS The Total Assessed Value of this property is:

75,300 The Uniform Percentage of Value used to establish assessments in your municipality was: 100.00 The assessor estimates the Full Market Value of this property as of July 1, 2015 was: 75,300

If you feel your assessment is too high, you have the right to seek a reduction in the future. For further information, please talk to your assessor or go to www.cattco.org/real_property. Please note that the period for filing complaints on the above assessment has passed.

Value Tax Purpose Full Value Estimate Value Exemption Exemption Tax Purpose Full Value Estimate Vetcom Cts 18,825 CO/TOWN/SCH 18,825

PROPERTY TA	XES		% Change From	Taxable Assessed Value or Units	Rates per \$1000	
Taxing Purpose	2	Total Tax Levy	Prior Year		<u>or per Unit</u>	Tax Amount
County Tax - 201	17	54,596,538	2.2	56,475.00	12.854959	725.98
Town Tax - 2017	1	486,474	0.5	56,475.00	4.152014	234.48
Arcade Fire	TOTAL	45,669	-13.8	75,300.00	.542396	40.84
Light	TOTAL	2,500	0.0	75,300.00	.249813	18.81
TC 65	Late e					

If 65 or over, and this is your primary residence, you may be eligible for a Sr. Citizen exemption. You must apply by 3/1. For more information, call your assessor at 716/492-0961 Taxes from one or more prior levies remain due and owing. For payment information contact the County Treasurers

Office at 716/701-3296 or 716/938-2290.

CONTINUED FAILURE TO PAY ALL OF THE TAXES LEVIED AGAINST THE PROPERTY WILL RESULT IN THE LOSS OF YOUR PROPERTY.

Property description(s): 38 06 03

PE	NALIY SCHEDULE	renaity/interest	Amount	Total Due	TO
Du	e By: 01/31/2017	0.00	1,020.11	1,020.11	TO
	02/28/2017	10.20	1,020.11	1,030.31	
	03/31/2017	20.40	1,020.11	1,040.51	
	05/51/201/	20.40	1,020.11	1,040.51	

TAL TAXES DUE

\$1,020.11

001183

14.005-1-42

Apply For Third Party Notification By: 12/15/2017

CHECK BOX [] AND RETURN ENTIRE BILL FOR RECEIPT

RECEIVER'S STUB Freedom Town of: Pay By: 01/31/2017 0.00 1.020.11 School: Yorkshire/pioneer 02/28/2017 10.20 1,020.11 Property Address: 1380 Eagle St

Stiles Sharon A Esposito Rodney 1384 Eagle St Arcade, NY 14009

1.020.11 1,030.31 03/31/2017 20.40 1,020.11 1,040.51

2017 TOWN & COUNTY TAXES

Bank Code

044200

Bill No.

TOTAL TAXES DUE \$1,020.11

** Prior Taxes Due **



* For Fiscal Year 01/01/2017 to 12/31/2017

* Warrant Date 01/01/2017

Bill No. Sequence No.

Page No.

001184 1207

1 of 1

MAKE CHECKS PAYABLE TO:

Freedom Tax Collector 1188 Eagle Street POB 89 Sandusky, NY 14133

716-492-0961 ext 1

TO PAY IN PERSON

Sat 9:00AM - Noon

1188 Eagle St Mon 9:00AM-1PM Wed noon-3PM (Jan only) Thurs 12-3PM (Jan only) & 6-8 Fri 9:00AM-1PM

Stimley David Semrau Anne L JR 999 Bray Rd Arcade, NY 14009

SWIS S/B/L ADDRESS & LEGAL DESCRIPTION & CK DIGIT

6.003-4-3.1 044200 Address: 999 Bray Rd Town of: Freedom

School: Yorkshire/pioneer

NYS Tax & Finance School District Code:

210 - 1 Family Res Roll Sect. 1 **Parcel Dimensions:** 95.00 X 435.00

Account No.

Bank Code

Estimated State Aid:

110,200

100.00

CNTY 21,300,484

TOWN 92,000

PROPERTY TAXPAYER'S BILL OF RIGHTS

The Total Assessed Value of this property is:

The Uniform Percentage of Value used to establish assessments in your municipality was:

The assessor estimates the Full Market Value of this property as of July 1, 2015 was: 110,200 If you feel your assessment is too high, you have the right to seek a reduction in the future. For further information, please talk to your assessor or go to www.cattco.org/real_property. Please note that the period for filing complaints

on the above assessment has passed.

For more information, call your assessor at 716/492-0961

Value Tax Purpose Full Value Estimate Value Exemption Exemption Tax Purpose Full Value Estimate

PROPERTY TAXES <u>Taxing Purpose</u>		Total Tax Levy	% Change From <u>Prior Year</u>	Taxable Assessed Value or Units	Rates per \$1000 or per Unit	Tax Amount
County Tax - 2017		54,596,538	2.2	110,200.00	12.854959	1,416.62
Town Tax - 2017		486,474	0.5	110,200.00	4.152014	457.55
Arcade Fire	TOTAL	45,669	-13.8	110,200.00	.542396	59.77
If 65 or over, and this is your primary residence, you may be						
eligible for a Sr. Citizen exemption. You must apply by 3/1.						

Roger Abell Sub Div Property description(s): 32 06 03

933.94
953.28
972.62
ç

TOTAL TAXES DUE

\$1,933.94

Apply For Third Party Notification By: 12/15/2017

CHECK BOX [] AND RETURN ENTIRE BILL FOR RECEIPT

Bill No. 001184 2017 TOWN & COUNTY TAXES 044200 RECEIVER'S STUB 6.003-4-3.1 Town of: Freedom Pay By: 01/31/2017 **Bank Code** 0.00 1.933.94 1.933.94 School: Yorkshire/pioneer 02/28/2017 19.34 1,933.94 1,953.28 Property Address: 999 Bray Rd TOTAL TAXES DUE 03/31/2017 38.68 1,933.94 1,972.62 \$1,933.94

Stimley David Semrau Anne L JR 999 Brav Rd Arcade, NY 14009



* For Fiscal Year 01/01/2017 to 12/31/2017

* Warrant Date 01/01/2017

Bill No. Sequence No.

001185

Page No.

1208 1 of 1

MAKE CHECKS PAYABLE TO:

Freedom Tax Collector 1188 Eagle Street POB 89 Sandusky, NY 14133

716-492-0961 ext 1

TO PAY IN PERSON

1188 Eagle St Mon 9:00AM-1PM Wed noon-3PM (Jan only) Thurs 12-3PM (Jan only) & 6-8 Fri 9:00AM-1PM

Sat 9:00AM - Noon

Stone Elizabeth W 255 Parkside Ave Buffalo, NY 14214

SWIS S/B/L ADDRESS & LEGAL DESCRIPTION & CK DIGIT

6.004-1-29 044200

Address: 11700 Scotch Rd

Town of: Freedom

School: Yorkshire/pioneer

NYS Tax & Finance School District Code:

55,000

100.00

55,000

260 - Seasonal res Roll Sect. 1 **Parcel Dimensions:** 200.00 X 390.00

Account No.

Bank Code

Estimated State Aid:

CNTY 21,300,484

TOWN 92,000

PROPERTY TAXPAYER'S BILL OF RIGHTS

The Total Assessed Value of this property is:

The Uniform Percentage of Value used to establish assessments in your municipality was: The assessor estimates the Full Market Value of this property as of July 1, 2015 was:

If you feel your assessment is too high, you have the right to seek a reduction in the future. For further information, please talk to your assessor or go to www.cattco.org/real_property. Please note that the period for filing complaints on the above assessment has passed.

Value Tax Purpose Full Value Estimate Value Exemption Exemption Tax Purpose Full Value Estimate

PROPERTY TAX Taxing Purpose		Total Tax Levy	% Change From <u>Prior Year</u>	Taxable Assessed Value or Units	Rates per \$1000 or per Unit	<u>Tax Amount</u>
County Tax - 2017	7	54,596,538	2.2	55,000.00	12.854959	707.02
Town Tax - 2017		486,474	0.5	55,000.00	4.152014	228.36
Arcade Fire	TOTAL	45,669	-13.8	55,000.00	.542396	29.83
If 65 or over, and this is your primary residence, you may be						
eligible for a Sr. C	itizen exemption	You must apply by 3/1				

Property description(s): 07 06 03 Blooming Hill Sd Lot 47

For more information, call your assessor at 716/492-0961

PENALTY SCHEDULE	Penalty/Interest	Amount	Total Due	
Due By: 01/31/2017	0.00	965.21	965.21	
02/28/2017	9.65	965.21	974.86	
03/31/2017	19.30	965.21	984.51	

TOTAL TAXES DUE

19.30

\$965.21

001185

\$965.21

6.004-1-29

Apply For Third Party Notification By: 12/15/2017

984.51

CHECK BOX [] AND RETURN ENTIRE BILL FOR RECEIPT

Bill No. 2017 TOWN & COUNTY TAXES 044200 RECEIVER'S STUB Town of: Freedom Pay By: 01/31/2017 **Bank Code** 0.00 965.21 965.21 School: Yorkshire/pioneer 02/28/2017 9.65 965.21 974.86 Property Address: 11700 Scotch Rd TOTAL TAXES DUE

03/31/2017

Stone Elizabeth W 255 Parkside Ave Buffalo, NY 14214



965.21

* For Fiscal Year 01/01/2017 to 12/31/2017

* Warrant Date 01/01/2017

Bill No. Sequence No.

001186

Page No.

1209 1 of 1

MAKE CHECKS PAYABLE TO:

Freedom Tax Collector 1188 Eagle Street POB 89 Sandusky, NY 14133

716-492-0961 ext 1

TO PAY IN PERSON

Sat 9:00AM - Noon

1188 Eagle St Mon 9:00AM-1PM Wed noon-3PM (Jan only) Thurs 12-3PM (Jan only) & 6-8 Fri 9:00AM-1PM

Storms Gordon A Storms Karen 994 Eagle St

Arcade, NY 14009-9402

SWIS S/B/L ADDRESS & LEGAL DESCRIPTION & CK DIGIT

6.003-5-17.1 044200 Address: 994 Eagle St Town of: Freedom

School: Yorkshire/pioneer

NYS Tax & Finance School District Code: Roll Sect. 1

280 - Res Multiple Parcel Acreage: 144.87

243,500

100.00

243,500

Account No. 0567

Bank Code

Estimated State Aid:

CNTY 21,300,484

TOWN 92,000

PROPERTY TAXPAYER'S BILL OF RIGHTS

The Total Assessed Value of this property is: The Uniform Percentage of Value used to establish assessments in your municipality was: The assessor estimates the Full Market Value of this property as of July 1, 2015 was:

If you feel your assessment is too high, you have the right to seek a reduction in the future. For further information, please talk to your assessor or go to www.cattco.org/real_property. Please note that the period for filing complaints

on the above assessment has passed.

Value Tax Purpose Full Value Estimate Value Exemption Exemption Tax Purpose Full Value Estimate

PROPERTY TAXE	<u>ES</u>		% Change From	Taxable Assessed Value or Units	Rates per \$1000	
Taxing Purpose		Total Tax Levy	Prior Year		or per Unit	Tax Amount
County Tax - 2017		54,596,538	2.2	243,500.00	12.854959	3,130.18
Town Tax - 2017		486,474	0.5	243,500.00	4.152014	1,011.02
Arcade Fire	TOTAL	45,669	-13.8	243,500.00	.542396	132.07
If 65 or over, and this is your primary residence, you may be						
eligible for a Sr. Citizen exemption. You must apply by 3/1.						
For more information, call your assessor at 716/492-0961						

Property description(s): 31 06 03

Penaity/Interest	<u>Amount</u>	<u> 1 otai Due</u>
0.00	4,273.27	4,273.27
42.73	4,273.27	4,316.00
85.47	4,273.27	4,358.74
	42.73	0.00 4,273.27 42.73 4,273.27

TOTAL TAXES DUE

\$4,273.27

Apply For Third Party Notification By: 12/15/2017

CHECK BOX [] AND RETURN ENTIRE BILL FOR RECEIPT

Bill No. 001186 2017 TOWN & COUNTY TAXES 044200 6.003-5-17.1 RECEIVER'S STUB Freedom Town of: Pay By: 01/31/2017 **Bank Code** 0.00 4,273,27 4,273,27 School: Yorkshire/pioneer 02/28/2017 42.73 4,273.27 4,316.00 Property Address: 994 Eagle St TOTAL TAXES DUE 03/31/2017 85.47 4,358.74 4.273.27 \$4,273.27

Storms Gordon A Storms Karen 994 Eagle St

Arcade, NY 14009-9402



* For Fiscal Year 01/01/2017 to 12/31/2017

* Warrant Date 01/01/2017

Bill No. Sequence No.

46.20

001187 1210

Page No. 1210

MAKE CHECKS PAYABLE TO:

Freedom Tax Collector 1188 Eagle Street POB 89 Sandusky, NY 14133

716-492-0961 ext 1

TO PAY IN PERSON

1188 Eagle St Mon 9:00AM-1PM Wed noon-3PM (Jan only) Thurs 12-3PM (Jan only) & 6-8 Fri 9:00AM-1PM

Fri 9:00AM-1PM Sat 9:00AM - Noon

Stratton Barry Stratton Darlene L 7 Cathedral Ct West Seneca, NY 14224

SWIS S/B/L ADDRESS & LEGAL DESCRIPTION & CK DIGIT

044200 6.004-1-43.1 Address: 11763 North Rd **Town of:** Freedom

School: Yorkshire/pioneer

NYS Tax & Finance School District Code:

91,500

100.00

91,500

270 - Mfg housing Roll Sect. 1

Parcel Acreage:

Account No. 0006

Bank Code

Estimated State Aid:

CNTY 21,300,484

TOWN 92,000

PROPERTY TAXPAYER'S BILL OF RIGHTS

The Total Assessed Value of this property is:

For more information, call your assessor at 716/492-0961

The Uniform Percentage of Value used to establish assessments in your municipality was:

The assessor estimates the Full Market Value of this property as of July 1, 2015 was:

If you feel your assessment is too high, you have the right to seek a reduction in the future. For further information, please talk to your assessor or go to www.cattco.org/real_property. Please note that the period for filing complaints on the above assessment has passed.

Exemption Value Tax Purpose Full Value Estimate Exemption Value Tax Purpose Full Value Estimate

PROPERTY TAX Taxing Purpose	<u>ES</u>	Total Tax Levy	% Change From <u>Prior Year</u>	Taxable Assessed Value or Units	Rates per \$1000 or per Unit	Tax Amount
County Tax - 2017		54,596,538	2.2	91,500.00	12.854959	1,176.23
Town Tax - 2017		486,474	0.5	91,500.00	4.152014	379.91
Arcade Fire	TOTAL	45,669	-13.8	91,500.00	.542396	49.63
If 65 or over, and this is your primary residence, you may be						
eligible for a Sr. Citizen exemption. You must apply by 3/1.						

Property description(s): 15/16 06 03

PENALTY SCHEDULE	Penaity/Interest	<u>Amount</u>	Total Due
Due By: 01/31/2017	0.00	1,605.77	1,605.77
02/28/2017	16.06	1,605.77	1,621.83
03/31/2017	32.12	1,605.77	1,637.89

TOTAL TAXES DUE

\$1,605.77

Apply For Third Party Notification By: 12/15/2017

Taxes paid by _____CA CH

CHECK BOX [] AND RETURN ENTIRE BILL FOR RECEIPT

Bill No. 001187 2017 TOWN & COUNTY TAXES 044200 6.004-1-43.1 RECEIVER'S STUB Town of: Freedom Pay By: 01/31/2017 **Bank Code** 0.00 1,605.77 1,605.77 School: Yorkshire/pioneer 02/28/2017 16.06 1,605.77 1,621.83 Property Address: 11763 North Rd TOTAL TAXES DUE 1,637.89 03/31/2017 32.12 1,605.77 \$1,605.77

Stratton Barry Stratton Darlene L 7 Cathedral Ct West Seneca, NY 14224



* For Fiscal Year 01/01/2017 to 12/31/2017

* Warrant Date 01/01/2017

Bill No. Sequence No.

001188

Page No. 12

1211 1 of 1

MAKE CHECKS PAYABLE TO:

Freedom Tax Collector 1188 Eagle Street POB 89 Sandusky, NY 14133

716-492-0961 ext 1

TO PAY IN PERSON

1188 Eagle St Mon 9:00AM-1PM Wed noon-3PM (Jan only) Thurs 12-3PM (Jan only) & 6-8 Fri 9:00AM-1PM

Fri 9:00AM-1PM Sat 9:00AM - Noon

Stromecki Daniel Kanner Nichole 1758 Edmunds Rd Freedom, NY 14065

SWIS S/B/L ADDRESS & LEGAL DESCRIPTION & CK DIGIT

044200 14.003-1-38.1 Address: 1758 Edmunds Rd

Town of: Freedom

School: Yorkshire/pioneer

NYS Tax & Finance School District Code:

123,500

100.00

123,500

210 - 1 Family Res Roll Sect. 1

Parcel Acreage: 4.80

Account No. 1089

Bank Code

Estimated State Aid:

CNTY 21,300,484

TOWN 92,000

PROPERTY TAXPAYER'S BILL OF RIGHTS

The Total Assessed Value of this property is:

The Uniform Percentage of Value used to establish assessments in your municipality was: The assessor estimates the Full Market Value of this property as of July 1, 2015 was:

If you feel your assessment is too high, you have the right to seek a reduction in the future. For further information, please talk to your assessor or go to www.cattco.org/real_property. Please note that the period for filing complaints on the above assessment has passed.

Exemption Value Tax Purpose Full Value Estimate Exemption Value Tax Purpose Full Value Estimate

PROPERTY TAXES		% Change From	Taxable Assessed Value or Units	Rates per \$1000	
Taxing Purpose	Total Tax Levy	Prior Year		or per Unit	Tax Amount
County Tax - 2017	54,596,538	2.2	123,500.00	12.854959	1,587.59
Town Tax - 2017	486,474	0.5	123,500.00	4.152014	512.77
Arcade Fire TOTAL	45,669	-13.8	123,500.00	.542396	66.99
If 65 or over, and this is your prim	nary residence, you may be				
eligible for a Sr. Citizen exemption	n. You must apply by 3/1.				
For more information, call your as	sessor at 716/492-0961				

Property description(s): 04/05 06 04

Penalty/Interest	<u>Amount</u>	Total Due
0.00	2,167.35	2,167.35
21.67	2,167.35	2,189.02
43.35	2,167.35	2,210.70
	0.00 21.67	0.00 2,167.35 21.67 2,167.35

TOTAL TAXES DUE

\$2,167.35

Apply For Third Party Notification By: 12/15/2017

Taxes paid by _____CA CH

CHECK BOX [] AND RETURN ENTIRE BILL FOR RECEIPT

Bill No. 001188 2017 TOWN & COUNTY TAXES 044200 14.003-1-38.1 RECEIVER'S STUB Town of: Freedom Pay By: 01/31/2017 **Bank Code** 0.00 2.167.35 2.167.35 School: Yorkshire/pioneer 02/28/2017 21.67 2,167.35 2,189.02 Property Address: 1758 Edmunds Rd TOTAL TAXES DUE 03/31/2017 2,167.35 2,210.70 43.35 \$2,167.35

Stromecki Daniel Kanner Nichole 1758 Edmunds Rd Freedom, NY 14065



* For Fiscal Year 01/01/2017 to 12/31/2017

* Warrant Date 01/01/2017

Bill No. Sequence No. Page No.

001189

1212 1 of 1

MAKE CHECKS PAYABLE TO:

Freedom Tax Collector 1188 Eagle Street POB 89 Sandusky, NY 14133

716-492-0961 ext 1

TO PAY IN PERSON

Sat 9:00AM - Noon

1188 Eagle St Mon 9:00AM-1PM Wed noon-3PM (Jan only) Thurs 12-3PM (Jan only) & 6-8 Fri 9:00AM-1PM

Stromecki Mark Jr 1591 Green Rd Freedom, NY 14065

SWIS S/B/L ADDRESS & LEGAL DESCRIPTION & CK DIGIT

14.001-1-5.5 044200 Address: 1591 Green Rd Town of: Freedom

Yorkshire/pioneer School:

NYS Tax & Finance School District Code:

49,000

100.00

49,000

210 - 1 Family Res Roll Sect. 1 Parcel Acreage: 5.00

Account No.

Bank Code

Estimated State Aid:

CNTY 21,300,484

TOWN 92,000

PROPERTY TAXPAYER'S BILL OF RIGHTS

The Total Assessed Value of this property is:

The Uniform Percentage of Value used to establish assessments in your municipality was: The assessor estimates the Full Market Value of this property as of July 1, 2015 was:

If you feel your assessment is too high, you have the right to seek a reduction in the future. For further information, please talk to your assessor or go to www.cattco.org/real_property. Please note that the period for filing complaints on the above assessment has passed.

For more information, call your assessor at 716/492-0961

Value Tax Purpose Full Value Estimate Value Exemption Exemption Tax Purpose Full Value Estimate

PROPERTY TAX	<u>ES</u>		% Change From	Taxable Assessed Value or Units	Rates per \$1000	
Taxing Purpose		Total Tax Levy	Prior Year		or per Unit	Tax Amount
County Tax - 2017		54,596,538	2.2	49,000.00	12.854959	629.89
Town Tax - 2017		486,474	0.5	49,000.00	4.152014	203.45
School Relevy						290.02
Arcade Fire	TOTAL	45,669	-13.8	49,000.00	.542396	26.58
If 65 or over, and this is your primary residence, you may be						
eligible for a Sr. Citizen exemption. You must apply by 3/1.						

Property description(s): 06 06 03

PENALTY SCHEDULE	Penalty/Interest	<u>Amount</u>	Total Due
Due By: 01/31/2017	0.00	1,149.94	1,149.94
02/28/2017	11.50	1,149.94	1,161.44
03/31/2017	23.00	1,149.94	1,172.94

TOTAL TAXES DUE

\$1,149.94

Apply For Third Party Notification By: 12/15/2017

CHECK BOX [] AND RETURN ENTIRE BILL FOR RECEIPT

Bill No. 001189 2017 TOWN & COUNTY TAXES 044200 14.001-1-5.5 RECEIVER'S STUB Town of: Freedom Pay By: 01/31/2017 **Bank Code** 0.00 1.149.94 1.149.94 School: Yorkshire/pioneer 02/28/2017 11.50 1,149.94 1,161.44 Property Address: 1591 Green Rd TOTAL TAXES DUE 1,149.94 03/31/2017 1,172.94 23.00 \$1,149.94

Stromecki Mark Jr 1591 Green Rd Freedom, NY 14065



* For Fiscal Year 01/01/2017 to 12/31/2017

* Warrant Date 01/01/2017

Bill No. Sequence No.

001190

Page No.

1213 1 of 1

MAKE CHECKS PAYABLE TO:

Freedom Tax Collector 1188 Eagle Street POB 89 Sandusky, NY 14133

716-492-0961 ext 1

TO PAY IN PERSON

1188 Eagle St Mon 9:00AM-1PM Wed noon-3PM (Jan only) Thurs 12-3PM (Jan only) & 6-8 Fri 9:00AM-1PM

Sat 9:00AM - Noon

Stromecki Robert PO Box 45 Freedom, NY 14065

SWIS S/B/L ADDRESS & LEGAL DESCRIPTION & CK DIGIT

14.004-1-18.2 044200

Address: E County Line Rd

Town of: Freedom School: Cuba-Rush Cent

NYS Tax & Finance School District Code:

322 - Rural vac>10 Roll Sect. 1 61.50

Parcel Acreage: Account No.

Bank Code

CNTY 21,300,484 **Estimated State Aid:**

53,800

100.00

53,800

TOWN 92,000

PROPERTY TAXPAYER'S BILL OF RIGHTS

The Total Assessed Value of this property is:

The Uniform Percentage of Value used to establish assessments in your municipality was: The assessor estimates the Full Market Value of this property as of July 1, 2015 was:

If you feel your assessment is too high, you have the right to seek a reduction in the future. For further information, please talk to your assessor or go to www.cattco.org/real_property. Please note that the period for filing complaints on the above assessment has passed.

Value Tax Purpose Full Value Estimate Value Exemption Exemption Tax Purpose Full Value Estimate

PROPERTY TAXI	ES		% Change From	Taxable Assessed Value or Units	Rates per \$1000	
Taxing Purpose		Total Tax Levy	Prior Year	Tunusci i zisesseu Vuitue or einius	or per Unit	Tax Amount
County Tax - 2017		54,596,538	2.2	53,800.00	12.854959	691.60
Town Tax - 2017		486,474	0.5	53,800.00	4.152014	223.38
Arcade Fire	TOTAL	45,669	-13.8	53,800.00	.542396	29.18
If 65 or over, and this is your primary residence, you may be						
eligible for a Sr. Citizen exemption. You must apply by 3/1.						
For more information, call your assessor at 716/492-0961						

Property description(s): 03 06 03

PENALTY SCHEDULE	Penaity/Interest	<u>Amount</u>	<u> 1 otai Due</u>
Due By: 01/31/2017	0.00	944.16	944.16
02/28/2017	9.44	944.16	953.60
03/31/2017	18.88	944.16	963.04

TOTAL TAXES DUE

\$944.16

Apply For Third Party Notification By: 12/15/2017

CHECK BOX [] AND RETURN ENTIRE BILL FOR RECEIPT

Bill No. 001190 2017 TOWN & COUNTY TAXES 044200 14.004-1-18.2 RECEIVER'S STUB Freedom Town of: Pay By: 01/31/2017 **Bank Code** 0.00 944.16 944.16 School: Cuba-Rush Cent 02/28/2017 9.44 944.16 953.60 Property Address: E County Line Rd TOTAL TAXES DUE 03/31/2017 18.88 944.16 963.04 \$944.16

Stromecki Robert PO Box 45 Freedom, NY 14065



* For Fiscal Year 01/01/2017 to 12/31/2017

* Warrant Date 01/01/2017

Bill No. Sequence No.

001191 1214

Page No.

1 of 1

MAKE CHECKS PAYABLE TO:

Freedom Tax Collector 1188 Eagle Street POB 89 Sandusky, NY 14133

716-492-0961 ext 1

Exemption

TO PAY IN PERSON

1188 Eagle St Mon 9:00AM-1PM Wed noon-3PM (Jan only) Thurs 12-3PM (Jan only) & 6-8 Fri 9:00AM-1PM

Sat 9:00AM - Noon

Stromecki Robert PO Box 45 Freedom, NY 14065 NYS Tax & Finance School District Code:

Freedom

14.004-1-18.9

Cuba-Rush Cent

210 - 1 Family Res Roll Sect. 1 Parcel Acreage: 5.35

SWIS S/B/L ADDRESS & LEGAL DESCRIPTION & CK DIGIT

10681 E County Line Rd

Account No.

Bank Code

044200

Address:

Town of:

School:

Estimated State Aid:

227,300

100.00

227,300

CNTY 21,300,484 TOWN 92,000

PROPERTY TAXPAYER'S BILL OF RIGHTS

The Total Assessed Value of this property is:

Value

The Uniform Percentage of Value used to establish assessments in your municipality was: The assessor estimates the Full Market Value of this property as of July 1, 2015 was:

If you feel your assessment is too high, you have the right to seek a reduction in the future. For further information, please talk to your assessor or go to www.cattco.org/real_property. Please note that the period for filing complaints

Full Value Estimate

on the above assessment has passed.

Tax Purpose

Value Exemption Tax Purpose Full Value Estimate

PROPERTY TAXI	<u>ES</u>		% Change From	Taxable Assessed Value or Units	Rates per \$1000	
Taxing Purpose		Total Tax Levy	Prior Year		or per Unit	Tax Amount
County Tax - 2017		54,596,538	2.2	227,300.00	12.854959	2,921.93
Town Tax - 2017		486,474	0.5	227,300.00	4.152014	943.75
Arcade Fire	TOTAL	45,669	-13.8	227,300.00	.542396	123.29
If 65 or over, and th	is is your prima	ry residence, you may be				
eligible for a Sr. Cit	izen exemption.	You must apply by 3/1.				

Freedom

Cuba-Rush Cent

10681 E County Line Rd

For more information, call your assessor at 716/492-0961

Property description(s): 03 06 03

PENALTY SCHEDULE	Penaity/Interest	<u>Amount</u>	Total Due
Due By: 01/31/2017	0.00	3,988.97	3,988.97
02/28/2017	39.89	3,988.97	4,028.86
03/31/2017	79.78	3,988.97	4,068.75

TOTAL TAXES DUE

\$3,988.97

Apply For Third Party Notification By: 12/15/2017

3.988.97

4,028.86

4,068.75

CHECK BOX [] AND RETURN ENTIRE BILL FOR RECEIPT

2017 TOWN & COUNTY TAXES RECEIVER'S STUB

Pay By: 01/31/2017

03/31/2017

0.00 02/28/2017

3,988,97 39.89 3,988.97 79.78 3,988.97

Bill No. 001191 044200 14.004-1-18.9

Bank Code

TOTAL TAXES DUE

\$3,988.97

Stromecki Robert PO Box 45 Freedom, NY 14065

Town of:

School:

Property Address:



* For Fiscal Year 01/01/2017 to 12/31/2017

* Warrant Date 01/01/2017

Bill No. Sequence No.

2.60

001192 1215

Page No.

1 of 1

MAKE CHECKS PAYABLE TO:

Freedom Tax Collector 1188 Eagle Street POB 89 Sandusky, NY 14133

716-492-0961 ext 1

TO PAY IN PERSON

1188 Eagle St Mon 9:00AM-1PM Wed noon-3PM (Jan only) Thurs 12-3PM (Jan only) & 6-8

Fri 9:00AM-1PM Sat 9:00AM - Noon

Stutzman Delrov

Stutzman Julia Ě 11239 Marble Springs Rd Delevan, NY 14042

SWIS S/B/L ADDRESS & LEGAL DESCRIPTION & CK DIGIT

13.002-1-23 044200

Address: 11239 Marble Springs Rd

Town of: Freedom

School: Yorkshire/pioneer

NYS Tax & Finance School District Code:

79,000

100.00

79,000

210 - 1 Family Res Roll Sect. 1

Parcel Acreage:

Account No.

Estimated State Aid:

Bank Code

CNTY 21,300,484

TOWN 92,000

PROPERTY TAXPAYER'S BILL OF RIGHTS

The Total Assessed Value of this property is:

For more information, call your assessor at 716/492-0961

The Uniform Percentage of Value used to establish assessments in your municipality was:

The assessor estimates the Full Market Value of this property as of July 1, 2015 was:

If you feel your assessment is too high, you have the right to seek a reduction in the future. For further information, please talk to your assessor or go to www.cattco.org/real_property. Please note that the period for filing complaints on the above assessment has passed.

Value Tax Purpose Full Value Estimate Value Exemption Exemption Tax Purpose Full Value Estimate

PROPERTY TAXI	E <u>S</u>		% Change From	Taxable Assessed Value or Units	Rates per \$1000	
Taxing Purpose		Total Tax Levy	Prior Year		or per Unit	Tax Amount
County Tax - 2017		54,596,538	2.2	79,000.00	12.854959	1,015.54
Town Tax - 2017		486,474	0.5	79,000.00	4.152014	328.01
Delevan Fire	TOTAL	10,000	0.0	79,000.00	.422232	33.36
If 65 or over, and th	is is your prima	ry residence, you may be				
eligible for a Sr. Cit	izen exemption.	You must apply by 3/1.				

Property description(s): 29 06 04

Penalty/Interest	<u>Amount</u>	Total Due
0.00	1,376.91	1,376.91
13.77	1,376.91	1,390.68
27.54	1,376.91	1,404.45
	13.77	0.00 1,376.91 13.77 1,376.91

TOTAL TAXES DUE

\$1,376.91

Apply For Third Party Notification By: 12/15/2017

CHECK BOX [] AND RETURN ENTIRE BILL FOR RECEIPT

Bill No. 001192 2017 TOWN & COUNTY TAXES 044200 RECEIVER'S STUB 13.002-1-23 Freedom Town of: Pay By: 01/31/2017 **Bank Code** 0.00 1.376.91 1.376.91 School: Yorkshire/pioneer 02/28/2017 13.77 1,376.91 1,390.68 Property Address: TOTAL TAXES DUE 11239 Marble Springs Rd 03/31/2017 27.54 1,376.91 1,404.45 \$1,376.91

Stutzman Delroy Stutzman Julia È 11239 Marble Springs Rd Delevan, NY 14042



* For Fiscal Year 01/01/2017 to 12/31/2017

* Warrant Date 01/01/2017

Bill No. Sequence No.

001193 1216

Page No.

1 of 1

MAKE CHECKS PAYABLE TO:

Freedom Tax Collector 1188 Eagle Street POB 89 Sandusky, NY 14133

716-492-0961 ext 1

TO PAY IN PERSON

1188 Eagle St Mon 9:00AM-1PM Wed noon-3PM (Jan only) Thurs 12-3PM (Jan only) & 6-8

Fri 9:00AM-1PM Sat 9:00AM - Noon

Stutzman Perry Stutzman Nancy J 121 Enola Ave Kenmore, NY 14217

SWIS S/B/L ADDRESS & LEGAL DESCRIPTION & CK DIGIT

6.004-1-4.18 044200 Address: 11785 North Rd Town of: Freedom

Yorkshire/pioneer School:

NYS Tax & Finance School District Code:

24,100

312 - Vac w/imprv Roll Sect. 1

Parcel Acreage: Account No.

Bank Code

CNTY 21,300,484 **Estimated State Aid:**

11.35

TOWN 92,000

PROPERTY TAXPAYER'S BILL OF RIGHTS

The Total Assessed Value of this property is:

The Uniform Percentage of Value used to establish assessments in your municipality was: 100.00 The assessor estimates the Full Market Value of this property as of July 1, 2015 was: 24,100

If you feel your assessment is too high, you have the right to seek a reduction in the future. For further information, please talk to your assessor or go to www.cattco.org/real_property. Please note that the period for filing complaints on the above assessment has passed.

Value Tax Purpose Full Value Estimate Value Exemption Exemption Tax Purpose Full Value Estimate

PROPERTY TAXES <u>Taxing Purpose</u>	Total Tax Levy	% Change From <u>Prior Year</u>	Taxable Assessed Value or Units	Rates per \$1000 or per Unit	Tax Amount
County Tax - 2017	54,596,538	2.2	24,100.00	12.854959	309.80
Town Tax - 2017	486,474	0.5	24,100.00	4.152014	100.06
School Relevy					358.20
Arcade Fire TOTAL	45,669	-13.8	24,100.00	.542396	13.07
If 65 or over, and this is your prim	nary residence, you may be				

eligible for a Sr. Citizen exemption. You must apply by 3/1. For more information, call your assessor at 716/492-0961 Taxes from one or more prior levies remain due and owing. For payment information contact the County Treasurers

Office at 716/701-3296 or 716/938-2290.

CONTINUED FAILURE TO PAY ALL OF THE TAXES LEVIED AGAINST THE

PROPERTY WILL RESULT IN THE LOSS OF YOUR PROPERTY.

Property description(s): 16 06 03

PENALTY SCHEDULE	Penalty/Interest	Amount	Total Due	TOTAT
Due By: 01/31/2017	0.00	781.13	781.13	TOTAL
02/28/2017	7.81	781.13	788.94	
03/31/2017	15.62	781.13	796.75	
02/28/2017	7.81	781.13	788.94	

TAXES DUE

\$781.13

001193

Apply For Third Party Notification By: 12/15/2017

CHECK BOX [] AND RETURN ENTIRE BILL FOR RECEIPT

RECEIVER'S STUB Town of: Freedom Pay By: 01/31/2017 0.00 781.13 781.13 School: Yorkshire/pioneer 02/28/2017 7.81 781.13 788.94 Property Address: 11785 North Rd

Stutzman Perry Stutzman Nancy J 121 Enola Ave Kenmore, NY 14217 03/31/2017 781.13 796.75 15.62

2017 TOWN & COUNTY TAXES

TOTAL TAXES DUE \$781.13

044200 6.004-1-4.18

** Prior Taxes Due **

Bill No.

Bank Code



* For Fiscal Year 01/01/2017 to 12/31/2017

* Warrant Date 01/01/2017

Bill No. Sequence No.

001194 1217

Page No.

1217 1 of 1

MAKE CHECKS PAYABLE TO:

Freedom Tax Collector 1188 Eagle Street POB 89 Sandusky, NY 14133

716-492-0961 ext 1

TO PAY IN PERSON

Sat 9:00AM - Noon

1188 Eagle St Mon 9:00AM-1PM Wed noon-3PM (Jan only) Thurs 12-3PM (Jan only) & 6-8 Fri 9:00AM-1PM

Sunny Mills Inc 36 N Main St Delevan, NY 14042

SWIS S/B/L ADDRESS & LEGAL DESCRIPTION & CK DIGIT

 044200
 22.002-1-12.1

 Address:
 Bixby Hill Rd

 Town of:
 Freedom

School: Yorkshire/pioneer

NYS Tax & Finance School District Code: 312 - Vac w/impry Roll Sect. 1

10,700

Parcel Dimensions: 76.00 X 253.00

Account No. 0492

Bank Code

Estimated State Aid:

CNTY 21,300,484

TOWN 92,000

PROPERTY TAXPAYER'S BILL OF RIGHTS

The Total Assessed Value of this property is:

The **Uniform Percentage of Value** used to establish assessments in your municipality was: 100.00

The assessor estimates the **Full Market Value** of this property **as of July 1, 2015 was:** 10,700

If you feel your assessment is too high, you have the right to seek a reduction in the future. For further information, please talk to your assessor or go to www.cattco.org/real_property. Please note that the period for filing complaints on the above assessment has passed.

Exemption Value Tax Purpose Full Value Estimate Exemption Value Tax Purpose Full Value Estimate

PROPERTY TAXE <u>Taxing Purpose</u>	<u>ES</u>	Total Tax Levy	% Change From <u>Prior Year</u>	Taxable Assessed Value or Units	Rates per \$1000 or per Unit	Tax Amount
County Tax - 2017		54,596,538	2.2	10,700.00	12.854959	137.55
Town Tax - 2017		486,474	0.5	10,700.00	4.152014	44.43
School Relevy						159.03
Delevan Fire	TOTAL	10,000	0.0	10,700.00	.422232	4.52
If 65 or over, and this is your primary residence, you may be						

If 65 or over, and this is your primary residence, you may be eligible for a Sr. Citizen exemption. You must apply by 3/1. For more information, call your assessor at 716/492-0961 Taxes from one or more prior levies remain due and owing. For payment information contact the County Treasurers

Office at 716/701-3296 or 716/938-2290.

CONTINUED FAILURE TO PAY ALL OF THE TAXES LEVIED AGAINST THE

PROPERTY WILL RESULT IN THE LOSS OF YOUR PROPERTY.

Property description(s): 18 06 04

Penaity/Interest	<u>Amount</u>	<u> 1 otai Due</u>
0.00	345.53	345.53
3.46	345.53	348.99
6.91	345.53	352.44
	0.00 3.46	0.00 345.53 3.46 345.53

TOTAL TAXES DUE

\$345.53

** Prior Taxes Due **

Apply For Third Party Notification By: 12/15/2017

Taxes paid by _____CA CF

CHECK BOX [] AND RETURN ENTIRE BILL FOR RECEIPT

Bill No. 001194 2017 TOWN & COUNTY TAXES 044200 22.002-1-12.1 RECEIVER'S STUB Freedom Town of: Pay By: 01/31/2017 **Bank Code** 0.00 345.53 345.53 School: Yorkshire/pioneer 02/28/2017 3.46 345.53 348.99 TOTAL TAXES DUE Property Address: Bixby Hill Rd 03/31/2017 6.91 345.53 352.44 \$345.53

Sunny Mills Inc 36 N Main St Delevan, NY 14042

* For Fiscal Year 01/01/2017 to 12/31/2017

* Warrant Date 01/01/2017

Bill No. Sequence No.

001195 1218

Page No.

1 of 1

MAKE CHECKS PAYABLE TO:

Freedom Tax Collector 1188 Eagle Street POB 89 Sandusky, NY 14133

716-492-0961 ext 1

TO PAY IN PERSON

1188 Eagle St Mon 9:00AM-1PM Wed noon-3PM (Jan only) Thurs 12-3PM (Jan only) & 6-8

Fri 9:00AM-1PM Sat 9:00AM - Noon

Swartzentruber Samuel J Swartzentruber Naomi 10232 Blue St Delevan, NY 14042

SWIS S/B/L ADDRESS & LEGAL DESCRIPTION & CK DIGIT

23.001-1-20.1 044200 Address: 10232 Blue St Town of: Freedom School:

Yorkshire/pioneer NYS Tax & Finance School District Code:

308,100

100.00

308,100

112 - Dairy farm Roll Sect. 1

Parcel Acreage: 112.60 0062

Account No.

Estimated State Aid:

Bank Code

CNTY 21,300,484

TOWN 92,000

PROPERTY TAXPAYER'S BILL OF RIGHTS

The Total Assessed Value of this property is:

The Uniform Percentage of Value used to establish assessments in your municipality was: The assessor estimates the Full Market Value of this property as of July 1, 2015 was:

If you feel your assessment is too high, you have the right to seek a reduction in the future. For further information, please talk to your assessor or go to www.cattco.org/real_property. Please note that the period for filing complaints on the above assessment has passed.

Value Tax Purpose Exemption Full Value Estimate Exemption Value Tax Purpose Full Value Estimate 8,600 CO/TOWN/SCH Ag Bldg 93,600 CO/TOWN/SCH 93,600 Ag Bldg 8,600 87,560 CO/TOWN/SCH 87,560 Ag Dist

PROPERTY TAXES Taxing Purpose	<u>S</u>	Total Tax Levy	% Change From <u>Prior Year</u>	Taxable Assessed Value or Units	Rates per \$1000 or per Unit	Tax Amount
County Tax - 2017		54,596,538	2.2	118,340.00	12.854959	1,521.26
Town Tax - 2017		486,474	0.5	118,340.00	4.152014	491.35
Famersville Fire	TOTAL	18,920	-6.8	308,100.00	.922197	284.13
If 65 or over, and this is your primary residence, you may be						
eligible for a Sr. Citizen exemption. You must apply by 3/1.						

MAY BE SUBJECT TO PAYMENT UNDER RPTL 483 UNTIL 2021

For more information, call your assessor at 716/492-0961

Property description(s): 33/34 06 03

Penalty/Interest	<u>Amount</u>	Total Due
0.00	2,296.74	2,296.74
22.97	2,296.74	2,319.71
45.93	2,296.74	2,342.67
	0.00 22.97	0.00 2,296.74 22.97 2,296.74

TOTAL TAXES DUE

\$2,296.74

Apply For Third Party Notification By: 12/15/2017

CHECK BOX [] AND RETURN ENTIRE BILL FOR RECEIPT

2017 TOWN & COUNTY TAXES RECEIVER'S STUB

Pay By: 01/31/2017 0.00 2,296,74 2,296,74 02/28/2017 22.97 2,296.74 03/31/2017 45.93 2,296.74

2,319.71 2,342.67 044200 23.001-1-20.1

Bank Code

Bill No.

TOTAL TAXES DUE

\$2,296.74

001195

Swartzentruber Samuel J Swartzentruber Naomi 10232 Blue St Delevan, NY 14042

Freedom

Yorkshire/pioneer

10232 Blue St

Town of:

School:

Property Address:



* For Fiscal Year 01/01/2017 to 12/31/2017

* Warrant Date 01/01/2017

Bill No. Sequence No. Page No.

001196 1219

1 of 1

MAKE CHECKS PAYABLE TO:

Freedom Tax Collector 1188 Eagle Street POB 89 Sandusky, NY 14133

716-492-0961 ext 1

TO PAY IN PERSON

1188 Eagle St Mon 9:00AM-1PM Wed noon-3PM (Jan only) Thurs 12-3PM (Jan only) & 6-8

Fri 9:00AM-1PM Sat 9:00AM - Noon

Swiatkowski Jeramy M. 10469 Marble Springs Rd Delevan, NY 14042

SWIS S/B/L ADDRESS & LEGAL DESCRIPTION & CK DIGIT

22.002-1-6.3 044200

Address: 10469 Marble Springs Rd

Town of: Freedom

School: Yorkshire/pioneer

NYS Tax & Finance School District Code:

74,600

100.00

74,600

210 - 1 Family Res Roll Sect. 1 Parcel Acreage: 5.70

Account No.

Bank Code

CNTY 21,300,484 **Estimated State Aid:**

TOWN 92,000

PROPERTY TAXPAYER'S BILL OF RIGHTS

The Total Assessed Value of this property is:

The Uniform Percentage of Value used to establish assessments in your municipality was: The assessor estimates the Full Market Value of this property as of July 1, 2015 was:

If you feel your assessment is too high, you have the right to seek a reduction in the future. For further information, please talk to your assessor or go to www.cattco.org/real_property. Please note that the period for filing complaints

on the above assessment has passed.

For more information, call your assessor at 716/492-0961

Value Tax Purpose Full Value Estimate Value Exemption Exemption Tax Purpose Full Value Estimate

PROPERTY TAX Taxing Purpose	<u>KES</u>	Total Tax Levy	% Change From <u>Prior Year</u>	Taxable Assessed Value or Units	Rates per \$1000 or per Unit	Tax Amount		
County Tax - 2017	7	54,596,538	2.2	74,600.00	12.854959	958.98		
Town Tax - 2017		486,474	0.5	74,600.00	4.152014	309.74		
Delevan Fire	TOTAL	10,000	0.0	74,600.00	.422232	31.50		
If 65 or over, and this is your primary residence, you may be								
eligible for a Sr. C	eligible for a Sr. Citizen exemption. You must apply by 3/1.							

Property description(s): 19 06 04

Penalty/Interest	<u>Amount</u>	Total Due
0.00	1,300.22	1,300.22
13.00	1,300.22	1,313.22
26.00	1,300.22	1,326.22
	0.00 13.00	0.00 1,300.22 13.00 1,300.22

TOTAL TAXES DUE

\$1,300.22

Apply For Third Party Notification By: 12/15/2017

CHECK BOX [] AND RETURN ENTIRE BILL FOR RECEIPT

Bill No. 001196 2017 TOWN & COUNTY TAXES 044200 22.002-1-6.3 RECEIVER'S STUB Freedom Pay By: 01/31/2017 **Bank Code** 0.00 1,300,22 1,300,22 Yorkshire/pioneer 02/28/2017 13.00 1,300.22 1,313.22 Property Address: TOTAL TAXES DUE 10469 Marble Springs Rd 03/31/2017 26.00 1,300.22 1,326.22 \$1,300.22

Swiatkowski Jeramy M. 10469 Marble Springs Rd Delevan, NY 14042

Town of:

School:



* For Fiscal Year 01/01/2017 to 12/31/2017

* Warrant Date 01/01/2017

Bill No. Sequence No.

7.00

001197 1220

ience No. 1 Page No. 1 o

1220 1 of 1

MAKE CHECKS PAYABLE TO:

Freedom Tax Collector 1188 Eagle Street POB 89 Sandusky, NY 14133

716-492-0961 ext 1

TO PAY IN PERSON

Sat 9:00AM - Noon

1188 Eagle St Mon 9:00AM-1PM Wed noon-3PM (Jan only) Thurs 12-3PM (Jan only) & 6-8 Fri 9:00AM-1PM

Szczepanski Jerome Szczepanski Sandra 210 Grote St Buffalo, NY 14224

SWIS S/B/L ADDRESS & LEGAL DESCRIPTION & CK DIGIT

 044200
 14.001-3-30

 Address:
 11321 Rte 98

 Town of:
 Freedom

 School:
 Yorkshire/pio

School: Yorkshire/pioneer

NYS Tax & Finance School District Code:

260 - Seasonal res Roll Sect. 1

79,400

100.00

79,400

Parcel Acreage: Account No. 0577

Account No. US//

Bank Code

Estimated State Aid:

CNTY 21,300,484

TOWN 92,000

PROPERTY TAXPAYER'S BILL OF RIGHTS

The Total Assessed Value of this property is:

For more information, call your assessor at 716/492-0961

The **Uniform Percentage of Value** used to establish assessments in your municipality was: The assessor estimates the **Full Market Value** of this property **as of July 1, 2015 was:**

If you feel your assessment is too high, you have the right to seek a reduction in the future. For further information, please talk to your assessor or go to www.cattco.org/real_property. Please note that the period for filing complaints on the above assessment has passed.

Exemption Value Tax Purpose Full Value Estimate Exemption Value Tax Purpose Full Value Estimate

PROPERTY TAXES <u>Taxing Purpose</u>	<u>S</u>	Total Tax Levy	% Change From <u>Prior Year</u>	Taxable Assessed Value or Units	Rates per \$1000 or per Unit	Tax Amount		
County Tax - 2017		54,596,538	2.2	79,400.00	12.854959	1,020.68		
Town Tax - 2017		486,474	0.5	79,400.00	4.152014	329.67		
School Relevy						1,180.14		
Arcade Fire	TOTAL	45,669	-13.8	79,400.00	.542396	43.07		
If 65 or over, and this is your primary residence, you may be								
eligible for a Sr. Citize	eligible for a Sr. Citizen exemption. You must apply by 3/1.							

Property description(s): 37 06 03

PENALTY SCHEDULE	renaity/interest	Amount	1 otal Due
Due By: 01/31/2017	0.00	2,573.56	2,573.56
02/28/2017	25.74	2,573.56	2,599.30
03/31/2017	51.47	2,573.56	2,625.03

TOTAL TAXES DUE

\$2,573.56

Apply For Third Party Notification By: 12/15/2017

Taxes paid by _____CA CH

CHECK BOX [] AND RETURN ENTIRE BILL FOR RECEIPT

Bill No. 001197 2017 TOWN & COUNTY TAXES 044200 RECEIVER'S STUB 14.001-3-30 Town of: Freedom Pay By: 01/31/2017 **Bank Code** 0.00 2,573.56 2,573.56 School: Yorkshire/pioneer 02/28/2017 25.74 2,573.56 2,599.30 Property Address: 11321 Rte 98 TOTAL TAXES DUE 03/31/2017 51.47 2,573.56 2,625.03 \$2,573.56

Szczepanski Jerome Szczepanski Sandra 210 Grote St Buffalo, NY 14224



* For Fiscal Year 01/01/2017 to 12/31/2017

* Warrant Date 01/01/2017

Bill No. Sequence No.

001198 1221

1 of 1

Page No.

MAKE CHECKS PAYABLE TO:

Freedom Tax Collector 1188 Eagle Street POB 89 Sandusky, NY 14133

716-492-0961 ext 1

TO PAY IN PERSON

Sat 9:00AM - Noon

1188 Eagle St Mon 9:00AM-1PM Wed noon-3PM (Jan only) Thurs 12-3PM (Jan only) & 6-8 Fri 9:00AM-1PM

Szpara Gregory R Szpara Donna 1560 Green Rd Freedom, NY 14065

SWIS S/B/L ADDRESS & LEGAL DESCRIPTION & CK DIGIT

6.003-2-40.9 044200 Address: 1560 Green Rd Town of: Freedom

Yorkshire/pioneer School:

NYS Tax & Finance School District Code:

163,000

100.00

163,000

210 - 1 Family Res Roll Sect. 1 4.35

Parcel Acreage: Account No. 1177 **Bank Code** 017

Estimated State Aid:

CNTY 21,300,484

TOWN 92,000

PROPERTY TAXPAYER'S BILL OF RIGHTS

The Total Assessed Value of this property is:

The Uniform Percentage of Value used to establish assessments in your municipality was: The assessor estimates the Full Market Value of this property as of July 1, 2015 was:

If you feel your assessment is too high, you have the right to seek a reduction in the future. For further information, please talk to your assessor or go to www.cattco.org/real_property. Please note that the period for filing complaints on the above assessment has passed.

For more information, call your assessor at 716/492-0961

Value Tax Purpose Full Value Estimate Value Exemption Exemption Tax Purpose Full Value Estimate

PROPERTY TAXES	<u>S</u>		% Change From	Taxable Assessed Value or Units	Rates per \$1000		
Taxing Purpose		Total Tax Levy	Prior Year	Tulium 1 1 1 1 1 1 1 1 1 1 1 1 1 1 1 1 1 1 1	or per Unit	Tax Amount	
County Tax - 2017		54,596,538	2.2	163,000.00	12.854959	2,095.36	
Town Tax - 2017		486,474	0.5	163,000.00	4.152014	676.78	
Arcade Fire	TOTAL	45,669	-13.8	163,000.00	.542396	88.41	
If 65 or over, and this is your primary residence, you may be							
eligible for a Sr. Citizen exemption. You must apply by 3/1.							

Property description(s): 07 06 04

PENALTY SCHEDULE	Penaity/Interest	<u>Amount</u>	Total Due
Due By: 01/31/2017	0.00	2,860.55	2,860.55
02/28/2017	28.61	2,860.55	2,889.16
03/31/2017	57.21	2,860.55	2,917.76

TOTAL TAXES DUE

\$2,860.55

001198

\$2,860.55

044200 6.003-2-40.9

TOTAL TAXES DUE

Bank Code 017

Apply For Third Party Notification By: 12/15/2017

CHECK BOX [] AND RETURN ENTIRE BILL FOR RECEIPT

2017 TOWN & COUNTY TAXES RECEIVER'S STUB Town of: Freedom Pay By: 01/31/2017 0.00 2.860.55 School: Yorkshire/pioneer Property Address: 1560 Green Rd

2.860.55 02/28/2017 28.61 2,860.55 2,889.16 03/31/2017 57.21 2,860.55 2,917.76

Szpara Gregory R Szpara Donna 1560 Green Rd Freedom, NY 14065



Bill No.

* For Fiscal Year 01/01/2017 to 12/31/2017

* Warrant Date 01/01/2017

Bill No. Sequence No.

001199 1222

No. 12

Page No. 1 of 1

MAKE CHECKS PAYABLE TO:

Freedom Tax Collector 1188 Eagle Street POB 89 Sandusky, NY 14133

716-492-0961 ext 1

TO PAY IN PERSON

1188 Eagle St Mon 9:00AM-1PM Wed noon-3PM (Jan only) Thurs 12-3PM (Jan only) & 6-8

Fri 9:00AM-1PM Sat 9:00AM - Noon

Talley James C Talley Beth C 656 County Rd. 221 Scottsboro, AL 35768 SWIS S/B/L ADDRESS & LEGAL DESCRIPTION & CK DIGIT

 044200
 14.003-1-27.2

 Address:
 10518 Blue St

 Town of:
 Freedom

 School:
 Yorkshire/pion

School: Yorkshire/pioneer

NYS Tax & Finance School District Code:

74,000

100.00

74,000

240 - Rural res Roll Sect. 1

Parcel Acreage: 13.50 Account No. 1036

Bank Code

Estimated State Aid:

CNTY 21,300,484

TOWN 92,000

PROPERTY TAXPAYER'S BILL OF RIGHTS

The Total Assessed Value of this property is:

The **Uniform Percentage of Value** used to establish assessments in your municipality was: The assessor estimates the **Full Market Value** of this property **as of July 1, 2015 was:**

If you feel your assessment is too high, you have the right to seek a reduction in the future. For further information, please talk to your assessor or go to www.cattco.org/real_property. Please note that the period for filing complaints

on the above assessment has passed.

For more information, call your assessor at 716/492-0961

Exemption Value Tax Purpose Full Value Estimate **Exemption** Value Tax Purpose Full Value Estimate

PROPERTY TAXES		Takal Tan I ama	% Change From	Taxable Assessed Value or Units	Rates per \$1000	T A4
Taxing Purpose		Total Tax Levy	Prior Year		<u>or per Unit</u>	Tax Amount
County Tax - 2017		54,596,538	2.2	74,000.00	12.854959	951.27
Town Tax - 2017		486,474	0.5	74,000.00	4.152014	307.25
Famersville Fire	TOTAL	18,920	-6.8	74,000.00	.922197	68.24
If 65 or over, and this i	is your prima	ry residence, you may be				
eligible for a Sr. Citizen exemption. You must apply by 3/1.						

Property description(s): 35 06 03

PENALTY SCHEDULE	renaity/interest	Amount	1 otal Due
Due By: 01/31/2017	0.00	1,326.76	1,326.76
02/28/2017	13.27	1,326.76	1,340.03
03/31/2017	26.54	1,326.76	1,353.30

TOTAL TAXES DUE

\$1,326.76

Apply For Third Party Notification By: 12/15/2017

Taxes paid by _____CA CH

CHECK BOX [] AND RETURN ENTIRE BILL FOR RECEIPT

Bill No. 001199 2017 TOWN & COUNTY TAXES 044200 14.003-1-27.2 RECEIVER'S STUB Town of: Freedom Pay By: 01/31/2017 **Bank Code** 0.00 1.326.76 1,326,76 School: Yorkshire/pioneer 02/28/2017 13.27 1,326.76 1,340.03 Property Address: 10518 Blue St TOTAL TAXES DUE 03/31/2017 26.54 1,326.76 1,353.30 \$1,326.76

Talley James C Talley Beth C 656 County Rd. 221 Scottsboro, AL 35768



* For Fiscal Year 01/01/2017 to 12/31/2017

* Warrant Date 01/01/2017

Bill No. Sequence No.

001200 1223

Roll Sect. 1

Page No. 1 of 1

MAKE CHECKS PAYABLE TO:

Freedom Tax Collector 1188 Eagle Street POB 89 Sandusky, NY 14133

716-492-0961 ext 1

TO PAY IN PERSON

Sat 9:00AM - Noon

1188 Eagle St Mon 9:00AM-1PM Wed noon-3PM (Jan only) Thurs 12-3PM (Jan only) & 6-8 Fri 9:00AM-1PM

Tatko Lawrence Tatko Yvonne 11605 Nys Rte 98 Freedom, NY 14065

SWIS S/B/L ADDRESS & LEGAL DESCRIPTION & CK DIGIT

6.003-2-37.1 044200 Address: 11605 Rte 98 Town of: Freedom

School: Yorkshire/pioneer

NYS Tax & Finance School District Code:

86,900

100.00

86,900

210 - 1 Family Res Parcel Acreage: 1.00 Account No. 0238 **Bank Code** 017

Estimated State Aid:

CNTY 21,300,484

TOWN 92,000

PROPERTY TAXPAYER'S BILL OF RIGHTS

The Total Assessed Value of this property is:

The Uniform Percentage of Value used to establish assessments in your municipality was: The assessor estimates the Full Market Value of this property as of July 1, 2015 was:

If you feel your assessment is too high, you have the right to seek a reduction in the future. For further information, please talk to your assessor or go to www.cattco.org/real_property. Please note that the period for filing complaints on the above assessment has passed.

Value Tax Purpose Full Value Estimate Value Exemption Exemption Tax Purpose Full Value Estimate

PROPERTY TAX Taxing Purpose	<u>KES</u>	Total Tax Levy	% Change From <u>Prior Year</u>	Taxable Assessed Value or Units	Rates per \$1000 or per Unit	Tax Amount
County Tax - 2017	7	54,596,538	2.2	86,900.00	12.854959	1,117.10
Town Tax - 2017		486,474	0.5	86,900.00	4.152014	360.81
Arcade Fire	TOTAL	45,669	-13.8	86,900.00	.542396	47.13
Light	TOTAL	2,500	0.0	86,900.00	.249813	21.71
If 65 or over, and t	this is your prima	ry residence, you may be				
eligible for a Sr. C	itizen exemption.	You must apply by 3/1.				

Property description(s): 07 06 04 Life Use

For more information, call your assessor at 716/492-0961

Total Due	
546.75	
562.22	
577.69	
5	

TOTAL TAXES DUE

\$1,546.75

Apply For Third Party Notification By: 12/15/2017

CHECK BOX [] AND RETURN ENTIRE BILL FOR RECEIPT

Bill No. 001200 2017 TOWN & COUNTY TAXES 044200 6.003-2-37.1 RECEIVER'S STUB Town of: Freedom Pay By: 01/31/2017 Bank Code 017 0.00 1.546.75 1,546.75 School: Yorkshire/pioneer 02/28/2017 15.47 1,546.75 1,562.22 Property Address: 11605 Rte 98 TOTAL TAXES DUE 03/31/2017 30.94 1,546.75 1,577.69 \$1,546.75

Tatko Lawrence Tatko Yvonne 11605 Nvs Rte 98 Freedom, NY 14065



* For Fiscal Year 01/01/2017 to 12/31/2017

* Warrant Date 01/01/2017

Bill No. Sequence No.

001201

Page No.

1224 1 of 1

MAKE CHECKS PAYABLE TO:

Freedom Tax Collector 1188 Eagle Street POB 89 Sandusky, NY 14133

716-492-0961 ext 1

TO PAY IN PERSON

1188 Eagle St Mon 9:00AM-1PM Wed noon-3PM (Jan only) Thurs 12-3PM (Jan only) & 6-8 Fri 9:00AM-1PM

Sat 9:00AM - Noon

Taton John Taton Lou

10903 E County Line Rd Freedom, NY 14065

SWIS S/B/L ADDRESS & LEGAL DESCRIPTION & CK DIGIT

14.004-1-12.2 044200

Address: 10903 E County Line Rd

Town of: Freedom

School: Yorkshire/pioneer

NYS Tax & Finance School District Code:

75.500

100.00

75.500

210 - 1 Family Res Roll Sect. 1

25.00

Parcel Acreage:

Account No.

Bank Code

Estimated State Aid:

CNTY 21,300,484

TOWN 92,000

PROPERTY TAXPAYER'S BILL OF RIGHTS

The Total Assessed Value of this property is: The Uniform Percentage of Value used to establish assessments in your municipality was: The assessor estimates the Full Market Value of this property as of July 1, 2015 was:

If you feel your assessment is too high, you have the right to seek a reduction in the future. For further information, please talk to your assessor or go to www.cattco.org/real_property. Please note that the period for filing complaints on the above assessment has passed.

Value Tax Purpose Full Value Estimate Value Exemption Exemption Tax Purpose Full Value Estimate

PROPERTY TAXI	ES		% Change From	Taxable Assessed Value or Units	Rates per \$1000	
Taxing Purpose		Total Tax Levy	Prior Year	Tunusci i zisesseu Vuitue or einius	or per Unit	Tax Amount
County Tax - 2017		54,596,538	2.2	75,500.00	12.854959	970.55
Town Tax - 2017		486,474	0.5	75,500.00	4.152014	313.48
Arcade Fire	TOTAL	45,669	-13.8	75,500.00	.542396	40.95
If 65 or over, and this is your primary residence, you may be						
eligible for a Sr. Citizen exemption. You must apply by 3/1.						
For more information	on, call your asso	essor at 716/492-0961				

Property description(s): 04 06 03

Penalty/Interest	<u>Amount</u>	Total Due
0.00	1,324.98	1,324.98
13.25	1,324.98	1,338.23
26.50	1,324.98	1,351.48
	0.00 13.25	0.00 1,324.98 13.25 1,324.98

TOTAL TAXES DUE

\$1,324.98

Apply For Third Party Notification By: 12/15/2017

CHECK BOX [] AND RETURN ENTIRE BILL FOR RECEIPT

Bill No. 001201 2017 TOWN & COUNTY TAXES 044200 14.004-1-12.2 RECEIVER'S STUB Freedom Town of: Pay By: 01/31/2017 **Bank Code** 0.00 1.324.98 1.324.98 School: Yorkshire/pioneer 02/28/2017 13.25 1,324.98 1,338.23 Property Address: 10903 E County Line Rd TOTAL TAXES DUE 03/31/2017 26.50 1,324.98 1,351.48 \$1,324.98

Taton John Taton Lou 10903 E County Line Rd Freedom, NY 14065



* For Fiscal Year 01/01/2017 to 12/31/2017

* Warrant Date 01/01/2017

Bill No. Sequence No.

001202 1225

Page No. 1 of 1

MAKE CHECKS PAYABLE TO:

Freedom Tax Collector 1188 Eagle Street POB 89 Sandusky, NY 14133

716-492-0961 ext 1

TO PAY IN PERSON

1188 Eagle St Mon 9:00AM-1PM Wed noon-3PM (Jan only) Thurs 12-3PM (Jan only) & 6-8 Fri 9:00AM-1PM

Sat 9:00AM - Noon

Tedesco Marie M 10630 Galen Hill Road Freedom, NY 14065

SWIS S/B/L ADDRESS & LEGAL DESCRIPTION & CK DIGIT

14.003-1-12.5 044200

Address: 10630 Galen Hill Rd

Town of: Freedom

School: Yorkshire/pioneer

NYS Tax & Finance School District Code:

149,600

100.00

149,600

210 - 1 Family Res Roll Sect. 1

Parcel Acreage: 4.86

Account No.

Estimated State Aid:

Bank Code

CNTY 21,300,484

TOWN 92,000

PROPERTY TAXPAYER'S BILL OF RIGHTS

The Total Assessed Value of this property is:

The Uniform Percentage of Value used to establish assessments in your municipality was: The assessor estimates the Full Market Value of this property as of July 1, 2015 was:

If you feel your assessment is too high, you have the right to seek a reduction in the future. For further information, please talk to your assessor or go to www.cattco.org/real_property. Please note that the period for filing complaints on the above assessment has passed.

Value Tax Purpose Full Value Estimate Value Exemption Exemption Tax Purpose Full Value Estimate

PROPERTY TAXES	<u>s</u>		% Change From	Taxable Assessed Value or Units	Rates per \$1000	
Taxing Purpose		Total Tax Levy	Prior Year		or per Unit	Tax Amount
County Tax - 2017		54,596,538	2.2	149,600.00	12.854959	1,923.10
Town Tax - 2017		486,474	0.5	149,600.00	4.152014	621.14
Famersville Fire	TOTAL	18,920	-6.8	149,600.00	.922197	137.96
If 65 or over, and this	is your prima	ary residence, you may be				
eligible for a Sr. Citizen exemption. You must apply by 3/1.						
For more information	, call your ass	essor at 716/492-0961				

Property description(s): 27 06 03

Penaity/Interest	Amount	<u> 1 otai Due</u>
0.00	2,682.20	2,682.20
26.82	2,682.20	2,709.02
53.64	2,682.20	2,735.84
	0.00 26.82	0.00 2,682.20 26.82 2,682.20

TOTAL TAXES DUE

\$2,682.20

Apply For Third Party Notification By: 12/15/2017

10630 Galen Hill Rd

CHECK BOX [] AND RETURN ENTIRE BILL FOR RECEIPT

2017 TOWN & COUNTY TAXES RECEIVER'S STUB Town of: Freedom School: Yorkshire/pioneer

Pay By: 01/31/2017 0.00 2,682,20 2,682,20 02/28/2017 26.82 2,682.20 03/31/2017 2,682.20 53.64

2,709.02 2,735.84

Bill No. 001202 044200 14.003-1-12.5

Bank Code

TOTAL TAXES DUE

\$2,682.20

Tedesco Marie M 10630 Galen Hill Road Freedom, NY 14065

Property Address:



* For Fiscal Year 01/01/2017 to 12/31/2017

* Warrant Date 01/01/2017

Bill No. Sequence No. Page No.

001203

1226 1 of 1

SWIS S/B/L ADDRESS & LEGAL DESCRIPTION & CK DIGIT

MAKE CHECKS PAYABLE TO:

Freedom Tax Collector 1188 Eagle Street POB 89 Sandusky, NY 14133

716-492-0961 ext 1

TO PAY IN PERSON

1188 Eagle St Mon 9:00AM-1PM Wed noon-3PM (Jan only) Thurs 12-3PM (Jan only) & 6-8

Fri 9:00AM-1PM Sat 9:00AM - Noon

Terwilliger Carson Jackson Penny 11486 Mutton Hollow Rd Arcade, NY 14009

14.001-2-6.1 044200

Address: 11486 Mutton Hollow Rd

Town of: Freedom

School: Yorkshire/pioneer

NYS Tax & Finance School District Code:

79,000

100.00

210 - 1 Family Res

Roll Sect. 1 8.65

Parcel Acreage:

Account No.

Bank Code

Estimated State Aid:

CNTY 21,300,484

TOWN 92,000

PROPERTY TAXPAYER'S BILL OF RIGHTS

The Total Assessed Value of this property is:

The Uniform Percentage of Value used to establish assessments in your municipality was: The assessor estimates the Full Market Value of this property as of July 1, 2015 was:

79,000 If you feel your assessment is too high, you have the right to seek a reduction in the future. For further information, please talk to your assessor or go to www.cattco.org/real_property. Please note that the period for filing complaints

on the above assessment has passed.

For more information, call your assessor at 716/492-0961

Value Tax Purpose Full Value Estimate Value Exemption Exemption Tax Purpose Full Value Estimate

PROPERTY TAXE	E <u>S</u>		% Change From	Taxable Assessed Value or Units	Rates per \$1000	
Taxing Purpose		Total Tax Levy	Prior Year	Tunuse Tablessed Value of Chills	or per Unit	Tax Amount
County Tax - 2017		54,596,538	2.2	79,000.00	12.854959	1,015.54
Town Tax - 2017		486,474	0.5	79,000.00	4.152014	328.01
Arcade Fire	TOTAL	45,669	-13.8	79,000.00	.542396	42.85
If 65 or over, and this is your primary residence, you may be						
eligible for a Sr. Citi	zen exemption	You must apply by 3/1.				

Property description(s): 38 06 03

Penalty/Interest	<u>Amount</u>	Total Due
0.00	1,386.40	1,386.40
13.86	1,386.40	1,400.26
27.73	1,386.40	1,414.13
	0.00 13.86	0.00 1,386.40 13.86 1,386.40

TOTAL TAXES DUE

27.73

\$1,386.40

001203

\$1,386.40

Apply For Third Party Notification By: 12/15/2017

1,414.13

CHECK BOX [] AND RETURN ENTIRE BILL FOR RECEIPT

Bill No. 2017 TOWN & COUNTY TAXES 044200 14.001-2-6.1 RECEIVER'S STUB Town of: Freedom Pay By: 01/31/2017 **Bank Code** 0.00 1.386.40 1,386,40 School: Yorkshire/pioneer 02/28/2017 13.86 1,386.40 1,400.26 Property Address: 11486 Mutton Hollow Rd TOTAL TAXES DUE

03/31/2017

Terwilliger Carson Jackson Penny 11486 Mutton Hollow Rd Arcade, NY 14009



1,386.40

* For Fiscal Year 01/01/2017 to 12/31/2017

* Warrant Date 01/01/2017

Bill No. Sequence No.

001204 1227

Page No. 1 of 1

MAKE CHECKS PAYABLE TO:

Freedom Tax Collector 1188 Eagle Street POB 89 Sandusky, NY 14133

716-492-0961 ext 1

TO PAY IN PERSON

Sat 9:00AM - Noon

1188 Eagle St Mon 9:00AM-1PM Wed noon-3PM (Jan only) Thurs 12-3PM (Jan only) & 6-8 Fri 9:00AM-1PM

Thomas Jarrod Thomas Wendy 11034 Rte 98 Freedom, NY 14065

SWIS S/B/L ADDRESS & LEGAL DESCRIPTION & CK DIGIT

 044200
 14.002-3-18.7

 Address:
 11034 Rte 98

 Town of:
 Freedom

 School:
 Yorkshire/pion

School: Yorkshire/pioneer

NYS Tax & Finance School District Code:

210 - 1 Family Res Roll Sect. 1

Parcel Acreage: 1.22 Account No. 1441 Bank Code 017

124,900

100.00

124,900

Estimated State Aid:

CNTY 21,300,484

TOWN 92,000

PROPERTY TAXPAYER'S BILL OF RIGHTS

The Total Assessed Value of this property is:

For more information, call your assessor at 716/492-0961

The **Uniform Percentage of Value** used to establish assessments in your municipality was: The assessor estimates the **Full Market Value** of this property **as of July 1, 2015 was:**

If you feel your assessment is too high, you have the right to seek a reduction in the future. For further information, please talk to your assessor or go to www.cattco.org/real_property. Please note that the period for filing complaints on the above assessment has passed.

Exemption Value Tax Purpose Full Value Estimate Exemption Value Tax Purpose Full Value Estimate

PROPERTY TAX	ŒS		% Change From	Taxable Assessed Value or Units	Rates per \$1000	
Taxing Purpose		Total Tax Levy	Prior Year		or per Unit	Tax Amount
County Tax - 2017		54,596,538	2.2	124,900.00	12.854959	1,605.58
Town Tax - 2017		486,474	0.5	124,900.00	4.152014	518.59
Arcade Fire	TOTAL	45,669	-13.8	124,900.00	.542396	67.75
If 65 or over, and t	his is your prima	ry residence, you may be				
eligible for a Sr. Ci	itizen exemption	You must apply by 3/1.				

Property description(s): 21 6 3

PENALTY SCHEDULE	Penalty/Interest	<u>Amount</u>	Total Due
Due By: 01/31/2017	0.00	2,191.92	2,191.92
02/28/2017	21.92	2,191.92	2,213.84
03/31/2017	43.84	2,191.92	2,235.76

TOTAL TAXES DUE

\$2,191.92

Apply For Third Party Notification By: 12/15/2017

Taxes paid by _____CA CH

CHECK BOX [] AND RETURN ENTIRE BILL FOR RECEIPT

Bill No. 001204 2017 TOWN & COUNTY TAXES 044200 14.002-3-18.7 RECEIVER'S STUB Town of: Freedom Pay By: 01/31/2017 Bank Code 017 0.00 2.191.92 2.191.92 School: Yorkshire/pioneer 02/28/2017 21.92 2,191.92 2,213.84 Property Address: 11034 Rte 98 TOTAL TAXES DUE 03/31/2017 2,191.92 2.235.76 43.84 \$2,191.92

Thomas Jarrod Thomas Wendy 11034 Rte 98 Freedom, NY 14065



* For Fiscal Year 01/01/2017 to 12/31/2017

* Warrant Date 01/01/2017

Bill No. Sequence No. Page No. $001205 \\ 1228$

1228 1 of 1

MAKE CHECKS PAYABLE TO:

Freedom Tax Collector 1188 Eagle Street POB 89 Sandusky, NY 14133

716-492-0961 ext 1

TO PAY IN PERSON

1188 Eagle St Mon 9:00AM-1PM Wed noon-3PM (Jan only) Thurs 12-3PM (Jan only) & 6-8 Fri 9:00AM-1PM

Fri 9:00AM-1PM Sat 9:00AM - Noon

Tidd Shaun 11871 North Freedom, NY 14065

SWIS S/B/L ADDRESS & LEGAL DESCRIPTION & CK DIGIT

044200 6.004-1-4.17 Address: 11871 North Rd **Town of:** Freedom

School: Yorkshire/pioneer

NYS Tax & Finance School District Code:

135,100

100.00

135,100

240 - Rural res Roll Sect. 1

11.30

Parcel Acreage: Account No. 1246

Bank Code

Estimated State Aid:

CNTY 21,300,484

TOWN 92,000

PROPERTY TAXPAYER'S BILL OF RIGHTS

The Total Assessed Value of this property is:

For more information, call your assessor at 716/492-0961

The **Uniform Percentage of Value** used to establish assessments in your municipality was:

The assessor estimates the **Full Market Value** of this property **as of July 1, 2015 was:**

If you feel your assessment is too high, you have the right to seek a reduction in the future. For further information, please talk to your assessor or go to www.cattco.org/real_property. Please note that the period for filing complaints on the above assessment has passed.

Exemption Value Tax Purpose Full Value Estimate Exemption Value Tax Purpose Full Value Estimate

PROPERTY TAX Taxing Purpose	<u>ŒS</u>	Total Tax Levy	% Change From <u>Prior Year</u>	Taxable Assessed Value or Units	Rates per \$1000 or per Unit	Tax Amount
County Tax - 2017		54,596,538	2.2	135,100.00	12.854959	1,736.70
Town Tax - 2017		486,474	0.5	135,100.00	4.152014	560.94
Arcade Fire	TOTAL	45,669	-13.8	135,100.00	.542396	73.28
If 65 or over, and t	his is your prima	ry residence, you may be				
eligible for a Sr. Ci	itizen exemption	You must apply by 3/1.				

Property description(s): 16 06 03

Penalty/Interest	<u>Amount</u>	Total Due
0.00	2,370.92	2,370.92
23.71	2,370.92	2,394.63
47.42	2,370.92	2,418.34
	0.00 23.71	0.00 2,370.92 23.71 2,370.92

TOTAL TAXES DUE

\$2,370.92

Apply For Third Party Notification By: 12/15/2017

Taxes paid by _____CA CH

CHECK BOX [] AND RETURN ENTIRE BILL FOR RECEIPT

Bill No. 001205 2017 TOWN & COUNTY TAXES 044200 6.004-1-4.17 RECEIVER'S STUB Town of: Freedom **Bank Code** Pay By: 01/31/2017 0.00 2,370.92 2,370,92 School: Yorkshire/pioneer 02/28/2017 23.71 2,370.92 2,394.63 Property Address: 11871 North Rd TOTAL TAXES DUE 03/31/2017 47.42 2,370.92 2,418.34 \$2,370.92

Tidd Shaun 11871 North Freedom, NY 14065



* For Fiscal Year 01/01/2017 to 12/31/2017

* Warrant Date 01/01/2017

Bill No. Sequence No.

Page No.

001206

1229 1 of 1

MAKE CHECKS PAYABLE TO:

Freedom Tax Collector 1188 Eagle Street POB 89 Sandusky, NY 14133

716-492-0961 ext 1

TO PAY IN PERSON

Sat 9:00AM - Noon

1188 Eagle St Mon 9:00AM-1PM Wed noon-3PM (Jan only) Thurs 12-3PM (Jan only) & 6-8 Fri 9:00AM-1PM

Tidd Susan M 11679 Rte 98 Freedom, NY 14065

SWIS S/B/L ADDRESS & LEGAL DESCRIPTION & CK DIGIT

6.003-2-9.1 044200 Address: 11679 Rte 98 Town of: Freedom

Yorkshire/pioneer School:

NYS Tax & Finance School District Code: 210 - 1 Family Res Roll Sect. 1

92,800

100.00

Parcel Dimensions: 100.00 X 200.00

Account No.

Bank Code

Estimated State Aid:

CNTY 21,300,484

TOWN 92,000

PROPERTY TAXPAYER'S BILL OF RIGHTS

The Total Assessed Value of this property is:

The Uniform Percentage of Value used to establish assessments in your municipality was: The assessor estimates the Full Market Value of this property as of July 1, 2015 was:

92,800 If you feel your assessment is too high, you have the right to seek a reduction in the future. For further information, please talk to your assessor or go to www.cattco.org/real_property. Please note that the period for filing complaints

on the above assessment has passed.

For more information, call your assessor at 716/492-0961

Value Tax Purpose Full Value Estimate Value Exemption Exemption Tax Purpose Full Value Estimate

PROPERTY TAX Taxing Purpose	<u>KES</u>	Total Tax Levy	% Change From <u>Prior Year</u>	Taxable Assessed Value or Units	Rates per \$1000 or per Unit	Tax Amount	
County Tax - 2017	,	54,596,538	2.2	92,800.00	12.854959	1,192.94	
Town Tax - 2017		486,474	0.5	92,800.00	4.152014	385.31	
Arcade Fire	TOTAL	45,669	-13.8	92,800.00	.542396	50.33	
Light	TOTAL	2,500	0.0	92,800.00	.249813	23.18	
If 65 or over, and this is your primary residence, you may be							
eligible for a Sr. Citizen exemption. You must apply by 3/1.							

Property description(s): 07 06 04

PENALTY SCHEDULE	renaity/interest	Amount	Total Due
Due By: 01/31/2017	0.00	1,651.76	1,651.76
02/28/2017	16.52	1,651.76	1,668.28
03/31/2017	33.04	1,651.76	1,684.80

TOTAL TAXES DUE

\$1,651.76

Apply For Third Party Notification By: 12/15/2017

CHECK BOX [] AND RETURN ENTIRE BILL FOR RECEIPT

Bill No. 001206 2017 TOWN & COUNTY TAXES 044200 RECEIVER'S STUB 6.003-2-9.1 Town of: Freedom Pay By: 01/31/2017 **Bank Code** 0.00 1.651.76 1.651.76 School: Yorkshire/pioneer 02/28/2017 16.52 1,651.76 1,668.28 Property Address: 11679 Rte 98 TOTAL TAXES DUE 03/31/2017 33.04 1,651.76 1,684.80 \$1,651.76

Tidd Susan M 11679 Rte 98 Freedom, NY 14065



* For Fiscal Year 01/01/2017 to 12/31/2017

* Warrant Date 01/01/2017

Bill No. Sequence No.

38.00

001207

Page No. 1 of 1

1230

MAKE CHECKS PAYABLE TO:

Freedom Tax Collector 1188 Eagle Street POB 89 Sandusky, NY 14133

716-492-0961 ext 1

TO PAY IN PERSON

1188 Eagle St Mon 9:00AM-1PM Wed noon-3PM (Jan only) Thurs 12-3PM (Jan only) & 6-8

Fri 9:00AM-1PM Sat 9:00AM - Noon

Tingue Dale Tingue Carol M 2556 Stone Quarry Rd Delevan, NY 14042

SWIS S/B/L ADDRESS & LEGAL DESCRIPTION & CK DIGIT

13.004-1-26.1 044200

Address: 2556 Stone Quarry Rd

Town of: Freedom

School: Yorkshire/pioneer

NYS Tax & Finance School District Code:

280 - Res Multiple Roll Sect. 1

Parcel Acreage:

Account No.

Bank Code

CNTY 21,300,484 **Estimated State Aid:**

152,100

TOWN 92,000

PROPERTY TAXPAYER'S BILL OF RIGHTS The Total Assessed Value of this property is:

The Uniform Percentage of Value used to establish assessments in your municipality was: 100.00 The assessor estimates the Full Market Value of this property as of July 1, 2015 was: 152,100

If you feel your assessment is too high, you have the right to seek a reduction in the future. For further information, please talk to your assessor or go to www.cattco.org/real_property. Please note that the period for filing complaints

on the above assessment has passed.

Exemption	<u>Value</u> <u>Tax Purpose</u> <u>Full Value</u>	Estimate Exemption	<u>Value</u> <u>Tax Purpose</u> l	Full Value Estimate
Vetcom Cts	20,000 CO/TOWN/SCH 20,0	00 Vetdis Cts	40,000 CO/TOWN/SCH	40,000

PROPERTY TAXE	<u>S</u>		% Change From	Taxable Assessed Value or Units	Rates per \$1000	
Taxing Purpose		Total Tax Levy	Prior Year		or per Unit	Tax Amount
County Tax - 2017		54,596,538	2.2	92,100.00	12.854959	1,183.94
Town Tax - 2017		486,474	0.5	92,100.00	4.152014	382.40
Delevan Fire	TOTAL	10,000	0.0	152,100.00	.422232	64.22
If 65 or over, and this is your primary residence, you may be						
eligible for a Sr. Citizen exemption. You must apply by 3/1.						
For more information, call your assessor at 716/492-0961						

Property description(s): 27 06 04

PENALTY SCHEDULE	Penalty/Interest	Amount	Total Due	
Due By: 01/31/2017	0.00	1,630.56	1,630.56	
02/28/2017	16.31	1,630.56	1,646.87	
03/31/2017	32.61	1,630.56	1,663.17	

TOTAL TAXES DUE

\$1,630.56

Apply For Third Party Notification By: 12/15/2017

CHECK BOX [] AND RETURN ENTIRE BILL FOR RECEIPT

Bill No. 001207 2017 TOWN & COUNTY TAXES 044200 13.004-1-26.1 RECEIVER'S STUB Freedom Town of: Pay By: 01/31/2017 **Bank Code** 0.00 1,630.56 1,630.56 School: Yorkshire/pioneer 02/28/2017 16.31 1,630.56 1,646.87 Property Address: 2556 Stone Quarry Rd TOTAL TAXES DUE 03/31/2017 1,630.56 1,663.17 32.61 \$1,630.56

Tingue Dale Tingue Carol M 2556 Stone Quarry Rd Delevan, NY 14042



* For Fiscal Year 01/01/2017 to 12/31/2017

* Warrant Date 01/01/2017

Bill No. Sequence No.

4.00

Page No.

001208

1231 1 of 1

SWIS S/B/L ADDRESS & LEGAL DESCRIPTION & CK DIGIT

MAKE CHECKS PAYABLE TO:

Freedom Tax Collector 1188 Eagle Street POB 89 Sandusky, NY 14133

716-492-0961 ext 1

TO PAY IN PERSON

1188 Eagle St Mon 9:00AM-1PM Wed noon-3PM (Jan only) Thurs 12-3PM (Jan only) & 6-8

Fri 9:00AM-1PM Sat 9:00AM - Noon

Tingue David J Tingue Sonya 2554 Stone Quarry Rd Delevan, NY 14042

13.004-1-26.3 044200

Address: 2554 Stone Quarry Rd

Town of: Freedom

School: Yorkshire/pioneer

NYS Tax & Finance School District Code:

210 - 1 Family Res Roll Sect. 1

180,300

100.00

180,300

Parcel Acreage:

Account No.

Bank Code

Estimated State Aid:

CNTY 21,300,484

TOWN 92,000

PROPERTY TAXPAYER'S BILL OF RIGHTS

The Total Assessed Value of this property is:

The Uniform Percentage of Value used to establish assessments in your municipality was: The assessor estimates the Full Market Value of this property as of July 1, 2015 was:

If you feel your assessment is too high, you have the right to seek a reduction in the future. For further information, please talk to your assessor or go to www.cattco.org/real_property. Please note that the period for filing complaints

on the above assessment has passed.

For more information, call your assessor at 716/492-0961

Value Tax Purpose Full Value Estimate Value Exemption Exemption Tax Purpose Full Value Estimate

PROPERTY TAXES	<u>S</u>		% Change From	Taxable Assessed Value or Units	Rates per \$1000	
Taxing Purpose		Total Tax Levy	Prior Year		or per Unit	Tax Amount
County Tax - 2017		54,596,538	2.2	180,300.00	12.854959	2,317.75
Town Tax - 2017		486,474	0.5	180,300.00	4.152014	748.61
Delevan Fire	TOTAL	10,000	0.0	180,300.00	.422232	76.13
If 65 or over, and this is your primary residence, you may be						
eligible for a Sr. Citizen exemption. You must apply by 3/1.						

Property description(s): 27 06 04

Penalty/Interest	Amount	Total Due
0.00	3,142.49	3,142.49
31.42	3,142.49	3,173.91
62.85	3,142.49	3,205.34
	0.00 31.42	0.00 3,142.49 31.42 3,142.49

TOTAL TAXES DUE

\$3,142.49

Apply For Third Party Notification By: 12/15/2017

CHECK BOX [] AND RETURN ENTIRE BILL FOR RECEIPT

Bill No. 001208 2017 TOWN & COUNTY TAXES 044200 13.004-1-26.3 RECEIVER'S STUB Freedom Town of: Pay By: 01/31/2017 **Bank Code** 0.00 3.142.49 3.142.49 School: Yorkshire/pioneer 02/28/2017 31.42 3,142.49 3,173.91 Property Address: 2554 Stone Quarry Rd TOTAL TAXES DUE 03/31/2017 62.85 3,142.49 3,205.34 \$3,142.49

Tingue David J Tingue Sonya 2554 Stone Quarry Rd Delevan, NY 14042



* For Fiscal Year 01/01/2017 to 12/31/2017

* Warrant Date 01/01/2017

Bill No. Sequence No.

14.93

001209 1232

Page No.

1232 1 of 1

MAKE CHECKS PAYABLE TO:

Freedom Tax Collector 1188 Eagle Street POB 89 Sandusky, NY 14133

716-492-0961 ext 1

TO PAY IN PERSON

1188 Eagle St Mon 9:00AM-1PM Wed noon-3PM (Jan only) Thurs 12-3PM (Jan only) & 6-8 Fri 9:00AM-1PM

Fri 9:00AM-1PM Sat 9:00AM - Noon

Tingue Douglas Tingue Susan 11819 Sparks Rd Freedom, NY 14065

SWIS S/B/L ADDRESS & LEGAL DESCRIPTION & CK DIGIT

044200 6.003-1-7

Address: 11819 Sparks Rd

Town of: Freedom

School: Yorkshire/pioneer

NYS Tax & Finance School District Code:

186.850

100.00

186,850

240 - Rural res Roll Sect. 1

Parcel Acreage: Account No. 0829

Count No. 002

Bank Code

Estimated State Aid:

CNTY 21,300,484

TOWN 92,000

PROPERTY TAXPAYER'S BILL OF RIGHTS

The Total Assessed Value of this property is:

The **Uniform Percentage of Value** used to establish assessments in your municipality was: The assessor estimates the **Full Market Value** of this property **as of July 1, 2015 was:**

If you feel your assessment is too high, you have the right to seek a reduction in the future. For further information, please talk to your assessor or go to www.cattco.org/real_property. Please note that the period for filing complaints on the above assessment has passed.

 Exemption
 Value
 Tax Purpose
 Full Value Estimate
 Exemption
 Value
 Tax Purpose
 Full Value Estimate

 Vetwar Cts
 12,000 CO/TOWN/SCH
 12,000
 12,000
 12,000
 12,000
 12,000
 12,000
 12,000
 12,000
 12,000
 12,000
 12,000
 12,000
 12,000
 12,000
 12,000
 12,000
 12,000
 12,000
 12,000
 12,000
 12,000
 12,000
 12,000
 12,000
 12,000
 12,000
 12,000
 12,000
 12,000
 12,000
 12,000
 12,000
 12,000
 12,000
 12,000
 12,000
 12,000
 12,000
 12,000
 12,000
 12,000
 12,000
 12,000
 12,000
 12,000
 12,000
 12,000
 12,000
 12,000
 12,000
 12,000
 12,000
 12,000
 12,000
 12,000
 12,000
 12,000
 12,000
 12,000
 12,000
 12,000
 12,000
 12,000
 12,000
 12,000
 12,000
 12,000
 12,000
 12,000
 12,000
 12,000
 12,0

PROPERTY TAXE Taxing Purpose	<u>ES</u>	Total Tax Levy	% Change From Prior Year	Taxable Assessed Value or Units	Rates per \$1000 or per Unit	Tax Amount
Ct T 2017		£4.506.520	2.2	174 950 00	12.054050	2.247.60
County Tax - 2017		54,596,538	2.2	174,850.00	12.854959	2,247.69
Town Tax - 2017		486,474	0.5	174,850.00	4.152014	725.98
Arcade Fire	TOTAL	45,669	-13.8	186,850.00	.542396	101.35
If 65 or over, and this is your primary residence, you may be						
eligible for a Sr. Citizen exemption. You must apply by 3/1.						
For more information, call your assessor at 716/492-0961						

Property description(s): 07 06 04

Penalty/Interest	<u>Amount</u>	Total Due
0.00	3,075.02	3,075.02
30.75	3,075.02	3,105.77
61.50	3,075.02	3,136.52
	0.00 30.75	0.00 3,075.02 30.75 3,075.02

TOTAL TAXES DUE

\$3,075.02

Apply For Third Party Notification By: 12/15/2017

Taxes paid by _____CA CH

CHECK BOX [] AND RETURN ENTIRE BILL FOR RECEIPT

Bill No. 2017 TOWN & COUNTY TAXES 001209 RECEIVER'S STUB 044200 6.003-1-7 Freedom Town of: Pay By: 01/31/2017 **Bank Code** 0.00 3.075.02 3.075.02 School: Yorkshire/pioneer 02/28/2017 30.75 3,075.02 3,105.77 Property Address: 11819 Sparks Rd TOTAL TAXES DUE 03/31/2017 61.50 3,075.02 3,136.52 \$3,075.02

Tingue Douglas Tingue Susan 11819 Sparks Rd Freedom, NY 14065



* For Fiscal Year 01/01/2017 to 12/31/2017

* Warrant Date 01/01/2017

Bill No. Sequence No.

001210 1233

Page No. 1233

MAKE CHECKS PAYABLE TO:

Freedom Tax Collector 1188 Eagle Street POB 89 Sandusky, NY 14133

716-492-0961 ext 1

TO PAY IN PERSON

Sat 9:00AM - Noon

1188 Eagle St Mon 9:00AM-1PM Wed noon-3PM (Jan only) Thurs 12-3PM (Jan only) & 6-8 Fri 9:00AM-1PM

Tingue Gene 10731 Rte. 16 Delevan, NY 14042

SWIS S/B/L ADDRESS & LEGAL DESCRIPTION & CK DIGIT

044200 14.002-2-7.5 Address: 58 Freedom Rd **Town of:** Freedom

School: Yorkshire/pioneer

NYS Tax & Finance School District Code:

33.500

100.00

33.500

270 - Mfg housing Roll Sect. 1

17.10

Parcel Acreage: Account No. 1151

Bank Code

Estimated State Aid:

CNTY 21,300,484

TOWN 92,000

PROPERTY TAXPAYER'S BILL OF RIGHTS

The Total Assessed Value of this property is:

The **Uniform Percentage of Value** used to establish assessments in your municipality was:

The assessor estimates the **Full Market Value** of this property **as of July 1, 2015 was:**

If you feel your assessment is too high, you have the right to seek a reduction in the future. For further information, please talk to your assessor or go to www.cattco.org/real_property. Please note that the period for filing complaints on the above assessment has passed.

Exemption Value Tax Purpose Full Value Estimate Exemption Value Tax Purpose Full Value Estimate

PROPERTY TAXES <u>Taxing Purpose</u>	Total Tax Levy	% Change From <u>Prior Year</u>	Taxable Assessed Value or Units	Rates per \$1000 or per Unit	Tax Amount
County Tax - 2017	54,596,538	2.2	33,500.00	12.854959	430.64
Town Tax - 2017	486,474	0.5	33,500.00	4.152014	139.09
School Relevy					497.91
Arcade Fire TO	TAL 45,669	-13.8	33,500.00	.542396	18.17
If 65 or over, and this is yo	our primary residence, you may be				
eligible for a Sr. Citizen ex	emption. You must apply by 3/1.				

eligible for a Sr. Citizen exemption. You must apply by 3/1 For more information, call your assessor at 716/492-0961 Taxes from one or more prior levies remain due and owing. For payment information contact the County Treasurers

Office at 716/701-3296 or 716/938-2290.

CONTINUED FAILURE TO PAY ALL OF THE TAXES LEVIED AGAINST THE

PROPERTY WILL RESULT IN THE LOSS OF YOUR PROPERTY.

Property description(s): 05 06 03

PENALTY SCHEDULE	Penalty/Interest	<u>Amount</u>	Total Due
Due By: 01/31/2017	0.00	1,085.81	1,085.81
02/28/2017	10.86	1,085.81	1,096.67
03/31/2017	21.72	1,085.81	1,107.53

TOTAL TAXES DUE

\$1,085.81

001210

Apply For Third Party Notification By: 12/15/2017

Freedom

Yorkshire/pioneer

58 Freedom Rd

Taxes paid by _____CA CH

CHECK BOX [] AND RETURN ENTIRE BILL FOR RECEIPT

2017 TOWN & COUNTY TAXES RECEIVER'S STUB

 Pay By:
 01/31/2017
 0.00
 1,085.81
 1,085.81

 02/28/2017
 10.86
 1,085.81
 1,096.67

 03/31/2017
 21.72
 1,085.81
 1,107.53

TOTAL TAXES DUE \$1,085.81

044200 14.002-2-7.5

** Prior Taxes Due **

Bill No.

Bank Code

Tingue Gene 10731 Rte. 16 Delevan, NY 14042

Town of:

School:

Property Address:



* For Fiscal Year 01/01/2017 to 12/31/2017

* Warrant Date 01/01/2017

Bill No. Sequence No.

001211 1234

Page No. 1 of 1

MAKE CHECKS PAYABLE TO:

Freedom Tax Collector 1188 Eagle Street POB 89 Sandusky, NY 14133

716-492-0961 ext 1

TO PAY IN PERSON

1188 Eagle St Mon 9:00AM-1PM Wed noon-3PM (Jan only) Thurs 12-3PM (Jan only) & 6-8 Fri 9:00AM-1PM

Fri 9:00AM-1PM Sat 9:00AM - Noon

Tingue Michael 11644 Worden Rd Delevan, NY 14042

SWIS S/B/L ADDRESS & LEGAL DESCRIPTION & CK DIGIT

044200 14.002-2-25 Address: 363 Freedom Rd

Town of: Freedom

School: Yorkshire/pioneer

NYS Tax & Finance School District Code: 230 - 3 Family Res Roll Sect. 1

25,000

100.00

25,000

Parcel Dimensions: 132.00 X 82.00

Account No. 0087

Bank Code

Estimated State Aid:

CNTY 21,300,484

TOWN 92,000

PROPERTY TAXPAYER'S BILL OF RIGHTS

The Total Assessed Value of this property is:

For more information, call your assessor at 716/492-0961

The **Uniform Percentage of Value** used to establish assessments in your municipality was:

The assessor estimates the **Full Market Value** of this property **as of July 1, 2015 was:**

If you feel your assessment is too high, you have the right to seek a reduction in the future. For further information, please talk to your assessor or go to www.cattco.org/real_property. Please note that the period for filing complaints on the above assessment has passed.

<u>Exemption</u> <u>Value</u> <u>Tax Purpose</u> <u>Full Value Estimate</u> <u>Exemption</u> <u>Value</u> <u>Tax Purpose</u> <u>Full Value Estimate</u>

PROPERTY TAXI	E <u>S</u>		% Change From	Taxable Assessed Value or Units	Rates per \$1000		
Taxing Purpose		Total Tax Levy	Prior Year		or per Unit	Tax Amount	
County Tax - 2017		54,596,538	2.2	25,000.00	12.854959	321.37	
Town Tax - 2017		486,474	0.5	25,000.00	4.152014	103.80	
Arcade Fire	TOTAL	45,669	-13.8	25,000.00	.542396	13.56	
If 65 or over, and this is your primary residence, you may be							
eligible for a Sr. Citizen exemption. You must apply by 3/1.							

Property description(s): 13 06 03

PENALTY SCHEDULE	Penalty/Interest	<u>Amount</u>	Total Due
Due By: 01/31/2017	0.00	438.73	438.73
02/28/2017	4.39	438.73	443.12
03/31/2017	8.77	438.73	447.50

TOTAL TAXES DUE

\$438.73

Apply For Third Party Notification By: 12/15/2017

Taxes paid by _____CA CH

CHECK BOX [] AND RETURN ENTIRE BILL FOR RECEIPT

Bill No. 001211 2017 TOWN & COUNTY TAXES 044200 RECEIVER'S STUB 14.002-2-25 Town of: Freedom Pay By: 01/31/2017 **Bank Code** 0.00 438.73 438.73 School: Yorkshire/pioneer 02/28/2017 4.39 438.73 443.12 Property Address: 363 Freedom Rd TOTAL TAXES DUE 447.50 03/31/2017 8.77 438.73 \$438.73

Tingue Michael 11644 Worden Rd Delevan, NY 14042



* For Fiscal Year 01/01/2017 to 12/31/2017

* Warrant Date 01/01/2017

Bill No. Sequence No. Page No.

001212 1235

1 of 1

MAKE CHECKS PAYABLE TO:

Freedom Tax Collector 1188 Eagle Street POB 89 Sandusky, NY 14133

716-492-0961 ext 1

TO PAY IN PERSON

1188 Eagle St Mon 9:00AM-1PM Wed noon-3PM (Jan only) Thurs 12-3PM (Jan only) & 6-8

Fri 9:00AM-1PM Sat 9:00AM - Noon

Tingue Michael 11644 Worden Rd Delevan, NY 14042 SWIS S/B/L ADDRESS & LEGAL DESCRIPTION & CK DIGIT

14.003-1-6 044200

Address: 10780 Sandbank Rd

Town of: Freedom

School: Yorkshire/pioneer

NYS Tax & Finance School District Code:

71,400

100.00

71,400

312 - Vac w/imprv Roll Sect. 1

21.49

Parcel Acreage:

Account No.

Bank Code

Estimated State Aid:

CNTY 21,300,484

TOWN 92,000

PROPERTY TAXPAYER'S BILL OF RIGHTS

The Total Assessed Value of this property is:

The Uniform Percentage of Value used to establish assessments in your municipality was: The assessor estimates the Full Market Value of this property as of July 1, 2015 was:

If you feel your assessment is too high, you have the right to seek a reduction in the future. For further information, please talk to your assessor or go to www.cattco.org/real_property. Please note that the period for filing complaints on the above assessment has passed.

For more information, call your assessor at 716/492-0961

Value Tax Purpose Full Value Estimate Value Exemption Exemption Tax Purpose Full Value Estimate

PROPERTY TAXES Taxing Purpose	Total Tax Levy	% Change From Prior Year	Taxable Assessed Value or Units	Rates per \$1000 or per Unit	Tax Amount		
		 -					
County Tax - 2017	54,596,538	2.2	71,400.00	12.854959	917.84		
Town Tax - 2017	486,474	0.5	71,400.00	4.152014	296.45		
Famersville Fire To	OTAL 18,920	-6.8	71,400.00	.922197	65.84		
If 65 or over, and this is your primary residence, you may be							
eligible for a Sr. Citizen exemption. You must apply by 3/1.							

Property description(s): 36 06 03

PENALTY SCHEDULE	Penaity/Interest	Amount	<u> 1 otal Due</u>
Due By: 01/31/2017	0.00	1,280.13	1,280.13
02/28/2017	12.80	1,280.13	1,292.93
03/31/2017	25.60	1,280.13	1,305.73

TOTAL TAXES DUE

\$1,280.13

Apply For Third Party Notification By: 12/15/2017

CHECK BOX [] AND RETURN ENTIRE BILL FOR RECEIPT

Bill No. 001212 2017 TOWN & COUNTY TAXES 044200 RECEIVER'S STUB 14.003-1-6 Town of: Freedom Pay By: 01/31/2017 **Bank Code** 0.00 1.280.13 1.280.13 School: Yorkshire/pioneer 02/28/2017 12.80 1,280.13 1,292.93 Property Address: 10780 Sandbank Rd TOTAL TAXES DUE 03/31/2017 25.60 1,280.13 1,305.73 \$1,280.13

Tingue Michael 11644 Worden Rd Delevan, NY 14042



* For Fiscal Year 01/01/2017 to 12/31/2017

* Warrant Date 01/01/2017

Bill No. Sequence No.

5.35

Page No.

001213

1236 1 of 1

SWIS S/B/L ADDRESS & LEGAL DESCRIPTION & CK DIGIT TO PAY IN PERSON

MAKE CHECKS PAYABLE TO: Freedom Tax Collector 1188 Eagle Street POB 89

Sandusky, NY 14133

716-492-0961 ext 1

1188 Eagle St Mon 9:00AM-1PM Wed noon-3PM (Jan only) Thurs 12-3PM (Jan only) & 6-8

Fri 9:00AM-1PM Sat 9:00AM - Noon

Tingue Michael J 11644 Worden Rd Delevan, NY 14042

6.004-1-4.1 044200 Address: 259 Bray Rd Town of: Freedom

School: Yorkshire/pioneer

NYS Tax & Finance School District Code:

312 - Vac w/imprv

Roll Sect. 1

Parcel Acreage:

Account No.

Bank Code

CNTY 21,300,484 **Estimated State Aid:**

17,400

100.00

17,400

TOWN 92,000

PROPERTY TAXPAYER'S BILL OF RIGHTS

The Total Assessed Value of this property is:

The Uniform Percentage of Value used to establish assessments in your municipality was: The assessor estimates the Full Market Value of this property as of July 1, 2015 was:

If you feel your assessment is too high, you have the right to seek a reduction in the future. For further information, please talk to your assessor or go to www.cattco.org/real_property. Please note that the period for filing complaints on the above assessment has passed.

Value Tax Purpose Full Value Estimate Value Exemption Exemption Tax Purpose Full Value Estimate

PROPERTY TAXI	E <u>S</u>		% Change From	Taxable Assessed Value or Units	Rates per \$1000		
Taxing Purpose		Total Tax Levy	Prior Year	Tunusci i zisesseu Vuitue or einius	or per Unit	Tax Amount	
County Tax - 2017		54,596,538	2.2	17,400.00	12.854959	223.68	
Town Tax - 2017		486,474	0.5	17,400.00	4.152014	72.25	
Arcade Fire	TOTAL	45,669	-13.8	17,400.00	.542396	9.44	
If 65 or over, and th	is is your prima	ry residence, you may be					
eligible for a Sr. Cit	eligible for a Sr. Citizen exemption. You must apply by 3/1.						
For more information	For more information, call your assessor at 716/492-0961						

Property description(s): 16 06 03

PENALTY SCHEDULE	Penaity/Interest	<u>Amount</u>	Total Due
Due By: 01/31/2017	0.00	305.37	305.37
02/28/2017	3.05	305.37	308.42
03/31/2017	6.11	305.37	311.48

TOTAL TAXES DUE

\$305.37

Apply For Third Party Notification By: 12/15/2017

CHECK BOX [] AND RETURN ENTIRE BILL FOR RECEIPT

Bill No. 2017 TOWN & COUNTY TAXES 001213 044200 RECEIVER'S STUB 6.004-1-4.1 Freedom Town of: Pay By: 01/31/2017 **Bank Code** 0.00 305.37 305.37 School: Yorkshire/pioneer 02/28/2017 3.05 305.37 308.42 Property Address: 259 Bray Rd TOTAL TAXES DUE 03/31/2017 305.37 311.48 6.11 \$305.37

Tingue Michael J 11644 Worden Rd Delevan, NY 14042



* For Fiscal Year 01/01/2017 to 12/31/2017

* Warrant Date 01/01/2017

Bill No. Sequence No.

1.29

001214

1237

Page No. 1 of 1

MAKE CHECKS PAYABLE TO:

Freedom Tax Collector 1188 Eagle Street POB 89 Sandusky, NY 14133

716-492-0961 ext 1

TO PAY IN PERSON

1188 Eagle St Mon 9:00AM-1PM Wed noon-3PM (Jan only)

Thurs 12-3PM (Jan only) & 6-8

Fri 9:00AM-1PM Sat 9:00AM - Noon

Townsend Elwood Townsend Leona 529 Gilmore Rd

Farmersville Station.NY 14060

SWIS S/B/L ADDRESS & LEGAL DESCRIPTION & CK DIGIT

23.002-2-13.4 044200 Address: 529 Gilmore Rd

Town of: Freedom

Yorkshire/pioneer School:

NYS Tax & Finance School District Code:

72,000

100.00

72,000

210 - 1 Family Res Roll Sect. 1

Parcel Acreage:

Account No.

Bank Code

Estimated State Aid:

CNTY 21,300,484

TOWN 92,000

PROPERTY TAXPAYER'S BILL OF RIGHTS

The Total Assessed Value of this property is:

The Uniform Percentage of Value used to establish assessments in your municipality was: The assessor estimates the Full Market Value of this property as of July 1, 2015 was:

If you feel your assessment is too high, you have the right to seek a reduction in the future. For further information, please talk to your assessor or go to www.cattco.org/real_property. Please note that the period for filing complaints

on the above assessment has passed.

Exemption	<u>Value</u> <u>Tax Purpose</u>	Full Value Estimate	<u>Exemption</u>	<u>Value</u> <u>Tax Purpose</u>	Full Value Estimate
Aged C/t/s	36,000 COUNTY	36,000	Aged C/t/s	36,000 TOWN	36,000

PROPERTY TAXES Taxing Purpose	<u>s</u>	Total Tax Levy	% Change From <u>Prior Year</u>	Taxable Assessed Value or Units	Rates per \$1000 or per Unit	Tax Amount
County Tax - 2017		54,596,538	2.2	36,000.00	12.854959	462.78
Town Tax - 2017		486,474	0.5	36,000.00	4.152014	149.47
Famersville Fire	TOTAL	18,920	-6.8	72,000.00	.922197	66.40
If 65 or over, and this is your primary residence, you may be						
eligible for a Sr. Citiz	en exemption.	You must apply by 3/1.				
For more information	, call your ass	essor at 716/492-0961				

Property description(s): 17 06 03

Penalty/Interest	<u>Amount</u>	Total Due
0.00	678.65	678.65
6.79	678.65	685.44
13.57	678.65	692.22
	0.00 6.79	0.00 678.65 6.79 678.65

TOTAL TAXES DUE

\$678.65

Apply For Third Party Notification By: 12/15/2017

CHECK BOX [] AND RETURN ENTIRE BILL FOR RECEIPT

Bill No. 001214 2017 TOWN & COUNTY TAXES 044200 23.002-2-13.4 RECEIVER'S STUB Town of: Freedom Pay By: 01/31/2017 **Bank Code** 0.00 678.65 678.65 School: Yorkshire/pioneer 02/28/2017 6.79 678.65 685.44 Property Address: 529 Gilmore Rd TOTAL TAXES DUE 03/31/2017 678.65 692.22 13.57 \$678.65

Townsend Elwood Townsend Leona 529 Gilmore Rd Farmersville Station, NY 14060



* For Fiscal Year 01/01/2017 to 12/31/2017

* Warrant Date 01/01/2017

Bill No. Sequence No.

Page No.

001215

1238 1 of 1

MAKE CHECKS PAYABLE TO:

Freedom Tax Collector 1188 Eagle Street POB 89 Sandusky, NY 14133

716-492-0961 ext 1

TO PAY IN PERSON

1188 Eagle St Mon 9:00AM-1PM Wed noon-3PM (Jan only) Thurs 12-3PM (Jan only) & 6-8 Fri 9:00AM-1PM

Sat 9:00AM - Noon

Trabert Jenny A Trabert Robert L Jr 11540 North Rd Freedom, NY 14065

SWIS S/B/L ADDRESS & LEGAL DESCRIPTION & CK DIGIT

044200 6.004-1-44.8 Address: 11540 North Rd Town of: Freedom

Yorkshire/pioneer School:

NYS Tax & Finance School District Code:

115,600

100.00

115,600

Roll Sect. 1 210 - 1 Family Res Parcel Acreage: 3.80

Account No.

Bank Code

Estimated State Aid:

CNTY 21,300,484

TOWN 92,000

PROPERTY TAXPAYER'S BILL OF RIGHTS

The Total Assessed Value of this property is:

The Uniform Percentage of Value used to establish assessments in your municipality was: The assessor estimates the Full Market Value of this property as of July 1, 2015 was:

If you feel your assessment is too high, you have the right to seek a reduction in the future. For further information, please talk to your assessor or go to www.cattco.org/real_property. Please note that the period for filing complaints

on the above assessment has passed.

Exemption	Value	Tax Purpose	Full Value Estimate	Exemption	Value	Tax Purpose	Full Value Estimate
------------------	-------	-------------	---------------------	------------------	-------	-------------	---------------------

PROPERTY TAXI Taxing Purpose	<u>ES</u>	Total Tax Levy	% Change From <u>Prior Year</u>	Taxable Assessed Value or Units	Rates per \$1000 or per Unit	Tax Amount		
County Tax - 2017		54,596,538	2.2	115,600.00	12.854959	1,486.03		
Town Tax - 2017		486,474	0.5	115,600.00	4.152014	479.97		
School Relevy						1,279.92		
Arcade Fire	TOTAL	45,669	-13.8	115,600.00	.542396	62.70		
If 65 or over, and th	If 65 or over, and this is your primary residence, you may be							
eligible for a Sr. Cit	izen exemption.	You must apply by 3/1.						
For more information	n call vour acces	ssor at 716/492-0961						

For more information, call your assessor at 716/492-0961 Taxes from one or more prior levies remain due and owing. For payment information contact the County Treasurers

Office at 716/701-3296 or 716/938-2290.

CONTINUED FAILURE TO PAY ALL OF THE TAXES LEVIED AGAINST THE

PROPERTY WILL RESULT IN THE LOSS OF YOUR PROPERTY.

Property description(s): 15 06 03

PENALTY SCHEDULE	Penalty/Interest	Amount	Total Due	TOTAL TAXES DIE
Due By: 01/31/2017	0.00	3,308.62	3,308.62	TOTAL TAXES DUE
02/28/2017	33.09	3,308.62	3,341.71	
03/31/2017	66.17	3,308.62	3,374.79	

\$3,308.62

Apply For Third Party Notification By: 12/15/2017

CHECK BOX [] AND RETURN ENTIRE BILL FOR RECEIPT

Town of:	Freedom	2017 TOWN & COUNTY TAXES RECEIVER'S STUB				Bill No. 044200	001215 6.004-1-44.8
School:	Yorkshire/pioneer	Pay By: 01/31/2017	0.00	3,308.62	3,308.62	Bank Code	e
Property Address:	11540 North Rd	02/28/2017 03/31/2017	33.09 66.17	3,308.62 3,308.62	3,341.71 3,374.79	TOTAL '	FAXES DUE \$3,308.62

Trabert Jenny A Trabert Robert L Jr 11540 North Rd Freedom, NY 14065

** Prior Taxes Due **

* For Fiscal Year 01/01/2017 to 12/31/2017

* Warrant Date 01/01/2017

Bill No. Sequence No.

001216 1239

Page No. 1 of 1

MAKE CHECKS PAYABLE TO:

Freedom Tax Collector 1188 Eagle Street POB 89 Sandusky, NY 14133

716-492-0961 ext 1

TO PAY IN PERSON

1188 Eagle St Mon 9:00AM-1PM Wed noon-3PM (Jan only) Thurs 12-3PM (Jan only) & 6-8 Fri 9:00AM-1PM

Sat 9:00AM - Noon

Tucker Wilma J PO Box 51 Sandusky, NY 14133

SWIS S/B/L ADDRESS & LEGAL DESCRIPTION & CK DIGIT

14.005-1-33 044200 Address: 11472 Rte 98 Town of: Freedom

School: Yorkshire/pioneer

NYS Tax & Finance School District Code:

88.500

100.00

88.500

210 - 1 Family Res Roll Sect. 1 **Parcel Dimensions:** 80.00 X 85.00

Account No.

Bank Code

Estimated State Aid:

CNTY 21,300,484

TOWN 92,000

PROPERTY TAXPAYER'S BILL OF RIGHTS

The Total Assessed Value of this property is:

For more information, call your assessor at 716/492-0961

The Uniform Percentage of Value used to establish assessments in your municipality was: The assessor estimates the Full Market Value of this property as of July 1, 2015 was:

If you feel your assessment is too high, you have the right to seek a reduction in the future. For further information, please talk to your assessor or go to www.cattco.org/real_property. Please note that the period for filing complaints on the above assessment has passed.

Value Tax Purpose Full Value Estimate Value Exemption Exemption Tax Purpose Full Value Estimate

PROPERTY TAXE	E <u>S</u>		% Change From	Taxable Assessed Value or Units	Rates per \$1000	
Taxing Purpose		Total Tax Levy	Prior Year		or per Unit	Tax Amount
County Tax - 2017		54,596,538	2.2	88,500.00	12.854959	1,137.66
Town Tax - 2017		486,474	0.5	88,500.00	4.152014	367.45
Arcade Fire	TOTAL	45,669	-13.8	88,500.00	.542396	48.00
Light	TOTAL	2,500	0.0	88,500.00	.249813	22.11
If 65 or over, and this is your primary residence, you may be						
eligible for a Sr. Citizen exemption. You must apply by 3/1.						

Property description(s): 38 06 03

PENALTY SCHEDULE	renaity/interest	Amount	<u> 1 otai Due</u>	
Due By: 01/31/2017	0.00	1,575.22	1,575.22	
02/28/2017	15.75	1,575.22	1,590.97	
03/31/2017	31.50	1,575.22	1,606.72	

TOTAL TAXES DUE

\$1,575.22

Apply For Third Party Notification By: 12/15/2017

CHECK BOX [] AND RETURN ENTIRE BILL FOR RECEIPT

Bill No. 001216 2017 TOWN & COUNTY TAXES 044200 RECEIVER'S STUB 14.005-1-33 Town of: Freedom Pay By: 01/31/2017 **Bank Code** 0.00 1.575.22 1,575.22 School: Yorkshire/pioneer 02/28/2017 15.75 1,575.22 1,590.97 Property Address: 11472 Rte 98 TOTAL TAXES DUE 03/31/2017 31.50 1,575.22 1,606.72 \$1,575.22

Tucker Wilma J PO Box 51 Sandusky, NY 14133



* For Fiscal Year 01/01/2017 to 12/31/2017

* Warrant Date 01/01/2017

Bill No. Sequence No.

001217 1240

Page No. 1 of 1

MAKE CHECKS PAYABLE TO:

Freedom Tax Collector 1188 Eagle Street POB 89 Sandusky, NY 14133

716-492-0961 ext 1

TO PAY IN PERSON

Sat 9:00AM - Noon

1188 Eagle St Mon 9:00AM-1PM Wed noon-3PM (Jan only) Thurs 12-3PM (Jan only) & 6-8 Fri 9:00AM-1PM

Turk Michael T Turk Donna M 11879 North Rd Freedom, NY 14065

SWIS S/B/L ADDRESS & LEGAL DESCRIPTION & CK DIGIT

6.004-1-4.27 044200 Address: 11879 North Rd Town of: Freedom

Yorkshire/pioneer School:

NYS Tax & Finance School District Code:

77,200

100.00

77,200

270 - Mfg housing Roll Sect. 1

14.45

Parcel Acreage: Account No.

Bank Code

Estimated State Aid:

CNTY 21,300,484

TOWN 92,000

PROPERTY TAXPAYER'S BILL OF RIGHTS

For more information, call your assessor at 716/492-0961

The Total Assessed Value of this property is:

The Uniform Percentage of Value used to establish assessments in your municipality was: The assessor estimates the Full Market Value of this property as of July 1, 2015 was:

If you feel your assessment is too high, you have the right to seek a reduction in the future. For further information, please talk to your assessor or go to www.cattco.org/real_property. Please note that the period for filing complaints on the above assessment has passed.

Value Tax Purpose Full Value Estimate Value Exemption Exemption Tax Purpose Full Value Estimate

PROPERTY TAXES Taxing Purpose	<u>S</u>	Total Tax Levy	% Change From <u>Prior Year</u>	Taxable Assessed Value or Units	Rates per \$1000 or per Unit	Tax Amount
County Tax - 2017		54,596,538	2.2	77,200.00	12.854959	992.40
Town Tax - 2017		486,474	0.5	77,200.00	4.152014	320.54
Arcade Fire	TOTAL	45,669	-13.8	77,200.00	.542396	41.87
If 65 or over, and this is your primary residence, you may be						
eligible for a Sr. Citizen exemption. You must apply by 3/1.						

Property description(s): 16 06 03

PENALTY SCHEDULE	renaity/interest	Amount	Total Due
Due By: 01/31/2017	0.00	1,354.81	1,354.81
02/28/2017	13.55	1,354.81	1,368.36
03/31/2017	27.10	1,354.81	1,381.91

TOTAL TAXES DUE

\$1,354.81

Apply For Third Party Notification By: 12/15/2017

CHECK BOX [] AND RETURN ENTIRE BILL FOR RECEIPT

Bill No. 001217 2017 TOWN & COUNTY TAXES 044200 6.004-1-4.27 RECEIVER'S STUB Town of: Freedom Pay By: 01/31/2017 **Bank Code** 0.00 1.354.81 1.354.81 School: Yorkshire/pioneer 02/28/2017 13.55 1,354.81 1,368.36 Property Address: 11879 North Rd TOTAL TAXES DUE 03/31/2017 27.10 1,354.81 1,381.91 \$1,354.81

Turk Michael T Turk Donna M 11879 North Rd Freedom, NY 14065



* For Fiscal Year 01/01/2017 to 12/31/2017

* Warrant Date 01/01/2017

Bill No. Sequence No. Page No. 001218 1241

1241 1 of 1

SWIS S/B/L ADDRESS & LEGAL DESCRIPTION & CK DIGIT

MAKE CHECKS PAYABLE TO:

Freedom Tax Collector 1188 Eagle Street POB 89 Sandusky, NY 14133

716-492-0961 ext 1

TO PAY IN PERSON

1188 Eagle St Mon 9:00AM-1PM Wed noon-3PM (Jan only) Thurs 12-3PM (Jan only) & 6-8

Fri 9:00AM-1PM Sat 9:00AM - Noon

TURK MICHAEL T. TURK DONNA M. 11879 North Rd Freedom, NY 14065 **044200 6.004-1-4.26 Address:** 11875 North R

Address: 11875 North Rd Town of: Freedom

School: Yorkshire/pioneer

NYS Tax & Finance School District Code:

210 - 1 Family Res Roll Sect. 1
Parcel Acreage: 7.55

78,000

100.00

78,000

Parcel Acreage: Account No. 1278

Estimated State Aid:

Bank Code

CNTY 21,300,484

TOWN 92,000

PROPERTY TAXPAYER'S BILL OF RIGHTS

The Total Assessed Value of this property is:

The Uniform Percentage of Value used to establish assessments in your municipality was:

The assessor estimates the Full Market Value of this property as of July 1, 2015 was:

If you feel your assessment is too high, you have the right to seek a reduction in the future. For further information, please talk to your assessor or go to www.cattco.org/real_property. Please note that the period for filing complaints

on the above assessment has passed.

For more information, call your assessor at 716/492-0961

Exemption Value Tax Purpose Full Value Estimate **Exemption** Value Tax Purpose Full Value Estimate

PROPERTY TAXES <u>Taxing Purpose</u>		Total Tax Levy	% Change From <u>Prior Year</u>	Taxable Assessed Value or Units	Rates per \$1000 or per Unit	Tax Amount
County Tax - 2017		54,596,538	2.2	78,000.00	12.854959	1,002.69
Town Tax - 2017		486,474	0.5	78,000.00	4.152014	323.86
Arcade Fire	TOTAL	45,669	-13.8	78,000.00	.542396	42.31
If 65 or over, and this is your primary residence, you may be						
eligible for a Sr. Citizen exemption. You must apply by 3/1.						

Property description(s): 16 06 03

Ff 226.05

PENALTY SCHEDULE	Penalty/Interest	Amount	Total Due	
Due By: 01/31/2017	0.00	1,368.86	1,368.86	
02/28/2017	13.69	1,368.86	1,382.55	
03/31/2017	27.38	1,368.86	1,396.24	

TOTAL TAXES DUE

\$1,368.86

Apply For Third Party Notification By: 12/15/2017

Freedom

Yorkshire/pioneer

11875 North Rd

Taxes paid by _____CA CH

CHECK BOX [] AND RETURN ENTIRE BILL FOR RECEIPT

2017 TOWN & COUNTY TAXES RECEIVER'S STUB

RECEIVER'S STUB
Pay By: 01/31/2017 0.00 1,

 By:
 01/31/2017
 0.00
 1,368.86
 1,368.86

 02/28/2017
 13.69
 1,368.86
 1,382.55

 03/31/2017
 27.38
 1,368.86
 1,396.24

Bank Code TOTAL TAXES DUE

044200 6.004-1-4.26

Bill No.

\$1,368.86

001218

TURK MICHAEL T. TURK DONNA M. 11879 North Rd Freedom, NY 14065

Town of:

School:

Property Address:



* For Fiscal Year 01/01/2017 to 12/31/2017

* Warrant Date 01/01/2017

Bill No. Sequence No.

001219 1242

Page No. 1 of 1

MAKE CHECKS PAYABLE TO:

Freedom Tax Collector 1188 Eagle Street POB 89 Sandusky, NY 14133

716-492-0961 ext 1

TO PAY IN PERSON

1188 Eagle St Mon 9:00AM-1PM Wed noon-3PM (Jan only) Thurs 12-3PM (Jan only) & 6-8 Fri 9:00AM-1PM

Sat 9:00AM - Noon

Unger Christopher Unger Nancy L 11500 Nys Řte 98 PO Box 85 Sandusky, NY 14133

SWIS S/B/L ADDRESS & LEGAL DESCRIPTION & CK DIGIT

14.005-1-27 044200 Address: 11500 Rte 98 Town of: Freedom

School: Yorkshire/pioneer

NYS Tax & Finance School District Code:

58,000

210 - 1 Family Res Roll Sect. 1 Parcel Acreage: 1.55

Account No.

Bank Code

Estimated State Aid:

CNTY 21,300,484

TOWN 92,000

PROPERTY TAXPAYER'S BILL OF RIGHTS

The Total Assessed Value of this property is:

The Uniform Percentage of Value used to establish assessments in your municipality was: 100.00 The assessor estimates the Full Market Value of this property as of July 1, 2015 was: 58,000

If you feel your assessment is too high, you have the right to seek a reduction in the future. For further information, please talk to your assessor or go to www.cattco.org/real_property. Please note that the period for filing complaints on the above assessment has passed.

Value Tax Purpose Full Value Estimate Value Exemption Exemption Tax Purpose Full Value Estimate 8,700 CO/TOWN/SCH Vetwar Cts 8,700

PROPERTY TA Taxing Purpose		Total Tax Levy	% Change From <u>Prior Year</u>	Taxable Assessed Value or Units	Rates per \$1000 or per Unit	Tax Amount
County Tax - 201	7	54,596,538	2.2	49,300.00	12.854959	633.75
Town Tax - 2017		486,474	0.5	49,300.00	4.152014	204.69
School Relevy						294.50
Arcade Fire	TOTAL	45,669	-13.8	58,000.00	.542396	31.46
Light	TOTAL	2,500	0.0	58,000.00	.249813	14.49
If 65 or over, and	this is your prima	ry residence, you may be				
11 11 6 6 6	a	37 . 1 1 0/1				

eligible for a Sr. Citizen exemption. You must apply by 3/1. For more information, call your assessor at 716/492-0961 Taxes from one or more prior levies remain due and owing. For payment information contact the County Treasurers

Office at 716/701-3296 or 716/938-2290.

CONTINUED FAILURE TO PAY ALL OF THE TAXES LEVIED AGAINST THE

PROPERTY WILL RESULT IN THE LOSS OF YOUR PROPERTY.

Property description(s): 38 06 03

PENALTY SCHEDULE	Penaity/Interest	<u>Amount</u>	Total Due
Due By: 01/31/2017	0.00	1,178.89	1,178.89
02/28/2017	11.79	1,178.89	1,190.68
03/31/2017	23.58	1,178.89	1,202.47

TOTAL TAXES DUE

\$1,178.89

** Prior Taxes Due **

Apply For Third Party Notification By: 12/15/2017

CHECK BOX [] AND RETURN ENTIRE BILL FOR RECEIPT

Bill No. 001219 2017 TOWN & COUNTY TAXES 044200 14.005-1-27 RECEIVER'S STUB Town of: Freedom Pay By: 01/31/2017 **Bank Code** 0.00 1.178.89 1.178.89 School: Yorkshire/pioneer 02/28/2017 11.79 1,178.89 1,190.68 Property Address: 11500 Rte 98 TOTAL TAXES DUE 03/31/2017 1,178.89 1,202.47 23.58 \$1,178.89

Unger Christopher Unger Nancy L 11500 Nys Rte 98 PO Box 85 Sandusky, NY 14133



* For Fiscal Year 01/01/2017 to 12/31/2017

Bill No. Sequence No.

001220 1243

Page No. 1 of 1

* Warrant Date 01/01/2017

MAKE CHECKS PAYABLE TO:

Freedom Tax Collector 1188 Eagle Street POB 89 Sandusky, NY 14133

716-492-0961 ext 1

TO PAY IN PERSON

1188 Eagle St Mon 9:00AM-1PM Wed noon-3PM (Jan only) Thurs 12-3PM (Jan only) & 6-8

Fri 9:00AM-1PM Sat 9:00AM - Noon

Unger Christopher F., III Unger Lisa M.

11654 Rte 98 Freedom, NY 14065

SWIS S/B/L ADDRESS & LEGAL DESCRIPTION & CK DIGIT

6.003-2-16 044200 Address: 11654 Rte 98 Town of: Freedom

School: Yorkshire/pioneer

NYS Tax & Finance School District Code:

129,000

100.00

129,000

210 - 1 Family Res Roll Sect. 1 **Parcel Dimensions:** 80.00 X 150.00

Account No. 0222 **Bank Code** 017

Estimated State Aid:

CNTY 21,300,484

TOWN 92,000

PROPERTY TAXPAYER'S BILL OF RIGHTS

The Total Assessed Value of this property is:

The Uniform Percentage of Value used to establish assessments in your municipality was: The assessor estimates the Full Market Value of this property as of July 1, 2015 was:

If you feel your assessment is too high, you have the right to seek a reduction in the future. For further information, please talk to your assessor or go to www.cattco.org/real_property. Please note that the period for filing complaints

on the above assessment has passed.

eligible for a Sr. Citizen exemption. You must apply by 3/1. For more information, call your assessor at 716/492-0961

Value Tax Purpose Full Value Estimate Value Exemption Exemption Tax Purpose Full Value Estimate Vetwar Cts 12,000 CO/TOWN/SCH 12,000

PROPERTY TAXE Taxing Purpose	<u>es</u>	Total Tax Levy	% Change From <u>Prior Year</u>	Taxable Assessed Value or Units	Rates per \$1000 or per Unit	Tax Amount
County Tax - 2017		54,596,538	2.2	117,000.00	12.854959	1,504.03
Town Tax - 2017		486,474	0.5	117,000.00	4.152014	485.79
Arcade Fire	TOTAL	45,669	-13.8	129,000.00	.542396	69.97
Light	TOTAL	2,500	0.0	129,000.00	.249813	32.23
If 65 or over, and this is your primary residence, you may be						

Property description(s): 07 06 04

Penalty/Interest	<u>Amount</u>	Total Due
0.00	2,092.02	2,092.02
20.92	2,092.02	2,112.94
41.84	2,092.02	2,133.86
	0.00 20.92	0.00 2,092.02 20.92 2,092.02

TOTAL TAXES DUE

\$2,092.02

Apply For Third Party Notification By: 12/15/2017

CHECK BOX [] AND RETURN ENTIRE BILL FOR RECEIPT

Bill No. 001220 2017 TOWN & COUNTY TAXES 044200 RECEIVER'S STUB 6.003-2-16 Town of: Freedom Pay By: 01/31/2017 Bank Code 017 0.00 2,092.02 2,092.02 School: Yorkshire/pioneer 02/28/2017 20.92 2,092.02 2,112.94 Property Address: 11654 Rte 98 TOTAL TAXES DUE 2,133.86 03/31/2017 41.84 2,092.02 \$2,092.02

Unger Christopher F., III Unger Lisa M. 11654 Rte 98 Freedom, NY 14065



* For Fiscal Year 01/01/2017 to 12/31/2017

* Warrant Date 01/01/2017

Bill No. Sequence No.

001221

1244 1 of 1

Page No.

MAKE CHECKS PAYABLE TO:

Freedom Tax Collector 1188 Eagle Street POB 89 Sandusky, NY 14133

716-492-0961 ext 1

TO PAY IN PERSON

1188 Eagle St Mon 9:00AM-1PM Wed noon-3PM (Jan only) Thurs 12-3PM (Jan only) & 6-8

Fri 9:00AM-1PM Sat 9:00AM - Noon

Uplinger Richard E Gursslin Sandra L(ha 59 Freedom Rd Freedom, NY 14065

SWIS S/B/L ADDRESS & LEGAL DESCRIPTION & CK DIGIT

044200 14.002-2-7.2 Address: 59 Freedom Rd Town of: Freedom

Yorkshire/pioneer School:

NYS Tax & Finance School District Code:

100,200

100.00

100,200

210 - 1 Family Res Roll Sect. 1 4.40

Parcel Acreage: Account No.

Bank Code

Estimated State Aid:

CNTY 21,300,484

TOWN 92,000

PROPERTY TAXPAYER'S BILL OF RIGHTS

The Total Assessed Value of this property is:

The Uniform Percentage of Value used to establish assessments in your municipality was: The assessor estimates the Full Market Value of this property as of July 1, 2015 was:

If you feel your assessment is too high, you have the right to seek a reduction in the future. For further information, please talk to your assessor or go to www.cattco.org/real_property. Please note that the period for filing complaints on the above assessment has passed.

For more information, call your assessor at 716/492-0961

Value Tax Purpose Full Value Estimate Value Exemption Exemption Tax Purpose Full Value Estimate

PROPERTY TAXES <u>Taxing Purpose</u>		Total Tax Levy	% Change From <u>Prior Year</u>	Taxable Assessed Value or Units	Rates per \$1000 or per Unit	Tax Amount
County Tax - 2017		54,596,538	2.2	100,200.00	12.854959	1,288.07
Town Tax - 2017		486,474	0.5	100,200.00	4.152014	416.03
Arcade Fire	TOTAL	45,669	-13.8	100,200.00	.542396	54.35
If 65 or over, and this is your primary residence, you may be						
eligible for a Sr. Citizen exemption. You must apply by 3/1.						

Property description(s): 05 06 03

Penalty/Interest	<u>Amount</u>	Total Due
0.00	1,758.45	1,758.45
17.58	1,758.45	1,776.03
35.17	1,758.45	1,793.62
	0.00 17.58	0.00 1,758.45 17.58 1,758.45

TOTAL TAXES DUE

\$1,758.45

Apply For Third Party Notification By: 12/15/2017

CHECK BOX [] AND RETURN ENTIRE BILL FOR RECEIPT

Bill No. 2017 TOWN & COUNTY TAXES 001221 044200 14.002-2-7.2 RECEIVER'S STUB Town of: Freedom Pay By: 01/31/2017 **Bank Code** 0.00 1.758.45 1.758.45 School: Yorkshire/pioneer 02/28/2017 17.58 1,758.45 1,776.03 Property Address: 59 Freedom Rd TOTAL TAXES DUE 03/31/2017 35.17 1,758.45 1,793.62 \$1,758.45

Uplinger Richard E Gursslin Sandra L(ha 59 Freedom Rd Freedom, NY 14065



* For Fiscal Year 01/01/2017 to 12/31/2017

* Warrant Date 01/01/2017

Bill No. Sequence No. Page No.

001222 1245

1 of 1

MAKE CHECKS PAYABLE TO:

Freedom Tax Collector 1188 Eagle Street POB 89 Sandusky, NY 14133

716-492-0961 ext 1

TO PAY IN PERSON

1188 Eagle St Mon 9:00AM-1PM Wed noon-3PM (Jan only) Thurs 12-3PM (Jan only) & 6-8 Fri 9:00AM-1PM

Sat 9:00AM - Noon

Urbanski John D Urbanski Sandra J 10183 Blue St Delvan, NY 14042 SWIS S/B/L ADDRESS & LEGAL DESCRIPTION & CK DIGIT

23.001-1-1.3 044200 Address: 10183 Blue St Town of: Freedom

School: Yorkshire/pioneer

NYS Tax & Finance School District Code: 240 - Rural res Roll Sect. 1

Parcel Acreage: 138.35

186,700

100.00

186,700

Account No.

Bank Code

Estimated State Aid:

CNTY 21,300,484

TOWN 92,000

PROPERTY TAXPAYER'S BILL OF RIGHTS

The Total Assessed Value of this property is:

The Uniform Percentage of Value used to establish assessments in your municipality was: The assessor estimates the Full Market Value of this property as of July 1, 2015 was:

If you feel your assessment is too high, you have the right to seek a reduction in the future. For further information, please talk to your assessor or go to www.cattco.org/real_property. Please note that the period for filing complaints on the above assessment has passed.

Value Tax Purpose Full Value Estimate Value Exemption Exemption Tax Purpose Full Value Estimate

PROPERTY TAXES	<u>s</u>		% Change From	Taxable Assessed Value or Units	Rates per \$1000	
Taxing Purpose		Total Tax Levy	Prior Year		or per Unit	Tax Amount
County Tax - 2017		54,596,538	2.2	186,700.00	12.854959	2,400.02
Town Tax - 2017		486,474	0.5	186,700.00	4.152014	775.18
Famersville Fire	TOTAL	18,920	-6.8	186,700.00	.922197	172.17
If 65 or over, and this is your primary residence, you may be						
eligible for a Sr. Citizen exemption. You must apply by 3/1.						
For more information, call your assessor at 716/492-0961						

Ff 480.70 Property description(s): 01 06 04

PENALTY SCHEDULE	Penalty/Interest	Amount	Total Due
Due By: 01/31/2017	0.00	3,347.37	3,347.37
02/28/2017	33.47	3,347.37	3,380.84
03/31/2017	66.95	3,347.37	3,414.32

TOTAL TAXES DUE

\$3,347.37

Apply For Third Party Notification By: 12/15/2017

CHECK BOX [] AND RETURN ENTIRE BILL FOR RECEIPT

Bill No. 001222 2017 TOWN & COUNTY TAXES 044200 23.001-1-1.3 RECEIVER'S STUB Town of: Freedom Pay By: 01/31/2017 **Bank Code** 0.00 3.347.37 3,347.37 School: Yorkshire/pioneer 02/28/2017 33.47 3,347.37 3,380.84 Property Address: 10183 Blue St TOTAL TAXES DUE 03/31/2017 66.95 3,347.37 3,414.32 \$3,347.37

Urbanski John D Urbanski Sandra J 10183 Blue St Delvan, NY 14042



* For Fiscal Year 01/01/2017 to 12/31/2017

* Warrant Date 01/01/2017

Bill No. Sequence No.

001223 1246

Page No. 1 of 1

MAKE CHECKS PAYABLE TO:

Freedom Tax Collector 1188 Eagle Street POB 89 Sandusky, NY 14133

716-492-0961 ext 1

TO PAY IN PERSON

Sat 9:00AM - Noon

1188 Eagle St Mon 9:00AM-1PM Wed noon-3PM (Jan only) Thurs 12-3PM (Jan only) & 6-8 Fri 9:00AM-1PM

Vacinek Kelly Vacinek Kristy 2074 Edmunds Rd Freedom, NY 14065

SWIS S/B/L ADDRESS & LEGAL DESCRIPTION & CK DIGIT

13.004-1-4.14 044200 Address: 2074 Edmunds Rd

Town of: Freedom

Yorkshire/pioneer School:

NYS Tax & Finance School District Code:

210 - 1 Family Res Roll Sect. 1 4.85

Parcel Acreage: 1494 Account No. **Bank Code** 041

Estimated State Aid:

CNTY 21,300,484

TOWN 92,000

PROPERTY TAXPAYER'S BILL OF RIGHTS

The Total Assessed Value of this property is:

The Uniform Percentage of Value used to establish assessments in your municipality was: The assessor estimates the Full Market Value of this property as of July 1, 2015 was:

If you feel your assessment is too high, you have the right to seek a reduction in the future. For further information, please talk to your assessor or go to www.cattco.org/real_property. Please note that the period for filing complaints on the above assessment has passed.

Value Tax Purpose Full Value Estimate Exemption

Value Exemption Tax Purpose Full Value Estimate

148,400

100.00

148,400

PROPERTY TAXE	E <u>S</u>		% Change From	Taxable Assessed Value or Units	Rates per \$1000	
Taxing Purpose		Total Tax Levy	Prior Year		or per Unit	Tax Amount
County Tax - 2017		54,596,538	2.2	148,400.00	12.854959	1,907.68
Town Tax - 2017		486,474	0.5	148,400.00	4.152014	616.16
Delevan Fire	TOTAL	10,000	0.0	148,400.00	.422232	62.66
If 65 or over, and this is your primary residence, you may be						
eligible for a Sr. Citizen exemption. You must apply by 3/1.						
For more information, call your assessor at 716/492-0961						

PENALTY SCHEDULE	Penalty/Interest	Amount	Total Due	TOTAL
Due By: 01/31/2017	0.00	2,586.50	2,586.50	TOTAL 7
02/28/2017	25.87	2,586.50	2,612.37	
03/31/2017	51.73	2,586.50	2,638.23	

TAXES DUE

\$2,586.50

001223

Apply For Third Party Notification By: 12/15/2017

Freedom

Yorkshire/pioneer

2074 Edmunds Rd

CHECK BOX [] AND RETURN ENTIRE BILL FOR RECEIPT

2017 TOWN & COUNTY TAXES RECEIVER'S STUB

Pay By: 01/31/2017 0.00 2.586.50 2,586.50 02/28/2017 25.87 2,586.50 2,612.37 03/31/2017 51.73 2,586.50 2,638.23

TOTAL TAXES DUE \$2,586.50

Bank Code 041

044200 13.004-1-4.14

Bill No.

Vacinek Kelly Vacinek Kristv 2074 Edmunds Rd Freedom, NY 14065

Town of:

School:

Property Address:



* For Fiscal Year 01/01/2017 to 12/31/2017

* Warrant Date 01/01/2017

Bill No. Sequence No.

001224

1247

Page No. 1 of 1

MAKE CHECKS PAYABLE TO:

Freedom Tax Collector 1188 Eagle Street POB 89 Sandusky, NY 14133

716-492-0961 ext 1

TO PAY IN PERSON

1188 Eagle St Mon 9:00AM-1PM Wed noon-3PM (Jan only) Thurs 12-3PM (Jan only) & 6-8

Fri 9:00AM-1PM Sat 9:00AM - Noon

Valvo Anthony J 10474 Blue St Delevan, NY 14042

SWIS S/B/L ADDRESS & LEGAL DESCRIPTION & CK DIGIT

23.001-1-2 044200 Address: 10474 Blue St Town of: Freedom

School: Yorkshire/pioneer

NYS Tax & Finance School District Code: 210 - 1 Family Res Roll Sect. 1

79,300

100.00

79,300

Parcel Acreage: 4.45 0048

Account No. **Bank Code** 017

Estimated State Aid:

CNTY 21,300,484

TOWN 92,000

PROPERTY TAXPAYER'S BILL OF RIGHTS

The Total Assessed Value of this property is:

The Uniform Percentage of Value used to establish assessments in your municipality was: The assessor estimates the Full Market Value of this property as of July 1, 2015 was:

If you feel your assessment is too high, you have the right to seek a reduction in the future. For further information, please talk to your assessor or go to www.cattco.org/real_property. Please note that the period for filing complaints on the above assessment has passed.

For more information, call your assessor at 716/492-0961

Value Tax Purpose Full Value Estimate Value Exemption Exemption Tax Purpose Full Value Estimate

PROPERTY TAXE Taxing Purpose	E <u>S</u>	Total Tax Levy	% Change From <u>Prior Year</u>	Taxable Assessed Value or Units	Rates per \$1000 or per Unit	Tax Amount	
County Tax - 2017		54,596,538	2.2	79,300.00	12.854959	1,019.40	
Town Tax - 2017		486,474	0.5	79,300.00	4.152014	329.25	
Famersville Fire	TOTAL	18,920	-6.8	79,300.00	.922197	73.13	
If 65 or over, and this is your primary residence, you may be							
eligible for a Sr. Citizen exemption. You must apply by 3/1.							

Property description(s): 34 06 03

Penaity/Interest	Amount	<u> 1 otal Due</u>
0.00	1,421.78	1,421.78
14.22	1,421.78	1,436.00
28.44	1,421.78	1,450.22
	0.00 14.22	14.22 1,421.78

TOTAL TAXES DUE

\$1,421.78

Apply For Third Party Notification By: 12/15/2017

CHECK BOX [] AND RETURN ENTIRE BILL FOR RECEIPT

Bill No. 2017 TOWN & COUNTY TAXES 001224 044200 RECEIVER'S STUB 23.001-1-2 Town of: Freedom Pay By: 01/31/2017 Bank Code 017 0.00 1.421.78 1,421.78 School: Yorkshire/pioneer 02/28/2017 14.22 1,421.78 1,436.00 Property Address: 10474 Blue St TOTAL TAXES DUE 03/31/2017 28.44 1,421.78 1,450.22 \$1,421.78

Valvo Anthony J 10474 Blue St Delevan, NY 14042



* For Fiscal Year 01/01/2017 to 12/31/2017

* Warrant Date 01/01/2017

Bill No. Sequence No.

001225 1248

Roll Sect. 1

Page No. 1 of 1

MAKE CHECKS PAYABLE TO:

Freedom Tax Collector 1188 Eagle Street POB 89 Sandusky, NY 14133

716-492-0961 ext 1

TO PAY IN PERSON

Sat 9:00AM - Noon

1188 Eagle St Mon 9:00AM-1PM Wed noon-3PM (Jan only) Thurs 12-3PM (Jan only) & 6-8 Fri 9:00AM-1PM

Vickman Lowell L Vickman Leanne L 11346 Bixby Hill Rd Delevan, NY 14042

SWIS S/B/L ADDRESS & LEGAL DESCRIPTION & CK DIGIT

13.002-1-3.6 044200

Address: 11346 Bixby Hill Rd

Town of: Freedom

School: Yorkshire/pioneer

NYS Tax & Finance School District Code:

270 - Mfg housing 1.10

40,600

100.00

40,600

Parcel Acreage:

Account No.

Estimated State Aid:

Bank Code

CNTY 21,300,484

TOWN 92,000

PROPERTY TAXPAYER'S BILL OF RIGHTS

The Total Assessed Value of this property is:

The Uniform Percentage of Value used to establish assessments in your municipality was:

The assessor estimates the Full Market Value of this property as of July 1, 2015 was:

If you feel your assessment is too high, you have the right to seek a reduction in the future. For further information, please talk to your assessor or go to www.cattco.org/real_property. Please note that the period for filing complaints

on the above assessment has passed. Exemption Value Tax Purnose Full Value Estimate Value Tax Purpose Exemption Full Value Estimate

Exemption	value <u>Tax Fulpose</u> <u>Full</u>	value Estimate	Exemption	value Tax Turpose	1 un value Estimate
Vetcom Cts	10,150 CO/TOWN/SCH	10,150	Aged C/t	10,658 COUNTY	10,658
Aged C/t	10,658 TOWN	10,658			

PROPERTY TAXE	<u>S</u>		% Change From	Taxable Assessed Value or Units	Rates per \$1000		
Taxing Purpose		Total Tax Levy	Prior Year		or per Unit	Tax Amount	
County Tax - 2017		54,596,538	2.2	19,792.00	12.854959	254.43	
Town Tax - 2017		486,474	0.5	19,792.00	4.152014	82.18	
Delevan Fire	TOTAL	10,000	0.0	40,600.00	.422232	17.14	
If 65 or over, and this	If 65 or over, and this is your primary residence, you may be						
eligible for a Sr. Citizen exemption. You must apply by 3/1.							
For more information	For more information, call your assessor at 716/492-0961						

Property description(s): 22 06 04

renaity/interest	Amount	1 otal Due
0.00	353.75	353.75
3.54	353.75	357.29
7.08	353.75	360.83
	3.54	0.00 353.75 3.54 353.75

TOTAL TAXES DUE

\$353.75

Apply For Third Party Notification By: 12/15/2017

CHECK BOX [] AND RETURN ENTIRE BILL FOR RECEIPT

Bill No. 2017 TOWN & COUNTY TAXES 001225 044200 13.002-1-3.6 RECEIVER'S STUB Freedom Town of: Pay By: 01/31/2017 Bank Code 0.00 353.75 353.75 School: Yorkshire/pioneer 02/28/2017 3.54 353.75 357.29 Property Address: 11346 Bixby Hill Rd TOTAL TAXES DUE 03/31/2017 7.08 353.75 360.83 \$353.75

Vickman Lowell L Vickman Leanne L 11346 Bixby Hill Rd Delevan, NY 14042



* For Fiscal Year 01/01/2017 to 12/31/2017

* Warrant Date 01/01/2017

Bill No. Sequence No.

001226

Page No. 1 of 1

1249

SWIS S/B/L ADDRESS & LEGAL DESCRIPTION & CK DIGIT

MAKE CHECKS PAYABLE TO:

Freedom Tax Collector 1188 Eagle Street POB 89 Sandusky, NY 14133

716-492-0961 ext 1

TO PAY IN PERSON 1188 Eagle St Mon 9:00AM-1PM Wed noon-3PM (Jan only) Thurs 12-3PM (Jan only) & 6-8 Fri 9:00AM-1PM

Sat 9:00AM - Noon

Vieira Lidia C

2227 Middlesmoor Cres

Burlington, Ontario, Canada L7P

6.004-1-13 044200

Address: Scotch Rd Town of: Freedom

Yorkshire/pioneer School:

NYS Tax & Finance School District Code:

42,700

260 - Seasonal res Roll Sect. 1 **Parcel Dimensions:** 157.60 X 264.80

Account No.

Bank Code

Estimated State Aid:

CNTY 21,300,484

TOWN 92,000

PROPERTY TAXPAYER'S BILL OF RIGHTS

The Total Assessed Value of this property is:

For more information, call your assessor at 716/492-0961

The Uniform Percentage of Value used to establish assessments in your municipality was:

100.00 The assessor estimates the Full Market Value of this property as of July 1, 2015 was: 42,700

If you feel your assessment is too high, you have the right to seek a reduction in the future. For further information, please talk to your assessor or go to www.cattco.org/real_property. Please note that the period for filing complaints on the above assessment has passed.

Value Tax Purpose Full Value Estimate Value Exemption Exemption Tax Purpose Full Value Estimate

PROPERTY TAXI	E <u>S</u>		% Change From	Taxable Assessed Value or Units	Rates per \$1000		
Taxing Purpose		Total Tax Levy	Prior Year		or per Unit	Tax Amount	
County Tax - 2017		54,596,538	2.2	42,700.00	12.854959	548.91	
Town Tax - 2017		486,474	0.5	42,700.00	4.152014	177.29	
Arcade Fire	TOTAL	45,669	-13.8	42,700.00	.542396	23.16	
If 65 or over, and this is your primary residence, you may be							
eligible for a Sr. Citizen exemption. You must apply by 3/1.							

Property description(s): 07 06 03 Blooming Hill Sd Lot 22

Penalty/Interest	<u>Amount</u>	Total Due
0.00	749.36	749.36
7.49	749.36	756.85
14.99	749.36	764.35
	0.00 7.49	0.00 749.36 7.49 749.36

TOTAL TAXES DUE

\$749.36

\$749.36

Apply For Third Party Notification By: 12/15/2017

Bill No.

CHECK BOX [] AND RETURN ENTIRE BILL FOR RECEIPT

001226 2017 TOWN & COUNTY TAXES RECEIVER'S STUB 044200 6.004-1-13 Freedom Pay By: 01/31/2017 **Bank Code** 0.00 749.36 749.36 Yorkshire/pioneer 02/28/2017 7.49 749.36 756.85 TOTAL TAXES DUE Scotch Rd 03/31/2017 14.99 749.36 764.35

Vieira Lidia C 2227 Middlesmoor Cres Burlington, Ontario, Canada L7P

Town of:

School:

Property Address:



* For Fiscal Year 01/01/2017 to 12/31/2017

* Warrant Date 01/01/2017

Bill No. Sequence No. Page No. 001227 1250

1250 1 of 1

MAKE CHECKS PAYABLE TO:

Freedom Tax Collector 1188 Eagle Street POB 89 Sandusky, NY 14133

716-492-0961 ext 1

TO PAY IN PERSON

Sat 9:00AM - Noon

1188 Eagle St Mon 9:00AM-1PM Wed noon-3PM (Jan only) Thurs 12-3PM (Jan only) & 6-8 Fri 9:00AM-1PM

Vince Charles Vince Bonnie 11277 Hughes Rd Freedom, NY 14065

SWIS S/B/L ADDRESS & LEGAL DESCRIPTION & CK DIGIT

044200 14.002-1-18.1 Address: 11277 Hughes Rd Freedom

School: Yorkshire/pioneer

NYS Tax & Finance School District Code:

210 - 1 Family Res **Roll Sect.** 1 **Parcel Acreage:** 1.85 **Account No.** 0467

Account No. 0467 Bank Code 041

Estimated State Aid:

CNTY 21,300,484

TOWN 92,000

PROPERTY TAXPAYER'S BILL OF RIGHTS
The Total Assessed Value of this property is:

For more information, call your assessor at 716/492-0961

The Total Assessed Value of this property is:

The **Uniform Percentage of Value** used to establish assessments in your municipality was:

100.00

The assessor estimates the **Full Market Value** of this property **as of July 1, 2015 was:**133,900

If you feel your assessment is too high, you have the right to seek a reduction in the future. For further information, please talk to your assessor or go to www.cattco.org/real_property. Please note that the period for filing complaints

on the above assessment has passed.

Exemption Value Tax Purpose Full Value Estimate

<u>Exemption</u> <u>Value Tax Purpose</u> <u>Full Value Estimate</u>

PROPERTY TAX	KES		% Change From	Taxable Assessed Value or Units	Rates per \$1000	
Taxing Purpose		Total Tax Levy	Prior Year		or per Unit	Tax Amount
County Tax - 2017	7	54,596,538	2.2	133,900.00	12.854959	1,721.28
Town Tax - 2017		486,474	0.5	133,900.00	4.152014	555.95
Arcade Fire	TOTAL	45,669	-13.8	133,900.00	.542396	72.63
If 65 or over, and this is your primary residence, you may be						
eligible for a Sr. Citizen exemption. You must apply by 3/1.						

Property description(s): 21/22 06 03

PENALTY SCHEDULE	Penalty/Interest	Amount	Total Due	TOTAL TAXES DIE
Due By: 01/31/2017	0.00	2,349.86	2,349.86	TOTAL TAXES DUE
02/28/2017	23.50	2,349.86	2,373.36	
03/31/2017	47.00	2,349.86	2,396.86	

\$2,349.86

Apply For Third Party Notification By: 12/15/2017

Taxes paid by _____CA CH

CHECK BOX [] AND RETURN ENTIRE BILL FOR RECEIPT

Bill No. 001227 2017 TOWN & COUNTY TAXES 044200 14.002-1-18.1 RECEIVER'S STUB Freedom Town of: Pay By: 01/31/2017 Bank Code 041 0.00 2,349.86 2,349.86 School: Yorkshire/pioneer 02/28/2017 23.50 2,349.86 2,373.36 Property Address: 11277 Hughes Rd TOTAL TAXES DUE 03/31/2017 47.00 2,349.86 2,396.86 \$2,349.86

Vince Charles Vince Bonnie 11277 Hughes Rd Freedom, NY 14065



* For Fiscal Year 01/01/2017 to 12/31/2017

* Warrant Date 01/01/2017

Bill No. Sequence No.

001228 1251

Page No. 1 of 1

MAKE CHECKS PAYABLE TO:

Freedom Tax Collector 1188 Eagle Street POB 89 Sandusky, NY 14133

716-492-0961 ext 1

TO PAY IN PERSON

Sat 9:00AM - Noon

1188 Eagle St Mon 9:00AM-1PM Wed noon-3PM (Jan only) Thurs 12-3PM (Jan only) & 6-8 Fri 9:00AM-1PM

Virga David 1484 Pratt Rd Freedom, NY 14133

SWIS S/B/L ADDRESS & LEGAL DESCRIPTION & CK DIGIT

14.005-1-11 044200 Address: 11505 Rte 98 Town of: Freedom

Yorkshire/pioneer School:

NYS Tax & Finance School District Code:

210 - 1 Family Res Roll Sect. 1 **Parcel Dimensions:** 98.00 X 200.00

Account No.

Bank Code

CNTY 21,300,484 **Estimated State Aid:** 64,100

100.00

64,100

TOWN 92,000

PROPERTY TAXPAYER'S BILL OF RIGHTS

The Total Assessed Value of this property is:

The Uniform Percentage of Value used to establish assessments in your municipality was: The assessor estimates the Full Market Value of this property as of July 1, 2015 was:

If you feel your assessment is too high, you have the right to seek a reduction in the future. For further information, please talk to your assessor or go to www.cattco.org/real_property. Please note that the period for filing complaints

on the above assessment has passed.

Exemption	Value	Tax Purpose	Full Value Estimate	Exemption	Value	Tax Purpose	Full Value Estimate
------------------	-------	-------------	---------------------	------------------	-------	-------------	---------------------

PROPERTY TAX Taxing Purpose	ŒS	Total Tax Levy	% Change From <u>Prior Year</u>	Taxable Assessed Value or Units	Rates per \$1000 or per Unit	Tax Amount	
County Tax - 2017		54,596,538	2.2	64,100.00	12.854959	824.00	
Town Tax - 2017		486,474	0.5	64,100.00	4.152014	266.14	
Arcade Fire	TOTAL	45,669	-13.8	64,100.00	.542396	34.77	
Light	TOTAL	2,500	0.0	64,100.00	.249813	16.01	
If 65 or over, and this is your primary residence, you may be							
eligible for a Sr. Citizen exemption. You must apply by 3/1.							
For more information, call your assessor at 716/492-0961							

Property description(s): 38 06 03

PENALTY SCHEDU	LE <u>Penaity/Interest</u>	<u>Amount</u>	Total Due
Due By: 01/31/2017	0.00	1,140.92	1,140.92
02/28/2017	11.41	1,140.92	1,152.33
03/31/2017	22.82	1,140.92	1,163.74

TOTAL TAXES DUE

\$1,140.92

Apply For Third Party Notification By: 12/15/2017

CHECK BOX [] AND RETURN ENTIRE BILL FOR RECEIPT

Bill No. 001228 2017 TOWN & COUNTY TAXES 044200 RECEIVER'S STUB 14.005-1-11 Town of: Freedom Pay By: 01/31/2017 **Bank Code** 0.00 1.140.92 1.140.92 School: Yorkshire/pioneer 02/28/2017 11.41 1,140.92 1,152.33 Property Address: 11505 Rte 98 TOTAL TAXES DUE 1,140.92 03/31/2017 22.82 1,163.74 \$1,140.92

Virga David 1484 Pratt Rd Freedom, NY 14133



* For Fiscal Year 01/01/2017 to 12/31/2017

* Warrant Date 01/01/2017

Bill No. Sequence No. Page No.

001229 1252

1 of 1

Roll Sect. 1

MAKE CHECKS PAYABLE TO:

Freedom Tax Collector 1188 Eagle Street POB 89 Sandusky, NY 14133

716-492-0961 ext 1

TO PAY IN PERSON

1188 Eagle St Mon 9:00AM-1PM Wed noon-3PM (Jan only) Thurs 12-3PM (Jan only) & 6-8 Fri 9:00AM-1PM

Sat 9:00AM - Noon

Virga David Virga Joelle 1484 Pratt Rd Freedom, NY 14065

SWIS S/B/L ADDRESS & LEGAL DESCRIPTION & CK DIGIT

14.005-2-45 044200 Address: 1484 Pratt Rd Town of: Freedom

Yorkshire/pioneer School:

NYS Tax & Finance School District Code:

100,700

100.00

100,700

210 - 1 Family Res Parcel Acreage: 9.90 Account No. 0746

Bank Code 017

Estimated State Aid:

CNTY 21,300,484

TOWN 92,000

PROPERTY TAXPAYER'S BILL OF RIGHTS

The Total Assessed Value of this property is:

For more information, call your assessor at 716/492-0961

The Uniform Percentage of Value used to establish assessments in your municipality was: The assessor estimates the Full Market Value of this property as of July 1, 2015 was:

If you feel your assessment is too high, you have the right to seek a reduction in the future. For further information, please talk to your assessor or go to www.cattco.org/real_property. Please note that the period for filing complaints on the above assessment has passed.

Value Tax Purpose Full Value Estimate Value Exemption Exemption Tax Purpose Full Value Estimate

PROPERTY TAXE	<u>ES</u>		% Change From	Taxable Assessed Value or Units	Rates per \$1000	
Taxing Purpose		Total Tax Levy	Prior Year		or per Unit	Tax Amount
County Tax - 2017		54,596,538	2.2	100,700.00	12.854959	1,294.49
Town Tax - 2017		486,474	0.5	100,700.00	4.152014	418.11
Arcade Fire	TOTAL	45,669	-13.8	100,700.00	.542396	54.62
Light	TOTAL	2,500	0.0	100,700.00	.249813	25.16
If 65 or over, and this is your primary residence, you may be						
eligible for a Sr. Citizen exemption. You must apply by 3/1.						

Property description(s): 38 06 03

Penaity/Interest	Amount	<u> 1 otal Due</u>
0.00	1,792.38	1,792.38
17.92	1,792.38	1,810.30
35.85	1,792.38	1,828.23
	0.00 17.92	0.00 1,792.38 17.92 1,792.38

TOTAL TAXES DUE

\$1,792.38

Apply For Third Party Notification By: 12/15/2017

CHECK BOX [] AND RETURN ENTIRE BILL FOR RECEIPT

Bill No. 2017 TOWN & COUNTY TAXES 001229 044200 14.005-2-45 RECEIVER'S STUB Town of: Freedom Pay By: 01/31/2017 Bank Code 017 0.00 1,792,38 1,792,38 School: Yorkshire/pioneer 02/28/2017 17.92 1,792.38 1,810.30 1484 Pratt Rd Property Address: TOTAL TAXES DUE 03/31/2017 35.85 1,792.38 1,828.23 \$1,792.38

Virga David Virga Joelle 1484 Pratt Rd Freedom, NY 14065



* For Fiscal Year 01/01/2017 to 12/31/2017

* Warrant Date 01/01/2017

Bill No. Sequence No.

001230 1253

Page No. 1 of 1

MAKE CHECKS PAYABLE TO:

Freedom Tax Collector 1188 Eagle Street POB 89 Sandusky, NY 14133

716-492-0961 ext 1

TO PAY IN PERSON

1188 Eagle St Mon 9:00AM-1PM Wed noon-3PM (Jan only) Thurs 12-3PM (Jan only) & 6-8

Fri 9:00AM-1PM Sat 9:00AM - Noon

Vogel Alvin Vogel Gwendolyn 209 Freedom Rd Freedom, NY 14065

SWIS S/B/L ADDRESS & LEGAL DESCRIPTION & CK DIGIT

14.002-2-13.1 044200 Address: 209 Freedom Rd Town of: Freedom

School:

Yorkshire/pioneer NYS Tax & Finance School District Code:

210 - 1 Family Res Roll Sect. 1 **Parcel Dimensions:** 240.00 X 300.00

Account No.

Bank Code

Estimated State Aid:

59,500

100.00

CNTY 21,300,484

TOWN 92,000

PROPERTY TAXPAYER'S BILL OF RIGHTS

The Total Assessed Value of this property is:

For more information, call your assessor at 716/492-0961

The Uniform Percentage of Value used to establish assessments in your municipality was: The assessor estimates the Full Market Value of this property as of July 1, 2015 was:

59,500 If you feel your assessment is too high, you have the right to seek a reduction in the future. For further information, please talk to your assessor or go to www.cattco.org/real_property. Please note that the period for filing complaints on the above assessment has passed.

Value Tax Purpose Full Value Estimate Value Exemption Exemption Tax Purpose Full Value Estimate

PROPERTY TAXE	<u>S</u>		% Change From	Taxable Assessed Value or Units	Rates per \$1000	
Taxing Purpose		Total Tax Levy	Prior Year		or per Unit	Tax Amount
County Tax - 2017		54,596,538	2.2	59,500.00	12.854959	764.87
Town Tax - 2017		486,474	0.5	59,500.00	4.152014	247.04
Arcade Fire	TOTAL	45,669	-13.8	59,500.00	.542396	32.27
If 65 or over, and this is your primary residence, you may be						
eligible for a Sr. Citiz	zen exemption.	You must apply by 3/1.				

Property description(s): 05 06 03

Penalty/Interest	<u>Amount</u>	Total Due
0.00	1,044.18	1,044.18
10.44	1,044.18	1,054.62
20.88	1,044.18	1,065.06
	0.00 10.44	0.00 1,044.18 10.44 1,044.18

TOTAL TAXES DUE

\$1,044.18

Apply For Third Party Notification By: 12/15/2017

CHECK BOX [] AND RETURN ENTIRE BILL FOR RECEIPT

Bill No. 001230 2017 TOWN & COUNTY TAXES 044200 14.002-2-13.1 RECEIVER'S STUB Town of: Freedom Pay By: 01/31/2017 **Bank Code** 0.00 1.044.18 1.044.18 School: Yorkshire/pioneer 02/28/2017 10.44 1,044.18 1,054.62 Property Address: 209 Freedom Rd TOTAL TAXES DUE 1,044.18 03/31/2017 20.88 1,065.06 \$1,044.18

Vogel Alvin Vogel Gwendolyn 209 Freedom Rd Freedom, NY 14065



* For Fiscal Year 01/01/2017 to 12/31/2017

* Warrant Date 01/01/2017

Bill No. Sequence No.

001231 1254

Page No. 1 of 1

MAKE CHECKS PAYABLE TO:

Freedom Tax Collector 1188 Eagle Street POB 89 Sandusky, NY 14133

716-492-0961 ext 1

TO PAY IN PERSON

1188 Eagle St Mon 9:00AM-1PM Wed noon-3PM (Jan only) Thurs 12-3PM (Jan only) & 6-8

Fri 9:00AM-1PM Sat 9:00AM - Noon

Vongkhamchanh Sing Vongkhamchanh Kingkeo

11664 Rte 98 S Freedom, NY 14065

SWIS S/B/L ADDRESS & LEGAL DESCRIPTION & CK DIGIT

6.003-2-18 044200 Address: 11664 Rte 98 Town of: Freedom

School: Yorkshire/pioneer

NYS Tax & Finance School District Code:

89,300

100.00

210 - 1 Family Res Roll Sect. 1 **Parcel Dimensions:** 106.00 X 175.00

Account No. 0379 **Bank Code** 045

Estimated State Aid:

CNTY 21,300,484

TOWN 92,000

PROPERTY TAXPAYER'S BILL OF RIGHTS

The Total Assessed Value of this property is:

For more information, call your assessor at 716/492-0961

The Uniform Percentage of Value used to establish assessments in your municipality was:

The assessor estimates the Full Market Value of this property as of July 1, 2015 was: 89,300 If you feel your assessment is too high, you have the right to seek a reduction in the future. For further information,

please talk to your assessor or go to www.cattco.org/real_property. Please note that the period for filing complaints on the above assessment has passed.

Value Tax Purpose Full Value Estimate Value Exemption Exemption Tax Purpose Full Value Estimate

PROPERTY TAX	<u>ES</u>		% Change From	Taxable Assessed Value or Units	Rates per \$1000	
Taxing Purpose		Total Tax Levy	Prior Year		or per Unit	Tax Amount
County Tax - 2017		54,596,538	2.2	89,300.00	12.854959	1,147.95
Town Tax - 2017		486,474	0.5	89,300.00	4.152014	370.77
Arcade Fire	TOTAL	45,669	-13.8	89,300.00	.542396	48.44
Light	TOTAL	2,500	0.0	89,300.00	.249813	22.31
If 65 or over, and this is your primary residence, you may be						
eligible for a Sr. Citizen exemption. You must apply by 3/1.						

Property description(s): 07 06 04

Penalty/Interest	Amount	<u> 1 otai Due</u>
0.00	1,589.47	1,589.47
15.89	1,589.47	1,605.36
31.79	1,589.47	1,621.26
	0.00 15.89	0.00 1,589.47 15.89 1,589.47

TOTAL TAXES DUE

\$1,589.47

Apply For Third Party Notification By: 12/15/2017

CHECK BOX [] AND RETURN ENTIRE BILL FOR RECEIPT

Bill No. 2017 TOWN & COUNTY TAXES 001231 044200 RECEIVER'S STUB 6.003-2-18 Town of: Freedom Pay By: 01/31/2017 Bank Code 045 0.00 1.589.47 1,589,47 School: Yorkshire/pioneer 02/28/2017 15.89 1,589.47 1,605.36 Property Address: 11664 Rte 98 TOTAL TAXES DUE 03/31/2017 31.79 1,589.47 1,621.26 \$1,589.47

Vongkhamchanh Sing Vongkhamchanh Kingkeo 11664 Rte 98 S Freedom, NY 14065



* For Fiscal Year 01/01/2017 to 12/31/2017

Vosburg Gary A

Vosburg Sheila F 10587 Marble Springs Rd

PROPERTY TAXPAYER'S BILL OF RIGHTS

Delevan, NY 14042

* Warrant Date 01/01/2017

Bill No. Sequence No.

001232 1255

0. 12

Page No. 1 of 1

SWIS S/B/L ADDRESS & LEGAL DESCRIPTION & CK DIGIT

MAKE CHECKS PAYABLE TO:

Freedom Tax Collector 1188 Eagle Street POB 89 Sandusky, NY 14133

716-492-0961 ext 1

TO PAY IN PERSON
1188 Eagle St Mon 9:00AM-1PM

Wed noon-3PM (Jan only)
Thurs 12-3PM (Jan only) & 6-8

Fri 9:00AM-1PM

Sat 9:00AM - Noon

044200 13.004-1-17.1 Address: Marble Springs Rd

Town of: Freedom

School: Yorkshire/pioneer

NYS Tax & Finance School District Code:

314 - Rural vac<10 **Roll Sect.** 1

Parcel Acreage: Account No. 0504

Account No. 0304

Bank Code

Estimated State Aid: CNTY 21,300,484

3.55

TOWN 92,000

The Total Assessed Value of this property is:

12,300
The Uniform Percentage of Value used to establish assessments in your municipality was:

100.00
The assessor estimates the Full Market Value of this property as of July 1, 2015 was:

12,300

If you feel your assessment is too high, you have the right to seek a reduction in the future. For further information, please talk to your assessor or go to www.cattco.org/real_property. Please note that the period for filing complaints on the above assessment has passed.

<u>Exemption</u> <u>Value</u> <u>Tax Purpose</u> <u>Full Value Estimate</u> <u>Exemption</u> <u>Value</u> <u>Tax Purpose</u> <u>Full Value Estimate</u>

PROPERTY TAXE	E <u>S</u>		% Change From	Taxable Assessed Value or Units	Rates per \$1000	
Taxing Purpose		Total Tax Levy	Prior Year		or per Unit	Tax Amount
County Tax - 2017		54,596,538	2.2	12,300.00	12.854959	158.12
Town Tax - 2017		486,474	0.5	12,300.00	4.152014	51.07
Delevan Fire	TOTAL	10,000	0.0	12,300.00	.422232	5.19
If 65 or over, and this is your primary residence, you may be						
eligible for a Sr. Citizen exemption. You must apply by 3/1.						
For more information, call your assessor at 716/492-0961						

Property description(s): 19/27 06 04

PENALTY SCHEDULE	Penalty/Interest	<u>Amount</u>	Total Due	TOTAL
Due By: 01/31/2017	0.00	214.38	214.38	TOTAI
02/28/2017	2.14	214.38	216.52	
03/31/2017	4.29	214.38	218.67	

L TAXES DUE \$214.38

Apply For Third Party Notification By: 12/15/2017

Taxes paid by_____CA CH

CHECK BOX [] AND RETURN ENTIRE BILL FOR RECEIPT

Bill No. 001232 2017 TOWN & COUNTY TAXES 044200 13.004-1-17.1 RECEIVER'S STUB Town of: Freedom Pay By: 01/31/2017 Bank Code 0.00 214.38 214.38 School: Yorkshire/pioneer 02/28/2017 2.14 214.38 216.52 Property Address: TOTAL TAXES DUE Marble Springs Rd 03/31/2017 4.29 214.38 218.67 \$214.38

Vosburg Gary A Vosburg Sheila F 10587 Marble Springs Rd Delevan, NY 14042



* For Fiscal Year 01/01/2017 to 12/31/2017

* Warrant Date 01/01/2017

Bill No. Sequence No.

001233 1256

Page No. 1 of 1

SWIS S/B/L ADDRESS & LEGAL DESCRIPTION & CK DIGIT

MAKE CHECKS PAYABLE TO:

Freedom Tax Collector 1188 Eagle Street POB 89 Sandusky, NY 14133

716-492-0961 ext 1

TO PAY IN PERSON

1188 Eagle St Mon 9:00AM-1PM
Wed noon-3PM (Jan only)
Thurs 12-3PM (Jan only) & 6-8

Eii 0:00AM 1PM

Fri 9:00AM-1PM Sat 9:00AM - Noon

Vosburg Gary A Vosburg Sheila F 10587 Marble Springs Rd Delevan, NY 14042 044200 13.004-1-17.2

Address: 10587 Marble Springs Rd

Town of: Freedom

School: Yorkshire/pioneer

NYS Tax & Finance School District Code:

136,100

210 - 1 Family Res Roll Sect. 1

Parcel Acreage:

Account No. 0930

Estimated State Aid:

Bank Code

CNTY 21,300,484

2.20

TOWN 92,000

PROPERTY TAXPAYER'S BILL OF RIGHTS

The Total Assessed Value of this property is:

The **Uniform Percentage of Value** used to establish assessments in your municipality was: 100.00

The assessor estimates the **Full Market Value** of this property **as of July 1, 2015 was:** 136,100

If you feel your assessment is too high, you have the right to seek a reduction in the future. For further information, please talk to your assessor or go to www.cattco.org/real_property. Please note that the period for filing complaints

on the above assessment has passed.

For more information, call your assessor at 716/492-0961

<u>Exemption</u> <u>Value Tax Purpose</u> <u>Full Value Estimate</u> <u>Exemption</u> <u>Value Tax Purpose</u> <u>Full Value Estimate</u>

PROPERTY TAX	<u>ES</u>		% Change From	Taxable Assessed Value or Units	Rates per \$1000		
Taxing Purpose		Total Tax Levy	Prior Year		or per Unit	Tax Amount	
County Tax - 2017		54,596,538	2.2	136,100.00	12.854959	1,749.56	
Town Tax - 2017		486,474	0.5	136,100.00	4.152014	565.09	
Delevan Fire	TOTAL	10,000	0.0	136,100.00	.422232	57.47	
If 65 or over, and this is your primary residence, you may be							
eligible for a Sr. Citizen exemption. You must apply by 3/1							

Property description(s): 19/27 06 04

PENALTY	SCHEDULE	Penaity/Interest	<u>Amount</u>	Total Due
Due By: 0	1/31/2017	0.00	2,372.12	2,372.12
0	2/28/2017	23.72	2,372.12	2,395.84
0	3/31/2017	47.44	2,372.12	2,419.56

TOTAL TAXES DUE

\$2,372.12

Apply For Third Party Notification By: 12/15/2017

Taxes paid by _____CA CF

CHECK BOX [] AND RETURN ENTIRE BILL FOR RECEIPT

Bill No. 001233 2017 TOWN & COUNTY TAXES 044200 13.004-1-17.2 RECEIVER'S STUB Town of: Freedom Pay By: 01/31/2017 **Bank Code** 0.00 2,372,12 2,372.12 School: Yorkshire/pioneer 02/28/2017 23.72 2,372.12 2,395.84 Property Address: 10587 Marble Springs Rd TOTAL TAXES DUE 03/31/2017 47.44 2.372.12 2,419.56 \$2,372.12

Vosburg Gary A Vosburg Sheila F 10587 Marble Springs Rd Delevan, NY 14042



* For Fiscal Year 01/01/2017 to 12/31/2017

* Warrant Date 01/01/2017

Bill No. Sequence No.

001234 1257

Page No.

1 of 1

MAKE CHECKS PAYABLE TO:

Freedom Tax Collector 1188 Eagle Street POB 89 Sandusky, NY 14133

716-492-0961 ext 1

TO PAY IN PERSON

1188 Eagle St Mon 9:00AM-1PM Wed noon-3PM (Jan only) Thurs 12-3PM (Jan only) & 6-8

Fri 9:00AM-1PM Sat 9:00AM - Noon

Vosburg Gary A Vosburg Sheila F

10587 Marble Springs Rd Delevan, NY 14042

SWIS S/B/L ADDRESS & LEGAL DESCRIPTION & CK DIGIT

13.004-1-17.3 044200

Address: 10587 Marble Springs Rd

Town of: Freedom

School: Yorkshire/pioneer

NYS Tax & Finance School District Code:

312 - Vac w/imprv Roll Sect. 1 5.25

Parcel Acreage:

Account No.

Bank Code

CNTY 21,300,484 **Estimated State Aid:**

24,100

100.00

24,100

TOWN 92,000

PROPERTY TAXPAYER'S BILL OF RIGHTS

The Total Assessed Value of this property is:

The Uniform Percentage of Value used to establish assessments in your municipality was:

The assessor estimates the Full Market Value of this property as of July 1, 2015 was:

If you feel your assessment is too high, you have the right to seek a reduction in the future. For further information, please talk to your assessor or go to www.cattco.org/real_property. Please note that the period for filing complaints on the above assessment has passed.

Value Tax Purpose Full Value Estimate Value Exemption Exemption Tax Purpose Full Value Estimate

PROPERTY TAXE	E <u>S</u>		% Change From	Taxable Assessed Value or Units	Rates per \$1000	
Taxing Purpose		Total Tax Levy	Prior Year		or per Unit	Tax Amount
County Tax - 2017		54,596,538	2.2	24,100.00	12.854959	309.80
Town Tax - 2017		486,474	0.5	24,100.00	4.152014	100.06
Delevan Fire	TOTAL	10,000	0.0	24,100.00	.422232	10.18
If 65 or over, and this is your primary residence, you may be						
eligible for a Sr. Citizen exemption. You must apply by 3/1.						
For more information, call your assessor at 716/492-0961						

Property description(s): 19/27 06 04

PENALTY SCHEDULE	Penalty/Interest	<u>Amount</u>	Total Due
Due By: 01/31/2017	0.00	420.04	420.04
02/28/2017	4.20	420.04	424.24
03/31/2017	8.40	420.04	428.44

TOTAL TAXES DUE

\$420.04

Apply For Third Party Notification By: 12/15/2017

CHECK BOX [] AND RETURN ENTIRE BILL FOR RECEIPT

Bill No. 001234 2017 TOWN & COUNTY TAXES 044200 13.004-1-17.3 RECEIVER'S STUB Freedom Town of: Pay By: 01/31/2017 **Bank Code** 0.00 420.04 420.04 School: Yorkshire/pioneer 02/28/2017 4.20 420.04 424.24 Property Address: 10587 Marble Springs Rd TOTAL TAXES DUE 03/31/2017 8.40 420.04 428.44 \$420.04

Vosburg Gary A Vosburg Sheila F 10587 Marble Springs Rd Delevan, NY 14042



* For Fiscal Year 01/01/2017 to 12/31/2017

* Warrant Date 01/01/2017

Bill No. Sequence No.

001235

1258

Page No. 1 of 1

MAKE CHECKS PAYABLE TO:

Freedom Tax Collector 1188 Eagle Street POB 89 Sandusky, NY 14133

716-492-0961 ext 1

TO PAY IN PERSON

1188 Eagle St Mon 9:00AM-1PM Wed noon-3PM (Jan only) Thurs 12-3PM (Jan only) & 6-8

Fri 9:00AM-1PM Sat 9:00AM - Noon

Vosburg Julie PO Box 292

Yorkshire, NY 14173

SWIS S/B/L ADDRESS & LEGAL DESCRIPTION & CK DIGIT

044200 14.003-1-9.1 Address: 869 Phillippi Rd

Town of: Freedom

School: Yorkshire/pioneer

NYS Tax & Finance School District Code:

66,000

100.00

66,000

210 - 1 Family Res Roll Sect. 1

2.50

Parcel Acreage:

Account No.

Bank Code

Estimated State Aid:

CNTY 21,300,484

TOWN 92,000

PROPERTY TAXPAYER'S BILL OF RIGHTS

The Total Assessed Value of this property is:

The Uniform Percentage of Value used to establish assessments in your municipality was: The assessor estimates the Full Market Value of this property as of July 1, 2015 was:

If you feel your assessment is too high, you have the right to seek a reduction in the future. For further information, please talk to your assessor or go to www.cattco.org/real_property. Please note that the period for filing complaints on the above assessment has passed.

Value Tax Purpose Full Value Estimate Value Exemption Exemption Tax Purpose Full Value Estimate

PROPERTY TAXE	<u>.S</u>		% Change From	Taxable Assessed Value or Units	Rates per \$1000	
Taxing Purpose		Total Tax Levy	Prior Year	Tunus Tissessed (und of cinis	or per Unit	Tax Amount
County Tax - 2017		54,596,538	2.2	66,000.00	12.854959	848.43
Town Tax - 2017		486,474	0.5	66,000.00	4.152014	274.03
Famersville Fire	TOTAL	18,920	-6.8	66,000.00	.922197	60.87
If 65 or over, and this is your primary residence, you may be						
eligible for a Sr. Citizen exemption. You must apply by 3/1.						
For more information	a call vour acce	ssor at 716/492-0961				

Property description(s): 28 06 03

renaity/interest	Amount	1 otal Due
0.00	1,183.33	1,183.33
11.83	1,183.33	1,195.16
23.67	1,183.33	1,207.00
	11.83	0.00 1,183.33 11.83 1,183.33

TOTAL TAXES DUE

\$1,183.33

Apply For Third Party Notification By: 12/15/2017

CHECK BOX [] AND RETURN ENTIRE BILL FOR RECEIPT

Bill No. 2017 TOWN & COUNTY TAXES 001235 044200 14.003-1-9.1 RECEIVER'S STUB Freedom Town of: Pay By: 01/31/2017 **Bank Code** 0.00 1.183.33 1.183.33 School: Yorkshire/pioneer 02/28/2017 11.83 1,183.33 1,195.16 Property Address: 869 Phillippi Rd TOTAL TAXES DUE 03/31/2017 1,183.33 1,207.00 23.67 \$1,183.33

Vosburg Julie PO Box 292 Yorkshire, NY 14173



* For Fiscal Year 01/01/2017 to 12/31/2017

* Warrant Date 01/01/2017

Bill No. Sequence No.

001236 1259

Page No. 1 of 1

MAKE CHECKS PAYABLE TO:

Freedom Tax Collector 1188 Eagle Street POB 89 Sandusky, NY 14133

716-492-0961 ext 1

TO PAY IN PERSON

1188 Eagle St Mon 9:00AM-1PM Wed noon-3PM (Jan only) Thurs 12-3PM (Jan only) & 6-8 Fri 9:00AM-1PM

Sat 9:00AM - Noon

Vullo Joseph C 52 Rebecca Pk Buffalo, NY 14207 SWIS S/B/L ADDRESS & LEGAL DESCRIPTION & CK DIGIT

14.002-1-13 044200 Address: 724 Freedom Rd

Town of: Freedom

School: Yorkshire/pioneer

NYS Tax & Finance School District Code:

61.900

100.00

61.900

210 - 1 Family Res Roll Sect. 1 **Parcel Dimensions:** 70.00 X 145.00

Account No.

Bank Code

Estimated State Aid:

CNTY 21,300,484

TOWN 92,000

PROPERTY TAXPAYER'S BILL OF RIGHTS

The Total Assessed Value of this property is:

The Uniform Percentage of Value used to establish assessments in your municipality was: The assessor estimates the Full Market Value of this property as of July 1, 2015 was:

If you feel your assessment is too high, you have the right to seek a reduction in the future. For further information, please talk to your assessor or go to www.cattco.org/real_property. Please note that the period for filing complaints

on the above assessment has passed.

For more information, call your assessor at 716/492-0961

Value Tax Purpose Full Value Estimate Value Exemption Exemption Tax Purpose Full Value Estimate

PROPERTY TAX	ES		% Change From	Taxable Assessed Value or Units	Rates per \$1000	
Taxing Purpose		Total Tax Levy	Prior Year	Tunuse Tassessed Value of Chills	or per Unit	Tax Amount
County Tax - 2017		54,596,538	2.2	61,900.00	12.854959	795.72
Town Tax - 2017		486,474	0.5	61,900.00	4.152014	257.01
Arcade Fire	TOTAL	45,669	-13.8	61,900.00	.542396	33.57
If 65 or over, and this is your primary residence, you may be						
eligible for a Sr. Cit	izen exemption.	You must apply by 3/1.				

Property description(s): 21 06 03

Penalty/Interest	Amount	<u> 1 otai Due</u>
0.00	1,086.30	1,086.30
10.86	1,086.30	1,097.16
21.73	1,086.30	1,108.03
	0.00 10.86	0.00 1,086.30 10.86 1,086.30

TOTAL TAXES DUE

\$1,086.30

Apply For Third Party Notification By: 12/15/2017

CHECK BOX [] AND RETURN ENTIRE BILL FOR RECEIPT

Bill No. 001236 2017 TOWN & COUNTY TAXES 044200 RECEIVER'S STUB 14.002-1-13 Town of: Freedom Pay By: 01/31/2017 **Bank Code** 0.00 1.086.30 1.086.30 School: Yorkshire/pioneer 02/28/2017 10.86 1,086.30 1,097.16 Property Address: 724 Freedom Rd TOTAL TAXES DUE 03/31/2017 21.73 1,086.30 1,108.03 \$1,086.30

Vullo Joseph C 52 Rebecca Pk Buffalo, NY 14207



* For Fiscal Year 01/01/2017 to 12/31/2017

* Warrant Date 01/01/2017

Bill No. Sequence No.

001237 1260

Page No. 1 of 1

MAKE CHECKS PAYABLE TO:

Freedom Tax Collector 1188 Eagle Street POB 89 Sandusky, NY 14133

716-492-0961 ext 1

TO PAY IN PERSON

1188 Eagle St Mon 9:00AM-1PM Wed noon-3PM (Jan only) Thurs 12-3PM (Jan only) & 6-8

Fri 9:00AM-1PM Sat 9:00AM - Noon

Wagner Daniel 10203 Hooper Rd Delevan, NY 14042

SWIS S/B/L ADDRESS & LEGAL DESCRIPTION & CK DIGIT

22.002-3-4.32 044200

Address: Cheeseman Hill Rd

Town of: Freedom

Yorkshire/pioneer School:

NYS Tax & Finance School District Code:

19,800

100.00

19,800

314 - Rural vac<10 Roll Sect. 1

Parcel Acreage:

Account No.

Bank Code

CNTY 21,300,484 **Estimated State Aid:**

5.60

TOWN 92,000

PROPERTY TAXPAYER'S BILL OF RIGHTS

The Total Assessed Value of this property is:

The Uniform Percentage of Value used to establish assessments in your municipality was:

The assessor estimates the Full Market Value of this property as of July 1, 2015 was:

If you feel your assessment is too high, you have the right to seek a reduction in the future. For further information, please talk to your assessor or go to www.cattco.org/real_property. Please note that the period for filing complaints

on the above assessment has passed.

For more information, call your assessor at 716/492-0961

Value Tax Purpose Full Value Estimate Value Exemption Exemption Tax Purpose Full Value Estimate

PROPERTY TAXES Taxing Purpose	<u>S</u>	Total Tax Levy	% Change From <u>Prior Year</u>	Taxable Assessed Value or Units	Rates per \$1000 or per Unit	Tax Amount
County Tax - 2017		54,596,538	2.2	19,800.00	12.854959	254.53
Town Tax - 2017		486,474	0.5	19,800.00	4.152014	82.21
Delevan Fire	TOTAL	10,000	0.0	19,800.00	.422232	8.36
If 65 or over, and this is your primary residence, you may be eligible for a Sr. Citizen exemption. You must apply by 3/1.						

Property description(s): 10 06 04

PENALTY SCHEDULE	Penaity/Interest	<u>Amount</u>	Total Due
Due By: 01/31/2017	0.00	345.10	345.10
02/28/2017	3.45	345.10	348.55
03/31/2017	6.90	345.10	352.00

TOTAL TAXES DUE

\$345.10

Apply For Third Party Notification By: 12/15/2017

CHECK BOX [] AND RETURN ENTIRE BILL FOR RECEIPT

Bill No. 2017 TOWN & COUNTY TAXES 001237 044200 22.002-3-4.32 RECEIVER'S STUB Town of: Freedom Pay By: 01/31/2017 **Bank Code** 0.00 345.10 345.10 School: Yorkshire/pioneer 02/28/2017 3.45 345.10 348.55 Property Address: TOTAL TAXES DUE Cheeseman Hill Rd 03/31/2017 6.90 345.10 352.00 \$345.10

Wagner Daniel 10203 Hooper Rd Delevan, NY 14042



* For Fiscal Year 01/01/2017 to 12/31/2017

* Warrant Date 01/01/2017

Bill No. Sequence No.

001238 1261

Page No.

1 of 1

MAKE CHECKS PAYABLE TO:

Freedom Tax Collector 1188 Eagle Street POB 89 Sandusky, NY 14133

716-492-0961 ext 1

TO PAY IN PERSON

1188 Eagle St Mon 9:00AM-1PM Wed noon-3PM (Jan only) Thurs 12-3PM (Jan only) & 6-8 Fri 9:00AM-1PM

Sat 9:00AM - Noon

Wainwright David M Wainwright Angela M 675 North St Arcade, NY 14009

SWIS S/B/L ADDRESS & LEGAL DESCRIPTION & CK DIGIT

6.003-2-36 044200 Address: 11595 Rte 98 Town of: Freedom

School: Yorkshire/pioneer

NYS Tax & Finance School District Code: Roll Sect. 1

486 - Mini-mart Parcel Acreage: 1.67

299,400

Account No. 0236

Bank Code

Estimated State Aid:

CNTY 21,300,484

TOWN 92,000

PROPERTY TAXPAYER'S BILL OF RIGHTS

The Total Assessed Value of this property is:

For more information, call your assessor at 716/492-0961

The Uniform Percentage of Value used to establish assessments in your municipality was: 100.00 The assessor estimates the Full Market Value of this property as of July 1, 2015 was: 299,400

If you feel your assessment is too high, you have the right to seek a reduction in the future. For further information, please talk to your assessor or go to www.cattco.org/real_property. Please note that the period for filing complaints on the above assessment has passed.

Value Tax Purpose Full Value Estimate Value Exemption Exemption Tax Purpose Full Value Estimate

PROPERTY TAX	<u>ES</u>		% Change From	Taxable Assessed Value or Units	Rates per \$1000	
Taxing Purpose		Total Tax Levy	Prior Year	Tunuse Tassessed Value of Chills	or per Unit	Tax Amount
County Tax - 2017		54,596,538	2.2	299,400.00	12.854959	3,848.77
Town Tax - 2017		486,474	0.5	299,400.00	4.152014	1,243.11
Arcade Fire	TOTAL	45,669	-13.8	299,400.00	.542396	162.39
Light	TOTAL	2,500	0.0	299,400.00	.249813	74.79
If 65 or over, and this is your primary residence, you may be						
eligible for a Sr. Citizen exemption. You must apply by 3/1.						

Property description(s): 07 06 04

PENALTY SCHEDULE	Penaity/Interest	<u>Amount</u>	Total Due
Due By: 01/31/2017	0.00	5,329.06	5,329.06
02/28/2017	53.29	5,329.06	5,382.35
03/31/2017	106.58	5,329.06	5,435.64

TOTAL TAXES DUE

\$5,329.06

Apply For Third Party Notification By: 12/15/2017

CHECK BOX [] AND RETURN ENTIRE BILL FOR RECEIPT

Bill No. 001238 2017 TOWN & COUNTY TAXES RECEIVER'S STUB 044200 6.003-2-36 Town of: Freedom Pay By: 01/31/2017 **Bank Code** 0.00 5,329.06 5,329.06 School: Yorkshire/pioneer 02/28/2017 53.29 5,329.06 5,382.35 Property Address: 11595 Rte 98 TOTAL TAXES DUE 03/31/2017 106.58 5,329.06 5,435.64 \$5,329.06

Wainwright David M Wainwright Angela M 675 North St Arcade, NY 14009



* For Fiscal Year 01/01/2017 to 12/31/2017

* Warrant Date 01/01/2017

Bill No. Sequence No.

001239

Page No. 1 of 1

1262

MAKE CHECKS PAYABLE TO:

Freedom Tax Collector 1188 Eagle Street POB 89 Sandusky, NY 14133

716-492-0961 ext 1

TO PAY IN PERSON

1188 Eagle St Mon 9:00AM-1PM Wed noon-3PM (Jan only) Thurs 12-3PM (Jan only) & 6-8

Fri 9:00AM-1PM Sat 9:00AM - Noon

Wainwright David M. Wainwright Angela M.

675 North St Arcade, NY 14009 SWIS S/B/L ADDRESS & LEGAL DESCRIPTION & CK DIGIT

6.003-2-35.2 044200 Address: 1520 Green Rd Town of: Freedom

Yorkshire/pioneer School:

NYS Tax & Finance School District Code: Roll Sect. 1

314 - Rural vac<10 Parcel Acreage: 1.00

8,000

8,000

100.00

Account No.

Bank Code

Estimated State Aid:

CNTY 21,300,484

TOWN 92,000

PROPERTY TAXPAYER'S BILL OF RIGHTS

The Total Assessed Value of this property is:

The Uniform Percentage of Value used to establish assessments in your municipality was: The assessor estimates the Full Market Value of this property as of July 1, 2015 was:

If you feel your assessment is too high, you have the right to seek a reduction in the future. For further information, please talk to your assessor or go to www.cattco.org/real_property. Please note that the period for filing complaints on the above assessment has passed.

For more information, call your assessor at 716/492-0961

Value Tax Purpose Full Value Estimate Value Exemption Exemption Tax Purpose Full Value Estimate

PROPERTY TAXI	ES		% Change From	Taxable Assessed Value or Units	Rates per \$1000	
Taxing Purpose		Total Tax Levy	Prior Year	Tunuse Tassessed Value of Chills	or per Unit	Tax Amount
County Tax - 2017		54,596,538	2.2	8,000.00	12.854959	102.84
Town Tax - 2017		486,474	0.5	8,000.00	4.152014	33.22
Arcade Fire	TOTAL	45,669	-13.8	8,000.00	.542396	4.34
Light	TOTAL	2,500	0.0	8,000.00	.249813	2.00
If 65 or over, and this is your primary residence, you may be						
eligible for a Sr. Citizen exemption. You must apply by 3/1.						

Property description(s): 07 06 04

Penalty/Interest	<u>Amount</u>	Total Due	
0.00	142.40	142.40	
1.42	142.40	143.82	
2.85	142.40	145.25	
	0.00 1.42	1.42 142.40	

TOTAL TAXES DUE

\$142,40

Apply For Third Party Notification By: 12/15/2017

CHECK BOX [] AND RETURN ENTIRE BILL FOR RECEIPT

Bill No. 001239 2017 TOWN & COUNTY TAXES 044200 6.003-2-35.2 RECEIVER'S STUB Town of: Freedom Pay By: 01/31/2017 Bank Code 0.00 142.40 142.40 School: Yorkshire/pioneer 02/28/2017 1.42 142.40 143.82 Property Address: 1520 Green Rd TOTAL TAXES DUE 03/31/2017 2.85 142.40 145.25 \$142.40

Wainwright David M. Wainwright Angela M. 675 North St Arcade, NY 14009



* For Fiscal Year 01/01/2017 to 12/31/2017

* Warrant Date 01/01/2017

Bill No. Sequence No.

001240

Page No. 1 of 1

1263

MAKE CHECKS PAYABLE TO:

Freedom Tax Collector 1188 Eagle Street POB 89 Sandusky, NY 14133

716-492-0961 ext 1

TO PAY IN PERSON

1188 Eagle St Mon 9:00AM-1PM Wed noon-3PM (Jan only) Thurs 12-3PM (Jan only) & 6-8 Fri 9:00AM-1PM

Sat 9:00AM - Noon

Walden Michael D Dellapenta Louise 11487 Scotch Rd Freedom, NY 14065

SWIS S/B/L ADDRESS & LEGAL DESCRIPTION & CK DIGIT

6.004-1-37.2 044200 Address: 11487 Scotch Rd Town of: Freedom

School: Yorkshire/pioneer

NYS Tax & Finance School District Code:

102,600

210 - 1 Family Res Roll Sect. 1 Parcel Acreage: 1.35

Account No. 0901 **Bank Code** 017

Estimated State Aid:

CNTY 21,300,484

TOWN 92,000

PROPERTY TAXPAYER'S BILL OF RIGHTS

The Total Assessed Value of this property is:

For more information, call your assessor at 716/492-0961

The Uniform Percentage of Value used to establish assessments in your municipality was: 100.00 The assessor estimates the Full Market Value of this property as of July 1, 2015 was: 102,600

If you feel your assessment is too high, you have the right to seek a reduction in the future. For further information, please talk to your assessor or go to www.cattco.org/real_property. Please note that the period for filing complaints on the above assessment has passed.

Value Tax Purpose Full Value Estimate Value Exemption Exemption Tax Purpose Full Value Estimate

PROPERTY TAX	<u>ES</u>		% Change From	Taxable Assessed Value or Units	Rates per \$1000	
Taxing Purpose		Total Tax Levy	Prior Year		or per Unit	Tax Amount
County Tax - 2017		54,596,538	2.2	102,600.00	12.854959	1,318.92
Town Tax - 2017		486,474	0.5	102,600.00	4.152014	426.00
Arcade Fire	TOTAL	45,669	-13.8	102,600.00	.542396	55.65
If 65 or over, and this is your primary residence, you may be						
eligible for a Sr. Cit	tizen exemption	. You must apply by 3/1.				

Property description(s): 06 06 03

PENALTY SCHEDULE	Penaity/Interest	<u>Amount</u>	<u> 1 otai Due</u>
Due By: 01/31/2017	0.00	1,800.57	1,800.57
02/28/2017	18.01	1,800.57	1,818.58
03/31/2017	36.01	1,800.57	1,836.58

TOTAL TAXES DUE

\$1,800.57

Apply For Third Party Notification By: 12/15/2017

CHECK BOX [] AND RETURN ENTIRE BILL FOR RECEIPT

Bill No. 001240 2017 TOWN & COUNTY TAXES 044200 6.004-1-37.2 RECEIVER'S STUB Town of: Freedom Pay By: 01/31/2017 Bank Code 017 0.00 1.800.57 1.800.57 School: Yorkshire/pioneer 02/28/2017 18.01 1,800.57 1,818.58 Property Address: 11487 Scotch Rd TOTAL TAXES DUE 03/31/2017 1,800.57 1,836.58 36.01 \$1,800.57

Walden Michael D Dellapenta Louise 11487 Scotch Rd Freedom, NY 14065



* For Fiscal Year 01/01/2017 to 12/31/2017

* Warrant Date 01/01/2017

Bill No. Sequence No.

Page No.

001241

1264 1 of 1

MAKE CHECKS PAYABLE TO:

Freedom Tax Collector 1188 Eagle Street POB 89 Sandusky, NY 14133

716-492-0961 ext 1

TO PAY IN PERSON

1188 Eagle St Mon 9:00AM-1PM Wed noon-3PM (Jan only) Thurs 12-3PM (Jan only) & 6-8 Fri 9:00AM-1PM

Sat 9:00AM - Noon

Waldron Douglas G Waldron Catherine A 1393 Eagle St PO Box 152 Sandusky, NY 14133

SWIS S/B/L ADDRESS & LEGAL DESCRIPTION & CK DIGIT

14.005-2-31 044200 Address: 1393 Eagle St Town of: Freedom

School: Yorkshire/pioneer

NYS Tax & Finance School District Code: 210 - 1 Family Res Roll Sect. 1

57,000

100.00

57,000

Parcel Dimensions: 99.00 X 173.00

Account No. 0071 **Bank Code** 012

Estimated State Aid:

CNTY 21,300,484

TOWN 92,000

PROPERTY TAXPAYER'S BILL OF RIGHTS

The Total Assessed Value of this property is:

The Uniform Percentage of Value used to establish assessments in your municipality was: The assessor estimates the Full Market Value of this property as of July 1, 2015 was:

If you feel your assessment is too high, you have the right to seek a reduction in the future. For further information, please talk to your assessor or go to www.cattco.org/real_property. Please note that the period for filing complaints on the above assessment has passed.

For more information, call your assessor at 716/492-0961

Exemption	Value	Tax Purpose	Full Value Estimate	Exemption	Value	Tax Purpose	Full Value Estimate
Exchiption	v aruc	Tux Turpose	I dii value Estillate	Excliption	v aruc	Tax Turpose	Tull value Estillate

PROPERTY TAXI	E <u>S</u>		% Change From	Taxable Assessed Value or Units	Rates per \$1000	
Taxing Purpose		Total Tax Levy	Prior Year	Tunuse Tassessed Value of Chills	or per Unit	Tax Amount
County Tax - 2017		54,596,538	2.2	57,000.00	12.854959	732.73
Town Tax - 2017		486,474	0.5	57,000.00	4.152014	236.66
Arcade Fire	TOTAL	45,669	-13.8	57,000.00	.542396	30.92
Light	TOTAL	2,500	0.0	57,000.00	.249813	14.24
If 65 or over, and the	is is your prima	ry residence, you may be				
eligible for a Sr. Cit	izen exemption	You must apply by 3/1.				

Property description(s): 38 06 03

Penaity/Interest	Amount	<u> 1 otai Due</u>	7
0.00	1,014.55	1,014.55	T
10.15	1,014.55	1,024.70	
20.29	1,014.55	1,034.84	
	10.15	0.00 1,014.55 10.15 1,014.55	0.00 1,014.55 1,014.55 10.15 1,014.55 1,024.70

TOTAL TAXES DUE

\$1,014.55

Apply For Third Party Notification By: 12/15/2017

CHECK BOX [] AND RETURN ENTIRE BILL FOR RECEIPT

Bill No. 001241 2017 TOWN & COUNTY TAXES 044200 14.005-2-31 RECEIVER'S STUB Town of: Freedom Pay By: 01/31/2017 Bank Code 012 0.00 1.014.55 1.014.55 School: Yorkshire/pioneer 02/28/2017 10.15 1,014.55 1,024.70 Property Address: TOTAL TAXES DUE 1393 Eagle St 03/31/2017 20.29 1,014.55 1,034.84 \$1,014.55

Waldron Douglas G Waldron Catherine A 1393 Eagle St PO Box 152 Sandusky, NY 14133



* For Fiscal Year 01/01/2017 to 12/31/2017

* Warrant Date 01/01/2017

Bill No. Sequence No. Page No.

001242

1265 1 of 1

MAKE CHECKS PAYABLE TO:

Freedom Tax Collector 1188 Eagle Street POB 89 Sandusky, NY 14133

716-492-0961 ext 1

TO PAY IN PERSON

1188 Eagle St Mon 9:00AM-1PM Wed noon-3PM (Jan only) Thurs 12-3PM (Jan only) & 6-8 Fri 9:00AM-1PM

Sat 9:00AM - Noon

Waldron Ronald M Waldron Virginia 10823 Sandbank Rd Freedom, NY 14065

SWIS S/B/L ADDRESS & LEGAL DESCRIPTION & CK DIGIT

14.003-1-20.2 044200

Address: 10823 Sandbank Rd

Town of: Freedom

School: Yorkshire/pioneer

NYS Tax & Finance School District Code:

182,000

100.00

182,000

210 - 1 Family Res Roll Sect. 1

1.85

Parcel Acreage: Account No.

Bank Code

Estimated State Aid:

CNTY 21,300,484

TOWN 92,000

PROPERTY TAXPAYER'S BILL OF RIGHTS

The Total Assessed Value of this property is:

The Uniform Percentage of Value used to establish assessments in your municipality was: The assessor estimates the Full Market Value of this property as of July 1, 2015 was:

If you feel your assessment is too high, you have the right to seek a reduction in the future. For further information, please talk to your assessor or go to www.cattco.org/real_property. Please note that the period for filing complaints on the above assessment has passed.

Value Tax Purpose Full Value Estimate Value Exemption Exemption Tax Purpose Full Value Estimate

PROPERTY TAXES	<u>\$</u>		% Change From	Taxable Assessed Value or Units	Rates per \$1000	
Taxing Purpose		Total Tax Levy	Prior Year		or per Unit	Tax Amount
County Tax - 2017		54,596,538	2.2	182,000.00	12.854959	2,339.60
Town Tax - 2017		486,474	0.5	182,000.00	4.152014	755.67
Famersville Fire	TOTAL	18,920	-6.8	182,000.00	.922197	167.84
If 65 or over, and this is your primary residence, you may be						
eligible for a Sr. Citiz	en exemption	. You must apply by 3/1.				
For more information	, call your ass	sessor at 716/492-0961				

Property description(s): 36 06 03

PENALTY SCHEDULE	renaity/interest	Amount	1 otai Due
Due By: 01/31/2017	0.00	3,263.11	3,263.11
02/28/2017	32.63	3,263.11	3,295.74
03/31/2017	65.26	3,263.11	3,328.37

TOTAL TAXES DUE

\$3,263.11

Apply For Third Party Notification By: 12/15/2017

CHECK BOX [] AND RETURN ENTIRE BILL FOR RECEIPT

Bill No. 001242 2017 TOWN & COUNTY TAXES 044200 14.003-1-20.2 RECEIVER'S STUB Town of: Freedom Pay By: 01/31/2017 **Bank Code** 0.00 3.263.11 3,263,11 School: Yorkshire/pioneer 02/28/2017 32.63 3,263.11 3,295.74 Property Address: 10823 Sandbank Rd TOTAL TAXES DUE 03/31/2017 65.26 3,263.11 3,328.37 \$3,263.11

Waldron Ronald M Waldron Virginia 10823 Sandbank Rd Freedom, NY 14065



* For Fiscal Year 01/01/2017 to 12/31/2017

* Warrant Date 01/01/2017

Bill No. Sequence No. Page No.

001243 1266

1 of 1

SWIS S/B/L ADDRESS & LEGAL DESCRIPTION & CK DIGIT

MAKE CHECKS PAYABLE TO: Freedom Tax Collector 1188 Eagle Street POB 89 Sandusky, NY 14133

716-492-0961 ext 1

Wed noon-3PM (Jan only) Thurs 12-3PM (Jan only) & 6-8 Fri 9:00AM-1PM

> Wallmann Vera 1734 Maiden Ln Rochester, NY 14626

PROPERTY TAXPAYER'S BILL OF RIGHTS

13.002-1-22.1 1188 Eagle St Mon 9:00AM-1PM 044200 Address: Fisher Blake Rd Town of: Freedom School: Yorkshire/pioneer

> NYS Tax & Finance School District Code: 322 - Rural vac>10 Roll Sect. 1

Parcel Acreage: 223.40 Account No. 0598

Bank Code

CNTY 21,300,484 **Estimated State Aid:** TOWN 92,000

The Total Assessed Value of this property is: 152,500 The Uniform Percentage of Value used to establish assessments in your municipality was: 100.00 The assessor estimates the Full Market Value of this property as of July 1, 2015 was: 152,500

TO PAY IN PERSON

Sat 9:00AM - Noon

If you feel your assessment is too high, you have the right to seek a reduction in the future. For further information, please talk to your assessor or go to www.cattco.org/real_property. Please note that the period for filing complaints on the above assessment has passed.

Value Tax Purpose Full Value Estimate Value Exemption Exemption Tax Purpose Full Value Estimate Ag Dist 3,940 CO/TOWN/SCH 3,940

PROPERTY TAXE	<u>ES</u>		% Change From	Taxable Assessed Value or Units	Rates per \$1000		
Taxing Purpose		Total Tax Levy	Prior Year	Tunusci i zisesseu Vuitue or einius	or per Unit	Tax Amount	
County Tax - 2017		54,596,538	2.2	148,560.00	12.854959	1,909.73	
Town Tax - 2017		486,474	0.5	148,560.00	4.152014	616.82	
Delevan Fire	TOTAL	10,000	0.0	152,500.00	.422232	64.39	
If 65 or over, and thi	s is your prima	ry residence, you may be					
eligible for a Sr. Citi	eligible for a Sr. Citizen exemption. You must apply by 3/1.						
For more information	n, call your asso	essor at 716/492-0961					

MAY BE SUBJECT TO PAYMENT UNDER AG DIST LAW UNTIL 2020

Property description(s): 21 06 04

PENALTY SCHEDULE	Penalty/Interest	Amount	Total Due	TOTAL TAVECDIE
Due By: 01/31/2017	0.00	2,590.94	2,590.94	TOTAL TAXES DUE
02/28/2017	25.91	2,590.94	2,616.85	
03/31/2017	51.82	2,590.94	2,642.76	

\$2,590.94

Apply For Third Party Notification By: 12/15/2017

CHECK BOX [] AND RETURN ENTIRE BILL FOR RECEIPT

Bill No. 001243 2017 TOWN & COUNTY TAXES 044200 13.002-1-22.1 RECEIVER'S STUB Town of: Freedom Pay By: 01/31/2017 **Bank Code** 0.00 2,590,94 2,590,94 School: Yorkshire/pioneer 02/28/2017 25.91 2,590.94 2,616.85 Property Address: Fisher Blake Rd TOTAL TAXES DUE 03/31/2017 51.82 2,590.94 2,642.76 \$2,590.94

Wallmann Vera 1734 Maiden Ln Rochester, NY 14626



* For Fiscal Year 01/01/2017 to 12/31/2017

* Warrant Date 01/01/2017

Bill No. Sequence No.

1267

Page No.

1267 1 of 1

MAKE CHECKS PAYABLE TO:

Freedom Tax Collector 1188 Eagle Street POB 89 Sandusky, NY 14133

716-492-0961 ext 1

TO PAY IN PERSON

1188 Eagle St Mon 9:00AM-1PM Wed noon-3PM (Jan only) Thurs 12-3PM (Jan only) & 6-8

Fri 9:00AM-1PM Sat 9:00AM - Noon

Wapniewski Carolyn R 3428 West Yorkshire Rd Chaffee, NY 14030 SWIS S/B/L ADDRESS & LEGAL DESCRIPTION & CK DIGIT

044200 14.002-2-9 Address: 150 Freedom Rd

Town of: Freedom

School: Yorkshire/pioneer

NYS Tax & Finance School District Code: 210 - 1 Family Res Roll Sect. 1

Parcel Dimensions: 180.00 X 190.00

Account No. 0301

Bank Code

Estimated State Aid: CNTY 21,300,484

91.500

100.00

91,500

TOWN 92,000

PROPERTY TAXPAYER'S BILL OF RIGHTS

The Total Assessed Value of this property is:

For more information, call your assessor at 716/492-0961

The **Uniform Percentage of Value** used to establish assessments in your municipality was:

The assessor estimates the **Full Market Value** of this property **as of July 1, 2015 was:**

If you feel your assessment is too high, you have the right to seek a reduction in the future. For further information, please talk to your assessor or go to www.cattco.org/real_property. Please note that the period for filing complaints on the above assessment has passed.

Exemption Value Tax Purpose Full Value Estimate Exemption Value Tax Purpose Full Value Estimate

PROPERTY TAX	<u>ES</u>	T-4-1 T I	% Change From	Taxable Assessed Value or Units	Rates per \$1000	T A4
Taxing Purpose		Total Tax Levy	Prior Year		<u>or per Unit</u>	Tax Amount
County Tax - 2017		54,596,538	2.2	91,500.00	12.854959	1,176.23
Town Tax - 2017		486,474	0.5	91,500.00	4.152014	379.91
School Relevy						1,359.99
Arcade Fire	TOTAL	45,669	-13.8	91,500.00	.542396	49.63
If 65 or over, and th	nis is your prima	ry residence, you may be				
eligible for a Sr. Ci	tizen exemption.	You must apply by 3/1.				

Property description(s): 05 06 03

Penaity/Interest	Amount	<u> 1 otai Due</u>
0.00	2,965.76	2,965.76
29.66	2,965.76	2,995.42
59.32	2,965.76	3,025.08
	0.00 29.66	0.00 2,965.76 29.66 2,965.76

TOTAL TAXES DUE

\$2,965.76

Apply For Third Party Notification By: 12/15/2017

Taxes paid by _____CA CH

CHECK BOX [] AND RETURN ENTIRE BILL FOR RECEIPT

Bill No. 001244 2017 TOWN & COUNTY TAXES 044200 RECEIVER'S STUB 14.002-2-9 Town of: Freedom Pay By: 01/31/2017 **Bank Code** 0.00 2,965.76 2,965.76 School: Yorkshire/pioneer 02/28/2017 29.66 2,965.76 2,995.42 Property Address: 150 Freedom Rd TOTAL TAXES DUE 03/31/2017 59.32 2,965.76 3,025.08 \$2,965.76

Wapniewski Carolyn R 3428 West Yorkshire Rd Chaffee, NY 14030



* For Fiscal Year 01/01/2017 to 12/31/2017

Bill No. Sequence No.

1.73

001245

1268

Page No. 1 of 1

MAKE CHECKS PAYABLE TO:

* Warrant Date 01/01/2017

Freedom Tax Collector 1188 Eagle Street POB 89 Sandusky, NY 14133

716-492-0961 ext 1

Aged C/t

TO PAY IN PERSON

Sat 9:00AM - Noon

1188 Eagle St Mon 9:00AM-1PM Wed noon-3PM (Jan only) Thurs 12-3PM (Jan only) & 6-8 Fri 9:00AM-1PM

Ward Ronald J Ward Jean N 701 Moore Rd Freedom, NY 14065

28,313 TOWN

SWIS S/B/L ADDRESS & LEGAL DESCRIPTION & CK DIGIT

14.004-1-2 044200 Address: 701 Moore Rd Town of: Freedom

Yorkshire/pioneer School:

NYS Tax & Finance School District Code:

210 - 1 Family Res Roll Sect. 1

75.500

100.00

75.500

Parcel Acreage: Account No.

Bank Code

Estimated State Aid:

CNTY 21,300,484

TOWN 92,000

PROPERTY TAXPAYER'S BILL OF RIGHTS

The Total Assessed Value of this property is:

For more information, call your assessor at 716/492-0961

The Uniform Percentage of Value used to establish assessments in your municipality was: The assessor estimates the Full Market Value of this property as of July 1, 2015 was:

If you feel your assessment is too high, you have the right to seek a reduction in the future. For further information, please talk to your assessor or go to www.cattco.org/real_property. Please note that the period for filing complaints on the above assessment has passed.

28,313

Value Tax Purpose Value Tax Purpose Exemption Full Value Estimate Exemption Full Value Estimate 18,875 CO/TOWN/SCH Vetcom Cts 18,875 Aged C/t 28.313 COUNTY 28,313

PROPERTY TAX Taxing Purpose	<u>ES</u>	Total Tax Levy	% Change From <u>Prior Year</u>	Taxable Assessed Value or Units	Rates per \$1000 or per Unit	Tax Amount
County Tax - 2017		54,596,538	2.2	28,312.00	12.854959	363.95
Town Tax - 2017		486,474	0.5	28,312.00	4.152014	117.55
Arcade Fire	TOTAL	45,669	-13.8	75,500.00	.542396	40.95
If 65 or over, and th	is is your prima	ry residence, you may be				
eligible for a Sr. Cit	izen exemption	. You must apply by 3/1.				

Property description(s): 20 06 03

Penalty/Interest	<u>Amount</u>	Total Due
0.00	522.45	522.45
5.22	522.45	527.67
10.45	522.45	532.90
	0.00 5.22	0.00 522.45 5.22 522.45

TOTAL TAXES DUE

\$522.45

Apply For Third Party Notification By: 12/15/2017

CHECK BOX [] AND RETURN ENTIRE BILL FOR RECEIPT

Bill No. 2017 TOWN & COUNTY TAXES 001245 044200 RECEIVER'S STUB 14.004-1-2 Freedom Town of: Pay By: 01/31/2017 **Bank Code** 0.00 522.45 522.45 School: Yorkshire/pioneer 02/28/2017 5.22 522.45 527.67 Property Address: 701 Moore Rd TOTAL TAXES DUE 03/31/2017 10.45 522.45 532.90 \$522.45

Ward Ronald J Ward Jean N 701 Moore Rd Freedom, NY 14065



* For Fiscal Year 01/01/2017 to 12/31/2017

* Warrant Date 01/01/2017

Bill No. Sequence No.

001246 1269

Page No. 1 of 1

MAKE CHECKS PAYABLE TO:

Freedom Tax Collector 1188 Eagle Street POB 89 Sandusky, NY 14133

716-492-0961 ext 1

TO PAY IN PERSON

Sat 9:00AM - Noon

1188 Eagle St Mon 9:00AM-1PM Wed noon-3PM (Jan only) Thurs 12-3PM (Jan only) & 6-8 Fri 9:00AM-1PM

Ward Scott F 803 Eagle St Arcade, NY 14009

SWIS S/B/L ADDRESS & LEGAL DESCRIPTION & CK DIGIT

6.004-1-51.3 044200 Address: 803 Eagle St Town of: Freedom

School: Yorkshire/pioneer

NYS Tax & Finance School District Code:

82,500

210 - 1 Family Res Roll Sect. 1 **Parcel Dimensions:** 180.00 X 160.00

Account No. 1133

Bank Code

Estimated State Aid:

CNTY 21,300,484

TOWN 92,000

PROPERTY TAXPAYER'S BILL OF RIGHTS

The Total Assessed Value of this property is:

The Uniform Percentage of Value used to establish assessments in your municipality was: 100.00 The assessor estimates the Full Market Value of this property as of July 1, 2015 was: 82,500

If you feel your assessment is too high, you have the right to seek a reduction in the future. For further information, please talk to your assessor or go to www.cattco.org/real_property. Please note that the period for filing complaints on the above assessment has passed.

Exemption	Value	Tax Purpose	Full Value Estimate	Exemption	Value	Tax Purpose	Full Value Estimate
------------------	-------	-------------	---------------------	------------------	-------	-------------	---------------------

PROPERTY TAXE	E <u>S</u>		% Change From	Taxable Assessed Value or Units	Rates per \$1000	
Taxing Purpose		Total Tax Levy	Prior Year	Tunusci i zisesseu Vuitue or einius	or per Unit	Tax Amount
County Tax - 2017		54,596,538	2.2	82,500.00	12.854959	1,060.53
Town Tax - 2017		486,474	0.5	82,500.00	4.152014	342.54
Arcade Fire	TOTAL	45,669	-13.8	82,500.00	.542396	44.75
If 65 or over, and this is your primary residence, you may be						
eligible for a Sr. Citizen exemption. You must apply by 3/1.						
For more information, call your assessor at 716/492-0961						

Property description(s): 24 06 03

Penaity/Interest	Amount	<u> 1 otal Due</u>
0.00	1,447.82	1,447.82
14.48	1,447.82	1,462.30
28.96	1,447.82	1,476.78
	0.00 14.48	0.00 1,447.82 14.48 1,447.82

TOTAL TAXES DUE

\$1,447.82

Apply For Third Party Notification By: 12/15/2017

CHECK BOX [] AND RETURN ENTIRE BILL FOR RECEIPT

Bill No. 001246 2017 TOWN & COUNTY TAXES 044200 6.004-1-51.3 RECEIVER'S STUB Freedom Town of: Pay By: 01/31/2017 **Bank Code** 0.00 1,447.82 1,447.82 School: Yorkshire/pioneer 02/28/2017 14.48 1,447.82 1,462.30 Property Address: TOTAL TAXES DUE 803 Eagle St 03/31/2017 28.96 1,447.82 1,476.78 \$1,447.82

Ward Scott F 803 Eagle St Arcade, NY 14009



* For Fiscal Year 01/01/2017 to 12/31/2017

* Warrant Date 01/01/2017

Bill No. Sequence No.

001247

Page No. 1 of 1

1270

MAKE CHECKS PAYABLE TO:

Freedom Tax Collector 1188 Eagle Street POB 89 Sandusky, NY 14133

716-492-0961 ext 1

TO PAY IN PERSON

1188 Eagle St Mon 9:00AM-1PM Wed noon-3PM (Jan only) Thurs 12-3PM (Jan only) & 6-8 Fri 9:00AM-1PM

Sat 9:00AM - Noon

SWIS S/B/L ADDRESS & LEGAL DESCRIPTION & CK DIGIT

6.003-3-8 044200

Address: 11584 Sparks Rd

Town of: Freedom

School: Yorkshire/pioneer

NYS Tax & Finance School District Code:

96,400

100.00

96,400

210 - 1 Family Res Roll Sect. 1

Parcel Acreage: 1.55 Account No. 0154 **Bank Code** 032

Estimated State Aid:

CNTY 21,300,484

TOWN 92,000

PROPERTY TAXPAYER'S BILL OF RIGHTS

Warmus William

Warmus Elizabeth 11584 Sparks Rd

Freedom, NY 14065

The Total Assessed Value of this property is:

For more information, call your assessor at 716/492-0961

The Uniform Percentage of Value used to establish assessments in your municipality was: The assessor estimates the Full Market Value of this property as of July 1, 2015 was:

If you feel your assessment is too high, you have the right to seek a reduction in the future. For further information, please talk to your assessor or go to www.cattco.org/real_property. Please note that the period for filing complaints on the above assessment has passed.

Value Tax Purpose Full Value Estimate Exemption Exemption Value Tax Purpose Full Value Estimate 12,000 CO/TOWN/SCH Vetwar Cts 12,000 Vetdis Cts 40,000 CO/TOWN/SCH 40,000

PROPERTY TAX	<u>KES</u>		% Change From	Taxable Assessed Value or Units	Rates per \$1000	
Taxing Purpose		Total Tax Levy	Prior Year		or per Unit	Tax Amount
County Tax - 2017	7	54,596,538	2.2	44,400.00	12.854959	570.76
Town Tax - 2017		486,474	0.5	44,400.00	4.152014	184.35
Arcade Fire	TOTAL	45,669	-13.8	96,400.00	.542396	52.29
Light	TOTAL	2,500	0.0	96,400.00	.249813	24.08
If 65 or over, and this is your primary residence, you may be						
eligible for a Sr. Citizen exemption. You must apply by 3/1.						

Property description(s): 39 06 04

Penaity/Interest	Amount	<u> 1 otai Due</u>
0.00	831.48	831.48
8.31	831.48	839.79
16.63	831.48	848.11
	0.00 8.31	0.00 831.48 8.31 831.48

TOTAL TAXES DUE

\$831.48

Apply For Third Party Notification By: 12/15/2017

CHECK BOX [] AND RETURN ENTIRE BILL FOR RECEIPT

Bill No. 001247 2017 TOWN & COUNTY TAXES 044200 RECEIVER'S STUB 6.003-3-8 Town of: Freedom Pay By: 01/31/2017 Bank Code 032 0.00 831.48 831.48 School: Yorkshire/pioneer 02/28/2017 8.31 831.48 839.79 Property Address: TOTAL TAXES DUE 11584 Sparks Rd 03/31/2017 831.48 848.11 16.63 \$831.48

Warmus William Warmus Elizabeth 11584 Sparks Rd Freedom, NY 14065



* For Fiscal Year 01/01/2017 to 12/31/2017

MAKE CHECKS PAYABLE TO:

Freedom Tax Collector

Sandusky, NY 14133

1188 Eagle Street POB 89

* Warrant Date 01/01/2017

Bill No. Sequence No. Page No.

001248

1271 1 of 1

SWIS S/B/L ADDRESS & LEGAL DESCRIPTION & CK DIGIT TO PAY IN PERSON

1188 Eagle St Mon 9:00AM-1PM Wed noon-3PM (Jan only)

Thurs 12-3PM (Jan only) & 6-8 Fri 9:00AM-1PM

716-492-0961 ext 1 Sat 9:00AM - Noon

> Warner Michael 10231 Maple Grove Rd Delevan, NY 14042

044200 22.002-3-4.9

Address: Maple Grove Rd

Town of: Freedom

School: Yorkshire/pioneer

NYS Tax & Finance School District Code:

260 - Seasonal res Roll Sect. 1

1.00

Parcel Acreage: Account No.

Bank Code

CNTY 21,300,484 **Estimated State Aid:**

TOWN 92,000

PROPERTY TAXPAYER'S BILL OF RIGHTS The Total Assessed Value of this property is:

36,100 The Uniform Percentage of Value used to establish assessments in your municipality was: 100.00 The assessor estimates the Full Market Value of this property as of July 1, 2015 was: 36,100

If you feel your assessment is too high, you have the right to seek a reduction in the future. For further information, please talk to your assessor or go to www.cattco.org/real_property. Please note that the period for filing complaints

on the above assessment has passed.

For more information, call your assessor at 716/492-0961

Value Tax Purpose Full Value Estimate Value Exemption Exemption Tax Purpose Full Value Estimate

PROPERTY TAXE Taxing Purpose	E <u>S</u>	Total Tax Levy	% Change From <u>Prior Year</u>	Taxable Assessed Value or Units	Rates per \$1000 or per Unit	Tax Amount
County Tax - 2017		54,596,538	2.2	36,100.00	12.854959	464.06
Town Tax - 2017		486,474	0.5	36,100.00	4.152014	149.89
Famersville Fire	TOTAL	18,920	-6.8	36,100.00	.922197	33.29
If 65 or over, and this is your primary residence, you may be						
eligible for a Sr. Citi	zen exemption	. You must apply by 3/1.				

Property description(s): 01/02 06 04

PENALTY SCHEDULE	Penalty/Interest	<u>Amount</u>	Total Due
Due By: 01/31/2017	0.00	647.24	647.24
02/28/2017	6.47	647.24	653.71
03/31/2017	12.94	647.24	660.18

TOTAL TAXES DUE

\$647.24

Apply For Third Party Notification By: 12/15/2017

CHECK BOX [] AND RETURN ENTIRE BILL FOR RECEIPT

Bill No. 001248 2017 TOWN & COUNTY TAXES 044200 22.002-3-4.9 RECEIVER'S STUB Town of: Freedom Pay By: 01/31/2017 **Bank Code** 0.00 647.24 647.24 School: Yorkshire/pioneer 02/28/2017 6.47 647.24 653.71 Property Address: TOTAL TAXES DUE Maple Grove Rd 03/31/2017 12.94 647.24 660.18 \$647.24

Warner Michael 10231 Maple Grove Rd Delevan, NY 14042



* For Fiscal Year 01/01/2017 to 12/31/2017

* Warrant Date 01/01/2017

Bill No. Sequence No.

001249 1272

Page No. 1 of 1

MAKE CHECKS PAYABLE TO:

Freedom Tax Collector 1188 Eagle Street POB 89 Sandusky, NY 14133

716-492-0961 ext 1

TO PAY IN PERSON

Sat 9:00AM - Noon

1188 Eagle St Mon 9:00AM-1PM Wed noon-3PM (Jan only) Thurs 12-3PM (Jan only) & 6-8 Fri 9:00AM-1PM

Warner Michael R 10231 Maple Grove Rd Delevan, NY 14042

SWIS S/B/L ADDRESS & LEGAL DESCRIPTION & CK DIGIT

22.002-3-3.1 044200

Address: Cheeseman Hill Rd

Town of: Freedom

Yorkshire/pioneer School:

NYS Tax & Finance School District Code:

312 - Vac w/imprv Roll Sect. 1 **Parcel Dimensions:** 74.00 X 350.00

Account No.

7,100

7,100

100.00

Bank Code

Estimated State Aid:

CNTY 21,300,484

TOWN 92,000

PROPERTY TAXPAYER'S BILL OF RIGHTS

The Total Assessed Value of this property is:

The Uniform Percentage of Value used to establish assessments in your municipality was: The assessor estimates the Full Market Value of this property as of July 1, 2015 was:

If you feel your assessment is too high, you have the right to seek a reduction in the future. For further information, please talk to your assessor or go to www.cattco.org/real_property. Please note that the period for filing complaints

on the above assessment has passed.

Exemption	Value	Tax Purpose	Full Value Estimate	Exemption	Value	Tax Purpose	Full Value Estimate

PROPERTY TAXE Taxing Purpose	<u>ES</u>	Total Tax Levy	% Change From Prior Year	Taxable Assessed Value or Units	Rates per \$1000 or per Unit	Tax Amount
Tuning Turpose		Total Tax Bery	THOI ICUI		or per eme	Tun mount
County Tax - 2017		54,596,538	2.2	7,100.00	12.854959	91.27
Town Tax - 2017		486,474	0.5	7,100.00	4.152014	29.48
Delevan Fire	TOTAL	10,000	0.0	7,100.00	.422232	3.00
If 65 or over, and this is your primary residence, you may be						
eligible for a Sr. Citizen exemption. You must apply by 3/1.						
For more information, call your assessor at 716/492-0961						

Property description(s): 10 06 04

PENALTY SCHED	ULE <u>Penalty/Interest</u>	<u>Amount</u>	Total Due
Due By: 01/31/2017	0.00	123.75	123.75
02/28/2017	1.24	123.75	124.99
03/31/2017	2.48	123.75	126.23

TOTAL TAXES DUE

\$123.75

Apply For Third Party Notification By: 12/15/2017

CHECK BOX [] AND RETURN ENTIRE BILL FOR RECEIPT

Bill No. 001249 2017 TOWN & COUNTY TAXES 044200 22.002-3-3.1 RECEIVER'S STUB Town of: Freedom Pay By: 01/31/2017 Bank Code 0.00 123.75 123.75 School: Yorkshire/pioneer 02/28/2017 1.24 123.75 124.99 Property Address: TOTAL TAXES DUE Cheeseman Hill Rd 03/31/2017 123.75 126.23 2.48 \$123.75

Warner Michael R 10231 Maple Grove Rd Delevan, NY 14042



* For Fiscal Year 01/01/2017 to 12/31/2017

* Warrant Date 01/01/2017

Bill No. Sequence No.

001250

Page No.

1273 1 of 1

MAKE CHECKS PAYABLE TO:

Freedom Tax Collector 1188 Eagle Street POB 89 Sandusky, NY 14133

716-492-0961 ext 1

TO PAY IN PERSON

1188 Eagle St Mon 9:00AM-1PM Wed noon-3PM (Jan only) Thurs 12-3PM (Jan only) & 6-8

Fri 9:00AM-1PM Sat 9:00AM - Noon

Warner Michael R 10231 Maple Grove Rd Delevan, NY 14042

SWIS S/B/L ADDRESS & LEGAL DESCRIPTION & CK DIGIT

22.002-3-4.24 044200 Address: Maple Grove Rd

Town of: Freedom

School: Yorkshire/pioneer

NYS Tax & Finance School District Code:

314 - Rural vac<10 Roll Sect. 1

Parcel Dimensions: 74.00 X 434.40

11.800

100.00

11.800

Account No.

Bank Code

Estimated State Aid:

CNTY 21,300,484

TOWN 92,000

PROPERTY TAXPAYER'S BILL OF RIGHTS

The Total Assessed Value of this property is:

The Uniform Percentage of Value used to establish assessments in your municipality was:

The assessor estimates the Full Market Value of this property as of July 1, 2015 was:

If you feel your assessment is too high, you have the right to seek a reduction in the future. For further information, please talk to your assessor or go to www.cattco.org/real_property. Please note that the period for filing complaints on the above assessment has passed.

For more information, call your assessor at 716/492-0961

Value Tax Purpose Full Value Estimate Value Exemption Exemption Tax Purpose Full Value Estimate

PROPERTY TAXES	<u>S</u>		% Change From	Taxable Assessed Value or Units	Rates per \$1000	
Taxing Purpose		Total Tax Levy	Prior Year		or per Unit	Tax Amount
County Tax - 2017		54,596,538	2.2	11,800.00	12.854959	151.69
Town Tax - 2017		486,474	0.5	11,800.00	4.152014	48.99
Famersville Fire	TOTAL	18,920	-6.8	11,800.00	.922197	10.88
If 65 or over, and this is your primary residence, you may be						
eligible for a Sr. Citizen exemption. You must apply by 3/1.						

Property description(s): 01/02 06 04

Penalty/Interest	<u>Amount</u>	Total Due
0.00	211.56	211.56
2.12	211.56	213.68
4.23	211.56	215.79
	0.00 2.12	0.00 211.56 2.12 211.56

TOTAL TAXES DUE

\$211.56

Apply For Third Party Notification By: 12/15/2017

CHECK BOX [] AND RETURN ENTIRE BILL FOR RECEIPT

Bill No. 001250 2017 TOWN & COUNTY TAXES 044200 22.002-3-4.24 RECEIVER'S STUB Town of: Freedom Pay By: 01/31/2017 **Bank Code** 0.00 211.56 211.56 School: Yorkshire/pioneer 02/28/2017 2.12 211.56 213.68 Property Address: TOTAL TAXES DUE Maple Grove Rd 03/31/2017 215.79 4.23 211.56 \$211.56

Warner Michael R 10231 Maple Grove Rd Delevan, NY 14042



* For Fiscal Year 01/01/2017 to 12/31/2017

* Warrant Date 01/01/2017

Bill No. Sequence No.

001251 1274

Page No. 1 of 1

MAKE CHECKS PAYABLE TO:

Freedom Tax Collector 1188 Eagle Street POB 89 Sandusky, NY 14133

716-492-0961 ext 1

TO PAY IN PERSON

1188 Eagle St Mon 9:00AM-1PM Wed noon-3PM (Jan only) Thurs 12-3PM (Jan only) & 6-8

Fri 9:00AM-1PM Sat 9:00AM - Noon

Warner Michael Robert 10231 Maple Grove Rd Delevan, NY 14042

SWIS S/B/L ADDRESS & LEGAL DESCRIPTION & CK DIGIT

22.002-3-4.5 044200

Address: 10231 Maple Grove Rd

Town of: Freedom

School: Yorkshire/pioneer

NYS Tax & Finance School District Code:

240 - Rural res Roll Sect. 1

58.50

Parcel Acreage: Account No. 1252

Bank Code

CNTY 21,300,484 **Estimated State Aid:** 155,000

100.00

155,000

TOWN 92,000

PROPERTY TAXPAYER'S BILL OF RIGHTS The Total Assessed Value of this property is:

The Uniform Percentage of Value used to establish assessments in your municipality was:

The assessor estimates the Full Market Value of this property as of July 1, 2015 was:

If you feel your assessment is too high, you have the right to seek a reduction in the future. For further information, please talk to your assessor or go to www.cattco.org/real_property. Please note that the period for filing complaints

on the above assessment has passed.

Value Tax Purpose Full Value Estimate Value Exemption Exemption Tax Purpose Full Value Estimate

PROPERTY TAXE	<u>S</u>		% Change From	Taxable Assessed Value or Units	Rates per \$1000	
Taxing Purpose		Total Tax Levy	Prior Year		or per Unit	Tax Amount
County Tax - 2017		54,596,538	2.2	155,000.00	12.854959	1,992.52
Town Tax - 2017		486,474	0.5	155,000.00	4.152014	643.56
Delevan Fire	TOTAL	10,000	0.0	155,000.00	.422232	65.45
If 65 or over, and this is your primary residence, you may be						
eligible for a Sr. Citizen exemption. You must apply by 3/1.						
For more information, call your assessor at 716/492-0961						

Property description(s): 02/10 06 04

PENALTY SCHEDULE	Penaity/Interest	<u>Amount</u>	Total Due
Due By: 01/31/2017	0.00	2,701.53	2,701.53
02/28/2017	27.02	2,701.53	2,728.55
03/31/2017	54.03	2,701.53	2,755.56

TOTAL TAXES DUE

\$2,701.53

Apply For Third Party Notification By: 12/15/2017

2,701.53

CHECK BOX [] AND RETURN ENTIRE BILL FOR RECEIPT

2017 TOWN & COUNTY TAXES RECEIVER'S STUB

Pay By: 01/31/2017 0.00 2,701.53

02/28/2017 27.02 2,701.53 2,728.55 03/31/2017 54.03 2,701.53 2,755.56 TOTAL TAXES DUE

044200 22.002-3-4.5

Bill No.

Bank Code

\$2,701.53

001251

Warner Michael Robert 10231 Maple Grove Rd Delevan, NY 14042

Freedom

Yorkshire/pioneer

10231 Maple Grove Rd

Town of:

School:

Property Address:



* For Fiscal Year 01/01/2017 to 12/31/2017

* Warrant Date 01/01/2017

Bill No. Sequence No.

001252

Roll Sect. 1

Page No.

1275 1 of 1

MAKE CHECKS PAYABLE TO:

Freedom Tax Collector 1188 Eagle Street POB 89 Sandusky, NY 14133

716-492-0961 ext 1

TO PAY IN PERSON

1188 Eagle St Mon 9:00AM-1PM Wed noon-3PM (Jan only) Thurs 12-3PM (Jan only) & 6-8 Fri 9:00AM-1PM

Sat 9:00AM - Noon

Washburn Aaron L 11662 Sparks Rd Freedom, NY 14065

SWIS S/B/L ADDRESS & LEGAL DESCRIPTION & CK DIGIT

6.003-3-11.4 044200 Address: 11662 Sparks Rd

Town of: Freedom School:

Yorkshire/pioneer NYS Tax & Finance School District Code:

54.500

100.00

54.500

270 - Mfg housing

Parcel Acreage: 2.75

Account No.

Estimated State Aid:

Bank Code

CNTY 21,300,484

TOWN 92,000

PROPERTY TAXPAYER'S BILL OF RIGHTS

The Total Assessed Value of this property is:

The Uniform Percentage of Value used to establish assessments in your municipality was:

The assessor estimates the Full Market Value of this property as of July 1, 2015 was:

If you feel your assessment is too high, you have the right to seek a reduction in the future. For further information, please talk to your assessor or go to www.cattco.org/real_property. Please note that the period for filing complaints on the above assessment has passed.

Value Tax Purpose Full Value Estimate Value Exemption Exemption Tax Purpose Full Value Estimate

PROPERTY TAXES Taxing Purpose		Total Tax Levy	% Change From Prior Year	Taxable Assessed Value or Units	Rates per \$1000 or per Unit	Tax Amount
				74.700.00	12.05.1050	
County Tax - 2017		54,596,538	2.2	54,500.00	12.854959	700.60
Town Tax - 2017		486,474	0.5	54,500.00	4.152014	226.28
School Relevy						810.04
Arcade Fire	TOTAL	45,669	-13.8	54,500.00	.542396	29.56
If 65 or over, and this	is your primar	y residence, you may be				
eligible for a Sr. Citize	en exemption.	You must apply by 3/1.				
For more information,	call your asse	ssor at 716/492-0961				

Property description(s): 39 06 03

Ff 173.40

PENALTY SCHEDULE Penalty/Interest Amount **Total Due** Due By: 01/31/2017 0.00 1.766.48 1.766.48 02/28/2017 1,766.48 1,784.14 17.66 03/31/2017 35.33 1,766.48 1,801.81

TOTAL TAXES DUE

\$1,766.48

Apply For Third Party Notification By: 12/15/2017

Freedom

Yorkshire/pioneer

11662 Sparks Rd

CHECK BOX [] AND RETURN ENTIRE BILL FOR RECEIPT

2017 TOWN & COUNTY TAXES RECEIVER'S STUB

03/31/2017

Pay By: 01/31/2017 0.00 02/28/2017

1.766.48 1.766.48 17.66 1,766.48 1,784.14 35.33 1,766.48 1,801.81

Bill No. 001252 044200 6.003-3-11.4

Bank Code

TOTAL TAXES DUE

\$1,766.48

Washburn Aaron L 11662 Sparks Rd Freedom, NY 14065

Town of:

School:

Property Address:



* For Fiscal Year 01/01/2017 to 12/31/2017

MAKE CHECKS PAYABLE TO:

* Warrant Date 01/01/2017

Bill No. Sequence No. Page No.

001253

1276 1 of 1

TO PAY IN PERSON

Sat 9:00AM - Noon

Freedom Tax Collector 1188 Eagle Street POB 89 Sandusky, NY 14133

716-492-0961 ext 1

1188 Eagle St Mon 9:00AM-1PM Wed noon-3PM (Jan only) Thurs 12-3PM (Jan only) & 6-8 Fri 9:00AM-1PM

Washburn Chervl E 11523 Nys Rte 98 Freedom, NY 14065 SWIS S/B/L ADDRESS & LEGAL DESCRIPTION & CK DIGIT

14.005-1-8 044200 Address: 11523 Rte 98 Town of: Freedom

School: Yorkshire/pioneer

NYS Tax & Finance School District Code: 210 - 1 Family Res Roll Sect. 1

Parcel Dimensions: 170.00 X 195.00

126,900

100.00

126,900

Account No.

Bank Code

Estimated State Aid:

CNTY 21,300,484

TOWN 92,000

PROPERTY TAXPAYER'S BILL OF RIGHTS The Total Assessed Value of this property is:

The Uniform Percentage of Value used to establish assessments in your municipality was: The assessor estimates the Full Market Value of this property as of July 1, 2015 was:

If you feel your assessment is too high, you have the right to seek a reduction in the future. For further information, please talk to your assessor or go to www.cattco.org/real_property. Please note that the period for filing complaints

on the above assessment has passed.

For more information, call your assessor at 716/492-0961

Value Tax Purpose Full Value Estimate Value Exemption Exemption Tax Purpose Full Value Estimate

PROPERTY TAX	<u>ES</u>		% Change From	Taxable Assessed Value or Units	Rates per \$1000	
Taxing Purpose		Total Tax Levy	Prior Year		<u>or per Unit</u>	Tax Amount
County Tax - 2017		54,596,538	2.2	126,900.00	12.854959	1,631.29
Town Tax - 2017		486,474	0.5	126,900.00	4.152014	526.89
Arcade Fire	TOTAL	45,669	-13.8	126,900.00	.542396	68.83
Light	TOTAL	2,500	0.0	126,900.00	.249813	31.70
If 65 or over, and the	nis is your prima	ry residence, you may be				
eligible for a Sr. Ci	tizen exemption.	You must apply by 3/1.				

Property description(s): 38 06 03

renaity/interest	Amount	1 otal Due
0.00	2,258.71	2,258.71
22.59	2,258.71	2,281.30
45.17	2,258.71	2,303.88
	0.00 22.59	0.00 2,258.71 22.59 2,258.71

TOTAL TAXES DUE

\$2,258.71

Apply For Third Party Notification By: 12/15/2017

CHECK BOX [] AND RETURN ENTIRE BILL FOR RECEIPT

Bill No. 001253 2017 TOWN & COUNTY TAXES 044200 RECEIVER'S STUB 14.005-1-8 Town of: Freedom Pay By: 01/31/2017 **Bank Code** 0.00 2,258,71 2,258,71 School: Yorkshire/pioneer 02/28/2017 22.59 2,258.71 2,281.30 Property Address: 11523 Rte 98 TOTAL TAXES DUE 03/31/2017 45.17 2,258.71 2,303.88 \$2,258.71

Washburn Cheryl E 11523 Nys Rte 98 Freedom, NY 14065



* For Fiscal Year 01/01/2017 to 12/31/2017

* Warrant Date 01/01/2017

Bill No. Sequence No.

001254 1277

Page No.

1277 1 of 1

MAKE CHECKS PAYABLE TO:

Freedom Tax Collector 1188 Eagle Street POB 89 Sandusky, NY 14133

716-492-0961 ext 1

TO PAY IN PERSON

1188 Eagle St Mon 9:00AM-1PM Wed noon-3PM (Jan only) Thurs 12-3PM (Jan only) & 6-8 Fri 9:00AM-1PM

Fri 9:00AM-1PM Sat 9:00AM - Noon

Waters Thomas R 2261 Elton Rd Delevan, NY 14042

SWIS S/B/L ADDRESS & LEGAL DESCRIPTION & CK DIGIT

044200 22.002-2-9.2 Address: 2261 Elton Rd Freedom

School: Yorkshire/pioneer

NYS Tax & Finance School District Code:

78,200

100.00

78,200

210 - 1 Family Res Roll Sect. 1
Parcel Acreage: 1.55

Account No. 0993

Bank Code

Estimated State Aid:

CNTY 21,300,484

TOWN 92,000

PROPERTY TAXPAYER'S BILL OF RIGHTS

The Total Assessed Value of this property is:

The **Uniform Percentage of Value** used to establish assessments in your municipality was: The assessor estimates the **Full Market Value** of this property **as of July 1, 2015 was:**

If you feel your assessment is too high, you have the right to seek a reduction in the future. For further information, please talk to your assessor or go to www.cattco.org/real_property. Please note that the period for filing complaints on the above assessment has passed

on the above assessment has passed.

For more information, call your assessor at 716/492-0961

 Exemption
 Value
 Tax Purpose
 Full Value Estimate
 Exemption
 Value
 Tax Purpose
 Full Value Estimate

 Vetcom Cts
 19,550 CO/TOWN/SCH
 19,550

PROPERTY TAX Taxing Purpose	<u>ES</u>	Total Tax Levy	% Change From <u>Prior Year</u>	Taxable Assessed Value or Units	Rates per \$1000 or per Unit	Tax Amount
County Tax - 2017		54,596,538	2.2	58,650.00	12.854959	753.94
Town Tax - 2017		486,474	0.5	58,650.00	4.152014	243.52
Delevan Fire	TOTAL	10,000	0.0	78,200.00	.422232	33.02
If 65 or over, and th	is is your prima	ry residence, you may be				
eligible for a Sr. Cit	izen exemption.	You must apply by 3/1.				

Property description(s): 17 06 04

30.48
40.78
51.09

TOTAL TAXES DUE

\$1,030.48

Apply For Third Party Notification By: 12/15/2017

Taxes paid by _____CA CH

CHECK BOX [] AND RETURN ENTIRE BILL FOR RECEIPT

Bill No. 001254 2017 TOWN & COUNTY TAXES 044200 22.002-2-9.2 RECEIVER'S STUB Town of: Freedom Pay By: 01/31/2017 **Bank Code** 0.00 1.030.48 1.030.48 School: Yorkshire/pioneer 02/28/2017 10.30 1,030.48 1,040.78 Property Address: 2261 Elton Rd TOTAL TAXES DUE 03/31/2017 20.61 1,030.48 1,051.09 \$1,030.48

Waters Thomas R 2261 Elton Rd Delevan, NY 14042



* For Fiscal Year 01/01/2017 to 12/31/2017

* Warrant Date 01/01/2017

Bill No. Sequence No.

001255 1278

Page No. 1 of 1

MAKE CHECKS PAYABLE TO:

Freedom Tax Collector 1188 Eagle Street POB 89 Sandusky, NY 14133

716-492-0961 ext 1

TO PAY IN PERSON

Sat 9:00AM - Noon

1188 Eagle St Mon 9:00AM-1PM Wed noon-3PM (Jan only) Thurs 12-3PM (Jan only) & 6-8 Fri 9:00AM-1PM

Watson James Watson Andrea 6711 Maple Hill Rd South Wales, NY 14139

SWIS S/B/L ADDRESS & LEGAL DESCRIPTION & CK DIGIT

6.004-1-41.1 044200 Address: North Rd Town of: Freedom

Yorkshire/pioneer School:

NYS Tax & Finance School District Code:

322 - Rural vac>10 Roll Sect. 1

Parcel Acreage: 38.50 Account No. 0137

Bank Code

CNTY 21,300,484 **Estimated State Aid:**

41,000

100.00

41,000

TOWN 92,000

PROPERTY TAXPAYER'S BILL OF RIGHTS

The Total Assessed Value of this property is:

For more information, call your assessor at 716/492-0961

The Uniform Percentage of Value used to establish assessments in your municipality was: The assessor estimates the Full Market Value of this property as of July 1, 2015 was:

If you feel your assessment is too high, you have the right to seek a reduction in the future. For further information, please talk to your assessor or go to www.cattco.org/real_property. Please note that the period for filing complaints on the above assessment has passed.

Value Tax Purpose Full Value Estimate Value Exemption Exemption Tax Purpose Full Value Estimate

PROPERTY TAX	<u>ES</u>		% Change From	Taxable Assessed Value or Units	Rates per \$1000	
Taxing Purpose		Total Tax Levy	Prior Year		or per Unit	Tax Amount
County Tax - 2017		54,596,538	2.2	41,000.00	12.854959	527.05
Town Tax - 2017		486,474	0.5	41,000.00	4.152014	170.23
Arcade Fire	TOTAL	45,669	-13.8	41,000.00	.542396	22.24
If 65 or over, and the	nis is your prima	ry residence, you may be				
eligible for a Sr. Ci	tizen exemption.	You must apply by 3/1.				

Property description(s): 15 06 03

PENALTY SCHEDULE	Penaity/Interest	<u>Amount</u>	<u> 1 otai Due</u>
Due By: 01/31/2017	0.00	719.52	719.52
02/28/2017	7.20	719.52	726.72
03/31/2017	14.39	719.52	733.91

TOTAL TAXES DUE

\$719.52

Apply For Third Party Notification By: 12/15/2017

CHECK BOX [] AND RETURN ENTIRE BILL FOR RECEIPT

Bill No. 001255 2017 TOWN & COUNTY TAXES 044200 6.004-1-41.1 RECEIVER'S STUB Town of: Freedom 719.52 Bank Code Pay By: 01/31/2017 0.00 719.52 School: Yorkshire/pioneer 02/28/2017 7.20 719.52 726.72 Property Address: TOTAL TAXES DUE North Rd 03/31/2017 14.39 719.52 733.91 \$719.52

Watson James Watson Andrea 6711 Maple Hill Rd South Wales, NY 14139



* For Fiscal Year 01/01/2017 to 12/31/2017

* Warrant Date 01/01/2017

Bill No. Sequence No.

001256 1279

Page No.

1 of 1

MAKE CHECKS PAYABLE TO:

Freedom Tax Collector 1188 Eagle Street POB 89 Sandusky, NY 14133

716-492-0961 ext 1

TO PAY IN PERSON

1188 Eagle St Mon 9:00AM-1PM Wed noon-3PM (Jan only) Thurs 12-3PM (Jan only) & 6-8

Fri 9:00AM-1PM Sat 9:00AM - Noon

Weaver Titus M Weaver Verna Z 11770 Brown School Rd Freedom, NY 14065

SWIS S/B/L ADDRESS & LEGAL DESCRIPTION & CK DIGIT

5.004-1-19.2 044200

11770 Brown School House Rd Address:

Town of: Freedom

School: Yorkshire/pioneer

NYS Tax & Finance School District Code:

180,000

100.00

180,000

283 - Res w/Comuse Roll Sect. 1

Parcel Acreage: Account No.

15.91

Bank Code

Estimated State Aid:

CNTY 21,300,484

TOWN 92,000

PROPERTY TAXPAYER'S BILL OF RIGHTS

The Total Assessed Value of this property is:

The Uniform Percentage of Value used to establish assessments in your municipality was: The assessor estimates the Full Market Value of this property as of July 1, 2015 was:

If you feel your assessment is too high, you have the right to seek a reduction in the future. For further information, please talk to your assessor or go to www.cattco.org/real_property. Please note that the period for filing complaints on the above assessment has passed.

Value Tax Purpose Full Value Estimate Value Exemption Exemption Tax Purpose Full Value Estimate

PROPERTY TAXI	E <u>S</u>		% Change From	Taxable Assessed Value or Units	Rates per \$1000	
Taxing Purpose		Total Tax Levy	Prior Year	Tunusci i zisesseu Vuitue or einius	or per Unit	Tax Amount
County Tax - 2017		54,596,538	2.2	180,000.00	12.854959	2,313.89
Town Tax - 2017		486,474	0.5	180,000.00	4.152014	747.36
Arcade Fire	TOTAL	45,669	-13.8	180,000.00	.542396	97.63
If 65 or over, and this is your primary residence, you may be						
eligible for a Sr. Cit	izen exemption.	You must apply by 3/1.				
For more information, call your assessor at 716/492-0961						

Property description(s): 07/15 06 04

Penalty/Interest	Amount	Total Due
0.00	3,158.88	3,158.88
31.59	3,158.88	3,190.47
63.18	3,158.88	3,222.06
	0.00 31.59	0.00 3,158.88 31.59 3,158.88

TOTAL TAXES DUE

\$3,158.88

Apply For Third Party Notification By: 12/15/2017

CHECK BOX [] AND RETURN ENTIRE BILL FOR RECEIPT

Bill No. 001256 2017 TOWN & COUNTY TAXES 044200 5.004-1-19.2 RECEIVER'S STUB Town of: Freedom Pay By: 01/31/2017 **Bank Code** 0.00 3.158.88 3.158.88 School: Yorkshire/pioneer 02/28/2017 31.59 3,158.88 3,190.47 Property Address: 11770 Brown School House Rd TOTAL TAXES DUE 03/31/2017 3,158.88 3,222.06 63.18 \$3,158.88

Weaver Titus M Weaver Verna Z. 11770 Brown School Rd Freedom, NY 14065



* For Fiscal Year 01/01/2017 to 12/31/2017

* Warrant Date 01/01/2017

Bill No. Sequence No. Page No.

001257 1280

1 of 1

MAKE CHECKS PAYABLE TO:

Freedom Tax Collector 1188 Eagle Street POB 89 Sandusky, NY 14133

716-492-0961 ext 1

TO PAY IN PERSON

1188 Eagle St Mon 9:00AM-1PM Wed noon-3PM (Jan only) Thurs 12-3PM (Jan only) & 6-8

Fri 9:00AM-1PM Sat 9:00AM - Noon

Weber (L/U) Barbara Weber Michael R 2095 Elton Rd Delevan, NY 14042

SWIS S/B/L ADDRESS & LEGAL DESCRIPTION & CK DIGIT

22.002-2-7.2 044200

Address: 2095 Elton Rd & Swanson Hl

Town of: Freedom

Yorkshire/pioneer School:

NYS Tax & Finance School District Code:

100,000

100.00

100,000

210 - 1 Family Res Roll Sect. 1 **Parcel Dimensions:** 185.00 X 185.00

Account No.

Bank Code

Estimated State Aid:

CNTY 21,300,484

TOWN 92,000

PROPERTY TAXPAYER'S BILL OF RIGHTS

The Total Assessed Value of this property is:

The Uniform Percentage of Value used to establish assessments in your municipality was: The assessor estimates the Full Market Value of this property as of July 1, 2015 was:

If you feel your assessment is too high, you have the right to seek a reduction in the future. For further information, please talk to your assessor or go to www.cattco.org/real_property. Please note that the period for filing complaints

on the above assessment has passed.

For more information, call your assessor at 716/492-0961

Value Tax Purpose Full Value Estimate Value Exemption Exemption Tax Purpose Full Value Estimate

PROPERTY TAXE	<u>S</u>		% Change From	Taxable Assessed Value or Units	Rates per \$1000	
Taxing Purpose		Total Tax Levy	Prior Year		or per Unit	Tax Amount
County Tax - 2017		54,596,538	2.2	100,000.00	12.854959	1,285.50
Town Tax - 2017		486,474	0.5	100,000.00	4.152014	415.20
Delevan Fire	TOTAL	10,000	0.0	100,000.00	.422232	42.22
If 65 or over, and thi	s is your prima	ry residence, you may be				
eligible for a Sr. Citi	zen exemption.	You must apply by 3/1.				

Property description(s): 09 06 04

PENALTY SCHEDULE	renaity/interest	Amount	1 otal Due
Due By: 01/31/2017	0.00	1,742.92	1,742.92
02/28/2017	17.43	1,742.92	1,760.35
03/31/2017	34.86	1,742.92	1,777.78

TOTAL TAXES DUE

\$1,742.92

\$1,742.92

Apply For Third Party Notification By: 12/15/2017

CHECK BOX [] AND RETURN ENTIRE BILL FOR RECEIPT

Bill No. 001257 2017 TOWN & COUNTY TAXES 044200 22.002-2-7.2 RECEIVER'S STUB Freedom Town of: 1,742.92 Bank Code Pay By: 01/31/2017 0.00 1,742.92 School: Yorkshire/pioneer 02/28/2017 17.43 1,742.92 1,760.35 Property Address: 2095 Elton Rd & Swanson Hl TOTAL TAXES DUE 03/31/2017 34.86 1,742.92 1,777.78

Weber (L/U) Barbara Weber Michael R 2095 Elton Rd Delevan, NY 14042



* For Fiscal Year 01/01/2017 to 12/31/2017

Bill No. Sequence No.

001258 1281

Page No. 1 of 1

MAKE CHECKS PAYABLE TO:

* Warrant Date 01/01/2017

Freedom Tax Collector 1188 Eagle Street POB 89 Sandusky, NY 14133

716-492-0961 ext 1

TO PAY IN PERSON

1188 Eagle St Mon 9:00AM-1PM Wed noon-3PM (Jan only) Thurs 12-3PM (Jan only) & 6-8

Fri 9:00AM-1PM Sat 9:00AM - Noon

Weber Barbara Weber Michael R 2095 Elton Rd Delevan, NY 14042 SWIS S/B/L ADDRESS & LEGAL DESCRIPTION & CK DIGIT

22.002-3-12.3 044200 Address: Swanson Hill Rd

Town of: Freedom

Yorkshire/pioneer School:

NYS Tax & Finance School District Code:

15,700

100.00

15,700

314 - Rural vac<10 Roll Sect. 1

5.53

Parcel Acreage:

Account No.

Bank Code

Estimated State Aid:

CNTY 21,300,484

TOWN 92,000

PROPERTY TAXPAYER'S BILL OF RIGHTS

The Total Assessed Value of this property is:

The Uniform Percentage of Value used to establish assessments in your municipality was: The assessor estimates the Full Market Value of this property as of July 1, 2015 was:

If you feel your assessment is too high, you have the right to seek a reduction in the future. For further information, please talk to your assessor or go to www.cattco.org/real_property. Please note that the period for filing complaints on the above assessment has passed.

Value Tax Purpose Full Value Estimate Value Exemption Exemption Tax Purpose Full Value Estimate

PROPERTY TAXE Taxing Purpose	<u>S</u>	Total Tax Levy	% Change From Prior Year	Taxable Assessed Value or Units	Rates per \$1000 or per Unit	Tax Amount	
Taxing Turposc		Total Tax Levy	11101 I Cai		or per cint	1 ax Amount	
County Tax - 2017		54,596,538	2.2	15,700.00	12.854959	201.82	
Town Tax - 2017		486,474	0.5	15,700.00	4.152014	65.19	
Delevan Fire	TOTAL	10,000	0.0	15,700.00	.422232	6.63	
If 65 or over, and this is your primary residence, you may be							
eligible for a Sr. Citizen exemption. You must apply by 3/1.							
For more information, call your assessor at 716/492-0961							

Property description(s): 09 06 04

Penaity/Interest	<u>Amount</u>	<u> 1 otai Due</u>
0.00	273.64	273.64
2.74	273.64	276.38
5.47	273.64	279.11
	0.00 2.74	2.74 273.64

TOTAL TAXES DUE

\$273.64

Apply For Third Party Notification By: 12/15/2017

CHECK BOX [] AND RETURN ENTIRE BILL FOR RECEIPT

Bill No. 2017 TOWN & COUNTY TAXES 001258 044200 22.002-3-12.3 RECEIVER'S STUB Town of: Freedom Pay By: 01/31/2017 **Bank Code** 0.00 273.64 273.64 School: Yorkshire/pioneer 02/28/2017 2.74 273.64 276.38 Property Address: Swanson Hill Rd TOTAL TAXES DUE 03/31/2017 5.47 273.64 279.11 \$273.64

Weber Barbara Weber Michael R 2095 Elton Rd Delevan, NY 14042



* For Fiscal Year 01/01/2017 to 12/31/2017

* Warrant Date 01/01/2017

Bill No. Sequence No.

001259

Page No.

1282 1 of 1

MAKE CHECKS PAYABLE TO:

TO PAY IN PERSON 1188 Eagle St Mon 9:00AM-1PM Wed noon-3PM (Jan only)

> Fri 9:00AM-1PM Sat 9:00AM - Noon

Thurs 12-3PM (Jan only) & 6-8

716-492-0961 ext 1

Freedom Tax Collector

Sandusky, NY 14133

1188 Eagle Street POB 89

Weber Lester Weber Naomi M 20 Wood Corner Rd Lititz, PA 17543

SWIS S/B/L ADDRESS & LEGAL DESCRIPTION & CK DIGIT

22.002-3-13 044200

Address: 2013 Delevan-Elton Rd

Town of: Freedom

Yorkshire/pioneer School:

NYS Tax & Finance School District Code:

210 - 1 Family Res Roll Sect. 1

Parcel Acreage: Account No.

4.66

Bank Code

CNTY 21,300,484 **Estimated State Aid:**

100,000

100.00

100,000

TOWN 92,000

PROPERTY TAXPAYER'S BILL OF RIGHTS

The Total Assessed Value of this property is:

The Uniform Percentage of Value used to establish assessments in your municipality was: The assessor estimates the Full Market Value of this property as of July 1, 2015 was:

If you feel your assessment is too high, you have the right to seek a reduction in the future. For further information, please talk to your assessor or go to www.cattco.org/real_property. Please note that the period for filing complaints

on the above assessment has passed.

For more information, call your assessor at 716/492-0961

Value Tax Purpose Full Value Estimate Value Exemption Exemption Tax Purpose Full Value Estimate

PROPERTY TAXES		% Change From	Taxable Assessed Value or Units	Rates per \$1000		
Taxing Purpose		Total Tax Levy	Prior Year	Tunus Tabbesseu Vuide 62 Cinus	or per Unit	Tax Amount
County Tax - 2017		54,596,538	2.2	100,000.00	12.854959	1,285.50
Town Tax - 2017		486,474	0.5	100,000.00	4.152014	415.20
Delevan Fire	TOTAL	10,000	0.0	100,000.00	.422232	42.22
If 65 or over, and this is your primary residence, you may be						
eligible for a Sr. Citizen exemption. You must apply by 3/1.						

Property description(s): 09 06 04

Penaity/Interest	Amount	<u> 1 otai Due</u>
0.00	1,742.92	1,742.92
17.43	1,742.92	1,760.35
34.86	1,742.92	1,777.78
	0.00 17.43	0.00 1,742.92 17.43 1,742.92

TOTAL TAXES DUE

\$1,742.92

Apply For Third Party Notification By: 12/15/2017

CHECK BOX [] AND RETURN ENTIRE BILL FOR RECEIPT

Bill No. 001259 2017 TOWN & COUNTY TAXES 044200 22.002-3-13 RECEIVER'S STUB Town of: Freedom Pay By: 01/31/2017 **Bank Code** 0.00 1,742,92 1.742.92 School: Yorkshire/pioneer 02/28/2017 17.43 1,742.92 1,760.35 Property Address: 2013 Delevan-Elton Rd TOTAL TAXES DUE 03/31/2017 34.86 1,742.92 1,777.78 \$1,742.92

Weber Lester Weber Naomi M 20 Wood Corner Rd Lititz, PA 17543



* For Fiscal Year 01/01/2017 to 12/31/2017

* Warrant Date 01/01/2017

Bill No. Sequence No. Page No.

001260

1283 1 of 1

MAKE CHECKS PAYABLE TO:

Freedom Tax Collector 1188 Eagle Street POB 89 Sandusky, NY 14133

716-492-0961 ext 1

TO PAY IN PERSON

1188 Eagle St Mon 9:00AM-1PM Wed noon-3PM (Jan only) Thurs 12-3PM (Jan only) & 6-8

Fri 9:00AM-1PM Sat 9:00AM - Noon

Weber Lois J PO Box 83 Sandusky, NY 14133 SWIS S/B/L ADDRESS & LEGAL DESCRIPTION & CK DIGIT

14.005-2-29 044200 Address: 1403 Eagle St Town of: Freedom

School: Yorkshire/pioneer NYS Tax & Finance School District Code:

65,400

100.00

65,400

210 - 1 Family Res Roll Sect. 1 **Parcel Dimensions:** 66.00 X 142.00

Account No.

Estimated State Aid:

Bank Code

CNTY 21,300,484

TOWN 92,000

PROPERTY TAXPAYER'S BILL OF RIGHTS

The Total Assessed Value of this property is:

The Uniform Percentage of Value used to establish assessments in your municipality was: The assessor estimates the Full Market Value of this property as of July 1, 2015 was:

If you feel your assessment is too high, you have the right to seek a reduction in the future. For further information, please talk to your assessor or go to www.cattco.org/real_property. Please note that the period for filing complaints

on the above assessment has passed.

Exemption	<u>Value</u>	Tax Purpose	Full Value Estimate	Exemption	Value	Tax Purpose	Full Value Estimate
------------------	--------------	-------------	---------------------	------------------	-------	-------------	---------------------

PROPERTY TAX Taxing Purpose	<u>XES</u>	Total Tax Levy	% Change From Prior Year	Taxable Assessed Value or Units	Rates per \$1000 or per Unit	Tax Amount
County Tax - 2017	7	54,596,538	2.2	65,400.00	12.854959	840.71
Town Tax - 2017		486,474	0.5	65,400.00	4.152014	271.54
Arcade Fire	TOTAL	45,669	-13.8	65,400.00	.542396	35.47
Light	TOTAL	2,500	0.0	65,400.00	.249813	16.34
If 65 or over, and	this is your prima	ry residence, you may be				
eligible for a Sr. C	itizen exemption.	You must apply by 3/1.				
For more informat	ion, call your asse	essor at 716/492-0961				

Property description(s): 38 06 03

PENALTY SCHED	ULE <u>Penalty/Interest</u>	Amount	Total Due
Due By: 01/31/2017	0.00	1,164.06	1,164.06
02/28/2017	11.64	1,164.06	1,175.70
03/31/2017	23.28	1,164.06	1,187.34

TOTAL TAXES DUE

\$1,164.06

Apply For Third Party Notification By: 12/15/2017

CHECK BOX [] AND RETURN ENTIRE BILL FOR RECEIPT

Bill No. 001260 2017 TOWN & COUNTY TAXES 044200 RECEIVER'S STUB 14.005-2-29 Freedom Town of: Pay By: 01/31/2017 **Bank Code** 0.00 1.164.06 1.164.06 School: Yorkshire/pioneer 02/28/2017 11.64 1,164.06 1,175.70 Property Address: 1403 Eagle St TOTAL TAXES DUE 1,187.34 03/31/2017 23.28 1,164.06 \$1,164.06

Weber Lois J PO Box 83 Sandusky, NY 14133



* For Fiscal Year 01/01/2017 to 12/31/2017

* Warrant Date 01/01/2017

Bill No. Sequence No.

56.00

Page No.

001261 1284

1 of 1

Roll Sect. 1

MAKE CHECKS PAYABLE TO:

Freedom Tax Collector 1188 Eagle Street POB 89 Sandusky, NY 14133

716-492-0961 ext 1

TO PAY IN PERSON

1188 Eagle St Mon 9:00AM-1PM Wed noon-3PM (Jan only) Thurs 12-3PM (Jan only) & 6-8

Fri 9:00AM-1PM Sat 9:00AM - Noon

Weglarski Leonard K Paolini Candace K 12468 Uebelhoer Rd Alden, NY 14004

SWIS S/B/L ADDRESS & LEGAL DESCRIPTION & CK DIGIT

13.002-1-3.10 044200

Address: 11324 Bixby Hill Rd

Town of: Freedom

School: Yorkshire/pioneer

NYS Tax & Finance School District Code:

82,000

100.00

82,000

270 - Mfg housing

Parcel Acreage:

Account No. **Bank Code**

Estimated State Aid:

CNTY 21,300,484

TOWN 92,000

PROPERTY TAXPAYER'S BILL OF RIGHTS

The Total Assessed Value of this property is:

The Uniform Percentage of Value used to establish assessments in your municipality was: The assessor estimates the Full Market Value of this property as of July 1, 2015 was:

If you feel your assessment is too high, you have the right to seek a reduction in the future. For further information, please talk to your assessor or go to www.cattco.org/real_property. Please note that the period for filing complaints

on the above assessment has passed.

For more information, call your assessor at 716/492-0961

Value Tax Purpose Full Value Estimate Value Tax Purpose Exemption Exemption Full Value Estimate

PROPERTY TAXES Taxing Purpose	<u>S</u>	Total Tax Levy	% Change From <u>Prior Year</u>	Taxable Assessed Value or Units	Rates per \$1000 or per Unit	Tax Amount
County Tax - 2017		54,596,538	2.2	82,000.00	12.854959	1,054.11
Town Tax - 2017		486,474	0.5	82,000.00	4.152014	340.47
Delevan Fire	TOTAL	10,000	0.0	82,000.00	.422232	34.62
If 65 or over, and this eligible for a Sr. Citiz						

Ff 348.14 Property description(s): 22 06 04

PENALTY SCHEDULE	Penalty/Interest	Amount	Total Due
Due By: 01/31/2017	0.00	1,429.20	1,429.20
02/28/2017	14.29	1,429.20	1,443.49
03/31/2017	28.58	1,429.20	1,457.78

TOTAL TAXES DUE

\$1,429.20

Apply For Third Party Notification By: 12/15/2017

CHECK BOX [] AND RETURN ENTIRE BILL FOR RECEIPT

Bill No. 001261 2017 TOWN & COUNTY TAXES 044200 13.002-1-3.10 RECEIVER'S STUB Freedom Town of: Pay By: 01/31/2017 **Bank Code** 0.00 1,429,20 1,429.20 School: Yorkshire/pioneer 02/28/2017 14.29 1,429.20 1,443.49 Property Address: 11324 Bixby Hill Rd TOTAL TAXES DUE 1,457.78 03/31/2017 28.58 1.429.20 \$1,429.20

Weglarski Leonard K Paolini Candace K 12468 Uebelhoer Rd Alden, NY 14004



* For Fiscal Year 01/01/2017 to 12/31/2017

* Warrant Date 01/01/2017

Bill No. Sequence No.

001262

1285

Page No. 1 of 1

MAKE CHECKS PAYABLE TO:

Freedom Tax Collector 1188 Eagle Street POB 89 Sandusky, NY 14133

716-492-0961 ext 1

TO PAY IN PERSON

1188 Eagle St Mon 9:00AM-1PM Wed noon-3PM (Jan only) Thurs 12-3PM (Jan only) & 6-8

Fri 9:00AM-1PM Sat 9:00AM - Noon

Weichmann Edwin J Weichmann Ruth A 1281 Eagle St Arcade, NY 14009

SWIS S/B/L ADDRESS & LEGAL DESCRIPTION & CK DIGIT

14.005-2-39 044200 Address: 1281 Eagle St Town of: Freedom

School: Yorkshire/pioneer

NYS Tax & Finance School District Code:

56,000

100.00

56,000

210 - 1 Family Res Roll Sect. 1 **Parcel Dimensions:** 99.00 X 173.00

Account No. 0157 **Bank Code** 017

Estimated State Aid:

CNTY 21,300,484

TOWN 92,000

PROPERTY TAXPAYER'S BILL OF RIGHTS

The Total Assessed Value of this property is:

For more information, call your assessor at 716/492-0961

The Uniform Percentage of Value used to establish assessments in your municipality was: The assessor estimates the Full Market Value of this property as of July 1, 2015 was:

If you feel your assessment is too high, you have the right to seek a reduction in the future. For further information, please talk to your assessor or go to www.cattco.org/real_property. Please note that the period for filing complaints on the above assessment has passed.

Value Tax Purpose Full Value Estimate Value Exemption Exemption Tax Purpose Full Value Estimate

PROPERTY TAX	<u>ES</u>		% Change From	Taxable Assessed Value or Units	Rates per \$1000	
Taxing Purpose		Total Tax Levy	Prior Year		or per Unit	Tax Amount
County Tax - 2017		54,596,538	2.2	56,000.00	12.854959	719.88
Town Tax - 2017		486,474	0.5	56,000.00	4.152014	232.51
Arcade Fire	TOTAL	45,669	-13.8	56,000.00	.542396	30.37
Light	TOTAL	2,500	0.0	56,000.00	.249813	13.99
If 65 or over, and the	his is your prima	ry residence, you may be				
eligible for a Sr. Ci	tizen exemption.	You must apply by 3/1.				

Property description(s): 38 06 03

PENALI	Y SCHEDULE	Penalty/Interest	<u>Amount</u>	Total Due
Due By:	01/31/2017	0.00	996.75	996.75
	02/28/2017	9.97	996.75	1,006.72
	03/31/2017	19.94	996.75	1,016.69

TOTAL TAXES DUE

\$996.75

Apply For Third Party Notification By: 12/15/2017

CHECK BOX [] AND RETURN ENTIRE BILL FOR RECEIPT

Bill No. 001262 2017 TOWN & COUNTY TAXES 044200 14.005-2-39 RECEIVER'S STUB Freedom Town of: Pay By: 01/31/2017 Bank Code 017 0.00 996.75 996.75 School: Yorkshire/pioneer 02/28/2017 9.97 996.75 1,006.72 Property Address: TOTAL TAXES DUE 1281 Eagle St 03/31/2017 19.94 996.75 1,016.69 \$996.75

Weichmann Edwin J Weichmann Ruth A 1281 Eagle St Arcade, NY 14009



* For Fiscal Year 01/01/2017 to 12/31/2017

* Warrant Date 01/01/2017

Bill No. Sequence No.

001263 1286

Page No. 1 of 1

MAKE CHECKS PAYABLE TO:

Freedom Tax Collector 1188 Eagle Street POB 89 Sandusky, NY 14133

716-492-0961 ext 1

TO PAY IN PERSON

1188 Eagle St Mon 9:00AM-1PM Wed noon-3PM (Jan only) Thurs 12-3PM (Jan only) & 6-8

Fri 9:00AM-1PM Sat 9:00AM - Noon

Weichmann Frederick J Weichmann Deborah L 1472 Sparks Rd Freedom, NY 14065

SWIS S/B/L ADDRESS & LEGAL DESCRIPTION & CK DIGIT

6.003-3-3.3 044200 Address: 1472 Sparks Rd Town of: Freedom

School: Yorkshire/pioneer

NYS Tax & Finance School District Code:

280 - Res Multiple Roll Sect. 1

Parcel Acreage: 7.07

Account No.

Bank Code

Estimated State Aid:

184,400

100.00

184,400

CNTY 21,300,484 TOWN 92,000

PROPERTY TAXPAYER'S BILL OF RIGHTS

The Total Assessed Value of this property is:

The Uniform Percentage of Value used to establish assessments in your municipality was: The assessor estimates the Full Market Value of this property as of July 1, 2015 was:

If you feel your assessment is too high, you have the right to seek a reduction in the future. For further information, please talk to your assessor or go to www.cattco.org/real_property. Please note that the period for filing complaints

on the above assessment has passed.

For more information, call your assessor at 716/492-0961

Value Tax Purpose Full Value Estimate Value Exemption Exemption Tax Purpose Full Value Estimate

PROPERTY TAX	<u>ES</u>		% Change From	Taxable Assessed Value or Units	Rates per \$1000		
Taxing Purpose		Total Tax Levy	Prior Year		or per Unit	Tax Amount	
County Tax - 2017		54,596,538	2.2	184,400.00	12.854959	2,370.45	
Town Tax - 2017		486,474	0.5	184,400.00	4.152014	765.63	
Arcade Fire	TOTAL	45,669	-13.8	184,400.00	.542396	100.02	
If 65 or over, and the	If 65 or over, and this is your primary residence, you may be						
eligible for a Sr. Ci	tizen exemption.	You must apply by 3/1.					

Property description(s): 40	06 03 1	Trailer	New Dbl Wide
PENALTY SCHEDULE	Penalty/Interes	<u>Amount</u>	Total Due
Due By: 01/31/2017	0.00	3,236.10	3,236.10
02/28/2017	32.36	3,236.10	3,268.46
03/31/2017	64.72	3,236.10	3,300.82

TOTAL TAXES DUE

\$3,236.10

Apply For Third Party Notification By: 12/15/2017

CHECK BOX [] AND RETURN ENTIRE BILL FOR RECEIPT

Bill No. 001263 2017 TOWN & COUNTY TAXES 044200 RECEIVER'S STUB 6.003-3-3.3 Town of: Freedom Pay By: 01/31/2017 **Bank Code** 0.00 3.236.10 3.236.10 School: Yorkshire/pioneer 02/28/2017 32.36 3,236.10 3,268.46 Property Address: TOTAL TAXES DUE 1472 Sparks Rd 03/31/2017 64.72 3,300.82 3,236.10 \$3,236.10

Weichmann Frederick J Weichmann Deborah L 1472 Sparks Rd Freedom, NY 14065



* For Fiscal Year 01/01/2017 to 12/31/2017

* Warrant Date 01/01/2017

Bill No. Sequence No.

001264 1287

1 of 1

Page No.

MAKE CHECKS PAYABLE TO:

Freedom Tax Collector 1188 Eagle Street POB 89 Sandusky, NY 14133

716-492-0961 ext 1

TO PAY IN PERSON 1188 Eagle St Mon 9:00AM-1PM Wed noon-3PM (Jan only) Thurs 12-3PM (Jan only) & 6-8

Fri 9:00AM-1PM Sat 9:00AM - Noon

Weishmann Frederick D

11706 Rte 98

Freedom, NY 14065

SWIS S/B/L ADDRESS & LEGAL DESCRIPTION & CK DIGIT

6.003-2-25 044200 Address: 11706 Rte 98 Town of: Freedom

Yorkshire/pioneer School:

NYS Tax & Finance School District Code:

64,700

210 - 1 Family Res Roll Sect. 1

Parcel Acreage: 1.20 Account No. 0840 **Bank Code** 017

Estimated State Aid:

CNTY 21,300,484

TOWN 92,000

PROPERTY TAXPAYER'S BILL OF RIGHTS

The Total Assessed Value of this property is:

The Uniform Percentage of Value used to establish assessments in your municipality was: 100.00 The assessor estimates the Full Market Value of this property as of July 1, 2015 was: 64,700

If you feel your assessment is too high, you have the right to seek a reduction in the future. For further information, please talk to your assessor or go to www.cattco.org/real_property. Please note that the period for filing complaints

on the above assessment has passed.

Value Tax Purpose Full Value Estimate Value Exemption Exemption Tax Purpose Full Value Estimate

PROPERTY TAX Taxing Purpose		Total Tax Levy	% Change From <u>Prior Year</u>	Taxable Assessed Value or Units	Rates per \$1000 or per Unit	Tax Amount
County Tax - 2017	7	54,596,538	2.2	64,700.00	12.854959	831.72
Town Tax - 2017		486,474	0.5	64,700.00	4.152014	268.64
Arcade Fire	TOTAL	45,669	-13.8	64,700.00	.542396	35.09
If 65 or over, and t	this is your prima	ry residence, you may be				
eligible for a Sr. C	itizen exemption	You must apply by 3/1				

Property description(s): 07 06 04

For more information, call your assessor at 716/492-0961

PENALTY SCHEDULE	Penalty/Interest	<u>Amount</u>	Total Due
Due By: 01/31/2017	0.00	1,135.45	1,135.45
02/28/2017	11.35	1,135.45	1,146.80
03/31/2017	22.71	1,135.45	1,158.16

TOTAL TAXES DUE

\$1,135.45

Apply For Third Party Notification By: 12/15/2017

CHECK BOX [] AND RETURN ENTIRE BILL FOR RECEIPT

Bill No. 001264 2017 TOWN & COUNTY TAXES 044200 RECEIVER'S STUB 6.003-2-25 Town of: Freedom Pay By: 01/31/2017 Bank Code 017 0.00 1.135.45 1.135.45 School: Yorkshire/pioneer 02/28/2017 11.35 1,135.45 1,146.80 Property Address: 11706 Rte 98 TOTAL TAXES DUE 03/31/2017 22.71 1,135.45 1,158.16 \$1,135.45

Weishmann Frederick D 11706 Rte 98 Freedom, NY 14065



* For Fiscal Year 01/01/2017 to 12/31/2017

* Warrant Date 01/01/2017

Bill No. Sequence No.

Page No.

001265 1288

1288 1 of 1

MAKE CHECKS PAYABLE TO:

Freedom Tax Collector 1188 Eagle Street POB 89 Sandusky, NY 14133

716-492-0961 ext 1

TO PAY IN PERSON

1188 Eagle St Mon 9:00AM-1PM Wed noon-3PM (Jan only) Thurs 12-3PM (Jan only) & 6-8 Fri 9:00AM-1PM

Fri 9:00AM-1PM Sat 9:00AM - Noon

Welch Paul D Welch Deborah 1111 Eagle St Arcade, NY 14009

SWIS S/B/L ADDRESS & LEGAL DESCRIPTION & CK DIGIT

 044200
 14.001-2-12.4

 Address:
 1111 Eagle St

 Town of:
 Freedom

 School:
 Yorkshire/pioneer

NYS Tax & Finance School District Code:

210 - 1 Family Res **Roll Sect.** 1

Parcel Acreage: 6.60 Account No. 1268 Bank Code 023

133.000

100.00

133.000

Estimated State Aid:

CNTY 21,300,484

TOWN 92,000

PROPERTY TAXPAYER'S BILL OF RIGHTS

The Total Assessed Value of this property is:

The **Uniform Percentage of Value** used to establish assessments in your municipality was: The assessor estimates the **Full Market Value** of this property **as of July 1, 2015 was:**

If you feel your assessment is too high, you have the right to seek a reduction in the future. For further information, please talk to your assessor or go to www.cattco.org/real_property. Please note that the period for filing complaints

on the above assessment has passed.

For more information, call your assessor at 716/492-0961

<u>Exemption</u> <u>Value Tax Purpose</u> <u>Full Value Estimate</u> <u>Exemption</u> <u>Value Tax Purpose</u> <u>Full Value Estimate</u>

PROPERTY TAXES Taxing Purpose		Total Tax Levy	% Change From <u>Prior Year</u>	Taxable Assessed Value or Units	Rates per \$1000 or per Unit	Tax Amount	
County Tax - 2017		54,596,538	2.2	133,000.00	12.854959	1,709.71	
Town Tax - 2017		486,474	0.5	133,000.00	4.152014	552.22	
Arcade Fire	TOTAL	45,669	-13.8	133,000.00	.542396	72.14	
If 65 or over, and this i	If 65 or over, and this is your primary residence, you may be						
eligible for a Sr. Citize	en exemption.	You must apply by 3/1.					

Property description(s): 30 06 03

Penaity/Interest	Amount	<u> 1 otai Due</u>
0.00	2,334.07	2,334.07
23.34	2,334.07	2,357.41
46.68	2,334.07	2,380.75
	0.00 23.34	0.00 2,334.07 23.34 2,334.07

TOTAL TAXES DUE

\$2,334.07

Apply For Third Party Notification By: 12/15/2017

Taxes paid by _____CA CF

CHECK BOX [] AND RETURN ENTIRE BILL FOR RECEIPT

Bill No. 001265 2017 TOWN & COUNTY TAXES 044200 14.001-2-12.4 RECEIVER'S STUB Freedom Town of: Pay By: 01/31/2017 Bank Code 023 0.00 2.334.07 2,334.07 School: Yorkshire/pioneer 02/28/2017 23.34 2,334.07 2,357.41 Property Address: TOTAL TAXES DUE 1111 Eagle St 03/31/2017 46.68 2,334.07 2,380.75 \$2,334.07

Welch Paul D Welch Deborah 1111 Eagle St Arcade, NY 14009



* For Fiscal Year 01/01/2017 to 12/31/2017

* Warrant Date 01/01/2017

Bill No. Sequence No.

001266 1289

Page No. 1 of 1

MAKE CHECKS PAYABLE TO:

Freedom Tax Collector 1188 Eagle Street POB 89 Sandusky, NY 14133

716-492-0961 ext 1

TO PAY IN PERSON

1188 Eagle St Mon 9:00AM-1PM Wed noon-3PM (Jan only) Thurs 12-3PM (Jan only) & 6-8 Fri 9:00AM-1PM

Sat 9:00AM - Noon

WELLS ORSON W 11657 Rte 98 Freedom, NY 14065

SWIS S/B/L ADDRESS & LEGAL DESCRIPTION & CK DIGIT

6.003-2-11 044200 Address: 11657 Rte 98 Town of: Freedom

School: Yorkshire/pioneer

NYS Tax & Finance School District Code:

129,000

100.00

129,000

210 - 1 Family Res Roll Sect. 1 1.05

Parcel Acreage: Account No.

Bank Code

Estimated State Aid:

CNTY 21,300,484

TOWN 92,000

PROPERTY TAXPAYER'S BILL OF RIGHTS

The Total Assessed Value of this property is:

The Uniform Percentage of Value used to establish assessments in your municipality was: The assessor estimates the Full Market Value of this property as of July 1, 2015 was:

If you feel your assessment is too high, you have the right to seek a reduction in the future. For further information, please talk to your assessor or go to www.cattco.org/real_property. Please note that the period for filing complaints on the above assessment has passed.

Exemption	<u>Value</u>	Tax Purpose	Full Value Estimate	Exemption	Value	Tax Purpose	Full Value Estimate
------------------	--------------	-------------	---------------------	------------------	-------	-------------	---------------------

PROPERTY TAXES <u>Taxing Purpose</u>		Total Tax Levy	% Change From <u>Prior Year</u>	Taxable Assessed Value or Units	Rates per \$1000 or per Unit	Tax Amount
County Tax - 2017		54,596,538	2.2	129,000.00	12.854959	1,658.29
Town Tax - 2017		486,474	0.5	129,000.00	4.152014	535.61
Arcade Fire	TOTAL	45,669	-13.8	129,000.00	.542396	69.97
Light	TOTAL	2,500	0.0	129,000.00	.249813	32.23
If 65 or over, and this is your primary residence, you may be						
eligible for a Sr. Citize	n exemption.	You must apply by 3/1.				
For more information,	call your asses	ssor at 716/492-0961				

Property description(s): 07 06 04

renaity/interest	Amount	1 otal Due	T
0.00	2,296.10	2,296.10	T
22.96	2,296.10	2,319.06	
45.92	2,296.10	2,342.02	
	0.00 22.96	0.00 2,296.10 22.96 2,296.10	0.00 2,296.10 2,296.10 22.96 2,296.10 2,319.06

OTAL TAXES DUE

\$2,296.10

001266

6.003-2-11

\$2,296.10

Bill No.

044200

Apply For Third Party Notification By: 12/15/2017

Freedom

Yorkshire/pioneer

11657 Rte 98

CHECK BOX [] AND RETURN ENTIRE BILL FOR RECEIPT

2017 TOWN & COUNTY TAXES RECEIVER'S STUB

Pay By: 01/31/2017 **Bank Code** 0.00 2,296,10 2,296,10 02/28/2017 22.96 2,296.10 2,319.06

TOTAL TAXES DUE 03/31/2017 45.92 2,296.10 2,342.02

WELLS ORSON W 11657 Rte 98 Freedom, NY 14065

Town of:

School:

Property Address:



* For Fiscal Year 01/01/2017 to 12/31/2017

* Warrant Date 01/01/2017

Bill No. Sequence No. Page No. 001267 1290

1

1290 1 of 1

MAKE CHECKS PAYABLE TO:

Freedom Tax Collector 1188 Eagle Street POB 89 Sandusky, NY 14133

716-492-0961 ext 1

TO PAY IN PERSON

Sat 9:00AM - Noon

1188 Eagle St Mon 9:00AM-1PM Wed noon-3PM (Jan only) Thurs 12-3PM (Jan only) & 6-8 Fri 9:00AM-1PM

Welninski Joel D. 961 Bray Rd Arcade, NY 14009

SWIS S/B/L ADDRESS & LEGAL DESCRIPTION & CK DIGIT

044200 6.003-4-5 Address: 961 Bray Rd **Town of:** Freedom

School: Yorkshire/pioneer

NYS Tax & Finance School District Code:

123,900

210 - 1 Family Res **Roll Sect.** 1 **Parcel Dimensions:** 200.00 X 200.00

Account No. 0718

Bank Code

Estimated State Aid:

CNTY 21,300,484

TOWN 92,000

PROPERTY TAXPAYER'S BILL OF RIGHTS

The Haiform Percentage of Volve used to a

The **Uniform Percentage of Value** used to establish assessments in your municipality was: 100.00
The assessor estimates the **Full Market Value** of this property **as of July 1, 2015 was:** 123,900

If you feel your assessment is too high, you have the right to seek a reduction in the future. For further information, please talk to your assessor or go to www.cattco.org/real_property. Please note that the period for filing complaints on the above assessment has passed.

Exemption Value Tax Purpose Full Value Estimate Exemption Value Tax Purpose Full Value Estimate

PROPERTY TAXI Taxing Purpose	ES	Total Tax Levy	% Change From <u>Prior Year</u>	Taxable Assessed Value or Units	Rates per \$1000 or per Unit	Tax Amount
County Tax - 2017		54,596,538	2.2	123,900.00	12.854959	1,592.73
Town Tax - 2017		486,474	0.5	123,900.00	4.152014	514.43
Arcade Fire	TOTAL	45,669	-13.8	123,900.00	.542396	67.20
If 65 or over, and this is your primary residence, you may be						
eligible for a Sr. Cit	izen exemption.	You must apply by 3/1.				
For more information	on, call your asso	essor at 716/492-0961				

Property description(s): 32 06 03 Roger Abell Sub Div

Penalty/Interest	Amount	Total Due
0.00	2,174.36	2,174.36
21.74	2,174.36	2,196.10
43.49	2,174.36	2,217.85
	0.00 21.74	0.00 2,174.36 21.74 2,174.36

TOTAL TAXES DUE

\$2,174.36

Apply For Third Party Notification By: 12/15/2017

Taxes paid by _____CA CH

CHECK BOX [] AND RETURN ENTIRE BILL FOR RECEIPT

Bill No. 001267 2017 TOWN & COUNTY TAXES RECEIVER'S STUB 044200 6.003-4-5 Freedom Town of: Pay By: 01/31/2017 **Bank Code** 0.00 2.174.36 2.174.36 School: Yorkshire/pioneer 02/28/2017 21.74 2,174.36 2,196.10 Property Address: 961 Bray Rd TOTAL TAXES DUE 03/31/2017 2,174.36 2,217.85 43.49 \$2,174.36

Welninski Joel D. 961 Bray Rd Arcade, NY 14009



* For Fiscal Year 01/01/2017 to 12/31/2017

* Warrant Date 01/01/2017

Bill No. Sequence No. Page No.

001268

1291 1 of 1

MAKE CHECKS PAYABLE TO:

Freedom Tax Collector 1188 Eagle Street POB 89 Sandusky, NY 14133

716-492-0961 ext 1

TO PAY IN PERSON

Sat 9:00AM - Noon

1188 Eagle St Mon 9:00AM-1PM Wed noon-3PM (Jan only) Thurs 12-3PM (Jan only) & 6-8 Fri 9:00AM-1PM

Wentland Marlene A 5357 Abbot Rd Hamburg, NY 14075

SWIS S/B/L ADDRESS & LEGAL DESCRIPTION & CK DIGIT

044200 22.002-3-4.10 Address: Maple Grove Rd Town of: Freedom

School: Yorkshire/pioneer

NYS Tax & Finance School District Code:

44,200

100.00

44,200

260 - Seasonal res Roll Sect. 1

1.33

Parcel Acreage: Account No. 1340

Bank Code

Estimated State Aid:

CNTY 21,300,484 TOWN 92,000

PROPERTY TAXPAYER'S BILL OF RIGHTS

The Total Assessed Value of this property is: The Uniform Percentage of Value used to establish assessments in your municipality was:

The assessor estimates the Full Market Value of this property as of July 1, 2015 was:

If you feel your assessment is too high, you have the right to seek a reduction in the future. For further information, please talk to your assessor or go to www.cattco.org/real_property. Please note that the period for filing complaints on the above assessment has passed.

Value Tax Purpose Full Value Estimate Value Exemption Exemption Tax Purpose Full Value Estimate

PROPERTY TAXES		% Change From	Taxable Assessed Value or Units	Rates per \$1000	
Taxing Purpose	Total Tax Levy	Prior Year		or per Unit	Tax Amount
County Tax - 2017	54,596,538	2.2	44,200.00	12.854959	568.19
Town Tax - 2017	486,474	0.5	44,200.00	4.152014	183.52
Famersville Fire TOTAL	18,920	-6.8	44,200.00	.922197	40.76
If 65 or over, and this is your p	rimary residence, you may be				
eligible for a Sr. Citizen exemp	tion. You must apply by 3/1.				
For more information, call your	r assessor at 716/492-0961				

Property description(s): 01/02 06 04

Penaity/Interest	Amount	<u> 1 otai Due</u>
0.00	792.47	792.47
7.92	792.47	800.39
15.85	792.47	808.32
	0.00 7.92	0.00 792.47 7.92 792.47

TOTAL TAXES DUE

\$792,47

Apply For Third Party Notification By: 12/15/2017



CHECK BOX [] AND RETURN ENTIRE BILL FOR RECEIPT

Bill No. 001268 2017 TOWN & COUNTY TAXES 044200 22.002-3-4.10 RECEIVER'S STUB Freedom Town of: Pay By: 01/31/2017 **Bank Code** 0.00 792.47 792.47 School: Yorkshire/pioneer 02/28/2017 7.92 792.47 800.39 Property Address: TOTAL TAXES DUE Maple Grove Rd 03/31/2017 15.85 792.47 808.32 \$792.47

Wentland Marlene A 5357 Abbot Rd Hamburg, NY 14075



* For Fiscal Year 01/01/2017 to 12/31/2017

* Warrant Date 01/01/2017

Bill No. Sequence No.

001269 1292

Page No. 1 of 1

MAKE CHECKS PAYABLE TO:

Freedom Tax Collector 1188 Eagle Street POB 89 Sandusky, NY 14133

716-492-0961 ext 1

TO PAY IN PERSON

Sat 9:00AM - Noon

1188 Eagle St Mon 9:00AM-1PM Wed noon-3PM (Jan only) Thurs 12-3PM (Jan only) & 6-8 Fri 9:00AM-1PM

Wentland Marlene A 5357 Abbott Rd Hamburg, NY 14075

SWIS S/B/L ADDRESS & LEGAL DESCRIPTION & CK DIGIT

22.002-3-4.20 044200 Address: Maple Grove Rd Town of: Freedom

School: Yorkshire/pioneer

NYS Tax & Finance School District Code: 314 - Rural vac<10 Roll Sect. 1

7,700

7,700

100.00

Parcel Dimensions:

71.50 X 348.70

Account No.

Bank Code

Estimated State Aid:

CNTY 21,300,484

TOWN 92,000

PROPERTY TAXPAYER'S BILL OF RIGHTS

The Total Assessed Value of this property is:

The Uniform Percentage of Value used to establish assessments in your municipality was: The assessor estimates the Full Market Value of this property as of July 1, 2015 was:

If you feel your assessment is too high, you have the right to seek a reduction in the future. For further information, please talk to your assessor or go to www.cattco.org/real_property. Please note that the period for filing complaints on the above assessment has passed.

Value Tax Purpose Full Value Estimate Value Exemption Exemption Tax Purpose Full Value Estimate

PROPERTY TAXES	<u>S</u>		% Change From	Taxable Assessed Value or Units	Rates per \$1000	
Taxing Purpose		Total Tax Levy	<u>Prior Year</u>		<u>or per Unit</u>	Tax Amount
County Tax - 2017		54,596,538	2.2	7,700.00	12.854959	98.98
Town Tax - 2017		486,474	0.5	7,700.00	4.152014	31.97
Famersville Fire	TOTAL	18,920	-6.8	7,700.00	.922197	7.10
If 65 or over, and this is your primary residence, you may be						
eligible for a Sr. Citizen exemption. You must apply by 3/1.						
For more information, call your assessor at 716/492-0961						

Property description(s): 01/02 06 04

PENALTY SCHEDULE	Penaity/Interest	<u>Amount</u>	Total Due
Due By: 01/31/2017	0.00	138.05	138.05
02/28/2017	1.38	138.05	139.43
03/31/2017	2.76	138.05	140.81

TOTAL TAXES DUE

\$138.05

Apply For Third Party Notification By: 12/15/2017

CHECK BOX [] AND RETURN ENTIRE BILL FOR RECEIPT

Bill No. 001269 2017 TOWN & COUNTY TAXES 044200 22.002-3-4.20 RECEIVER'S STUB Freedom Town of: Pay By: 01/31/2017 **Bank Code** 0.00 138.05 138.05 School: Yorkshire/pioneer 02/28/2017 1.38 138.05 139.43 Property Address: TOTAL TAXES DUE Maple Grove Rd 03/31/2017 2.76 138.05 140.81 \$138.05

Wentland Marlene A 5357 Abbott Rd Hamburg, NY 14075



* For Fiscal Year 01/01/2017 to 12/31/2017

* Warrant Date 01/01/2017

Bill No. Sequence No.

001270 1293

1 of 1

Page No.

MAKE CHECKS PAYABLE TO:

Freedom Tax Collector 1188 Eagle Street POB 89

716-492-0961 ext 1

Sandusky, NY 14133

TO PAY IN PERSON

1188 Eagle St Mon 9:00AM-1PM Wed noon-3PM (Jan only) Thurs 12-3PM (Jan only) & 6-8

Fri 9:00AM-1PM Sat 9:00AM - Noon

West Michael R Jr 3596 Quaker Rd Gasport, NY 14067 SWIS S/B/L ADDRESS & LEGAL DESCRIPTION & CK DIGIT

044200 6.003-4-20.1 Address: Beaver Ln Town of: Freedom

Yorkshire/pioneer School:

NYS Tax & Finance School District Code:

33.800

260 - Seasonal res Roll Sect. 1 Parcel Acreage: 2.95

Account No.

Bank Code

Estimated State Aid:

CNTY 21,300,484

TOWN 92,000

PROPERTY TAXPAYER'S BILL OF RIGHTS

The Total Assessed Value of this property is:

The Uniform Percentage of Value used to establish assessments in your municipality was: 100.00 The assessor estimates the Full Market Value of this property as of July 1, 2015 was: 33.800

If you feel your assessment is too high, you have the right to seek a reduction in the future. For further information, please talk to your assessor or go to www.cattco.org/real_property. Please note that the period for filing complaints on the above assessment has passed.

Value Tax Purpose Full Value Estimate Value Exemption Exemption Tax Purpose Full Value Estimate

PROPERTY TAXE	E <u>S</u>		% Change From	Taxable Assessed Value or Units	Rates per \$1000	
Taxing Purpose		Total Tax Levy	Prior Year		or per Unit	Tax Amount
County Tax - 2017		54,596,538	2.2	33,800.00	12.854959	434.50
Town Tax - 2017		486,474	0.5	33,800.00	4.152014	140.34
Arcade Fire	TOTAL	45,669	-13.8	33,800.00	.542396	18.33
If 65 or over, and this is your primary residence, you may be						
eligible for a Sr. Citi	zen exemption.	You must apply by 3/1.				
For more information	n, call your asse	essor at 716/492-0961				

Roger Abell Sub Div Property description(s): 32 06 03

PENALTY SCHEDULE	Penalty/Interest	<u>Amount</u>	Total Due
Due By: 01/31/2017	0.00	593.17	593.17
02/28/2017	5.93	593.17	599.10
03/31/2017	11.86	593.17	605.03

TOTAL TAXES DUE

\$593.17

Apply For Third Party Notification By: 12/15/2017

CHECK BOX [] AND RETURN ENTIRE BILL FOR RECEIPT

Bill No. 001270 2017 TOWN & COUNTY TAXES 044200 6.003-4-20.1 RECEIVER'S STUB Town of: Freedom Pay By: 01/31/2017 **Bank Code** 0.00 593.17 593.17 School: Yorkshire/pioneer 02/28/2017 5.93 593.17 599.10 Property Address: TOTAL TAXES DUE Beaver Ln 03/31/2017 11.86 593.17 605.03 \$593.17

West Michael R Jr 3596 Quaker Rd Gasport, NY 14067



* For Fiscal Year 01/01/2017 to 12/31/2017

* Warrant Date 01/01/2017

Bill No. Sequence No.

001271 1294

Page No. 1 of 1

MAKE CHECKS PAYABLE TO:

Freedom Tax Collector 1188 Eagle Street POB 89 Sandusky, NY 14133

716-492-0961 ext 1

TO PAY IN PERSON

Sat 9:00AM - Noon

1188 Eagle St Mon 9:00AM-1PM Wed noon-3PM (Jan only) Thurs 12-3PM (Jan only) & 6-8 Fri 9:00AM-1PM

West Terry A West Roxanne J 9316 Coleman Rd

SWIS S/B/L ADDRESS & LEGAL DESCRIPTION & CK DIGIT

044200 6.003-4-37 Address: Sunset Ln Town of: Freedom

Yorkshire/pioneer School:

NYS Tax & Finance School District Code:

260 - Seasonal res Roll Sect. 1

2.00

Parcel Acreage: Account No.

Bank Code

CNTY 21,300,484 **Estimated State Aid:**

TOWN 92,000

37,100

PROPERTY TAXPAYER'S BILL OF RIGHTS The Total Assessed Value of this property is:

Barker, NY 14012

The Uniform Percentage of Value used to establish assessments in your municipality was: 100.00 The assessor estimates the Full Market Value of this property as of July 1, 2015 was: 37,100

If you feel your assessment is too high, you have the right to seek a reduction in the future. For further information, please talk to your assessor or go to www.cattco.org/real_property. Please note that the period for filing complaints on the above assessment has passed.

Value Tax Purpose Full Value Estimate Value Exemption Exemption Tax Purpose Full Value Estimate

PROPERTY TAX Taxing Purpose	<u>KES</u>	Total Tax Levy	% Change From <u>Prior Year</u>	Taxable Assessed Value or Units	Rates per \$1000 or per Unit	Tax Amount
County Tax - 2017	,	54,596,538	2.2	37,100.00	12.854959	476.92
Town Tax - 2017		486,474	0.5	37,100.00	4.152014	154.04
Arcade Fire	TOTAL	45,669	-13.8	37,100.00	.542396	20.12
If 65 or over, and this is your primary residence, you may be						
eligible for a Sr. Citizen exemption. You must apply by 3/1.						
For more informati	ion call your acce	escor at 716/492-0961				

Property description(s): 31 06 03 Roger Abell Sub Div

Penalty/Interest	<u>Amount</u>	Total Due
0.00	651.08	651.08
6.51	651.08	657.59
13.02	651.08	664.10
	0.00 6.51	0.00 651.08 6.51 651.08

TOTAL TAXES DUE

\$651.08

Apply For Third Party Notification By: 12/15/2017

CHECK BOX [] AND RETURN ENTIRE BILL FOR RECEIPT

Bill No. 2017 TOWN & COUNTY TAXES 001271 044200 RECEIVER'S STUB 6.003-4-37 Town of: Freedom Pay By: 01/31/2017 **Bank Code** 0.00 651.08 651.08 School: Yorkshire/pioneer 02/28/2017 6.51 651.08 657.59 Property Address: TOTAL TAXES DUE Sunset Ln 651.08 03/31/2017 13.02 664.10 \$651.08

West Terry A West Roxanne J 9316 Coleman Rd Barker, NY 14012



* For Fiscal Year 01/01/2017 to 12/31/2017

* Warrant Date 01/01/2017

Bill No. Sequence No.

001272

Page No. 1 of 1

1295

MAKE CHECKS PAYABLE TO:

Freedom Tax Collector

716-492-0961 ext 1

Sandusky, NY 14133

1188 Eagle Street POB 89

TO PAY IN PERSON

Sat 9:00AM - Noon

1188 Eagle St Mon 9:00AM-1PM Wed noon-3PM (Jan only) Thurs 12-3PM (Jan only) & 6-8 Fri 9:00AM-1PM

West Terry A West Roxanne J 9316 Coleman Rd Barker, NY 14012

SWIS S/B/L ADDRESS & LEGAL DESCRIPTION & CK DIGIT

6.003-4-38 044200 Address: Sunset Ln Town of: Freedom

Yorkshire/pioneer School:

NYS Tax & Finance School District Code:

6,000

6,000

100.00

314 - Rural vac<10 Roll Sect. 1 Parcel Acreage: 1.01

Account No.

Bank Code

Estimated State Aid:

CNTY 21,300,484

TOWN 92,000

PROPERTY TAXPAYER'S BILL OF RIGHTS

The Total Assessed Value of this property is:

The Uniform Percentage of Value used to establish assessments in your municipality was: The assessor estimates the Full Market Value of this property as of July 1, 2015 was:

If you feel your assessment is too high, you have the right to seek a reduction in the future. For further information, please talk to your assessor or go to www.cattco.org/real_property. Please note that the period for filing complaints on the above assessment has passed.

Value Tax Purpose Full Value Estimate Value Exemption Exemption Tax Purpose Full Value Estimate

PROPERTY TAXES Taxing Purpose		Total Tax Levy	% Change From <u>Prior Year</u>	Taxable Assessed Value or Units	Rates per \$1000 or per Unit	Tax Amount
County Tax - 2017		54,596,538	2.2	6,000.00	12.854959	77.13
Town Tax - 2017		486,474	0.5	6,000.00	4.152014	24.91
Arcade Fire	TOTAL	45,669	-13.8	6,000.00	.542396	3.25
If 65 or over, and this is your primary residence, you may be						
eligible for a Sr. Citizen exemption. You must apply by 3/1.						

Property description(s): 31/32 06 03 Roger Abell Sub Div

For more information, call your assessor at 716/492-0961

Penalty/Interest	<u>Amount</u>	Total Due
0.00	105.29	105.29
1.05	105.29	106.34
2.11	105.29	107.40
	0.00 1.05	0.00 105.29 1.05 105.29

TOTAL TAXES DUE

\$105.29

Apply For Third Party Notification By: 12/15/2017

CHECK BOX [] AND RETURN ENTIRE BILL FOR RECEIPT

Bill No. 001272 2017 TOWN & COUNTY TAXES RECEIVER'S STUB 044200 6.003-4-38 Town of: Freedom Pay By: 01/31/2017 **Bank Code** 0.00 105.29 105.29 School: Yorkshire/pioneer 02/28/2017 1.05 105.29 106.34 Property Address: TOTAL TAXES DUE Sunset Ln 03/31/2017 105.29 107.40 2.11 \$105.29

West Terry A West Roxanne J 9316 Coleman Rd Barker, NY 14012



* For Fiscal Year 01/01/2017 to 12/31/2017

* Warrant Date 01/01/2017

Bill No. Sequence No.

001273 1296

Page No. 1 of 1

MAKE CHECKS PAYABLE TO:

Freedom Tax Collector 1188 Eagle Street POB 89 Sandusky, NY 14133

716-492-0961 ext 1

TO PAY IN PERSON

Sat 9:00AM - Noon

1188 Eagle St Mon 9:00AM-1PM Wed noon-3PM (Jan only) Thurs 12-3PM (Jan only) & 6-8 Fri 9:00AM-1PM

Westfall Ann Mahiques Bonnie L 1823 Route 78 Java Center, NY 14082

SWIS S/B/L ADDRESS & LEGAL DESCRIPTION & CK DIGIT

044200 22.002-3-4.23 Address: Maple Grove Rd Town of: Freedom

School: Yorkshire/pioneer

NYS Tax & Finance School District Code:

312 - Vac w/imprv Roll Sect. 1 **Parcel Dimensions:** 76.70 X 434.40

Account No.

Bank Code

Estimated State Aid:

CNTY 21,300,484

TOWN 92,000

PROPERTY TAXPAYER'S BILL OF RIGHTS The Total Assessed Value of this property is:

For more information, call your assessor at 716/492-0961

14.500 The Uniform Percentage of Value used to establish assessments in your municipality was: 100.00 The assessor estimates the Full Market Value of this property as of July 1, 2015 was: 14.500

If you feel your assessment is too high, you have the right to seek a reduction in the future. For further information, please talk to your assessor or go to www.cattco.org/real_property. Please note that the period for filing complaints on the above assessment has passed.

Value Tax Purpose Full Value Estimate Value Exemption Exemption Tax Purpose Full Value Estimate

PROPERTY TAXES		% Change From	Taxable Assessed Value or Units	Rates per \$1000		
Taxing Purpose		Total Tax Levy	Prior Year		or per Unit	Tax Amount
County Tax - 2017		54,596,538	2.2	14,500.00	12.854959	186.40
Town Tax - 2017		486,474	0.5	14,500.00	4.152014	60.20
Famersville Fire	TOTAL	18,920	-6.8	14,500.00	.922197	13.37
If 65 or over, and this is your primary residence, you may be						
eligible for a Sr. Citizen exemption. You must apply by 3/1.						

Property description(s): 01/02 06 04

Penaity/Interest	Amount	<u> 1 otai Due</u>	•	
0.00	259.97	259.97		
2.60	259.97	262.57		
5.20	259.97	265.17		
	0.00 2.60	0.00 259.97 2.60 259.97	0.00 259.97 259.97 2.60 259.97 262.57	

TOTAL TAXES DUE

\$259.97

Apply For Third Party Notification By: 12/15/2017

CHECK BOX [] AND RETURN ENTIRE BILL FOR RECEIPT

Bill No. 2017 TOWN & COUNTY TAXES 001273 044200 22.002-3-4.23 RECEIVER'S STUB Freedom Town of: Pay By: 01/31/2017 **Bank Code** 0.00 259.97 259.97 School: Yorkshire/pioneer 02/28/2017 2.60 259.97 262.57 Property Address: TOTAL TAXES DUE Maple Grove Rd 03/31/2017 259.97 265.17 5.20 \$259.97

Westfall Ann Mahiques Bonnie L 1823 Route 78 Java Center, NY 14082



* For Fiscal Year 01/01/2017 to 12/31/2017

* Warrant Date 01/01/2017

Bill No. Sequence No.

001274 1297

Page No. 1 of 1

MAKE CHECKS PAYABLE TO:

Freedom Tax Collector 1188 Eagle Street POB 89 Sandusky, NY 14133

716-492-0961 ext 1

TO PAY IN PERSON

Wed noon-3PM (Jan only)

Fri 9:00AM-1PM

Sat 9:00AM - Noon

1188 Eagle St Mon 9:00AM-1PM

Thurs 12-3PM (Jan only) & 6-8

22.002-3-9.1 044200

Address: 10023 Blue St Town of: Freedom

Yorkshire/pioneer School:

NYS Tax & Finance School District Code:

210 - 1 Family Res Roll Sect. 1

Parcel Acreage: 2.90 Account No. 0074

SWIS S/B/L ADDRESS & LEGAL DESCRIPTION & CK DIGIT

Bank Code 017

PROPERTY TAXPAYER'S BILL OF RIGHTS

Wheeler William J

10023 Blue St Box 2275A Delevan, NY 14042

The Total Assessed Value of this property is:

CNTY 21,300,484 **Estimated State Aid:** TOWN 92,000 73.500

The Uniform Percentage of Value used to establish assessments in your municipality was: 100.00 The assessor estimates the Full Market Value of this property as of July 1, 2015 was: 73.500

If you feel your assessment is too high, you have the right to seek a reduction in the future. For further information, please talk to your assessor or go to www.cattco.org/real_property. Please note that the period for filing complaints on the above assessment has passed.

Value Tax Purpose Full Value Estimate Value Exemption Exemption Tax Purpose Full Value Estimate

PROPERTY TAXE	<u>S</u>		% Change From	Taxable Assessed Value or Units	Rates per \$1000		
Taxing Purpose		Total Tax Levy	Prior Year		or per Unit	Tax Amount	
County Tax - 2017		54,596,538	2.2	73,500.00	12.854959	944.84	
Town Tax - 2017		486,474	0.5	73,500.00	4.152014	305.17	
Famersville Fire	TOTAL	18,920	-6.8	73,500.00	.922197	67.78	
If 65 or over, and this is your primary residence, you may be							
eligible for a Sr. Citizen exemption. You must apply by 3/1.							
For more information	For more information, call your assessor at 716/492-0961						

Property description(s): 01 06 04

PENALTY SCHEDULE		Penaity/Interest	<u>Amount</u>	Total Due
Due By:	01/31/2017	0.00	1,317.79	1,317.79
	02/28/2017	13.18	1,317.79	1,330.97
	03/31/2017	26.36	1,317.79	1,344.15

TOTAL TAXES DUE

\$1,317.79

Apply For Third Party Notification By: 12/15/2017

CHECK BOX [] AND RETURN ENTIRE BILL FOR RECEIPT

Bill No. 001274 2017 TOWN & COUNTY TAXES 044200 22.002-3-9.1 RECEIVER'S STUB Town of: Freedom Pay By: 01/31/2017 Bank Code 017 0.00 1.317.79 1.317.79 School: Yorkshire/pioneer 02/28/2017 13.18 1,317.79 1,330.97 Property Address: 10023 Blue St TOTAL TAXES DUE 03/31/2017 26.36 1,317.79 1,344.15 \$1,317.79

Wheeler William J 10023 Blue St Box 2275A Delevan, NY 14042



* For Fiscal Year 01/01/2017 to 12/31/2017

* Warrant Date 01/01/2017

Bill No. Sequence No. Page No.

001275

1298 1 of 1

MAKE CHECKS PAYABLE TO:

Freedom Tax Collector 1188 Eagle Street POB 89 Sandusky, NY 14133

716-492-0961 ext 1

TO PAY IN PERSON

1188 Eagle St Mon 9:00AM-1PM Wed noon-3PM (Jan only) Thurs 12-3PM (Jan only) & 6-8

Fri 9:00AM-1PM Sat 9:00AM - Noon

Whitacre Daren James Kosmerl Patricia 10765 Maple Grove Rd Freedom, NY 14065

SWIS S/B/L ADDRESS & LEGAL DESCRIPTION & CK DIGIT

14.003-1-35 044200

Address: 10765 Maple Grove Rd

Town of: Freedom

School: Yorkshire/pioneer

NYS Tax & Finance School District Code:

126,100

100.00

126,100

210 - 1 Family Res Roll Sect. 1

Parcel Acreage: Account No.

3.36

Bank Code

Estimated State Aid:

CNTY 21,300,484

TOWN 92,000

PROPERTY TAXPAYER'S BILL OF RIGHTS

The Total Assessed Value of this property is:

The Uniform Percentage of Value used to establish assessments in your municipality was:

The assessor estimates the Full Market Value of this property as of July 1, 2015 was:

If you feel your assessment is too high, you have the right to seek a reduction in the future. For further information, please talk to your assessor or go to www.cattco.org/real_property. Please note that the period for filing complaints

on the above assessment has passed.

For more information, call your assessor at 716/492-0961

Value Tax Purpose Full Value Estimate Value Exemption Exemption Tax Purpose Full Value Estimate

PROPERTY TAXES			% Change From	Taxable Assessed Value or Units	Rates per \$1000	
Taxing Purpose		Total Tax Levy	Prior Year		or per Unit	Tax Amount
County Tax - 2017		54,596,538	2.2	126,100.00	12.854959	1,621.01
Town Tax - 2017		486,474	0.5	126,100.00	4.152014	523.57
Arcade Fire	TOTAL	45,669	-13.8	126,100.00	.542396	68.40
If 65 or over, and this is your primary residence, you may be						
eligible for a Sr. Citizen exemption. You must apply by 3/1.						

Property description(s): 35 06 03

PENALTY SCHEDULE	Penalty/Interest	<u>Amount</u>	Total Due
Due By: 01/31/2017	0.00	2,212.98	2,212.98
02/28/2017	22.13	2,212.98	2,235.11
03/31/2017	44.26	2,212.98	2,257.24

TOTAL TAXES DUE

44.26

\$2,212.98

001275

\$2,212.98

14.003-1-35

Apply For Third Party Notification By: 12/15/2017

2,257.24

CHECK BOX [] AND RETURN ENTIRE BILL FOR RECEIPT

Bill No. 2017 TOWN & COUNTY TAXES 044200 RECEIVER'S STUB Freedom Town of: Pay By: 01/31/2017 **Bank Code** 0.00 2,212,98 2,212,98 School: Yorkshire/pioneer 02/28/2017 22.13 2,212.98 2,235.11 Property Address: 10765 Maple Grove Rd TOTAL TAXES DUE

03/31/2017

Whitacre Daren James Kosmerl Patricia 10765 Maple Grove Rd Freedom, NY 14065



2.212.98

* For Fiscal Year 01/01/2017 to 12/31/2017

* Warrant Date 01/01/2017

Bill No. Sequence No.

001276 1299

Roll Sect. 1

Page No. 1 of 1

MAKE CHECKS PAYABLE TO:

Freedom Tax Collector 1188 Eagle Street POB 89 Sandusky, NY 14133

716-492-0961 ext 1

Wed noon-3PM (Jan only) Thurs 12-3PM (Jan only) & 6-8

Fri 9:00AM-1PM Sat 9:00AM - Noon

TO PAY IN PERSON

1188 Eagle St Mon 9:00AM-1PM

Whitaker Jeffrey 113 Bray Rd Arcade, NY 14009

SWIS S/B/L ADDRESS & LEGAL DESCRIPTION & CK DIGIT

6.004-1-10.4 044200 Address: 113 Bray Rd Town of: Freedom

School: Yorkshire/pioneer

NYS Tax & Finance School District Code:

83,700

100.00

83,700

210 - 1 Family Res Parcel Acreage: 1.30

Account No. 1411 **Bank Code** 081

Estimated State Aid:

CNTY 21,300,484

TOWN 92,000

PROPERTY TAXPAYER'S BILL OF RIGHTS

The Total Assessed Value of this property is:

The Uniform Percentage of Value used to establish assessments in your municipality was: The assessor estimates the Full Market Value of this property as of July 1, 2015 was:

If you feel your assessment is too high, you have the right to seek a reduction in the future. For further information, please talk to your assessor or go to www.cattco.org/real_property. Please note that the period for filing complaints

on the above assessment has passed.

Value Tax Purpose Full Value Estimate Value Exemption Exemption Tax Purpose Full Value Estimate

PROPERTY TAXES		% Change From	Taxable Assessed Value or Units	Rates per \$1000	
Taxing Purpose	Total Tax Levy	Prior Year		or per Unit	Tax Amount
County Tax - 2017	54,596,538	2.2	83,700.00	12.854959	1,075.96
Town Tax - 2017	486,474	0.5	83,700.00	4.152014	347.52
Arcade Fire TOTAL	45,669	-13.8	83,700.00	.542396	45.40
If 65 or over, and this is your primary residence, you may be					
eligible for a Sr. Citizen exemption. You must apply by 3/1.					
For more information, call your	assessor at 716/492-0961				

Property description(s): 08 06 03

Penalty/Interest	<u>Amount</u>	Total Due
0.00	1,468.88	1,468.88
14.69	1,468.88	1,483.57
29.38	1,468.88	1,498.26
	0.00 14.69	0.00 1,468.88 14.69 1,468.88

TOTAL TAXES DUE

\$1,468.88

Apply For Third Party Notification By: 12/15/2017

CHECK BOX [] AND RETURN ENTIRE BILL FOR RECEIPT

Bill No. 2017 TOWN & COUNTY TAXES 001276 044200 6.004-1-10.4 RECEIVER'S STUB Freedom Town of: Pay By: 01/31/2017 Bank Code 081 0.00 1,468.88 1,468.88 School: Yorkshire/pioneer 02/28/2017 14.69 1,468.88 1,483.57 Property Address: 113 Bray Rd TOTAL TAXES DUE 03/31/2017 29.38 1,468.88 1,498.26 \$1,468.88

Whitaker Jeffrey 113 Bray Rd Arcade, NY 14009



* For Fiscal Year 01/01/2017 to 12/31/2017

* Warrant Date 01/01/2017

Bill No. Sequence No.

001277

Page No. 1 of 1

1300

MAKE CHECKS PAYABLE TO:

Freedom Tax Collector 1188 Eagle Street POB 89 Sandusky, NY 14133

1188 Eagle St Mon 9:00AM-1PM Wed noon-3PM (Jan only) Thurs 12-3PM (Jan only) & 6-8 Fri 9:00AM-1PM

Sat 9:00AM - Noon

TO PAY IN PERSON

716-492-0961 ext 1 White Patrick J

> White Terrie P 675 70th St

Niagara Falls, NY 14304

SWIS S/B/L ADDRESS & LEGAL DESCRIPTION & CK DIGIT

6.003-4-15 044200 Address: 1024 Beaver Ln Town of: Freedom

Yorkshire/pioneer School:

NYS Tax & Finance School District Code:

31,200

270 - Mfg housing Roll Sect. 1

2.03

Parcel Acreage:

Account No.

Bank Code

Estimated State Aid:

CNTY 21,300,484

TOWN 92,000

PROPERTY TAXPAYER'S BILL OF RIGHTS

The Total Assessed Value of this property is:

The Uniform Percentage of Value used to establish assessments in your municipality was: 100.00 The assessor estimates the Full Market Value of this property as of July 1, 2015 was: 31.200

If you feel your assessment is too high, you have the right to seek a reduction in the future. For further information, please talk to your assessor or go to www.cattco.org/real_property. Please note that the period for filing complaints

on the above assessment has passed.

For more information, call your assessor at 716/492-0961

Value Tax Purpose Full Value Estimate Value Full Value Estimate Exemption Exemption Tax Purpose

PROPERTY TAX Taxing Purpose	<u>ES</u>	Total Tax Levy	% Change From <u>Prior Year</u>	Taxable Assessed Value or Units	Rates per \$1000 or per Unit	Tax Amount	
County Tax - 2017		54,596,538	2.2	31,200.00	12.854959	401.07	
Town Tax - 2017		486,474	0.5	31,200.00	4.152014	129.54	
Arcade Fire	TOTAL	45,669	-13.8	31,200.00	.542396	16.92	
If 65 or over, and this is your primary residence, you may be							
eligible for a Sr. Citizen exemption. You must apply by 3/1.							

Property description(s): 32 06 03 Roger Abell Sd Lot 10

PENALTY SCHEDULE	Penalty/Interest	<u>Amount</u>	Total Due
Due By: 01/31/2017	0.00	547.53	547.53
02/28/2017	5.48	547.53	553.01
03/31/2017	10.95	547.53	558.48
02/28/2017	5.48	547.53	553

TOTAL TAXES DUE

\$547.53

Apply For Third Party Notification By: 12/15/2017

CHECK BOX [] AND RETURN ENTIRE BILL FOR RECEIPT

Bill No. 001277 2017 TOWN & COUNTY TAXES 044200 RECEIVER'S STUB 6.003-4-15 Town of: Freedom Pay By: 01/31/2017 **Bank Code** 0.00 547.53 547.53 School: Yorkshire/pioneer 02/28/2017 5.48 547.53 553.01 TOTAL TAXES DUE Property Address: 1024 Beaver Ln 03/31/2017 10.95 547.53 558.48 \$547.53

White Patrick J White Terrie P 675 70th St Niagara Falls, NY 14304



* For Fiscal Year 01/01/2017 to 12/31/2017

* Warrant Date 01/01/2017

Bill No. Sequence No.

001278 1301

Page No.

1 of 1

MAKE CHECKS PAYABLE TO:

Freedom Tax Collector 1188 Eagle Street POB 89 Sandusky, NY 14133

716-492-0961 ext 1

TO PAY IN PERSON

1188 Eagle St Mon 9:00AM-1PM Wed noon-3PM (Jan only) Thurs 12-3PM (Jan only) & 6-8 Fri 9:00AM-1PM

Sat 9:00AM - Noon

Whitehead Nathan 10220 Sandbank Rd Freedom, NY 14065

SWIS S/B/L ADDRESS & LEGAL DESCRIPTION & CK DIGIT

23.001-1-4.12 044200

Address: Sandbank Rd & Cross Rd

Town of: Freedom

Yorkshire/pioneer School:

NYS Tax & Finance School District Code:

36,800

100.00

36,800

105 - Vac farmland Roll Sect. 1

Parcel Acreage: 36.05

Account No. **Bank Code**

Estimated State Aid:

CNTY 21,300,484

TOWN 92,000

PROPERTY TAXPAYER'S BILL OF RIGHTS

The Total Assessed Value of this property is:

The Uniform Percentage of Value used to establish assessments in your municipality was: The assessor estimates the Full Market Value of this property as of July 1, 2015 was:

If you feel your assessment is too high, you have the right to seek a reduction in the future. For further information, please talk to your assessor or go to www.cattco.org/real_property. Please note that the period for filing complaints

on the above assessment has passed.

Exemption	Value	Tax Purpose	Full Value Estimate	Exemption	Value	Tax Purpose	Full Value Estimate
Exchiption	v aruc	Tux Turpose	I dii value Estillate	Excliption	v aruc	Tax Turpose	Tull value Estillate

PROPERTY TAXE <u>Taxing Purpose</u>	<u>S</u>	Total Tax Levy	% Change From <u>Prior Year</u>	Taxable Assessed Value or Units	Rates per \$1000 or per Unit	Tax Amount	
County Tax - 2017		54,596,538	2.2	36,800.00	12.854959	473.06	
Town Tax - 2017		486,474	0.5	36,800.00	4.152014	152.79	
Famersville Fire	TOTAL	18,920	-6.8	36,800.00	.922197	33.94	
If 65 or over, and this is your primary residence, you may be							
eligible for a Sr. Citizen exemption. You must apply by 3/1.							
For more information	. call your ass	essor at 716/492-0961					

Property description(s): 34 06 03

PENALTY SCHEDULE	Penalty/Interest	<u>Amount</u>	Total Due
Due By: 01/31/2017	0.00	659.79	659.79
02/28/2017	6.60	659.79	666.39
03/31/2017	13.20	659.79	672.99

TOTAL TAXES DUE

\$659.79

001278

\$659.79

TOTAL TAXES DUE

03/31/2017

672.99



Freedom

Yorkshire/pioneer

Sandbank Rd & Cross Rd

CHECK BOX [] AND RETURN ENTIRE BILL FOR RECEIPT

Bill No. 2017 TOWN & COUNTY TAXES 044200 23.001-1-4.12 RECEIVER'S STUB Pay By: 01/31/2017 **Bank Code** 0.00 659.79 659.79 02/28/2017 6.60 659.79 666.39

13.20

Whitehead Nathan 10220 Sandbank Rd Freedom, NY 14065

Town of:

School:

Property Address:



659.79

Apply For Third Party Notification By: 12/15/2017

* For Fiscal Year 01/01/2017 to 12/31/2017

* Warrant Date 01/01/2017

Bill No. Sequence No.

001279

Page No.

1302 1 of 1

MAKE CHECKS PAYABLE TO:

Freedom Tax Collector 1188 Eagle Street POB 89 Sandusky, NY 14133

716-492-0961 ext 1

TO PAY IN PERSON

Sat 9:00AM - Noon

1188 Eagle St Mon 9:00AM-1PM Wed noon-3PM (Jan only) Thurs 12-3PM (Jan only) & 6-8 Fri 9:00AM-1PM

Whitehead Nathan 10220 Sandbank Rd Freedom, NY 14065

SWIS S/B/L ADDRESS & LEGAL DESCRIPTION & CK DIGIT

044200 23.001-1-18

Address: 10220 Sandbank Rd

Town of: Freedom

School: Yorkshire/pioneer

NYS Tax & Finance School District Code:

357,900

100.00

112 - Dairy farm Roll Sect. 1

211.72

Parcel Acreage:

Account No. 0341

Bank Code

Estimated State Aid:

CNTY 21,300,484

TOWN 92,000

PROPERTY TAXPAYER'S BILL OF RIGHTS

The Total Assessed Value of this property is:

The Uniform Percentage of Value used to establish assessments in your municipality was: The assessor estimates the Full Market Value of this property as of July 1, 2015 was:

357,900 If you feel your assessment is too high, you have the right to seek a reduction in the future. For further information, please talk to your assessor or go to www.cattco.org/real_property. Please note that the period for filing complaints

on the above assessment has passed.

Exemption	<u>Value</u> <u>Tax Purpose</u>	Full Value Estimate	<u>Exemption</u>	Value	Tax Purpose	Full Value Estimate
Ag Bldg	60,500 CO/TOWN/SCH	60,500	Ag Distout	119,460) CO/TOWN/SCH	119,460

PROPERTY TAXE Taxing Purpose	<u>ES</u>	<u>Total Tax Levy</u>	% Change From <u>Prior Year</u>	Taxable Assessed Value or Units	Rates per \$1000 or per Unit	Tax Amount		
County Tax - 2017		54,596,538	2.2	177,940.00	12.854959	2,287.41		
Town Tax - 2017		486,474	0.5	177,940.00	4.152014	738.81		
Famersville Fire	TOTAL	18,920	-6.8	357,900.00	.922197	330.05		
If 65 or over, and this is your primary residence, you may be								
eligible for a Sr. Citi	eligible for a Sr. Citizen exemption. You must apply by 3/1.							

MAY BE SUBJECT TO PAYMENT UNDER AG DIST LAW UNTIL 2023

Property description(s): 33 06 03

For more information, call your assessor at 716/492-0961

PENALT	Y SCHEDULE	Penaity/Interest	Amount	Total Due
Due By:	01/31/2017	0.00	3,356.27	3,356.27
	02/28/2017	33.56	3,356.27	3,389.83
	03/31/2017	67.13	3,356.27	3,423.40

TOTAL TAXES DUE

\$3,356.27

Apply For Third Party Notification By: 12/15/2017

CHECK BOX [] AND RETURN ENTIRE BILL FOR RECEIPT

Bill No. 001279 2017 TOWN & COUNTY TAXES 044200 RECEIVER'S STUB 23.001-1-18 Town of: Freedom Pay By: 01/31/2017 **Bank Code** 0.00 3.356.27 3.356.27 School: Yorkshire/pioneer 02/28/2017 33.56 3,356.27 3,389.83 Property Address: 10220 Sandbank Rd TOTAL TAXES DUE 03/31/2017 67.13 3.356.27 3,423.40 \$3,356.27

Whitehead Nathan 10220 Sandbank Rd Freedom, NY 14065



* For Fiscal Year 01/01/2017 to 12/31/2017

* Warrant Date 01/01/2017

Bill No. Sequence No.

001280

Page No.

1303 1 of 1

MAKE CHECKS PAYABLE TO:

Freedom Tax Collector 1188 Eagle Street POB 89 Sandusky, NY 14133

716-492-0961 ext 1

TO PAY IN PERSON

1188 Eagle St Mon 9:00AM-1PM Wed noon-3PM (Jan only) Thurs 12-3PM (Jan only) & 6-8

Fri 9:00AM-1PM Sat 9:00AM - Noon

Whitmer Martin Toepfer Donna 223 Bray Rd Arcade, NY 14009 SWIS S/B/L ADDRESS & LEGAL DESCRIPTION & CK DIGIT

6.004-1-4.3 044200 Address: 223 Bray Rd Town of: Freedom

School: Yorkshire/pioneer

NYS Tax & Finance School District Code:

141.500

100.00

141.500

241 - Rural res&ag Roll Sect. 1

Parcel Acreage: 35.80 Account No. 1230 **Bank Code** 017

Estimated State Aid:

CNTY 21,300,484

TOWN 92,000

PROPERTY TAXPAYER'S BILL OF RIGHTS

The Total Assessed Value of this property is:

The Uniform Percentage of Value used to establish assessments in your municipality was: The assessor estimates the Full Market Value of this property as of July 1, 2015 was:

If you feel your assessment is too high, you have the right to seek a reduction in the future. For further information, please talk to your assessor or go to www.cattco.org/real_property. Please note that the period for filing complaints on the above assessment has passed.

Value Tax Purpose Full Value Estimate Value Exemption Exemption Tax Purpose Full Value Estimate

PROPERTY TAXE	<u>S</u>		% Change From	Taxable Assessed Value or Units	Rates per \$1000	
Taxing Purpose		Total Tax Levy	Prior Year		or per Unit	Tax Amount
County Tax - 2017		54,596,538	2.2	141,500.00	12.854959	1,818.98
Town Tax - 2017		486,474	0.5	141,500.00	4.152014	587.51
Arcade Fire	TOTAL	45,669	-13.8	141,500.00	.542396	76.75
If 65 or over, and this is your primary residence, you may be						
eligible for a Sr. Citizen exemption. You must apply by 3/1.						
For more information	n, call your asse	essor at 716/492-0961				

Property description(s): 08/16 06 03

Penalty/Interest	Amount	<u> 1 otal Due</u>
0.00	2,483.24	2,483.24
24.83	2,483.24	2,508.07
49.66	2,483.24	2,532.90
	0.00 24.83	0.00 2,483.24 24.83 2,483.24

TOTAL TAXES DUE

\$2,483.24

Apply For Third Party Notification By: 12/15/2017

CHECK BOX [] AND RETURN ENTIRE BILL FOR RECEIPT

Bill No. 001280 2017 TOWN & COUNTY TAXES 044200 RECEIVER'S STUB 6.004-1-4.3 Freedom Town of: Pay By: 01/31/2017 Bank Code 017 0.00 2,483,24 2,483,24 School: Yorkshire/pioneer 02/28/2017 24.83 2,483.24 2,508.07 Property Address: TOTAL TAXES DUE 223 Bray Rd 03/31/2017 49.66 2,483.24 2,532.90 \$2,483.24

Whitmer Martin Toepfer Donna 223 Bray Rd Arcade, NY 14009



* For Fiscal Year 01/01/2017 to 12/31/2017

* Warrant Date 01/01/2017

Bill No. Sequence No.

001281 1304

Page No.

1304 1 of 1

MAKE CHECKS PAYABLE TO:

Freedom Tax Collector 1188 Eagle Street POB 89 Sandusky, NY 14133

716-492-0961 ext 1

TO PAY IN PERSON

Sat 9:00AM - Noon

1188 Eagle St Mon 9:00AM-1PM Wed noon-3PM (Jan only) Thurs 12-3PM (Jan only) & 6-8 Fri 9:00AM-1PM

Wicks Douglas 405 Story Rd Lancaster, NY 14086

SWIS S/B/L ADDRESS & LEGAL DESCRIPTION & CK DIGIT

044200 14.004-1-11

Address: 11001 Mcmurry Rd

Town of: Freedom

School: Yorkshire/pioneer

NYS Tax & Finance School District Code:

73,700

100.00

73,700

260 - Seasonal res Roll Sect. 1

Parcel Acreage:

Account No. 0481

Bank Code

Estimated State Aid: CNTY 21,300,484

98.23

TOWN 92,000

PROPERTY TAXPAYER'S BILL OF RIGHTS

The Total Assessed Value of this property is:

For more information, call your assessor at 716/492-0961

The **Uniform Percentage of Value** used to establish assessments in your municipality was: The assessor estimates the **Full Market Value** of this property **as of July 1, 2015 was:**

If you feel your assessment is too high, you have the right to seek a reduction in the future. For further information, please talk to your assessor or go to www.cattco.org/real_property. Please note that the period for filing complaints on the above assessment has passed.

Exemption Value Tax Purpose Full Value Estimate Exemption Value Tax Purpose Full Value Estimate

PROPERTY TAX Taxing Purpose		Total Tax Levy	% Change From <u>Prior Year</u>	Taxable Assessed Value or Units	Rates per \$1000 or per Unit	Tax Amount		
County Tax - 201	7	54,596,538	2.2	73,700.00	12.854959	947.41		
Town Tax - 2017		486,474	0.5	73,700.00	4.152014	306.00		
Arcade Fire	TOTAL	45,669	-13.8	73,700.00	.542396	39.97		
If 65 or over, and this is your primary residence, you may be								
eligible for a Sr. C	eligible for a Sr. Citizen exemption. You must apply by 3/1							

Property description(s): 04 06 03

Penalty/Interest	Amount	Total Due
0.00	1,293.38	1,293.38
12.93	1,293.38	1,306.31
25.87	1,293.38	1,319.25
	0.00 12.93	0.00 1,293.38 12.93 1,293.38

TOTAL TAXES DUE

\$1,293.38

Apply For Third Party Notification By: 12/15/2017

Taxes paid by _____CA CI

CHECK BOX [] AND RETURN ENTIRE BILL FOR RECEIPT

Bill No. 001281 2017 TOWN & COUNTY TAXES 044200 RECEIVER'S STUB 14.004-1-11 Freedom Town of: Pay By: 01/31/2017 **Bank Code** 0.00 1,293,38 1,293,38 School: Yorkshire/pioneer 02/28/2017 12.93 1,293.38 1,306.31 Property Address: 11001 Mcmurry Rd TOTAL TAXES DUE 03/31/2017 25.87 1,293.38 1,319.25 \$1,293.38

Wicks Douglas 405 Story Rd Lancaster, NY 14086



* For Fiscal Year 01/01/2017 to 12/31/2017

* Warrant Date 01/01/2017

Bill No. Sequence No. Page No.

001282

1305 1 of 1

MAKE CHECKS PAYABLE TO:

Freedom Tax Collector 1188 Eagle Street POB 89 Sandusky, NY 14133

716-492-0961 ext 1

TO PAY IN PERSON

1188 Eagle St Mon 9:00AM-1PM Wed noon-3PM (Jan only) Thurs 12-3PM (Jan only) & 6-8 Fri 9:00AM-1PM

Sat 9:00AM - Noon

Widrig Betty Jo Widrig James L 1014 Hughes Rd PO Box 186 Sandusky, NY 14133

SWIS S/B/L ADDRESS & LEGAL DESCRIPTION & CK DIGIT

044200 6.003-5-13.4 Address: 1014 Hughes Rd Town of: Freedom

School: Yorkshire/pioneer

NYS Tax & Finance School District Code:

Roll Sect. 1 270 - Mfg housing

2.25

Parcel Acreage: Account No.

Bank Code

CNTY 21,300,484 **Estimated State Aid:** 48,200

100.00

48,200

TOWN 92,000

PROPERTY TAXPAYER'S BILL OF RIGHTS

The Total Assessed Value of this property is:

The Uniform Percentage of Value used to establish assessments in your municipality was: The assessor estimates the Full Market Value of this property as of July 1, 2015 was:

If you feel your assessment is too high, you have the right to seek a reduction in the future. For further information, please talk to your assessor or go to www.cattco.org/real_property. Please note that the period for filing complaints

on the above assessment has passed.

Exemption	Value <u>Tax Purpose</u>	Full Value Estimate	Exemption	Value	Tax Purpose	Full Value Estimate
Vetdis Cts	24,100 CO/TOWN/SCH	24,100	Vetcom Cts	12,050) CO/TOWN/SCH	I 12,050

PROPERTY TAXE	E <u>S</u>		% Change From	Taxable Assessed Value or Units	Rates per \$1000			
Taxing Purpose		Total Tax Levy	Prior Year	Tunuse Tablessed Value of Chills	or per Unit	Tax Amount		
County Tax - 2017		54,596,538	2.2	12,050.00	12.854959	154.90		
Town Tax - 2017		486,474	0.5	12,050.00	4.152014	50.03		
Arcade Fire	TOTAL	45,669	-13.8	48,200.00	.542396	26.14		
If 65 or over, and the	If 65 or over, and this is your primary residence, you may be							
eligible for a Sr. Citizen exemption. You must apply by 3/1.								
For more informatio	n, call your asse	essor at 716/492-0961						

Property description(s): 31 06 03

PENALTY SCHEDULE	Penalty/Interest	<u>Amount</u>	Total Due
Due By: 01/31/2017	0.00	231.07	231.07
02/28/2017	2.31	231.07	233.38
03/31/2017	4.62	231.07	235.69

TOTAL TAXES DUE

\$231.07

Apply For Third Party Notification By: 12/15/2017

CHECK BOX [] AND RETURN ENTIRE BILL FOR RECEIPT

		20	17 TOWN & (COUNTY TAX	XES		Bill No.	001282
Town of:	Freedom		RECEIVER'S	S STUB			044200	6.003-5-13.4
School:	Yorkshire/pioneer	Pay By:	01/31/2017	0.00	231.07	231.07	Bank Cod	e
Property Address:	1014 Hughes Rd		02/28/2017	2.31	231.07	233.38	TOTAL	TAXES DUE
1	1011 Hughes Hu		03/31/2017	4.62	231.07	235.69	101112	\$231.07

Widrig Betty Jo Widrig James L 1014 Hughes Rd PO Box 186 Sandusky, NY 14133



* For Fiscal Year 01/01/2017 to 12/31/2017

* Warrant Date 01/01/2017

Bill No. Sequence No.

001283

Page No.

1306 1 of 1

MAKE CHECKS PAYABLE TO:

Freedom Tax Collector 1188 Eagle Street POB 89 Sandusky, NY 14133

716-492-0961 ext 1

TO PAY IN PERSON

Sat 9:00AM - Noon

1188 Eagle St Mon 9:00AM-1PM Wed noon-3PM (Jan only) Thurs 12-3PM (Jan only) & 6-8 Fri 9:00AM-1PM

Wiedemann Wavne Wiedemann Colleen R 899 Eagle St Arcade, NY 14009

SWIS S/B/L ADDRESS & LEGAL DESCRIPTION & CK DIGIT

6.004-1-49.1 044200 Address: 899 Eagle St Town of: Freedom

School: Yorkshire/pioneer

NYS Tax & Finance School District Code: Roll Sect. 1

87,300

100.00

87,300

210 - 1 Family Res Parcel Acreage: 1.85

Account No.

Bank Code

Estimated State Aid:

CNTY 21,300,484

TOWN 92,000

PROPERTY TAXPAYER'S BILL OF RIGHTS

The Total Assessed Value of this property is:

The Uniform Percentage of Value used to establish assessments in your municipality was: The assessor estimates the Full Market Value of this property as of July 1, 2015 was:

If you feel your assessment is too high, you have the right to seek a reduction in the future. For further information, please talk to your assessor or go to www.cattco.org/real_property. Please note that the period for filing complaints on the above assessment has passed.

For more information, call your assessor at 716/492-0961

Value Tax Purpose Full Value Estimate Value Exemption Exemption Tax Purpose Full Value Estimate 12,000 CO/TOWN/SCH Vetwar Cts 12,000

PROPERTY TAXE	<u>S</u>		% Change From	Taxable Assessed Value or Units	Rates per \$1000	
Taxing Purpose		Total Tax Levy	Prior Year		or per Unit	Tax Amount
County Tax - 2017		54,596,538	2.2	75,300.00	12.854959	967.98
Town Tax - 2017		486,474	0.5	75,300.00	4.152014	312.65
Arcade Fire	TOTAL	45,669	-13.8	87,300.00	.542396	47.35
If 65 or over, and this is your primary residence, you may be						
eligible for a Sr. Citi	zen exemption	You must apply by 3/1.				

Property description(s): 23 06 03

PENALT	Y SCHEDULE	Penalty/Interest	<u>Amount</u>	Total Due
Due By:	01/31/2017	0.00	1,327.98	1,327.98
	02/28/2017	13.28	1,327.98	1,341.26
	03/31/2017	26.56	1,327.98	1,354.54

TOTAL TAXES DUE

\$1,327.98

Apply For Third Party Notification By: 12/15/2017

CHECK BOX [] AND RETURN ENTIRE BILL FOR RECEIPT

Bill No. 001283 2017 TOWN & COUNTY TAXES 044200 6.004-1-49.1 RECEIVER'S STUB Freedom Town of: Pay By: 01/31/2017 **Bank Code** 0.00 1.327.98 1.327.98 School: Yorkshire/pioneer 02/28/2017 13.28 1,327.98 1,341.26 Property Address: 899 Eagle St TOTAL TAXES DUE 03/31/2017 26.56 1,327.98 1,354.54 \$1,327.98

Wiedemann Wayne Wiedemann Colleen R 899 Eagle St Arcade, NY 14009



* For Fiscal Year 01/01/2017 to 12/31/2017

* Warrant Date 01/01/2017

Bill No. Sequence No.

001284 1307

ience No. 1307 Page No. 1 of 1

MAKE CHECKS PAYABLE TO:

Freedom Tax Collector 1188 Eagle Street POB 89 Sandusky, NY 14133

716-492-0961 ext 1

edom Tax Collector 1188 Eagle St Mon 9:00AM-1PM

Wed noon-3PM (Jan only) Thurs 12-3PM (Jan only) & 6-8

TO PAY IN PERSON

Fri 9:00AM-1PM Sat 9:00AM - Noon

Wigdorski Bruce

Wigdorski Julie 7230 Ward Rd

Orchard Park, NY 14127

SWIS S/B/L ADDRESS & LEGAL DESCRIPTION & CK DIGIT

044200 6.004-1-27 Address: Scotch Rd **Town of:** Freedom

School: Yorkshire/pioneer

NYS Tax & Finance School District Code:

270 - Mfg housing **Roll Sect.** 1 **Parcel Dimensions:** 175.00 X 285.30

Account No. 0827

Account No. 0827

Bank Code

Estimated State Aid: CNTY 21,300,484

35,000

100.00

35,000

TOWN 92,000

PROPERTY TAXPAYER'S BILL OF RIGHTS
The Total Assessed Value of this property is:

The Uniform Percentage of Value used to establish assessments in your municipality was:

The assessor estimates the **Full Market Value** of this property **as of July 1, 2015 was:**

If you feel your assessment is too high, you have the right to seek a reduction in the future. For further information, please talk to your assessor or go to www.cattco.org/real_property. Please note that the period for filing complaints

on the above assessment has passed.

For more information, call your assessor at 716/492-0961

<u>Exemption</u> <u>Value Tax Purpose</u> <u>Full Value Estimate</u> <u>Exemption</u> <u>Value Tax Purpose</u> <u>Full Value Estimate</u>

PROPERTY TAXI	E <u>S</u>		% Change From	Taxable Assessed Value or Units	Rates per \$1000	
Taxing Purpose		Total Tax Levy	Prior Year		or per Unit	Tax Amount
County Tax - 2017		54,596,538	2.2	35,000.00	12.854959	449.92
Town Tax - 2017		486,474	0.5	35,000.00	4.152014	145.32
Arcade Fire	TOTAL	45,669	-13.8	35,000.00	.542396	18.98
If 65 or over, and this is your primary residence, you may be						
eligible for a Sr. Citi	izen exemption.	You must apply by 3/1.				

Property description(s): 07 06 03 Blooming Hill Sd Lot 45

Penaity/Interest	Amount	<u> 1 otai Due</u>
0.00	614.22	614.22
6.14	614.22	620.36
12.28	614.22	626.50
	0.00 6.14	0.00 614.22 6.14 614.22

TOTAL TAXES DUE

\$614.22

Apply For Third Party Notification By: 12/15/2017

Taxes paid by _____CA CH

CHECK BOX [] AND RETURN ENTIRE BILL FOR RECEIPT

Bill No. 001284 2017 TOWN & COUNTY TAXES RECEIVER'S STUB 044200 6.004-1-27 Town of: Freedom Pay By: 01/31/2017 **Bank Code** 0.00 614.22 614.22 School: Yorkshire/pioneer 02/28/2017 6.14 614.22 620.36 Property Address: TOTAL TAXES DUE Scotch Rd 03/31/2017 12.28 614.22 626.50 \$614.22

Wigdorski Bruce Wigdorski Julie 7230 Ward Rd Orchard Park, NY 14127



* For Fiscal Year 01/01/2017 to 12/31/2017

* Warrant Date 01/01/2017

Bill No. Sequence No.

50.80

001285

Page No.

1308 1 of 1

MAKE CHECKS PAYABLE TO:

Freedom Tax Collector 1188 Eagle Street POB 89 Sandusky, NY 14133

716-492-0961 ext 1

TO PAY IN PERSON

1188 Eagle St Mon 9:00AM-1PM Wed noon-3PM (Jan only) Thurs 12-3PM (Jan only) & 6-8 Fri 9:00AM-1PM

Sat 9:00AM - Noon

Wiktorowski Brenda J 1656 Cheney Rd Freedom, NY 14065

SWIS S/B/L ADDRESS & LEGAL DESCRIPTION & CK DIGIT

14.001-1-3.2 044200 Address: 1656 Cheney Rd Town of: Freedom

School: Yorkshire/pioneer

NYS Tax & Finance School District Code:

240 - Rural res Roll Sect. 1

Parcel Acreage: Account No. 1067

Bank Code

CNTY 21,300,484 **Estimated State Aid:** 160,700

100.00

160,700

TOWN 92,000

PROPERTY TAXPAYER'S BILL OF RIGHTS

The Total Assessed Value of this property is:

The Uniform Percentage of Value used to establish assessments in your municipality was: The assessor estimates the Full Market Value of this property as of July 1, 2015 was:

If you feel your assessment is too high, you have the right to seek a reduction in the future. For further information, please talk to your assessor or go to www.cattco.org/real_property. Please note that the period for filing complaints on the above assessment has passed.

For more information, call your assessor at 716/492-0961

Value Tax Purpose Full Value Estimate Value Exemption Exemption Tax Purpose Full Value Estimate 20,000 CO/TOWN/SCH Vetcom Cts 20,000

PROPERTY TAXES Taxing Purpose		Total Tax Levy	% Change From <u>Prior Year</u>	Taxable Assessed Value or Units	Rates per \$1000 or per Unit	Tax Amount	
County Tax - 2017		54,596,538	2.2	140,700.00	12.854959	1,808.69	
Town Tax - 2017		486,474	0.5	140,700.00	4.152014	584.19	
Arcade Fire	TOTAL	45,669	-13.8	160,700.00	.542396	87.16	
If 65 or over, and this is your primary residence, you may be							
eligible for a Sr. Citizen exemption. You must apply by 3/1.							

Property description(s): 06 06 04

Penaity/Interest	Amount	Total Due
0.00	2,480.04	2,480.04
24.80	2,480.04	2,504.84
49.60	2,480.04	2,529.64
	0.00 24.80	24.80 2,480.04

TOTAL TAXES DUE

\$2,480.04

Apply For Third Party Notification By: 12/15/2017

CHECK BOX [] AND RETURN ENTIRE BILL FOR RECEIPT

Bill No. 001285 2017 TOWN & COUNTY TAXES 044200 14.001-1-3.2 RECEIVER'S STUB Freedom Town of: Pay By: 01/31/2017 **Bank Code** 0.00 2,480.04 2,480.04 School: Yorkshire/pioneer 02/28/2017 24.80 2,480.04 2,504.84 Property Address: TOTAL TAXES DUE 1656 Cheney Rd 2,480.04 03/31/2017 49.60 2,529.64 \$2,480.04

Wiktorowski Brenda J 1656 Cheney Rd Freedom, NY 14065



* For Fiscal Year 01/01/2017 to 12/31/2017

* Warrant Date 01/01/2017

Bill No. Sequence No.

001286 1309

Page No. 1 of 1

MAKE CHECKS PAYABLE TO:

Freedom Tax Collector 1188 Eagle Street POB 89 Sandusky, NY 14133

716-492-0961 ext 1

TO PAY IN PERSON

1188 Eagle St Mon 9:00AM-1PM Wed noon-3PM (Jan only) Thurs 12-3PM (Jan only) & 6-8

Fri 9:00AM-1PM Sat 9:00AM - Noon

Wilber Tony J Wilber Susan

6121 Nys Rt 16 Franklinville, NY 14737 SWIS S/B/L ADDRESS & LEGAL DESCRIPTION & CK DIGIT

14.002-2-12.4 044200

Address: 11043 McMurry Rd

Town of: Freedom

School: Yorkshire/pioneer

NYS Tax & Finance School District Code:

210 - 1 Family Res Roll Sect. 1

2.40

Parcel Acreage:

Account No.

Bank Code

CNTY 21,300,484 **Estimated State Aid:**

69,100

100.00

69,100

TOWN 92,000

PROPERTY TAXPAYER'S BILL OF RIGHTS

The Total Assessed Value of this property is:

The Uniform Percentage of Value used to establish assessments in your municipality was: The assessor estimates the Full Market Value of this property as of July 1, 2015 was:

If you feel your assessment is too high, you have the right to seek a reduction in the future. For further information, please talk to your assessor or go to www.cattco.org/real_property. Please note that the period for filing complaints

on the above assessment has passed.

For more information, call your assessor at 716/492-0961

Value Tax Purpose Full Value Estimate Value Exemption Exemption Tax Purpose Full Value Estimate

PROPERTY TAXI Taxing Purpose	<u>ES</u>	Total Tax Levy	% Change From <u>Prior Year</u>	Taxable Assessed Value or Units	Rates per \$1000 or per Unit	Tax Amount
County Tax - 2017		54,596,538	2.2	69,100.00	12.854959	888.28
Town Tax - 2017		486,474	0.5	69,100.00	4.152014	286.90
Arcade Fire	TOTAL	45,669	-13.8	69,100.00	.542396	37.48
If 65 or over, and this is your primary residence, you may be						
eligible for a Sr. Cit	izen exemption.	You must apply by 3/1.				

Property description(s): 05 06 03

PENALTY SCHEDULE	Penaity/Interest	<u>Amount</u>	Total Due
Due By: 01/31/2017	0.00	1,212.66	1,212.66
02/28/2017	12.13	1,212.66	1,224.79
03/31/2017	24.25	1,212.66	1,236.91

TOTAL TAXES DUE

\$1,212.66

Apply For Third Party Notification By: 12/15/2017

Freedom

Yorkshire/pioneer

11043 McMurry Rd

CHECK BOX [] AND RETURN ENTIRE BILL FOR RECEIPT

2017 TOWN & COUNTY TAXES

RECEIVER'S STUB Pay By: 01/31/2017 0.00 02/28/2017

12.13

24.25

1.212.66 1,212,66 1,212.66 1,224.79 1,212.66 1,236.91

Bill No. 001286 044200 14.002-2-12.4

Bank Code

TOTAL TAXES DUE \$1,212.66

Wilber Tony J Wilber Susan 6121 Nvs Rt 16

Town of:

School:

Property Address:

Franklinville, NY 14737

03/31/2017

* For Fiscal Year 01/01/2017 to 12/31/2017

* Warrant Date 01/01/2017

Bill No. Sequence No.

001287 1310

Page No.

1310 1 of 1

MAKE CHECKS PAYABLE TO:

Freedom Tax Collector 1188 Eagle Street POB 89 Sandusky, NY 14133

716-492-0961 ext 1

TO PAY IN PERSON

1188 Eagle St Mon 9:00AM-1PM Wed noon-3PM (Jan only) Thurs 12-3PM (Jan only) & 6-8 Fri 9:00AM-1PM

Sat 9:00AM - Noon

Wilcox Michael J

11439 Brown School House Rd

Freedom, NY 14065

SWIS S/B/L ADDRESS & LEGAL DESCRIPTION & CK DIGIT

044200 13.002-1-8.1

Address: 11439 Brown School House Rd

Town of: Freedom

School: Yorkshire/pioneer

NYS Tax & Finance School District Code:

28,700

100.00

322 - Rural vac>10 **Roll Sect.** 1

19.84

Parcel Acreage:

Estimated State Aid:

Account No. 0621

Bank Code

CNTY 21,300,484

TOWN 92,000

PROPERTY TAXPAYER'S BILL OF RIGHTS

The Total Assessed Value of this property is:

The Uniform Percentage of Value used to establish assessments in your municipality was:

The assessor estimates the **Full Market Value** of this property **as of July 1, 2015 was:** 28,700 If you feel your assessment is too high, you have the right to seek a reduction in the future. For further information, please talk to your assessor or go to www.cattco.org/real_property. Please note that the period for filing complaints

on the above assessment has passed.

For more information, call your assessor at 716/492-0961

Exemption Value Tax Purpose Full Value Estimate Exemption Value Tax Purpose Full Value Estimate

PROPERTY TAX Taxing Purpose	KES	Total Tax Levy	% Change From <u>Prior Year</u>	Taxable Assessed Value or Units	Rates per \$1000 or per Unit	Tax Amount		
County Tax - 2017	,	54,596,538	2.2	28,700.00	12.854959	368.94		
Town Tax - 2017		486,474	0.5	28,700.00	4.152014	119.16		
Arcade Fire	TOTAL	45,669	-13.8	28,700.00	.542396	15.57		
If 65 or over, and t	his is your prima	ry residence, you may be						
eligible for a Sr. C	eligible for a Sr. Citizen exemption. You must apply by 3/1.							

Property description(s): 14 06 04

PENALTY SCHEDULE	Penaity/Interest	<u>Amount</u>	Total Due
Due By: 01/31/2017	0.00	503.67	503.67
02/28/2017	5.04	503.67	508.71
03/31/2017	10.07	503.67	513.74

TOTAL TAXES DUE

\$503.67

001287

044200 13.002-1-8.1

Apply For Third Party Notification By: 12/15/2017

11439 Brown School House Rd

Taxes paid by _____CA CH

Bill No.

Bank Code

CHECK BOX [] AND RETURN ENTIRE BILL FOR RECEIPT

2017 TOWN & COUNTY TAXES RECEIVER'S STUB

 Pay By:
 01/31/2017
 0.00
 503.67
 503.67

 02/28/2017
 5.04
 503.67
 508.71

02/28/2017 5.04 503.67 508.71 **TOTAL TAXES DUE** 03/31/2017 10.07 503.67 513.74 ***503.67**

Wilcox Michael J 11439 Brown School House Rd Freedom, NY 14065

Freedom

Yorkshire/pioneer

Town of:

School:

Property Address:



* For Fiscal Year 01/01/2017 to 12/31/2017

* Warrant Date 01/01/2017

Bill No. Sequence No.

001288 1311

Page No.

1 of 1

MAKE CHECKS PAYABLE TO:

Freedom Tax Collector 1188 Eagle Street POB 89 Sandusky, NY 14133

716-492-0961 ext 1

TO PAY IN PERSON

1188 Eagle St Mon 9:00AM-1PM Wed noon-3PM (Jan only) Thurs 12-3PM (Jan only) & 6-8

Fri 9:00AM-1PM Sat 9:00AM - Noon

Wilcox Michael J

11439 Brown School House Rd

Freedom, NY 14065

SWIS S/B/L ADDRESS & LEGAL DESCRIPTION & CK DIGIT

13.002-1-8.2 044200

11439 Brown School House Rd Address:

Town of: Freedom

School: Yorkshire/pioneer

NYS Tax & Finance School District Code:

129,700

100.00

129,700

210 - 1 Family Res Roll Sect. 1

Parcel Acreage: 4.85

Account No.

Bank Code

CNTY 21,300,484 **Estimated State Aid:**

TOWN 92,000

PROPERTY TAXPAYER'S BILL OF RIGHTS

The Total Assessed Value of this property is:

The Uniform Percentage of Value used to establish assessments in your municipality was: The assessor estimates the Full Market Value of this property as of July 1, 2015 was:

If you feel your assessment is too high, you have the right to seek a reduction in the future. For further information, please talk to your assessor or go to www.cattco.org/real_property. Please note that the period for filing complaints

on the above assessment has passed.

Exemption	<u>Value</u>	Tax Purpose	Full Value Estimate	Exemption	Value	Tax Purpose	Full Value Estimate
------------------	--------------	-------------	---------------------	------------------	-------	-------------	---------------------

PROPERTY TAXI	E <u>S</u>		% Change From	Taxable Assessed Value or Units	Rates per \$1000			
Taxing Purpose		Total Tax Levy	Prior Year	Tunuse Tablessed Value of Chills	or per Unit	Tax Amount		
County Tax - 2017		54,596,538	2.2	129,700.00	12.854959	1,667.29		
Town Tax - 2017		486,474	0.5	129,700.00	4.152014	538.52		
Arcade Fire	TOTAL	45,669	-13.8	129,700.00	.542396	70.35		
If 65 or over, and th	If 65 or over, and this is your primary residence, you may be							
eligible for a Sr. Citizen exemption. You must apply by 3/1.								
For more information	on, call your asso	essor at 716/492-0961						

Property description(s): 14 06 04

PENALTY SCHEDULE	Penaity/Interest	<u>Amount</u>	Total Due
Due By: 01/31/2017	0.00	2,276.16	2,276.16
02/28/2017	22.76	2,276.16	2,298.92
03/31/2017	45.52	2,276.16	2,321.68

TOTAL TAXES DUE

\$2,276.16

Apply For Third Party Notification By: 12/15/2017

11439 Brown School House Rd

CHECK BOX [] AND RETURN ENTIRE BILL FOR RECEIPT

2017 TOWN & COUNTY TAXES RECEIVER'S STUB

Pay By: 01/31/2017 0.00 2,276,16 2,276,16 02/28/2017 22.76 2,276.16 2,298.92 03/31/2017 45.52 2,321.68 2,276.16

Bank Code

Bill No.

TOTAL TAXES DUE

044200 13.002-1-8.2

\$2,276.16

001288

Wilcox Michael J 11439 Brown School House Rd Freedom, NY 14065

Freedom

Yorkshire/pioneer

Town of:

School:

Property Address:



* For Fiscal Year 01/01/2017 to 12/31/2017

* Warrant Date 01/01/2017

Bill No. Sequence No.

1.40

001289 1312

Page No. 1312

MAKE CHECKS PAYABLE TO:

Freedom Tax Collector 1188 Eagle Street POB 89 Sandusky, NY 14133

716-492-0961 ext 1

TO PAY IN PERSON

1188 Eagle St Mon 9:00AM-1PM Wed noon-3PM (Jan only) Thurs 12-3PM (Jan only) & 6-8 Fri 9:00AM-1PM

Fri 9:00AM-1PM Sat 9:00AM - Noon

Willard Russell J Willard Mary 11248 Maple Grove Rd Freedom, NY 14065

SWIS S/B/L ADDRESS & LEGAL DESCRIPTION & CK DIGIT

044200 14.001-3-31.1

Address: 11248 Maple Grove Rd

Town of: Freedom

School: Yorkshire/pioneer

NYS Tax & Finance School District Code:

114,900

100.00

114,900

210 - 1 Family Res Roll Sect. 1

Parcel Acreage:

Account No. 0624

Bank Code

Estimated State Aid:

CNTY 21,300,484

TOWN 92,000

PROPERTY TAXPAYER'S BILL OF RIGHTS

The Uniform Percentage of Value used to est

The Uniform Percentage of Value used to establish assessments in your municipality was:
The assessor estimates the Full Market Value of this property as of July 1, 2015 was:

If you feel your assessment is too high, you have the right to seek a reduction in the future. For further information, please talk to your assessor or go to www.cattco.org/real_property. Please note that the period for filing complaints on the above assessment has passed.

Exemption Value Tax Purpose Full Value Estimate Exemption Value Tax Purpose Full Value Estimate

PROPERTY TAXES			% Change From	Taxable Assessed Value or Units	Rates per \$1000	
Taxing Purpose		Total Tax Levy	Prior Year		or per Unit	Tax Amount
County Tax - 2017		54,596,538	2.2	114,900.00	12.854959	1,477.03
Town Tax - 2017		486,474	0.5	114,900.00	4.152014	477.07
Arcade Fire	TOTAL	45,669	-13.8	114,900.00	.542396	62.32
If 65 or over, and this is	s your primary	residence, you may be				
eligible for a Sr. Citizen exemption. You must apply by 3/1.						
For more information, of	call your assess	sor at 716/492-0961				

Property description(s): 37 06 03

Penalty/Interest	<u>Amount</u>	Total Due
0.00	2,016.42	2,016.42
20.16	2,016.42	2,036.58
40.33	2,016.42	2,056.75
	0.00 20.16	0.00 2,016.42 20.16 2,016.42

TOTAL TAXES DUE

\$2,016.42

Apply For Third Party Notification By: 12/15/2017

Taxes paid by _____CA CH

CHECK BOX [] AND RETURN ENTIRE BILL FOR RECEIPT

Bill No. 001289 2017 TOWN & COUNTY TAXES 044200 14.001-3-31.1 RECEIVER'S STUB Town of: Freedom Pay By: 01/31/2017 **Bank Code** 0.00 2.016.42 2,016,42 School: Yorkshire/pioneer 02/28/2017 20.16 2,016.42 2,036.58 Property Address: 11248 Maple Grove Rd TOTAL TAXES DUE 03/31/2017 40.33 2,016.42 2,056.75 \$2,016.42

Willard Russell J Willard Mary 11248 Maple Grove Rd Freedom, NY 14065



* For Fiscal Year 01/01/2017 to 12/31/2017

* Warrant Date 01/01/2017

Bill No. Sequence No.

001290 1313

Page No. 1 of 1

MAKE CHECKS PAYABLE TO:

Freedom Tax Collector 1188 Eagle Street POB 89 Sandusky, NY 14133

716-492-0961 ext 1

TO PAY IN PERSON

1188 Eagle St Mon 9:00AM-1PM Wed noon-3PM (Jan only) Thurs 12-3PM (Jan only) & 6-8

Fri 9:00AM-1PM Sat 9:00AM - Noon

Willard Wade A Willard Denise L 11250 Maple Grove Rd Freedom, NY 14065

SWIS S/B/L ADDRESS & LEGAL DESCRIPTION & CK DIGIT

14.001-3-31.4 044200

Address: 11250 Maple Grove Rd

Town of: Freedom

School: Yorkshire/pioneer

NYS Tax & Finance School District Code:

144,000

100.00

144,000

210 - 1 Family Res Roll Sect. 1

Parcel Acreage: Account No.

Bank Code

CNTY 21,300,484 **Estimated State Aid:**

1.90

TOWN 92,000

PROPERTY TAXPAYER'S BILL OF RIGHTS

The Total Assessed Value of this property is:

The Uniform Percentage of Value used to establish assessments in your municipality was: The assessor estimates the Full Market Value of this property as of July 1, 2015 was:

If you feel your assessment is too high, you have the right to seek a reduction in the future. For further information, please talk to your assessor or go to www.cattco.org/real_property. Please note that the period for filing complaints on the above assessment has passed.

For more information, call your assessor at 716/492-0961

Value Tax Purpose Full Value Estimate Value Exemption Exemption Tax Purpose Full Value Estimate

PROPERTY TAXES Taxing Purpose		Total Tax Levy	% Change From <u>Prior Year</u>	Taxable Assessed Value or Units	Rates per \$1000 or per Unit	Tax Amount
County Tax - 2017		54,596,538	2.2	144,000.00	12.854959	1,851.11
Town Tax - 2017		486,474	0.5	144,000.00	4.152014	597.89
Arcade Fire	TOTAL	45,669	-13.8	144,000.00	.542396	78.11
If 65 or over, and this is your primary residence, you may be						
eligible for a Sr. Citizen exemption. You must apply by 3/1.						

Property description(s): 37 6 3

Penalty/Interest	Amount	<u> 1 otal Due</u>
0.00	2,527.11	2,527.11
25.27	2,527.11	2,552.38
50.54	2,527.11	2,577.65
	0.00 25.27	25.27 2,527.11

TOTAL TAXES DUE

\$2,527.11

Apply For Third Party Notification By: 12/15/2017

CHECK BOX [] AND RETURN ENTIRE BILL FOR RECEIPT

Bill No. 001290 2017 TOWN & COUNTY TAXES 044200 14.001-3-31.4 RECEIVER'S STUB Town of: Freedom Pay By: 01/31/2017 **Bank Code** 0.00 2,527.11 2,527.11 School: Yorkshire/pioneer 02/28/2017 25.27 2,527.11 2,552.38 Property Address: 11250 Maple Grove Rd TOTAL TAXES DUE 2,527.11 03/31/2017 50.54 2,577.65 \$2,527.11

Willard Wade A Willard Denise L 11250 Maple Grove Rd Freedom, NY 14065



* For Fiscal Year 01/01/2017 to 12/31/2017

* Warrant Date 01/01/2017

Bill No. Sequence No.

001291

Page No.

1314 1 of 1

MAKE CHECKS PAYABLE TO:

Freedom Tax Collector 1188 Eagle Street POB 89 Sandusky, NY 14133

716-492-0961 ext 1

TO PAY IN PERSON

Sat 9:00AM - Noon

1188 Eagle St Mon 9:00AM-1PM Wed noon-3PM (Jan only) Thurs 12-3PM (Jan only) & 6-8 Fri 9:00AM-1PM

Willard Wade A Willard Denise L 11250 Maple Grove Rd Freedom, NY 14065

SWIS S/B/L ADDRESS & LEGAL DESCRIPTION & CK DIGIT

044200 14.001-3-31.5 Address: Maple Grove Rd

Town of: Freedom

School: Yorkshire/pioneer

NYS Tax & Finance School District Code: 314 - Rural vac<10 Roll Sect. 1

1.300

1.300

100.00

Parcel Dimensions: 79.30 X 428.00

Account No.

Bank Code

Estimated State Aid:

CNTY 21,300,484

TOWN 92,000

PROPERTY TAXPAYER'S BILL OF RIGHTS

The Total Assessed Value of this property is:

The Uniform Percentage of Value used to establish assessments in your municipality was: The assessor estimates the Full Market Value of this property as of July 1, 2015 was:

If you feel your assessment is too high, you have the right to seek a reduction in the future. For further information, please talk to your assessor or go to www.cattco.org/real_property. Please note that the period for filing complaints on the above assessment has passed.

Value Tax Purpose Full Value Estimate Value Exemption Exemption Tax Purpose Full Value Estimate

PROPERTY TAXI	E <u>S</u>		% Change From	Taxable Assessed Value or Units	Rates per \$1000	
Taxing Purpose		Total Tax Levy	Prior Year		or per Unit	Tax Amount
County Tax - 2017		54,596,538	2.2	1,300.00	12.854959	16.71
Town Tax - 2017		486,474	0.5	1,300.00	4.152014	5.40
Arcade Fire	TOTAL	45,669	-13.8	1,300.00	.542396	0.71
If 65 or over, and this is your primary residence, you may be						
eligible for a Sr. Citizen exemption. You must apply by 3/1.						
For more information	n call vour asse	essor at 716/492-0961				

Property description(s): 37 06 03

PENALTY SCHEDULE	Penaity/Interest	<u>Amount</u>	Total Due
Due By: 01/31/2017	0.00	22.82	22.82
02/28/2017	0.23	22.82	23.05
03/31/2017	0.46	22.82	23.28

TOTAL TAXES DUE

\$22.82

Apply For Third Party Notification By: 12/15/2017

CHECK BOX [] AND RETURN ENTIRE BILL FOR RECEIPT

Bill No. 001291 2017 TOWN & COUNTY TAXES 044200 14.001-3-31.5 RECEIVER'S STUB Town of: Freedom 22.82 Bank Code Pay By: 01/31/2017 0.00 22.82 School: Yorkshire/pioneer 02/28/2017 0.23 22.82 23.05 Property Address: Maple Grove Rd TOTAL TAXES DUE 03/31/2017 0.46 22.82 23.28 \$22.82

Willard Wade A Willard Denise L 11250 Maple Grove Rd Freedom, NY 14065



* For Fiscal Year 01/01/2017 to 12/31/2017

* Warrant Date 01/01/2017

Bill No. Sequence No. Page No.

001292

1 of 1

1315

MAKE CHECKS PAYABLE TO:

Freedom Tax Collector 1188 Eagle Street POB 89 Sandusky, NY 14133

716-492-0961 ext 1

TO PAY IN PERSON

1188 Eagle St Mon 9:00AM-1PM Wed noon-3PM (Jan only) Thurs 12-3PM (Jan only) & 6-8

Fri 9:00AM-1PM Sat 9:00AM - Noon

Williams Clair D Williams Frances M 11123 Scotch Rd Freedom, NY 14065

SWIS S/B/L ADDRESS & LEGAL DESCRIPTION & CK DIGIT

14.002-2-18.1 044200 Address: 11123 Scotch Rd Town of: Freedom

Yorkshire/pioneer School:

NYS Tax & Finance School District Code:

94,600

100.00

94,600

210 - 1 Family Res Roll Sect. 1

2.30

Parcel Acreage: Account No.

Bank Code

CNTY 21,300,484 **Estimated State Aid:**

TOWN 92,000

PROPERTY TAXPAYER'S BILL OF RIGHTS

The Total Assessed Value of this property is:

The Uniform Percentage of Value used to establish assessments in your municipality was:

The assessor estimates the Full Market Value of this property as of July 1, 2015 was:

If you feel your assessment is too high, you have the right to seek a reduction in the future. For further information, please talk to your assessor or go to www.cattco.org/real_property. Please note that the period for filing complaints on the above assessment has passed.

For more information, call your assessor at 716/492-0961

Value Tax Purpose Full Value Estimate Exemption Exemption 20,000 CO/TOWN/SCH Vetcom Cts 20,000

Value Tax Purpose Full Value Estimate

PROPERTY TAX Taxing Purpose		Total Tax Levy	% Change From <u>Prior Year</u>	Taxable Assessed Value or Units	Rates per \$1000 or per Unit	Tax Amount	
County Tax - 2017	7	54,596,538	2.2	74,600.00	12.854959	958.98	
Town Tax - 2017		486,474	0.5	74,600.00	4.152014	309.74	
Arcade Fire	TOTAL	45,669	-13.8	94,600.00	.542396	51.31	
If 65 or over, and this is your primary residence, you may be							
eligible for a Sr. C	eligible for a Sr. Citizen exemption. You must apply by 3/1.						

Property description(s): 05 06 03

Penalty/Interest	<u>Amount</u>	Total Due
0.00	1,320.03	1,320.03
13.20	1,320.03	1,333.23
26.40	1,320.03	1,346.43
	0.00 13.20	0.00 1,320.03 13.20 1,320.03

TOTAL TAXES DUE

\$1,320.03

Apply For Third Party Notification By: 12/15/2017

CHECK BOX [] AND RETURN ENTIRE BILL FOR RECEIPT

Bill No. 001292 2017 TOWN & COUNTY TAXES 044200 14.002-2-18.1 RECEIVER'S STUB Town of: Freedom Pay By: 01/31/2017 **Bank Code** 0.00 1.320.03 1,320.03 School: Yorkshire/pioneer 02/28/2017 13.20 1,320.03 1,333.23 Property Address: 11123 Scotch Rd TOTAL TAXES DUE 03/31/2017 26.40 1,320.03 1,346.43 \$1,320.03

Williams Clair D Williams Frances M 11123 Scotch Rd Freedom, NY 14065



* For Fiscal Year 01/01/2017 to 12/31/2017

* Warrant Date 01/01/2017

Bill No. Sequence No.

001293 1316

1 of 1

Page No.

MAKE CHECKS PAYABLE TO:

Freedom Tax Collector 1188 Eagle Street POB 89 Sandusky, NY 14133

716-492-0961 ext 1

TO PAY IN PERSON

1188 Eagle St Mon 9:00AM-1PM Wed noon-3PM (Jan only) Thurs 12-3PM (Jan only) & 6-8

Fri 9:00AM-1PM Sat 9:00AM - Noon

Williams Daniel H Williams Susan C 2634 Four Rod Rd East Aurora, NY 14052

SWIS S/B/L ADDRESS & LEGAL DESCRIPTION & CK DIGIT

14.004-1-18.18 044200

Address: 10575 E County Line/Tower Rd

Town of: Freedom Cuba-Rush Cent School:

NYS Tax & Finance School District Code:

48,200

100.00

48,200

312 - Vac w/imprv Roll Sect. 1

36.00

Parcel Acreage: Account No. **Bank Code**

Estimated State Aid:

CNTY 21,300,484

TOWN 92,000

PROPERTY TAXPAYER'S BILL OF RIGHTS

The Total Assessed Value of this property is:

The Uniform Percentage of Value used to establish assessments in your municipality was:

The assessor estimates the Full Market Value of this property as of July 1, 2015 was:

If you feel your assessment is too high, you have the right to seek a reduction in the future. For further information, please talk to your assessor or go to www.cattco.org/real_property. Please note that the period for filing complaints on the above assessment has passed.

For more information, call your assessor at 716/492-0961

Value Tax Purpose Full Value Estimate Value Exemption Exemption Tax Purpose Full Value Estimate

PROPERTY TAXES Taxing Purpose		Total Tax Levy	% Change From <u>Prior Year</u>	Taxable Assessed Value or Units	Rates per \$1000 or per Unit	Tax Amount
County Tax - 2017		54,596,538	2.2	48,200.00	12.854959	619.61
Town Tax - 2017		486,474	0.5	48,200.00	4.152014	200.13
Arcade Fire	TOTAL	45,669	-13.8	48,200.00	.542396	26.14
If 65 or over, and this is your primary residence, you may be						
eligible for a Sr. Citize	en exemption.	You must apply by 3/1.				

Property description(s): 03 06 03 Ff 1137.00

PENALTY SCHEDULE	Penaity/Interest	Amount	Total Due
Due By: 01/31/2017	0.00	845.88	845.88
02/28/2017	8.46	845.88	854.34
03/31/2017	16.92	845.88	862.80

TOTAL TAXES DUE

\$845.88

Apply For Third Party Notification By: 12/15/2017

10575 E County Line/Tower Rd

CHECK BOX [] AND RETURN ENTIRE BILL FOR RECEIPT

2017 TOWN & COUNTY TAXES RECEIVER'S STUB

Pay By: 01/31/2017

02/28/2017

03/31/2017

0.00 845.88 8.46 845.88 16.92 845.88

Bill No. 044200 14.004-1-18.18

001293

Bank Code 845.88

854.34

862.80

TOTAL TAXES DUE

\$845.88

Williams Daniel H Williams Susan C 2634 Four Rod Rd East Aurora, NY 14052

Town of:

School:

Property Address:

Freedom

Cuba-Rush Cent



* For Fiscal Year 01/01/2017 to 12/31/2017

* Warrant Date 01/01/2017

Bill No. Sequence No.

001294 1317

e No.

Page No. 1 of 1

MAKE CHECKS PAYABLE TO:

Freedom Tax Collector 1188 Eagle Street POB 89 Sandusky, NY 14133

716-492-0961 ext 1

TO PAY IN PERSON

1188 Eagle St Mon 9:00AM-1PM Wed noon-3PM (Jan only) Thurs 12-3PM (Jan only) & 6-8 Fri 9:00AM-1PM

Fri 9:00AM-1PM Sat 9:00AM - Noon

Williams Elbert L 1383 Eagle St Sandusky, NY 14133

SWIS S/B/L ADDRESS & LEGAL DESCRIPTION & CK DIGIT

044200 14.005-2-32 Address: 1383 Eagle St **Town of:** Freedom

School: Yorkshire/pioneer

NYS Tax & Finance School District Code:

82,500

220 - 2 Family Res **Roll Sect.** 1 **Parcel Dimensions:** 75.50 X 173.00

Account No. 0627

Bank Code

Estimated State Aid:

CNTY 21,300,484

TOWN 92,000

PROPERTY TAXPAYER'S BILL OF RIGHTS

The Total Assessed Value of this property is:

For more information, call your assessor at 716/492-0961

The **Uniform Percentage of Value** used to establish assessments in your municipality was: 100.00

The assessor estimates the **Full Market Value** of this property **as of July 1, 2015 was:** 82,500

If you feel your assessment is too high, you have the right to seek a reduction in the future. For further information, please talk to your assessor or go to www.cattco.org/real_property. Please note that the period for filing complaints on the above assessment has passed.

Exemption Value Tax Purpose Full Value Estimate Exemption Value Tax Purpose Full Value Estimate

PROPERTY TAX	<u>ES</u>		% Change From	Taxable Assessed Value or Units	Rates per \$1000	
Taxing Purpose		Total Tax Levy	Prior Year		or per Unit	Tax Amount
County Tax - 2017		54,596,538	2.2	82,500.00	12.854959	1,060.53
Town Tax - 2017		486,474	0.5	82,500.00	4.152014	342.54
Arcade Fire	TOTAL	45,669	-13.8	82,500.00	.542396	44.75
Light	TOTAL	2,500	0.0	82,500.00	.249813	20.61
If 65 or over, and this is your primary residence, you may be						
eligible for a Sr. Citizen exemption. You must apply by 3/1.						

Property description(s): 38 06 03

PENALTY SCHEDULE	Penalty/Interest	Amount	Total Due	
Due By: 01/31/2017	0.00	1,468.43	1,468.43	
02/28/2017	14.68	1,468.43	1,483.11	
03/31/2017	29.37	1.468.43	1.497.80	

TOTAL TAXES DUE

\$1,468.43

Apply For Third Party Notification By: 12/15/2017

Taxes paid by _____CA CH

CHECK BOX [] AND RETURN ENTIRE BILL FOR RECEIPT

Bill No. 001294 2017 TOWN & COUNTY TAXES 044200 RECEIVER'S STUB 14.005-2-32 Freedom Town of: Pay By: 01/31/2017 **Bank Code** 0.00 1,468,43 1,468.43 School: Yorkshire/pioneer 02/28/2017 14.68 1,468.43 1,483.11 Property Address: 1383 Eagle St TOTAL TAXES DUE 1,497.80 03/31/2017 29.37 1,468.43 \$1,468.43

Williams Elbert L 1383 Eagle St Sandusky, NY 14133



* For Fiscal Year 01/01/2017 to 12/31/2017

* Warrant Date 01/01/2017

Bill No. Sequence No.

001295

Page No.

1318 1 of 1

MAKE CHECKS PAYABLE TO:

Freedom Tax Collector 1188 Eagle Street POB 89 Sandusky, NY 14133

716-492-0961 ext 1

TO PAY IN PERSON

1188 Eagle St Mon 9:00AM-1PM Wed noon-3PM (Jan only) Thurs 12-3PM (Jan only) & 6-8

Fri 9:00AM-1PM Sat 9:00AM - Noon

Williams Jean L 11535 Meahl Rd Akron, NY 14001 SWIS S/B/L ADDRESS & LEGAL DESCRIPTION & CK DIGIT

22.002-3-4.21 044200

Address: Maple Grove Rd

Town of: Freedom

School: Yorkshire/pioneer

NYS Tax & Finance School District Code:

11.500

100.00

11.500

314 - Rural vac<10 Roll Sect. 1 **Parcel Dimensions:**

60.60 X 387.70

Account No.

Bank Code

Estimated State Aid:

CNTY 21,300,484

TOWN 92,000

PROPERTY TAXPAYER'S BILL OF RIGHTS

The Total Assessed Value of this property is:

The Uniform Percentage of Value used to establish assessments in your municipality was: The assessor estimates the Full Market Value of this property as of July 1, 2015 was:

If you feel your assessment is too high, you have the right to seek a reduction in the future. For further information, please talk to your assessor or go to www.cattco.org/real_property. Please note that the period for filing complaints

on the above assessment has passed.

For more information, call your assessor at 716/492-0961

Value Tax Purpose Full Value Estimate Value Exemption Exemption Tax Purpose Full Value Estimate

PROPERTY TAXES <u>Taxing Purpose</u>	<u>S</u>	Total Tax Levy	% Change From <u>Prior Year</u>	Taxable Assessed Value or Units	Rates per \$1000 or per Unit	Tax Amount
County Tax - 2017		54,596,538	2.2	11,500.00	12.854959	147.83
Town Tax - 2017		486,474	0.5	11,500.00	4.152014	47.75
Famersville Fire	TOTAL	18,920	-6.8	11,500.00	.922197	10.61
If 65 or over, and this is your primary residence, you may be eligible for a Sr. Citizen exemption. You must apply by 3/1.						

Property description(s): 01/02 06 04

Penaity/Interest	Amount	<u> 1 otai Due</u>
0.00	206.19	206.19
2.06	206.19	208.25
4.12	206.19	210.31
	0.00 2.06	0.00 206.19 2.06 206.19

TOTAL TAXES DUE

\$206.19

Apply For Third Party Notification By: 12/15/2017

CHECK BOX [] AND RETURN ENTIRE BILL FOR RECEIPT

Bill No. 001295 2017 TOWN & COUNTY TAXES 044200 22.002-3-4.21 RECEIVER'S STUB Town of: Freedom Pay By: 01/31/2017 **Bank Code** 0.00 206.19 206.19 School: Yorkshire/pioneer 02/28/2017 2.06 206.19 208.25 Property Address: Maple Grove Rd TOTAL TAXES DUE 03/31/2017 206.19 210.31 4.12 \$206.19

Williams Jean L 11535 Meahl Rd Akron, NY 14001



* For Fiscal Year 01/01/2017 to 12/31/2017

* Warrant Date 01/01/2017

Bill No. Sequence No.

2.00

001296 1319

Page No. 1 of 1

MAKE CHECKS PAYABLE TO:

Freedom Tax Collector 1188 Eagle Street POB 89 Sandusky, NY 14133

716-492-0961 ext 1

TO PAY IN PERSON

1188 Eagle St Mon 9:00AM-1PM Wed noon-3PM (Jan only) Thurs 12-3PM (Jan only) & 6-8

Fri 9:00AM-1PM Sat 9:00AM - Noon

Williams William J Williams Tami A 11954 Sparks Rd Arcade, NY 14009

SWIS S/B/L ADDRESS & LEGAL DESCRIPTION & CK DIGIT

6.003-3-1.3 044200

Address: 11954 Sparks Rd

Town of: Freedom

School: Yorkshire/pioneer

NYS Tax & Finance School District Code:

210 - 1 Family Res Roll Sect. 1

Parcel Acreage:

Account No.

Bank Code

CNTY 21,300,484 **Estimated State Aid:**

127,700

100.00

127,700

TOWN 92,000

PROPERTY TAXPAYER'S BILL OF RIGHTS

The Total Assessed Value of this property is:

The Uniform Percentage of Value used to establish assessments in your municipality was:

The assessor estimates the Full Market Value of this property as of July 1, 2015 was:

If you feel your assessment is too high, you have the right to seek a reduction in the future. For further information, please talk to your assessor or go to www.cattco.org/real_property. Please note that the period for filing complaints on the above assessment has passed.

Value Tax Purpose Full Value Estimate Value Exemption Exemption Tax Purpose Full Value Estimate

PROPERTY TAXE	<u>S</u>		% Change From	Taxable Assessed Value or Units	Rates per \$1000	
Taxing Purpose		Total Tax Levy	Prior Year	Tunuse Tablessed Value of Chills	or per Unit	Tax Amount
County Tax - 2017		54,596,538	2.2	127,700.00	12.854959	1,641.58
Town Tax - 2017		486,474	0.5	127,700.00	4.152014	530.21
Arcade Fire	TOTAL	45,669	-13.8	127,700.00	.542396	69.26
If 65 or over, and thi	s is your prima	ry residence, you may be				
eligible for a Sr. Citizen exemption. You must apply by 3/1.						
For more information	n, call your asse	essor at 716/492-0961				

Property description(s): 40 06 03

Ff 260.00

PENALTY SCHEDULE	Penalty/Interest	<u>Amount</u>	Total Due
Due By: 01/31/2017	0.00	2,241.05	2,241.05
02/28/2017	22.41	2,241.05	2,263.46
03/31/2017	44.82	2,241.05	2,285.87

TOTAL TAXES DUE

\$2,241.05

Apply For Third Party Notification By: 12/15/2017

Freedom

Yorkshire/pioneer

11954 Sparks Rd

CHECK BOX [] AND RETURN ENTIRE BILL FOR RECEIPT

2017 TOWN & COUNTY TAXES RECEIVER'S STUB

Pay By: 01/31/2017 0.00 02/28/2017 22.41 03/31/2017 44.82

2,241.05 2,241.05 2,241.05 2,263.46 2,241.05 2,285.87

Bill No. 001296 044200 6.003-3-1.3

Bank Code

TOTAL TAXES DUE \$2,241.05

Williams William J Williams Tami A 11954 Sparks Rd Arcade, NY 14009

Town of:

School:

Property Address:



* For Fiscal Year 01/01/2017 to 12/31/2017

* Warrant Date 01/01/2017

Bill No. Sequence No.

001297 1320

Page No.

1 of 1

MAKE CHECKS PAYABLE TO:

Freedom Tax Collector 1188 Eagle Street POB 89 Sandusky, NY 14133

716-492-0961 ext 1

TO PAY IN PERSON

1188 Eagle St Mon 9:00AM-1PM Wed noon-3PM (Jan only) Thurs 12-3PM (Jan only) & 6-8

Fri 9:00AM-1PM Sat 9:00AM - Noon

Willson Howard J Willson Betty J 10978 Sandbank Rd Freedom, NY 14065

SWIS S/B/L ADDRESS & LEGAL DESCRIPTION & CK DIGIT

14.003-1-5.5 044200

Address: 11978 Sandbank Rd

Town of: Freedom

School: Yorkshire/pioneer

NYS Tax & Finance School District Code:

204,000

100.00

240 - Rural res Roll Sect. 1

Parcel Acreage: Account No. 1076

Bank Code

CNTY 21,300,484 **Estimated State Aid:**

72.25

TOWN 92,000

PROPERTY TAXPAYER'S BILL OF RIGHTS

The Total Assessed Value of this property is:

The Uniform Percentage of Value used to establish assessments in your municipality was:

The assessor estimates the Full Market Value of this property as of July 1, 2015 was:

204,000 If you feel your assessment is too high, you have the right to seek a reduction in the future. For further information, please talk to your assessor or go to www.cattco.org/real_property. Please note that the period for filing complaints

on the above assessment has passed.

Value Tax Purpose Full Value Estimate Value Exemption Exemption Tax Purpose Full Value Estimate Ag Dist 6,690 CO/TOWN/SCH 6,690

PROPERTY TAXE <u>Taxing Purpose</u>	<u>S</u>	Total Tax Levy	% Change From <u>Prior Year</u>	Taxable Assessed Value or Units	Rates per \$1000 or per Unit	Tax Amount		
County Tax - 2017		54,596,538	2.2	197,310.00	12.854959	2,536.41		
Town Tax - 2017		486,474	0.5	197,310.00	4.152014	819.23		
Famersville Fire	TOTAL	18,920	-6.8	204,000.00	.922197	188.13		
If 65 or over, and this	If 65 or over, and this is your primary residence, you may be							

eligible for a Sr. Citizen exemption. You must apply by 3/1. For more information, call your assessor at 716/492-0961

MAY BE SUBJECT TO PAYMENT UNDER AG DIST LAW UNTIL 2020

Property description(s): 28/36 06 03

PENALTY SCHEDULE	Penalty/Interest	<u>Amount</u>	Total Due	TOT
Due By: 01/31/2017	0.00	3,543.77	3,543.77	TOTA
02/28/2017	35.44	3,543.77	3,579.21	
03/31/2017	70.88	3,543.77	3,614.65	

AL TAXES DUE

\$3,543.77

Apply For Third Party Notification By: 12/15/2017

Yorkshire/pioneer

11978 Sandbank Rd

CHECK BOX [] AND RETURN ENTIRE BILL FOR RECEIPT

2017 TOWN & COUNTY TAXES RECEIVER'S STUB Freedom

> Pay By: 01/31/2017 02/28/2017 03/31/2017

0.00 3,543,77 35.44 3,543.77 70.88 3,543.77

3,543,77 3,579.21

3,614.65

Bill No. 001297 044200 14.003-1-5.5

Bank Code

TOTAL TAXES DUE

\$3,543.77

Willson Howard J Willson Betty J 10978 Sandbank Rd Freedom, NY 14065

Town of:

School:

Property Address:



* For Fiscal Year 01/01/2017 to 12/31/2017

* Warrant Date 01/01/2017

Bill No. Sequence No. Page No.

001298

1321 1 of 1

MAKE CHECKS PAYABLE TO:

Freedom Tax Collector 1188 Eagle Street POB 89 Sandusky, NY 14133

716-492-0961 ext 1

TO PAY IN PERSON

1188 Eagle St Mon 9:00AM-1PM Wed noon-3PM (Jan only) Thurs 12-3PM (Jan only) & 6-8

Fri 9:00AM-1PM Sat 9:00AM - Noon

Wilson Pamela

11412 Brown School House Rd

Freedom, NY 14065

SWIS S/B/L ADDRESS & LEGAL DESCRIPTION & CK DIGIT

13.002-1-15.1 044200

Address: 11412 Brown School House Rd

Town of: Freedom

School: Yorkshire/pioneer

NYS Tax & Finance School District Code:

102,000

100.00

102,000

240 - Rural res Roll Sect. 1

10.20

Parcel Acreage:

Estimated State Aid:

Account No. 0361

Bank Code

CNTY 21,300,484 TOWN 92,000

PROPERTY TAXPAYER'S BILL OF RIGHTS

The Total Assessed Value of this property is:

The Uniform Percentage of Value used to establish assessments in your municipality was:

The assessor estimates the Full Market Value of this property as of July 1, 2015 was:

If you feel your assessment is too high, you have the right to seek a reduction in the future. For further information, please talk to your assessor or go to www.cattco.org/real_property. Please note that the period for filing complaints on the above assessment has passed.

Exemption	<u>Value</u>	Tax Purpose	Full Value Estimate	<u>Exemption</u>	<u>Value</u>	Tax Purpose	Full Value Estimate

PROPERTY TAXE	E <u>S</u>		% Change From	Taxable Assessed Value or Units	Rates per \$1000		
Taxing Purpose		Total Tax Levy	Prior Year	Tunusci i zisesseu Vuitue or einius	or per Unit	Tax Amount	
County Tax - 2017		54,596,538	2.2	102,000.00	12.854959	1,311.21	
Town Tax - 2017		486,474	0.5	102,000.00	4.152014	423.51	
Arcade Fire	TOTAL	45,669	-13.8	102,000.00	.542396	55.32	
If 65 or over, and the	is is your prima	ry residence, you may be					
eligible for a Sr. Citi	eligible for a Sr. Citizen exemption. You must apply by 3/1.						
For more informatio	n, call your asse	essor at 716/492-0961					

Property description(s): 14 03 04

PENALTY SCHEDULE	Penaity/Interest	Amount	Total Due
Due By: 01/31/2017	0.00	1,790.04	1,790.04
02/28/2017	17.90	1,790.04	1,807.94
03/31/2017	35.80	1,790.04	1,825.84

TOTAL TAXES DUE

\$1,790.04

Apply For Third Party Notification By: 12/15/2017

11412 Brown School House Rd

CHECK BOX [] AND RETURN ENTIRE BILL FOR RECEIPT

2017 TOWN & COUNTY TAXES RECEIVER'S STUB

03/31/2017

Pay By: 01/31/2017 0.00 1,790.04 02/28/2017 17.90

35.80

1,790.04 1,790.04 1,807.94 1,790.04 1,825.84

Bill No. 001298 044200 13.002-1-15.1

Bank Code

TOTAL TAXES DUE

\$1,790.04

Wilson Pamela

Property Address:

Town of:

School:

11412 Brown School House Rd

Freedom

Yorkshire/pioneer

Freedom, NY 14065



* For Fiscal Year 01/01/2017 to 12/31/2017

* Warrant Date 01/01/2017

Bill No. Sequence No.

001299 1322

0. 132

Page No. 1 of 1

MAKE CHECKS PAYABLE TO:

Freedom Tax Collector 1188 Eagle Street POB 89 Sandusky, NY 14133

716-492-0961 ext 1

TO PAY IN PERSON

1188 Eagle St Mon 9:00AM-1PM Wed noon-3PM (Jan only) Thurs 12-3PM (Jan only) & 6-8

Fri 9:00AM-1PM Sat 9:00AM - Noon

Wilton Jeremy W

Wilton Kari A 10780 Marble Springs Rd Delevan, NY 14042 SWIS S/B/L ADDRESS & LEGAL DESCRIPTION & CK DIGIT

044200 13.004-1-14.1

Address: 10780 Marble Springs Rd

Town of: Freedom

School: Yorkshire/pioneer

NYS Tax & Finance School District Code:

215,600

100.00

210 - 1 Family Res Roll Sect. 1

Parcel Acreage: 7.80 Account No. 0459 Bank Code 032

Estimated State Aid:

CNTY 21,300,484

TOWN 92,000

PROPERTY TAXPAYER'S BILL OF RIGHTS

The Total Assessed Value of this property is:

The **Uniform Percentage of Value** used to establish assessments in your municipality was: The assessor estimates the **Full Market Value** of this property **as of July 1, 2015 was:**

The assessor estimates the **Full Market Value** of this property **as of July 1, 2015 was:** 215,600

If you feel your assessment is too high, you have the right to seek a reduction in the future. For further information, please talk to your assessor or go to www.cattco.org/real_property. Please note that the period for filing complaints

on the above assessment has passed.

<u>Exemption</u> <u>Value Tax Purpose</u> <u>Full Value Estimate</u> <u>Exemption</u> <u>Value Tax Purpose</u> <u>Full Value Estimate</u>

PROPERTY TAXE	<u> </u>		% Change From	Taxable Assessed Value or Units	Rates per \$1000			
Taxing Purpose		Total Tax Levy	Prior Year		or per Unit	Tax Amount		
County Tax - 2017		54,596,538	2.2	215,600.00	12.854959	2,771.53		
Town Tax - 2017		486,474	0.5	215,600.00	4.152014	895.17		
Delevan Fire	TOTAL	10,000	0.0	215,600.00	.422232	91.03		
If 65 or over, and thi	s is your prima	ry residence, you may be						
eligible for a Sr. Citi	eligible for a Sr. Citizen exemption. You must apply by 3/1.							
For more information	n, call your ass	essor at 716/492-0961						

Property description(s): 20 06 04

Penalty/Interest	Amount	<u> 1 otal Due</u>
0.00	3,757.73	3,757.73
37.58	3,757.73	3,795.31
75.15	3,757.73	3,832.88
	0.00 37.58	0.00 3,757.73 37.58 3,757.73

TOTAL TAXES DUE

\$3,757.73

Apply For Third Party Notification By: 12/15/2017

Taxes paid by _____CA CH

CHECK BOX [] AND RETURN ENTIRE BILL FOR RECEIPT

Bill No. 001299 2017 TOWN & COUNTY TAXES 044200 13.004-1-14.1 RECEIVER'S STUB Freedom Town of: Pay By: 01/31/2017 Bank Code 032 0.00 3,757,73 3,757,73 School: Yorkshire/pioneer 02/28/2017 37.58 3,757.73 3,795.31 Property Address: 10780 Marble Springs Rd TOTAL TAXES DUE 03/31/2017 75.15 3,832.88 3,757,73 \$3,757.73

Wilton Jeremy W Wilton Kari A 10780 Marble Springs Rd Delevan, NY 14042



* For Fiscal Year 01/01/2017 to 12/31/2017

* Warrant Date 01/01/2017

Bill No. Sequence No.

4.70

001300 1323

Page No.

1 of 1

MAKE CHECKS PAYABLE TO:

Freedom Tax Collector 1188 Eagle Street POB 89 Sandusky, NY 14133

716-492-0961 ext 1

Aged C/t

TO PAY IN PERSON

Sat 9:00AM - Noon

1188 Eagle St Mon 9:00AM-1PM Wed noon-3PM (Jan only) Thurs 12-3PM (Jan only) & 6-8 Fri 9:00AM-1PM

Witt John C Witt Ruth A 1715 Clear Meadow Dr Freedom, NY 14065

58,345 TOWN

SWIS S/B/L ADDRESS & LEGAL DESCRIPTION & CK DIGIT

5.004-1-15.6 044200

Address: 1715 Clear Meadow Dr

Town of: Freedom

Yorkshire/pioneer School:

NYS Tax & Finance School District Code:

210 - 1 Family Res Roll Sect. 1

Parcel Acreage: Account No.

Bank Code

CNTY 21,300,484 **Estimated State Aid:** 178,700

100.00

178,700

TOWN 92,000

PROPERTY TAXPAYER'S BILL OF RIGHTS

The Total Assessed Value of this property is: The Uniform Percentage of Value used to establish assessments in your municipality was:

eligible for a Sr. Citizen exemption. You must apply by 3/1. For more information, call your assessor at 716/492-0961

The assessor estimates the Full Market Value of this property as of July 1, 2015 was:

If you feel your assessment is too high, you have the right to seek a reduction in the future. For further information, please talk to your assessor or go to www.cattco.org/real_property. Please note that the period for filing complaints

58,345

on the above assessment has passed. Value Tax Purpose Value Tax Purpose Exemption Full Value Estimate Exemption Full Value Estimate 12,000 CO/TOWN/SCH Vetwar Cts 12,000 Aged C/t 58.345 COUNTY 58,345

PROPERTY TAX Taxing Purpose	<u>ES</u>	Total Tax Levy	% Change From <u>Prior Year</u>	Taxable Assessed Value or Units	Rates per \$1000 or per Unit	Tax Amount		
County Tax - 2017		54,596,538	2.2	108,355.00	12.854959	1,392.90		
Town Tax - 2017		486,474	0.5	108,355.00	4.152014	449.89		
Arcade Fire	TOTAL	45,669	-13.8	178,700.00	.542396	96.93		
If 65 or over, and the	If 65 or over, and this is your primary residence, you may be							

Property description(s): 15 06 04

PENALTY SCHEDULE	Penalty/Interest	Amount	Total Due
Due By: 01/31/2017	0.00	1,939.72	1,939.72
02/28/2017	19.40	1,939.72	1,959.12
03/31/2017	38.79	1,939.72	1,978.51

TOTAL TAXES DUE

\$1,939.72

Apply For Third Party Notification By: 12/15/2017

CHECK BOX [] AND RETURN ENTIRE BILL FOR RECEIPT

Bill No. 2017 TOWN & COUNTY TAXES 001300 044200 5.004-1-15.6 RECEIVER'S STUB Freedom Town of: Pay By: 01/31/2017 **Bank Code** 0.00 1,939,72 1.939.72 School: Yorkshire/pioneer 02/28/2017 19.40 1,939.72 1,959.12 Property Address: 1715 Clear Meadow Dr TOTAL TAXES DUE 03/31/2017 38.79 1,939.72 1,978.51 \$1,939.72

Witt John C Witt Ruth A 1715 Clear Meadow Dr Freedom, NY 14065



* For Fiscal Year 01/01/2017 to 12/31/2017

* Warrant Date 01/01/2017

Bill No. Sequence No.

001301

Page No. 1 of 1

1324

MAKE CHECKS PAYABLE TO:

Freedom Tax Collector 1188 Eagle Street POB 89 Sandusky, NY 14133

716-492-0961 ext 1

TO PAY IN PERSON

1188 Eagle St Mon 9:00AM-1PM Wed noon-3PM (Jan only) Thurs 12-3PM (Jan only) & 6-8 Fri 9:00AM-1PM

Sat 9:00AM - Noon

Wittenrich Curtis J. 7439 Route 321 N. Kane, PA 16735

SWIS S/B/L ADDRESS & LEGAL DESCRIPTION & CK DIGIT

14.004-1-18.14 044200 Address: East County Line Rd

Town of: Freedom Cuba-Rush Cent School:

NYS Tax & Finance School District Code:

322 - Rural vac>10 Roll Sect. 1

21.51

Parcel Acreage:

Account No.

Bank Code

CNTY 21,300,484 **Estimated State Aid:**

37,200

100.00

37,200

TOWN 92,000

PROPERTY TAXPAYER'S BILL OF RIGHTS

The Total Assessed Value of this property is:

The Uniform Percentage of Value used to establish assessments in your municipality was:

The assessor estimates the Full Market Value of this property as of July 1, 2015 was:

If you feel your assessment is too high, you have the right to seek a reduction in the future. For further information, please talk to your assessor or go to www.cattco.org/real_property. Please note that the period for filing complaints on the above assessment has passed.

Value Tax Purpose Full Value Estimate Value Exemption Exemption Tax Purpose Full Value Estimate

PROPERTY TAX Taxing Purpose	<u>ES</u>	Total Tax Levy	% Change From Prior Year	Taxable Assessed Value or Units	Rates per \$1000 or per Unit	Tax Amount	
County Tax - 2017		54,596,538	2.2	37,200.00	12.854959	478.20	
Town Tax - 2017		486,474	0.5	37,200.00	4.152014	154.45	
Arcade Fire	TOTAL	45,669	-13.8	37,200.00	.542396	20.18	
If 65 or over, and the	nis is your prima	ry residence, you may be					
eligible for a Sr. Ci	eligible for a Sr. Citizen exemption. You must apply by 3/1.						
For more information	on, call your ass	essor at 716/492-0961					

PENALTY SCHEDULE	Penalty/Interest	Amount	Total Due	ТОТА
Due By: 01/31/2017	0.00	652.83	652.83	TOTA
02/28/2017	6.53	652.83	659.36	
03/31/2017	13.06	652.83	665.89	

AL TAXES DUE

\$652.83

Apply For Third Party Notification By: 12/15/2017

CHECK BOX [] AND RETURN ENTIRE BILL FOR RECEIPT

Bill No. 001301 2017 TOWN & COUNTY TAXES 044200 14.004-1-18.14 RECEIVER'S STUB Freedom Town of: Pay By: 01/31/2017 **Bank Code** 0.00 652.83 652.83 School: Cuba-Rush Cent 02/28/2017 6.53 652.83 659.36 Property Address: East County Line Rd TOTAL TAXES DUE 03/31/2017 13.06 652.83 665.89 \$652.83

Wittenrich Curtis J. 7439 Route 321 N. Kane, PA 16735



* For Fiscal Year 01/01/2017 to 12/31/2017

* Warrant Date 01/01/2017

Bill No. Sequence No.

Page No.

001302

1325 1 of 1

MAKE CHECKS PAYABLE TO:

Freedom Tax Collector 1188 Eagle Street POB 89 Sandusky, NY 14133

716-492-0961 ext 1

TO PAY IN PERSON

1188 Eagle St Mon 9:00AM-1PM Wed noon-3PM (Jan only) Thurs 12-3PM (Jan only) & 6-8

Fri 9:00AM-1PM Sat 9:00AM - Noon

Wixson Michael Relyea Rebecca 10001 Blue Street Rd PO Box 113 Freedom, NY 14065

SWIS S/B/L ADDRESS & LEGAL DESCRIPTION & CK DIGIT

22.002-3-10.1 044200 Address: 10001 Blue St Town of: Freedom

Yorkshire/pioneer School:

NYS Tax & Finance School District Code: 270 - Mfg housing Roll Sect. 1

Parcel Dimensions: 100.00 X 175.00

38,400

Account No.

Bank Code

Estimated State Aid:

CNTY 21,300,484

TOWN 92,000

PROPERTY TAXPAYER'S BILL OF RIGHTS The Total Assessed Value of this property is:

The Uniform Percentage of Value used to establish assessments in your municipality was: 100.00 The assessor estimates the Full Market Value of this property as of July 1, 2015 was: 38,400

If you feel your assessment is too high, you have the right to seek a reduction in the future. For further information, please talk to your assessor or go to www.cattco.org/real_property. Please note that the period for filing complaints

on the above assessment has passed.

For more information, call your assessor at 716/492-0961

Value Tax Purpose Full Value Estimate Value Exemption Exemption Tax Purpose Full Value Estimate

PROPERTY TAXE	<u>S</u>		% Change From	Taxable Assessed Value or Units	Rates per \$1000	
Taxing Purpose		Total Tax Levy	Prior Year	Tunus Tassessed Value of Chills	or per Unit	Tax Amount
County Tax - 2017		54,596,538	2.2	38,400.00	12.854959	493.63
Town Tax - 2017		486,474	0.5	38,400.00	4.152014	159.44
Famersville Fire	TOTAL	18,920	-6.8	38,400.00	.922197	35.41
If 65 or over, and this is your primary residence, you may be						
eligible for a Sr. Citi	zen exemption	You must apply by 3/1.				

Property description(s): 01 06 04

E <u>Penalty/Interest</u>	<u>Amount</u>	Total Due
0.00	688.48	688.48
6.88	688.48	695.36
13.77	688.48	702.25
	0.00 6.88	0.00 688.48 6.88 688.48

TOTAL TAXES DUE

\$688.48

Apply For Third Party Notification By: 12/15/2017

CHECK BOX [] AND RETURN ENTIRE BILL FOR RECEIPT

Bill No. 001302 2017 TOWN & COUNTY TAXES 044200 22.002-3-10.1 RECEIVER'S STUB Town of: Freedom Pay By: 01/31/2017 **Bank Code** 0.00 688.48 688.48 School: Yorkshire/pioneer 02/28/2017 6.88 688.48 695.36 Property Address: 10001 Blue St TOTAL TAXES DUE 03/31/2017 13.77 688.48 702.25 \$688.48

Wixson Michael Relvea Rebecca 10001 Blue Street Rd PO Box 113 Freedom, NY 14065



* For Fiscal Year 01/01/2017 to 12/31/2017

* Warrant Date 01/01/2017

Bill No. Sequence No.

001303 1326

Page No.

o. 1326 o. 1 of 1

MAKE CHECKS PAYABLE TO:

Freedom Tax Collector 1188 Eagle Street POB 89 Sandusky, NY 14133

716-492-0961 ext 1

TO PAY IN PERSON

1188 Eagle St Mon 9:00AM-1PM Wed noon-3PM (Jan only) Thurs 12-3PM (Jan only) & 6-8 Fri 9:00AM-1PM

Fri 9:00AM-1PM Sat 9:00AM - Noon

Wojtaszczyk Scott Wojtaszczyk Jennifer 1357 Eagle St Arcade, NY 14009

SWIS S/B/L ADDRESS & LEGAL DESCRIPTION & CK DIGIT

044200 14.005-2-35 Address: 1357 Eagle St Freedom

School: Yorkshire/pioneer

NYS Tax & Finance School District Code:

78,300

100.00

78,300

280 - Res Multiple **Roll Sect.** 1 **Parcel Dimensions:** 99.00 X 173.00

Account No. 0496

Bank Code

Estimated State Aid:

CNTY 21,300,484

TOWN 92,000

PROPERTY TAXPAYER'S BILL OF RIGHTS

For more information, call your assessor at 716/492-0961

The Total Assessed Value of this property is:
The **Uniform Percentage of Value** used to establish assessments in your municipality was:

The assessor estimates the **Full Market Value** of this property **as of July 1, 2015 was:**

If you feel your assessment is too high, you have the right to seek a reduction in the future. For further information, please talk to your assessor or go to www.cattco.org/real_property. Please note that the period for filing complaints on the above assessment has passed.

 Exemption
 Value
 Tax Purpose
 Full Value Estimate
 Exemption
 Value
 Tax Purpose
 Full Value Estimate

 Vetwar Cts
 11,745 CO/TOWN/SCH
 11,745

PROPERTY TA		Total Tax Levy	% Change From <u>Prior Year</u>	Taxable Assessed Value or Units	Rates per \$1000 or per Unit	Tax Amount
County Tax - 201	7	54,596,538	2.2	66,555.00	12.854959	855.56
Town Tax - 2017		486,474	0.5	66,555.00	4.152014	276.34
School Relevy						550.95
Arcade Fire	TOTAL	45,669	-13.8	78,300.00	.542396	42.47
Light	TOTAL	2,500	0.0	78,300.00	.249813	19.56
If 65 or over, and	this is your prima	ry residence, you may be				
eligible for a Sr. C	itizen exemption	You must apply by 3/1				

Property description(s): 38 06 03

PENALT	Y SCHEDULE	Penaity/Interest	<u>Amount</u>	Total Due
Due By:	01/31/2017	0.00	1,744.88	1,744.88
	02/28/2017	17.45	1,744.88	1,762.33
	03/31/2017	34.90	1,744.88	1,779.78

TOTAL TAXES DUE

\$1,744.88

Apply For Third Party Notification By: 12/15/2017

Taxes paid by _____CA CF

CHECK BOX [] AND RETURN ENTIRE BILL FOR RECEIPT

Bill No. 001303 2017 TOWN & COUNTY TAXES 044200 RECEIVER'S STUB 14.005-2-35 Town of: Freedom Pay By: 01/31/2017 **Bank Code** 0.00 1.744.88 1.744.88 School: Yorkshire/pioneer 02/28/2017 17.45 1,744.88 1,762.33 Property Address: TOTAL TAXES DUE 1357 Eagle St 1,744.88 03/31/2017 34.90 1,779.78 \$1,744.88

Wojtaszczyk Scott Wojtaszczyk Jennifer 1357 Eagle St Arcade, NY 14009



* For Fiscal Year 01/01/2017 to 12/31/2017

* Warrant Date 01/01/2017

Bill No. Sequence No.

001304 1327

132

Page No. 1 of 1

MAKE CHECKS PAYABLE TO:

Freedom Tax Collector 1188 Eagle Street POB 89 Sandusky, NY 14133

716-492-0961 ext 1

Aged C/t

TO PAY IN PERSON

1188 Eagle St Mon 9:00AM-1PM Wed noon-3PM (Jan only) Thurs 12-3PM (Jan only) & 6-8

Fri 9:00AM-1PM Sat 9:00AM - Noon

Wolfe Rose M Linda Wolfe

10301 Delevan- Elton Rd Delevan, NY 14042

14,080 TOWN

SWIS S/B/L ADDRESS & LEGAL DESCRIPTION & CK DIGIT

044200 22.002-1-20.2

Address: 10301 Delevan-Elton Rd

Town of: Freedom

School: Yorkshire/pioneer

NYS Tax & Finance School District Code:

90,400

100.00

90,400

210 - 1 Family Res Roll Sect. 1

Parcel Acreage:

Account No. 1043

Bank Code

Estimated State Aid: CNTY 21,300,484

3.95

TOWN 92,000

PROPERTY TAXPAYER'S BILL OF RIGHTS

The Total Assessed Value of this property is:

For more information, call your assessor at 716/492-0961

The **Uniform Percentage of Value** used to establish assessments in your municipality was:

The assessor estimates the **Full Market Value** of this property **as of July 1, 2015 was:**

If you feel your assessment is too high, you have the right to seek a reduction in the future. For further information, please talk to your assessor or go to www.cattco.org/real_property. Please note that the period for filing complaints

14,080

 on the above assessment has passed.

 Exemption
 Value
 Tax Purpose
 Full Value Estimate
 Exemption
 Value
 Tax Purpose
 Full Value Estimate

 Vetcom Cts
 20,000 CO/TOWN/SCH
 20,000
 Aged C/t
 14,080 COUNTY
 14,080

PROPERTY TAX Taxing Purpose	<u>ES</u>	Total Tax Levy	% Change From <u>Prior Year</u>	Taxable Assessed Value or Units	Rates per \$1000 or per Unit	Tax Amount
County Tax - 2017		54,596,538	2.2	56,320.00	12.854959	723.99
Town Tax - 2017		486,474	0.5	56,320.00	4.152014	233.84
Delevan Fire	TOTAL	10,000	0.0	90,400.00	.422232	38.17
If 65 or over, and this is your primary residence, you may be						
eligible for a Sr. Cit	tizen exemption	. You must apply by 3/1.				

Property description(s): 18 06 04

PENALT	Y SCHEDULE	Penaity/Interest	<u>Amount</u>	Total Due
Due By:	01/31/2017	0.00	996.00	996.00
	02/28/2017	9.96	996.00	1,005.96
	03/31/2017	19.92	996.00	1,015.92

TOTAL TAXES DUE

\$996.00

Apply For Third Party Notification By: 12/15/2017

Taxes paid by_____

CHECK BOX [] AND RETURN ENTIRE BILL FOR RECEIPT

Bill No. 001304 2017 TOWN & COUNTY TAXES 044200 22.002-1-20.2 RECEIVER'S STUB Freedom Town of: Pay By: 01/31/2017 **Bank Code** 0.00 996.00 996.00 School: Yorkshire/pioneer 02/28/2017 9.96 996.00 1,005.96 Property Address: 10301 Delevan-Elton Rd TOTAL TAXES DUE 03/31/2017 19.92 996.00 1,015.92 \$996.00

Wolfe Rose M Linda Wolfe 10301 Delevan- Elton Rd Delevan, NY 14042



* For Fiscal Year 01/01/2017 to 12/31/2017

* Warrant Date 01/01/2017

Bill No. Sequence No.

001305 1328

Page No. 1 of 1

MAKE CHECKS PAYABLE TO:

Freedom Tax Collector 1188 Eagle Street POB 89 Sandusky, NY 14133

716-492-0961 ext 1

TO PAY IN PERSON

1188 Eagle St Mon 9:00AM-1PM Wed noon-3PM (Jan only) Thurs 12-3PM (Jan only) & 6-8

Fri 9:00AM-1PM Sat 9:00AM - Noon

Wolfer Brian A Wolfer Diane M 1599 Green Rd Freedom, NY 14065

SWIS S/B/L ADDRESS & LEGAL DESCRIPTION & CK DIGIT

14.001-1-5.7 044200 Address: 1599 Green Rd Town of: Freedom

Yorkshire/pioneer School:

NYS Tax & Finance School District Code:

210 - 1 Family Res Roll Sect. 1 4.88

Parcel Acreage: Account No.

Bank Code

CNTY 21,300,484 **Estimated State Aid:** 79,900

100.00

79,900

TOWN 92,000

PROPERTY TAXPAYER'S BILL OF RIGHTS

The Total Assessed Value of this property is:

The Uniform Percentage of Value used to establish assessments in your municipality was: The assessor estimates the Full Market Value of this property as of July 1, 2015 was:

If you feel your assessment is too high, you have the right to seek a reduction in the future. For further information, please talk to your assessor or go to www.cattco.org/real_property. Please note that the period for filing complaints

on the above assessment has passed.

For more information, call your assessor at 716/492-0961

Value Tax Purpose Full Value Estimate Value Exemption Exemption Tax Purpose Full Value Estimate

PROPERTY TAXES Taxing Purpose		Total Tax Levy	% Change From <u>Prior Year</u>	Taxable Assessed Value or Units	Rates per \$1000 or per Unit	Tax Amount
County Tax - 2017		54,596,538	2.2	79,900.00	12.854959	1,027.11
Town Tax - 2017		486,474	0.5	79,900.00	4.152014	331.75
Arcade Fire	TOTAL	45,669	-13.8	79,900.00	.542396	43.34
If 65 or over, and this is your primary residence, you may be						
eligible for a Sr. Citizen exemption. You must apply by 3/1.						

Property description(s): 06 06 03

PENALTY SCHEDULE	Penaity/Interest	Amount	Total Due
Due By: 01/31/2017	0.00	1,402.20	1,402.20
02/28/2017	14.02	1,402.20	1,416.22
03/31/2017	28.04	1,402.20	1,430.24

TOTAL TAXES DUE

\$1,402.20

Apply For Third Party Notification By: 12/15/2017

CHECK BOX [] AND RETURN ENTIRE BILL FOR RECEIPT

Bill No. 001305 2017 TOWN & COUNTY TAXES 044200 14.001-1-5.7 RECEIVER'S STUB Town of: Freedom Pay By: 01/31/2017 **Bank Code** 0.00 1,402,20 1,402,20 School: Yorkshire/pioneer 02/28/2017 14.02 1,402.20 1,416.22 Property Address: 1599 Green Rd TOTAL TAXES DUE 03/31/2017 28.04 1,402.20 1,430.24 \$1,402.20

Wolfer Brian A Wolfer Diane M 1599 Green Rd Freedom, NY 14065



* For Fiscal Year 01/01/2017 to 12/31/2017

* Warrant Date 01/01/2017

Bill No. Sequence No.

001306 1329

Page No. 1 of 1

MAKE CHECKS PAYABLE TO:

Freedom Tax Collector 1188 Eagle Street POB 89 Sandusky, NY 14133

716-492-0961 ext 1

TO PAY IN PERSON

1188 Eagle St Mon 9:00AM-1PM Wed noon-3PM (Jan only) Thurs 12-3PM (Jan only) & 6-8

Fri 9:00AM-1PM Sat 9:00AM - Noon

Wolfer Brian A Wolfer Diane M 1599 Green Rd Freedom, NY 14065 SWIS S/B/L ADDRESS & LEGAL DESCRIPTION & CK DIGIT

14.004-1-1.3 044200 Address: 839 Phillipi Rd Town of: Freedom

School: Yorkshire/pioneer

NYS Tax & Finance School District Code:

314 - Rural vac<10 Roll Sect. 1 Parcel Acreage: 2.85

Account No.

Bank Code

CNTY 21,300,484 **Estimated State Aid:**

11.100

100.00

11.100

TOWN 92,000

PROPERTY TAXPAYER'S BILL OF RIGHTS

The Total Assessed Value of this property is:

The Uniform Percentage of Value used to establish assessments in your municipality was: The assessor estimates the Full Market Value of this property as of July 1, 2015 was:

If you feel your assessment is too high, you have the right to seek a reduction in the future. For further information, please talk to your assessor or go to www.cattco.org/real_property. Please note that the period for filing complaints on the above assessment has passed.

Value Tax Purpose Full Value Estimate Value Exemption Exemption Tax Purpose Full Value Estimate

PROPERTY TAXE	<u>S</u>		% Change From	Taxable Assessed Value or Units	Rates per \$1000		
Taxing Purpose		Total Tax Levy	Prior Year	Tunusci i zisesseu Vuitue or einius	or per Unit	Tax Amount	
County Tax - 2017		54,596,538	2.2	11,100.00	12.854959	142.69	
Town Tax - 2017		486,474	0.5	11,100.00	4.152014	46.09	
Famersville Fire	TOTAL	18,920	-6.8	11,100.00	.922197	10.24	
If 65 or over, and this	If 65 or over, and this is your primary residence, you may be						
eligible for a Sr. Citizen exemption. You must apply by 3/1.							
For more information	For more information, call your assessor at 716/492-0961						

Property description(s): 20 06 03

Penaity/Interest	<u>Amount</u>	<u> 1 otai Due</u>
0.00	199.02	199.02
1.99	199.02	201.01
3.98	199.02	203.00
	0.00 1.99	0.00 199.02 1.99 199.02

TOTAL TAXES DUE

\$199.02

Apply For Third Party Notification By: 12/15/2017

CHECK BOX [] AND RETURN ENTIRE BILL FOR RECEIPT

Bill No. 001306 2017 TOWN & COUNTY TAXES 044200 14.004-1-1.3 RECEIVER'S STUB Town of: Freedom 199.02 Bank Code Pay By: 01/31/2017 0.00 199.02 School: Yorkshire/pioneer 02/28/2017 1.99 199.02 201.01 Property Address: 839 Phillipi Rd TOTAL TAXES DUE 199.02 03/31/2017 3.98 203.00 \$199.02

Wolfer Brian A Wolfer Diane M 1599 Green Rd Freedom, NY 14065



* For Fiscal Year 01/01/2017 to 12/31/2017

* Warrant Date 01/01/2017

Bill No. Sequence No.

4.86

001307 1330

Page No. 1 of 1

MAKE CHECKS PAYABLE TO:

Freedom Tax Collector 1188 Eagle Street POB 89 Sandusky, NY 14133

716-492-0961 ext 1

TO PAY IN PERSON

1188 Eagle St Mon 9:00AM-1PM Wed noon-3PM (Jan only) Thurs 12-3PM (Jan only) & 6-8 Fri 9:00AM-1PM

Sat 9:00AM - Noon

WOLFER KODY A. 1599 Green Rd Freedom, NY 14065

SWIS S/B/L ADDRESS & LEGAL DESCRIPTION & CK DIGIT

6.003-1-6 044200

Address: 11849 Sparks Rd

Town of: Freedom

School: Yorkshire/pioneer

NYS Tax & Finance School District Code:

210 - 1 Family Res Roll Sect. 1

Parcel Acreage: Account No. 0260

Bank Code

CNTY 21,300,484 **Estimated State Aid:** 128,100

100.00

128,100

TOWN 92,000

PROPERTY TAXPAYER'S BILL OF RIGHTS The Total Assessed Value of this property is:

The Uniform Percentage of Value used to establish assessments in your municipality was:

The assessor estimates the Full Market Value of this property as of July 1, 2015 was:

If you feel your assessment is too high, you have the right to seek a reduction in the future. For further information, please talk to your assessor or go to www.cattco.org/real_property. Please note that the period for filing complaints on the above assessment has passed.

Value Tax Purpose Full Value Estimate Value Exemption Exemption Tax Purpose Full Value Estimate

PROPERTY TAXE	E <u>S</u>		% Change From	Taxable Assessed Value or Units	Rates per \$1000	
Taxing Purpose		Total Tax Levy	Prior Year		or per Unit	Tax Amount
County Tax - 2017		54,596,538	2.2	128,100.00	12.854959	1,646.72
Town Tax - 2017		486,474	0.5	128,100.00	4.152014	531.87
Arcade Fire	TOTAL	45,669	-13.8	128,100.00	.542396	69.48
If 65 or over, and this is your primary residence, you may be						
eligible for a Sr. Citizen exemption. You must apply by 3/1.						
For more informatio	n, call your asso	essor at 716/492-0961				

Property description(s): 08 06 04

renaity/interest	Amount	10tai Due
0.00	2,248.07	2,248.07
22.48	2,248.07	2,270.55
44.96	2,248.07	2,293.03
	0.00 22.48	0.00 2,248.07 22.48 2,248.07

TOTAL TAXES DUE

\$2,248.07

Apply For Third Party Notification By: 12/15/2017

CHECK BOX [] AND RETURN ENTIRE BILL FOR RECEIPT

Bill No. 001307 2017 TOWN & COUNTY TAXES RECEIVER'S STUB 044200 6.003-1-6 Freedom Town of: Pay By: 01/31/2017 **Bank Code** 0.00 2,248.07 2,248.07 School: Yorkshire/pioneer 02/28/2017 22.48 2,248.07 2,270.55 Property Address: TOTAL TAXES DUE 11849 Sparks Rd 03/31/2017 44.96 2,248.07 2,293.03 \$2,248.07

WOLFER KODY A. 1599 Green Rd Freedom, NY 14065



* For Fiscal Year 01/01/2017 to 12/31/2017

* Warrant Date 01/01/2017

Bill No. Sequence No.

001308

Page No.

1331 1 of 1

MAKE CHECKS PAYABLE TO:

Freedom Tax Collector 1188 Eagle Street POB 89

716-492-0961 ext 1

Sandusky, NY 14133

TO PAY IN PERSON

Sat 9:00AM - Noon

1188 Eagle St Mon 9:00AM-1PM Wed noon-3PM (Jan only) Thurs 12-3PM (Jan only) & 6-8 Fri 9:00AM-1PM

Wolfer Lvle A PO Box 25 Sandusky, NY 14133 SWIS S/B/L ADDRESS & LEGAL DESCRIPTION & CK DIGIT

14.001-1-13 044200 Address: 11463 Rte 98 Town of: Freedom

School: Yorkshire/pioneer

NYS Tax & Finance School District Code:

143,900

100.00

143,900

240 - Rural res Roll Sect. 1

11.20

Parcel Acreage: Account No. 0640

Bank Code

Estimated State Aid:

CNTY 21,300,484

TOWN 92,000

PROPERTY TAXPAYER'S BILL OF RIGHTS

The Total Assessed Value of this property is:

For more information, call your assessor at 716/492-0961

The Uniform Percentage of Value used to establish assessments in your municipality was: The assessor estimates the Full Market Value of this property as of July 1, 2015 was:

If you feel your assessment is too high, you have the right to seek a reduction in the future. For further information, please talk to your assessor or go to www.cattco.org/real_property. Please note that the period for filing complaints on the above assessment has passed.

Value Tax Purpose Full Value Estimate Value Exemption Exemption Tax Purpose Full Value Estimate

PROPERTY TAXI Taxing Purpose	<u>ES</u>	Total Tax Levy	% Change From <u>Prior Year</u>	Taxable Assessed Value or Units	Rates per \$1000 or per Unit	Tax Amount		
County Tax - 2017		54,596,538	2.2	143,900.00	12.854959	1,849.83		
Town Tax - 2017		486,474	0.5	143,900.00	4.152014	597.47		
Arcade Fire	TOTAL	45,669	-13.8	143,900.00	.542396	78.05		
Light	TOTAL	2,500	0.0	143,900.00	.249813	35.95		
If 65 or over, and this is your primary residence, you may be								
eligible for a Sr. Cit	eligible for a Sr. Citizen exemption. You must apply by 3/1.							

Property description(s): 38 06 03

PENALTY SCHEDULE	Penaity/Interest	<u>Amount</u>	Total Due	T
Due By: 01/31/2017	0.00	2,561.30	2,561.30	T
02/28/2017	25.61	2,561.30	2,586.91	
03/31/2017	51.23	2,561.30	2,612.53	

OTAL TAXES DUE

\$2,561.30

001308

\$2,561.30

14.001-1-13

TOTAL TAXES DUE

Bill No.

044200

Bank Code

Apply For Third Party Notification By: 12/15/2017

CHECK BOX [] AND RETURN ENTIRE BILL FOR RECEIPT

2017 TOWN & COUNTY TAXES RECEIVER'S STUB

Pay By: 01/31/2017 0.00 2,561.30 2,561.30 02/28/2017 25.61 2,561.30 2,586.91 03/31/2017 51.23 2,561.30 2,612.53

Wolfer Lyle A PO Box 25 Sandusky, NY 14133

Freedom

Yorkshire/pioneer

11463 Rte 98

Town of:

School:

Property Address:



* For Fiscal Year 01/01/2017 to 12/31/2017

MAKE CHECKS PAYABLE TO:

* Warrant Date 01/01/2017

Bill No. Sequence No.

001309 1332

Page No. 1 of 1

TO PAY IN PERSON

Freedom Tax Collector 1188 Eagle Street POB 89 Sandusky, NY 14133

716-492-0961 ext 1

1188 Eagle St Mon 9:00AM-1PM Wed noon-3PM (Jan only) Thurs 12-3PM (Jan only) & 6-8

Fri 9:00AM-1PM Sat 9:00AM - Noon

Wood Tracev J

11550 Brown Schoolhouse Rd

Freedom, NY 14065

SWIS S/B/L ADDRESS & LEGAL DESCRIPTION & CK DIGIT

13.002-1-27.11 044200

Address: 11550 Brown School House Rd

Town of: Freedom

School: Yorkshire/pioneer

NYS Tax & Finance School District Code:

210 - 1 Family Res Roll Sect. 1

Parcel Acreage: 9.25

Account No.

Bank Code

CNTY 21,300,484 **Estimated State Aid:** 139,000

TOWN 92,000

PROPERTY TAXPAYER'S BILL OF RIGHTS

The Total Assessed Value of this property is:

The Uniform Percentage of Value used to establish assessments in your municipality was: 100.00 The assessor estimates the Full Market Value of this property as of July 1, 2015 was: 139,000

If you feel your assessment is too high, you have the right to seek a reduction in the future. For further information, please talk to your assessor or go to www.cattco.org/real_property. Please note that the period for filing complaints

on the above assessment has passed.

Value Tax Purpose Full Value Estimate Value Exemption Exemption Tax Purpose Full Value Estimate

PROPERTY TAXE	E <u>S</u>		% Change From	Taxable Assessed Value or Units	Rates per \$1000	
Taxing Purpose		Total Tax Levy	Prior Year		or per Unit	Tax Amount
County Tax - 2017		54,596,538	2.2	139,000.00	12.854959	1,786.84
Town Tax - 2017		486,474	0.5	139,000.00	4.152014	577.13
Arcade Fire	TOTAL	45,669	-13.8	139,000.00	.542396	75.39
If 65 or over, and this is your primary residence, you may be						
eligible for a Sr. Citizen exemption. You must apply by 3/1.						
For more informatio	For more information, call your assessor at 716/492-0961					

Property description(s): 14 06 04

PENALTY SCHEDULE	Penaity/Interest	<u>Amount</u>	Total Due
Due By: 01/31/2017	0.00	2,439.36	2,439.36
02/28/2017	24.39	2,439.36	2,463.75
03/31/2017	48.79	2,439.36	2,488.15

TOTAL TAXES DUE

\$2,439.36

Apply For Third Party Notification By: 12/15/2017

CHECK BOX [] AND RETURN ENTIRE BILL FOR RECEIPT

Bill No. 001309 2017 TOWN & COUNTY TAXES 044200 13.002-1-27.11 RECEIVER'S STUB Town of: Freedom Pay By: 01/31/2017 **Bank Code** 0.00 2,439,36 2,439,36 School: Yorkshire/pioneer 02/28/2017 24.39 2,439.36 2,463.75 Property Address: 11550 Brown School House Rd TOTAL TAXES DUE 03/31/2017 48.79 2,439.36 2,488.15 \$2,439.36

Wood Tracey J 11550 Brown Schoolhouse Rd Freedom, NY 14065



* For Fiscal Year 01/01/2017 to 12/31/2017

* Warrant Date 01/01/2017

Bill No. Sequence No. Page No.

001310 1333

1 of 1

MAKE CHECKS PAYABLE TO:

Freedom Tax Collector 1188 Eagle Street POB 89 Sandusky, NY 14133

716-492-0961 ext 1

TO PAY IN PERSON

1188 Eagle St Mon 9:00AM-1PM Wed noon-3PM (Jan only) Thurs 12-3PM (Jan only) & 6-8 Fri 9:00AM-1PM Sat 9:00AM - Noon

Wright Grant Wright Sally 11439 Route 98 Freedom, NY 14065

SWIS S/B/L ADDRESS & LEGAL DESCRIPTION & CK DIGIT

14.005-2-6 044200 Address: 11439 Rte 98 Town of: Freedom

Yorkshire/pioneer School:

NYS Tax & Finance School District Code:

81.900

210 - 1 Family Res Roll Sect. 1 **Parcel Dimensions:** 66.00 X 300.00

Account No.

Bank Code

Estimated State Aid:

CNTY 21,300,484

TOWN 92,000

PROPERTY TAXPAYER'S BILL OF RIGHTS

The Total Assessed Value of this property is:

For more information, call your assessor at 716/492-0961

The Uniform Percentage of Value used to establish assessments in your municipality was: 100.00 The assessor estimates the Full Market Value of this property as of July 1, 2015 was: 81.900

If you feel your assessment is too high, you have the right to seek a reduction in the future. For further information, please talk to your assessor or go to www.cattco.org/real_property. Please note that the period for filing complaints on the above assessment has passed.

Value Tax Purpose Full Value Estimate Value Exemption Exemption Tax Purpose Full Value Estimate

PROPERTY TAX	<u>ES</u>		% Change From	Taxable Assessed Value or Units	Rates per \$1000		
Taxing Purpose		Total Tax Levy	Prior Year		or per Unit	Tax Amount	
County Tax - 2017		54,596,538	2.2	81,900.00	12.854959	1,052.82	
Town Tax - 2017		486,474	0.5	81,900.00	4.152014	340.05	
Arcade Fire	TOTAL	45,669	-13.8	81,900.00	.542396	44.42	
Light	TOTAL	2,500	0.0	81,900.00	.249813	20.46	
If 65 or over, and this is your primary residence, you may be							
eligible for a Sr. Citizen exemption. You must apply by 3/1.							

Property description(s): 38 06 03

PENALTY SCHEDULE	renaity/interest	Amount	Total Due
Due By: 01/31/2017	0.00	1,457.75	1,457.75
02/28/2017	14.58	1,457.75	1,472.33
03/31/2017	29.16	1,457.75	1,486.91

TOTAL TAXES DUE

\$1,457.75

Apply For Third Party Notification By: 12/15/2017

CHECK BOX [] AND RETURN ENTIRE BILL FOR RECEIPT

Bill No. 2017 TOWN & COUNTY TAXES 001310 044200 RECEIVER'S STUB 14.005-2-6 Town of: Freedom Pay By: 01/31/2017 **Bank Code** 0.00 1,457,75 1.457.75 School: Yorkshire/pioneer 02/28/2017 14.58 1,457.75 1,472.33 Property Address: 11439 Rte 98 TOTAL TAXES DUE 03/31/2017 29.16 1,457.75 1,486.91 \$1,457.75

Wright Grant Wright Sally 11439 Route 98 Freedom, NY 14065



* For Fiscal Year 01/01/2017 to 12/31/2017

* Warrant Date 01/01/2017

Bill No. Sequence No.

17.40

001311

Page No.

1334 1 of 1

MAKE CHECKS PAYABLE TO:

Freedom Tax Collector 1188 Eagle Street POB 89 Sandusky, NY 14133

716-492-0961 ext 1

TO PAY IN PERSON

1188 Eagle St Mon 9:00AM-1PM Wed noon-3PM (Jan only) Thurs 12-3PM (Jan only) & 6-8

Fri 9:00AM-1PM Sat 9:00AM - Noon

Wright Joseph A Dobosz Holly 10777 Sandbank Rd Freedom, NY 14065-9757

SWIS S/B/L ADDRESS & LEGAL DESCRIPTION & CK DIGIT

14.003-1-19 044200

Address: 10777 Sandbank Rd

Town of: Freedom

School: Yorkshire/pioneer

NYS Tax & Finance School District Code:

240 - Rural res Roll Sect. 1

Account No.

Bank Code

Parcel Acreage:

CNTY 21,300,484 **Estimated State Aid:**

172,000

TOWN 92,000

PROPERTY TAXPAYER'S BILL OF RIGHTS

The Total Assessed Value of this property is:

The Uniform Percentage of Value used to establish assessments in your municipality was: 100.00 The assessor estimates the Full Market Value of this property as of July 1, 2015 was: 172,000

If you feel your assessment is too high, you have the right to seek a reduction in the future. For further information, please talk to your assessor or go to www.cattco.org/real_property. Please note that the period for filing complaints on the above assessment has passed.

For more information, call your assessor at 716/492-0961

Value Tax Purpose Full Value Estimate Value Exemption Exemption Tax Purpose Full Value Estimate Cw_15_vet/ 12,000 COUNTY/TOWN 12,000

PROPERTY TAXE	<u>S</u>		% Change From	Taxable Assessed Value or Units	Rates per \$1000	
Taxing Purpose		Total Tax Levy	Prior Year	Tunus Tabbesseu Vuide 62 Cinus	or per Unit	Tax Amount
County Tax - 2017		54,596,538	2.2	160,000.00	12.854959	2,056.79
Town Tax - 2017		486,474	0.5	160,000.00	4.152014	664.32
Famersville Fire	TOTAL	18,920	-6.8	172,000.00	.922197	158.62
If 65 or over, and this is your primary residence, you may be						
eligible for a Sr. Citiz	zen exemption.	You must apply by 3/1.				

Property description(s): 35 06 03

PENALT	Y SCHEDULE	Penaity/Interest	Amount	Total Due
Due By:	01/31/2017	0.00	2,879.73	2,879.73
	02/28/2017	28.80	2,879.73	2,908.53
	03/31/2017	57.59	2,879.73	2,937.32

TOTAL TAXES DUE

\$2,879.73

Apply For Third Party Notification By: 12/15/2017

CHECK BOX [] AND RETURN ENTIRE BILL FOR RECEIPT

Bill No. 2017 TOWN & COUNTY TAXES 001311 044200 RECEIVER'S STUB 14.003-1-19 Town of: Freedom Pay By: 01/31/2017 **Bank Code** 0.00 2,879,73 2,879,73 School: Yorkshire/pioneer 02/28/2017 28.80 2,879.73 2,908.53 Property Address: 10777 Sandbank Rd TOTAL TAXES DUE 03/31/2017 57.59 2,879.73 2,937.32 \$2,879.73

Wright Joseph A Dobosz Hollv 10777 Sandbank Rd Freedom, NY 14065-9757



* For Fiscal Year 01/01/2017 to 12/31/2017

* Warrant Date 01/01/2017

Bill No. Sequence No. Page No.

001312

1335 1 of 1

MAKE CHECKS PAYABLE TO:

Freedom Tax Collector

1188 Eagle Street POB 89 Sandusky, NY 14133

716-492-0961 ext 1

TO PAY IN PERSON

1188 Eagle St Mon 9:00AM-1PM Wed noon-3PM (Jan only) Thurs 12-3PM (Jan only) & 6-8

Fri 9:00AM-1PM Sat 9:00AM - Noon

Wulff Lee Wulff Alycia

11748 Brown Schoolhouse Rd

Freedom, NY 14065

SWIS S/B/L ADDRESS & LEGAL DESCRIPTION & CK DIGIT

5.004-1-21 044200

11748 Brown School House Rd Address:

Town of: Freedom

School: Yorkshire/pioneer

NYS Tax & Finance School District Code:

210 - 1 Family Res Roll Sect. 1

Parcel Acreage: 6.28

Account No.

Bank Code

CNTY 21,300,484 **Estimated State Aid:**

139,600

100.00

139,600

TOWN 92,000

PROPERTY TAXPAYER'S BILL OF RIGHTS The Total Assessed Value of this property is:

The Uniform Percentage of Value used to establish assessments in your municipality was:

For more information, call your assessor at 716/492-0961

The assessor estimates the Full Market Value of this property as of July 1, 2015 was:

If you feel your assessment is too high, you have the right to seek a reduction in the future. For further information, please talk to your assessor or go to www.cattco.org/real_property. Please note that the period for filing complaints on the above assessment has passed.

Value Tax Purpose Full Value Estimate Value Exemption Exemption Tax Purpose Full Value Estimate

PROPERTY TAX Taxing Purpose		Total Tax Levy	% Change From <u>Prior Year</u>	Taxable Assessed Value or Units	Rates per \$1000 or per Unit	Tax Amount
County Tax - 2017	7	54,596,538	2.2	139,600.00	12.854959	1,794.55
Town Tax - 2017		486,474	0.5	139,600.00	4.152014	579.62
Arcade Fire	TOTAL	45,669	-13.8	139,600.00	.542396	75.72
If 65 or over, and this is your primary residence, you may be						
eligible for a Sr. C	itizen exemption	You must apply by 3/1				

Property description(s): 07/15 06 04

PENALTY SCHEDULE	Penaity/Interest	<u>Amount</u>	Total Due
Due By: 01/31/2017	0.00	2,449.89	2,449.89
02/28/2017	24.50	2,449.89	2,474.39
03/31/2017	49.00	2,449.89	2,498.89

TOTAL TAXES DUE

49.00

\$2,449.89

001312

5.004-1-21

\$2,449.89

Apply For Third Party Notification By: 12/15/2017

2,498.89

CHECK BOX [] AND RETURN ENTIRE BILL FOR RECEIPT

Bill No. 2017 TOWN & COUNTY TAXES 044200 RECEIVER'S STUB Town of: Freedom Pay By: 01/31/2017 **Bank Code** 0.00 2,449.89 2,449.89 School: Yorkshire/pioneer 02/28/2017 24.50 2,449.89 2,474.39 Property Address: 11748 Brown School House Rd TOTAL TAXES DUE

03/31/2017

Wulff Lee Wulff Alvcia 11748 Brown Schoolhouse Rd Freedom, NY 14065



2,449.89

* For Fiscal Year 01/01/2017 to 12/31/2017

* Warrant Date 01/01/2017

Bill No. Sequence No.

001313 1336

1 of 1

Page No.

MAKE CHECKS PAYABLE TO:

Freedom Tax Collector 1188 Eagle Street POB 89 Sandusky, NY 14133

716-492-0961 ext 1

TO PAY IN PERSON

1188 Eagle St Mon 9:00AM-1PM Wed noon-3PM (Jan only) Thurs 12-3PM (Jan only) & 6-8

Fri 9:00AM-1PM Sat 9:00AM - Noon

Wulff Ricky L Ron & Lori Previty 11081 Galen Hill Řd Freedom, NY 14065

SWIS S/B/L ADDRESS & LEGAL DESCRIPTION & CK DIGIT

5.004-1-15.24 044200

Address: 11923 Woodbridge Rd

Town of: Freedom

School: Yorkshire/pioneer

NYS Tax & Finance School District Code:

433 - Auto body Roll Sect. 1 2.00

Parcel Acreage: Account No.

Bank Code

Estimated State Aid:

52,500

100.00

52,500

CNTY 21,300,484

TOWN 92,000

PROPERTY TAXPAYER'S BILL OF RIGHTS

The Total Assessed Value of this property is:

The Uniform Percentage of Value used to establish assessments in your municipality was: The assessor estimates the Full Market Value of this property as of July 1, 2015 was:

If you feel your assessment is too high, you have the right to seek a reduction in the future. For further information, please talk to your assessor or go to www.cattco.org/real_property. Please note that the period for filing complaints on the above assessment has passed.

Value Tax Purpose Full Value Estimate Value Exemption Exemption Tax Purpose Full Value Estimate

PROPERTY TAX Taxing Purpose	<u>ES</u>	Total Tax Levy	% Change From Prior Year	Taxable Assessed Value or Units	Rates per \$1000 or per Unit	Tax Amount	
County Tax - 2017		54,596,538	2.2	52,500.00	12.854959	674.89	
Town Tax - 2017		486,474	0.5	52,500.00	4.152014	217.98	
Arcade Fire	TOTAL	45,669	-13.8	52,500.00	.542396	28.48	
If 65 or over, and this is your primary residence, you may be							
eligible for a Sr. Citizen exemption. You must apply by 3/1.							
For more information	For more information, call your assessor at 716/492-0961						

Property description(s): 16 06 04

Penaity/Interest	<u>Amount</u>	<u> 1 otai Due</u>
0.00	921.35	921.35
9.21	921.35	930.56
18.43	921.35	939.78
	0.00 9.21	0.00 921.35 9.21 921.35

TOTAL TAXES DUE

\$921.35

Apply For Third Party Notification By: 12/15/2017

CHECK BOX [] AND RETURN ENTIRE BILL FOR RECEIPT

Bill No. 001313 2017 TOWN & COUNTY TAXES 044200 5.004-1-15.24 RECEIVER'S STUB Town of: Freedom 921.35 Bank Code Pay By: 01/31/2017 0.00 921.35 School: Yorkshire/pioneer 02/28/2017 9.21 921.35 930.56 Property Address: 11923 Woodbridge Rd TOTAL TAXES DUE 921.35 03/31/2017 18.43 939.78 \$921.35

Wulff Ricky L Ron & Lori Previty 11081 Galen Hill Rd Freedom, NY 14065



* For Fiscal Year 01/01/2017 to 12/31/2017

* Warrant Date 01/01/2017

Bill No. Sequence No. Page No. 001314 1337

1337 1 of 1

MAKE CHECKS PAYABLE TO:

Freedom Tax Collector 1188 Eagle Street POB 89 Sandusky, NY 14133

716-492-0961 ext 1

TO PAY IN PERSON

1188 Eagle St Mon 9:00AM-1PM Wed noon-3PM (Jan only) Thurs 12-3PM (Jan only) & 6-8 Fri 9:00AM-1PM

Fri 9:00AM-1PM Sat 9:00AM - Noon

Wylie Raymond C Scott Christina M 10297 Maple Grove Rd Delevan, NY 14042

SWIS S/B/L ADDRESS & LEGAL DESCRIPTION & CK DIGIT

044200 22.002-3-4.36

Address: 10297 Maple Grove Rd

Town of: Freedom

School: Yorkshire/pioneer

NYS Tax & Finance School District Code:

147,300

100.00

147,300

210 - 1 Family Res Roll Sect. 1

Parcel Acreage: 2.25 Account No. 1548 Bank Code 017

Estimated State Aid:

CNTY 21,300,484

TOWN 92,000

PROPERTY TAXPAYER'S BILL OF RIGHTS

The Total Assessed Value of this property is:

The **Uniform Percentage of Value** used to establish assessments in your municipality was:

The assessor estimates the **Full Market Value** of this property **as of July 1, 2015 was:**

If you feel your assessment is too high, you have the right to seek a reduction in the future. For further information, please talk to your assessor or go to www.cattco.org/real_property. Please note that the period for filing complaints on the above assessment has passed.

Exemption Value Tax Purpose Full Value Estimate Exemption Value Tax Purpose Full Value Estimate

PROPERTY TAXE	E <u>S</u>		% Change From	Taxable Assessed Value or Units	Rates per \$1000	
Taxing Purpose		Total Tax Levy	Prior Year		or per Unit	Tax Amount
County Tax - 2017		54,596,538	2.2	147,300.00	12.854959	1,893.54
Town Tax - 2017		486,474	0.5	147,300.00	4.152014	611.59
Delevan Fire	TOTAL	10,000	0.0	147,300.00	.422232	62.19
If 65 or over, and this is your primary residence, you may be						
eligible for a Sr. Citizen exemption. You must apply by 3/1.						
For more information, call your assessor at 716/492-0961						

Property description(s): 2/10 06 04

567.32	_
592.99	
518.67	
59	2.99

TOTAL TAXES DUE

\$2,567.32

Apply For Third Party Notification By: 12/15/2017

Taxes paid by _____CA CH

CHECK BOX [] AND RETURN ENTIRE BILL FOR RECEIPT

Bill No. 001314 2017 TOWN & COUNTY TAXES 044200 22.002-3-4.36 RECEIVER'S STUB Town of: Freedom Pay By: 01/31/2017 Bank Code 017 0.00 2,567,32 2,567.32 School: Yorkshire/pioneer 02/28/2017 25.67 2,567.32 2,592.99 Property Address: 10297 Maple Grove Rd TOTAL TAXES DUE 03/31/2017 51.35 2,567.32 2,618.67 \$2,567.32

Wylie Raymond C Scott Christina M 10297 Maple Grove Rd Delevan, NY 14042



* For Fiscal Year 01/01/2017 to 12/31/2017

* Warrant Date 01/01/2017

Bill No. Sequence No.

001315

Page No. 1 of 1

1338

MAKE CHECKS PAYABLE TO:

Freedom Tax Collector 1188 Eagle Street POB 89 Sandusky, NY 14133

716-492-0961 ext 1

TO PAY IN PERSON

1188 Eagle St Mon 9:00AM-1PM Wed noon-3PM (Jan only) Thurs 12-3PM (Jan only) & 6-8

Fri 9:00AM-1PM Sat 9:00AM - Noon

Wypij Michael F Wypij Anthony Patti Wostaszczyk PO Box 68

Yorkshire, NY 14173

PROPERTY TAXPAYER'S BILL OF RIGHTS

SWIS S/B/L ADDRESS & LEGAL DESCRIPTION & CK DIGIT

14.019-1-3 044200

Address: 10664 Crystal Lake Rd

Town of: Freedom

School: Yorkshire/pioneer

NYS Tax & Finance School District Code:

78,800

100.00

78,800

210 - 1 Family Res Roll Sect. 1 **Parcel Dimensions:** 75.00 X 220.00

Account No.

Bank Code

CNTY 21,300,484

TOWN 92,000

Estimated State Aid:

The Total Assessed Value of this property is: The Uniform Percentage of Value used to establish assessments in your municipality was:

The assessor estimates the Full Market Value of this property as of July 1, 2015 was:

If you feel your assessment is too high, you have the right to seek a reduction in the future. For further information, please talk to your assessor or go to www.cattco.org/real_property. Please note that the period for filing complaints on the above assessment has passed.

For more information, call your assessor at 716/492-0961

Value Tax Purpose Full Value Estimate Value Exemption Exemption Tax Purpose Full Value Estimate

PROPERTY TAXE	<u>S</u>		% Change From	Taxable Assessed Value or Units	Rates per \$1000	
Taxing Purpose		Total Tax Levy	Prior Year		or per Unit	Tax Amount
County Tax - 2017		54,596,538	2.2	78,800.00	12.854959	1,012.97
Town Tax - 2017		486,474	0.5	78,800.00	4.152014	327.18
Famersville Fire	TOTAL	18,920	-6.8	78,800.00	.922197	72.67
If 65 or over, and this is your primary residence, you may be						
eligible for a Sr. Citiz	zen exemption.	You must apply by 3/1.				

Property description(s): 19 06 03

PENALTY SCHEDULE	renaity/interest	Amount	10tai Due
Due By: 01/31/2017	0.00	1,412.82	1,412.82
02/28/2017	14.13	1,412.82	1,426.95
03/31/2017	28.26	1,412.82	1,441.08

TOTAL TAXES DUE

\$1,412.82

Apply For Third Party Notification By: 12/15/2017

CHECK BOX [] AND RETURN ENTIRE BILL FOR RECEIPT

Bill No. 001315 2017 TOWN & COUNTY TAXES 044200 RECEIVER'S STUB 14.019-1-3 Town of: Freedom Pay By: 01/31/2017 **Bank Code** 0.00 1.412.82 1,412.82 School: Yorkshire/pioneer 02/28/2017 14.13 1,412.82 1,426.95 Property Address: 10664 Crystal Lake Rd TOTAL TAXES DUE 03/31/2017 28.26 1,412.82 1,441.08 \$1,412.82

Wypij Michael F Wypij Anthony Patti Wostaszczyk PO Box 68 Yorkshire, NY 14173



* For Fiscal Year 01/01/2017 to 12/31/2017

* Warrant Date 01/01/2017

Bill No. Sequence No.

001316

Page No.

1339 1 of 1

MAKE CHECKS PAYABLE TO:

Freedom Tax Collector 1188 Eagle Street POB 89 Sandusky, NY 14133

716-492-0961 ext 1

TO PAY IN PERSON

1188 Eagle St Mon 9:00AM-1PM Wed noon-3PM (Jan only) Thurs 12-3PM (Jan only) & 6-8

Fri 9:00AM-1PM Sat 9:00AM - Noon

Yakam Denny L

11039 Marble Springs Rd Delevan, NY 14042

SWIS S/B/L ADDRESS & LEGAL DESCRIPTION & CK DIGIT

13.004-1-1.2 044200

Address: 11039 Marble Springs Rd

Town of: Freedom

School: Yorkshire/pioneer

NYS Tax & Finance School District Code:

110,000

100.00

110,000

240 - Rural res Roll Sect. 1

10.00

Parcel Acreage:

Account No.

Bank Code

Estimated State Aid:

CNTY 21,300,484 TOWN 92,000

PROPERTY TAXPAYER'S BILL OF RIGHTS The Total Assessed Value of this property is:

The Uniform Percentage of Value used to establish assessments in your municipality was: The assessor estimates the Full Market Value of this property as of July 1, 2015 was:

If you feel your assessment is too high, you have the right to seek a reduction in the future. For further information, please talk to your assessor or go to www.cattco.org/real_property. Please note that the period for filing complaints

on the above assessment has passed.

For more information, call your assessor at 716/492-0961

Value Tax Purpose Full Value Estimate Value Exemption Exemption Tax Purpose Full Value Estimate

PROPERTY TAX Taxing Purpose	<u>ES</u>	Total Tax Levy	% Change From <u>Prior Year</u>	Taxable Assessed Value or Units	Rates per \$1000 or per Unit	Tax Amount
County Tax - 2017		54,596,538	2.2	110,000.00	12.854959	1,414.05
Town Tax - 2017		486,474	0.5	110,000.00	4.152014	456.72
Delevan Fire	TOTAL	10,000	0.0	110,000.00	.422232	46.45
If 65 or over, and this is your primary residence, you may be						
eligible for a Sr. Ci	tizen exemption	You must apply by 3/1.				

Property description(s): 27 07 04

CHEDULE P	enaity/interest	<u>Amount</u>	1 otal Due
31/2017	0.00	1,917.22	1,917.22
28/2017	19.17	1,917.22	1,936.39
31/2017	38.34	1,917.22	1,955.56
	CHEDULE <u>P</u> 31/2017 28/2017 31/2017	0.00 0.00 0.17 0.17 0.17	31/2017 0.00 1,917.22 28/2017 19.17 1,917.22

TOTAL TAXES DUE

\$1,917.22

Apply For Third Party Notification By: 12/15/2017

CHECK BOX [] AND RETURN ENTIRE BILL FOR RECEIPT

Bill No. 001316 2017 TOWN & COUNTY TAXES 044200 13.004-1-1.2 RECEIVER'S STUB Freedom Town of: Pay By: 01/31/2017 **Bank Code** 0.00 1.917.22 1.917.22 School: Yorkshire/pioneer 02/28/2017 19.17 1,917.22 1,936.39 Property Address: TOTAL TAXES DUE 11039 Marble Springs Rd 03/31/2017 38.34 1,917.22 1,955.56 \$1,917.22

Yakam Denny L 11039 Marble Springs Rd Delevan, NY 14042



* For Fiscal Year 01/01/2017 to 12/31/2017

* Warrant Date 01/01/2017

Bill No. Sequence No. Page No.

5.80

001317 1340

1 of 1

MAKE CHECKS PAYABLE TO:

Freedom Tax Collector 1188 Eagle Street POB 89 Sandusky, NY 14133

716-492-0961 ext 1

TO PAY IN PERSON

1188 Eagle St Mon 9:00AM-1PM Wed noon-3PM (Jan only) Thurs 12-3PM (Jan only) & 6-8 Fri 9:00AM-1PM

Sat 9:00AM - Noon

Yoder Andrew D Kossin Debra M 11756 Bixby Hill Rd Arcade, NY 14009

SWIS S/B/L ADDRESS & LEGAL DESCRIPTION & CK DIGIT

5.004-1-11.10 044200

Address: 11756 Bixby Hill Rd

Town of: Freedom

School: Yorkshire/pioneer

NYS Tax & Finance School District Code:

100.500

100.00

100.500

210 - 1 Family Res Roll Sect. 1

Parcel Acreage: Account No.

Bank Code

Estimated State Aid:

CNTY 21,300,484

TOWN 92,000

PROPERTY TAXPAYER'S BILL OF RIGHTS

The Total Assessed Value of this property is:

The Uniform Percentage of Value used to establish assessments in your municipality was: The assessor estimates the Full Market Value of this property as of July 1, 2015 was:

If you feel your assessment is too high, you have the right to seek a reduction in the future. For further information, please talk to your assessor or go to www.cattco.org/real_property. Please note that the period for filing complaints

on the above assessment has passed.

For more information, call your assessor at 716/492-0961

Value Tax Purpose Full Value Estimate Value Exemption Exemption Tax Purpose Full Value Estimate

PROPERTY TAX Taxing Purpose	ŒS	Total Tax Levy	% Change From <u>Prior Year</u>	Taxable Assessed Value or Units	Rates per \$1000 or per Unit	Tax Amount
County Tax - 2017		54,596,538	2.2	100,500.00	12.854959	1,291.92
Town Tax - 2017		486,474	0.5	100,500.00	4.152014	417.28
Arcade Fire	TOTAL	45,669	-13.8	100,500.00	.542396	54.51
If 65 or over, and the	his is your prima	ry residence, you may be				
eligible for a Sr. Ci	tizen exemption	You must apply by 3/1				

Property description(s): 23/24 06 04

495.00

PENALTY SCHEDULE	Penalty/Interest	<u>Amount</u>	Total Due
Due By: 01/31/2017	0.00	1,763.71	1,763.71
02/28/2017	17.64	1,763.71	1,781.35
03/31/2017	35.27	1,763.71	1,798.98

TOTAL TAXES DUE

\$1,763.71

Apply For Third Party Notification By: 12/15/2017

11756 Bixby Hill Rd

CHECK BOX [] AND RETURN ENTIRE BILL FOR RECEIPT

2017 TOWN & COUNTY TAXES RECEIVER'S STUB Town of: Freedom School: Yorkshire/pioneer

Pay By: 01/31/2017 0.00 1.763.71 02/28/2017 17.64 1,763.71 03/31/2017 35.27 1,763.71

1.763.71 1,781.35 1,798.98

Bill No. 001317 044200 5.004-1-11.10

Bank Code

TOTAL TAXES DUE

\$1,763.71

Yoder Andrew D Kossin Debra M 11756 Bixby Hill Rd Arcade, NY 14009

Property Address:



* For Fiscal Year 01/01/2017 to 12/31/2017

* Warrant Date 01/01/2017

Bill No. Sequence No.

Page No.

001318

1341 1 of 1

MAKE CHECKS PAYABLE TO:

Freedom Tax Collector 1188 Eagle Street POB 89 Sandusky, NY 14133

716-492-0961 ext 1

TO PAY IN PERSON

Sat 9:00AM - Noon

1188 Eagle St Mon 9:00AM-1PM Wed noon-3PM (Jan only) Thurs 12-3PM (Jan only) & 6-8 Fri 9:00AM-1PM

Young Valerie J Young Patricia PO Box 124 Sandusky, NY 14133

SWIS S/B/L ADDRESS & LEGAL DESCRIPTION & CK DIGIT

14.005-1-7 044200 Address: 1502 Cheney Rd Town of: Freedom

School: Yorkshire/pioneer

NYS Tax & Finance School District Code:

15,800

270 - Mfg housing Roll Sect. 1 **Parcel Dimensions:** 75.00 X 120.80

Account No.

Bank Code

Estimated State Aid:

CNTY 21,300,484

TOWN 92,000

PROPERTY TAXPAYER'S BILL OF RIGHTS

The Total Assessed Value of this property is:

The Uniform Percentage of Value used to establish assessments in your municipality was: 100.00 The assessor estimates the Full Market Value of this property as of July 1, 2015 was: 15.800

If you feel your assessment is too high, you have the right to seek a reduction in the future. For further information, please talk to your assessor or go to www.cattco.org/real_property. Please note that the period for filing complaints

on the above assessment has passed.

For more information, call your assessor at 716/492-0961

Exemption	<u>Value</u> <u>Tax Purpose</u>	Full Value Estimate	<u>Exemption</u>	<u>Value</u> <u>Tax Purpose</u>	Full Value Estimate
Aged C/t	7,900 COUNTY	7,900	Aged C/t	7,900 TOWN	7,900

PROPERTY TAXE	E <u>S</u>		% Change From	Taxable Assessed Value or Units	Rates per \$1000	
Taxing Purpose		Total Tax Levy	Prior Year		or per Unit	Tax Amount
County Tax - 2017		54,596,538	2.2	7,900.00	12.854959	101.55
Town Tax - 2017		486,474	0.5	7,900.00	4.152014	32.80
Arcade Fire	TOTAL	45,669	-13.8	15,800.00	.542396	8.57
Light	TOTAL	2,500	0.0	15,800.00	.249813	3.95
If 65 or over, and this is your primary residence, you may be						
eligible for a Sr. Citizen exemption. You must apply by 3/1.						

Property description(s): 38 06 03

PENALTY SCHEDULE	renaity/interest	Amount	Total Due	TOI
Due By: 01/31/2017	0.00	146.87	146.87	TOT
02/28/2017	1.47	146.87	148.34	
03/31/2017	2.94	146.87	149.81	
0-1-01-01				

TAL TAXES DUE \$146.87

Apply For Third Party Notification By: 12/15/2017

CHECK BOX [] AND RETURN ENTIRE BILL FOR RECEIPT

Bill No. 001318 2017 TOWN & COUNTY TAXES RECEIVER'S STUB 044200 14.005-1-7 Town of: Freedom Pay By: 01/31/2017 **Bank Code** 0.00 146.87 146.87 School: Yorkshire/pioneer 02/28/2017 1.47 146.87 148.34 Property Address: TOTAL TAXES DUE 1502 Cheney Rd 03/31/2017 2.94 149.81 146.87 \$146.87

Young Valerie J Young Patricia PO Box 124 Sandusky, NY 14133



* For Fiscal Year 01/01/2017 to 12/31/2017

* Warrant Date 01/01/2017

Bill No. Sequence No. Page No.

001319 1342

1 of 1

MAKE CHECKS PAYABLE TO:

Freedom Tax Collector 1188 Eagle Street POB 89 Sandusky, NY 14133

716-492-0961 ext 1

TO PAY IN PERSON

1188 Eagle St Mon 9:00AM-1PM Wed noon-3PM (Jan only) Thurs 12-3PM (Jan only) & 6-8

Fri 9:00AM-1PM Sat 9:00AM - Noon

Zdrojewski Frank Zdrojewski Judith 1812 Edmunds Rd Freedom, NY 14065

SWIS S/B/L ADDRESS & LEGAL DESCRIPTION & CK DIGIT

13.004-1-6.8 044200

Address: 1812 Edmunds Rd

Town of: Freedom

Yorkshire/pioneer School:

NYS Tax & Finance School District Code:

270 - Mfg housing Roll Sect. 1 100.00 X 425.00

Parcel Dimensions:

Account No.

Bank Code

Estimated State Aid:

CNTY 21,300,484

19,200

100.00

19,200

TOWN 92,000

PROPERTY TAXPAYER'S BILL OF RIGHTS The Total Assessed Value of this property is:

The Uniform Percentage of Value used to establish assessments in your municipality was:

The assessor estimates the Full Market Value of this property as of July 1, 2015 was:

If you feel your assessment is too high, you have the right to seek a reduction in the future. For further information, please talk to your assessor or go to www.cattco.org/real_property. Please note that the period for filing complaints on the above assessment has passed.

For more information, call your assessor at 716/492-0961

Value Tax Purpose Full Value Estimate Value Exemption Exemption Tax Purpose Full Value Estimate

PROPERTY TAXES	<u>S</u>		% Change From	Taxable Assessed Value or Units	Rates per \$1000		
Taxing Purpose		Total Tax Levy	Prior Year		or per Unit	Tax Amount	
County Tax - 2017		54,596,538	2.2	19,200.00	12.854959	246.82	
Town Tax - 2017		486,474	0.5	19,200.00	4.152014	79.72	
Arcade Fire	TOTAL	45,669	-13.8	19,200.00	.542396	10.41	
If 65 or over, and this is your primary residence, you may be							
eligible for a Sr. Citizen exemption. You must apply by 3/1.							

Property description(s): 12 06 04

PENALTY SCHEDULE	Penaity/Interest	<u>Amount</u>	Total Due
Due By: 01/31/2017	0.00	336.95	336.95
02/28/2017	3.37	336.95	340.32
03/31/2017	6.74	336.95	343.69

TOTAL TAXES DUE

\$336.95

Apply For Third Party Notification By: 12/15/2017

CHECK BOX [] AND RETURN ENTIRE BILL FOR RECEIPT

Bill No. 001319 2017 TOWN & COUNTY TAXES 044200 13.004-1-6.8 RECEIVER'S STUB Town of: Freedom Pay By: 01/31/2017 **Bank Code** 0.00 336.95 336.95 School: Yorkshire/pioneer 02/28/2017 3.37 336.95 340.32 Property Address: 1812 Edmunds Rd TOTAL TAXES DUE 03/31/2017 6.74 336.95 343.69 \$336.95

Zdrojewski Frank Zdrojewski Judith 1812 Edmunds Rd Freedom, NY 14065



* For Fiscal Year 01/01/2017 to 12/31/2017

* Warrant Date 01/01/2017

Bill No. Sequence No.

001320 1343

Page No. 1 of 1

MAKE CHECKS PAYABLE TO:

Freedom Tax Collector 1188 Eagle Street POB 89 Sandusky, NY 14133

716-492-0961 ext 1

TO PAY IN PERSON

1188 Eagle St Mon 9:00AM-1PM Wed noon-3PM (Jan only) Thurs 12-3PM (Jan only) & 6-8

Fri 9:00AM-1PM Sat 9:00AM - Noon

Zdrojewski Henrietta F PO Box 104

Sandusky, NY 14133

SWIS S/B/L ADDRESS & LEGAL DESCRIPTION & CK DIGIT

14.005-1-45.2 044200 Address: 1358 Eagle St Town of: Freedom

School: Yorkshire/pioneer

NYS Tax & Finance School District Code:

61.500

100.00

210 - 1 Family Res Roll Sect. 1 **Parcel Dimensions:** 112.00 X 142.00

Account No.

Bank Code

Estimated State Aid:

CNTY 21,300,484

TOWN 92,000

PROPERTY TAXPAYER'S BILL OF RIGHTS

The Total Assessed Value of this property is:

The Uniform Percentage of Value used to establish assessments in your municipality was: The assessor estimates the Full Market Value of this property as of July 1, 2015 was:

61.500 If you feel your assessment is too high, you have the right to seek a reduction in the future. For further information, please talk to your assessor or go to www.cattco.org/real_property. Please note that the period for filing complaints

on the above assessment has passed.

Exemption	<u>Value</u> <u>Tax Purpose</u>	Full Value Estimate	<u>Exemption</u>	Value	Tax Purpose	Full Value Estimate
Aged C/t	24,600 COUNTY	24,600	Aged C/t	24,600) TOWN	24,600

PROPERTY TAX	KES		% Change From	Taxable Assessed Value or Units	Rates per \$1000		
Taxing Purpose		Total Tax Levy	Prior Year	Tunusci i zisesseu Vuitue or einius	or per Unit	Tax Amount	
County Tax - 2017	,	54,596,538	2.2	36,900.00	12.854959	474.35	
Town Tax - 2017		486,474	0.5	36,900.00	4.152014	153.21	
Arcade Fire	TOTAL	45,669	-13.8	61,500.00	.542396	33.36	
Light	TOTAL	2,500	0.0	61,500.00	.249813	15.36	
If 65 or over, and this is your primary residence, you may be							
eligible for a Sr. Citizen exemption. You must apply by 3/1.							
For more information, call your assessor at 716/492-0961							

Property description(s): 38 06 03

PENALTY SCHEDULE	Penalty/Interest	<u>Amount</u>	Total Due	,
Due By: 01/31/2017	0.00	676.28	676.28	
02/28/2017	6.76	676.28	683.04	
03/31/2017	13.53	676.28	689.81	

TOTAL TAXES DUE

\$676.28

Apply For Third Party Notification By: 12/15/2017

CHECK BOX [] AND RETURN ENTIRE BILL FOR RECEIPT

Bill No. 001320 2017 TOWN & COUNTY TAXES 044200 14.005-1-45.2 RECEIVER'S STUB Freedom Town of: Pay By: 01/31/2017 **Bank Code** 0.00 676.28 676.28 School: Yorkshire/pioneer 02/28/2017 6.76 676.28 683.04 Property Address: TOTAL TAXES DUE 1358 Eagle St 03/31/2017 676.28 689.81 13.53 \$676.28

Zdrojewski Henrietta F PO Box 104 Sandusky, NY 14133



* For Fiscal Year 01/01/2017 to 12/31/2017

* Warrant Date 01/01/2017

Bill No. Sequence No. Page No.

50.62

001321 1344

1 of 1

SWIS S/B/L ADDRESS & LEGAL DESCRIPTION & CK DIGIT

MAKE CHECKS PAYABLE TO:

Freedom Tax Collector 1188 Eagle Street POB 89 Sandusky, NY 14133

716-492-0961 ext 1

TO PAY IN PERSON

1188 Eagle St Mon 9:00AM-1PM Wed noon-3PM (Jan only) Thurs 12-3PM (Jan only) & 6-8

Fri 9:00AM-1PM Sat 9:00AM - Noon

Ziegler Florence M 614 W Main St Rr 1 Arcade, NY 14009

044200 5.004-1-1 Address: Bixby Hill Rd

Town of: Freedom

School: Yorkshire/pioneer

NYS Tax & Finance School District Code:

48,000

100.00

48,000

105 - Vac farmland Roll Sect. 1

Parcel Acreage: Account No.

Bank Code

Estimated State Aid:

CNTY 21,300,484

TOWN 92,000

PROPERTY TAXPAYER'S BILL OF RIGHTS

The Total Assessed Value of this property is:

The Uniform Percentage of Value used to establish assessments in your municipality was:

The assessor estimates the Full Market Value of this property as of July 1, 2015 was:

If you feel your assessment is too high, you have the right to seek a reduction in the future. For further information, please talk to your assessor or go to www.cattco.org/real_property. Please note that the period for filing complaints on the above assessment has passed.

Value Tax Purpose Full Value Estimate Value Exemption Exemption Tax Purpose Full Value Estimate

PROPERTY TAXES		% Change From	Taxable Assessed Value or Units	Rates per \$1000			
Taxing Purpose	Total Tax Levy	Prior Year		or per Unit	Tax Amount		
County Tax - 2017	54,596,538	2.2	48,000.00	12.854959	617.04		
Town Tax - 2017	486,474	0.5	48,000.00	4.152014	199.30		
Arcade Fire TOTAL	45,669	-13.8	48,000.00	.542396	26.04		
If 65 or over, and this is your primary residence, you may be							
eligible for a Sr. Citizen exemption. You must apply by 3/1.							
For more information, call your a	ssessor at 716/492-0961						

Property description(s): 30 06 04

PENALTY SCHEDULE	Penaity/Interest	<u>Amount</u>	Total Due
Due By: 01/31/2017	0.00	842.38	842.38
02/28/2017	8.42	842.38	850.80
03/31/2017	16.85	842.38	859.23

TOTAL TAXES DUE

16.85

\$842.38

001321

\$842.38

5.004-1-1

Apply For Third Party Notification By: 12/15/2017

859.23

CHECK BOX [] AND RETURN ENTIRE BILL FOR RECEIPT

Bill No. 2017 TOWN & COUNTY TAXES RECEIVER'S STUB 044200 Town of: Freedom Pay By: 01/31/2017 **Bank Code** 0.00 842.38 842.38 School: Yorkshire/pioneer 02/28/2017 8.42 842.38 850.80 Property Address: Bixby Hill Rd TOTAL TAXES DUE

03/31/2017

Ziegler Florence M 614 W Main St Rr 1 Arcade, NY 14009

842.38

* For Fiscal Year 01/01/2017 to 12/31/2017

* Warrant Date 01/01/2017

Bill No. Sequence No.

28.35

001322 1345

Page No. 1 of 1

MAKE CHECKS PAYABLE TO:

Freedom Tax Collector 1188 Eagle Street POB 89 Sandusky, NY 14133

716-492-0961 ext 1

TO PAY IN PERSON

1188 Eagle St Mon 9:00AM-1PM Wed noon-3PM (Jan only) Thurs 12-3PM (Jan only) & 6-8 Fri 9:00AM-1PM

Sat 9:00AM - Noon

Zielenieski Farms, Inc. 7722 Hiram Rd Arcade, NY 14009

SWIS S/B/L ADDRESS & LEGAL DESCRIPTION & CK DIGIT

6.003-5-16.1 044200 Address: Eagle St Town of: Freedom

School: Yorkshire/pioneer

NYS Tax & Finance School District Code:

68,800

100.00

68,800

260 - Seasonal res Roll Sect. 1

Parcel Acreage:

Account No. 0125

Estimated State Aid:

Bank Code

CNTY 21,300,484

TOWN 92,000

PROPERTY TAXPAYER'S BILL OF RIGHTS

The Total Assessed Value of this property is:

The Uniform Percentage of Value used to establish assessments in your municipality was: The assessor estimates the Full Market Value of this property as of July 1, 2015 was:

If you feel your assessment is too high, you have the right to seek a reduction in the future. For further information, please talk to your assessor or go to www.cattco.org/real_property. Please note that the period for filing complaints on the above assessment has passed.

For more information, call your assessor at 716/492-0961

Value Tax Purpose Full Value Estimate Value Exemption Exemption Tax Purpose Full Value Estimate Ag Distout 14,000 CO/TOWN/SCH 14,000

PROPERTY TAXE	E <u>S</u>		% Change From	Taxable Assessed Value or Units	Rates per \$1000				
Taxing Purpose		Total Tax Levy	Prior Year	Tunuse Tablessed Value of Chills	or per Unit	Tax Amount			
County Tax - 2017		54,596,538	2.2	54,800.00	12.854959	704.45			
Town Tax - 2017		486,474	0.5	54,800.00	4.152014	227.53			
Arcade Fire	TOTAL	45,669	-13.8	68,800.00	.542396	37.32			
If 65 or over, and this is your primary residence, you may be									
eligible for a Sr. Citi	eligible for a Sr. Citizen exemption. You must apply by 3/1.								

MAY BE SUBJECT TO PAYMENT UNDER AG DIST LAW UNTIL 2023

Property description(s): 31 06 03

Penaity/Interest	Amount	<u> 1 otai Due</u>
0.00	969.30	969.30
9.69	969.30	978.99
19.39	969.30	988.69
	0.00 9.69	0.00 969.30 9.69 969.30

TOTAL TAXES DUE

19.39

\$969.30

001322

\$969.30

Apply For Third Party Notification By: 12/15/2017

988.69

CHECK BOX [] AND RETURN ENTIRE BILL FOR RECEIPT

Bill No. 2017 TOWN & COUNTY TAXES 044200 6.003-5-16.1 RECEIVER'S STUB Town of: Freedom Pay By: 01/31/2017 **Bank Code** 0.00 969.30 969.30 School: Yorkshire/pioneer 02/28/2017 9.69 969.30 978.99 Property Address: TOTAL TAXES DUE Eagle St

03/31/2017

Zielenieski Farms, Inc. 7722 Hiram Rd Arcade, NY 14009

969.30

* For Fiscal Year 01/01/2017 to 12/31/2017

* Warrant Date 01/01/2017

Bill No. Sequence No.

001323

Page No. 1 of 1

1346

MAKE CHECKS PAYABLE TO:

Freedom Tax Collector 1188 Eagle Street POB 89 Sandusky, NY 14133

716-492-0961 ext 1

TO PAY IN PERSON

1188 Eagle St Mon 9:00AM-1PM Wed noon-3PM (Jan only) Thurs 12-3PM (Jan only) & 6-8 Fri 9:00AM-1PM

Sat 9:00AM - Noon

Zimmer Martin E Kelly Christine M 11942 Sparks Rd Arcade, NY 14009

SWIS S/B/L ADDRESS & LEGAL DESCRIPTION & CK DIGIT

6.003-3-1.2 044200 Address: 11942 Sparks Rd

Town of: Freedom

School: Yorkshire/pioneer

NYS Tax & Finance School District Code:

210 - 1 Family Res Roll Sect. 1 Parcel Acreage: 1.90

139,600

100.00

139,600

Account No. 0902 **Bank Code** 017

Estimated State Aid:

CNTY 21,300,484

TOWN 92,000

PROPERTY TAXPAYER'S BILL OF RIGHTS

The Total Assessed Value of this property is:

For more information, call your assessor at 716/492-0961

The Uniform Percentage of Value used to establish assessments in your municipality was: The assessor estimates the Full Market Value of this property as of July 1, 2015 was:

If you feel your assessment is too high, you have the right to seek a reduction in the future. For further information, please talk to your assessor or go to www.cattco.org/real_property. Please note that the period for filing complaints on the above assessment has passed.

Value Tax Purpose Full Value Estimate Exemption

Value Exemption Tax Purpose Full Value Estimate

PROPERTY TAX	ŒS.		% Change From	Taxable Assessed Value or Units	Rates per \$1000			
Taxing Purpose		Total Tax Levy	Prior Year		<u>or per Unit</u>	Tax Amount		
County Tax - 2017	,	54,596,538	2.2	139,600.00	12.854959	1,794.55		
Town Tax - 2017		486,474	0.5	139,600.00	4.152014	579.62		
Arcade Fire	TOTAL	45,669	-13.8	139,600.00	.542396	75.72		
If 65 or over, and this is your primary residence, you may be								
eligible for a Sr. Ci	eligible for a Sr. Citizen exemption. You must apply by 3/1.							

Property description(s): 40 06 03

Penaity/Interest	Amount	<u> 1 otai Due</u>
0.00	2,449.89	2,449.89
24.50	2,449.89	2,474.39
49.00	2,449.89	2,498.89
	0.00 24.50	0.00 2,449.89 24.50 2,449.89

TOTAL TAXES DUE

\$2,449.89

Apply For Third Party Notification By: 12/15/2017

CHECK BOX [] AND RETURN ENTIRE BILL FOR RECEIPT

Bill No. 001323 2017 TOWN & COUNTY TAXES 044200 RECEIVER'S STUB 6.003-3-1.2 Town of: Freedom Pay By: 01/31/2017 Bank Code 017 0.00 2,449.89 2,449.89 School: Yorkshire/pioneer 02/28/2017 24.50 2,449.89 2,474.39 Property Address: TOTAL TAXES DUE 11942 Sparks Rd 03/31/2017 49.00 2,449.89 2,498.89 \$2,449.89

Zimmer Martin E Kelly Christine M 11942 Sparks Rd Arcade, NY 14009



* For Fiscal Year 01/01/2017 to 12/31/2017

* Warrant Date 01/01/2017

Bill No. Sequence No.

1.63

001324

Page No.

1347 1 of 1

MAKE CHECKS PAYABLE TO:

Freedom Tax Collector 1188 Eagle Street POB 89 Sandusky, NY 14133

716-492-0961 ext 1

TO PAY IN PERSON

Sat 9:00AM - Noon

1188 Eagle St Mon 9:00AM-1PM Wed noon-3PM (Jan only) Thurs 12-3PM (Jan only) & 6-8 Fri 9:00AM-1PM

Zimmer Philip W 10626 Maple Grove Rd

SWIS S/B/L ADDRESS & LEGAL DESCRIPTION & CK DIGIT

14.003-1-23 044200

Address: 10626 Maple Grove Rd

Town of: Freedom

School: Yorkshire/pioneer

NYS Tax & Finance School District Code:

210 - 1 Family Res Roll Sect. 1

Parcel Acreage: Account No.

Bank Code

CNTY 21,300,484 **Estimated State Aid:**

158,000

100.00

158,000

TOWN 92,000

PROPERTY TAXPAYER'S BILL OF RIGHTS

Freedom, NY 14065

The Total Assessed Value of this property is:

The Uniform Percentage of Value used to establish assessments in your municipality was:

The assessor estimates the Full Market Value of this property as of July 1, 2015 was:

If you feel your assessment is too high, you have the right to seek a reduction in the future. For further information, please talk to your assessor or go to www.cattco.org/real_property. Please note that the period for filing complaints

on the above assessment has passed.

Value Tax Purpose Full Value Estimate Value Exemption Exemption Tax Purpose Full Value Estimate

PROPERTY TAXI Taxing Purpose	<u>ES</u>	Total Tax Levy	% Change From <u>Prior Year</u>	Taxable Assessed Value or Units	Rates per \$1000 or per Unit	Tax Amount
County Tax - 2017		54,596,538	2.2	158,000.00	12.854959	2,031.08
Town Tax - 2017		486,474	0.5	158,000.00	4.152014	656.02
Arcade Fire	TOTAL	45,669	-13.8	158,000.00	.542396	85.70
If 65 or over, and this is your primary residence, you may be						

eligible for a Sr. Citizen exemption. You must apply by 3/1. For more information, call your assessor at 716/492-0961

Property description(s): 35 06 03

Penaity/Interest	<u>Amount</u>	<u> 1 otai Due</u>
0.00	2,772.80	2,772.80
27.73	2,772.80	2,800.53
55.46	2,772.80	2,828.26
	0.00 27.73	0.00 2,772.80 27.73 2,772.80

TOTAL TAXES DUE

\$2,772.80

Apply For Third Party Notification By: 12/15/2017

CHECK BOX [] AND RETURN ENTIRE BILL FOR RECEIPT

2017 TOWN & COUNTY TAXES RECEIVER'S STUB

Pay By: 01/31/2017 0.00

02/28/2017 03/31/2017 2,772.80 2,772.80 2.772.80

27.73

55.46

2,772.80

2,800.53

2,828.26

001324 044200 14.003-1-23

Bank Code

Bill No.

TOTAL TAXES DUE

\$2,772.80

Zimmer Philip W 10626 Maple Grove Rd Freedom, NY 14065

Freedom

Yorkshire/pioneer

10626 Maple Grove Rd

Town of:

School:

Property Address:



* For Fiscal Year 01/01/2017 to 12/31/2017

* Warrant Date 01/01/2017

Bill No. Sequence No. Page No.

001325 1348

1 of 1

MAKE CHECKS PAYABLE TO:

Freedom Tax Collector 1188 Eagle Street POB 89 Sandusky, NY 14133

716-492-0961 ext 1

TO PAY IN PERSON 1188 Eagle St Mon 9:00AM-1PM Wed noon-3PM (Jan only) Thurs 12-3PM (Jan only) & 6-8

Fri 9:00AM-1PM Sat 9:00AM - Noon

Zimpfer Elmer E Zimpfer Gail J

10815 E County Line Rd Freedom, NY 14065-9754

SWIS S/B/L ADDRESS & LEGAL DESCRIPTION & CK DIGIT

14.004-1-15.2 044200

Address: 10815 E County Line/ Tower Rd

Town of: Freedom

School: Yorkshire/pioneer

NYS Tax & Finance School District Code:

22,400

100.00

22,400

270 - Mfg housing Roll Sect. 1

Parcel Acreage: 4.85

Account No.

Estimated State Aid:

Bank Code

CNTY 21,300,484

TOWN 92,000

PROPERTY TAXPAYER'S BILL OF RIGHTS

The Total Assessed Value of this property is:

The Uniform Percentage of Value used to establish assessments in your municipality was: The assessor estimates the Full Market Value of this property as of July 1, 2015 was:

If you feel your assessment is too high, you have the right to seek a reduction in the future. For further information, please talk to your assessor or go to www.cattco.org/real_property. Please note that the period for filing complaints on the above assessment has passed.

<u>Exemption</u>	<u>Value</u> <u>Tax Purpose</u>	Full Value Estimate	<u>Exemption</u>	Value <u>Tax Purpose</u>	Full Value Estimate
Aged C/t	11,200 COUNTY	11,200	Aged C/t	11,200 TOWN	11,200

PROPERTY TAXI Taxing Purpose	<u>ES</u>	Total Tax Levy	% Change From <u>Prior Year</u>	Taxable Assessed Value or Units	Rates per \$1000 or per Unit	Tax Amount
County Tax - 2017		54.596.538	2.2	11.200.00	12.854959	143.98
•		- ,		,		
Town Tax - 2017		486,474	0.5	11,200.00	4.152014	46.50
Arcade Fire	TOTAL	45,669	-13.8	22,400.00	.542396	12.15
If 65 or over, and the	If 65 or over, and this is your primary residence, you may be					
eligible for a Sr. Citizen exemption. You must apply by 3/1.						
For more informatio	n, call your asse	essor at 716/492-0961				

Property description(s): 04 06 03

PENALTY SCHEDULE	renaity/interest	Amount	1 otai Due
Due By: 01/31/2017	0.00	202.63	202.63
02/28/2017	2.03	202.63	204.66
03/31/2017	4.05	202.63	206.68

TOTAL TAXES DUE

\$202.63

\$202.63

Apply For Third Party Notification By: 12/15/2017

CHECK BOX [] AND RETURN ENTIRE BILL FOR RECEIPT

Bill No. 001325 2017 TOWN & COUNTY TAXES 044200 14.004-1-15.2 RECEIVER'S STUB Town of: Freedom Pay By: 01/31/2017 **Bank Code** 0.00 202.63 202.63 School: Yorkshire/pioneer 02/28/2017 2.03 202.63 204.66 Property Address: 10815 E County Line/ Tower Rd TOTAL TAXES DUE 03/31/2017 206.68 4.05 202.63

Zimpfer Elmer E Zimpfer Gail J 10815 E County Line Rd Freedom, NY 14065-9754



* For Fiscal Year 01/01/2017 to 12/31/2017

* Warrant Date 01/01/2017

Bill No. Sequence No.

1.75

001326

Page No.

1349 1 of 1

MAKE CHECKS PAYABLE TO:

Freedom Tax Collector 1188 Eagle Street POB 89 Sandusky, NY 14133

716-492-0961 ext 1

TO PAY IN PERSON

Sat 9:00AM - Noon

1188 Eagle St Mon 9:00AM-1PM Wed noon-3PM (Jan only) Thurs 12-3PM (Jan only) & 6-8 Fri 9:00AM-1PM

Zink Daniel R Zink Karen L 10258 Galen Hill Rd Freedom, NY 14065

SWIS S/B/L ADDRESS & LEGAL DESCRIPTION & CK DIGIT

23.001-1-9.2 044200

Address: 10258 Galen Hill Rd

Town of: Freedom

School: Yorkshire/pioneer

NYS Tax & Finance School District Code:

210 - 1 Family Res Roll Sect. 1

Parcel Acreage:

Account No.

Bank Code

CNTY 21,300,484 **Estimated State Aid:**

16,000

100.00

16,000

TOWN 92,000

PROPERTY TAXPAYER'S BILL OF RIGHTS

The Total Assessed Value of this property is:

The Uniform Percentage of Value used to establish assessments in your municipality was:

The assessor estimates the Full Market Value of this property as of July 1, 2015 was:

If you feel your assessment is too high, you have the right to seek a reduction in the future. For further information, please talk to your assessor or go to www.cattco.org/real_property. Please note that the period for filing complaints on the above assessment has passed.

Value Tax Purpose Full Value Estimate Value Exemption Exemption Tax Purpose Full Value Estimate

PROPERTY TAXES			% Change From	Taxable Assessed Value or Units	Rates per \$1000	
Taxing Purpose		Total Tax Levy	Prior Year		or per Unit	Tax Amount
County Tax - 2017		54,596,538	2.2	16,000.00	12.854959	205.68
Town Tax - 2017		486,474	0.5	16,000.00	4.152014	66.43
Famersville Fire	TOTAL	18,920	-6.8	16,000.00	.922197	14.76
If 65 or over, and this is your primary residence, you may be						
eligible for a Sr. Citizen exemption. You must apply by 3/1.						
For more information,	call your ass	essor at 716/492-0961				

Property description(s): 26 06 03

Penalty/Interest	Amount	<u> 1 otal Due</u>
0.00	286.87	286.87
2.87	286.87	289.74
5.74	286.87	292.61
	0.00 2.87	2.87 286.87

TOTAL TAXES DUE

\$286.87

Apply For Third Party Notification By: 12/15/2017

CHECK BOX [] AND RETURN ENTIRE BILL FOR RECEIPT

Bill No. 001326 2017 TOWN & COUNTY TAXES 044200 23.001-1-9.2 RECEIVER'S STUB Town of: Freedom Pay By: 01/31/2017 **Bank Code** 0.00 286.87 286.87 School: Yorkshire/pioneer 02/28/2017 2.87 286.87 289.74 Property Address: 10258 Galen Hill Rd TOTAL TAXES DUE 03/31/2017 5.74 292.61 286.87 \$286.87

Zink Daniel R Zink Karen L 10258 Galen Hill Rd Freedom, NY 14065



* For Fiscal Year 01/01/2017 to 12/31/2017

* Warrant Date 01/01/2017

Bill No. Sequence No.

001327

Roll Sect. 1

Full Value Estimate

Page No.

1350 1 of 1

MAKE CHECKS PAYABLE TO:

Freedom Tax Collector 1188 Eagle Street POB 89 Sandusky, NY 14133

716-492-0961 ext 1

TO PAY IN PERSON

Sat 9:00AM - Noon

1188 Eagle St Mon 9:00AM-1PM Wed noon-3PM (Jan only) Thurs 12-3PM (Jan only) & 6-8 Fri 9:00AM-1PM

Zink George & Mary Zink Daniel & Karen 10309 Galen Hill Rd Freedom, NY 14065

SWIS S/B/L ADDRESS & LEGAL DESCRIPTION & CK DIGIT

23.001-1-8.3 044200 Address: Galen Hill Rd Town of: Freedom

Yorkshire/pioneer School:

NYS Tax & Finance School District Code:

105 - Vac farmland 53.25

49,600

100.00

49,600

Tax Purpose

Parcel Acreage: Account No.

Estimated State Aid:

Value

Bank Code

CNTY 21,300,484

TOWN 92,000

PROPERTY TAXPAYER'S BILL OF RIGHTS

The Total Assessed Value of this property is:

The Uniform Percentage of Value used to establish assessments in your municipality was:

The assessor estimates the Full Market Value of this property as of July 1, 2015 was:

If you feel your assessment is too high, you have the right to seek a reduction in the future. For further information, please talk to your assessor or go to www.cattco.org/real_property. Please note that the period for filing complaints on the above assessment has passed.

Value Tax Purpose Full Value Estimate Exemption

Ag Dist	29,070 CO/TOWN/SCH	29,070

PROPERTY TAXES <u>Taxing Purpose</u>	Total Tax Levy	% Change From <u>Prior Year</u>	Taxable Assessed Value or Units	Rates per \$1000 or per Unit	Tax Amount
County Tax - 2017	54,596,538	2.2	20,530.00	12.854959	263.91
Town Tax - 2017	486,474	0.5	20,530.00	4.152014	85.24
	TAL 18,920 our primary residence, you may be	-6.8	49,600.00	.922197	45.74

eligible for a Sr. Citizen exemption. You must apply by 3/1. For more information, call your assessor at 716/492-0961

MAY BE SUBJECT TO PAYMENT UNDER AG DIST LAW UNTIL 2020

Property description(s): 26 06 03

PENALTY SCHEDULE	Penalty/Interest	<u>Amount</u>	Total Due
Due By: 01/31/2017	0.00	394.89	394.89
02/28/2017	3.95	394.89	398.84
03/31/2017	7.90	394.89	402.79

TOTAL TAXES DUE

Exemption

\$394.89

Apply For Third Party Notification By: 12/15/2017

CHECK BOX [] AND RETURN ENTIRE BILL FOR RECEIPT

Bill No. 001327 2017 TOWN & COUNTY TAXES 044200 23.001-1-8.3 RECEIVER'S STUB Town of: Freedom Pay By: 01/31/2017 **Bank Code** 0.00 394.89 394.89 School: Yorkshire/pioneer 02/28/2017 3.95 394.89 398.84 Property Address: Galen Hill Rd TOTAL TAXES DUE 03/31/2017 7.90 394.89 402.79 \$394.89

Zink George & Mary Zink Daniel & Karen 10309 Galen Hill Rd Freedom, NY 14065



* For Fiscal Year 01/01/2017 to 12/31/2017

* Warrant Date 01/01/2017

Bill No. Sequence No.

001328

Page No. 1 of 1

1351

MAKE CHECKS PAYABLE TO:

Freedom Tax Collector 1188 Eagle Street POB 89 Sandusky, NY 14133

716-492-0961 ext 1

TO PAY IN PERSON

Sat 9:00AM - Noon

1188 Eagle St Mon 9:00AM-1PM Wed noon-3PM (Jan only) Thurs 12-3PM (Jan only) & 6-8 Fri 9:00AM-1PM

Zink George E Zink Mary D 10309 Galen Hill Freedom, NY 14065

SWIS S/B/L ADDRESS & LEGAL DESCRIPTION & CK DIGIT

23.001-1-8.2 044200 Address: Galen Hill Rd Town of: Freedom

Yorkshire/pioneer School:

NYS Tax & Finance School District Code: 105 - Vac farmland Roll Sect. 1

Parcel Acreage: 36.15

48,600

100.00

48,600

Account No.

Bank Code

Estimated State Aid:

CNTY 21,300,484

TOWN 92,000

PROPERTY TAXPAYER'S BILL OF RIGHTS

The Total Assessed Value of this property is:

The Uniform Percentage of Value used to establish assessments in your municipality was: The assessor estimates the Full Market Value of this property as of July 1, 2015 was:

If you feel your assessment is too high, you have the right to seek a reduction in the future. For further information, please talk to your assessor or go to www.cattco.org/real_property. Please note that the period for filing complaints on the above assessment has passed.

Value Tax Purpose Exemption

Full Value Estimate Value Exemption Tax Purpose Full Value Estimate Ag Dist 34,660 CO/TOWN/SCH 34,660

PROPERTY TAXES <u>Taxing Purpose</u>	<u>S</u>	Total Tax Levy	% Change From <u>Prior Year</u>	Taxable Assessed Value or Units	Rates per \$1000 or per Unit	Tax Amount	
County Tax - 2017		54,596,538	2.2	13,940.00	12.854959	179.20	
Town Tax - 2017		486,474	0.5	13,940.00	4.152014	57.88	
Famersville Fire	TOTAL	18,920	-6.8	48,600.00	.922197	44.82	
If 65 or over, and this	If 65 or over, and this is your primary residence, you may be						

eligible for a Sr. Citizen exemption. You must apply by 3/1. For more information, call your assessor at 716/492-0961

MAY BE SUBJECT TO PAYMENT UNDER AG DIST LAW UNTIL 2020

Property description(s): 26 06 03

PENALTY SCHEDULE		Penalty/Interest	<u>Amount</u>	Total Due	TOT
	Due By: 01/31/2017	0.00	281.90	281.90	TOT
	02/28/2017	2.82	281.90	284.72	
	03/31/2017	5.64	281.90	287.54	

TAL TAXES DUE

\$281.90

Apply For Third Party Notification By: 12/15/2017

CHECK BOX [] AND RETURN ENTIRE BILL FOR RECEIPT

Bill No. 001328 2017 TOWN & COUNTY TAXES 044200 23.001-1-8.2 RECEIVER'S STUB Town of: Freedom 281.90 Bank Code Pay By: 01/31/2017 0.00 281.90 School: Yorkshire/pioneer 02/28/2017 2.82 281.90 284.72 Property Address: Galen Hill Rd TOTAL TAXES DUE 287.54 03/31/2017 281.90 5.64 \$281.90

Zink George E Zink Mary D 10309 Galen Hill Freedom, NY 14065



* For Fiscal Year 01/01/2017 to 12/31/2017

* Warrant Date 01/01/2017

Bill No. Sequence No.

001329 1352

Page No. 1 of 1

MAKE CHECKS PAYABLE TO:

Freedom Tax Collector 1188 Eagle Street POB 89 Sandusky, NY 14133

716-492-0961 ext 1

TO PAY IN PERSON

Sat 9:00AM - Noon

1188 Eagle St Mon 9:00AM-1PM Wed noon-3PM (Jan only) Thurs 12-3PM (Jan only) & 6-8 Fri 9:00AM-1PM

Zink George E Zink Mary D 10309 Galen Hill Rd Freedom, NY 14065

SWIS S/B/L ADDRESS & LEGAL DESCRIPTION & CK DIGIT

23.001-1-9.1 044200

Address: 10309 Galen Hill Rd

Town of: Freedom

School: Yorkshire/pioneer

NYS Tax & Finance School District Code:

112 - Dairy farm Roll Sect. 1

Parcel Acreage: 221.65

Account No.

Value

Bank Code

CNTY 21,300,484 **Estimated State Aid:**

331.700

100.00

331.700

Tax Purpose

TOWN 92,000

Full Value Estimate

PROPERTY TAXPAYER'S BILL OF RIGHTS

The Total Assessed Value of this property is:

The Uniform Percentage of Value used to establish assessments in your municipality was:

The assessor estimates the Full Market Value of this property as of July 1, 2015 was:

If you feel your assessment is too high, you have the right to seek a reduction in the future. For further information, please talk to your assessor or go to www.cattco.org/real_property. Please note that the period for filing complaints on the above assessment has passed.

Value Tax Purpose Full Value Estimate Exemption Ag Dist 127,930 CO/TOWN/SCH 127,930

PROPERTY TAXE Taxing Purpose	<u>ES</u>	Total Tax Levy	% Change From <u>Prior Year</u>	Taxable Assessed Value or Units	Rates per \$1000 or per Unit	Tax Amount
County Tax - 2017		54,596,538	2.2	203,770.00	12.854959	2,619.46
Town Tax - 2017		486,474	0.5	203,770.00	4.152014	846.06
Famersville Fire	TOTAL	18,920	-6.8	331,700.00	.922197	305.89
If (5 141-)						

If 65 or over, and this is your primary residence, you may be eligible for a Sr. Citizen exemption. You must apply by 3/1. For more information, call your assessor at 716/492-0961

MAY BE SUBJECT TO PAYMENT UNDER AG DIST LAW UNTIL 2020

Property description(s): 26 06 03

PENALT	Y SCHEDULE	Penalty/Interest	<u>Amount</u>	Total Due
Due By:	01/31/2017	0.00	3,771.41	3,771.41
	02/28/2017	37.71	3,771.41	3,809.12
	03/31/2017	75.43	3,771.41	3,846.84
	03/31/2017	13.43	5,771.41	3,040.

TOTAL TAXES DUE

Exemption

\$3,771.41

Apply For Third Party Notification By: 12/15/2017

Freedom

Yorkshire/pioneer

10309 Galen Hill Rd

CHECK BOX [] AND RETURN ENTIRE BILL FOR RECEIPT

2017 TOWN & COUNTY TAXES RECEIVER'S STUB

Pay By: 01/31/2017 0.00

02/28/2017

03/31/2017

3,771.41 37.71 3,771.41 3,771.41 75.43

3,771.41 3,809.12

3,846.84

Bill No. 001329 044200 23.001-1-9.1

Bank Code

TOTAL TAXES DUE

\$3,771.41

Zink George E Zink Mary D 10309 Galen Hill Rd Freedom, NY 14065

Town of:

School:

Property Address:



* For Fiscal Year 01/01/2017 to 12/31/2017

* Warrant Date 01/01/2017

Bill No. Sequence No.

001330

Page No.

1353 1 of 1

MAKE CHECKS PAYABLE TO:

Freedom Tax Collector 1188 Eagle Street POB 89 Sandusky, NY 14133

716-492-0961 ext 1

Ag Dist

TO PAY IN PERSON

1188 Eagle St Mon 9:00AM-1PM Wed noon-3PM (Jan only) Thurs 12-3PM (Jan only) & 6-8 Fri 9:00AM-1PM

Sat 9:00AM - Noon

Zink George E & Mary D Zink Daniel R & Karen L 10309 Galen Hill Rd Freedom, NY 14065

SWIS S/B/L ADDRESS & LEGAL DESCRIPTION & CK DIGIT

14.001-3-25.1 044200 Address: Sandbank Rd Town of: Freedom

Yorkshire/pioneer School:

NYS Tax & Finance School District Code:

105 - Vac farmland Roll Sect. 1

Parcel Acreage: Account No.

48.10

CNTY 21,300,484

TOWN 92,000

Full Value Estimate

Bank Code

Estimated State Aid:

PROPERTY TAXPAYER'S BILL OF RIGHTS

19,120 CO/TOWN/SCH

The Total Assessed Value of this property is:

51.300 The Uniform Percentage of Value used to establish assessments in your municipality was: 100.00 The assessor estimates the Full Market Value of this property as of July 1, 2015 was: 51.300

19,120

If you feel your assessment is too high, you have the right to seek a reduction in the future. For further information, please talk to your assessor or go to www.cattco.org/real_property. Please note that the period for filing complaints

on the above assessment has passed. Full Value Estimate Value Exemption Tax Purpose

Value Tax Purpose Exemption

PROPERTY TAXES		% Change From	Taxable Assessed Value or Units	Rates per \$1000		
Taxing Purpose		Total Tax Levy	Prior Year		<u>or per Unit</u>	Tax Amount
County Tax - 2017		54,596,538	2.2	32,180.00	12.854959	413.67
Town Tax - 2017		486,474	0.5	32,180.00	4.152014	133.61
Famersville Fire	TOTAL	18,920	-6.8	51,300.00	.922197	47.31

If 65 or over, and this is your primary residence, you may be eligible for a Sr. Citizen exemption. You must apply by 3/1. For more information, call your assessor at 716/492-0961

MAY BE SUBJECT TO PAYMENT UNDER AG DIST LAW UNTIL 2020

Property description(s): 29/37 06 03

Penalty/Interest	<u>Amount</u>	Total Due	
0.00	594.59	594.59	
5.95	594.59	600.54	
11.89	594.59	606.48	
	0.00 5.95	0.00 594.59 5.95 594.59	0.00 594.59 594.59 5.95 594.59 600.54

TOTAL TAXES DUE

\$594.59

\$594.59

Apply For Third Party Notification By: 12/15/2017

CHECK BOX [] AND RETURN ENTIRE BILL FOR RECEIPT

Bill No. 001330 2017 TOWN & COUNTY TAXES 044200 14.001-3-25.1 RECEIVER'S STUB Town of: Freedom Pay By: 01/31/2017 **Bank Code** 0.00 594.59 594.59 School: Yorkshire/pioneer 02/28/2017 5.95 594.59 600.54 Property Address: Sandbank Rd TOTAL TAXES DUE 03/31/2017 11.89 594.59 606.48

Zink George E & Mary D Zink Daniel R & Karen L 10309 Galen Hill Rd Freedom, NY 14065



* For Fiscal Year 01/01/2017 to 12/31/2017

* Warrant Date 01/01/2017

Bill No. Sequence No.

2.05

SWIS S/B/L ADDRESS & LEGAL DESCRIPTION & CK DIGIT

001331 1354

Page No. 1 of 1

MAKE CHECKS PAYABLE TO:

Freedom Tax Collector 1188 Eagle Street POB 89 Sandusky, NY 14133

1188 Eagle St Mon 9:00AM-1PM Wed noon-3PM (Jan only) Thurs 12-3PM (Jan only) & 6-8 Fri 9:00AM-1PM

TO PAY IN PERSON

Town of:

044200

Address:

Yorkshire/pioneer

716-492-0961 ext 1

School: Sat 9:00AM - Noon **NYS Tax & Finance School District Code:**

210 - 1 Family Res

Roll Sect. 1

Parcel Acreage:

Account No. 0838 **Bank Code** 017

6.003-2-22

Freedom

11690 Rte 98

81.300

81.300

Estimated State Aid:

CNTY 21,300,484

TOWN 92,000

Ziolkowski Gerald J Ziolkowski Kathleen M 11690 Rte 98 Freedom, NY 14065

PROPERTY TAXPAYER'S BILL OF RIGHTS

The Total Assessed Value of this property is:

The Uniform Percentage of Value used to establish assessments in your municipality was:

100.00 The assessor estimates the Full Market Value of this property as of July 1, 2015 was:

If you feel your assessment is too high, you have the right to seek a reduction in the future. For further information, please talk to your assessor or go to www.cattco.org/real_property. Please note that the period for filing complaints on the above assessment has passed.

Exemption	<u>Value Tax Purpose</u> <u>Full Value Estimate</u>	Exemption	<u>Value Tax Purpose</u> <u>Full Value Estimate</u>
Vetdis Cts	32,520 CO/TOWN/SCH 32,520	Vetcom Cts	20,000 CO/TOWN/SCH 20,000

PROPERTY TAXES		% Change From	Taxable Assessed Value or Units	Rates per \$1000		
Taxing Purpose	Total Tax Levy	Prior Year		or per Unit	Tax Amount	
County Tax - 2017	54,596,538	2.2	28,780.00	12.854959	369.97	
Town Tax - 2017	486,474	0.5	28,780.00	4.152014	119.49	
Arcade Fire TOTAL	45,669	-13.8	81,300.00	.542396	44.10	
If 65 or over, and this is your primary residence, you may be						
eligible for a Sr. Citizen exemption	on. You must apply by 3/1.					
For more information, call your assessor at 716/492-0961						

Property description(s): 07 06 04

PENALTY SCHEDULE	Penaity/Interest	<u>Amount</u>	Total Due
Due By: 01/31/2017	0.00	533.56	533.56
02/28/2017	5.34	533.56	538.90
03/31/2017	10.67	533.56	544.23

TOTAL TAXES DUE

\$533.56

Apply For Third Party Notification By: 12/15/2017

CHECK BOX [] AND RETURN ENTIRE BILL FOR RECEIPT

Bill No. 001331 2017 TOWN & COUNTY TAXES 044200 RECEIVER'S STUB 6.003-2-22 Town of: Freedom Pay By: 01/31/2017 Bank Code 017 0.00 533.56 533.56 School: Yorkshire/pioneer 02/28/2017 5.34 533.56 538.90 Property Address: 11690 Rte 98 TOTAL TAXES DUE 03/31/2017 10.67 533.56 544.23 \$533.56

Ziolkowski Gerald J Ziolkowski Kathleen M 11690 Rte 98 Freedom, NY 14065



* For Fiscal Year 01/01/2017 to 12/31/2017

* Warrant Date 01/01/2017

Bill No. Sequence No.

001332

Page No. 1 of 1

1355

MAKE CHECKS PAYABLE TO:

Freedom Tax Collector 1188 Eagle Street POB 89 Sandusky, NY 14133

716-492-0961 ext 1

TO PAY IN PERSON

1188 Eagle St Mon 9:00AM-1PM Wed noon-3PM (Jan only) Thurs 12-3PM (Jan only) & 6-8 Fri 9:00AM-1PM

Sat 9:00AM - Noon

Tingue James 11644 Worden Rd Delevan, NY 14042

SWIS S/B/L ADDRESS & LEGAL DESCRIPTION & CK DIGIT

14.002-2-23 044200 Address: 343 Freedom Rd Town of: Freedom

Yorkshire/pioneer School:

NYS Tax & Finance School District Code:

210 - 1 Family Res Roll Sect. 1

Parcel Acreage: 1.67 Account No.

Bank Code

CNTY 21,300,484 **Estimated State Aid:** 50,000

TOWN 92,000

PROPERTY TAXPAYER'S BILL OF RIGHTS

The Total Assessed Value of this property is:

For more information, call your assessor at 716/492-0961

The Uniform Percentage of Value used to establish assessments in your municipality was: 100.00 The assessor estimates the Full Market Value of this property as of July 1, 2015 was: 50,000

If you feel your assessment is too high, you have the right to seek a reduction in the future. For further information, please talk to your assessor or go to www.cattco.org/real_property. Please note that the period for filing complaints on the above assessment has passed.

Value Tax Purpose Full Value Estimate Value Exemption Exemption Tax Purpose Full Value Estimate

PROPERTY TAXES Taxing Purpose	_	Total Tax Levy	% Change From <u>Prior Year</u>	Taxable Assessed Value or Units	Rates per \$1000 or per Unit	Tax Amount
County Tax - 2017		54,596,538	2.2	50,000.00	12.854959	642.75
Town Tax - 2017		486,474	0.5	50,000.00	4.152014	207.60
Arcade Fire	TOTAL	45,669	-13.8	50,000.00	.542396	27.12
If 65 or over, and this	is your primar	y residence, you may be				
eligible for a Sr. Citize	en exemption.	You must apply by 3/1.				

Property description(s): 13 06 03

Penaity/Interest	<u>Amount</u>	<u> 1 otai Due</u>
0.00	877.47	877.47
8.77	877.47	886.24
17.55	877.47	895.02
	0.00 8.77	0.00 877.47 8.77 877.47

TOTAL TAXES DUE

\$877.47

Apply For Third Party Notification By: 12/15/2017

CHECK BOX [] AND RETURN ENTIRE BILL FOR RECEIPT

Bill No. 001332 2017 TOWN & COUNTY TAXES 044200 14.002-2-23 RECEIVER'S STUB Town of: Freedom Pay By: 01/31/2017 **Bank Code** 0.00 877.47 877.47 School: Yorkshire/pioneer 02/28/2017 8.77 877.47 886.24 343 Freedom Rd Property Address: TOTAL TAXES DUE 03/31/2017 17.55 877.47 895.02 \$877.47

Tingue James 11644 Worden Rd Delevan, NY 14042



* For Fiscal Year 01/01/2017 to 12/31/2017

* Warrant Date 01/01/2017

Bill No. Sequence No.

001333 1356

Page No. 1 of 1

MAKE CHECKS PAYABLE TO:

Freedom Tax Collector 1188 Eagle Street POB 89 Sandusky, NY 14133

716-492-0961 ext 1

TO PAY IN PERSON

1188 Eagle St Mon 9:00AM-1PM Wed noon-3PM (Jan only) Thurs 12-3PM (Jan only) & 6-8

Fri 9:00AM-1PM Sat 9:00AM - Noon

A J Lease Account 652 Derrick Rd Bradford, PA 16701

SWIS S/B/L ADDRESS & LEGAL DESCRIPTION & CK DIGIT

5.004-1-3./1 044200

Address: 19293 Drake Inc Et Al #1

Town of: Freedom

School: Yorkshire/pioneer

NYS Tax & Finance School District Code:

733 - Gas well Roll Sect. 1 0.01

Parcel Acreage: Account No. 1006

Bank Code

CNTY 21,300,484 **Estimated State Aid:** 0

100.00

TOWN 92,000

PROPERTY TAXPAYER'S BILL OF RIGHTS

The Total Assessed Value of this property is:

The Uniform Percentage of Value used to establish assessments in your municipality was: The assessor estimates the Full Market Value of this property as of July 1, 2015 was:

If you feel your assessment is too high, you have the right to seek a reduction in the future. For further information, please talk to your assessor or go to www.cattco.org/real_property. Please note that the period for filing complaints

on the above assessment has passed.

_	on the above assess	ment na	as passeu.					
_	Exemption	<u>Value</u>	<u>Tax Purpose</u>	Full Value Estimate	Exemption	Value	Tax Purpose	Full Value Estimate

PROPERTY TAXE	<u>S</u>		% Change From	Taxable Assessed Value or Units	Rates per \$1000	
Taxing Purpose		Total Tax Levy	Prior Year		or per Unit	Tax Amount
County Tax - 2017		54,596,538	2.2	0.00	12.854959	0.00
Town Tax - 2017		486,474	0.5	0.00	4.152014	0.00
Arcade Fire	TOTAL	45,669	-13.8	0.00	.542396	0.00
If 65 or over, and this	s is your prima	ary residence, you may be				
eligible for a Sr. Citizen exemption. You must apply by 3/1.						
For more information	n, call your ass	essor at 716/492-0961				

Property description(s): Mcf 755

PENALTY SCHEDULE Penalty/Interest Due By:

Total Due

TOTAL TAXES DUE

\$0.00

Apply For Third Party Notification By: 12/15/2017

CHECK BOX [] AND RETURN ENTIRE BILL FOR RECEIPT

2017 TOWN & COUNTY TAXES RECEIVER'S STUB

Town of:

Freedom

School: Yorkshire/pioneer

Property Address: 19293 Drake Inc Et Al #1 Pay By:

Bill No. 001333 044200 5.004-1-3./1

Bank Code

TOTAL TAXES DUE

\$0.00

A J Lease Account 652 Derrick Rd Bradford, PA 16701



* For Fiscal Year 01/01/2017 to 12/31/2017

Bill No. Sequence No.

001334

1357 Page No. 1 of 1

MAKE CHECKS PAYABLE TO:

* Warrant Date 01/01/2017

Freedom Tax Collector 1188 Eagle Street POB 89 Sandusky, NY 14133

716-492-0961 ext 1

TO PAY IN PERSON

1188 Eagle St Mon 9:00AM-1PM Wed noon-3PM (Jan only) Thurs 12-3PM (Jan only) & 6-8

Fri 9:00AM-1PM Sat 9:00AM - Noon

A J Lease Account 652 Derrick Rd Bradford, PA 16701

SWIS S/B/L ADDRESS & LEGAL DESCRIPTION & CK DIGIT

5.004-1-34.1/2 044200

Address: 22657 K C Powell Et Al #1

Town of: Freedom

School: Yorkshire/pioneer

NYS Tax & Finance School District Code:

731 - Oil-natural Roll Sect. 1

0.00

Parcel Acreage:

Account No.

Bank Code

CNTY 21,300,484 **Estimated State Aid:** 0

100.00

TOWN 92,000

PROPERTY TAXPAYER'S BILL OF RIGHTS

The Total Assessed Value of this property is:

The Uniform Percentage of Value used to establish assessments in your municipality was:

The assessor estimates the Full Market Value of this property as of July 1, 2015 was:

If you feel your assessment is too high, you have the right to seek a reduction in the future. For further information, please talk to your assessor or go to www.cattco.org/real_property. Please note that the period for filing complaints on the above assessment has passed.

Value Tax Purpose Full Value Estimate Value Tax Purpose Exemption Exemption Full Value Estimate

PROPERTY TAX Taxing Purpose	<u>ŒS</u>	Total Tax Levy	% Change From <u>Prior Year</u>	Taxable Assessed Value or Units	Rates per \$1000 or per Unit	Tax Amount
County Tax - 2017		54,596,538	2.2	0.00	12.854959	0.00
Town Tax - 2017		486,474	0.5	0.00	4.152014	0.00
Arcade Fire	TOTAL	45,669	-13.8	0.00	.542396	0.00
If 65 or over, and the	his is your prima	ry residence, you may be				
eligible for a Sr. Ci	itizen exemption.	You must apply by 3/1.				

Property description(s): 31-009-22657

Due By:

PENALTY SCHEDULE Penalty/Interest

For more information, call your assessor at 716/492-0961

Amount

Total Due

TOTAL TAXES DUE

\$0.00

Apply For Third Party Notification By: 12/15/2017

CHECK BOX [] AND RETURN ENTIRE BILL FOR RECEIPT

2017 TOWN & COUNTY TAXES RECEIVER'S STUB

Freedom Town of:

School: Yorkshire/pioneer Property Address:

22657 K C Powell Et Al #1

Pay By:

Bill No. 001334 044200 5.004-1-34.1/2

Bank Code

TOTAL TAXES DUE

\$0.00

A J Lease Account 652 Derrick Rd Bradford, PA 16701



* For Fiscal Year 01/01/2017 to 12/31/2017

* Warrant Date 01/01/2017

Bill No. Sequence No.

001335 1358

Page No. 1 of 1

MAKE CHECKS PAYABLE TO:

Freedom Tax Collector 1188 Eagle Street POB 89 Sandusky, NY 14133

716-492-0961 ext 1

TO PAY IN PERSON

1188 Eagle St Mon 9:00AM-1PM Wed noon-3PM (Jan only) Thurs 12-3PM (Jan only) & 6-8

Fri 9:00AM-1PM Sat 9:00AM - Noon

Boberg Frederick Boberg Agnes 2298 Edmunds Rd Delevan, NY 14042

SWIS S/B/L ADDRESS & LEGAL DESCRIPTION & CK DIGIT

13.004-1-2./1 044200

Address: 11478 Rj Edmund #1

Town of: Freedom

School: Yorkshire/pioneer

NYS Tax & Finance School District Code:

733 - Gas well Roll Sect. 1

Parcel Acreage: 0.01

Account No.

Bank Code

CNTY 21,300,484 **Estimated State Aid:**

100.00

0

TOWN 92,000

PROPERTY TAXPAYER'S BILL OF RIGHTS

The Total Assessed Value of this property is:

For more information, call your assessor at 716/492-0961

The Uniform Percentage of Value used to establish assessments in your municipality was: The assessor estimates the Full Market Value of this property as of July 1, 2015 was:

If you feel your assessment is too high, you have the right to seek a reduction in the future. For further information, please talk to your assessor or go to www.cattco.org/real_property. Please note that the period for filing complaints

on the above assessment has passed. Value Tax Purpose Full Value Estimate Value Exemption Exemption Tax Purpose Full Value Estimate

PROPERTY TAX Taxing Purpose	KES	<u>Total Tax Levy</u>	% Change From <u>Prior Year</u>	Taxable Assessed Value or Units	Rates per \$1000 or per Unit	Tax Amount
County Tax - 2017	7	54,596,538	2.2	0.00	12.854959	0.00
Town Tax - 2017		486,474	0.5	0.00	4.152014	0.00
Arcade Fire	TOTAL	45,669	-13.8	0.00	.542396	0.00
Delevan Fire	TOTAL	10,000	0.0	0.00	.422232	0.00
If 65 or over, and t	his is your prima	ry residence, you may be				
eligible for a Sr. C	itizen exemption	You must apply by 3/1.				

Property description(s): 0 Mcf

PENALTY SCHEDULE Penalty/Interest Due By:

Amount

Total Due

TOTAL TAXES DUE

\$0.00

Apply For Third Party Notification By: 12/15/2017

CHECK BOX [] AND RETURN ENTIRE BILL FOR RECEIPT

2017 TOWN & COUNTY TAXES RECEIVER'S STUB

Town of: Freedom School: Yorkshire/pioneer

Property Address: 11478 Rj Edmund #1 Pay By:

001335 044200 13.004-1-2./1

Bank Code

Bill No.

TOTAL TAXES DUE

\$0.00

Boberg Frederick Boberg Agnes 2298 Edmunds Rd Delevan, NY 14042



* For Fiscal Year 01/01/2017 to 12/31/2017

* Warrant Date 01/01/2017

Bill No. Sequence No. Page No.

001336

1 of 1

1359

MAKE CHECKS PAYABLE TO:

Freedom Tax Collector 1188 Eagle Street POB 89 Sandusky, NY 14133

716-492-0961 ext 1

TO PAY IN PERSON

1188 Eagle St Mon 9:00AM-1PM Wed noon-3PM (Jan only) Thurs 12-3PM (Jan only) & 6-8

Fri 9:00AM-1PM Sat 9:00AM - Noon

Fault Line Oil Corp 652 Derrick Rd Bradford, PA 16701 SWIS S/B/L ADDRESS & LEGAL DESCRIPTION & CK DIGIT

5.004-1-2./1 044200

Address: 18278 Magdane-Elliott

Town of: Freedom

School: Yorkshire/pioneer

NYS Tax & Finance School District Code:

733 - Gas well Roll Sect. 1 0.01

0

100.00

Parcel Acreage: Account No.

Bank Code

Estimated State Aid:

CNTY 21,300,484

TOWN 92,000

PROPERTY TAXPAYER'S BILL OF RIGHTS

The Total Assessed Value of this property is:

For more information, call your assessor at 716/492-0961

The Uniform Percentage of Value used to establish assessments in your municipality was:

The assessor estimates the Full Market Value of this property as of July 1, 2015 was:

If you feel your assessment is too high, you have the right to seek a reduction in the future. For further information, please talk to your assessor or go to www.cattco.org/real_property. Please note that the period for filing complaints on the above assessment has passed.

Value Tax Purpose Full Value Estimate Value Tax Purpose Exemption Exemption Full Value Estimate

PROPERTY TAXES	<u>s</u>		% Change From	Taxable Assessed Value or Units	Rates per \$1000	
Taxing Purpose		Total Tax Levy	Prior Year		or per Unit	Tax Amount
County Tax - 2017		54,596,538	2.2	0.00	12.854959	0.00
Town Tax - 2017		486,474	0.5	0.00	4.152014	0.00
Arcade Fire	TOTAL	45,669	-13.8	0.00	.542396	0.00
If 65 or over, and this	s is your prima	ry residence, you may be				
eligible for a Sr. Citiz	en exemption.	You must apply by 3/1.				

Property description(s): 0 Mcf

PENALTY SCHEDULE Penalty/Interest Due By:

Amount

Total Due

TOTAL TAXES DUE

\$0.00

Apply For Third Party Notification By: 12/15/2017

CHECK BOX [] AND RETURN ENTIRE BILL FOR RECEIPT

2017 TOWN & COUNTY TAXES RECEIVER'S STUB

Town of:

Freedom

School: Yorkshire/pioneer Property Address:

18278 Magdane-Elliott

Pay By:

Bill No.

001336 044200 5.004-1-2./1

Bank Code

TOTAL TAXES DUE

\$0.00



* For Fiscal Year 01/01/2017 to 12/31/2017

* Warrant Date 01/01/2017

Bill No. Sequence No.

001337 1360

Page No. 1 of 1

MAKE CHECKS PAYABLE TO:

Freedom Tax Collector 1188 Eagle Street POB 89 Sandusky, NY 14133

716-492-0961 ext 1

TO PAY IN PERSON

1188 Eagle St Mon 9:00AM-1PM Wed noon-3PM (Jan only) Thurs 12-3PM (Jan only) & 6-8

Fri 9:00AM-1PM Sat 9:00AM - Noon

Fault Line Oil Corp 652 Derrick Rd Bradford, PA 16701 SWIS S/B/L ADDRESS & LEGAL DESCRIPTION & CK DIGIT

5.004-1-9./1 044200

Address: 20361 Mayer # 1

Town of: Freedom

School: Yorkshire/pioneer

NYS Tax & Finance School District Code:

733 - Gas well Roll Sect. 1 0.01

0

100.00

Parcel Acreage: Account No.

Bank Code

CNTY 21,300,484 **Estimated State Aid:**

TOWN 92,000

PROPERTY TAXPAYER'S BILL OF RIGHTS

The Total Assessed Value of this property is:

For more information, call your assessor at 716/492-0961

The Uniform Percentage of Value used to establish assessments in your municipality was:

The assessor estimates the Full Market Value of this property as of July 1, 2015 was:

If you feel your assessment is too high, you have the right to seek a reduction in the future. For further information, please talk to your assessor or go to www.cattco.org/real_property. Please note that the period for filing complaints on the above assessment has passed.

Value Tax Purpose Full Value Estimate Value Tax Purpose Exemption Exemption Full Value Estimate

PROPERTY TAX Taxing Purpose	<u>KES</u>	Total Tax Levy	% Change From <u>Prior Year</u>	Taxable Assessed Value or Units	Rates per \$1000 or per Unit	Tax Amount
County Tax - 2017	,	54,596,538	2.2	0.00	12.854959	0.00
Town Tax - 2017		486,474	0.5	0.00	4.152014	0.00
Arcade Fire	TOTAL	45,669	-13.8	0.00	.542396	0.00
If 65 or over, and t	his is your prima	ry residence, you may be				
eligible for a Sr. C	itizen exemption.	You must apply by 3/1.				

Property description(s): 0 Mcf

PENALTY SCHEDULE Penalty/Interest Due By:

Amount

Total Due

TOTAL TAXES DUE

\$0.00

Apply For Third Party Notification By: 12/15/2017

CHECK BOX [] AND RETURN ENTIRE BILL FOR RECEIPT

2017 TOWN & COUNTY TAXES RECEIVER'S STUB

Freedom School:

Yorkshire/pioneer 20361 Mayer # 1

Pay By:

044200 5.004-1-9./1 **Bank Code**

Bill No.

TOTAL TAXES DUE

\$0.00

001337

Fault Line Oil Corp 652 Derrick Rd Bradford, PA 16701

Property Address:

Town of:



* For Fiscal Year 01/01/2017 to 12/31/2017

* Warrant Date 01/01/2017

Bill No. Sequence No.

001338 1361

1 of 1

Page No.

0.01

MAKE CHECKS PAYABLE TO:

Freedom Tax Collector 1188 Eagle Street POB 89 Sandusky, NY 14133

716-492-0961 ext 1

TO PAY IN PERSON

1188 Eagle St Mon 9:00AM-1PM Wed noon-3PM (Jan only) Thurs 12-3PM (Jan only) & 6-8 Fri 9:00AM-1PM

Sat 9:00AM - Noon

Fault Line Oil Corp 652 Derrick Rd Bradford, PA 16701

SWIS S/B/L ADDRESS & LEGAL DESCRIPTION & CK DIGIT

5.004-1-33./1 044200

Address: 19730 M C Drake #1

Town of: Freedom

School: Yorkshire/pioneer

NYS Tax & Finance School District Code:

733 - Gas well Roll Sect. 1

Account No.

Parcel Acreage: **Bank Code**

CNTY 21,300,484 **Estimated State Aid:** 4,773

100.00

4,773

TOWN 92,000

PROPERTY TAXPAYER'S BILL OF RIGHTS

The Total Assessed Value of this property is:

The Uniform Percentage of Value used to establish assessments in your municipality was:

The assessor estimates the Full Market Value of this property as of July 1, 2015 was:

If you feel your assessment is too high, you have the right to seek a reduction in the future. For further information, please talk to your assessor or go to www.cattco.org/real_property. Please note that the period for filing complaints on the above assessment has passed.

Value Tax Purpose Full Value Estimate Value Exemption Exemption Tax Purpose Full Value Estimate

PROPERTY TAXES			% Change From	Taxable Assessed Value or Units	Rates per_\$1000	
Taxing Purpose		Total Tax Levy	<u>Prior Year</u>		<u>or per Unit</u>	Tax Amount
County Tax - 2017		54,596,538	2.2	4,773.00	12.854959	61.36
Town Tax - 2017		486,474	0.5	4,773.00	4.152014	19.82
School Relevy						70.94
Delevan Fire	TOTAL	10,000	0.0	4,773.00	.422232	2.02
If 65 or over, and this is	s your primary	residence, you may be				
eligible for a Sr. Citizen	n exemption. Y	ou must apply by 3/1.				
For more information, c	call your assess	or at 716/492-0961				

Property description(s): 785 Mcf 31-009-19730

PENALTY SCHEDULE	Penalty/Interest	<u>Amount</u>	Total Due
Due By: 01/31/2017	0.00	154.14	154.14
02/28/2017	1.54	154.14	155.68
03/31/2017	3.08	154.14	157.22

TOTAL TAXES DUE

\$154.14

Apply For Third Party Notification By: 12/15/2017

CHECK BOX [] AND RETURN ENTIRE BILL FOR RECEIPT

Bill No. 2017 TOWN & COUNTY TAXES 001338 044200 5.004-1-33./1 RECEIVER'S STUB Freedom Town of: 154.14 Bank Code Pay By: 01/31/2017 0.00 154.14 School: Yorkshire/pioneer 02/28/2017 1.54 154.14 155.68 Property Address: 19730 M C Drake #1 TOTAL TAXES DUE 154.14 157.22 03/31/2017 3.08 \$154.14



* For Fiscal Year 01/01/2017 to 12/31/2017

* Warrant Date 01/01/2017

Bill No. Sequence No. Page No.

001339 1362

1 of 1

MAKE CHECKS PAYABLE TO:

Freedom Tax Collector 1188 Eagle Street POB 89 Sandusky, NY 14133

716-492-0961 ext 1

TO PAY IN PERSON

Sat 9:00AM - Noon

1188 Eagle St Mon 9:00AM-1PM Wed noon-3PM (Jan only) Thurs 12-3PM (Jan only) & 6-8 Fri 9:00AM-1PM

Fault Line Oil Corp 652 Derrick Rd Bradford, PA 16701

SWIS S/B/L ADDRESS & LEGAL DESCRIPTION & CK DIGIT

5.004-1-33./2 044200

Address: 20282 Drake Inc #2

Town of: Freedom

School: Yorkshire/pioneer

NYS Tax & Finance School District Code:

733 - Gas well Roll Sect. 1

Account No.

Bank Code

Parcel Acreage:

CNTY 21,300,484 **Estimated State Aid:**

7.831

7.831

100.00

0.01

TOWN 92,000

PROPERTY TAXPAYER'S BILL OF RIGHTS

The Total Assessed Value of this property is:

The Uniform Percentage of Value used to establish assessments in your municipality was:

The assessor estimates the Full Market Value of this property as of July 1, 2015 was:

If you feel your assessment is too high, you have the right to seek a reduction in the future. For further information, please talk to your assessor or go to www.cattco.org/real_property. Please note that the period for filing complaints on the above assessment has passed.

Value Tax Purpose Full Value Estimate Value Exemption Exemption Tax Purpose Full Value Estimate

PROPERTY TAXES Taxing Purpose	Total Tax Levy	% Change From <u>Prior Year</u>	Taxable Assessed Value or Units	Rates per \$1000 or per Unit	Tax Amount
County Tax - 2017	54,596,538	2.2	7,831.00	12.854959	100.67
Town Tax - 2017	486,474	0.5	7,831.00	4.152014	32.51
School Relevy					116.39
Delevan Fire TOTAL	10,000	0.0	7,831.00	.422232	3.31
If 65 or over, and this is your p	rimary residence, you may be				
eligible for a Sr. Citizen exemp	otion. You must apply by 3/1.				
For more information, call you	r assessor at 716/492-0961				

Property description(s): 1288 MCF Gas 31-009-20282

PENALTY SCHEDULE	Penalty/Interest	<u>Amount</u>	Total Due
Due By: 01/31/2017	0.00	252.88	252.88
02/28/2017	2.53	252.88	255.41
03/31/2017	5.06	252.88	257.94

TOTAL TAXES DUE

\$252.88

Apply For Third Party Notification By: 12/15/2017

CHECK BOX [] AND RETURN ENTIRE BILL FOR RECEIPT

Bill No. 2017 TOWN & COUNTY TAXES 001339 044200 5.004-1-33./2 RECEIVER'S STUB Freedom Town of: Pay By: 01/31/2017 **Bank Code** 0.00 252.88 252.88 School: Yorkshire/pioneer 02/28/2017 2.53 252.88 255.41 Property Address: 20282 Drake Inc #2 TOTAL TAXES DUE 257.94 03/31/2017 5.06 252.88 \$252.88



* For Fiscal Year 01/01/2017 to 12/31/2017

* Warrant Date 01/01/2017

Bill No. Sequence No.

001340 1363

nence No. 1363 Page No. 1 of 1

MAKE CHECKS PAYABLE TO:

Freedom Tax Collector 1188 Eagle Street POB 89 Sandusky, NY 14133

716-492-0961 ext 1

TO PAY IN PERSON

1188 Eagle St Mon 9:00AM-1PM Wed noon-3PM (Jan only) Thurs 12-3PM (Jan only) & 6-8

Fri 9:00AM-1PM Sat 9:00AM - Noon

Fault Line Oil Corp 652 Derrick Rd Bradford, PA 16701

SWIS S/B/L ADDRESS & LEGAL DESCRIPTION & CK DIGIT

044200 5.004-1-34.1/1

Address: 19936 Powell-Kester #1

Town of: Freedom

School: Yorkshire/pioneer

NYS Tax & Finance School District Code:

733 - Gas well **Roll Sect.** 1

0.01

Account No. 1010

Account No. 101

Parcel Acreage:

Bank Code

Estimated State Aid: CNTY 21,300,484

7,326

7,326

100.00

TOWN 92,000

PROPERTY TAXPAYER'S BILL OF RIGHTS

The Total Assessed Value of this property is:

The Uniform Percentage of Value used to establish assessments in your municipality was:

The assessor estimates the Full Market Value of this property as of July 1, 2015 was:

If you feel your assessment is too high, you have the right to seek a reduction in the future. For further information, please talk to your assessor or go to www.cattco.org/real_property. Please note that the period for filing complaints

on the above assessment has passed.

Exemption	Value	Tax Purpose	Full Value Estimate	Exemption	Value	Tax Purpose	Full Value Estimate
Exchiption	v aruc	Tux Turpose	I dii value Estillate	Excliption	v aruc	Tax Turpose	Tull value Estillate

PROPERTY TAXES Taxing Purpose	Total Tax Levy	% Change From <u>Prior Year</u>	Taxable Assessed Value or Units	Rates per \$1000 or per Unit	Tax Amount
County Tax - 2017	54,596,538	2.2	7,326.00	12.854959	94.18
Town Tax - 2017	486,474	0.5	7,326.00	4.152014	30.42
School Relevy					108.88
Arcade Fire TOTAL	45,669	-13.8	7,326.00	.542396	3.97
If 65 or over, and this is your pr	rimary residence, you may be				
eligible for a Sr. Citizen exemp	tion. You must apply by 3/1.				
For more information, call your	assessor at 716/492-0961				

Property description(s): 1205MCF 31-009-19936
PENALTY SCHEDULE Penalty/Interest Amount

PENALTY SCHEDULE	Penalty/Interest	Amount	Total Due
Due By: 01/31/2017	0.00	237.45	237.45
02/28/2017	2.37	237.45	239.82
03/31/2017	4.75	237.45	242.20

TOTAL TAXES DUE

\$237.45

Apply For Third Party Notification By: 12/15/2017

Taxes paid by _____CA CH

CHECK BOX [] AND RETURN ENTIRE BILL FOR RECEIPT

Bill No. 001340 2017 TOWN & COUNTY TAXES 044200 5.004-1-34.1/1 RECEIVER'S STUB Freedom Town of: 237.45 Bank Code Pay By: 01/31/2017 0.00 237.45 School: Yorkshire/pioneer 02/28/2017 2.37 237.45 239.82 Property Address: 19936 Powell-Kester #1 TOTAL TAXES DUE 03/31/2017 4.75 237.45 242.20 \$237.45



* For Fiscal Year 01/01/2017 to 12/31/2017

* Warrant Date 01/01/2017

Bill No. Sequence No.

0.01

001341

Page No.

1364 1 of 1

MAKE CHECKS PAYABLE TO:

Freedom Tax Collector 1188 Eagle Street POB 89 Sandusky, NY 14133

TO PAY IN PERSON 1188 Eagle St Mon 9:00AM-1PM Wed noon-3PM (Jan only) Thurs 12-3PM (Jan only) & 6-8

Fri 9:00AM-1PM

Sat 9:00AM - Noon

716-492-0961 ext 1

Oxford Exploration Co 4380 S Syracuse St Ste 610

Denver, ČO 80237

SWIS S/B/L ADDRESS & LEGAL DESCRIPTION & CK DIGIT

13.002-1-21.1/1 044200

Address: 15603 Boberg #1

Town of: Freedom

School: Yorkshire/pioneer

NYS Tax & Finance School District Code:

733 - Gas well Roll Sect. 1

Parcel Acreage: Account No. 1012

Bank Code

CNTY 21,300,484 **Estimated State Aid:**

100.00

0

TOWN 92,000

PROPERTY TAXPAYER'S BILL OF RIGHTS

The Total Assessed Value of this property is:

For more information, call your assessor at 716/492-0961

The Uniform Percentage of Value used to establish assessments in your municipality was:

The assessor estimates the Full Market Value of this property as of July 1, 2015 was:

If you feel your assessment is too high, you have the right to seek a reduction in the future. For further information, please talk to your assessor or go to www.cattco.org/real_property. Please note that the period for filing complaints on the above assessment has passed.

Value Tax Purpose Full Value Estimate Value Exemption Exemption Tax Purpose Full Value Estimate

PROPERTY TAXES Taxing Purpose	Total Tax Levy	% Change From <u>Prior Year</u>	Taxable Assessed Value or Units	Rates per \$1000 or per Unit	Tax Amount
County Tax - 2017	54,596,538	2.2	0.00	12.854959	0.00
Town Tax - 2017	486,474	0.5	0.00	4.152014	0.00
Arcade Fire TO	TAL 45,669	-13.8	0.00	.542396	0.00
If 65 or over, and this is yo	our primary residence, you may be				
eligible for a Sr. Citizen ex	emption. You must apply by 3/1.				

Property description(s): 0 Mcf

PENALTY SCHEDULE Penalty/Interest Due By:

Amount

Total Due

TOTAL TAXES DUE

\$0.00

Apply For Third Party Notification By: 12/15/2017

CHECK BOX [] AND RETURN ENTIRE BILL FOR RECEIPT

2017 TOWN & COUNTY TAXES RECEIVER'S STUB

Freedom Town of: School: Yorkshire/pioneer

Property Address: 15603 Boberg #1

Pay By:

Bill No. 001341 044200 13.002-1-21.1/1

Bank Code

TOTAL TAXES DUE

\$0.00

Oxford Exploration Co 4380 S Syracuse St Ste 610 Denver, ČO 80237



* For Fiscal Year 01/01/2017 to 12/31/2017

* Warrant Date 01/01/2017

Page No.

Bill No.

Sequence No. 1365 1 of 1

001342

MAKE CHECKS PAYABLE TO:

Freedom Tax Collector 1188 Eagle Street POB 89 Sandusky, NY 14133

716-492-0961 ext 1

TO PAY IN PERSON 1188 Eagle St Mon 9:00AM-1PM

Wed noon-3PM (Jan only) Thurs 12-3PM (Jan only) & 6-8

Fri 9:00AM-1PM Sat 9:00AM - Noon

Oxford Exploration Co 4380 S Syracuse St Ste 610

Denver, ČO 80237

SWIS S/B/L ADDRESS & LEGAL DESCRIPTION & CK DIGIT

13.004-1-7./1 044200 Address: 15761 Sitek #1 Town of: Freedom

School: Yorkshire/pioneer

NYS Tax & Finance School District Code:

733 - Gas well Roll Sect. 1

Parcel Acreage:

Account No.

Bank Code

CNTY 21,300,484 **Estimated State Aid:**

0

0.00

TOWN 92,000

PROPERTY TAXPAYER'S BILL OF RIGHTS

The Total Assessed Value of this property is:

The Uniform Percentage of Value used to establish assessments in your municipality was: 100.00 The assessor estimates the Full Market Value of this property as of July 1, 2015 was:

If you feel your assessment is too high, you have the right to seek a reduction in the future. For further information, please talk to your assessor or go to www.cattco.org/real_property. Please note that the period for filing complaints

on the above assessment has passed.

For more information, call your assessor at 716/492-0961

Value Tax Purpose Full Value Estimate Value Exemption Exemption Tax Purpose Full Value Estimate

PROPERTY TAXE	E <u>S</u>		% Change From	Taxable Assessed Value or Units	Rates per \$1000	
Taxing Purpose		Total Tax Levy	Prior Year		or per Unit	Tax Amount
County Tax - 2017		54,596,538	2.2	0.00	12.854959	0.00
Town Tax - 2017		486,474	0.5	0.00	4.152014	0.00
Arcade Fire	TOTAL	45,669	-13.8	0.00	.542396	0.00
If 65 or over, and thi	is is your prima	ry residence, you may be				
eligible for a Sr. Citi	izen exemption.	You must apply by 3/1.				

Property description(s): 0 Mcf PENALTY SCHEDULE Penalty/Interest

Due By:

Town of:

Amount

Total Due

TOTAL TAXES DUE

\$0.00

Apply For Third Party Notification By: 12/15/2017

CHECK BOX [] AND RETURN ENTIRE BILL FOR RECEIPT

2017 TOWN & COUNTY TAXES RECEIVER'S STUB

School: Yorkshire/pioneer

Freedom

Property Address: 15761 Sitek #1 Pay By:

044200 13.004-1-7./1

Bank Code

Bill No.

TOTAL TAXES DUE

\$0.00

001342

Oxford Exploration Co 4380 S Syracuse St Ste 610 Denver, ČO 80237



* For Fiscal Year 01/01/2017 to 12/31/2017

* Warrant Date 01/01/2017

Bill No. Sequence No. Page No.

001343

1366 1 of 1

TO PAY IN PERSON

MAKE CHECKS PAYABLE TO: Freedom Tax Collector

1188 Eagle Street POB 89 Sandusky, NY 14133

716-492-0961 ext 1

1188 Eagle St Mon 9:00AM-1PM Wed noon-3PM (Jan only) Thurs 12-3PM (Jan only) & 6-8

Fri 9:00AM-1PM Sat 9:00AM - Noon

Oxford Exploration Co 4380 S Syracuse St Ste 610 Denver, ČO 802037

SWIS S/B/L ADDRESS & LEGAL DESCRIPTION & CK DIGIT

14.001-1-20.1/1 044200

Address: 15669 Newland #1

Town of: Freedom

School: Yorkshire/pioneer

NYS Tax & Finance School District Code:

733 - Gas well Roll Sect. 1

Parcel Acreage: 0.00

Account No. 1016

Bank Code

CNTY 21,300,484 **Estimated State Aid:** 0

100.00

TOWN 92,000

PROPERTY TAXPAYER'S BILL OF RIGHTS

The Total Assessed Value of this property is:

For more information, call your assessor at 716/492-0961

The Uniform Percentage of Value used to establish assessments in your municipality was: The assessor estimates the Full Market Value of this property as of July 1, 2015 was:

If you feel your assessment is too high, you have the right to seek a reduction in the future. For further information, please talk to your assessor or go to www.cattco.org/real_property. Please note that the period for filing complaints on the above assessment has passed.

Value Tax Purpose Full Value Estimate Value Exemption Exemption Tax Purpose Full Value Estimate

PROPERTY TAXES			% Change From	Taxable Assessed Value or Units	Rates per \$1000	
Taxing Purpose		Total Tax Levy	Prior Year		or per Unit	Tax Amount
County Tax - 2017		54,596,538	2.2	0.00	12.854959	0.00
Town Tax - 2017		486,474	0.5	0.00	4.152014	0.00
Arcade Fire	TOTAL	45,669	-13.8	0.00	.542396	0.00
If 65 or over, and this is	s your primary	residence, you may be				
eligible for a Sr. Citizen	exemption.	You must apply by 3/1.				

Property description(s): 0 Mcf

PENALTY SCHEDULE Penalty/Interest Due By:

Amount

Total Due

TOTAL TAXES DUE

\$0.00

Apply For Third Party Notification By: 12/15/2017

CHECK BOX [] AND RETURN ENTIRE BILL FOR RECEIPT

2017 TOWN & COUNTY TAXES RECEIVER'S STUB

Town of: Freedom

School: Yorkshire/pioneer Property Address: 15669 Newland #1 Pay By:

Bill No. 001343 044200 14.001-1-20.1/1

Bank Code

TOTAL TAXES DUE

\$0.00

Oxford Exploration Co 4380 S Syracuse St Ste 610 Denver, CO 802037



* For Fiscal Year 01/01/2017 to 12/31/2017

* Warrant Date 01/01/2017

Bill No. Sequence No.

001344

Page No. 1 of 1

1367

MAKE CHECKS PAYABLE TO:

Freedom Tax Collector 1188 Eagle Street POB 89 Sandusky, NY 14133

716-492-0961 ext 1

TO PAY IN PERSON

Sat 9:00AM - Noon

1188 Eagle St Mon 9:00AM-1PM Wed noon-3PM (Jan only) Thurs 12-3PM (Jan only) & 6-8 Fri 9:00AM-1PM

Oxford Exploration Co 4380 S Syracuse St Ste 610

Denver, ČO 80237

SWIS S/B/L ADDRESS & LEGAL DESCRIPTION & CK DIGIT

14.003-1-3./1 044200 Address: 15668 Meides #1

Town of: Freedom

School: Yorkshire/pioneer

NYS Tax & Finance School District Code:

733 - Gas well Roll Sect. 1

Parcel Acreage: 0.01

Account No.

Bank Code

CNTY 21,300,484 **Estimated State Aid:** 0

100.00

TOWN 92,000

PROPERTY TAXPAYER'S BILL OF RIGHTS

The Total Assessed Value of this property is:

For more information, call your assessor at 716/492-0961

The Uniform Percentage of Value used to establish assessments in your municipality was:

The assessor estimates the Full Market Value of this property as of July 1, 2015 was:

If you feel your assessment is too high, you have the right to seek a reduction in the future. For further information, please talk to your assessor or go to www.cattco.org/real_property. Please note that the period for filing complaints on the above assessment has passed.

Value Tax Purpose Full Value Estimate Value Exemption Exemption Tax Purpose Full Value Estimate

PROPERTY TAXES	<u> </u>	Tatal Tan I am	% Change From	Taxable Assessed Value or Units	Rates per \$1000	T 44
Taxing Purpose		Total Tax Levy	<u>Prior Year</u>		<u>or per Unit</u>	Tax Amount
County Tax - 2017		54,596,538	2.2	0.00	12.854959	0.00
Town Tax - 2017		486,474	0.5	0.00	4.152014	0.00
Arcade Fire	TOTAL	45,669	-13.8	0.00	.542396	0.00
If 65 or over, and this	is your prima	ry residence, you may be				
eligible for a Sr. Citize	en exemption.	You must apply by 3/1.				

Property description(s): 0 Mcf

PENALTY SCHEDULE Penalty/Interest Due By:

Amount

Total Due

TOTAL TAXES DUE

\$0.00

Apply For Third Party Notification By: 12/15/2017

CHECK BOX [] AND RETURN ENTIRE BILL FOR RECEIPT

2017 TOWN & COUNTY TAXES RECEIVER'S STUB

Town of:

Freedom

School: Yorkshire/pioneer Property Address: 15668 Meides #1

Pay By:

001344 044200 14.003-1-3./1

Bank Code

Bill No.

TOTAL TAXES DUE

\$0.00

Oxford Exploration Co 4380 S Syracuse St Ste 610 Denver, ČO 80237



* For Fiscal Year 01/01/2017 to 12/31/2017

* Warrant Date 01/01/2017

1 of 1

Bill No.

001345 Sequence No.

Page No.

1368

MAKE CHECKS PAYABLE TO:

Freedom Tax Collector 1188 Eagle Street POB 89 Sandusky, NY 14133

716-492-0961 ext 1

TO PAY IN PERSON

Sat 9:00AM - Noon

1188 Eagle St Mon 9:00AM-1PM Wed noon-3PM (Jan only) Thurs 12-3PM (Jan only) & 6-8 Fri 9:00AM-1PM

Oxford Exploration Co 4380 S Syracuse St Ste 610

Denver, ČO 80237

SWIS S/B/L ADDRESS & LEGAL DESCRIPTION & CK DIGIT

14.003-1-4./1 044200 Address: 15602 Jones #1 Town of: Freedom

School: Yorkshire/pioneer

NYS Tax & Finance School District Code:

733 - Gas well Roll Sect. 1 Parcel Acreage: 0.00

Account No.

Estimated State Aid:

Bank Code

CNTY 21,300,484

TOWN 92,000

PROPERTY TAXPAYER'S BILL OF RIGHTS

The Total Assessed Value of this property is:

For more information, call your assessor at 716/492-0961

0

The Uniform Percentage of Value used to establish assessments in your municipality was:

100.00

The assessor estimates the Full Market Value of this property as of July 1, 2015 was:

If you feel your assessment is too high, you have the right to seek a reduction in the future. For further information, please talk to your assessor or go to www.cattco.org/real_property. Please note that the period for filing complaints on the above assessment has passed.

Value Tax Purpose Full Value Estimate Value Exemption Exemption Tax Purpose Full Value Estimate

PROPERTY TAXES Taxing Purpose	<u> </u>	Total Tax Levy	% Change From <u>Prior Year</u>	Taxable Assessed Value or Units	Rates per \$1000 or per Unit	Tax Amount
County Tax - 2017		54,596,538	2.2	0.00	12.854959	0.00
Town Tax - 2017		486,474	0.5	0.00	4.152014	0.00
Arcade Fire	TOTAL	45,669	-13.8	0.00	.542396	0.00
If 65 or over, and this	is your primar	ry residence, you may be				
eligible for a Sr. Citize	en exemption.	You must apply by 3/1.				

Property description(s): 0 Mcf

PENALTY SCHEDULE Penalty/Interest Due By:

Amount

Total Due

TOTAL TAXES DUE

\$0.00

Apply For Third Party Notification By: 12/15/2017

CHECK BOX [] AND RETURN ENTIRE BILL FOR RECEIPT

2017 TOWN & COUNTY TAXES RECEIVER'S STUB

Town of: Freedom School:

Property Address:

Yorkshire/pioneer 15602 Jones #1

Pay By:

Bill No. 001345 044200 14.003-1-4./1

Bank Code

TOTAL TAXES DUE

\$0.00

Oxford Exploration Co 4380 S Syracuse St Ste 610 Denver, ČO 80237



* For Fiscal Year 01/01/2017 to 12/31/2017

* Warrant Date 01/01/2017

Bill No. Sequence No.

001346 1369

Page No. 1 of 1

MAKE CHECKS PAYABLE TO:

Freedom Tax Collector 1188 Eagle Street POB 89 Sandusky, NY 14133

716-492-0961 ext 1

TO PAY IN PERSON

1188 Eagle St Mon 9:00AM-1PM Wed noon-3PM (Jan only) Thurs 12-3PM (Jan only) & 6-8

Fri 9:00AM-1PM Sat 9:00AM - Noon

Stedman Energy Inc. PO Box 1006 Chautaqua, NY 14722

SWIS S/B/L ADDRESS & LEGAL DESCRIPTION & CK DIGIT

5.004-1-29./2 044200 Address: Bixby Hill Rd Town of: Freedom

School: Yorkshire/pioneer

NYS Tax & Finance School District Code:

733 - Gas well Roll Sect. 1 Parcel Acreage: 0.01

188

188

100.00

Account No.

Bank Code

Estimated State Aid:

CNTY 21,300,484

TOWN 92,000

PROPERTY TAXPAYER'S BILL OF RIGHTS

The Total Assessed Value of this property is:

For more information, call your assessor at 716/492-0961

The Uniform Percentage of Value used to establish assessments in your municipality was:

The assessor estimates the Full Market Value of this property as of July 1, 2015 was:

If you feel your assessment is too high, you have the right to seek a reduction in the future. For further information, please talk to your assessor or go to www.cattco.org/real_property. Please note that the period for filing complaints on the above assessment has passed.

Value Tax Purpose Full Value Estimate Value Exemption Exemption Tax Purpose Full Value Estimate

PROPERTY TAXES		% Change From	Taxable Assessed Value or Units	Rates per \$1000	
Taxing Purpose	Total Tax Levy	Prior Year		or per Unit	Tax Amount
County Tax - 2017	54,596,538	2.2	188.00	12.854959	2.42
Town Tax - 2017	486,474	0.5	188.00	4.152014	0.78
If 65 or over, and this is your j	primary residence, you may be				
eligible for a Sr. Citizen exem	ption. You must apply by 3/1.				

Property	description(s): 98	31-009-23534		
PENALT	Y SCHEDULE	Penalty/Interest	Amount	Total Due
Due By:	01/31/2017	0.00	3.20	3.20
	02/28/2017	0.03	3.20	3.23
	03/31/2017	0.06	3.20	3.26

TOTAL TAXES DUE

\$3.20

Apply For Third Party Notification By: 12/15/2017

CHECK BOX [] AND RETURN ENTIRE BILL FOR RECEIPT

Bill No. 001346 2017 TOWN & COUNTY TAXES 044200 5.004-1-29./2 RECEIVER'S STUB Freedom Town of: Pay By: 01/31/2017 **Bank Code** 0.00 3.20 3.20 School: Yorkshire/pioneer 02/28/2017 0.03 3.20 3.23 Property Address: Bixby Hill Rd TOTAL TAXES DUE 03/31/2017 0.06 3.20 3.26 \$3.20

Stedman Energy Inc. PO Box 1006 Chautaqua, NY 14722



* For Fiscal Year 01/01/2017 to 12/31/2017

* Warrant Date 01/01/2017

Bill No. Sequence No. Page No.

001347

1370 1 of 1

MAKE CHECKS PAYABLE TO:

Freedom Tax Collector 1188 Eagle Street POB 89 Sandusky, NY 14133

716-492-0961 ext 1

TO PAY IN PERSON

1188 Eagle St Mon 9:00AM-1PM Wed noon-3PM (Jan only) Thurs 12-3PM (Jan only) & 6-8

Fri 9:00AM-1PM Sat 9:00AM - Noon

Robinson Melvin J 6204 Sm 307 Midland, TX 79706 SWIS S/B/L ADDRESS & LEGAL DESCRIPTION & CK DIGIT

044200 6.003-4-41 Address: Bray Rd Town of: Freedom

School: Yorkshire/pioneer

NYS Tax & Finance School District Code:

6,200

6,200

100.00

322 - Rural vac>10 Roll Sect. 1

15.50

Parcel Acreage: Account No.

Bank Code

Estimated State Aid:

CNTY 21,300,484

TOWN 92,000

PROPERTY TAXPAYER'S BILL OF RIGHTS

The Total Assessed Value of this property is:

The Uniform Percentage of Value used to establish assessments in your municipality was: The assessor estimates the Full Market Value of this property as of July 1, 2015 was:

If you feel your assessment is too high, you have the right to seek a reduction in the future. For further information, please talk to your assessor or go to www.cattco.org/real_property. Please note that the period for filing complaints

on the above assessment has passed.

Value Tax Purpose Full Value Estimate Value Exemption Exemption Tax Purpose Full Value Estimate 6,200 CO/TOWN/SCH Withdrawal 6,200

PROPERTY TAXE	E <u>S</u>		% Change From	Taxable Assessed Value or Units	Rates per \$1000	
Taxing Purpose		Total Tax Levy	Prior Year		or per Unit	Tax Amount
County Tax - 2017		54,596,538	2.2	0.00	12.854959	0.00
Town Tax - 2017		486,474	0.5	0.00	4.152014	0.00
Arcade Fire	TOTAL	45,669	-13.8	0.00	.542396	0.00
If 65 or over, and thi	is is your prima	ry residence, you may be				
eligible for a Sr. Citi	izen exemption.	You must apply by 3/1.				

Property description(s): 31/32 06 03

Due By:

Town of:

School:

Property Address:

Roadways

PENALTY SCHEDULE Penalty/Interest

Freedom

Bray Rd

Yorkshire/pioneer

For more information, call your assessor at 716/492-0961

Amount

Roger Abell Sub Div

Total Due

TOTAL TAXES DUE

\$0.00

Apply For Third Party Notification By: 12/15/2017

CHECK BOX [] AND RETURN ENTIRE BILL FOR RECEIPT

2017 TOWN & COUNTY TAXES RECEIVER'S STUB

Pay By:

Bill No. 044200

001347 6.003-4-41

Bank Code

TOTAL TAXES DUE

\$0.00

Robinson Melvin J 6204 Sm 307 Midland, TX 79706



* For Fiscal Year 01/01/2017 to 12/31/2017

* Warrant Date 01/01/2017

Bill No. Sequence No.

001348 1371

Page No. 1 of 1

MAKE CHECKS PAYABLE TO:

Freedom Tax Collector 1188 Eagle Street POB 89 Sandusky, NY 14133

716-492-0961 ext 1

TO PAY IN PERSON

1188 Eagle St Mon 9:00AM-1PM Wed noon-3PM (Jan only) Thurs 12-3PM (Jan only) & 6-8

Fri 9:00AM-1PM Sat 9:00AM - Noon

National Fuel

Attn: Real Property Tax Servic 6363 Main St

Williamsville, NY 14221-5887

SWIS S/B/L ADDRESS & LEGAL DESCRIPTION & CK DIGIT

542.000-9914-123.700/288 044200

Address: Special Franchise

Town of: Freedom

School: Yorkshire/pioneer

NYS Tax & Finance School District Code:

861 - Elec & gas Roll Sect. 5

0.01

Parcel Acreage:

Account No.

Bank Code

CNTY 21,300,484 **Estimated State Aid:**

187.084

100.00

187,084

TOWN 92,000

PROPERTY TAXPAYER'S BILL OF RIGHTS

The Total Assessed Value of this property is:

The Uniform Percentage of Value used to establish assessments in your municipality was: The assessor estimates the Full Market Value of this property as of July 1, 2015 was:

If you feel your assessment is too high, you have the right to seek a reduction in the future. For further information, please talk to your assessor or go to www.cattco.org/real_property. Please note that the period for filing complaints on the above assessment has passed.

For more information, call your assessor at 716/492-0961

Value Tax Purpose Full Value Estimate Value Exemption Exemption Tax Purpose Full Value Estimate

PROPERTY TAXE Taxing Purpose	E <u>S</u>	Total Tax Levy	% Change From <u>Prior Year</u>	Taxable Assessed Value or Units	Rates per \$1000 or per Unit	Tax Amount
County Tax - 2017		54,596,538	2.2	187,084.00	12.854959	2,404.96
Town Tax - 2017		486,474	0.5	187,084.00	4.152014	776.78
Arcade Fire	TOTAL	45,669	-13.8	187,084.00	.542396	101.47
If 65 or over, and thi	s is your prima	ry residence, you may be				
eligible for a Sr. Citi	zen exemption	You must apply by 3/1.				

Property description(s): Town Of Freedom 1.0000 Pioneer

Due By: 01/31/2017 0.00 3,283.21	3,283.21
02/28/2017 32.83 3,283.21	3,316.04
03/31/2017 65.66 3,283.21	3,348.87

TOTAL TAXES DUE

\$3,283.21

\$3,283.21

Apply For Third Party Notification By: 12/15/2017

CHECK BOX [] AND RETURN ENTIRE BILL FOR RECEIPT

Bill No. 001348 2017 TOWN & COUNTY TAXES 542.000-9914-123.700/288 RECEIVER'S STUB 044200 Freedom Town of: **Bank Code** Pay By: 01/31/2017 0.00 3.283.21 3.283.21 School: Yorkshire/pioneer 02/28/2017 32.83 3,283.21 3,316.04 Property Address: TOTAL TAXES DUE Special Franchise 03/31/2017 3,283.21 3,348.87 65.66

National Fuel Attn: Real Property Tax Servic 6363 Main St

Williamsville, NY 14221-5887



* For Fiscal Year 01/01/2017 to 12/31/2017

* Warrant Date 01/01/2017

Bill No. Sequence No.

001349 1372

Page No. 1 of 1

MAKE CHECKS PAYABLE TO:

Freedom Tax Collector 1188 Eagle Street POB 89 Sandusky, NY 14133

716-492-0961 ext 1

TO PAY IN PERSON

1188 Eagle St Mon 9:00AM-1PM Wed noon-3PM (Jan only) Thurs 12-3PM (Jan only) & 6-8 Fri 9:00AM-1PM

Sat 9:00AM - Noon

Niagara Mohawk Power Corp Real Estate Tax Dept 300 Erie Blvd West Syracuse, NY 13202

SWIS S/B/L ADDRESS & LEGAL DESCRIPTION & CK DIGIT

542.000-9914-132.350/188 044200

Address: Special Franchise

Town of: Freedom

School: Yorkshire/pioneer

NYS Tax & Finance School District Code:

400.188

100.00

400.188

861 - Elec & gas Roll Sect. 5

0.01

Parcel Acreage: Account No.

Bank Code

Estimated State Aid:

CNTY 21,300,484

TOWN 92,000

PROPERTY TAXPAYER'S BILL OF RIGHTS

The Total Assessed Value of this property is:

The Uniform Percentage of Value used to establish assessments in your municipality was: The assessor estimates the Full Market Value of this property as of July 1, 2015 was:

If you feel your assessment is too high, you have the right to seek a reduction in the future. For further information, please talk to your assessor or go to www.cattco.org/real_property. Please note that the period for filing complaints

on the above assessment has passed.

Exemption	Value	Tax Purpose	Full Value Estimate	Exemption	Value	Tax Purpose	Full Value Estimate
------------------	-------	-------------	---------------------	------------------	-------	-------------	---------------------

PROPERTY TAX Taxing Purpose	<u>ES</u>	Total Tax Levy	% Change From <u>Prior Year</u>	Taxable Assessed Value or Units	Rates per \$1000 or per Unit	Tax Amount
County Tax - 2017		54,596,538	2.2	400,188.00	12.854959	5,144.40
Town Tax - 2017		486,474	0.5	400,188.00	4.152014	1,661.59
Arcade Fire	TOTAL	45,669	-13.8	200,094.00	.542396	108.53
Delevan Fire	TOTAL	10,000	0.0	9,669.00	.422232	4.08
If 65 or over, and this is your primary residence, you may be						
eligible for a Sr. Cit	tizen exemption.	You must apply by 3/1.				

Property description(s): Town Of Freedom

For more information, call your assessor at 716/492-0961

1.0000 Pioneer

PENALTY SCHEDULE Penalty/Interest Amount Due By: 01/31/2017 0.00 6,918.60 02/28/2017 69.19 6,918.60 03/31/2017 138.37 6,918.60 **Total Due** 6,918.60 6,987.79 7,056.97

TOTAL TAXES DUE

\$6,918.60

Apply For Third Party Notification By: 12/15/2017

CHECK BOX [] AND RETURN ENTIRE BILL FOR RECEIPT

2017 TOWN & COUNTY TAXES RECEIVER'S STUB

Pay By: 01/31/2017 0.00 6.918.60 02/28/2017 69.19 6,918.60 03/31/2017 138.37 6,918.60 6.918.60

044200

542.000-9914-132.350/188 **Bank Code**

6,987.79 TOTAL TAXES DUE 7,056.97

Bill No.

\$6,918.60

001349

Niagara Mohawk Power Corp Real Estate Tax Dept 300 Erie Blvd West Syracuse, NY 13202

Freedom

Yorkshire/pioneer

Special Franchise

Town of:

School:

Property Address:



* For Fiscal Year 01/01/2017 to 12/31/2017

* Warrant Date 01/01/2017

Bill No. Sequence No.

001350 1373

Page No. 1 of 1

MAKE CHECKS PAYABLE TO:

Freedom Tax Collector 1188 Eagle Street POB 89 Sandusky, NY 14133

716-492-0961 ext 1

TO PAY IN PERSON 1188 Eagle St Mon 9:00AM-1PM Wed noon-3PM (Jan only) Thurs 12-3PM (Jan only) & 6-8

Fri 9:00AM-1PM Sat 9:00AM - Noon

Time Warner Tax Dept PO Box 7467

Charlotte, NC 28241-7467

SWIS S/B/L ADDRESS & LEGAL DESCRIPTION & CK DIGIT

044200 542.000-9914-999.984/188

Address: Special Franchise

Town of: Freedom

School: Yorkshire/pioneer

NYS Tax & Finance School District Code:

869 - Television Roll Sect. 5

Parcel Acreage: 0.01

Account No.

Bank Code

CNTY 21,300,484 **Estimated State Aid:**

32.530

TOWN 92,000

PROPERTY TAXPAYER'S BILL OF RIGHTS

The Total Assessed Value of this property is:

The Uniform Percentage of Value used to establish assessments in your municipality was: 100.00 The assessor estimates the Full Market Value of this property as of July 1, 2015 was: 32.530

If you feel your assessment is too high, you have the right to seek a reduction in the future. For further information, please talk to your assessor or go to www.cattco.org/real_property. Please note that the period for filing complaints on the above assessment has passed.

Value Tax Purpose Full Value Estimate Value Exemption Exemption Tax Purpose Full Value Estimate

PROPERTY TAXE	E <u>S</u>		% Change From	Taxable Assessed Value or Units	Rates per \$1000	
Taxing Purpose		Total Tax Levy	Prior Year	Tunuse Tablessed Value of Chills	or per Unit	Tax Amount
County Tax - 2017		54,596,538	2.2	32,530.00	12.854959	418.17
Town Tax - 2017		486,474	0.5	32,530.00	4.152014	135.07
Arcade Fire	TOTAL	45,669	-13.8	32,530.00	.542396	17.64
If 65 or over, and this is your primary residence, you may be						
eligible for a Sr. Citizen exemption. You must apply by 3/1.						
For more information, call your assessor at 716/492-0961						

1.0000 Pioneer Property description(s): Town Of Freedom

PENALTY SCHEDULE	Penalty/Interest	Amount	Total Due
Due By: 01/31/2017	0.00	570.88	570.88
02/28/2017	5.71	570.88	576.59
03/31/2017	11.42	570.88	582.30

TOTAL TAXES DUE

\$570.88

\$570.88

Apply For Third Party Notification By: 12/15/2017

CHECK BOX [] AND RETURN ENTIRE BILL FOR RECEIPT

Bill No. 2017 TOWN & COUNTY TAXES 001350 542.000-9914-999.984/188 RECEIVER'S STUB 044200 Freedom Town of: **Bank Code** Pay By: 01/31/2017 0.00 570.88 570.88 School: Yorkshire/pioneer 02/28/2017 5.71 570.88 576.59 Property Address: TOTAL TAXES DUE Special Franchise 03/31/2017 11.42 570.88 582.30

Time Warner Tax Dept PO Box 7467

Charlotte, NC 28241-7467



* For Fiscal Year 01/01/2017 to 12/31/2017

* Warrant Date 01/01/2017

Bill No. Sequence No.

001351 1374 1 of 1

Page No.

MAKE CHECKS PAYABLE TO:

Freedom Tax Collector

716-492-0961 ext 1

Sandusky, NY 14133

1188 Eagle Street POB 89

TO PAY IN PERSON

1188 Eagle St Mon 9:00AM-1PM Wed noon-3PM (Jan only) Thurs 12-3PM (Jan only) & 6-8

Fri 9:00AM-1PM Sat 9:00AM - Noon

Verizon New York Inc PO Box 2749 Addison, TX 75001

SWIS S/B/L ADDRESS & LEGAL DESCRIPTION & CK DIGIT

542.000-9901-631.900/188 044200

Address: Special Franchise

Town of: Freedom School: Cuba-Rush Cent

NYS Tax & Finance School District Code:

1.810

100.00

866 - Telephone Roll Sect. 5

Parcel Acreage: 0.01

Account No.

Bank Code

Estimated State Aid:

CNTY 21,300,484

TOWN 92,000

PROPERTY TAXPAYER'S BILL OF RIGHTS

The Total Assessed Value of this property is:

The Uniform Percentage of Value used to establish assessments in your municipality was: The assessor estimates the Full Market Value of this property as of July 1, 2015 was:

1.810 If you feel your assessment is too high, you have the right to seek a reduction in the future. For further information, please talk to your assessor or go to www.cattco.org/real_property. Please note that the period for filing complaints

on the above assessment has passed.

Value Tax Purpose Full Value Estimate Value Exemption Exemption Tax Purpose Full Value Estimate

PROPERTY TAX	<u>ES</u>		% Change From	Taxable Assessed Value or Units	Rates per \$1000	
Taxing Purpose		Total Tax Levy	Prior Year		or per Unit	Tax Amount
County Tax - 2017		54,596,538	2.2	1,810.00	12.854959	23.27
Town Tax - 2017		486,474	0.5	1,810.00	4.152014	7.52
Arcade Fire	TOTAL	45,669	-13.8	905.00	.542396	0.49
Delevan Fire	TOTAL	10,000	0.0	815.00	.422232	0.34
Famersville Fire	TOTAL	18,920	-6.8	1.00	.922197	0.00
If 65 or over, and th	is is vour prima	ry residence, you may be				

eligible for a Sr. Citizen exemption. You must apply by 3/1. For more information, call your assessor at 716/492-0961

Property description(s): Town Of Freedom 0.0100 Cuba/rushford

PENALTY SCHEDULE	Penaity/Interest	<u>Amount</u>	Total Due
Due By: 01/31/2017	0.00	31.62	31.62
02/28/2017	0.32	31.62	31.94
03/31/2017	0.63	31.62	32.25

TOTAL TAXES DUE

0.63

\$31.62

\$31.62

Apply For Third Party Notification By: 12/15/2017

32.25

CHECK BOX [] AND RETURN ENTIRE BILL FOR RECEIPT

Bill No. 001351 2017 TOWN & COUNTY TAXES 044200 542.000-9901-631.900/188 RECEIVER'S STUB Freedom Town of: 31.62 Bank Code Pay By: 01/31/2017 0.00 31.62 School: Cuba-Rush Cent 02/28/2017 0.32 31.62 31.94 Property Address: TOTAL TAXES DUE Special Franchise 31.62

03/31/2017

Verizon New York Inc PO Box 2749 Addison, TX 75001



* For Fiscal Year 01/01/2017 to 12/31/2017

* Warrant Date 01/01/2017

Bill No. Sequence No.

001352 1375

Page No.

1375 1 of 1

MAKE CHECKS PAYABLE TO:

Freedom Tax Collector 1188 Eagle Street POB 89 Sandusky, NY 14133

716-492-0961 ext 1

TO PAY IN PERSON

Sat 9:00AM - Noon

1188 Eagle St Mon 9:00AM-1PM Wed noon-3PM (Jan only) Thurs 12-3PM (Jan only) & 6-8 Fri 9:00AM-1PM

Verizon New York Inc Duff& Phelps PO Box 2749 Addison, TX 75001

SWIS S/B/L ADDRESS & LEGAL DESCRIPTION & CK DIGIT

044200 542.000-9914-631.900/188

Address: Special Franchise

Town of: Freedom

School: Yorkshire/pioneer

NYS Tax & Finance School District Code:

179,176

100.00

179,176

866 - Telephone Roll Sect. 5

0.01

Parcel Acreage: Account No. 0673

Account No. 0073

Bank Code

Estimated State Aid:

CNTY 21,300,484

TOWN 92,000

PROPERTY TAXPAYER'S BILL OF RIGHTS

The Total Assessed Value of this property is:

The **Uniform Percentage of Value** used to establish assessments in your municipality was:

The assessor estimates the **Full Market Value** of this property **as of July 1, 2015 was:**

If you feel your assessment is too high, you have the right to seek a reduction in the future. For further information, please talk to your assessor or go to www.cattco.org/real_property. Please note that the period for filing complaints

on the above assessment has passed.

Exemption	Value	Tax Purpose	Full Value Estimate	Exemption	Value	Tax Purpose	Full Value Estimate
Exchiption	v aruc	Tux Turpose	I dii value Estillate	Excliption	v aruc	Tax Turpose	Tull value Estillate

PROPERTY TAX Taxing Purpose	<u>ES</u>	Total Tax Levy	% Change From <u>Prior Year</u>	Taxable Assessed Value or Units	Rates per \$1000 or per Unit	Tax Amount
County Tax - 2017		54,596,538	2.2	179,176.00	12.854959	2,303.30
Town Tax - 2017		486,474	0.5	179,176.00	4.152014	743.94
Arcade Fire	TOTAL	45,669	-13.8	89,588.00	.542396	48.59
Delevan Fire	TOTAL	10,000	0.0	80,629.00	.422232	34.04
Famersville Fire	TOTAL	18,920	-6.8	90.00	.922197	0.08
If 65 or over, and this is your primary residence, you may be						
eligible for a Sr. Cit	izen exemption	You must apply by 3/1.				

Property description(s): Town Of Freedom 0.9900 Pioneer

For more information, call your assessor at 716/492-0961

Due
129.95
161.25
192.55
1

TOTAL TAXES DUE

\$3,129.95

\$3,129.95

Apply For Third Party Notification By: 12/15/2017

Taxes paid by _____CA CH

CHECK BOX [] AND RETURN ENTIRE BILL FOR RECEIPT

Bill No. 2017 TOWN & COUNTY TAXES 001352 044200 542.000-9914-631.900/188 RECEIVER'S STUB Freedom Town of: 3,129.95 Bank Code Pay By: 01/31/2017 0.00 3.129.95 School: Yorkshire/pioneer 02/28/2017 31.30 3,129.95 3,161.25 Property Address: TOTAL TAXES DUE Special Franchise 03/31/2017 62.60 3,129.95 3,192.55

Verizon New York Inc Duff& Phelps PO Box 2749 Addison, TX 75001



* For Fiscal Year 01/01/2017 to 12/31/2017

MAKE CHECKS PAYABLE TO:

Freedom Tax Collector 1188 Eagle Street POB 89

Sandusky, NY 14133

716-492-0961 ext 1

* Warrant Date 01/01/2017

TO PAY IN PERSON
1188 Eagle St Mon 9:00AM-1PM

Wed noon-3PM (Jan only)

Fri 9:00AM-1PM

Sat 9:00AM - Noon

Thurs 12-3PM (Jan only) & 6-8

Bill No. Sequence No.

001353 1376

Page No.

1376 1 of 1

SWIS S/B/L ADDRESS & LEGAL DESCRIPTION & CK DIGIT

044200 5.004-1-31

Address: Bixby Hill Rd **Town of:** Freedom

School: Yorkshire/pioneer

NYS Tax & Finance School District Code:

380 - Pub Util Vac Roll Sect. 6
Parcel Dimensions: 50.00 X 75.00

2,200

2,200

100.00

Account No. 0659

Estimated State Aid:

Bank Code

CNTY 21,300,484

TOWN 92,000

.

Attn: Real Property Tax Servic 6363 Main St

0303 Main St

National Fuel

Williamsville, NY 14221-5887

PROPERTY TAXPAYER'S BILL OF RIGHTS

The Total Assessed Value of this property is:

The **Uniform Percentage of Value** used to establish assessments in your municipality was:

The assessor estimates the Full Market Value of this property as of July 1, 2015 was:

If you feel your assessment is too high, you have the right to seek a reduction in the future. For further information, please talk to your assessor or go to www.cattco.org/real_property. Please note that the period for filing complaints on the above assessment has passed.

Exemption Value Tax Purpose Full Value Estimate Exemption Value Tax Purpose Full Value Estimate

PROPERTY TAXE	E <u>S</u>		% Change From	Taxable Assessed Value or Units	Rates per \$1000	
Taxing Purpose		Total Tax Levy	Prior Year		or per Unit	Tax Amount
County Tax - 2017		54,596,538	2.2	2,200.00	12.854959	28.28
Town Tax - 2017		486,474	0.5	2,200.00	4.152014	9.13
Delevan Fire	TOTAL	10,000	0.0	2,200.00	.422232	0.93
If 65 or over, and this is your primary residence, you may be						
eligible for a Sr. Citizen exemption. You must apply by 3/1.						
For more information, call your assessor at 716/492-0961						

Property description(s): Lan	ia Only 1.00	Jou Pioneer	
PENALTY SCHEDULE	Penalty/Interest	Amount	Total Due
Due By: 01/31/2017	0.00	38.34	38.34
02/28/2017	0.38	38.34	38.72
03/31/2017	0.77	38.34	39.11

TOTAL TAXES DUE

\$38.34

Apply For Third Party Notification By: 12/15/2017

Taxes paid by _____CA CH

CHECK BOX [] AND RETURN ENTIRE BILL FOR RECEIPT

Bill No. 001353 2017 TOWN & COUNTY TAXES 044200 RECEIVER'S STUB 5.004-1-31 Freedom Town of: Pay By: 01/31/2017 **Bank Code** 0.00 38.34 38.34 School: Yorkshire/pioneer 02/28/2017 0.38 38.34 38.72 Property Address: Bixby Hill Rd TOTAL TAXES DUE 03/31/2017 0.77 38.34 39.11 \$38.34

National Fuel Attn: Real Property Tax Servic

6363 Main St Williamsville, NY 14221-5887



* For Fiscal Year 01/01/2017 to 12/31/2017

* Warrant Date 01/01/2017

Bill No. Sequence No. Page No.

001354

1377 1 of 1

MAKE CHECKS PAYABLE TO:

Freedom Tax Collector 1188 Eagle Street POB 89 Sandusky, NY 14133

716-492-0961 ext 1

TO PAY IN PERSON

Wed noon-3PM (Jan only)

Fri 9:00AM-1PM

Sat 9:00AM - Noon

1188 Eagle St Mon 9:00AM-1PM

Thurs 12-3PM (Jan only) & 6-8

642.000-9914-123.700/288 044200

Address: Outside Plant Town of: Freedom

Yorkshire/pioneer School:

NYS Tax & Finance School District Code:

53,566

100.00

53,566

SWIS S/B/L ADDRESS & LEGAL DESCRIPTION & CK DIGIT

875 - Elec-fossil Roll Sect. 6 Parcel Acreage: 0.01

Account No.

Estimated State Aid:

Bank Code

CNTY 21,300,484

TOWN 92,000

PROPERTY TAXPAYER'S BILL OF RIGHTS

6363 Main St

National Fuel Gas Dist. Corp.

Williamsville, NY 14221-5887

Real Property Tax Dept.

The Total Assessed Value of this property is:

For more information, call your assessor at 716/492-0961

The Uniform Percentage of Value used to establish assessments in your municipality was: The assessor estimates the Full Market Value of this property as of July 1, 2015 was:

If you feel your assessment is too high, you have the right to seek a reduction in the future. For further information, please talk to your assessor or go to www.cattco.org/real_property. Please note that the period for filing complaints on the above assessment has passed.

Value Tax Purpose Full Value Estimate Value Exemption Exemption Tax Purpose Full Value Estimate

PROPERTY TAXES Taxing Purpose		Total Tax Levy	% Change From <u>Prior Year</u>	Taxable Assessed Value or Units	Rates per \$1000 or per Unit	Tax Amount
County Tax - 2017		54,596,538	2.2	53,566.00	12.854959	688.59
Town Tax - 2017		486,474	0.5	53,566.00	4.152014	222.41
Arcade Fire	TOTAL	45,669	-13.8	53,566.00	.542396	29.05
If 65 or over, and this	is your primar	y residence, you may be				
eligible for a Sr. Citize	en exemption.	You must apply by 3/1.				

Property of	description(s): Loc	#888888 & 60903	1.0000 Pioneer	Gas Dist
PENALT	Y SCHEDULE	Penalty/Interest	Amount	Total Due
Due By:	01/31/2017	0.00	940.05	940.05
	02/28/2017	9.40	940.05	949.45
	03/31/2017	18.80	940.05	958.85

TOTAL TAXES DUE

\$940.05

001354

Apply For Third Party Notification By: 12/15/2017

Bill No.

CHECK BOX [] AND RETURN ENTIRE BILL FOR RECEIPT

2017 TOWN & COUNTY TAXES RECEIVER'S STUB Town of: Freedom Pay By: 01/31/2017 0.00 940.05 School: Yorkshire/pioneer 02/28/2017 9.40 940.05 Property Address: Outside Plant

National Fuel Gas Dist. Corp. Real Property Tax Dept. 6363 Main St Williamsville, NY 14221-5887

642.000-9914-123.700/288 044200 940.05 Bank Code 949.45 TOTAL TAXES DUE 940.05 958.85 03/31/2017 18.80 \$940.05



* For Fiscal Year 01/01/2017 to 12/31/2017

* Warrant Date 01/01/2017

Bill No. Sequence No.

001355

Page No. 1 of 1

1378

MAKE CHECKS PAYABLE TO:

Freedom Tax Collector 1188 Eagle Street POB 89 Sandusky, NY 14133

716-492-0961 ext 1

TO PAY IN PERSON

Sat 9:00AM - Noon

1188 Eagle St Mon 9:00AM-1PM Wed noon-3PM (Jan only) Thurs 12-3PM (Jan only) & 6-8 Fri 9:00AM-1PM

National Fuel Gas Supply Corp

Attn: Real Property Tax Servic

6363 Main St

Williamsville, NY 14221-5887

SWIS S/B/L ADDRESS & LEGAL DESCRIPTION & CK DIGIT

642.000-9914-123.710/288 044200

Address: Outside Plant Town of: Freedom

Yorkshire/pioneer School:

NYS Tax & Finance School District Code:

883 - Gas Trans Im Roll Sect. 6

0.01

Parcel Acreage:

Account No. 0660

Bank Code

CNTY 21,300,484 **Estimated State Aid:** 120,128

100.00

120,128

TOWN 92,000

PROPERTY TAXPAYER'S BILL OF RIGHTS

The Total Assessed Value of this property is:

The Uniform Percentage of Value used to establish assessments in your municipality was: The assessor estimates the Full Market Value of this property as of July 1, 2015 was:

If you feel your assessment is too high, you have the right to seek a reduction in the future. For further information, please talk to your assessor or go to www.cattco.org/real_property. Please note that the period for filing complaints

on the above assessment has passed.

Exemption	<u>Value</u>	Tax Purpose	Full Value Estimate	<u>Exemption</u>	<u>Value</u>	Tax Purpose	Full Value Estimate

PROPERTY TAXES		% Change From	Taxable Assessed Value or Units	Rates per \$1000	
Taxing Purpose	Total Tax Levy	Prior Year		or per Unit	Tax Amount
County Tax - 2017	54,596,538	2.2	120,128.00	12.854959	1,544.24
Town Tax - 2017	486,474	0.5	120,128.00	4.152014	498.77
Arcade Fire TOTAL	45,669	-13.8	120,128.00	.542396	65.16
If 65 or over, and this is your prima	ary residence, you may be				
eligible for a Sr. Citizen exemption	You must apply by 3/1.				
For more information, call your ass	sessor at 716/492-0961				

Property	description(s): Loc	#888888 1	.0000 Pioneer	Gas Trans
PENALT	Y SCHEDULE	Penalty/Interest	Amount	Total Due
Due By:	01/31/2017	0.00	2,108.17	2,108.17
	02/28/2017	21.08	2,108.17	2,129.25
	03/31/2017	42.16	2,108.17	2,150.33

TOTAL TAXES DUE

\$2,108.17

Apply For Third Party Notification By: 12/15/2017

CHECK BOX [] AND RETURN ENTIRE BILL FOR RECEIPT

Bill No. 001355 2017 TOWN & COUNTY TAXES 642.000-9914-123.710/288 RECEIVER'S STUB 044200 Town of: Freedom **Bank Code** Pay By: 01/31/2017 0.00 2.108.17 2.108.17 School: Yorkshire/pioneer 02/28/2017 21.08 2,108.17 2,129.25 Property Address: TOTAL TAXES DUE Outside Plant 03/31/2017 42.16 2,108.17 2,150.33 \$2,108.17

National Fuel Gas Supply Corp Attn: Real Property Tax Servic 6363 Main St Williamsville, NY 14221-5887



* For Fiscal Year 01/01/2017 to 12/31/2017

* Warrant Date 01/01/2017

Bill No. Sequence No.

Page No.

001356 1379

1 of 1

MAKE CHECKS PAYABLE TO:

Freedom Tax Collector 1188 Eagle Street POB 89 Sandusky, NY 14133

716-492-0961 ext 1

TO PAY IN PERSON 1188 Eagle St Mon 9:00AM-1PM Wed noon-3PM (Jan only)

Thurs 12-3PM (Jan only) & 6-8

Fri 9:00AM-1PM Sat 9:00AM - Noon

Niagara Mohawk Power Corp

Real Estate Tax Dept 300 Erie Blvd West Syracuse, NY 13202

SWIS S/B/L ADDRESS & LEGAL DESCRIPTION & CK DIGIT

642.000-9901-132.350/101 044200

Address: Elec Trans Line Town of: Freedom Cuba-Rush Cent **School:**

NYS Tax & Finance School District Code:

882 - Elec Trans I Roll Sect. 6

0.01

Parcel Acreage: Account No.

Bank Code

Estimated State Aid:

CNTY 21,300,484

TOWN 92,000

PROPERTY TAXPAYER'S BILL OF RIGHTS

The Total Assessed Value of this property is:

32.856 The Uniform Percentage of Value used to establish assessments in your municipality was: 100.00 The assessor estimates the Full Market Value of this property as of July 1, 2015 was: 32.856

If you feel your assessment is too high, you have the right to seek a reduction in the future. For further information, please talk to your assessor or go to www.cattco.org/real_property. Please note that the period for filing complaints

on the above assessment has passed.

For more information, call your assessor at 716/492-0961

Value Tax Purpose Full Value Estimate Value Exemption Exemption Tax Purpose Full Value Estimate

PROPERTY TAXE Taxing Purpose	<u> </u>	Total Tax Levy	% Change From Prior Year	Taxable Assessed Value or Units	Rates per \$1000 or per Unit	Tax Amount
Tuning Turpose		Total Tax Bery	11101 1 001		or per eme	<u> 1ux mount</u>
County Tax - 2017		54,596,538	2.2	32,856.00	12.854959	422.36
Town Tax - 2017		486,474	0.5	32,856.00	4.152014	136.42
Famersville Fire	TOTAL	18,920	-6.8	32,856.00	.922197	30.30
If 65 or over, and thi	s is your prima	ry residence, you may be				
eligible for a Sr. Citi	zen exemption.	You must apply by 3/1.				

Property description(s): Loc #712401 1.0000 Cuba/rushford Rsville Tap #801

PENALTY SCHEDULE	Penalty/Interest	Amount	Total Due	TOTAL TAYED DIE
Due By: 01/31/2017	0.00	589.08	589.08	TOTAL TAXES DUE
02/28/2017	5.89	589.08	594.97	
03/31/2017	11.78	589.08	600.86	

\$589.08

Apply For Third Party Notification By: 12/15/2017

CHECK BOX [] AND RETURN ENTIRE BILL FOR RECEIPT

Bill No. 001356 2017 TOWN & COUNTY TAXES 642.000-9901-132.350/101 RECEIVER'S STUB 044200 Freedom Town of: **Bank Code** Pay By: 01/31/2017 0.00 589.08 589.08 School: Cuba-Rush Cent 02/28/2017 5.89 589.08 594.97 Property Address: Elec Trans Line TOTAL TAXES DUE 03/31/2017 11.78 589.08 600.86 \$589.08



* For Fiscal Year 01/01/2017 to 12/31/2017

* Warrant Date 01/01/2017

Bill No. Sequence No.

001357 1380

Page No. 1 of 1

MAKE CHECKS PAYABLE TO:

Freedom Tax Collector 1188 Eagle Street POB 89 Sandusky, NY 14133

716-492-0961 ext 1

TO PAY IN PERSON

Sat 9:00AM - Noon

1188 Eagle St Mon 9:00AM-1PM Wed noon-3PM (Jan only) Thurs 12-3PM (Jan only) & 6-8 Fri 9:00AM-1PM

Niagara Mohawk Power Corp

Real Estate Tax Dept 300 Erie Blvd West Syracuse, NY 13202

SWIS S/B/L ADDRESS & LEGAL DESCRIPTION & CK DIGIT

642.000-9901-132.350/188 044200

Address: Outside Plant Town of: Freedom Cuba-Rush Cent School:

NYS Tax & Finance School District Code:

882 - Elec Trans I Roll Sect. 6 Parcel Acreage: 0.01

Account No.

Bank Code

CNTY 21,300,484 **Estimated State Aid:**

TOWN 92,000

PROPERTY TAXPAYER'S BILL OF RIGHTS The Total Assessed Value of this property is:

15.148 The Uniform Percentage of Value used to establish assessments in your municipality was: 100.00 The assessor estimates the Full Market Value of this property as of July 1, 2015 was: 15.148

If you feel your assessment is too high, you have the right to seek a reduction in the future. For further information, please talk to your assessor or go to www.cattco.org/real_property. Please note that the period for filing complaints

on the above assessment has passed.

Exemption	Value	Tax Purpose	Full Value Estimate	Exemption	Value	Tax Purpose	Full Value Estimate
------------------	-------	-------------	---------------------	------------------	-------	-------------	---------------------

PROPERTY TAXES	<u>S</u>		% Change From	Taxable Assessed Value or Units	Rates per \$1000	
Taxing Purpose		Total Tax Levy	Prior Year		or per Unit	Tax Amount
County Tax - 2017		54,596,538	2.2	15,148.00	12.854959	194.73
Town Tax - 2017		486,474	0.5	15,148.00	4.152014	62.89
Famersville Fire	TOTAL	18,920	-6.8	15,148.00	.922197	13.97
If 65 or over, and this is your primary residence, you may be						
eligible for a Sr. Citiz	en exemption	. You must apply by 3/1.				
For more information	, call your ass	sessor at 716/492-0961				

Property description(s): Loc	#888888	0.0329 Cuba/rushford	Elec Dist
PENALTY SCHEDULE	Penalty/Interest	Amount	Total Due
Due By: 01/31/2017	0.00	271.59	271.59
02/28/2017	2.72	271.59	274.31
03/31/2017	5.43	271.59	277.02

TOTAL TAXES DUE

\$271.59

Apply For Third Party Notification By: 12/15/2017

CHECK BOX [] AND RETURN ENTIRE BILL FOR RECEIPT

Bill No. 001357 2017 TOWN & COUNTY TAXES 642.000-9901-132.350/188 RECEIVER'S STUB 044200 Freedom Town of: **Bank Code** Pay By: 01/31/2017 0.00 271.59 271.59 School: Cuba-Rush Cent 02/28/2017 2.72 271.59 274.31 Property Address: Outside Plant TOTAL TAXES DUE 277.02 03/31/2017 5.43 271.59 \$271.59



* For Fiscal Year 01/01/2017 to 12/31/2017

* Warrant Date 01/01/2017

Bill No. Sequence No.

001358 1381 1 of 1

Page No.

MAKE CHECKS PAYABLE TO:

Freedom Tax Collector 1188 Eagle Street POB 89 Sandusky, NY 14133

716-492-0961 ext 1

TO PAY IN PERSON

Sat 9:00AM - Noon

1188 Eagle St Mon 9:00AM-1PM Wed noon-3PM (Jan only) Thurs 12-3PM (Jan only) & 6-8 Fri 9:00AM-1PM

Niagara Mohawk Power Corp

Real Estate Tax Dept 300 Erie Blvd West Syracuse, NY 13202

SWIS S/B/L ADDRESS & LEGAL DESCRIPTION & CK DIGIT

044200 642.000-9914-132.350/100

Address: Elec Trans Line **Town of:** Freedom

School: Yorkshire/pioneer

NYS Tax & Finance School District Code:

198.354

874 - Elec-hydro Roll Sect. 6

Parcel Acreage: 0.01 Account No. 0664

Bank Code

Estimated State Aid:

CNTY 21,300,484

TOWN 92,000

PROPERTY TAXPAYER'S BILL OF RIGHTS

The Total Assessed Value of this property is:

The **Uniform Percentage of Value** used to establish assessments in your municipality was: 100.00

The assessor estimates the **Full Market Value** of this property **as of July 1, 2015 was:** 198,354

If you feel your assessment is too high, you have the right to seek a reduction in the future. For further information, please talk to your assessor or go to www.cattco.org/real_property. Please note that the period for filing complaints

on the above assessment has passed.

For more information, call your assessor at 716/492-0961

<u>Exemption</u> <u>Value Tax Purpose</u> <u>Full Value Estimate</u> <u>Exemption</u> <u>Value Tax Purpose</u> <u>Full Value Estimate</u>

PROPERTY TAXE	E <u>S</u>		% Change From	Taxable Assessed Value or Units	Rates per \$1000	
Taxing Purpose		Total Tax Levy	Prior Year	Tunuse Tablessed Value of Chills	or per Unit	Tax Amount
County Tax - 2017		54,596,538	2.2	198,354.00	12.854959	2,549.83
Town Tax - 2017		486,474	0.5	198,354.00	4.152014	823.57
Delevan Fire	TOTAL	10,000	0.0	198,354.00	.422232	83.75
If 65 or over, and thi	is is your prima	ry residence, you may be				
eligible for a Sr. Citi	zen exemption	. You must apply by 3/1.				

Property description(s): Loc #712390 1.0000 Pioneer Delevan-Machias #801

PENALTY SCHEDULE	Penalty/Interest	<u>Amount</u>	Total Due	TOTAL TAYER DIE
Due By: 01/31/2017	0.00	3,457.15	3,457.15	TOTAL TAXES DUE
02/28/2017	34.57	3,457.15	3,491.72	
03/31/2017	69.14	3,457.15	3,526.29	

\$3,457.15

Apply For Third Party Notification By: 12/15/2017

Taxes paid by _____CA CH

CHECK BOX [] AND RETURN ENTIRE BILL FOR RECEIPT

Bill No. 001358 2017 TOWN & COUNTY TAXES 642.000-9914-132.350/100 RECEIVER'S STUB 044200 Town of: Freedom Pay By: 01/31/2017 Bank Code 0.00 3,457.15 3,457.15 School: Yorkshire/pioneer 02/28/2017 34.57 3,457.15 3,491.72 Property Address: Elec Trans Line TOTAL TAXES DUE 03/31/2017 69.14 3,457.15 3,526.29 \$3,457.15



* For Fiscal Year 01/01/2017 to 12/31/2017

* Warrant Date 01/01/2017

Bill No. Sequence No.

001359 1382

Page No. 1 of 1

MAKE CHECKS PAYABLE TO:

Freedom Tax Collector 1188 Eagle Street POB 89 Sandusky, NY 14133

716-492-0961 ext 1

TO PAY IN PERSON

Wed noon-3PM (Jan only)

Fri 9:00AM-1PM

Sat 9:00AM - Noon

1188 Eagle St Mon 9:00AM-1PM

Thurs 12-3PM (Jan only) & 6-8

642.000-9914-132.350/188 044200

Address:

Op & Transformers

NYS Tax & Finance School District Code:

SWIS S/B/L ADDRESS & LEGAL DESCRIPTION & CK DIGIT

Town of:

Freedom

School:

Yorkshire/pioneer

882 - Elec Trans I

Roll Sect. 6

Parcel Acreage:

0.01

Account No.

Bank Code

445,272

Estimated State Aid:

CNTY 21,300,484

TOWN 92,000

PROPERTY TAXPAYER'S BILL OF RIGHTS

The Total Assessed Value of this property is:

The Uniform Percentage of Value used to establish assessments in your municipality was:

Niagara Mohawk Power Corp

Real Estate Tax Dept 300 Erie Blvd West

Syracuse, NY 13202

The assessor estimates the Full Market Value of this property as of July 1, 2015 was:

100.00 445,272

If you feel your assessment is too high, you have the right to seek a reduction in the future. For further information, please talk to your assessor or go to www.cattco.org/real_property. Please note that the period for filing complaints

on the above assessment has passed.

Value Tax Purpose Full Value Estimate Value Exemption Exemption Tax Purpose Full Value Estimate

PROPERTY TAXES <u>Taxing Purpose</u>	Total Tax Levy	% Change From <u>Prior Year</u>	Taxable Assessed Value or Units	Rates per \$1000 or per Unit	Tax Amount
County Tax - 2017	54,596,538	2.2	445,272.00	12.854959	5,723.95
Town Tax - 2017	486,474	0.5	445,272.00	4.152014	1,848.78
Arcade Fire TOTAL	45,669	-13.8	59,266.00	.542396	32.15
Delevan Fire TOTAL	10,000	0.0	337,249.00	.422232	142.40
Famersville Fire TOTAL	18,920	-6.8	48,757.00	.922197	44.96
If 65 or over, and this is your prima	ry residence, you may be				

Property description(s): Loc #888888 & 714276

eligible for a Sr. Citizen exemption. You must apply by 3/1. For more information, call your assessor at 716/492-0961

0.9671 Pioneer

Elec Dist & Spen-Hal Subs

PENALTY SCHEDULE Penalty/Interest Due By: 01/31/2017 0.00 02/28/2017 77.92 03/31/2017 155.84

Amount 7,792.24 7,792.24 7,792.24 **Total Due** 7,792,24 7.870.16 7,948.08

TOTAL TAXES DUE

\$7,792.24

Apply For Third Party Notification By: 12/15/2017

CHECK BOX [] AND RETURN ENTIRE BILL FOR RECEIPT

2017 TOWN & COUNTY TAXES RECEIVER'S STUB

642.000-9914-132.350/188 044200

Bill No.

Bank Code

001359

School: Property Address:

Town of:

Yorkshire/pioneer Op & Transformers

Freedom

Pay By: 01/31/2017 02/28/2017 03/31/2017

0.00 7,792,24 77.92 7,792.24 155.84 7,792.24 7,792,24 7,870.16 7,948.08

TOTAL TAXES DUE

\$7,792.24



* For Fiscal Year 01/01/2017 to 12/31/2017

* Warrant Date 01/01/2017

Bill No. Sequence No.

001360 1383

Page No. 1 of 1

MAKE CHECKS PAYABLE TO:

Freedom Tax Collector 1188 Eagle Street POB 89 Sandusky, NY 14133

716-492-0961 ext 1

TO PAY IN PERSON 1188 Eagle St Mon 9:00AM-1PM Wed noon-3PM (Jan only) Thurs 12-3PM (Jan only) & 6-8

Fri 9:00AM-1PM Sat 9:00AM - Noon

Rochester & Southern Rr Genesee & Wyoming, Inc.

200 Meridian Center Ste 3 Rochester, NY 14618

SWIS S/B/L ADDRESS & LEGAL DESCRIPTION & CK DIGIT

14.004-1-32 044200

Address: Rte 98 Town of: Freedom

Yorkshire/pioneer School:

NYS Tax & Finance School District Code:

46,400

100.00

843 - Non-ceil. rr Roll Sect. 6

Parcel Acreage: Account No. 0665

61.77

Bank Code

Estimated State Aid:

CNTY 21,300,484

TOWN 92,000

PROPERTY TAXPAYER'S BILL OF RIGHTS

The Total Assessed Value of this property is:

The Uniform Percentage of Value used to establish assessments in your municipality was: The assessor estimates the Full Market Value of this property as of July 1, 2015 was:

46,400 If you feel your assessment is too high, you have the right to seek a reduction in the future. For further information, please talk to your assessor or go to www.cattco.org/real_property. Please note that the period for filing complaints

on the above assessment has passed.

eligible for a Sr. Citizen exemption. You must apply by 3/1. For more information, call your assessor at 716/492-0961

Value Tax Purpose Full Value Estimate Value Exemption Exemption Tax Purpose Full Value Estimate

PROPERTY TAX Taxing Purpose	<u>ES</u>	Total Tax Levy	% Change From <u>Prior Year</u>	Taxable Assessed Value or Units	Rates per \$1000 or per Unit	Tax Amount
County Tax - 2017		54,596,538	2.2	46,400.00	12.854959	596.47
Town Tax - 2017		486,474	0.5	46,400.00	4.152014	192.65
Arcade Fire	TOTAL	45,669	-13.8	15,312.00	.542396	8.31
Delevan Fire	TOTAL	10,000	0.0	15,312.00	.422232	6.47
Famersville Fire	TOTAL	18,920	-6.8	15,776.00	.922197	14.55
If 65 or over, and th	nis is your prima	ry residence, you may be				

Property description(s): Lar	nd Only 1.0	000 Pioneer	Eiling Railroad
PENALTY SCHEDULE	Penalty/Interest	Amount	Total Due
Due By: 01/31/2017	0.00	818.45	818.45
02/28/2017	8.18	818.45	826.63
03/31/2017	16.37	818.45	834.82

TOTAL TAXES DUE

\$818.45

Apply For Third Party Notification By: 12/15/2017

CHECK BOX [] AND RETURN ENTIRE BILL FOR RECEIPT

Bill No. 001360 2017 TOWN & COUNTY TAXES 044200 14.004-1-32 RECEIVER'S STUB Town of: Freedom Pay By: 01/31/2017 Bank Code 0.00 818.45 818.45 School: Yorkshire/pioneer 02/28/2017 8.18 818.45 826.63 Property Address: TOTAL TAXES DUE Rte 98 03/31/2017 818.45 834.82 16.37 \$818.45

Rochester & Southern Rr Genesee & Wyoming, Inc. 200 Meridian Center Ste 3 Rochester, NY 14618



* For Fiscal Year 01/01/2017 to 12/31/2017

* Warrant Date 01/01/2017

Bill No. Sequence No.

001361 1384

Page No. 1 of 1

MAKE CHECKS PAYABLE TO:

Freedom Tax Collector 1188 Eagle Street POB 89 Sandusky, NY 14133

716-492-0961 ext 1

TO PAY IN PERSON

1188 Eagle St Mon 9:00AM-1PM Wed noon-3PM (Jan only) Thurs 12-3PM (Jan only) & 6-8 Fri 9:00AM-1PM

Sat 9:00AM - Noon

Rochester & Southern Rr Genesee & Wyoming, Inc. 200 Meridian Ctr Ste 3 Rochester, NY 14618

SWIS S/B/L ADDRESS & LEGAL DESCRIPTION & CK DIGIT

22.002-2-25 044200 Address: Rte 98 Town of: Freedom

Yorkshire/pioneer School:

NYS Tax & Finance School District Code:

842 - Ceiling rr Roll Sect. 6 Parcel Acreage: 20.20

Account No.

Bank Code

CNTY 21,300,484 **Estimated State Aid:**

TOWN 92,000

PROPERTY TAXPAYER'S BILL OF RIGHTS

The Total Assessed Value of this property is:

For more information, call your assessor at 716/492-0961

21,600 The Uniform Percentage of Value used to establish assessments in your municipality was: 100.00 The assessor estimates the Full Market Value of this property as of July 1, 2015 was: 21,600

If you feel your assessment is too high, you have the right to seek a reduction in the future. For further information, please talk to your assessor or go to www.cattco.org/real_property. Please note that the period for filing complaints on the above assessment has passed.

Value Tax Purpose Full Value Estimate Value Exemption Exemption Tax Purpose Full Value Estimate

PROPERTY TAX	<u>ES</u>		% Change From	Taxable Assessed Value or Units	Rates per \$1000	
Taxing Purpose		Total Tax Levy	Prior Year		or per Unit	Tax Amount
County Tax - 2017		54,596,538	2.2	21,600.00	12.854959	277.67
Town Tax - 2017		486,474	0.5	21,600.00	4.152014	89.68
Delevan Fire	TOTAL	10,000	0.0	21,600.00	.422232	9.12
If 65 or over, and the	nis is your prima	ary residence, you may be				
eligible for a Sr. Ci	tizen exemption	. You must apply by 3/1.				


Property description(s): Lan	nd Only 1.0	0000 Pioneer	Non-Ceiling Rail	road	
PENALTY SCHEDULE	Penalty/Interest	Amount	Total Due	TOTAL TAVECDIE	¢27.6.47
Due By: 01/31/2017	0.00	376.47	376.47	TOTAL TAXES DUE	\$376.47
02/28/2017	3.76	376.47	380.23		
03/31/2017	7 53	376.47	384.00		

Apply For Third Party Notification By: 12/15/2017

CHECK BOX [] AND RETURN ENTIRE BILL FOR RECEIPT

Bill No. 001361 2017 TOWN & COUNTY TAXES 044200 22.002-2-25 RECEIVER'S STUB Town of: Freedom Pay By: 01/31/2017 **Bank Code** 0.00 376.47 376.47 School: Yorkshire/pioneer 02/28/2017 3.76 376.47 380.23 Property Address: TOTAL TAXES DUE Rte 98 03/31/2017 7.53 376.47 384.00 \$376.47

Rochester & Southern Rr Genesee & Wyoming, Inc. 200 Meridian Ctr Ste 3 Rochester, NY 14618



* For Fiscal Year 01/01/2017 to 12/31/2017

* Warrant Date 01/01/2017

Bill No. Sequence No. Page No.

001362 1385

1 of 1

MAKE CHECKS PAYABLE TO:

Freedom Tax Collector 1188 Eagle Street POB 89 Sandusky, NY 14133

716-492-0961 ext 1

TO PAY IN PERSON

1188 Eagle St Mon 9:00AM-1PM Wed noon-3PM (Jan only) Thurs 12-3PM (Jan only) & 6-8 Fri 9:00AM-1PM Sat 9:00AM - Noon

Verizon New York Inc PO Box 2749 Addison, TX 75001

SWIS S/B/L ADDRESS & LEGAL DESCRIPTION & CK DIGIT

642.000-0000-631.900/1881 044200

Address: 11642 Bixby Hill Rd

Town of: Freedom Cuba-Rush Cent **School:**

NYS Tax & Finance School District Code:

3,612

3,612

100.00

836 - Telecom. eq. Roll Sect. 6

0.01

Parcel Acreage: Account No.

Bank Code

Estimated State Aid:

CNTY 21,300,484

TOWN 92,000

PROPERTY TAXPAYER'S BILL OF RIGHTS

The Total Assessed Value of this property is:

For more information, call your assessor at 716/492-0961

The Uniform Percentage of Value used to establish assessments in your municipality was: The assessor estimates the Full Market Value of this property as of July 1, 2015 was:

If you feel your assessment is too high, you have the right to seek a reduction in the future. For further information, please talk to your assessor or go to www.cattco.org/real_property. Please note that the period for filing complaints on the above assessment has passed.

Value Tax Purpose Full Value Estimate Value Exemption Exemption Tax Purpose Full Value Estimate

PROPERTY TAX	ES		% Change From	Taxable Assessed Value or Units	Rates per \$1000	
Taxing Purpose		Total Tax Levy	Prior Year		or per Unit	Tax Amount
County Tax - 2017		54,596,538	2.2	3,612.00	12.854959	46.43
Town Tax - 2017		486,474	0.5	3,612.00	4.152014	15.00
Arcade Fire	TOTAL	45,669	-13.8	1,806.00	.542396	0.98
Delevan Fire	TOTAL	10,000	0.0	1,806.00	.422232	0.76
If 65 or over, and th	is is your prima	ry residence, you may be				
eligible for a Sr. Cit	izen exemption	. You must apply by 3/1.				

F	roperty description(s): Loc	: #888888 .2	2440 Factor	Poles, Wire, Cabl	e, Etc	
P	ENALTY SCHEDULE	Penalty/Interest	Amount	Total Due	TOTAL TAVES DUE	
Ι	Oue By: 01/31/2017	0.00	63.17	63.17	TOTAL TAXES DUE	
	02/28/2017	0.63	63.17	63.80		

63.17

\$63.17

Apply For Third Party Notification By: 12/15/2017

64.43

CHECK BOX [] AND RETURN ENTIRE BILL FOR RECEIPT

1.26

Bill No. 001362 2017 TOWN & COUNTY TAXES 044200 642.000-0000-631.900/1881 RECEIVER'S STUB Freedom Town of: **Bank Code** Pay By: 01/31/2017 63.17 0.00 63.17 School: Cuba-Rush Cent 02/28/2017 0.63 63.17 63.80 Property Address: TOTAL TAXES DUE 11642 Bixby Hill Rd 03/31/2017 64.43 1.26 63.17 \$63.17

Verizon New York Inc PO Box 2749 Addison, TX 75001

03/31/2017



* For Fiscal Year 01/01/2017 to 12/31/2017

* Warrant Date 01/01/2017

Bill No. Sequence No.

0.01

001363 1386

Page No. 1 of 1

MAKE CHECKS PAYABLE TO:

Freedom Tax Collector 1188 Eagle Street POB 89 Sandusky, NY 14133

716-492-0961 ext 1

TO PAY IN PERSON

Sat 9:00AM - Noon

1188 Eagle St Mon 9:00AM-1PM Wed noon-3PM (Jan only) Thurs 12-3PM (Jan only) & 6-8 Fri 9:00AM-1PM

Verizon New York Inc PO Box 2749 Addison, TX 75001

SWIS S/B/L ADDRESS & LEGAL DESCRIPTION & CK DIGIT

642.000-0000-631.900/1882 044200

Address: 11642 Bixby Hill Rd

Town of: Freedom

School: Yorkshire/pioneer

NYS Tax & Finance School District Code:

144,433

100.00

144,433

836 - Telecom. eq. Roll Sect. 6

Parcel Acreage: Account No.

Bank Code

Estimated State Aid:

CNTY 21,300,484

TOWN 92,000

PROPERTY TAXPAYER'S BILL OF RIGHTS

The Total Assessed Value of this property is:

The Uniform Percentage of Value used to establish assessments in your municipality was: The assessor estimates the Full Market Value of this property as of July 1, 2015 was:

If you feel your assessment is too high, you have the right to seek a reduction in the future. For further information, please talk to your assessor or go to www.cattco.org/real_property. Please note that the period for filing complaints on the above assessment has passed.

For more information, call your assessor at 716/492-0961

Value Tax Purpose Full Value Estimate Value Exemption Exemption Tax Purpose Full Value Estimate

PROPERTY TAXI Taxing Purpose	<u>ES</u>	Total Tax Levy	% Change From <u>Prior Year</u>	Taxable Assessed Value or Units	Rates per \$1000 or per Unit	Tax Amount
County Tax - 2017		54,596,538	2.2	144,433.00	12.854959	1,856.68
Town Tax - 2017		486,474	0.5	144,433.00	4.152014	599.69
Arcade Fire	TOTAL	45,669	-13.8	72,217.00	.542396	39.17
Delevan Fire	TOTAL	10,000	0.0	72,217.00	.422232	30.49
If 65 or over, and th	is is your prima	ry residence, you may be				
eligible for a Sr. Cit	izen exemption.	You must apply by 3/1.				

Property description(s): Loc #888888 .975600 Factor Poles, Wire, Cable, Etc

PENALTY SCHEDULE	Penalty/Interest	<u>Amount</u>	Total Due	TOTAL TAVECDIE
Due By: 01/31/2017	0.00	2,526.03	2,526.03	TOTAL TAXES DUE
02/28/2017	25.26	2,526.03	2,551.29	
03/31/2017	50.52	2.526.03	2,576,55	

\$2,526.03

Apply For Third Party Notification By: 12/15/2017

CHECK BOX [] AND RETURN ENTIRE BILL FOR RECEIPT

Bill No. 001363 2017 TOWN & COUNTY TAXES 044200 642.000-0000-631.900/1882 RECEIVER'S STUB Freedom Town of: Pay By: 01/31/2017 Bank Code 0.00 2,526.03 2.526.03 School: Yorkshire/pioneer 02/28/2017 25.26 2,526.03 2,551.29 Property Address: TOTAL TAXES DUE 11642 Bixby Hill Rd 03/31/2017 50.52 2,526.03 2,576.55 \$2,526.03

Verizon New York Inc PO Box 2749 Addison, TX 75001



* For Fiscal Year 01/01/2017 to 12/31/2017

* Warrant Date 01/01/2017

Bill No. Sequence No.

0.10

Page No.

001364 1387

1 of 1

MAKE CHECKS PAYABLE TO:

Freedom Tax Collector 1188 Eagle Street POB 89 Sandusky, NY 14133

716-492-0961 ext 1

TO PAY IN PERSON

1188 Eagle St Mon 9:00AM-1PM Wed noon-3PM (Jan only) Thurs 12-3PM (Jan only) & 6-8 Fri 9:00AM-1PM

Sat 9:00AM - Noon

Verizon Wireless Phillippi Keith PO Box 2549 Addison, TX 75001 SWIS S/B/L ADDRESS & LEGAL DESCRIPTION & CK DIGIT

14.003-1-8.1/1 044200

Address: 10966 Galen Hill Rd

Town of: Freedom

School: Yorkshire/pioneer

NYS Tax & Finance School District Code:

837 - Cell Tower Roll Sect. 6

Account No.

Bank Code

Parcel Acreage:

CNTY 21,300,484 **Estimated State Aid:**

342,000

100.00

342,000

TOWN 92,000

PROPERTY TAXPAYER'S BILL OF RIGHTS

The Total Assessed Value of this property is:

For more information, call your assessor at 716/492-0961

The Uniform Percentage of Value used to establish assessments in your municipality was: The assessor estimates the Full Market Value of this property as of July 1, 2015 was:

If you feel your assessment is too high, you have the right to seek a reduction in the future. For further information, please talk to your assessor or go to www.cattco.org/real_property. Please note that the period for filing complaints on the above assessment has passed.

Value Tax Purpose Full Value Estimate Value Exemption Exemption Tax Purpose Full Value Estimate

PROPERTY TAXES	<u>S</u>		% Change From	Taxable Assessed Value or Units	Rates per \$1000	
Taxing Purpose		Total Tax Levy	Prior Year		or per Unit	Tax Amount
County Tax - 2017		54,596,538	2.2	342,000.00	12.854959	4,396.40
Town Tax - 2017		486,474	0.5	342,000.00	4.152014	1,419.99
Famersville Fire	TOTAL	18,920	-6.8	342,000.00	.922197	315.39
If 65 or over, and this	s is your prima	ry residence, you may be				
eligible for a Sr. Citiz	en exemption.	You must apply by 3/1.				

PENALTY SCHEDULE		Penalty/Interest	Amount	Total Due
Due By:	01/31/2017	0.00	6,131.78	6,131.78
	02/28/2017	61.32	6,131.78	6,193.10
	03/31/2017	122.64	6,131.78	6,254.42

TOTAL TAXES DUE

\$6,131.78

Apply For Third Party Notification By: 12/15/2017

Freedom

Yorkshire/pioneer

10966 Galen Hill Rd

CHECK BOX [] AND RETURN ENTIRE BILL FOR RECEIPT

2017 TOWN & COUNTY TAXES RECEIVER'S STUB

Pay By: 01/31/2017 02/28/2017

03/31/2017

0.00 6.131.78 61.32 6,131.78 122.64 6,131.78

6.131.78 6,193.10

6,254.42

001364 044200 14.003-1-8.1/1

Bank Code

Bill No.

TOTAL TAXES DUE

\$6,131.78

Verizon Wireless Phillippi Keith PO Box 2549 Addison, TX 75001

Town of:

School:

Property Address:



* For Fiscal Year 01/01/2017 to 12/31/2017

* Warrant Date 01/01/2017

Bill No. Sequence No.

Page No.

001365

1388 1 of 1

MAKE CHECKS PAYABLE TO:

Freedom Tax Collector 1188 Eagle Street POB 89 Sandusky, NY 14133

716-492-0961 ext 1

TO PAY IN PERSON

1188 Eagle St Mon 9:00AM-1PM Wed noon-3PM (Jan only) Thurs 12-3PM (Jan only) & 6-8 Fri 9:00AM-1PM

Sat 9:00AM - Noon

Village Of Arcade 17 Church St Arcade, NY 14009

SWIS S/B/L ADDRESS & LEGAL DESCRIPTION & CK DIGIT

5.004-1-12 044200

Address: Bixby Hill Rd (Off)

Town of: Freedom

School: Yorkshire/pioneer

NYS Tax & Finance School District Code:

117,350

100.00

117,350

822 - Water supply Roll Sect. 6 1.62

Parcel Acreage:

Account No.

Bank Code

CNTY 21,300,484 **Estimated State Aid:**

TOWN 92,000

PROPERTY TAXPAYER'S BILL OF RIGHTS

The Total Assessed Value of this property is:

For more information, call your assessor at 716/492-0961

The Uniform Percentage of Value used to establish assessments in your municipality was:

The assessor estimates the Full Market Value of this property as of July 1, 2015 was:

If you feel your assessment is too high, you have the right to seek a reduction in the future. For further information, please talk to your assessor or go to www.cattco.org/real_property. Please note that the period for filing complaints on the above assessment has passed.

Value Tax Purpose Full Value Estimate Value Exemption Exemption Tax Purpose Full Value Estimate

PROPERTY TAX	<u>ES</u>		% Change From	Taxable Assessed Value or Units	Rates per \$1000	
Taxing Purpose		Total Tax Levy	Prior Year		or per Unit	Tax Amount
County Tax - 2017		54,596,538	2.2	117,350.00	12.854959	1,508.53
Town Tax - 2017		486,474	0.5	117,350.00	4.152014	487.24
Arcade Fire	TOTAL	45,669	-13.8	117,350.00	.542396	63.65
If 65 or over, and th	nis is your prima	ry residence, you may be				
eligible for a Sr. Cit	tizen exemption.	You must apply by 3/1.				

Property description(s): Loc	#Unknown	1.0000 Pioneer	Water Tower
PENALTY SCHEDULE	Penalty/Interest	Amount	Total Due
Due By: 01/31/2017	0.00	2,059.42	2,059.42
02/28/2017	20.59	2,059.42	2,080.01
03/31/2017	41.19	2,059.42	2,100.61

TOTAL TAXES DUE

\$2,059.42

Apply For Third Party Notification By: 12/15/2017

Yorkshire/pioneer

Bixby Hill Rd (Off)

CHECK BOX [] AND RETURN ENTIRE BILL FOR RECEIPT

2017 TOWN & COUNTY TAXES RECEIVER'S STUB Freedom

Pay By: 01/31/2017 02/28/2017 03/31/2017

0.00 2.059.42 20.59 2,059.42 41.19 2,059.42 2,059,42 2,080.01 2,100.61

Bill No. 001365 044200 5.004-1-12

Bank Code

TOTAL TAXES DUE

\$2,059.42

Village Of Arcade 17 Church St Arcade, NY 14009

Town of:

School:

Property Address:



* For Fiscal Year 01/01/2017 to 12/31/2017

* Warrant Date 01/01/2017

Bill No. Sequence No.

2.95

001366

Page No.

1389 1 of 1

MAKE CHECKS PAYABLE TO:

Freedom Tax Collector 1188 Eagle Street POB 89 Sandusky, NY 14133

716-492-0961 ext 1

TO PAY IN PERSON

1188 Eagle St Mon 9:00AM-1PM Wed noon-3PM (Jan only) Thurs 12-3PM (Jan only) & 6-8

Fri 9:00AM-1PM Sat 9:00AM - Noon

Village Of Arcade 17 Church St Arcade, NY 14009 SWIS S/B/L ADDRESS & LEGAL DESCRIPTION & CK DIGIT

6.003-5-6 044200

Address:

Town of: Freedom

School: Yorkshire/pioneer

NYS Tax & Finance School District Code:

822 - Water supply Roll Sect. 6

30,400

100.00

30,400

Parcel Acreage: Account No.

Bank Code

Estimated State Aid:

CNTY 21,300,484

TOWN 92,000

Full Value Estimate

PROPERTY TAXPAYER'S BILL OF RIGHTS

The Total Assessed Value of this property is:

The Uniform Percentage of Value used to establish assessments in your municipality was:

The assessor estimates the Full Market Value of this property as of July 1, 2015 was:

If you feel your assessment is too high, you have the right to seek a reduction in the future. For further information, please talk to your assessor or go to www.cattco.org/real_property. Please note that the period for filing complaints on the above assessment has passed.

Value Tax Purpose Full Value Estimate Value Exemption Exemption Tax Purpose

PROPERTY TAXES Taxable Assessed Value or Units % Change From Rates per \$1000 **Taxing Purpose** Total Tax Levy **Prior Year** or per Unit Tax Amount County Tax - 2017 54,596,538 2.2 30,400.00 12.854959 390.79 Town Tax - 2017 486,474 0.5 30,400.00 4.152014 126.22 TOTAL 30,400.00 Arcade Fire 45,669 -13.8.542396 16.49

If 65 or over, and this is your primary residence, you may be eligible for a Sr. Citizen exemption. You must apply by 3/1. For more information, call your assessor at 716/492-0961

Elec Sub & Water Dist Pl Property description(s): Loc #Unknown 1.0000 Pioneer

PENALTY SCHEDULE	Penalty/Interest	Amount	Total Due	TOTAL TAVECDUE
Due By: 01/31/2017	0.00	533.50	533.50	TOTAL TAXES DUE
02/28/2017	5.34	533.50	538.84	
03/31/2017	10.67	533.50	544.17	

\$533.50

\$533.50

Apply For Third Party Notification By: 12/15/2017

CHECK BOX [] AND RETURN ENTIRE BILL FOR RECEIPT

Bill No. 001366 2017 TOWN & COUNTY TAXES RECEIVER'S STUB 044200 6.003-5-6 Town of: Freedom Pay By: 01/31/2017 **Bank Code** 0.00 533.50 533.50 School: Yorkshire/pioneer 02/28/2017 5.34 533.50 538.84 Property Address: TOTAL TAXES DUE 03/31/2017 10.67 544.17 533.50

Village Of Arcade 17 Church St Arcade, NY 14009



* For Fiscal Year 01/01/2017 to 12/31/2017

* Warrant Date 01/01/2017

Bill No. Sequence No.

001367 1390

Page No. 1 of 1

MAKE CHECKS PAYABLE TO:

Freedom Tax Collector 1188 Eagle Street POB 89 Sandusky, NY 14133

716-492-0961 ext 1

TO PAY IN PERSON

1188 Eagle St Mon 9:00AM-1PM Wed noon-3PM (Jan only) Thurs 12-3PM (Jan only) & 6-8

Fri 9:00AM-1PM Sat 9:00AM - Noon

Village Of Arcade 17 Church St Arcade, NY 14009

SWIS S/B/L ADDRESS & LEGAL DESCRIPTION & CK DIGIT

14.001-2-5 044200

Address: 11504 Mutton Hollow Rd

Town of: Freedom

School: Yorkshire/pioneer

NYS Tax & Finance School District Code:

302,600

100.00

302,600

822 - Water supply Roll Sect. 6

Parcel Acreage:

Account No.

Bank Code

CNTY 21,300,484 **Estimated State Aid:**

20.75

TOWN 92,000

PROPERTY TAXPAYER'S BILL OF RIGHTS

The Total Assessed Value of this property is:

For more information, call your assessor at 716/492-0961

The Uniform Percentage of Value used to establish assessments in your municipality was: The assessor estimates the Full Market Value of this property as of July 1, 2015 was:

If you feel your assessment is too high, you have the right to seek a reduction in the future. For further information, please talk to your assessor or go to www.cattco.org/real_property. Please note that the period for filing complaints on the above assessment has passed.

Value Tax Purpose Full Value Estimate Exemption

Value Exemption Tax Purpose Full Value Estimate

PROPERTY TAXES Taxing Purpose		Total Tax Levy	% Change From Prior Year	Taxable Assessed Value or Units	Rates per \$1000 or per Unit	Tax Amount
I thing I the posse		10001 1011 2015			or per critic	
County Tax - 2017		54,596,538	2.2	302,600.00	12.854959	3,889.91
Town Tax - 2017		486,474	0.5	302,600.00	4.152014	1,256.40
Arcade Fire	TOTAL	45,669	-13.8	302,600.00	.542396	164.13
If 65 or over, and this i	is your primai	ry residence, you may be				
eligible for a Sr. Citizer	n exemption.	You must apply by 3/1.				

Property description(s): Loc #Unknown

1.0000 Pioneer

Power Plant & Water Dist

PENALTY SCHEDULE Penalty/Interest Due By: 01/31/2017 02/28/2017

03/31/2017

Amount 0.00 5,310.44 5,310.44 53.10 106.21 5,310.44 **Total Due** 5.310.44 5,363.54 5,416.65

TOTAL TAXES DUE

\$5,310.44

Apply For Third Party Notification By: 12/15/2017

11504 Mutton Hollow Rd

CHECK BOX [] AND RETURN ENTIRE BILL FOR RECEIPT

RECEIVER'S STUB

02/28/2017

03/31/2017

2017 TOWN & COUNTY TAXES

Bill No. 044200

001367 14.001-2-5

School: Property Address:

Town of:

Freedom Yorkshire/pioneer

Pay By: 01/31/2017

0.00 5.310.44 53.10 5,310.44

106.21

5.310.44 5,363.54 5,416.65

Bank Code TOTAL TAXES DUE

\$5,310.44

Village Of Arcade 17 Church St Arcade, NY 14009



5,310.44

* For Fiscal Year 01/01/2017 to 12/31/2017

* Warrant Date 01/01/2017

Bill No. Sequence No.

001368 1391

Page No. 1 of 1

MAKE CHECKS PAYABLE TO:

Freedom Tax Collector 1188 Eagle Street POB 89 Sandusky, NY 14133

716-492-0961 ext 1

TO PAY IN PERSON

1188 Eagle St Mon 9:00AM-1PM Wed noon-3PM (Jan only) Thurs 12-3PM (Jan only) & 6-8

Fri 9:00AM-1PM Sat 9:00AM - Noon

Village Of Arcade 17 Church St Arcade, NY 14009 SWIS S/B/L ADDRESS & LEGAL DESCRIPTION & CK DIGIT

14.001-2-9 044200 Address: Eagle St (Off) Town of: Freedom

School: Yorkshire/pioneer

NYS Tax & Finance School District Code:

95.500

100.00

822 - Water supply Roll Sect. 6 Parcel Acreage: 15.65

Account No.

Bank Code

Estimated State Aid:

CNTY 21,300,484

TOWN 92,000

PROPERTY TAXPAYER'S BILL OF RIGHTS

The Total Assessed Value of this property is:

The Uniform Percentage of Value used to establish assessments in your municipality was: The assessor estimates the Full Market Value of this property as of July 1, 2015 was:

95.500 If you feel your assessment is too high, you have the right to seek a reduction in the future. For further information, please talk to your assessor or go to www.cattco.org/real_property. Please note that the period for filing complaints

on the above assessment has passed.

For more information, call your assessor at 716/492-0961

Value Tax Purpose Full Value Estimate Value Exemption Exemption Tax Purpose Full Value Estimate

PROPERTY TAX Taxing Purpose	<u>XES</u>	Total Tax Levy	% Change From <u>Prior Year</u>	Taxable Assessed Value or Units	Rates per \$1000 or per Unit	Tax Amount
County Tax - 2017	7	54,596,538	2.2	95,500.00	12.854959	1,227.65
Town Tax - 2017		486,474	0.5	95,500.00	4.152014	396.52
Arcade Fire	TOTAL	45,669	-13.8	95,500.00	.542396	51.80
If 65 or over, and t	this is your prima	ry residence, you may be				
eligible for a Sr. C	itizen exemption	You must apply by 3/1.				

Property description(s): Loc #Unknown 1.0000 Pioneer PENALTY SCHEDULE Penalty/Interest Amount **Total Due** Due By: 01/31/2017 0.00 1,675.97 02/28/2017 16.76 1,675.97

33.52

Filter Bed For Water Dept

TOTAL TAXES DUE 1.675.97 1,692.73 1,709.49

\$1,675.97

Apply For Third Party Notification By: 12/15/2017

CHECK BOX [] AND RETURN ENTIRE BILL FOR RECEIPT

1,675.97

Bill No. 001368 2017 TOWN & COUNTY TAXES 044200 RECEIVER'S STUB 14.001-2-9 Town of: Freedom Pay By: 01/31/2017 **Bank Code** 0.00 1,675.97 1.675.97 School: Yorkshire/pioneer 02/28/2017 16.76 1,675.97 1,692.73 Property Address: Eagle St (Off) TOTAL TAXES DUE 03/31/2017 1,675.97 1,709.49 33.52 \$1,675.97

Village Of Arcade 17 Church St Arcade, NY 14009

03/31/2017



* For Fiscal Year 01/01/2017 to 12/31/2017

* Warrant Date 01/01/2017

Bill No. Sequence No.

001369 1392

Page No.

1 of 1

MAKE CHECKS PAYABLE TO:

Freedom Tax Collector 1188 Eagle Street POB 89 Sandusky, NY 14133

716-492-0961 ext 1

TO PAY IN PERSON

1188 Eagle St Mon 9:00AM-1PM Wed noon-3PM (Jan only) Thurs 12-3PM (Jan only) & 6-8 Fri 9:00AM-1PM

Sat 9:00AM - Noon

Village of Arcade Electric

17 Church St Arcade, NY 14009

SWIS S/B/L ADDRESS & LEGAL DESCRIPTION & CK DIGIT

642.000-9914-101.000/188 044200

Address: Rt. 98 Town of: Freedom

School: Yorkshire/pioneer

NYS Tax & Finance School District Code:

1.984,306

1,984,306

100.00

884 - Elec Dist Ou Roll Sect. 6 0.01

Parcel Acreage: Account No.

Bank Code

Estimated State Aid:

CNTY 21,300,484

TOWN 92,000

PROPERTY TAXPAYER'S BILL OF RIGHTS

The Total Assessed Value of this property is:

The Uniform Percentage of Value used to establish assessments in your municipality was: The assessor estimates the Full Market Value of this property as of July 1, 2015 was:

If you feel your assessment is too high, you have the right to seek a reduction in the future. For further information, please talk to your assessor or go to www.cattco.org/real_property. Please note that the period for filing complaints

on the above assessment has passed.

For more information, call your assessor at 716/492-0961

Value Tax Purpose Full Value Estimate Value Exemption Exemption Tax Purpose Full Value Estimate

PROPERTY TAXE	E <u>S</u>		% Change From	Taxable Assessed Value or Units	Rates per \$1000	
Taxing Purpose		Total Tax Levy	Prior Year	Tunuse Tablessed Value of Chills	or per Unit	Tax Amount
County Tax - 2017		54,596,538	2.2	1984,306.00	12.854959	25,508.17
Town Tax - 2017		486,474	0.5	1984,306.00	4.152014	8,238.87
Arcade Fire	TOTAL	45,669	-13.8	1984,306.00	.542396	1,076.28
If 65 or over, and thi	is is your prima	ry residence, you may be				
eligible for a Sr. Citi	zen exemption	You must apply by 3/1.				

Property description(s): Location888888

Penalty/Interest	<u>Amount</u>	Total Due
0.00	34,823.32	34,823.32
348.23	34,823.32	35,171.55
696.47	34,823.32	35,519.79
	0.00 348.23	0.00 34,823.32 348.23 34,823.32

TOTAL TAXES DUE

\$34,823.32

Apply For Third Party Notification By: 12/15/2017

CHECK BOX [] AND RETURN ENTIRE BILL FOR RECEIPT

Bill No. 001369 2017 TOWN & COUNTY TAXES 642.000-9914-101.000/188 RECEIVER'S STUB 044200

Bank Code Pay By: 01/31/2017 0.00 34.823.32 34,823,32 02/28/2017 348.23 34,823.32 35,171.55 TOTAL TAXES DUE 03/31/2017 696.47 34,823.32 35,519.79 \$34,823.32

Village of Arcade Electric 17 Church St Arcade, NY 14009

Freedom

Yorkshire/pioneer

Town of:

School:

Property Address:



* For Fiscal Year 01/01/2017 to 12/31/2017

* Warrant Date 01/01/2017

Bill No. Sequence No.

001370

Page No.

1393 1 of 1

MAKE CHECKS PAYABLE TO:

Freedom Tax Collector 1188 Eagle Street POB 89 Sandusky, NY 14133

716-492-0961 ext 1

TO PAY IN PERSON

1188 Eagle St Mon 9:00AM-1PM Wed noon-3PM (Jan only) Thurs 12-3PM (Jan only) & 6-8

Fri 9:00AM-1PM Sat 9:00AM - Noon

Elton Baptist Church 10327 Marble Springs Rd Delevan, NY 14042

SWIS S/B/L ADDRESS & LEGAL DESCRIPTION & CK DIGIT

22.002-1-11./1 044200

Address: 10327 Marble Springs Rd

Town of: Freedom

School: Yorkshire/pioneer

NYS Tax & Finance School District Code:

110,200

210 - 1 Family Res Roll Sect. 8

0.80

Parcel Acreage:

Account No.

Estimated State Aid:

Bank Code

CNTY 21,300,484

TOWN 92,000

PROPERTY TAXPAYER'S BILL OF RIGHTS

The Total Assessed Value of this property is:

110,200 The Uniform Percentage of Value used to establish assessments in your municipality was: 100.00 The assessor estimates the Full Market Value of this property as of July 1, 2015 was:

If you feel your assessment is too high, you have the right to seek a reduction in the future. For further information, please talk to your assessor or go to www.cattco.org/real_property. Please note that the period for filing complaints

on the above assessment has passed.

Value Tax Purpose Full Value Estimate Value Exemption Exemption Tax Purpose Full Value Estimate 110,200 CO/TOWN/SCH Parsonage 110,200

PROPERTY TAXE	<u>S</u>		% Change From	Taxable Assessed Value or Units	Rates per \$1000	
Taxing Purpose		Total Tax Levy	Prior Year		or per Unit	Tax Amount
County Tax - 2017		54,596,538	2.2	0.00	12.854959	0.00
Town Tax - 2017		486,474	0.5	0.00	4.152014	0.00
Delevan Fire	TOTAL	10,000	0.0	110,200.00	.422232	46.53
If 65 or over, and this is your primary residence, you may be						
eligible for a Sr. Citizen exemption. You must apply by 3/1.						
For more information	n, call your ass	essor at 716/492-0961				

Property description(s): Parsonage

PENALTY SCHEDULE	Penalty/Interest	<u>Amount</u>	Total Due	
Due By: 01/31/2017	0.00	46.53	46.53	T
02/28/2017	0.47	46.53	47.00	
03/31/2017	0.93	46.53	47.46	
02/28/2017	0.47	46.53	47.00	

OTAL TAXES DUE

\$46.53

Apply For Third Party Notification By: 12/15/2017

CHECK BOX [] AND RETURN ENTIRE BILL FOR RECEIPT

Bill No. 001370 2017 TOWN & COUNTY TAXES 044200 22.002-1-11./1 RECEIVER'S STUB Freedom Town of: Pay By: 01/31/2017 **Bank Code** 0.00 46.53 46.53 School: Yorkshire/pioneer 02/28/2017 0.47 46.53 47.00 Property Address: TOTAL TAXES DUE 10327 Marble Springs Rd 03/31/2017 0.93 46.53 47.46 \$46.53

Elton Baptist Church 10327 Marble Springs Rd Delevan, NY 14042



* For Fiscal Year 01/01/2017 to 12/31/2017

* Warrant Date 01/01/2017

Bill No. Sequence No. Page No.

001371

1 of 1

1394

MAKE CHECKS PAYABLE TO:

Freedom Tax Collector 1188 Eagle Street POB 89 Sandusky, NY 14133

716-492-0961 ext 1

TO PAY IN PERSON 1188 Eagle St Mon 9:00AM-1PM Wed noon-3PM (Jan only) Thurs 12-3PM (Jan only) & 6-8

Fri 9:00AM-1PM Sat 9:00AM - Noon

Freedom Baptist Church 438 Freedom Rd Freedom, NY 14065

SWIS S/B/L ADDRESS & LEGAL DESCRIPTION & CK DIGIT

044200 14.002-2-39 Address: 375 Freedom Rd

Town of: Freedom

Yorkshire/pioneer School:

NYS Tax & Finance School District Code:

210 - 1 Family Res Roll Sect. 8 **Parcel Dimensions:**

Account No.

82.50 X 239.00

Bank Code

Estimated State Aid:

CNTY 21,300,484

TOWN 92,000

PROPERTY TAXPAYER'S BILL OF RIGHTS

The Total Assessed Value of this property is:

96,200 The Uniform Percentage of Value used to establish assessments in your municipality was: 100.00 The assessor estimates the Full Market Value of this property as of July 1, 2015 was: 96,200

If you feel your assessment is too high, you have the right to seek a reduction in the future. For further information, please talk to your assessor or go to www.cattco.org/real_property. Please note that the period for filing complaints on the above assessment has passed.

For more information, call your assessor at 716/492-0961

Value Tax Purpose Full Value Estimate Value Exemption Exemption Tax Purpose Full Value Estimate 96,200 CO/TOWN/SCH Parsonage 96,200

PROPERTY TAX Taxing Purpose	<u>XES</u>	Total Tax Levy	% Change From <u>Prior Year</u>	Taxable Assessed Value or Units	Rates per \$1000 or per Unit	Tax Amount
County Tax - 2017	7	54,596,538	2.2	0.00	12.854959	0.00
Town Tax - 2017		486,474	0.5	0.00	4.152014	0.00
Arcade Fire	TOTAL	45,669	-13.8	96,200.00	.542396	52.18
If 65 or over, and t	this is your prima	ry residence, you may be				
eligible for a Sr. C	itizen exemption	You must apply by 3/1.				

Property description(s): 13	06 03 Parso	onage	
PENALTY SCHEDULE	Penalty/Interest	Amount	Total Due
Due By: 01/31/2017	0.00	52.18	52.18
02/28/2017	0.52	52.18	52.70
03/31/2017	1.04	52.18	53.22

TOTAL TAXES DUE

\$52.18

Apply For Third Party Notification By: 12/15/2017

CHECK BOX [] AND RETURN ENTIRE BILL FOR RECEIPT

Bill No. 2017 TOWN & COUNTY TAXES 001371 044200 14.002-2-39 RECEIVER'S STUB Town of: Freedom 52.18 Bank Code Pay By: 01/31/2017 0.00 52.18 School: Yorkshire/pioneer 02/28/2017 0.52 52.18 52.70 Property Address: 375 Freedom Rd TOTAL TAXES DUE 03/31/2017 1.04 52.18 53.22 \$52.18

Freedom Baptist Church 438 Freedom Rd Freedom, NY 14065

