\* For Fiscal Year 01/01/2017 to 12/31/2017

\* Warrant Date 01/01/2017

Bill No. Sequence No.

000001 1

Page No.

1 of 1

#### MAKE CHECKS PAYABLE TO:

Betty Jane Horning, Collector Town of Mansfield 7691 Toad Hollow Rd Little Valley, NY 14755 716-938-9360 716-257-9288

#### TO PAY IN PERSON

Monday 9:30AM-3:30PM Thursday 5PM-8PM Saturday 9AM-1PM At Mansfield Town Hall 7691 Toad Hollow Rd

1058747 Ontario Inc 317 Bushwood Ct Waterloo Ontario, Canada N2T2E5

# SWIS S/B/L ADDRESS & LEGAL DESCRIPTION & CK DIGIT

55.001-1-10.21 046000 Address: Woodard Rd Town of: Mansfield Ellicottville Cent School:

NYS Tax & Finance School District Code:

210 - 1 Family Res Roll Sect. 1

Parcel Acreage: 2.45

Account No.

**Bank Code** 

CNTY 21,300,484 **Estimated State Aid:** 

432,000

100.00

432,000

TOWN 143,891

PROPERTY TAXPAYER'S BILL OF RIGHTS The Total Assessed Value of this property is:

The Uniform Percentage of Value used to establish assessments in your municipality was:

The assessor estimates the Full Market Value of this property as of July 1, 2015 was:

If you feel your assessment is too high, you have the right to seek a reduction in the future. For further information, please talk to your assessor or go to www.cattco.org/real\_property. Please note that the period for filing complaints

on the above assessment has passed.

For more information, call your assessor at 716/307-3959

Value Tax Purpose Full Value Estimate Value Exemption Exemption Tax Purpose Full Value Estimate

PROPERTY TAXES			% Change From	Taxable Assessed Value or Units	Rates per \$1000	
Taxing Purpose		Total Tax Levy	Prior Year		or per Unit	Tax Amount
County Tax - 2017		54,596,538	2.2	432,000.00	12.855235	5,553.46
Town Tax - 2017		609,801	10.4	432,000.00	5.099040	2,202.79
<b>Evil Fire Protection</b>	TOTAL	24,291	0.0	432,000.00	.525293	226.93
If 65 or over, and this is your primary residence, you may be						
eligible for a Sr. Citize	en exemption.	You must apply by 3/1.				

Property description(s): 10 04 07

PENALI	Y SCHEDULE	Penaity/Interest	<u>Amount</u>	Total Due
Due By:	01/31/2017	0.00	7,983.18	7,983.18
	02/28/2017	79.83	7,983.18	8,063.01
	03/31/2017	159.66	7,983.18	8,142.84

TOTAL TAXES DUE

\$7,983.18

000001

Apply For Third Party Notification By: 11/01/2017

#### CHECK BOX [ ] AND RETURN ENTIRE BILL FOR RECEIPT

Bill No. 2017 TOWN & COUNTY TAXES RECEIVER'S STUB Mansfield Town of: Pay By: 01/31/2017 0.00 7.983.18 7.983.18 School: Ellicottville Cent 02/28/2017 79.83 7,983.18 8,063.01 Property Address: Woodard Rd 03/31/2017 159.66 7,983.18 8,142.84

1058747 Ontario Inc 317 Bushwood Ct Waterloo Ontario, Canada N2T2E5



046000 55.001-1-10.21

**Bank Code** 

TOTAL TAXES DUE \$7,983.18

\* For Fiscal Year 01/01/2017 to 12/31/2017

\* Warrant Date 01/01/2017

Bill No. Sequence No.

000002 2

\$80.20

Page No.

1 of 1

#### MAKE CHECKS PAYABLE TO:

Betty Jane Horning, Collector Town of Mansfield 7691 Toad Hollow Rd Little Valley, NY 14755 716-938-9360 716-257-9288

#### TO PAY IN PERSON

Monday 9:30AM-3:30PM Thursday 5PM-8PM Saturday 9AM-1PM At Mansfield Town Hall 7691 Toad Hollow Rd

SWIS S/B/L ADDRESS & LEGAL DESCRIPTION & CK DIGIT

55.001-1-17.8 046000 Address: Dublin Hollow Rd

Town of: Mansfield Ellicottville Cent School:

NYS Tax & Finance School District Code:

311 - Res vac land Roll Sect. 1

Parcel Acreage: 4.90 Account No.

**Bank Code** 

CNTY 21,300,484 **Estimated State Aid:** 4,300

TOWN 143,891

PROPERTY TAXPAYER'S BILL OF RIGHTS The Total Assessed Value of this property is:

535 Fitch St

L3C 4X2

1498688 Ontario Inc.

Welland, Ont, Canada

The Uniform Percentage of Value used to establish assessments in your municipality was: 100.00 The assessor estimates the Full Market Value of this property as of July 1, 2015 was: 4,300

If you feel your assessment is too high, you have the right to seek a reduction in the future. For further information, please talk to your assessor or go to www.cattco.org/real\_property. Please note that the period for filing complaints

on the above assessment has passed.

Value Tax Purpose Full Value Estimate Value Exemption Exemption Tax Purpose Full Value Estimate

PROPERTY TAXES			% Change From	Taxable Assessed Value or Units	Rates per \$1000		
Taxing Purpose	<u>Total</u>	Tax Levy	Prior Year		or per Unit	Tax Amount	
County Tax - 2017	4	54,596,538	2.2	4,300.00	12.855235	55.28	
Town Tax - 2017		609,801	10.4	4,300.00	5.099040	21.93	
L.v. Fire Protection T	OTAL	21,500	0.0	4,300.00	.696210	2.99	
If 65 or over, and this is	your primary resident	ce, you may be					
eligible for a Sr. Citizen e	eligible for a Sr. Citizen exemption. You must apply by 3/1.						
For more information, ca	all your assessor at 71	6/307-3959					


PENALTY SCHEDULE	Penalty/Interest	Amount	<b>Total Due</b>	TOTAL TAXES DUE	•
Due By: 01/31/2017	0.00	80.20	80.20	TOTAL TAXES DUE	
02/28/2017	0.80	80.20	81.00		
03/31/2017	1.60	80.20	81.80		

Apply For Third Party Notification By: 11/01/2017

CHECK BOX [ ] AND RETURN ENTIRE BILL FOR RECEIPT

Bill No. 000002 2017 TOWN & COUNTY TAXES 046000 55.001-1-17.8 RECEIVER'S STUB Mansfield Town of: Pay By: 01/31/2017 **Bank Code** 0.00 80.20 80.20 School: Ellicottville Cent 02/28/2017 0.80 80.20 81.00 Property Address: Dublin Hollow Rd TOTAL TAXES DUE 03/31/2017 1.60 80.20 81.80 \$80.20

1498688 Ontario Inc. 535 Fitch St Welland, Ont, Canada L3C 4X2



\* For Fiscal Year 01/01/2017 to 12/31/2017

\* Warrant Date 01/01/2017

Bill No. Sequence No. Page No.

000003 3

1 of 1

## MAKE CHECKS PAYABLE TO:

Betty Jane Horning, Collector Town of Mansfield 7691 Toad Hollow Rd Little Valley, NY 14755 716-938-9360 716-257-9288

#### TO PAY IN PERSON

Monday 9:30AM-3:30PM Thursday 5PM-8PM Saturday 9AM-1PM At Mansfield Town Hall 7691 Toad Hollow Rd

7025 Fresh Tracks Way LLC 11170 Pratham Rd East Concord, NY 14055

#### SWIS S/B/L ADDRESS & LEGAL DESCRIPTION & CK DIGIT

55.001-2-32.5 046000 Address: Westmont Ridge Town of: Mansfield Ellicottville Cent School:

NYS Tax & Finance School District Code:

311 - Res vac land Roll Sect. 1

Parcel Acreage: 0.45

Account No.

**Bank Code** 

CNTY 21,300,484 **Estimated State Aid:** 

150,000

100.00

150,000

TOWN 143,891

PROPERTY TAXPAYER'S BILL OF RIGHTS

The Total Assessed Value of this property is:

For more information, call your assessor at 716/307-3959

The Uniform Percentage of Value used to establish assessments in your municipality was: The assessor estimates the Full Market Value of this property as of July 1, 2015 was:

If you feel your assessment is too high, you have the right to seek a reduction in the future. For further information, please talk to your assessor or go to www.cattco.org/real\_property. Please note that the period for filing complaints on the above assessment has passed.

Value Tax Purpose Full Value Estimate Value Exemption Exemption Tax Purpose Full Value Estimate

PROPERTY TAXES <u>Taxing Purpose</u>	Total Tax Levy	% Change From <u>Prior Year</u>	Taxable Assessed Value or Units	Rates per \$1000 or per Unit	Tax Amount	
County Tax - 2017	54,596,538	2.2	150,000.00	12.855235	1,928.29	
Town Tax - 2017	609,801	10.4	150,000.00	5.099040	764.86	
Evil Fire Protection TOTAL	24,291	0.0	150,000.00	.525293	78.79	
If 65 or over, and this is your primary residence, you may be						
eligible for a Sr. Citizen exemption.	You must apply by 3/1.					

PENALT	Y SCHEDULE	Penalty/Interest	<b>Amount</b>	<b>Total Due</b>
Due By:	01/31/2017	0.00	2,771.94	2,771.94
	02/28/2017	27.72	2,771.94	2,799.66
	03/31/2017	55.44	2,771.94	2,827.38

TOTAL TAXES DUE

55.44

\$2,771.94

Apply For Third Party Notification By: 11/01/2017

2,827.38

#### CHECK BOX [ ] AND RETURN ENTIRE BILL FOR RECEIPT

2017 TOWN & COUNTY TAXES RECEIVER'S STUB Mansfield Town of: Pay By: 01/31/2017 0.00 2,771.94 2,771.94 School: Ellicottville Cent 02/28/2017 27.72 2,771.94 2,799.66 Property Address: Westmont Ridge

03/31/2017

7025 Fresh Tracks Way LLC 11170 Pratham Rd East Concord, NY 14055

2.771.94

Bill No.

046000 55.001-2-32.5

**Bank Code** 

TOTAL TAXES DUE

\$2,771.94

000003

\* For Fiscal Year 01/01/2017 to 12/31/2017

\* Warrant Date 01/01/2017

Bill No. Sequence No.

000004 4

Page No. 1 of 1

#### MAKE CHECKS PAYABLE TO:

Betty Jane Horning, Collector Town of Mansfield 7691 Toad Hollow Rd Little Valley, NY 14755 716-938-9360 716-257-9288

#### TO PAY IN PERSON

Monday 9:30AM-3:30PM Thursday 5PM-8PM Saturday 9AM-1PM At Mansfield Town Hall 7691 Toad Hollow Rd

8321 Otto-Maples Road, LLC 364 North Ellicott Creek Road Amherst, NY 14228

#### SWIS S/B/L ADDRESS & LEGAL DESCRIPTION & CK DIGIT

36.003-2-22 046000

Address: Jersey Hollow Rd

Town of: Mansfield Catt-LV Central School:

NYS Tax & Finance School District Code:

105 - Vac farmland Roll Sect. 1

Parcel Acreage:

71.90

Account No.

**Bank Code** 

CNTY 21,300,484 **Estimated State Aid:** 30.500

TOWN 143,891

PROPERTY TAXPAYER'S BILL OF RIGHTS

The Total Assessed Value of this property is:

The Uniform Percentage of Value used to establish assessments in your municipality was: 100.00 The assessor estimates the Full Market Value of this property as of July 1, 2015 was: 30.500

If you feel your assessment is too high, you have the right to seek a reduction in the future. For further information, please talk to your assessor or go to www.cattco.org/real\_property. Please note that the period for filing complaints on the above assessment has passed.

For more information, call your assessor at 716/307-3959

<b>Exemption</b>	<u>Value</u>	Tax Purpose	Full Value Estimate	<b>Exemption</b>	Value	Tax Purpose	Full Value Estimate
------------------	--------------	-------------	---------------------	------------------	-------	-------------	---------------------

PROPERTY TAX	<u>ES</u>		% Change From	Taxable Assessed Value or Units	Rates per \$1000	
Taxing Purpose		Total Tax Levy	Prior Year		or per Unit	Tax Amount
County Tax - 2017		54,596,538	2.2	30,500.00	12.855235	392.08
Town Tax - 2017		609,801	10.4	30,500.00	5.099040	155.52
Fire	TOTAL	55,000	1.0	30,500.00	1.249200	38.10
If 65 or over, and this is your primary residence, you may be						
eligible for a Sr. Ci	tizen exemption	You must apply by 3/1				

MAY BE SUBJECT TO PAYMENT UNDER AG DIST LAW UNTIL 2018

Property description(s): 48 04 07

Penaity/Interest	Amount	<u> 1 otai Due</u>
0.00	585.70	585.70
5.86	585.70	591.56
11.71	585.70	597.41
	<b>0.00</b> 5.86	0.00         585.70           5.86         585.70

TOTAL TAXES DUE

\$585.70

Apply For Third Party Notification By: 11/01/2017

#### CHECK BOX [ ] AND RETURN ENTIRE BILL FOR RECEIPT

Bill No. 000004 2017 TOWN & COUNTY TAXES 046000 RECEIVER'S STUB 36.003-2-22 Mansfield Town of: Pay By: 01/31/2017 Bank Code 0.00 585.70 585.70 School: Catt-LV Central 02/28/2017 5.86 585.70 591.56 Property Address: TOTAL TAXES DUE Jersey Hollow Rd 03/31/2017 11.71 585.70 597.41 \$585.70

8321 Otto-Maples Road, LLC 364 North Ellicott Creek Road Amherst, NY 14228



\* For Fiscal Year 01/01/2017 to 12/31/2017

\* Warrant Date 01/01/2017

Bill No. Sequence No.

96.50

000005 5

Page No.

1 of 1

## MAKE CHECKS PAYABLE TO:

Betty Jane Horning, Collector Town of Mansfield 7691 Toad Hollow Rd Little Valley, NY 14755 716-938-9360 716-257-9288

#### TO PAY IN PERSON

Monday 9:30AM-3:30PM Thursday 5PM-8PM Saturday 9AM-1PM At Mansfield Town Hall 7691 Toad Hollow Rd

8321 Otto-Maples Road, LLC 364 North Ellicott Creek Road Amherst, NY 14228

#### SWIS S/B/L ADDRESS & LEGAL DESCRIPTION & CK DIGIT

36.004-1-37.2 046000 Address: Otto-Maples Rd Town of: Mansfield Catt-LV Central School:

NYS Tax & Finance School District Code:

112,000

100.00

112,000

240 - Rural res Roll Sect. 1

Parcel Acreage: Account No. 1088

**Bank Code** 

**Estimated State Aid:** 

CNTY 21,300,484

TOWN 143,891

PROPERTY TAXPAYER'S BILL OF RIGHTS

The Total Assessed Value of this property is:

For more information, call your assessor at 716/307-3959

The Uniform Percentage of Value used to establish assessments in your municipality was: The assessor estimates the Full Market Value of this property as of July 1, 2015 was:

If you feel your assessment is too high, you have the right to seek a reduction in the future. For further information, please talk to your assessor or go to www.cattco.org/real\_property. Please note that the period for filing complaints on the above assessment has passed.

Value Tax Purpose Full Value Estimate Value Exemption Exemption Tax Purpose Full Value Estimate

PROPERTY TAXES	<u>S</u>		% Change From	Taxable Assessed Value or Units	Rates per \$1000	
Taxing Purpose		Total Tax Levy	Prior Year	Tulium 12 125505500 Vulue 02 Claus	or per Unit	Tax Amount
County Tax - 2017		54,596,538	2.2	112,000.00	12.855235	1,439.79
Town Tax - 2017		609,801	10.4	112,000.00	5.099040	571.09
Fire	TOTAL	55,000	1.0	112,000.00	1.249200	139.91
If 65 or over, and this is your primary residence, you may be						
eligible for a Sr. Citiz	en exemption.	You must apply by 3/1.				

Property description(s): 48,56 04 07

PENALTY SCHEDULE	renaity/interest	Amount	Total Due
Due By: 01/31/2017	0.00	2,150.79	2,150.79
02/28/2017	21.51	2,150.79	2,172.30
03/31/2017	43.02	2,150.79	2,193.81

TOTAL TAXES DUE

\$2,150.79

Apply For Third Party Notification By: 11/01/2017

#### CHECK BOX [ ] AND RETURN ENTIRE BILL FOR RECEIPT

Bill No. 000005 2017 TOWN & COUNTY TAXES 046000 36.004-1-37.2 RECEIVER'S STUB Mansfield Town of: Pay By: 01/31/2017 **Bank Code** 0.00 2,150,79 2.150.79 School: Catt-LV Central 02/28/2017 21.51 2,150.79 2,172.30 Property Address: TOTAL TAXES DUE Otto-Maples Rd 03/31/2017 2,150.79 2,193.81 43.02 \$2,150.79

8321 Otto-Maples Road, LLC 364 North Ellicott Creek Road Amherst, NY 14228



\* For Fiscal Year 01/01/2017 to 12/31/2017

\* Warrant Date 01/01/2017

Bill No. Sequence No.

000006 6

Page No. 1 of 1

#### MAKE CHECKS PAYABLE TO:

Betty Jane Horning, Collector Town of Mansfield 7691 Toad Hollow Rd Little Valley, NY 14755 716-938-9360 716-257-9288

#### TO PAY IN PERSON

Monday 9:30AM-3:30PM Thursday 5PM-8PM Saturday 9AM-1PM At Mansfield Town Hall 7691 Toad Hollow Rd

# SWIS S/B/L ADDRESS & LEGAL DESCRIPTION & CK DIGIT

55.001-1-10.9 046000 Address: 6349 Woodard Rd Town of: Mansfield Ellicottville Cent School:

NYS Tax & Finance School District Code:

320,000

100.00

320,000

280 - Res Multiple Roll Sect. 1 Parcel Acreage: 17.85

Account No. 0718

**Bank Code** 

**Estimated State Aid:** 

CNTY 21,300,484

TOWN 143,891

PROPERTY TAXPAYER'S BILL OF RIGHTS

L6X 0C1

84300 Ontario Limited

Brampton Ont, Canada

12 Huttonville Dr

The Total Assessed Value of this property is:

For more information, call your assessor at 716/307-3959

The Uniform Percentage of Value used to establish assessments in your municipality was:

The assessor estimates the Full Market Value of this property as of July 1, 2015 was:

If you feel your assessment is too high, you have the right to seek a reduction in the future. For further information, please talk to your assessor or go to www.cattco.org/real\_property. Please note that the period for filing complaints on the above assessment has passed.

Value Tax Purpose Full Value Estimate Value Exemption Exemption Tax Purpose Full Value Estimate

PROPERTY TAXES			% Change From	Taxable Assessed Value or Units	Rates per \$1000	
Taxing Purpose		Total Tax Levy	Prior Year	Tunus Tabbesseu Vuide 62 Cinus	or per Unit	Tax Amount
County Tax - 2017		54,596,538	2.2	320,000.00	12.855235	4,113.68
Town Tax - 2017		609,801	10.4	320,000.00	5.099040	1,631.69
Evil Fire Protection	TOTAL	24,291	0.0	320,000.00	.525293	168.09
If 65 or over, and this is your primary residence, you may be						
eligible for a Sr. Citizer	n exemption	You must apply by 3/1.				

Property description(s): 10/18 04 07

Penalty/Interest	<u>Amount</u>	Total Due
0.00	5,913.46	5,913.46
59.13	5,913.46	5,972.59
118.27	5,913.46	6,031.73
	59.13	0.00     5,913.46       59.13     5,913.46

TOTAL TAXES DUE

\$5,913.46

Apply For Third Party Notification By: 11/01/2017

CHECK BOX [ ] AND RETURN ENTIRE BILL FOR RECEIPT

Bill No. 000006 2017 TOWN & COUNTY TAXES 046000 55.001-1-10.9 RECEIVER'S STUB Mansfield Town of: Pay By: 01/31/2017 **Bank Code** 0.00 5.913.46 5,913.46 School: Ellicottville Cent 02/28/2017 59.13 5,913.46 5,972.59 Property Address: 6349 Woodard Rd TOTAL TAXES DUE 03/31/2017 118.27 5,913.46 6,031.73 \$5,913.46

84300 Ontario Limited 12 Huttonville Dr Brampton Ont, Canada L6X 0C1



\* For Fiscal Year 01/01/2017 to 12/31/2017

\* Warrant Date 01/01/2017

Bill No. Sequence No.

000007 7

Page No. 1 of 1

#### MAKE CHECKS PAYABLE TO:

Betty Jane Horning, Collector Town of Mansfield 7691 Toad Hollow Rd Little Valley, NY 14755 716-938-9360 716-257-9288

#### TO PAY IN PERSON

Monday 9:30AM-3:30PM Thursday 5PM-8PM Saturday 9AM-1PM At Mansfield Town Hall 7691 Toad Hollow Rd

Abdellatif Osama 2590 East River Road Grand Island, NY 14072

#### SWIS S/B/L ADDRESS & LEGAL DESCRIPTION & CK DIGIT

36.003-2-2.3 046000 Address: 7838 W Hill Rd Town of: Mansfield Catt-LV Central School:

NYS Tax & Finance School District Code:

210 - 1 Family Res Roll Sect. 1

Parcel Acreage: 9.69

Account No.

**Bank Code** 

**Estimated State Aid:** 

CNTY 21,300,484

TOWN 143,891

# PROPERTY TAXPAYER'S BILL OF RIGHTS

The Total Assessed Value of this property is:

82,000

The Uniform Percentage of Value used to establish assessments in your municipality was: 100.00 The assessor estimates the Full Market Value of this property as of July 1, 2015 was: 82,000

If you feel your assessment is too high, you have the right to seek a reduction in the future. For further information, please talk to your assessor or go to www.cattco.org/real\_property. Please note that the period for filing complaints on the above assessment has passed.

Value Tax Purpose Full Value Estimate Value Exemption Exemption Tax Purpose Full Value Estimate

PROPERTY TAX	<u>ES</u>		% Change From	Taxable Assessed Value or Units	Rates per \$1000		
Taxing Purpose		Total Tax Levy	Prior Year		or per Unit	Tax Amount	
County Tax - 2017		54,596,538	2.2	82,000.00	12.855235	1,054.13	
Town Tax - 2017		609,801	10.4	82,000.00	5.099040	418.12	
School Relevy						1,307.94	
Fire	TOTAL	55,000	1.0	82,000.00	1.249200	102.43	
If 65 or over, and this is your primary residence, you may be							
eligible for a Sr. Citizen exemption. You must apply by 3/1.							
For more information	For more information, call your assessor at 716/307-3959						

Property description(s): 72 04 07

renaity/interest	Amount	1 otal Due
0.00	2,882.62	2,882.62
28.83	2,882.62	2,911.45
57.65	2,882.62	2,940.27
	<b>0.00</b> 28.83	0.00         2,882.62           28.83         2,882.62

TOTAL TAXES DUE

\$2,882.62

000007

Apply For Third Party Notification By: 11/01/2017

#### CHECK BOX [ ] AND RETURN ENTIRE BILL FOR RECEIPT

2017 TOWN & COUNTY TAXES RECEIVER'S STUB Mansfield Town of: Pay By: 01/31/2017 0.00 2,882,62 School: Catt-LV Central 02/28/2017 28.83 2,882.62 Property Address: 7838 W Hill Rd

2,882.62 2,911.45 03/31/2017 57.65 2,882.62 2,940.27

TOTAL TAXES DUE \$2,882.62

046000 36.003-2-2.3

Bill No.

**Bank Code** 

Abdellatif Osama 2590 East River Road Grand Island, NY 14072



\* For Fiscal Year 01/01/2017 to 12/31/2017

\* Warrant Date 01/01/2017

Bill No. Sequence No.

800000 8

Page No.

1 of 1

## MAKE CHECKS PAYABLE TO:

Betty Jane Horning, Collector Town of Mansfield 7691 Toad Hollow Rd Little Valley, NY 14755 716-938-9360 716-257-9288

#### TO PAY IN PERSON

Monday 9:30AM-3:30PM Thursday 5PM-8PM Saturday 9AM-1PM At Mansfield Town Hall 7691 Toad Hollow Rd

## SWIS S/B/L ADDRESS & LEGAL DESCRIPTION & CK DIGIT

55.001-1-12.5 046000

Address: Nys Rte 242 & Dublin Rd

Town of: Mansfield Ellicottville Cent School:

NYS Tax & Finance School District Code:

21,000

314 - Rural vac<10 Roll Sect. 1

4.25

Parcel Acreage: Account No.

**Bank Code** 

**Estimated State Aid:** 

CNTY 21,300,484

TOWN 143,891

PROPERTY TAXPAYER'S BILL OF RIGHTS

Abell Charles Lee

71 Windsor Ave Buffalo, NY 14209

The Total Assessed Value of this property is:

The Uniform Percentage of Value used to establish assessments in your municipality was:

100.00 The assessor estimates the Full Market Value of this property as of July 1, 2015 was: 21,000

If you feel your assessment is too high, you have the right to seek a reduction in the future. For further information, please talk to your assessor or go to www.cattco.org/real\_property. Please note that the period for filing complaints on the above assessment has passed.

Value Tax Purpose Full Value Estimate Value Exemption Exemption Tax Purpose Full Value Estimate

PROPERTY TAXES			% Change From	Taxable Assessed Value or Units	Rates per \$1000		
Taxing Purpose		Total Tax Levy	Prior Year		or per Unit	Tax Amount	
County Tax - 2017		54,596,538	2.2	21,000.00	12.855235	269.96	
Town Tax - 2017		609,801	10.4	21,000.00	5.099040	107.08	
L.v. Fire Protection	TOTAL	21,500	0.0	21,000.00	.696210	14.62	
If 65 or over, and this is your primary residence, you may be							
eligible for a Sr. Citizen exemption. You must apply by 3/1.							
For more information, c	For more information, call your assessor at 716/307-3959						

Property description(s): 09 04 07

Penaity/Interest	<u>Amount</u>	<u> 1 otai Due</u>
0.00	391.66	391.66
3.92	391.66	395.58
7.83	391.66	399.49
	<b>0.00</b> 3.92	0.00     391.66       3.92     391.66

TOTAL TAXES DUE

\$391.66

Apply For Third Party Notification By: 11/01/2017

#### CHECK BOX [ ] AND RETURN ENTIRE BILL FOR RECEIPT

Bill No. 000008 2017 TOWN & COUNTY TAXES 046000 55.001-1-12.5 RECEIVER'S STUB Mansfield Town of: Pay By: 01/31/2017 **Bank Code** 0.00 391.66 391.66 School: Ellicottville Cent 02/28/2017 3.92 391.66 395.58 Property Address: TOTAL TAXES DUE Nys Rte 242 & Dublin Rd 03/31/2017 7.83 391.66 399.49 \$391.66

Abell Charles Lee 71 Windsor Ave Buffalo, NY 14209



\* For Fiscal Year 01/01/2017 to 12/31/2017

\* Warrant Date 01/01/2017

Bill No. Sequence No.

000009 9

Page No.

1 of 1

#### MAKE CHECKS PAYABLE TO:

Betty Jane Horning, Collector Town of Mansfield 7691 Toad Hollow Rd Little Valley, NY 14755 716-938-9360 716-257-9288

#### TO PAY IN PERSON

Monday 9:30AM-3:30PM Thursday 5PM-8PM Saturday 9AM-1PM At Mansfield Town Hall 7691 Toad Hollow Rd

SWIS S/B/L ADDRESS & LEGAL DESCRIPTION & CK DIGIT

54.001-3-14 046000

Address: 6010 Toad Hollow Rd

Town of: Mansfield Catt-LV Central School:

NYS Tax & Finance School District Code:

42,000

100.00

42,000

210 - 1 Family Res Roll Sect. 1

1.19

Parcel Acreage:

Account No.

**Bank Code** 

CNTY 21,300,484 **Estimated State Aid:** 

TOWN 143,891

PROPERTY TAXPAYER'S BILL OF RIGHTS

Ackley Gordon E

Dana Reimer

The Total Assessed Value of this property is:

The Uniform Percentage of Value used to establish assessments in your municipality was:

6010 Toad Hollow Rd

Little Valley, NY 14755

The assessor estimates the Full Market Value of this property as of July 1, 2015 was:

If you feel your assessment is too high, you have the right to seek a reduction in the future. For further information, please talk to your assessor or go to www.cattco.org/real\_property. Please note that the period for filing complaints

on the above assessment has passed.

Value Tax Purpose Full Value Estimate Value Exemption Exemption Tax Purpose Full Value Estimate

PROPERTY TAXES <u>Taxing Purpose</u>	<u>S</u>	Total Tax Levy	% Change From <u>Prior Year</u>	<b>Taxable Assessed Value or Units</b>	Rates per \$1000 or per Unit	Tax Amount
County Tax - 2017		54,596,538	2.2	42,000.00	12.855235	539.92
Town Tax - 2017		609,801	10.4	42,000.00	5.099040	214.16
School Relevy						669.93
L.v. Fire Protection	TOTAL	21,500	0.0	42,000.00	.696210	29.24
If 65 or over, and this is your primary residence, you may be						

eligible for a Sr. Citizen exemption. You must apply by 3/1. For more information, call your assessor at 716/307-3959 Taxes from one or more prior levies remain due and owing.

For payment information contact the County Treasurers

Office at 716/701-3296 or 716/938-2290.

CONTINUED FAILURE TO PAY ALL OF THE TAXES LEVIED AGAINST THE

PROPERTY WILL RESULT IN THE LOSS OF YOUR PROPERTY.

Property description(s): 57 04 07

PENALTY SCHEDULE	Penalty/Interest	Amount	<b>Total Due</b>
Due By: 01/31/2017	0.00	1,453.25	1,453.25
02/28/2017	14.53	1,453.25	1,467.78
03/31/2017	29.07	1,453.25	1,482.32

TOTAL TAXES DUE

\$1,453.25

000009

54.001-3-14

Apply For Third Party Notification By: 11/01/2017

#### CHECK BOX [ ] AND RETURN ENTIRE BILL FOR RECEIPT

2017 TOWN & COUNTY TAXES RECEIVER'S STUB Mansfield Town of: Pay By: 01/31/2017 0.00 1,453,25 1,453.25 School: Catt-LV Central 02/28/2017 14.53 1,453.25 1,467.78 Property Address: 6010 Toad Hollow Rd

Ackley Gordon E Dana Reimer 6010 Toad Hollow Rd Little Valley, NY 14755 03/31/2017 29.07 1,453.25 1,482.32

TOTAL TAXES DUE \$1,453.25

\*\* Prior Taxes Due \*\*

Bill No.

046000

**Bank Code** 



\* For Fiscal Year 01/01/2017 to 12/31/2017

\* Warrant Date 01/01/2017

Bill No. Sequence No.

000010 10

Page No.

1 of 1

#### MAKE CHECKS PAYABLE TO:

Betty Jane Horning, Collector Town of Mansfield 7691 Toad Hollow Rd Little Valley, NY 14755 716-938-9360 716-257-9288

#### TO PAY IN PERSON

Monday 9:30AM-3:30PM Thursday 5PM-8PM Saturday 9AM-1PM At Mansfield Town Hall 7691 Toad Hollow Rd

SWIS S/B/L ADDRESS & LEGAL DESCRIPTION & CK DIGIT

37.003-1-6 046000 Address: Erdman Hill Rd Town of: Mansfield Ellicottville Cent School:

NYS Tax & Finance School District Code:

910 - Priv forest Roll Sect. 1

Parcel Acreage: 59.27 0005

Account No.

**Bank Code** 

CNTY 21,300,484 **Estimated State Aid:** 44,100

100.00

44,100

TOWN 143,891

PROPERTY TAXPAYER'S BILL OF RIGHTS The Total Assessed Value of this property is:

Adams Lumber Co Inc

6052 Adams Rd Cattaraugus, NY 14719

The Uniform Percentage of Value used to establish assessments in your municipality was:

The assessor estimates the Full Market Value of this property as of July 1, 2015 was:

If you feel your assessment is too high, you have the right to seek a reduction in the future. For further information, please talk to your assessor or go to www.cattco.org/real\_property. Please note that the period for filing complaints on the above assessment has passed.

Value Tax Purpose Full Value Estimate Value Exemption Exemption Tax Purpose Full Value Estimate

PROPERTY TAXE	<u>S</u>		% Change From	Taxable Assessed Value or Units	Rates per \$1000	
Taxing Purpose		Total Tax Levy	Prior Year		or per Unit	Tax Amount
County Tax - 2017		54,596,538	2.2	44,100.00	12.855235	566.92
Town Tax - 2017		609,801	10.4	44,100.00	5.099040	224.87
Fire	TOTAL	55,000	1.0	44,100.00	1.249200	55.09
If 65 or over, and this is your primary residence, you may be						
eligible for a Sr. Citizen exemption. You must apply by 3/1.						
For more information, call your assessor at 716/307-3959						

Property description(s): 24 04 07

PENALTY SCI	HEDULE <u>P</u> e	enaity/interest	<u>Amount</u>	Total Due
Due By: 01/31/	2017	0.00	846.88	846.88
02/28/	2017	8.47	846.88	855.35
03/31/	2017	16.94	846.88	863.82

TOTAL TAXES DUE

\$846.88

Apply For Third Party Notification By: 11/01/2017

#### CHECK BOX [ ] AND RETURN ENTIRE BILL FOR RECEIPT

Bill No. 000010 2017 TOWN & COUNTY TAXES 046000 RECEIVER'S STUB 37.003-1-6 Mansfield Town of: Pay By: 01/31/2017 **Bank Code** 0.00 846.88 846.88 School: Ellicottville Cent 02/28/2017 8.47 846.88 855.35 Property Address: Erdman Hill Rd TOTAL TAXES DUE 03/31/2017 16.94 846.88 863.82 \$846.88

Adams Lumber Co Inc 6052 Adams Rd Cattaraugus, NY 14719



\* For Fiscal Year 01/01/2017 to 12/31/2017

\* Warrant Date 01/01/2017

Bill No. Sequence No.

000011 11

Page No.

1 of 1

#### MAKE CHECKS PAYABLE TO:

Betty Jane Horning, Collector Town of Mansfield 7691 Toad Hollow Rd Little Valley, NY 14755 716-938-9360 716-257-9288

#### TO PAY IN PERSON

Monday 9:30AM-3:30PM Thursday 5PM-8PM Saturday 9AM-1PM At Mansfield Town Hall 7691 Toad Hollow Rd

Adams Lumber Co Inc 6052 Adams Rd Cattaraugus, NY 14719

#### SWIS S/B/L ADDRESS & LEGAL DESCRIPTION & CK DIGIT

45.002-1-16 046000

Address: Hollister Hill Rd (Off)

Town of: Mansfield Ellicottville Cent School:

NYS Tax & Finance School District Code:

910 - Priv forest Roll Sect. 1

Parcel Acreage: 66.76

Account No.

**Bank Code** 

CNTY 21,300,484 **Estimated State Aid:** 

47,900

100.00

47,900

TOWN 143,891

PROPERTY TAXPAYER'S BILL OF RIGHTS

The Total Assessed Value of this property is:

The Uniform Percentage of Value used to establish assessments in your municipality was:

The assessor estimates the Full Market Value of this property as of July 1, 2015 was:

If you feel your assessment is too high, you have the right to seek a reduction in the future. For further information, please talk to your assessor or go to www.cattco.org/real\_property. Please note that the period for filing complaints on the above assessment has passed.

Value Tax Purpose Full Value Estimate Value Exemption Exemption Tax Purpose Full Value Estimate

PROPERTY TAXE	<u>s</u>		% Change From	Taxable Assessed Value or Units	Rates per \$1000	
Taxing Purpose		Total Tax Levy	Prior Year		or per Unit	Tax Amount
County Tax - 2017		54,596,538	2.2	47,900.00	12.855235	615.77
Town Tax - 2017		609,801	10.4	47,900.00	5.099040	244.24
Fire	TOTAL	55,000	1.0	47,900.00	1.249200	59.84
If 65 or over, and this is your primary residence, you may be						
eligible for a Sr. Citizen exemption. You must apply by 3/1.						
For more information	For more information, call your assessor at 716/307-3959					

Property description(s): 22/30 04 07

Penalty/Interest	<u>Amount</u>	Total Due
0.00	919.85	919.85
9.20	919.85	929.05
18.40	919.85	938.25
	9.20	<b>0.00 919.85</b> 9.20 919.85

TOTAL TAXES DUE

\$919.85

Apply For Third Party Notification By: 11/01/2017

#### CHECK BOX [ ] AND RETURN ENTIRE BILL FOR RECEIPT

Bill No. 000011 2017 TOWN & COUNTY TAXES 046000 RECEIVER'S STUB 45.002-1-16 Mansfield Town of: Pay By: 01/31/2017 **Bank Code** 0.00 919.85 919.85 School: Ellicottville Cent 02/28/2017 9.20 919.85 929.05 Property Address: Hollister Hill Rd (Off) TOTAL TAXES DUE 03/31/2017 18.40 919.85 938.25 \$919.85

Adams Lumber Co Inc 6052 Adams Rd Cattaraugus, NY 14719



\* For Fiscal Year 01/01/2017 to 12/31/2017

\* Warrant Date 01/01/2017

Bill No. Sequence No.

000012 12

Page No.

1 of 1

MAKE CHECKS PAYABLE TO:

Betty Jane Horning, Collector Town of Mansfield 7691 Toad Hollow Rd Little Valley, NY 14755 716-938-9360 716-257-9288

#### TO PAY IN PERSON

Monday 9:30AM-3:30PM Thursday 5PM-8PM Saturday 9AM-1PM At Mansfield Town Hall 7691 Toad Hollow Rd

Adams Lumber Co Inc 6052 Adams Rd Cattaraugus, NY 14719

#### SWIS S/B/L ADDRESS & LEGAL DESCRIPTION & CK DIGIT

46.001-1-34 046000

Address: Ellicottville-Maples Rd

Town of: Mansfield Ellicottville Cent School:

NYS Tax & Finance School District Code:

323 - Vacant rural Roll Sect. 1

1.10

Parcel Acreage: Account No.

**Bank Code** 

**Estimated State Aid:** 

CNTY 21,300,484

TOWN 143,891

PROPERTY TAXPAYER'S BILL OF RIGHTS

The Total Assessed Value of this property is:

1,700 The Uniform Percentage of Value used to establish assessments in your municipality was: 100.00 The assessor estimates the Full Market Value of this property as of July 1, 2015 was: 1,700

If you feel your assessment is too high, you have the right to seek a reduction in the future. For further information, please talk to your assessor or go to www.cattco.org/real\_property. Please note that the period for filing complaints

on the above assessment has passed.

<b>Exemption</b>	<u>Value</u>	Tax Purpose	Full Value Estimate	<b>Exemption</b>	Value	Tax Purpose	Full Value Estimate
------------------	--------------	-------------	---------------------	------------------	-------	-------------	---------------------

PROPERTY TAXES		% Change From	Taxable Assessed Value or Units	Rates per \$1000	
Taxing Purpose	Total Tax Levy	Prior Year		or per Unit	Tax Amount
County Tax - 2017	54,596,538	2.2	1,700.00	12.855235	21.85
Town Tax - 2017	609,801	10.4	1,700.00	5.099040	8.67
Fire TOTAL	55,000	1.0	1,700.00	1.249200	2.12
If 65 or over, and this is your primary residence, you may be					
eligible for a Sr. Citizen exemptio	n. You must apply by 3/1.				
For more information, call your as	sessor at 716/307-3959				

Property description(s): 22 04 07

PENALTY SCHEDULE	Penalty/Interest	<b>Amount</b>	Total Due
Due By: 01/31/2017	0.00	32.64	32.64
02/28/2017	0.33	32.64	32.97
03/31/2017	0.65	32.64	33.29

TOTAL TAXES DUE

\$32.64

Apply For Third Party Notification By: 11/01/2017

#### CHECK BOX [ ] AND RETURN ENTIRE BILL FOR RECEIPT

Bill No. 000012 2017 TOWN & COUNTY TAXES 046000 RECEIVER'S STUB 46.001-1-34 Mansfield Town of: Pay By: 01/31/2017 **Bank Code** 0.00 32.64 32.64 School: Ellicottville Cent 02/28/2017 0.33 32.64 32.97 Property Address: Ellicottville-Maples Rd TOTAL TAXES DUE 03/31/2017 32.64 33.29 0.65 \$32.64

Adams Lumber Co Inc 6052 Adams Rd Cattaraugus, NY 14719



\* For Fiscal Year 01/01/2017 to 12/31/2017

\* Warrant Date 01/01/2017

Bill No. Sequence No.

000013 13 1 of 1

Page No.

MAKE CHECKS PAYABLE TO:

Betty Jane Horning, Collector Town of Mansfield 7691 Toad Hollow Rd Little Valley, NY 14755 716-938-9360 716-257-9288

#### TO PAY IN PERSON

Monday 9:30AM-3:30PM Thursday 5PM-8PM Saturday 9AM-1PM At Mansfield Town Hall 7691 Toad Hollow Rd

# SWIS S/B/L ADDRESS & LEGAL DESCRIPTION & CK DIGIT

37.003-1-27.2 046000

Address: Tough Row Hill Rd

Town of: Mansfield Ellicottville Cent School:

NYS Tax & Finance School District Code:

210 - 1 Family Res Roll Sect. 1

Parcel Acreage: 28.35 Account No.

**Bank Code** 

**Estimated State Aid:** 

CNTY 21,300,484

TOWN 143,891

PROPERTY TAXPAYER'S BILL OF RIGHTS

623 37th Ave Seattle, WA 98101

Adamucci William P

The Total Assessed Value of this property is:

The Uniform Percentage of Value used to establish assessments in your municipality was: The assessor estimates the Full Market Value of this property as of July 1, 2015 was:

165,700 100.00 165,700

If you feel your assessment is too high, you have the right to seek a reduction in the future. For further information, please talk to your assessor or go to www.cattco.org/real\_property. Please note that the period for filing complaints

on the above assessment has passed.

For more information, call your assessor at 716/307-3959

Value Tax Purpose Full Value Estimate Value Exemption Exemption Tax Purpose Full Value Estimate

PROPERTY TA Taxing Purpose		Total Tax Levy	% Change From <u>Prior Year</u>	Taxable Assessed Value or Units	Rates per \$1000 or per Unit	Tax Amount
County Tax - 201	.7	54,596,538	2.2	165,700.00	12.855235	2,130.11
Town Tax - 2017		609,801	10.4	165,700.00	5.099040	844.91
Fire	TOTAL	55,000	1.0	165,700.00	1.249200	206.99
If 65 or over, and	this is your prima	ry residence, you may be				
eligible for a Sr. (	Citizen exemption	You must apply by 3/1				

Property description(s): 8 4 7

PENALTY SCHEDULE	Penalty/Interest	Amount	<u> 1 otal Due</u>
Due By: 01/31/2017	0.00	3,182.01	3,182.01
02/28/2017	31.82	3,182.01	3,213.83
03/31/2017	63.64	3,182.01	3,245.65

TOTAL TAXES DUE

\$3,182.01

Apply For Third Party Notification By: 11/01/2017

#### CHECK BOX [ ] AND RETURN ENTIRE BILL FOR RECEIPT

Bill No. 000013 2017 TOWN & COUNTY TAXES 046000 37.003-1-27.2 RECEIVER'S STUB Mansfield Town of: Pay By: 01/31/2017 **Bank Code** 0.00 3.182.01 3.182.01 School: Ellicottville Cent 02/28/2017 31.82 3,182.01 3,213.83 Property Address: TOTAL TAXES DUE Tough Row Hill Rd 03/31/2017 3,182.01 3,245.65 63.64 \$3,182.01

Adamucci William P 623 37th Ave Seattle, WA 98101



\* For Fiscal Year 01/01/2017 to 12/31/2017

\* Warrant Date 01/01/2017

Bill No. Sequence No.

000015 14 1 of 1

Page No.

#### MAKE CHECKS PAYABLE TO:

Betty Jane Horning, Collector Town of Mansfield 7691 Toad Hollow Rd Little Valley, NY 14755 716-938-9360 716-257-9288

Vet Com Ct

#### TO PAY IN PERSON

Monday 9:30AM-3:30PM Thursday 5PM-8PM Saturday 9AM-1PM At Mansfield Town Hall 7691 Toad Hollow Rd

Agro Ronald Agro Donna 8343 Eddy Rd Little Valley, NY 14755

Catt-LV Central School: NYS Tax & Finance School District Code:

8343 Eddy Rd

SWIS S/B/L ADDRESS & LEGAL DESCRIPTION & CK DIGIT

240 - Rural res

142,000

100.00

Roll Sect. 1 33.58

Parcel Acreage: 0407

45.001-2-9

Mansfield

Account No.

**Bank Code** 

046000

Address:

Town of:

**Estimated State Aid:** 

CNTY 21,300,484

TOWN 143,891

#### PROPERTY TAXPAYER'S BILL OF RIGHTS

The Total Assessed Value of this property is:

The Uniform Percentage of Value used to establish assessments in your municipality was:

20,000

The assessor estimates the Full Market Value of this property as of July 1, 2015 was: 142,000 If you feel your assessment is too high, you have the right to seek a reduction in the future. For further information,

please talk to your assessor or go to www.cattco.org/real\_property. Please note that the period for filing complaints on the above assessment has passed.

For more information, call your assessor at 716/307-3959

Value Tax Purpose Full Value Estimate Value Exemption Exemption Tax Purpose Full Value Estimate

PROPERTY TAX Taxing Purpose	<u>ES</u>	Total Tax Levy	% Change From <u>Prior Year</u>	Taxable Assessed Value or Units	Rates per \$1000 or per Unit	Tax Amount
County Tax - 2017		54,596,538	2.2	122,000.00	12.855235	1,568.34
Town Tax - 2017		609,801	10.4	122,000.00	5.099040	622.08
Fire	TOTAL	55,000	1.0	142,000.00	1.249200	177.39
If 65 or over, and th	is is your prima	ry residence, you may be				
eligible for a Sr. Cit	izen exemption	. You must apply by 3/1.				

Property description(s): 54 04 07

renaity/interest	Amount	<u> 1 otai Due</u>
0.00	2,367.81	2,367.81
23.68	2,367.81	2,391.49
47.36	2,367.81	2,415.17
	23.68	0.00     2,367.81       23.68     2,367.81

20,000 COUNTY/TOWN

TOTAL TAXES DUE

\$2,367.81

Apply For Third Party Notification By: 11/01/2017

#### CHECK BOX [ ] AND RETURN ENTIRE BILL FOR RECEIPT

Bill No. 000015 2017 TOWN & COUNTY TAXES 046000 RECEIVER'S STUB 45.001-2-9 Mansfield Town of: Pay By: 01/31/2017 **Bank Code** 0.00 2.367.81 2,367.81 School: Catt-LV Central 02/28/2017 23.68 2,367.81 2,391.49 Property Address: 8343 Eddy Rd TOTAL TAXES DUE 03/31/2017 47.36 2,415.17 2,367.81 \$2,367.81

Agro Ronald Agro Donna 8343 Eddy Rd Little Valley, NY 14755



\* For Fiscal Year 01/01/2017 to 12/31/2017

\* Warrant Date 01/01/2017

Bill No. Sequence No. Page No.

000016 15

1 of 1

SWIS S/B/L ADDRESS & LEGAL DESCRIPTION & CK DIGIT

MAKE CHECKS PAYABLE TO:

Betty Jane Horning, Collector Town of Mansfield 7691 Toad Hollow Rd Little Valley, NY 14755 716-938-9360 716-257-9288

TO PAY IN PERSON

Monday 9:30AM-3:30PM Thursday 5PM-8PM Saturday 9AM-1PM At Mansfield Town Hall 7691 Toad Hollow Rd

Ahuia Amit Boeckel-Ahuja Laura 6026 Wexford Manor Clarence Center, NY 14032

55.001-1-16.7 046000

Address: Dublin Meadows Rd

Town of: Mansfield Ellicottville Cent School:

NYS Tax & Finance School District Code:

340,000

100.00

340,000

210 - 1 Family Res Roll Sect. 1

1.10

Parcel Acreage: Account No.

**Bank Code** 

**Estimated State Aid:** 

CNTY 21,300,484

TOWN 143,891

PROPERTY TAXPAYER'S BILL OF RIGHTS

The Total Assessed Value of this property is:

The Uniform Percentage of Value used to establish assessments in your municipality was: The assessor estimates the Full Market Value of this property as of July 1, 2015 was:

If you feel your assessment is too high, you have the right to seek a reduction in the future. For further information, please talk to your assessor or go to www.cattco.org/real\_property. Please note that the period for filing complaints on the above assessment has passed.

For more information, call your assessor at 716/307-3959

Value Tax Purpose Full Value Estimate Value Exemption Exemption Tax Purpose Full Value Estimate

PROPERTY TAXES		% Change From	Taxable Assessed Value or Units	Rates per \$1000		
Taxing Purpose	Total Tax Levy	Prior Year		or per Unit	Tax Amount	
County Tax - 2017	54,596,538	2.2	340,000.00	12.855235	4,370.78	
Town Tax - 2017	609,801	10.4	340,000.00	5.099040	1,733.67	
L.v. Fire Protection TOT	TAL 21,500	0.0	340,000.00	.696210	236.71	
If 65 or over, and this is your primary residence, you may be						
eligible for a Sr. Citizen exemption. You must apply by 3/1.						

Property description(s): 17 04 07

Penalty/Interest	<u>Amount</u>	Total Due
0.00	6,341.16	6,341.16
63.41	6,341.16	6,404.57
126.82	6,341.16	6,467.98
	<b>0.00</b> 63.41	0.00     6,341.16       63.41     6,341.16

TOTAL TAXES DUE

\$6,341.16

Apply For Third Party Notification By: 11/01/2017

CHECK BOX [ ] AND RETURN ENTIRE BILL FOR RECEIPT

Bill No. 000016 2017 TOWN & COUNTY TAXES 046000 55.001-1-16.7 RECEIVER'S STUB Mansfield Town of: Pay By: 01/31/2017 **Bank Code** 0.00 6.341.16 6.341.16 School: Ellicottville Cent 02/28/2017 63.41 6,341.16 6,404.57 Property Address: Dublin Meadows Rd TOTAL TAXES DUE 6,467.98 03/31/2017 126.82 6,341.16 \$6,341.16

Ahuja Amit Boeckel-Ahuja Laura 6026 Wexford Manor Clarence Center, NY 14032



\* For Fiscal Year 01/01/2017 to 12/31/2017

\* Warrant Date 01/01/2017

Bill No. Sequence No.

000017

Page No.

16 1 of 1

#### MAKE CHECKS PAYABLE TO:

Betty Jane Horning, Collector Town of Mansfield 7691 Toad Hollow Rd Little Valley, NY 14755 716-938-9360 716-257-9288

#### TO PAY IN PERSON

Monday 9:30AM-3:30PM Thursday 5PM-8PM Saturday 9AM-1PM At Mansfield Town Hall 7691 Toad Hollow Rd

# SWIS S/B/L ADDRESS & LEGAL DESCRIPTION & CK DIGIT

45.002-1-6 046000

Address: 7307 California Hill Rd

Town of: Mansfield Catt-LV Central School:

NYS Tax & Finance School District Code:

260 - Seasonal res Roll Sect. 1

54.10

Parcel Acreage: Account No. 0305

**Bank Code** 

CNTY 21,300,484 **Estimated State Aid:** 

70,000

100.00

70,000

TOWN 143,891

PROPERTY TAXPAYER'S BILL OF RIGHTS

Albert Richard

Albert Alison 6725 Bear Ridge Rd

Lockport, NY 14094

The Total Assessed Value of this property is:

The Uniform Percentage of Value used to establish assessments in your municipality was: The assessor estimates the Full Market Value of this property as of July 1, 2015 was:

If you feel your assessment is too high, you have the right to seek a reduction in the future. For further information, please talk to your assessor or go to www.cattco.org/real\_property. Please note that the period for filing complaints

on the above assessment has passed.

For more information, call your assessor at 716/307-3959

Value Tax Purpose Full Value Estimate Value Exemption Exemption Tax Purpose Full Value Estimate

PROPERTY TAXE	<u>S</u>		% Change From	Taxable Assessed Value or Units	Rates per \$1000	
Taxing Purpose		Total Tax Levy	Prior Year		or per Unit	Tax Amount
County Tax - 2017		54,596,538	2.2	70,000.00	12.855235	899.87
Town Tax - 2017		609,801	10.4	70,000.00	5.099040	356.93
Fire	TOTAL	55,000	1.0	70,000.00	1.249200	87.44
If 65 or over, and this	s is your prima	ry residence, you may be				
eligible for a Sr. Citiz	en exemption.	You must apply by 3/1.				

Property description(s): 38 04 07

Penalty/Interest	Amount	<u> 1 otal Due</u>
0.00	1,344.24	1,344.24
13.44	1,344.24	1,357.68
26.88	1,344.24	1,371.12
	<b>0.00</b> 13.44	0.00         1,344.24           13.44         1,344.24

TOTAL TAXES DUE

\$1,344.24

Apply For Third Party Notification By: 11/01/2017

#### CHECK BOX [ ] AND RETURN ENTIRE BILL FOR RECEIPT

Bill No. 000017 2017 TOWN & COUNTY TAXES 046000 RECEIVER'S STUB 45.002-1-6 Mansfield Town of: Pay By: 01/31/2017 **Bank Code** 0.00 1.344.24 1,344.24 School: Catt-LV Central 02/28/2017 13.44 1,344.24 1,357.68 Property Address: 7307 California Hill Rd TOTAL TAXES DUE 1,344.24 1,371.12 03/31/2017 26.88 \$1,344.24

Albert Richard Albert Alison 6725 Bear Ridge Rd Lockport, NY 14094



\* For Fiscal Year 01/01/2017 to 12/31/2017

\* Warrant Date 01/01/2017

Bill No. Sequence No.

000018 17 1 of 1

Page No.

#### MAKE CHECKS PAYABLE TO:

Betty Jane Horning, Collector Town of Mansfield 7691 Toad Hollow Rd Little Valley, NY 14755 716-938-9360 716-257-9288

#### TO PAY IN PERSON

Monday 9:30AM-3:30PM Thursday 5PM-8PM Saturday 9AM-1PM At Mansfield Town Hall 7691 Toad Hollow Rd

## SWIS S/B/L ADDRESS & LEGAL DESCRIPTION & CK DIGIT

45.002-1-5 046000

Address: California Hill Rd

Town of: Mansfield Catt-LV Central School:

NYS Tax & Finance School District Code:

321 - Abandoned ag Roll Sect. 1

Parcel Acreage:

11.13

Account No.

**Bank Code** 

CNTY 21,300,484

TOWN 143,891

#### PROPERTY TAXPAYER'S BILL OF RIGHTS

Albert Richard D

Lockport, NY 14094

Albert Alison 6725 Bear Ridge Rd

The Total Assessed Value of this property is:

For more information, call your assessor at 716/307-3959

12,600

**Estimated State Aid:** 

The Uniform Percentage of Value used to establish assessments in your municipality was: 100.00 The assessor estimates the Full Market Value of this property as of July 1, 2015 was: 12,600

If you feel your assessment is too high, you have the right to seek a reduction in the future. For further information, please talk to your assessor or go to www.cattco.org/real\_property. Please note that the period for filing complaints on the above assessment has passed.

Value Tax Purpose Full Value Estimate Value Exemption Exemption Tax Purpose Full Value Estimate

PROPERTY TAXES  Taxing Purpose	Total Tax	% Change F Levy Prior Yea		essed Value or Units	Rates per \$1000 or per Unit	Tax Amount
County Tax - 2017	54,59	96,538 2	.2	12,600.00	12.855235	161.98
Town Tax - 2017	60	09,801 10	.4	12,600.00	5.099040	64.25
Fire TO	OTAL 5	55,000 1	.0	12,600.00	1.249200	15.74
If 65 or over, and this is y	our primary residence, yo	ou may be				
eligible for a Sr. Citizen e	exemption. You must app	oly by 3/1.				

Property description(s): 46 04 07

PENALTY SCHEDULE	renaity/interest	Amount	Total Due
Due By: 01/31/2017	0.00	241.97	241.97
02/28/2017	2.42	241.97	244.39
03/31/2017	4.84	241.97	246.81

TOTAL TAXES DUE

\$241.97

Apply For Third Party Notification By: 11/01/2017

#### CHECK BOX [ ] AND RETURN ENTIRE BILL FOR RECEIPT

Bill No. 000018 2017 TOWN & COUNTY TAXES 046000 RECEIVER'S STUB 45.002-1-5 Mansfield Town of: Pay By: 01/31/2017 **Bank Code** 0.00 241.97 241.97 School: Catt-LV Central 02/28/2017 2.42 241.97 244.39 Property Address: California Hill Rd TOTAL TAXES DUE 03/31/2017 4.84 241.97 246.81 \$241.97

Albert Richard D Albert Alison 6725 Bear Ridge Rd Lockport, NY 14094



\* For Fiscal Year 01/01/2017 to 12/31/2017

\* Warrant Date 01/01/2017

Bill No. Sequence No.

000019 18

Page No.

1 of 1

#### MAKE CHECKS PAYABLE TO:

Betty Jane Horning, Collector Town of Mansfield 7691 Toad Hollow Rd Little Valley, NY 14755 716-938-9360 716-257-9288

#### TO PAY IN PERSON

Monday 9:30AM-3:30PM Thursday 5PM-8PM Saturday 9AM-1PM At Mansfield Town Hall 7691 Toad Hollow Rd

# SWIS S/B/L ADDRESS & LEGAL DESCRIPTION & CK DIGIT

45.002-1-28 046000

Address: 7259 California Hill Rd

Town of: Mansfield Ellicottville Cent School:

NYS Tax & Finance School District Code:

260 - Seasonal res Roll Sect. 1

33.65

Parcel Acreage: Account No.

0820

**Bank Code** 

CNTY 21,300,484 **Estimated State Aid:** 

45,000

45,000

TOWN 143,891

PROPERTY TAXPAYER'S BILL OF RIGHTS The Total Assessed Value of this property is:

Albert Richard D

Lockport, NY 14094

Albert Alison 6725 Bear Ridge Rd

The Uniform Percentage of Value used to establish assessments in your municipality was: 100.00 The assessor estimates the Full Market Value of this property as of July 1, 2015 was:

If you feel your assessment is too high, you have the right to seek a reduction in the future. For further information, please talk to your assessor or go to www.cattco.org/real\_property. Please note that the period for filing complaints

on the above assessment has passed.

For more information, call your assessor at 716/307-3959

Value Tax Purpose Full Value Estimate Value Exemption Exemption Tax Purpose Full Value Estimate

PROPERTY TAXE Taxing Purpose	<u>ES</u>	Total Tax Levy	% Change From <u>Prior Year</u>	Taxable Assessed Value or Units	Rates per \$1000 or per Unit	Tax Amount
County Tax - 2017		54,596,538	2.2	45,000.00	12.855235	578.49
Town Tax - 2017		609,801	10.4	45,000.00	5.099040	229.46
Fire	TOTAL	55,000	1.0	45,000.00	1.249200	56.21
If 65 or over, and this is your primary residence, you may be						
eligible for a Sr. Citizen exemption. You must apply by 3/1.						

Property description(s): 38 04 07

PENALTY SCHEDUI	LE <u>Penaity/Interest</u>	<u>Amount</u>	Total Due
Due By: 01/31/2017	0.00	864.16	864.16
02/28/2017	8.64	864.16	872.80
03/31/2017	17.28	864.16	881.44

TOTAL TAXES DUE

\$864.16

Apply For Third Party Notification By: 11/01/2017

#### CHECK BOX [ ] AND RETURN ENTIRE BILL FOR RECEIPT

Bill No. 000019 2017 TOWN & COUNTY TAXES 046000 RECEIVER'S STUB 45.002-1-28 Mansfield Town of: Pay By: 01/31/2017 **Bank Code** 0.00 864.16 864.16 School: Ellicottville Cent 02/28/2017 8.64 864.16 872.80 Property Address: 7259 California Hill Rd TOTAL TAXES DUE 03/31/2017 864.16 881.44 17.28 \$864.16

Albert Richard D Albert Alison 6725 Bear Ridge Rd Lockport, NY 14094



\* For Fiscal Year 01/01/2017 to 12/31/2017

\* Warrant Date 01/01/2017

Bill No. Sequence No.

000020 19 1 of 1

Page No.

#### MAKE CHECKS PAYABLE TO:

Betty Jane Horning, Collector Town of Mansfield 7691 Toad Hollow Rd Little Valley, NY 14755 716-938-9360 716-257-9288

#### TO PAY IN PERSON

Monday 9:30AM-3:30PM Thursday 5PM-8PM Saturday 9AM-1PM At Mansfield Town Hall 7691 Toad Hollow Rd

Aldrich Daniel Jr 7684 Hinman Hollow Rd Little Valley, NY 14735

#### SWIS S/B/L ADDRESS & LEGAL DESCRIPTION & CK DIGIT

37.003-1-60 046000 Address: Erdman Hill Rd Town of: Mansfield Ellicottville Cent School:

NYS Tax & Finance School District Code:

314 - Rural vac<10 Roll Sect. 1 **Parcel Dimensions:** 118.80 X 49.00

Account No.

**Bank Code** 

CNTY 21,300,484 **Estimated State Aid:** 300

100.00

300

TOWN 143,891

PROPERTY TAXPAYER'S BILL OF RIGHTS

The Total Assessed Value of this property is:

The Uniform Percentage of Value used to establish assessments in your municipality was: The assessor estimates the Full Market Value of this property as of July 1, 2015 was:

If you feel your assessment is too high, you have the right to seek a reduction in the future. For further information, please talk to your assessor or go to www.cattco.org/real\_property. Please note that the period for filing complaints on the above assessment has passed.

Value Tax Purpose Full Value Estimate Value Exemption Exemption Tax Purpose Full Value Estimate

PROPERTY TAXES Taxing Purpose	Total Tax Levy	% Change From Prior Year	<b>Taxable Assessed Value or Units</b>	Rates per \$1000 or per Unit	Tax Amount
				<u></u>	
County Tax - 2017	54,596,538	2.2	300.00	12.855235	3.86
Town Tax - 2017	609,801	10.4	300.00	5.099040	1.53
Fire T	TOTAL 55,000	1.0	300.00	1.249200	0.37
If 65 or over, and this is your primary residence, you may be					
eligible for a Sr. Citizen exemption. You must apply by 3/1.					
For more information, call your assessor at 716/307-3959					

Property description(s): 23 04 07

Penaity/Interest	Amount	<u> 1 otai Due</u>
0.00	5.76	5.76
0.06	5.76	5.82
0.12	5.76	5.88
	<b>0.00</b> 0.06	0.00 5.76 0.06 5.76

TOTAL TAXES DUE

\$5.76

Apply For Third Party Notification By: 11/01/2017

#### CHECK BOX [ ] AND RETURN ENTIRE BILL FOR RECEIPT

Bill No. 000020 2017 TOWN & COUNTY TAXES 046000 RECEIVER'S STUB 37.003-1-60 Mansfield Town of: Pay By: 01/31/2017 **Bank Code** 0.00 5.76 5.76 School: Ellicottville Cent 02/28/2017 0.06 5.76 5.82 Property Address: Erdman Hill Rd TOTAL TAXES DUE 03/31/2017 5.76 5.88 0.12 \$5.76

Aldrich Daniel Jr 7684 Hinman Hollow Rd Little Valley, NY 14735



\* For Fiscal Year 01/01/2017 to 12/31/2017

\* Warrant Date 01/01/2017

Bill No. Sequence No.

000022 20

Page No. 1 of 1

#### MAKE CHECKS PAYABLE TO:

Betty Jane Horning, Collector Town of Mansfield 7691 Toad Hollow Rd Little Valley, NY 14755 716-938-9360 716-257-9288

#### TO PAY IN PERSON

Monday 9:30AM-3:30PM Thursday 5PM-8PM Saturday 9AM-1PM At Mansfield Town Hall 7691 Toad Hollow Rd

# SWIS S/B/L ADDRESS & LEGAL DESCRIPTION & CK DIGIT

46.001-1-23.2 046000

Address: Ellicottville-Maples Rd

Town of: Mansfield Ellicottville Cent School:

NYS Tax & Finance School District Code:

28,800

323 - Vacant rural Roll Sect. 1

Parcel Acreage:

28.50

Account No. 0582

**Bank Code** 

**Estimated State Aid:** 

CNTY 21,300,484

TOWN 143,891

PROPERTY TAXPAYER'S BILL OF RIGHTS

Alexander Nicholas J

Springville, NY 14141

Alexander Travis R 74 Forest Ave

The Total Assessed Value of this property is:

The Uniform Percentage of Value used to establish assessments in your municipality was: The assessor estimates the Full Market Value of this property as of July 1, 2015 was:

100.00 28,800

If you feel your assessment is too high, you have the right to seek a reduction in the future. For further information, please talk to your assessor or go to www.cattco.org/real\_property. Please note that the period for filing complaints

on the above assessment has passed.

For more information, call your assessor at 716/307-3959

Value Tax Purpose Full Value Estimate Value Exemption Exemption Tax Purpose Full Value Estimate

PROPERTY TAXES  Taxing Purpose	Total Tax Levy	% Change From <u>Prior Year</u>	<b>Taxable Assessed Value or Units</b>	Rates per \$1000 or per Unit	Tax Amount	
County Tax - 2017	54,596,538	2.2	28,800.00	12.855235	370.23	
Town Tax - 2017	609,801	10.4	28,800.00	5.099040	146.85	
School Relevy					265.93	
Fire TOTAL	55,000	1.0	28,800.00	1.249200	35.98	
If 65 or over, and this is your pri	mary residence, you may be					
eligible for a Sr. Citizen exemption. You must apply by 3/1.						

Property description(s): 21 04 07

PENALTY SCHEDULE	Penalty/Interest	Amount	<u> 1 otal Due</u>
Due By: 01/31/2017	0.00	818.99	818.99
02/28/2017	8.19	818.99	827.18
03/31/2017	16.38	818.99	835.37

TOTAL TAXES DUE

\$818.99

Apply For Third Party Notification By: 11/01/2017

#### CHECK BOX [ ] AND RETURN ENTIRE BILL FOR RECEIPT

Bill No. 000022 2017 TOWN & COUNTY TAXES 046000 46.001-1-23.2 RECEIVER'S STUB Mansfield Town of: Pay By: 01/31/2017 **Bank Code** 0.00 818.99 818.99 School: Ellicottville Cent 02/28/2017 8.19 818.99 827.18 Property Address: TOTAL TAXES DUE Ellicottville-Maples Rd 03/31/2017 818.99 835.37 16.38 \$818.99

Alexander Nicholas J Alexander Travis R 74 Forest Ave Springville, NY 14141



\* For Fiscal Year 01/01/2017 to 12/31/2017

\* Warrant Date 01/01/2017

Bill No. Sequence No.

000023 21

Page No.

. 21 . 1 of 1

#### **MAKE CHECKS PAYABLE TO:**

Betty Jane Horning, Collector Town of Mansfield 7691 Toad Hollow Rd Little Valley, NY 14755 716-938-9360 716-257-9288

#### TO PAY IN PERSON

Monday 9:30AM-3:30PM Thursday 5PM-8PM Saturday 9AM-1PM At Mansfield Town Hall 7691 Toad Hollow Rd

Alexander Randy Alexander Mary 7660 Hollister Hill Rd Little Valley, NY 14755

#### SWIS S/B/L ADDRESS & LEGAL DESCRIPTION & CK DIGIT

046000 45.002-1-18.2

**Address:** 7660 Hollister Hill Rd

**Town of:** Mansfield **School:** Ellicottville Cent

NYS Tax & Finance School District Code:

240,700

100.00

240,700

240 - Rural res Roll Sect. 1

Parcel Acreage: 2
Account No. 0810

216.65

Contr Code

Bank Code

**Estimated State Aid:** CNTY 21,300,484

TOWN 143,891

#### PROPERTY TAXPAYER'S BILL OF RIGHTS

The Total Assessed Value of this property is:

The Uniform Percentage of Value used to establish assessments in your municipality was:

The assessor estimates the **Full Market Value** of this property **as of July 1, 2015 was:**If you feel your assessment is too high, you have the right to seek a reduction in the future.

If you feel your assessment is too high, you have the right to seek a reduction in the future. For further information, please talk to your assessor or go to www.cattco.org/real\_property. Please note that the period for filing complaints on the above assessment has passed.

 Exemption
 Value
 Tax Purpose
 Full Value Estimate
 Exemption
 Value
 Tax Purpose
 Full Value Estimate

 Silo T/c/s
 6,980 CO/TOWN/SCH
 6,980

PROPERTY TAXE	<u>S</u>		% Change From	Taxable Assessed Value or Units	Rates per \$1000	
Taxing Purpose		Total Tax Levy	Prior Year	Tunusci i zisesseu Vuitue or einius	or per Unit	Tax Amount
County Tax - 2017		54,596,538	2.2	233,720.00	12.855235	3,004.53
Town Tax - 2017		609,801	10.4	233,720.00	5.099040	1,191.75
Fire	TOTAL	55,000	1.0	240,700.00	1.249200	300.68
If 65 or over, and this is your primary residence, you may be						
eligible for a Sr. Citizen exemption. You must apply by 3/1.						
For more information, call your assessor at 716/307-3959						

Property description(s): 29/30 04 07

Penalty/Interest	<u>Amount</u>	Total Due
0.00	4,496.96	4,496.96
44.97	4,496.96	4,541.93
89.94	4,496.96	4,586.90
	<b>0.00</b> 44.97	<b>0.00 4,496.96</b> 44.97 4,496.96

TOTAL TAXES DUE

\$4,496.96

Apply For Third Party Notification By: 11/01/2017

Taxes paid by \_\_\_\_\_CA CH

#### CHECK BOX [ ] AND RETURN ENTIRE BILL FOR RECEIPT

Town of: Mansfield
School: Ellicottville Cent Pa

7660 Hollister Hill Rd

Pay By: 01/31/2017 02/28/2017 03/31/2017 **0.00 4,496.96** 44.97 4,496.96 89.94 4,496.96

2017 TOWN & COUNTY TAXES

RECEIVER'S STUB

**4,496.96** 4,541.93 4,586.90

Bill No. 000023 046000 45.002-1-18.2

**Bank Code** 

TOTAL TAXES DUE

\$4,496.96

Alexander Randy Alexander Mary 7660 Hollister Hill Rd Little Valley, NY 14755

Property Address:



\* For Fiscal Year 01/01/2017 to 12/31/2017

Bill No. Sequence No.

000024

Page No.

2.2. 1 of 1

MAKE CHECKS PAYABLE TO:

\* Warrant Date 01/01/2017

Betty Jane Horning, Collector Town of Mansfield 7691 Toad Hollow Rd Little Valley, NY 14755 716-938-9360 716-257-9288

TO PAY IN PERSON

Monday 9:30AM-3:30PM Thursday 5PM-8PM Saturday 9AM-1PM At Mansfield Town Hall 7691 Toad Hollow Rd

Address:

Ellicottville-Maples Rd

SWIS S/B/L ADDRESS & LEGAL DESCRIPTION & CK DIGIT

Town of:

Mansfield

46.001-1-23.1

School:

046000

Ellicottville Cent

NYS Tax & Finance School District Code: 105 - Vac farmland

Roll Sect. 1

Parcel Acreage:

93.75

Account No.

**Bank Code** 

**Estimated State Aid:** 

CNTY 21,300,484

TOWN 143,891 27,800

PROPERTY TAXPAYER'S BILL OF RIGHTS

Alexander Randv

Alexander Mary

Little Valley, NY 14755

Rfd 1

The Total Assessed Value of this property is:

The Uniform Percentage of Value used to establish assessments in your municipality was: The assessor estimates the Full Market Value of this property as of July 1, 2015 was:

27,800 If you feel your assessment is too high, you have the right to seek a reduction in the future. For further information, please talk to your assessor or go to www.cattco.org/real\_property. Please note that the period for filing complaints

on the above assessment has passed.

For more information, call your assessor at 716/307-3959

Exemption

Value Tax Purpose

Full Value Estimate

Exemption

Value Tax Purpose

100.00

Full Value Estimate

PROPERTY TAXE	<u>S</u>		% Change From	Taxable Assessed Value or Units	Rates per \$1000	
Taxing Purpose		Total Tax Levy	Prior Year		or per Unit	Tax Amount
County Tax - 2017		54,596,538	2.2	27,800.00	12.855235	357.38
Town Tax - 2017		609,801	10.4	27,800.00	5.099040	141.75
Fire	TOTAL	55,000	1.0	27,800.00	1.249200	34.73
If 65 or over, and this	s is your prima	ry residence, you may be				
eligible for a Sr. Citizen exemption. You must apply by 3/1.						

Property description(s): 21 04 07

PENALTY SCHEDULE	Penalty/Interest	<b>Amount</b>	Total Due	
Due By: 01/31/2017	0.00	533.86	533.86	
02/28/2017	5.34	533.86	539.20	
03/31/2017	10.68	533.86	544.54	

TOTAL TAXES DUE

\$533.86

Mansfield

Ellicottville Cent

Ellicottville-Maples Rd

CHECK BOX [ ] AND RETURN ENTIRE BILL FOR RECEIPT

2017 TOWN & COUNTY TAXES RECEIVER'S STUB

Pay By: 01/31/2017

02/28/2017

03/31/2017

0.00

5.34

10.68

533.86 533.86 533.86

Apply For Third Party Notification By: 11/01/2017

Bill No. 046000 46.001-1-23.1

533.86

539.20

544.54

000024

**Bank Code** 

TOTAL TAXES DUE

\$533.86

Alexander Randy Alexander Mary Rfd 1 Little Valley, NY 14755

Town of:

School:

Property Address:

\* For Fiscal Year 01/01/2017 to 12/31/2017

\* Warrant Date 01/01/2017

Bill No. Sequence No.

Page No.

#### MAKE CHECKS PAYABLE TO:

Betty Jane Horning, Collector Town of Mansfield 7691 Toad Hollow Rd Little Valley, NY 14755 716-938-9360 716-257-9288

#### TO PAY IN PERSON

Monday 9:30AM-3:30PM Thursday 5PM-8PM Saturday 9AM-1PM At Mansfield Town Hall 7691 Toad Hollow Rd

Alexander Terry M Alexander Randy E Attn: Milford Alexander 7622 Hollister Hill Rd Little Valley, NY 14755

#### SWIS S/B/L ADDRESS & LEGAL DESCRIPTION & CK DIGIT

45.002-1-18.1 046000

Address: 7622 Hollister Hill Rd

Town of: Mansfield Ellicottville Cent School:

NYS Tax & Finance School District Code:

79,600

100.00

79,600

210 - 1 Family Res Roll Sect. 1

1.60

Parcel Acreage:

**Estimated State Aid:** 

Account No.

**Bank Code** 

CNTY 21,300,484

TOWN 143,891

PROPERTY TAXPAYER'S BILL OF RIGHTS

The Total Assessed Value of this property is:

For more information, call your assessor at 716/307-3959

The Uniform Percentage of Value used to establish assessments in your municipality was: The assessor estimates the Full Market Value of this property as of July 1, 2015 was:

If you feel your assessment is too high, you have the right to seek a reduction in the future. For further information, please talk to your assessor or go to www.cattco.org/real\_property. Please note that the period for filing complaints on the above assessment has passed.

Value Tax Purpose Full Value Estimate Value Exemption Exemption Tax Purpose Full Value Estimate

PROPERTY TAXES  Taxing Purpose	Total Tax Levy	% Change From <u>Prior Year</u>	Taxable Assessed Value or Units	Rates per \$1000 or per Unit	Tax Amount
County Tax - 2017	54,596,538	2.2	79,600.00	12.855235	1,023.28
Town Tax - 2017	609,801	10.4	79,600.00	5.099040	405.88
School Relevy					735.02
Fire TO	TAL 55,000	1.0	79,600.00	1.249200	99.44
If 65 or over, and this is your primary residence, you may be					
eligible for a Sr. Citizen ex	temption. You must apply by 3/1.				

Property description(s): 30 04 07

Penaity/Interest	Amount	<u> 1 otai Due</u>
0.00	2,263.62	2,263.62
22.64	2,263.62	2,286.26
45.27	2,263.62	2,308.89
	<b>0.00</b> 22.64	0.00     2,263.62       22.64     2,263.62

TOTAL TAXES DUE

\$2,263.62

Apply For Third Party Notification By: 11/01/2017

#### CHECK BOX [ ] AND RETURN ENTIRE BILL FOR RECEIPT

Bill No. 000025 2017 TOWN & COUNTY TAXES 046000 45.002-1-18.1 RECEIVER'S STUB Mansfield Town of: Pay By: 01/31/2017 Bank Code 0.00 2,263,62 2,263.62 School: Ellicottville Cent 02/28/2017 22.64 2,263.62 2,286.26 Property Address: 7622 Hollister Hill Rd TOTAL TAXES DUE 03/31/2017 45.27 2,263.62 2,308.89 \$2,263.62

Alexander Terry M Alexander Randy E Attn: Milford Alexander 7622 Hollister Hill Rd Little Valley, NY 14755



\* For Fiscal Year 01/01/2017 to 12/31/2017

\* Warrant Date 01/01/2017

Bill No. Sequence No.

1.25

000027 24 1 of 1

Page No.

MAKE CHECKS PAYABLE TO:

Betty Jane Horning, Collector Town of Mansfield 7691 Toad Hollow Rd Little Valley, NY 14755 716-938-9360 716-257-9288

#### TO PAY IN PERSON

Monday 9:30AM-3:30PM Thursday 5PM-8PM Saturday 9AM-1PM At Mansfield Town Hall 7691 Toad Hollow Rd

Alsace-Lorraine Holdings Attn: Martin Dixon 96 Nelson St PO Box 367 Brantford Ontario, Canada N3T5N3

PROPERTY TAXPAYER'S BILL OF RIGHTS

For more information, call your assessor at 716/307-3959

# SWIS S/B/L ADDRESS & LEGAL DESCRIPTION & CK DIGIT

55.001-2-4.2 046000 Address: 7091 Nys Rte 242 Mansfield Town of:

Ellicottville Cent School: NYS Tax & Finance School District Code:

> 210 - 1 Family Res Roll Sect. 1

Parcel Acreage: Account No.

**Bank Code** 

**Estimated State Aid:** 

CNTY 21,300,484

TOWN 143,891

295,000

The Total Assessed Value of this property is: The Uniform Percentage of Value used to establish assessments in your municipality was: 100.00 The assessor estimates the Full Market Value of this property as of July 1, 2015 was: 295,000

If you feel your assessment is too high, you have the right to seek a reduction in the future. For further information, please talk to your assessor or go to www.cattco.org/real\_property. Please note that the period for filing complaints on the above assessment has passed.

Value Tax Purpose Full Value Estimate Value Exemption Exemption Tax Purpose Full Value Estimate

PROPERTY TAXES		% Change From	Taxable Assessed Value or Units	Rates per \$1000	
Taxing Purpose	Total Tax Levy	<u>Prior Year</u>		or per Unit	Tax Amount
County Tax - 2017	54,596,538	2.2	295,000.00	12.855235	3,792.29
Town Tax - 2017	609,801	10.4	295,000.00	5.099040	1,504.22
Evil Fire Protection TOTAL	24,291	0.0	295,000.00	.525293	154.96
If 65 or over, and this is your prim	ary residence, you may be				
eligible for a Sr. Citizen exemption	1. You must apply by 3/1.				

Property description(s): 02 04 07

PENALTY SCHEDULE	renaity/interest	Amount	Total Due
Due By: 01/31/2017	0.00	5,451.47	5,451.47
02/28/2017	54.51	5,451.47	5,505.98
03/31/2017	109.03	5,451.47	5,560.50

TOTAL TAXES DUE

\$5,451.47

Apply For Third Party Notification By: 11/01/2017

#### CHECK BOX [ ] AND RETURN ENTIRE BILL FOR RECEIPT

Bill No. 000027 2017 TOWN & COUNTY TAXES 046000 55.001-2-4.2 RECEIVER'S STUB Mansfield Town of: Pay By: 01/31/2017 **Bank Code** 0.00 5,451,47 5,451,47 School: Ellicottville Cent 02/28/2017 54.51 5,451.47 5,505.98 Property Address: 7091 Nys Rte 242 TOTAL TAXES DUE 03/31/2017 109.03 5,451.47 5,560.50 \$5,451.47

Alsace-Lorraine Holdings Attn: Martin Dixon 96 Nelson St PO Box 367 Brantford Ontario, Canada N3T5N3



\* For Fiscal Year 01/01/2017 to 12/31/2017

\* Warrant Date 01/01/2017

Bill No. Sequence No.

SWIS S/B/L ADDRESS & LEGAL DESCRIPTION & CK DIGIT

55.001-1-3.6

Mansfield

Windsor Rd

000029 25 1 of 1

Page No.

#### MAKE CHECKS PAYABLE TO:

Betty Jane Horning, Collector Town of Mansfield 7691 Toad Hollow Rd Little Valley, NY 14755 716-938-9360 716-257-9288

#### TO PAY IN PERSON

Monday 9:30AM-3:30PM Thursday 5PM-8PM Saturday 9AM-1PM At Mansfield Town Hall 7691 Toad Hollow Rd

Ellicottville Cent School: NYS Tax & Finance School District Code:

046000

Address:

Town of:

314 - Rural vac<10

Roll Sect. 1

Parcel Acreage:

1.45

Account No.

**Bank Code** 

**Estimated State Aid:** 

14,600

CNTY 21,300,484

TOWN 143,891

PROPERTY TAXPAYER'S BILL OF RIGHTS

30 Apple Ct

L3C6B7

Anderson Deborah

Welland Ontario, Canada

The Total Assessed Value of this property is:

The Uniform Percentage of Value used to establish assessments in your municipality was: 100.00 The assessor estimates the Full Market Value of this property as of July 1, 2015 was: 14,600

If you feel your assessment is too high, you have the right to seek a reduction in the future. For further information, please talk to your assessor or go to www.cattco.org/real\_property. Please note that the period for filing complaints on the above assessment has passed.

For more information, call your assessor at 716/307-3959

Value Tax Purpose Full Value Estimate Value Exemption Exemption Tax Purpose Full Value Estimate

PROPERTY TAXES  Taxing Purpose	Total Tax Levy	% Change From <u>Prior Year</u>	Taxable Assessed Value or Units	Rates per \$1000 or per Unit	Tax Amount
County Tax - 2017	54,596,538	2.2	14,600.00	12.855235	187.69
Town Tax - 2017	609,801	10.4	14,600.00	5.099040	74.45
School Relevy					134.82
L.v. Fire Protection TOTAL	21,500	0.0	14,600.00	.696210	10.16
If 65 or over, and this is your primary residence, you may be					
eligible for a Sr. Citizen exemption. You must apply by 3/1.					

Property description(s): 18 04 07

PENALTY SCHEDULE	Penalty/Interest	<b>Amount</b>	Total Due
Due By: 01/31/2017	0.00	407.12	407.12
02/28/2017	4.07	407.12	411.19
03/31/2017	8.14	407.12	415.26

TOTAL TAXES DUE

\$407.12

Apply For Third Party Notification By: 11/01/2017

#### CHECK BOX [ ] AND RETURN ENTIRE BILL FOR RECEIPT

Bill No. 000029 2017 TOWN & COUNTY TAXES 046000 55.001-1-3.6 RECEIVER'S STUB Mansfield Town of: 407.12 Bank Code Pay By: 01/31/2017 0.00 407.12 School: Ellicottville Cent 02/28/2017 4.07 407.12 411.19 Property Address: Windsor Rd TOTAL TAXES DUE 407.12 03/31/2017 415.26 8.14 \$407.12

Anderson Deborah 30 Apple Ct Welland Ontario, Canada L3C6B7



\* For Fiscal Year 01/01/2017 to 12/31/2017

\* Warrant Date 01/01/2017

Bill No. Sequence No.

000030 26

Page No. 1 of 1

#### MAKE CHECKS PAYABLE TO:

Betty Jane Horning, Collector Town of Mansfield 7691 Toad Hollow Rd Little Valley, NY 14755 716-938-9360 716-257-9288

#### TO PAY IN PERSON

Monday 9:30AM-3:30PM Thursday 5PM-8PM Saturday 9AM-1PM At Mansfield Town Hall 7691 Toad Hollow Rd

Mansfield

45.018-1-50

Address: W Hill Rd Town of: Catt-LV Central School:

046000

NYS Tax & Finance School District Code:

SWIS S/B/L ADDRESS & LEGAL DESCRIPTION & CK DIGIT

270 - Mfg housing Roll Sect. 1

2.73

Parcel Acreage: Account No.

**Bank Code** 

CNTY 21,300,484 **Estimated State Aid:** 9,300

TOWN 143,891

PROPERTY TAXPAYER'S BILL OF RIGHTS The Total Assessed Value of this property is:

Anderson Elaine M

East Aurora, NY 14052

Anderson James 7581 Seneca St

The Uniform Percentage of Value used to establish assessments in your municipality was: 100.00 The assessor estimates the Full Market Value of this property as of July 1, 2015 was: 9,300

If you feel your assessment is too high, you have the right to seek a reduction in the future. For further information, please talk to your assessor or go to www.cattco.org/real\_property. Please note that the period for filing complaints on the above assessment has passed.

Value Tax Purpose Full Value Estimate Value Exemption Exemption Tax Purpose Full Value Estimate

PROPERTY TAXES		% Change From	Taxable Assessed Value or Units	Rates per \$1000	
Taxing Purpose	Total Tax Levy	Prior Year		or per Unit	Tax Amount
County Tax - 2017	54,596,538	2.2	9,300.00	12.855235	119.55
Town Tax - 2017	609,801	10.4	9,300.00	5.099040	47.42
L.v. Fire Protection TOTAL	21,500	0.0	9,300.00	.696210	6.47
If 65 or over, and this is your primar	y residence, you may be				
eligible for a Sr. Citizen exemption.	You must apply by 3/1.				
For more information, call your asse	ssor at 716/307-3050				

Property description(s): 59 04 07 Travel Trailor Indian Village Sub Div

PENALTY SCHEDULE	Penalty/Interest	<b>Amount</b>	<b>Total Due</b>	TOTAL TAYED DIE
Due By: 01/31/2017	0.00	173.44	173.44	TOTAL TAXES DUE
02/28/2017	1.73	173.44	175.17	
03/31/2017	3.47	173.44	176.91	

\$173.44

Apply For Third Party Notification By: 11/01/2017

#### CHECK BOX [ ] AND RETURN ENTIRE BILL FOR RECEIPT

Bill No. 000030 2017 TOWN & COUNTY TAXES 046000 RECEIVER'S STUB 45.018-1-50 Mansfield Town of: Pay By: 01/31/2017 **Bank Code** 0.00 173.44 173.44 School: Catt-LV Central 02/28/2017 1.73 173.44 175.17 Property Address: W Hill Rd TOTAL TAXES DUE 03/31/2017 173.44 176.91 3.47 \$173.44

Anderson Elaine M Anderson James 7581 Seneca St East Aurora, NY 14052



\* For Fiscal Year 01/01/2017 to 12/31/2017

\* Warrant Date 01/01/2017

Bill No. Sequence No.

000031 27

Page No.

1 of 1

#### MAKE CHECKS PAYABLE TO:

Betty Jane Horning, Collector Town of Mansfield 7691 Toad Hollow Rd Little Valley, NY 14755 716-938-9360 716-257-9288

#### TO PAY IN PERSON

Monday 9:30AM-3:30PM Thursday 5PM-8PM Saturday 9AM-1PM At Mansfield Town Hall 7691 Toad Hollow Rd

# SWIS S/B/L ADDRESS & LEGAL DESCRIPTION & CK DIGIT

45.018-1-51 046000 Address: W Hill Rd (Off) Town of: Mansfield Catt-LV Central School:

NYS Tax & Finance School District Code:

314 - Rural vac<10 Roll Sect. 1 2.67

Parcel Acreage: Account No.

**Bank Code** 

CNTY 21,300,484 **Estimated State Aid:** 

4,000

100.00

TOWN 143,891

PROPERTY TAXPAYER'S BILL OF RIGHTS

Anderson Elaine M

7581 Seneca St East Aurora, NY 14052

The Total Assessed Value of this property is:

The Uniform Percentage of Value used to establish assessments in your municipality was:

The assessor estimates the Full Market Value of this property as of July 1, 2015 was: 4,000 If you feel your assessment is too high, you have the right to seek a reduction in the future. For further information, please talk to your assessor or go to www.cattco.org/real\_property. Please note that the period for filing complaints

on the above assessment has passed.

For more information, call your assessor at 716/307-3959

Value Tax Purpose Full Value Estimate Value Exemption Exemption Tax Purpose Full Value Estimate

PROPERTY TAXES Taxing Purpose		Total Tax Levy	% Change From Prior Year	Taxable Assessed Value or Units	Rates per \$1000 or per Unit	Tax Amount
Turing Turipose		<u> </u>	<u> </u>		or per cine	
County Tax - 2017		54,596,538	2.2	4,000.00	12.855235	51.42
Town Tax - 2017		609,801	10.4	4,000.00	5.099040	20.40
L.v. Fire Protection	TOTAL	21,500	0.0	4,000.00	.696210	2.78
If 65 or over, and this is your primary residence, you may be						
eligible for a Sr. Citizer	n exemption.	You must apply by 3/1.				

Property description(s): 59 04 07 Indian Village Sub Div

PENALTY SCHEDULE	Penalty/Interest	Amount	Total Due
Due By: 01/31/2017	0.00	74.60	74.60
02/28/2017	0.75	74.60	75.35
03/31/2017	1.49	74.60	76.09

TOTAL TAXES DUE

\$74.60

Apply For Third Party Notification By: 11/01/2017

#### CHECK BOX [ ] AND RETURN ENTIRE BILL FOR RECEIPT

Bill No. 000031 2017 TOWN & COUNTY TAXES 046000 RECEIVER'S STUB 45.018-1-51 Mansfield Town of: Pay By: 01/31/2017 **Bank Code** 0.00 74.60 74.60 School: Catt-LV Central 02/28/2017 0.75 74.60 75.35 Property Address: W Hill Rd (Off) TOTAL TAXES DUE 03/31/2017 1.49 74.60 76.09 \$74.60

Anderson Elaine M 7581 Seneca St East Aurora, NY 14052



\* For Fiscal Year 01/01/2017 to 12/31/2017

\* Warrant Date 01/01/2017

Bill No. Sequence No. Page No.

000032

1 of 1

28

#### MAKE CHECKS PAYABLE TO:

Betty Jane Horning, Collector Town of Mansfield 7691 Toad Hollow Rd Little Valley, NY 14755 716-938-9360 716-257-9288

#### TO PAY IN PERSON

Monday 9:30AM-3:30PM Thursday 5PM-8PM Saturday 9AM-1PM At Mansfield Town Hall 7691 Toad Hollow Rd

#### SWIS S/B/L ADDRESS & LEGAL DESCRIPTION & CK DIGIT

45.001-2-19 046000

Address: 6995 Toad Hollow Rd

Town of: Mansfield Catt-LV Central School:

NYS Tax & Finance School District Code:

260 - Seasonal res Roll Sect. 1

Parcel Acreage:

24.42

Account No. 0241

**Bank Code** 

**Estimated State Aid:** TOWN 143,891 43,000

100.00

43,000

CNTY 21,300,484

PROPERTY TAXPAYER'S BILL OF RIGHTS

The Total Assessed Value of this property is:

For more information, call your assessor at 716/307-3959

The Uniform Percentage of Value used to establish assessments in your municipality was:

Andol Richard P

Elma, NY 14059

Andol Janet E 1810 Rice Rd

The assessor estimates the Full Market Value of this property as of July 1, 2015 was:

If you feel your assessment is too high, you have the right to seek a reduction in the future. For further information, please talk to your assessor or go to www.cattco.org/real\_property. Please note that the period for filing complaints on the above assessment has passed.

Value Tax Purpose Full Value Estimate Value Exemption Exemption Tax Purpose Full Value Estimate

PROPERTY TAXE	<u>S</u>		% Change From	Taxable Assessed Value or Units	Rates per \$1000	
Taxing Purpose		Total Tax Levy	Prior Year		or per Unit	Tax Amount
County Tax - 2017		54,596,538	2.2	43,000.00	12.855235	552.78
Town Tax - 2017		609,801	10.4	43,000.00	5.099040	219.26
Fire	TOTAL	55,000	1.0	43,000.00	1.249200	53.72
If 65 or over, and this is your primary residence, you may be						
eligible for a Sr. Citiz	zen exemption.	You must apply by 3/1.				

Property description(s): 53 04 07

Penaity/Interest	<u>Amount</u>	<u> 1 otai Due</u>
0.00	825.76	825.76
8.26	825.76	834.02
16.52	825.76	842.28
	<b>0.00</b> 8.26	0.00         825.76           8.26         825.76

TOTAL TAXES DUE

\$825.76

Apply For Third Party Notification By: 11/01/2017

#### CHECK BOX [ ] AND RETURN ENTIRE BILL FOR RECEIPT

Bill No. 000032 2017 TOWN & COUNTY TAXES 046000 RECEIVER'S STUB 45.001-2-19 Mansfield Town of: Pay By: 01/31/2017 **Bank Code** 0.00 825.76 825.76 School: Catt-LV Central 02/28/2017 8.26 825.76 834.02 Property Address: TOTAL TAXES DUE 6995 Toad Hollow Rd 03/31/2017 825.76 842.28 16.52 \$825.76

Andol Richard P Andol Janet E 1810 Rice Rd Elma, NY 14059



\* For Fiscal Year 01/01/2017 to 12/31/2017

\* Warrant Date 01/01/2017

Bill No. Sequence No.

000033 29

Page No. 1 of 1

#### MAKE CHECKS PAYABLE TO:

Betty Jane Horning, Collector Town of Mansfield 7691 Toad Hollow Rd Little Valley, NY 14755 716-938-9360 716-257-9288

#### TO PAY IN PERSON

Monday 9:30AM-3:30PM Thursday 5PM-8PM Saturday 9AM-1PM At Mansfield Town Hall 7691 Toad Hollow Rd

# SWIS S/B/L ADDRESS & LEGAL DESCRIPTION & CK DIGIT

55.001-1-17.11 046000 Address: 7571 Dublin Rd Town of: Mansfield Ellicottville Cent School:

NYS Tax & Finance School District Code:

210 - 1 Family Res Roll Sect. 1 4.95

Parcel Acreage: Account No.

**Bank Code** 

CNTY 21,300,484 **Estimated State Aid:** 

323,500

100.00

323,500

TOWN 143,891

PROPERTY TAXPAYER'S BILL OF RIGHTS

Andrew John

Andrew Elizabeth 2195 Dunvegan Ave

Oakville, Ont, Canada

The Total Assessed Value of this property is:

L6J 6P2

The Uniform Percentage of Value used to establish assessments in your municipality was: The assessor estimates the Full Market Value of this property as of July 1, 2015 was:

If you feel your assessment is too high, you have the right to seek a reduction in the future. For further information, please talk to your assessor or go to www.cattco.org/real\_property. Please note that the period for filing complaints

on the above assessment has passed.

For more information, call your assessor at 716/307-3959

Value Tax Purpose Full Value Estimate Value Exemption Exemption Tax Purpose Full Value Estimate

PROPERTY TAXES  Taxing Purpose	Total Tax Levy	% Change From <u>Prior Year</u>	<b>Taxable Assessed Value or Units</b>	Rates per \$1000 or per Unit	Tax Amount
County Tax - 2017	54,596,538	2.2	323,500.00	12.855235	4,158.67
Town Tax - 2017	609,801	10.4	323,500.00	5.099040	1,649.54
L.v. Fire Protection TOTAL	21,500	0.0	323,500.00	.696210	225.22
If 65 or over, and this is your primar	ry residence, you may be				
eligible for a Sr. Citizen exemption.	You must apply by 3/1.				

PENALTY SCHEDULE		Penalty/Interest	<b>Amount</b>	<b>Total Due</b>
Due By:	01/31/2017	0.00	6,033.43	6,033.43
	02/28/2017	60.33	6,033.43	6,093.76
	03/31/2017	120.67	6,033.43	6,154.10

TOTAL TAXES DUE

\$6,033.43

Apply For Third Party Notification By: 11/01/2017

#### CHECK BOX [ ] AND RETURN ENTIRE BILL FOR RECEIPT

2017 TOWN & COUNTY TAXES RECEIVER'S STUB Mansfield Town of: Pay By: 01/31/2017 0.00 School: Ellicottville Cent 02/28/2017 Property Address: 7571 Dublin Rd

6.033.43 6.033.43 60.33 6,033.43 6,093.76 03/31/2017 120.67 6,033.43 6,154.10

000033 046000 55.001-1-17.11

**Bank Code** 

Bill No.

TOTAL TAXES DUE

\$6,033.43

Andrew John Andrew Elizabeth 2195 Dunyegan Ave Oakville, Ont, Canada L6J 6P2



\* For Fiscal Year 01/01/2017 to 12/31/2017

\* Warrant Date 01/01/2017

Bill No. Sequence No.

000034 30

Page No.

1 of 1

#### MAKE CHECKS PAYABLE TO:

Betty Jane Horning, Collector Town of Mansfield 7691 Toad Hollow Rd Little Valley, NY 14755 716-938-9360 716-257-9288

#### TO PAY IN PERSON

Monday 9:30AM-3:30PM Thursday 5PM-8PM Saturday 9AM-1PM At Mansfield Town Hall 7691 Toad Hollow Rd

Andrews Dorothy Andrews Tracy 2044 Maxon Řd Varysburg, NY 14167

#### SWIS S/B/L ADDRESS & LEGAL DESCRIPTION & CK DIGIT

45.002-1-21 046000

Address: 7797 Hollister Hill Rd

Town of: Mansfield Ellicottville Cent School:

NYS Tax & Finance School District Code:

39,000

100.00

39,000

270 - Mfg housing Roll Sect. 1

27.45

Parcel Acreage: Account No.

**Estimated State Aid:** 

**Bank Code** 

CNTY 21,300,484

TOWN 143,891

#### PROPERTY TAXPAYER'S BILL OF RIGHTS

The Total Assessed Value of this property is:

For more information, call your assessor at 716/307-3959

The Uniform Percentage of Value used to establish assessments in your municipality was:

The assessor estimates the Full Market Value of this property as of July 1, 2015 was:

If you feel your assessment is too high, you have the right to seek a reduction in the future. For further information,

please talk to your assessor or go to www.cattco.org/real\_property. Please note that the period for filing complaints on the above assessment has passed.

Value Tax Purpose Full Value Estimate Value Exemption Exemption Tax Purpose Full Value Estimate

PROPERTY TAXE	<u>S</u>		% Change From	Taxable Assessed Value or Units	Rates per \$1000	
Taxing Purpose		Total Tax Levy	Prior Year		or per Unit	Tax Amount
County Tax - 2017		54,596,538	2.2	39,000.00	12.855235	501.35
Town Tax - 2017		609,801	10.4	39,000.00	5.099040	198.86
Fire	TOTAL	55,000	1.0	39,000.00	1.249200	48.72
If 65 or over, and this is your primary residence, you may be						
eligible for a Sr. Citiz	zen exemption.	You must apply by 3/1.				

Property description(s): 29 04 07

Penalty/Interest	Amount	<u> 1 otal Due</u>
0.00	748.93	748.93
7.49	748.93	756.42
14.98	748.93	763.91
	<b>0.00</b> 7.49	<b>0.00 748.93</b> 7.49 748.93

TOTAL TAXES DUE

\$748.93

Apply For Third Party Notification By: 11/01/2017

#### CHECK BOX [ ] AND RETURN ENTIRE BILL FOR RECEIPT

Bill No. 000034 2017 TOWN & COUNTY TAXES 046000 RECEIVER'S STUB 45.002-1-21 Mansfield Town of: Pay By: 01/31/2017 **Bank Code** 0.00 748.93 748.93 School: Ellicottville Cent 02/28/2017 7.49 748.93 756.42 Property Address: 7797 Hollister Hill Rd TOTAL TAXES DUE 03/31/2017 14.98 748.93 763.91 \$748.93

Andrews Dorothy Andrews Tracy 2044 Maxon Rd Varysburg, NY 14167



\* For Fiscal Year 01/01/2017 to 12/31/2017

\* Warrant Date 01/01/2017

Bill No. Sequence No.

Page No.

#### MAKE CHECKS PAYABLE TO:

Betty Jane Horning, Collector Town of Mansfield 7691 Toad Hollow Rd Little Valley, NY 14755 716-938-9360 716-257-9288

#### TO PAY IN PERSON

Monday 9:30AM-3:30PM Thursday 5PM-8PM Saturday 9AM-1PM At Mansfield Town Hall 7691 Toad Hollow Rd

# SWIS S/B/L ADDRESS & LEGAL DESCRIPTION & CK DIGIT

046000 45.001-2-20.2

Address: 7000 Jersey Hollow Rd

Town of: Mansfield School: Catt-LV Central

NYS Tax & Finance School District Code:

210 - 1 Family Res Roll Sect. 1

Parcel Acreage: 7.65

Account No. 1093

**Bank Code** 

**Estimated State Aid:** CNTY 21,300,484

130,000

TOWN 143,891

PROPERTY TAXPAYER'S BILL OF RIGHTS

Antholzner Richard J

Little Valley, NY 14755

Antholzner Lori L 7000 Jersey Hollow Rd

The Total Assessed Value of this property is:

The **Uniform Percentage of Value** used to establish assessments in your municipality was: 100.00
The assessor estimates the **Full Market Value** of this property **as of July 1, 2015 was:** 130,000

If you feel your assessment is too high, you have the right to seek a reduction in the future. For further information, please talk to your assessor or go to www.cattco.org/real\_property. Please note that the period for filing complaints

on the above assessment has passed.

<u>Exemption</u> <u>Value Tax Purpose</u> <u>Full Value Estimate</u> <u>Exemption</u> <u>Value Tax Purpose</u> <u>Full Value Estimate</u>

PROPERTY TAXES		% Change From	Taxable Assessed Value or Units	Rates per \$1000	
Taxing Purpose	Total Tax Levy	Prior Year		or per Unit	Tax Amount
County Tax - 2017	54,596,538	2.2	130,000.00	12.855235	1,671.18
Town Tax - 2017	609,801	10.4	130,000.00	5.099040	662.88
Fire TO	TAL 55,000	1.0	130,000.00	1.249200	162.40
If 65 or over, and this is your primary residence, you may be					
eligible for a Sr. Citizen exemption. You must apply by 3/1.					
For more information, call your assessor at 716/307-3959					

Property description(s): 53 04 07

PENALTY	SCHEDULE	Penalty/Interest	<u>Amount</u>	Total Due
Due By: (	01/31/2017	0.00	2,496.46	2,496.46
(	02/28/2017	24.96	2,496.46	2,521.42
(	03/31/2017	49.93	2,496.46	2,546.39

TOTAL TAXES DUE

\$2,496.46

Apply For Third Party Notification By: 11/01/2017

Taxes paid by \_\_\_\_\_CA CH

#### CHECK BOX [ ] AND RETURN ENTIRE BILL FOR RECEIPT

Bill No. 000035 2017 TOWN & COUNTY TAXES 046000 45.001-2-20.2 RECEIVER'S STUB Mansfield Town of: Pay By: 01/31/2017 **Bank Code** 0.00 2,496,46 2,496,46 School: Catt-LV Central 02/28/2017 24.96 2,496.46 2,521.42 Property Address: 7000 Jersey Hollow Rd TOTAL TAXES DUE 03/31/2017 49.93 2,496.46 2,546.39 \$2,496.46

Antholzner Richard J Antholzner Lori L 7000 Jersey Hollow Rd Little Valley, NY 14755



\* For Fiscal Year 01/01/2017 to 12/31/2017

\* Warrant Date 01/01/2017

Bill No. Sequence No.

000037

Page No.

32 1 of 1

#### MAKE CHECKS PAYABLE TO:

Betty Jane Horning, Collector Town of Mansfield 7691 Toad Hollow Rd Little Valley, NY 14755 716-938-9360 716-257-9288

#### TO PAY IN PERSON

Monday 9:30AM-3:30PM Thursday 5PM-8PM Saturday 9AM-1PM At Mansfield Town Hall 7691 Toad Hollow Rd

# SWIS S/B/L ADDRESS & LEGAL DESCRIPTION & CK DIGIT

45.002-1-25 046000

Address: 7204 California Hill Rd

Town of: Mansfield Ellicottville Cent School:

NYS Tax & Finance School District Code:

31,100

100.00

31.100

210 - 1 Family Res Roll Sect. 1

Parcel Acreage:

6.27

Account No.

**Bank Code** 

CNTY 21,300,484 **Estimated State Aid:** 

TOWN 143,891

#### PROPERTY TAXPAYER'S BILL OF RIGHTS

Armatys Casimer

Gulczewski Bradley A 128 Pilgrim Rd

Tonawanda, NY 14150

The Total Assessed Value of this property is:

The Uniform Percentage of Value used to establish assessments in your municipality was: The assessor estimates the Full Market Value of this property as of July 1, 2015 was:

If you feel your assessment is too high, you have the right to seek a reduction in the future. For further information, please talk to your assessor or go to www.cattco.org/real\_property. Please note that the period for filing complaints

on the above assessment has passed.

Exemption	<u>Value</u> <u>Tax Purpose</u>	Full Value Estimate	<u>Exemption</u>	<u>Value</u> <u>Tax Purpose</u>	Full Value Estimate
Aged C/t/s	15,550 COUNTY	15,550	Aged C/t/s	15,550 TOWN	15,550

PROPERTY TAXES <u>Taxing Purpose</u>	<u> </u>	Total Tax Levy	% Change From <u>Prior Year</u>	Taxable Assessed Value or Units	Rates per \$1000 or per Unit	Tax Amount
County Tax - 2017		54,596,538	2.2	15,550.00	12.855235	199.90
Town Tax - 2017		609,801	10.4	15,550.00	5.099040	79.29
Fire	TOTAL	55,000	1.0	31,100.00	1.249200	38.85
If 65 or over, and this is your primary residence, you may be						
eligible for a Sr. Citizen exemption. You must apply by 3/1.						
For more information, call your assessor at 716/307-3959						

Property description(s): 37 04 07 Ff 200.00

PENALTY SCHEDULE	Penalty/Interest	<b>Amount</b>	Total Due	
Due By: 01/31/2017	0.00	318.04	318.04	
02/28/2017	3.18	318.04	321.22	
03/31/2017	6.36	318.04	324.40	

TOTAL TAXES DUE

\$318.04

Apply For Third Party Notification By: 11/01/2017

#### CHECK BOX [ ] AND RETURN ENTIRE BILL FOR RECEIPT

Bill No. 000037 2017 TOWN & COUNTY TAXES 046000 RECEIVER'S STUB 45.002-1-25 Mansfield Town of: 318.04 Bank Code Pay By: 01/31/2017 0.00 318.04 School: Ellicottville Cent 02/28/2017 3.18 318.04 321.22 Property Address: 7204 California Hill Rd TOTAL TAXES DUE 03/31/2017 318.04 324.40 6.36 \$318.04

**Armatys Casimer** Gulczewski Bradley A 128 Pilgrim Rd Tonawanda, NY 14150



\* For Fiscal Year 01/01/2017 to 12/31/2017

\* Warrant Date 01/01/2017

Bill No. Sequence No.

000038 33

Page No.

1 of 1

#### MAKE CHECKS PAYABLE TO:

Betty Jane Horning, Collector Town of Mansfield 7691 Toad Hollow Rd Little Valley, NY 14755 716-938-9360 716-257-9288

#### TO PAY IN PERSON

Monday 9:30AM-3:30PM Thursday 5PM-8PM Saturday 9AM-1PM At Mansfield Town Hall 7691 Toad Hollow Rd

Arteaga Joseph Arteaga Wendy 22 Cranberry Lane

Aurora, Ont, Canada L4G 5Y3

#### SWIS S/B/L ADDRESS & LEGAL DESCRIPTION & CK DIGIT

55.001-1-4.17 046000 Address: 6518 Watson Hill Town of: Mansfield Ellicottville Cent School:

NYS Tax & Finance School District Code:

350,000

100.00

350,000

210 - 1 Family Res Roll Sect. 1 3.90

Parcel Acreage: Account No. 5026

**Bank Code** 

CNTY 21,300,484 **Estimated State Aid:** 

TOWN 143,891

#### PROPERTY TAXPAYER'S BILL OF RIGHTS

The Total Assessed Value of this property is:

The Uniform Percentage of Value used to establish assessments in your municipality was: The assessor estimates the Full Market Value of this property as of July 1, 2015 was:

If you feel your assessment is too high, you have the right to seek a reduction in the future. For further information, please talk to your assessor or go to www.cattco.org/real\_property. Please note that the period for filing complaints

on the above assessment has passed.

For more information, call your assessor at 716/307-3959

Value Tax Purpose Full Value Estimate Value Exemption Exemption Tax Purpose Full Value Estimate

PROPERTY TAXES <u>Taxing Purpose</u>	Total Tax Levy	% Change From <u>Prior Year</u>	Taxable Assessed Value or Units	Rates per \$1000 or per Unit	Tax Amount	
County Tax - 2017	54,596,538	2.2	350,000.00	12.855235	4,499.33	
Town Tax - 2017	609,801	10.4	350,000.00	5.099040	1,784.66	
Evil Fire Protection TOTAL	24,291	0.0	350,000.00	.525293	183.85	
If 65 or over, and this is your primary residence, you may be						
eligible for a Sr. Citizen exemption. You must apply by 3/1.						

PENALT	Y SCHEDULE	Penalty/Interest	<b>Amount</b>	<b>Total Due</b>
Due By:	01/31/2017	0.00	6,467.84	6,467.84
	02/28/2017	64.68	6,467.84	6,532.52
	03/31/2017	129.36	6,467.84	6,597.20

TOTAL TAXES DUE

\$6,467.84

Apply For Third Party Notification By: 11/01/2017

6518 Watson Hill

#### CHECK BOX [ ] AND RETURN ENTIRE BILL FOR RECEIPT

2017 TOWN & COUNTY TAXES RECEIVER'S STUB Mansfield Town of: School: Ellicottville Cent

Pay By: 01/31/2017 02/28/2017 03/31/2017

0.00 6,467.84 64.68 6,467.84 129.36 6,467.84 6,467.84 6,532.52 6,597.20

Bill No. 000038 046000 55.001-1-4.17

**Bank Code** 

TOTAL TAXES DUE

\$6,467.84

Arteaga Joseph Arteaga Wendy 22 Cranberry Lane Aurora, Ont, Canada L4G 5Y3

Property Address:



\* For Fiscal Year 01/01/2017 to 12/31/2017

\* Warrant Date 01/01/2017

Bill No. Sequence No.

Page No.

MAKE CHECKS PAYABLE TO:

Betty Jane Horning, Collector Town of Mansfield 7691 Toad Hollow Rd Little Valley, NY 14755 716-938-9360 716-257-9288

#### TO PAY IN PERSON

Monday 9:30AM-3:30PM Thursday 5PM-8PM Saturday 9AM-1PM At Mansfield Town Hall 7691 Toad Hollow Rd

Ashworth Richard E 268 Christina Ave Stoney Creek, Ont., Canada L8E5H5

#### SWIS S/B/L ADDRESS & LEGAL DESCRIPTION & CK DIGIT

54.002-1-11.2 046000 Address: 1 Dublin Ter Town of: Mansfield Catt-LV Central School:

NYS Tax & Finance School District Code:

210 - 1 Family Res Roll Sect. 1 13.78

Parcel Acreage:

Account No.

**Bank Code** 

**Estimated State Aid:** 

232,600

100.00

232,600

CNTY 21,300,484

TOWN 143,891

PROPERTY TAXPAYER'S BILL OF RIGHTS The Total Assessed Value of this property is:

For more information, call your assessor at 716/307-3959

The Uniform Percentage of Value used to establish assessments in your municipality was: The assessor estimates the Full Market Value of this property as of July 1, 2015 was:

If you feel your assessment is too high, you have the right to seek a reduction in the future. For further information, please talk to your assessor or go to www.cattco.org/real\_property. Please note that the period for filing complaints on the above assessment has passed.

Value Tax Purpose Full Value Estimate Value Exemption Exemption Tax Purpose Full Value Estimate

PROPERTY TAXES		% Change From	Taxable Assessed Value or Units	Rates per \$1000	
Taxing Purpose	Total Tax Levy	Prior Year	Tunuse Tassessed Value of Chills	or per Unit	Tax Amount
County Tax - 2017	54,596,538	2.2	232,600.00	12.855235	2,990.13
Town Tax - 2017	609,801	10.4	232,600.00	5.099040	1,186.04
L.v. Fire Protection TO	TAL 21,500	0.0	232,600.00	.696210	161.94
If 65 or over, and this is your primary residence, you may be					
eligible for a Sr. Citizen ex	emption. You must apply by 3/1.				

Property description(s): 34 04 07

PENALTY SCHEDULE	renaity/interest	Amount	1 otal Due
Due By: 01/31/2017	0.00	4,338.11	4,338.11
02/28/2017	43.38	4,338.11	4,381.49
03/31/2017	86.76	4,338.11	4,424.87

TOTAL TAXES DUE

\$4,338.11

Apply For Third Party Notification By: 11/01/2017

#### CHECK BOX [ ] AND RETURN ENTIRE BILL FOR RECEIPT

Bill No. 000039 2017 TOWN & COUNTY TAXES 046000 54.002-1-11.2 RECEIVER'S STUB Mansfield Town of: Pay By: 01/31/2017 **Bank Code** 0.00 4,338.11 4,338.11 School: Catt-LV Central 02/28/2017 43.38 4,338.11 4,381.49 Property Address: 1 Dublin Ter TOTAL TAXES DUE 03/31/2017 86.76 4,338.11 4,424.87 \$4,338.11

Ashworth Richard E 268 Christina Ave Stoney Creek, Ont., Canada L8E5H5



\* For Fiscal Year 01/01/2017 to 12/31/2017

\* Warrant Date 01/01/2017

Bill No. Sequence No.

000040 35

Page No.

1 of 1

#### MAKE CHECKS PAYABLE TO:

Betty Jane Horning, Collector Town of Mansfield 7691 Toad Hollow Rd Little Valley, NY 14755 716-938-9360 716-257-9288

#### TO PAY IN PERSON

Monday 9:30AM-3:30PM Thursday 5PM-8PM Saturday 9AM-1PM At Mansfield Town Hall 7691 Toad Hollow Rd

# SWIS S/B/L ADDRESS & LEGAL DESCRIPTION & CK DIGIT

55.001-2-32.17 046000 Address: Westmont Ridge Town of: Mansfield Ellicottville Cent School:

NYS Tax & Finance School District Code:

311 - Res vac land Roll Sect. 1

0.43

Parcel Acreage:

Account No.

**Estimated State Aid:** 

**Bank Code** 

CNTY 21,300,484

TOWN 143,891

#### PROPERTY TAXPAYER'S BILL OF RIGHTS

Atwal Ephraim S

245 Nottingham Ter Bufflo, NY 14216

The Total Assessed Value of this property is:

136,500 The Uniform Percentage of Value used to establish assessments in your municipality was: 100.00 The assessor estimates the Full Market Value of this property as of July 1, 2015 was: 136,500

If you feel your assessment is too high, you have the right to seek a reduction in the future. For further information, please talk to your assessor or go to www.cattco.org/real\_property. Please note that the period for filing complaints on the above assessment has passed.

For more information, call your assessor at 716/307-3959

Value Tax Purpose Full Value Estimate Value Exemption Exemption Tax Purpose Full Value Estimate

PROPERTY TAXES  Taxing Purpose	Total Tax Levy	% Change From <u>Prior Year</u>	Taxable Assessed Value or Units	Rates per \$1000 or per Unit	Tax Amount
County Tax - 2017	54,596,538	2.2	136,500.00	12.855235	1,754.74
Town Tax - 2017	609,801	10.4	136,500.00	5.099040	696.02
School Relevy					1,260.41
Evil Fire Protection TOTAL	24,291	0.0	136,500.00	.525293	71.70
If 65 or over, and this is your primary residence, you may be					
eligible for a Sr. Citizen exemption. You must apply by 3/1.					

PENALTY SCHEDULE	Penalty/Interest	Amount	<b>Total Due</b>	TOTAL TAXES DUE
Due By: 01/31/2017	0.00	3,782.87	3,782.87	TOTAL TAXES DUE
02/28/2017	37.83	3,782.87	3,820.70	
03/31/2017	75.66	3 782 87	3 858 53	

\$3,782.87

Apply For Third Party Notification By: 11/01/2017

CHECK BOX [ ] AND RETURN ENTIRE BILL FOR RECEIPT

Bill No. 000040 2017 TOWN & COUNTY TAXES 046000 55.001-2-32.17 RECEIVER'S STUB Mansfield Town of: Pay By: 01/31/2017 **Bank Code** 0.00 3,782.87 3,782,87 School: Ellicottville Cent 02/28/2017 37.83 3,782.87 3,820.70 Property Address: TOTAL TAXES DUE Westmont Ridge 03/31/2017 75.66 3,782.87 3,858.53 \$3,782.87

Atwal Ephraim S 245 Nottingham Ter Bufflo, NY 14216



\* For Fiscal Year 01/01/2017 to 12/31/2017

\* Warrant Date 01/01/2017

Bill No. Sequence No.

0.43

000041 36

Page No.

1 of 1

#### MAKE CHECKS PAYABLE TO:

Betty Jane Horning, Collector Town of Mansfield 7691 Toad Hollow Rd Little Valley, NY 14755 716-938-9360 716-257-9288

#### TO PAY IN PERSON

Monday 9:30AM-3:30PM Thursday 5PM-8PM Saturday 9AM-1PM At Mansfield Town Hall 7691 Toad Hollow Rd

SWIS S/B/L ADDRESS & LEGAL DESCRIPTION & CK DIGIT

55.001-2-32.18 046000 Address: Westmont Ridge Town of: Mansfield Ellicottville Cent School:

NYS Tax & Finance School District Code:

136,500

311 - Res vac land Roll Sect. 1

Parcel Acreage: Account No. 1210

**Bank Code** 

**Estimated State Aid:** 

CNTY 21,300,484

TOWN 143,891

PROPERTY TAXPAYER'S BILL OF RIGHTS The Total Assessed Value of this property is:

For more information, call your assessor at 716/307-3959

Atwal Ephraim S

245 Nottingham Ter Buffalo, NY 14216

The Uniform Percentage of Value used to establish assessments in your municipality was: 100.00 The assessor estimates the Full Market Value of this property as of July 1, 2015 was: 136,500

If you feel your assessment is too high, you have the right to seek a reduction in the future. For further information, please talk to your assessor or go to www.cattco.org/real\_property. Please note that the period for filing complaints on the above assessment has passed.

Value Tax Purpose Full Value Estimate Value Exemption Exemption Tax Purpose Full Value Estimate

PROPERTY TAXES  Taxing Purpose	Total Tax Levy	% Change From <u>Prior Year</u>	<b>Taxable Assessed Value or Units</b>	Rates per \$1000 or per Unit	Tax Amount		
County Tax - 2017	54,596,538	2.2	136,500.00	12.855235	1,754.74		
Town Tax - 2017	609,801	10.4	136,500.00	5.099040	696.02		
School Relevy					1,260.41		
Evil Fire Protection TOTAL	24,291	0.0	136,500.00	.525293	71.70		
If 65 or over, and this is your primary residence, you may be							
eligible for a Sr. Citizen exemption. You must apply by 3/1.							

PENALTY SCHEDULE	Penalty/Interest	Amount	<b>Total Due</b>	TOTAL TAXES DUE
Due By: 01/31/2017	0.00	3,782.87	3,782.87	TOTAL TAXES DUE
02/28/2017	37.83	3,782.87	3,820.70	
03/31/2017	75.66	3 782 87	3 858 53	

\$3,782.87

Apply For Third Party Notification By: 11/01/2017

CHECK BOX [ ] AND RETURN ENTIRE BILL FOR RECEIPT

Bill No. 000041 2017 TOWN & COUNTY TAXES 046000 55.001-2-32.18 RECEIVER'S STUB Mansfield Town of: Pay By: 01/31/2017 **Bank Code** 0.00 3,782.87 3,782,87 School: Ellicottville Cent 02/28/2017 37.83 3,782.87 3,820.70 Property Address: TOTAL TAXES DUE Westmont Ridge 03/31/2017 75.66 3,782.87 3,858.53 \$3,782.87

Atwal Ephraim S 245 Nottingham Ter Buffalo, NY 14216



\* For Fiscal Year 01/01/2017 to 12/31/2017

Bill No. Sequence No.

Page No.

\* Warrant Date 01/01/2017

#### MAKE CHECKS PAYABLE TO:

Betty Jane Horning, Collector Town of Mansfield 7691 Toad Hollow Rd Little Valley, NY 14755 716-938-9360 716-257-9288

#### TO PAY IN PERSON

Monday 9:30AM-3:30PM Thursday 5PM-8PM Saturday 9AM-1PM At Mansfield Town Hall 7691 Toad Hollow Rd

Avers William P 1846 Manley Road Strykersville, NY 14145

#### SWIS S/B/L ADDRESS & LEGAL DESCRIPTION & CK DIGIT

36.003-2-2.1 046000 Address: 7800 W Hill Rd Town of: Mansfield Catt-LV Central School:

NYS Tax & Finance School District Code:

270 - Mfg housing Roll Sect. 1

Parcel Acreage: 235.40

Account No. 0016

**Bank Code** 

CNTY 21,300,484 **Estimated State Aid:** 

142,500

100.00

142,500

TOWN 143,891

PROPERTY TAXPAYER'S BILL OF RIGHTS

The Total Assessed Value of this property is:

The Uniform Percentage of Value used to establish assessments in your municipality was: The assessor estimates the Full Market Value of this property as of July 1, 2015 was:

If you feel your assessment is too high, you have the right to seek a reduction in the future. For further information, please talk to your assessor or go to www.cattco.org/real\_property. Please note that the period for filing complaints

on the above assessment has passed.

For more information, call your assessor at 716/307-3959

Value Tax Purpose Full Value Estimate Value Exemption Exemption Tax Purpose Full Value Estimate

PROPERTY TAX Taxing Purpose	<u>KES</u>	Total Tax Levy	% Change From <u>Prior Year</u>	Taxable Assessed Value or Units	Rates per \$1000 or per Unit	Tax Amount
County Tax - 2017	7	54,596,538	2.2	142,500.00	12.855235	1,831.87
Town Tax - 2017		609,801	10.4	142,500.00	5.099040	726.61
Fire	TOTAL	55,000	1.0	142,500.00	1.249200	178.01
If 65 or over, and this is your primary residence, you may be						
eligible for a Sr. Citizen exemption. You must apply by 3/1.						

Property description(s): 72 04 07

Penalty/Interest	Amount	Total Due
0.00	2,736.49	2,736.49
27.36	2,736.49	2,763.85
54.73	2,736.49	2,791.22
	<b>0.00</b> 27.36	0.00     2,736.49       27.36     2,736.49

TOTAL TAXES DUE

\$2,736.49

Apply For Third Party Notification By: 11/01/2017

#### CHECK BOX [ ] AND RETURN ENTIRE BILL FOR RECEIPT

Bill No. 000042 2017 TOWN & COUNTY TAXES 046000 36.003-2-2.1 RECEIVER'S STUB Mansfield Town of: Pay By: 01/31/2017 **Bank Code** 0.00 2,736,49 2,736,49 School: Catt-LV Central 02/28/2017 27.36 2,736.49 2,763.85 Property Address: 7800 W Hill Rd TOTAL TAXES DUE 03/31/2017 54.73 2,791.22 2.736.49 \$2,736.49

Ayers William P 1846 Manley Road Strykersville, NY 14145



\* For Fiscal Year 01/01/2017 to 12/31/2017

\* Warrant Date 01/01/2017

Bill No. Sequence No.

Page No.

MAKE CHECKS PAYABLE TO:

Betty Jane Horning, Collector Town of Mansfield 7691 Toad Hollow Rd Little Valley, NY 14755 716-938-9360 716-257-9288

#### TO PAY IN PERSON

Monday 9:30AM-3:30PM Thursday 5PM-8PM Saturday 9AM-1PM At Mansfield Town Hall 7691 Toad Hollow Rd

54.001-2-22 046000 Address: 8900 Baase Rd Town of: Mansfield Catt-LV Central School:

NYS Tax & Finance School District Code:

80,000

100.00

80,000

SWIS S/B/L ADDRESS & LEGAL DESCRIPTION & CK DIGIT

240 - Rural res Roll Sect. 1 114.65

Parcel Acreage: Account No. 0017

**Bank Code** 

**Estimated State Aid:** 

CNTY 21,300,484

TOWN 143,891

PROPERTY TAXPAYER'S BILL OF RIGHTS

Baase June Ellen

8900 Baase Rd Little Valley, NY 14755

The Total Assessed Value of this property is:

The Uniform Percentage of Value used to establish assessments in your municipality was: The assessor estimates the Full Market Value of this property as of July 1, 2015 was:

If you feel your assessment is too high, you have the right to seek a reduction in the future. For further information, please talk to your assessor or go to www.cattco.org/real\_property. Please note that the period for filing complaints

on the above assessment has passed.

For more information, call your assessor at 716/307-3959

Value Tax Purpose Full Value Estimate Value Exemption Exemption Tax Purpose Full Value Estimate

PROPERTY TAXES	<u> </u>		% Change From	Taxable Assessed Value or Units	Rates per \$1000	
Taxing Purpose		Total Tax Levy	Prior Year		or per Unit	Tax Amount
County Tax - 2017		54,596,538	2.2	80,000.00	12.855235	1,028.42
Town Tax - 2017		609,801	10.4	80,000.00	5.099040	407.92
L.v. Fire Protection	TOTAL	21,500	0.0	80,000.00	.696210	55.70
If 65 or over, and this is your primary residence, you may be						
eligible for a Sr. Citizen exemption. You must apply by 3/1.						

Property description(s): 66 04 07

PENALTY SCHED	ULE <u>Penalty/Interest</u>	<u>Amount</u>	Total Due
Due By: 01/31/2017	0.00	1,492.04	1,492.04
02/28/2017	14.92	1,492.04	1,506.96
03/31/2017	29.84	1,492.04	1,521.88

TOTAL TAXES DUE

\$1,492.04

Apply For Third Party Notification By: 11/01/2017

#### CHECK BOX [ ] AND RETURN ENTIRE BILL FOR RECEIPT

Bill No. 000043 2017 TOWN & COUNTY TAXES 046000 RECEIVER'S STUB 54.001-2-22 Mansfield Town of: Pay By: 01/31/2017 **Bank Code** 0.00 1,492.04 1,492.04 School: Catt-LV Central 02/28/2017 14.92 1,492.04 1,506.96 Property Address: 8900 Baase Rd TOTAL TAXES DUE 1,492.04 03/31/2017 29.84 1,521.88 \$1,492.04

Baase June Ellen 8900 Baase Rd Little Valley, NY 14755



\* For Fiscal Year 01/01/2017 to 12/31/2017

\* Warrant Date 01/01/2017

Bill No. Sequence No.

000044

Page No.

39 1 of 1

#### MAKE CHECKS PAYABLE TO:

Betty Jane Horning, Collector Town of Mansfield 7691 Toad Hollow Rd Little Valley, NY 14755 716-938-9360 716-257-9288

#### TO PAY IN PERSON

Monday 9:30AM-3:30PM Thursday 5PM-8PM Saturday 9AM-1PM At Mansfield Town Hall 7691 Toad Hollow Rd

# SWIS S/B/L ADDRESS & LEGAL DESCRIPTION & CK DIGIT

55.001-1-10.15 046000 Address: 6329 Woodard Rd Town of: Mansfield Ellicottville Cent School:

NYS Tax & Finance School District Code:

42,300

314 - Rural vac<10 Roll Sect. 1

Parcel Acreage: 1.75

Account No.

**Estimated State Aid:** 

**Bank Code** 

CNTY 21,300,484

TOWN 143,891

PROPERTY TAXPAYER'S BILL OF RIGHTS

Baier Martin

Cranberry, PA 16066

Baier Tanja 174 Woodbine Dr

The Total Assessed Value of this property is:

The Uniform Percentage of Value used to establish assessments in your municipality was: 100.00 The assessor estimates the Full Market Value of this property as of July 1, 2015 was: 42,300

If you feel your assessment is too high, you have the right to seek a reduction in the future. For further information, please talk to your assessor or go to www.cattco.org/real\_property. Please note that the period for filing complaints on the above assessment has passed.

For more information, call your assessor at 716/307-3959

Value Tax Purpose Full Value Estimate Value Exemption Exemption Tax Purpose Full Value Estimate

PROPERTY TAXES			% Change From	Taxable Assessed Value or Units	Rates per \$1000	
Taxing Purpose		Total Tax Levy	Prior Year	Tunus Tabbesseu Vuide 62 Cinus	or per Unit	Tax Amount
County Tax - 2017		54,596,538	2.2	42,300.00	12.855235	543.78
Town Tax - 2017		609,801	10.4	42,300.00	5.099040	215.69
<b>Evil Fire Protection</b>	TOTAL	24,291	0.0	42,300.00	.525293	22.22
If 65 or over, and this is your primary residence, you may be						
eligible for a Sr. Citizer	n exemption.	You must apply by 3/1.				

Property description(s): 10 04 07

Penaity/Interest	Amount	<u> 1 otal Due</u>
0.00	781.69	781.69
7.82	781.69	789.51
15.63	781.69	797.32
	<b>0.00</b> 7.82	7.82 781.69

TOTAL TAXES DUE

\$781.69

Apply For Third Party Notification By: 11/01/2017

#### CHECK BOX [ ] AND RETURN ENTIRE BILL FOR RECEIPT

Bill No. 000044 2017 TOWN & COUNTY TAXES 046000 55.001-1-10.15 RECEIVER'S STUB Mansfield Town of: Pay By: 01/31/2017 **Bank Code** 0.00 781.69 781.69 School: Ellicottville Cent 02/28/2017 7.82 781.69 789.51 Property Address: 6329 Woodard Rd TOTAL TAXES DUE 781.69 03/31/2017 797.32 15.63 \$781.69

**Baier Martin** Baier Tania 174 Woodbine Dr Cranberry, PA 16066



\* For Fiscal Year 01/01/2017 to 12/31/2017

\* Warrant Date 01/01/2017

Bill No. Sequence No.

000045 40

Page No. 1 of 1

#### MAKE CHECKS PAYABLE TO:

Betty Jane Horning, Collector Town of Mansfield 7691 Toad Hollow Rd Little Valley, NY 14755 716-938-9360 716-257-9288

#### TO PAY IN PERSON

Monday 9:30AM-3:30PM Thursday 5PM-8PM Saturday 9AM-1PM At Mansfield Town Hall 7691 Toad Hollow Rd

Baker Virginia Gebauer Kelly L 5513 Nys Rte 98

Great Valley, NY 14741

#### SWIS S/B/L ADDRESS & LEGAL DESCRIPTION & CK DIGIT

37.003-1-32.2 046000

Address: 7554 Poverty Hill Rd

Town of: Mansfield Ellicottville Cent School:

NYS Tax & Finance School District Code:

105,000

100.00

105,000

270 - Mfg housing Roll Sect. 1

28.35

Parcel Acreage:

Account No.

**Estimated State Aid:** 

**Bank Code** 

CNTY 21,300,484

TOWN 143,891

#### PROPERTY TAXPAYER'S BILL OF RIGHTS

The Total Assessed Value of this property is:

The Uniform Percentage of Value used to establish assessments in your municipality was: The assessor estimates the Full Market Value of this property as of July 1, 2015 was:

If you feel your assessment is too high, you have the right to seek a reduction in the future. For further information, please talk to your assessor or go to www.cattco.org/real\_property. Please note that the period for filing complaints

on the above assessment has passed.

<b>Exemption</b>	<u>Value</u>	Tax Purpose	Full Value Estimate	<b>Exemption</b>	Value	Tax Purpose	Full Value Estimate
------------------	--------------	-------------	---------------------	------------------	-------	-------------	---------------------

PROPERTY TAXES Taxing Purpose	Total Tax Levy	% Change From Prior Year	<b>Taxable Assessed Value or Units</b>	Rates per \$1000 or per Unit	Tax Amount	
County Tax - 2017	54,596,538	2.2	105.000.00	12.855235	1,349.80	
County Tax - 2017	34,390,336	2.2	103,000.00	12.655255	1,549.60	
Town Tax - 2017	609,801	10.4	105,000.00	5.099040	535.40	
School Relevy					702.14	
Fire TO	ΓAL 55,000	1.0	105,000.00	1.249200	131.17	
If 65 or over, and this is your primary residence, you may be						
eligible for a Sr. Citizen exemption. You must apply by 3/1.						
For more information, call your assessor at 716/307-3959						

Property description(s): 07 04 07

PENALTY SCHEDULE	renaity/interest	Amount	10tal Due
Due By: 01/31/2017	0.00	2,718.51	2,718.51
02/28/2017	27.19	2,718.51	2,745.70
03/31/2017	54.37	2,718.51	2,772.88

TOTAL TAXES DUE

\$2,718.51

Apply For Third Party Notification By: 11/01/2017

#### CHECK BOX [ ] AND RETURN ENTIRE BILL FOR RECEIPT

Bill No. 000045 2017 TOWN & COUNTY TAXES 046000 37.003-1-32.2 RECEIVER'S STUB Mansfield Town of: Pay By: 01/31/2017 **Bank Code** 0.00 2,718.51 2,718.51 School: Ellicottville Cent 02/28/2017 27.19 2,718.51 2,745.70 Property Address: 7554 Poverty Hill Rd TOTAL TAXES DUE 03/31/2017 54.37 2,772.88 2,718.51 \$2,718.51

Baker Virginia Gebauer Kelly L 5513 Nys Rte 98 Great Valley, NY 14741



\* For Fiscal Year 01/01/2017 to 12/31/2017

\* Warrant Date 01/01/2017

Bill No. Sequence No.

000046 41

Page No.

1 of 1

MAKE CHECKS PAYABLE TO:

Betty Jane Horning, Collector

716-938-9360 716-257-9288

Town of Mansfield

7691 Toad Hollow Rd

Little Valley, NY 14755

TO PAY IN PERSON Monday 9:30AM-3:30PM Thursday 5PM-8PM Saturday 9AM-1PM At Mansfield Town Hall 7691 Toad Hollow Rd

SWIS S/B/L ADDRESS & LEGAL DESCRIPTION & CK DIGIT

45.004-1-10 046000 Address: 7886 Watson Rd Town of: Mansfield Ellicottville Cent School:

NYS Tax & Finance School District Code:

210 - 1 Family Res Roll Sect. 1 **Parcel Dimensions:** 220.00 X 195.00

Account No.

**Bank Code** 

**Estimated State Aid:** 

48,000

100.00

48,000

CNTY 21,300,484

TOWN 143,891

PROPERTY TAXPAYER'S BILL OF RIGHTS

**Baldwin Betty** 

C/0 Betty Horning 7388 California Hill Rd

Little Valley, NY 14755

The Total Assessed Value of this property is:

The Uniform Percentage of Value used to establish assessments in your municipality was:

The assessor estimates the Full Market Value of this property as of July 1, 2015 was:

If you feel your assessment is too high, you have the right to seek a reduction in the future. For further information, please talk to your assessor or go to www.cattco.org/real\_property. Please note that the period for filing complaints

on the above assessment has passed.

For more information, call your assessor at 716/307-3959

Value Tax Purpose Full Value Estimate Value Exemption Exemption Tax Purpose Full Value Estimate

PROPERTY TAXI Taxing Purpose	<u>ES</u>	Total Tax Levy	% Change From <u>Prior Year</u>	<b>Taxable Assessed Value or Units</b>	Rates per \$1000 or per Unit	Tax Amount
County Tax - 2017		54,596,538	2.2	48,000.00	12.855235	617.05
Town Tax - 2017		609,801	10.4	48,000.00	5.099040	244.75
School Relevy						443.22
Fire	TOTAL	55,000	1.0	48,000.00	1.249200	59.96
If 65 or over, and this is your primary residence, you may be						
eligible for a Sr. Citizen exemption. You must apply by 3/1.						

Property description(s): 28 04 07

PENALTY SCHEI	DULE <u>Penaity/Interest</u>	<u>Amount</u>	Total Due
Due By: 01/31/2017	7 0.00	1,364.98	1,364.98
02/28/2017	7 13.65	1,364.98	1,378.63
03/31/2017	7 27.30	1,364.98	1,392.28

TOTAL TAXES DUE

\$1,364.98

Apply For Third Party Notification By: 11/01/2017

#### CHECK BOX [ ] AND RETURN ENTIRE BILL FOR RECEIPT

Bill No. 000046 2017 TOWN & COUNTY TAXES 046000 RECEIVER'S STUB 45.004-1-10 Mansfield Town of: Pay By: 01/31/2017 **Bank Code** 0.00 1.364.98 1.364.98 School: Ellicottville Cent 02/28/2017 13.65 1,364.98 1,378.63 Property Address: 7886 Watson Rd TOTAL TAXES DUE 03/31/2017 27.30 1,364.98 1,392.28 \$1,364.98

**Baldwin Betty** C/0 Betty Horning 7388 California Hill Rd Little Valley, NY 14755



\* For Fiscal Year 01/01/2017 to 12/31/2017

\* Warrant Date 01/01/2017

Bill No. Sequence No.

000047 42 1 of 1

Page No.

#### MAKE CHECKS PAYABLE TO:

Betty Jane Horning, Collector Town of Mansfield 7691 Toad Hollow Rd Little Valley, NY 14755 716-938-9360 716-257-9288

#### TO PAY IN PERSON

Monday 9:30AM-3:30PM Thursday 5PM-8PM Saturday 9AM-1PM At Mansfield Town Hall 7691 Toad Hollow Rd

#### SWIS S/B/L ADDRESS & LEGAL DESCRIPTION & CK DIGIT

37.003-1-47.1 046000 Address: 7738 Cross Rd Town of: Mansfield Ellicottville Cent School:

NYS Tax & Finance School District Code:

91.000

100.00

91.000

210 - 1 Family Res Roll Sect. 1 2.44

Parcel Acreage: Account No.

**Bank Code** 

**Estimated State Aid:** 

CNTY 21,300,484

TOWN 143,891

#### PROPERTY TAXPAYER'S BILL OF RIGHTS

Baldwin Douglas

Little Valley, NY 14755

7738 Cross Rd

The Total Assessed Value of this property is:

The Uniform Percentage of Value used to establish assessments in your municipality was: The assessor estimates the Full Market Value of this property as of July 1, 2015 was:

If you feel your assessment is too high, you have the right to seek a reduction in the future. For further information, please talk to your assessor or go to www.cattco.org/real\_property. Please note that the period for filing complaints

on the above assessment has passed.

Value Tax Purpose Full Value Estimate Value Exemption Exemption Tax Purpose Full Value Estimate Vet War Ct 12,000 COUNTY/TOWN 12,000

PROPERTY TAXE Taxing Purpose	<u>S</u>	Total Tax Levy	% Change From <u>Prior Year</u>	Taxable Assessed Value or Units	Rates per \$1000 or per Unit	Tax Amount
County Tax - 2017		54,596,538	2.2	79,000.00	12.855235	1,015.56
Town Tax - 2017		609,801	10.4	79,000.00	5.099040	402.82
School Relevy						572.88
Fire	TOTAL	55,000	1.0	91,000.00	1.249200	113.68
If 65 or over and this is your primary residence, you may be						

If 65 or over, and this is your primary residence, you may be eligible for a Sr. Citizen exemption. You must apply by 3/1. For more information, call your assessor at 716/307-3959 Taxes from one or more prior levies remain due and owing. For payment information contact the County Treasurers

Office at 716/701-3296 or 716/938-2290.

CONTINUED FAILURE TO PAY ALL OF THE TAXES LEVIED AGAINST THE PROPERTY WILL RESULT IN THE LOSS OF YOUR PROPERTY.

Property description(s): 23 04 07

PENALTY SCHEDULE	Penalty/Interest	<b>Amount</b>	Total Due	TOTAL TAXE
Due By: 01/31/2017	0.00	2,104.94	2,104.94	TOTAL TAXE
02/28/2017	21.05	2,104.94	2,125.99	
03/31/2017	42.10	2,104.94	2,147.04	

ES DUE

\$2,104.94

000047

Apply For Third Party Notification By: 11/01/2017

7738 Cross Rd

#### CHECK BOX [ ] AND RETURN ENTIRE BILL FOR RECEIPT

2017 TOWN & COUNTY TAXES Mansfield Town of: School: Ellicottville Cent

Pay By: 01/31/2017 0.00 2,104,94 02/28/2017 21.05 2,104.94 03/31/2017 42.10 2,104.94

**Baldwin Douglas** 7738 Cross Rd Little Valley, NY 14755

Property Address:

RECEIVER'S STUB 2.104.94 2,125.99 2,147.04

TOTAL TAXES DUE \$2,104.94

046000 37.003-1-47.1

Bill No.

**Bank Code** 

\*\* Prior Taxes Due \*\*



\* For Fiscal Year 01/01/2017 to 12/31/2017

Bill No. Sequence No.

000049 43

Page No. 1 of 1

\* Warrant Date 01/01/2017

#### MAKE CHECKS PAYABLE TO:

Betty Jane Horning, Collector Town of Mansfield 7691 Toad Hollow Rd Little Valley, NY 14755 716-938-9360 716-257-9288

# TO PAY IN PERSON

Monday 9:30AM-3:30PM Thursday 5PM-8PM Saturday 9AM-1PM At Mansfield Town Hall 7691 Toad Hollow Rd

# SWIS S/B/L ADDRESS & LEGAL DESCRIPTION & CK DIGIT

55.001-1-16.12 046000

Address: 9 Dublin Meadows Rd

Town of: Mansfield Ellicottville Cent School:

NYS Tax & Finance School District Code:

210 - 1 Family Res Roll Sect. 1

Parcel Acreage:

2.75

Account No.

**Bank Code** 

**Estimated State Aid:** 

CNTY 21,300,484

TOWN 143,891

PROPERTY TAXPAYER'S BILL OF RIGHTS

Baloun David M

168 23rd St NW Canton, OH 44709

The Total Assessed Value of this property is:

The Uniform Percentage of Value used to establish assessments in your municipality was:

The assessor estimates the Full Market Value of this property as of July 1, 2015 was:

319,000 100.00

319,000

If you feel your assessment is too high, you have the right to seek a reduction in the future. For further information, please talk to your assessor or go to www.cattco.org/real\_property. Please note that the period for filing complaints

on the above assessment has passed.

Value Tax Purpose Full Value Estimate Value Exemption Exemption Tax Purpose Full Value Estimate

PROPERTY TAXES <u>Taxing Purpose</u>		Total Tax Levy	% Change From <u>Prior Year</u>	Taxable Assessed Value or Units	Rates per \$1000 or per Unit	Tax Amount
County Tax - 2017		54,596,538	2.2	319,000.00	12.855235	4,100.82
Town Tax - 2017		609,801	10.4	319,000.00	5.099040	1,626.59
L.v. Fire Protection	TOTAL	21,500	0.0	319,000.00	.696210	222.09
If 65 or over, and this is your primary residence, you may be						

eligible for a Sr. Citizen exemption. You must apply by 3/1. For more information, call your assessor at 716/307-3959

Property description(s): 17 04 07

PENALTY SCHEDULE	Penalty/Interest	<u>Amount</u>	Total Due
Due By: 01/31/2017	0.00	5,949.50	5,949.50
02/28/2017	59.50	5,949.50	6,009.00
03/31/2017	118.99	5,949.50	6.068.49

TOTAL TAXES DUE

\$5,949.50

Apply For Third Party Notification By: 11/01/2017

Mansfield

Ellicottville Cent

9 Dublin Meadows Rd

#### CHECK BOX [ ] AND RETURN ENTIRE BILL FOR RECEIPT

2017 TOWN & COUNTY TAXES RECEIVER'S STUB

Pay By: 01/31/2017 0.00 5,949.50 5,949.50 02/28/2017 59.50 5,949.50 03/31/2017 118.99 5,949.50 6,068.49

6,009.00

046000 55.001-1-16.12

**Bank Code** 

Bill No.

TOTAL TAXES DUE

\$5,949.50

000049

Baloun David M 168 23rd St NW Canton, OH 44709

Property Address:

Town of:

School:



\* For Fiscal Year 01/01/2017 to 12/31/2017

\* Warrant Date 01/01/2017

Bill No. Sequence No.

000050 44 1 of 1

Page No.

#### MAKE CHECKS PAYABLE TO:

Betty Jane Horning, Collector Town of Mansfield 7691 Toad Hollow Rd Little Valley, NY 14755 716-938-9360 716-257-9288

#### TO PAY IN PERSON

Monday 9:30AM-3:30PM Thursday 5PM-8PM Saturday 9AM-1PM At Mansfield Town Hall 7691 Toad Hollow Rd

Banas Mitchell J 1695 Sweeney St

North Tonawanda, NY 14120

#### SWIS S/B/L ADDRESS & LEGAL DESCRIPTION & CK DIGIT

45.003-1-25.4 046000 Address: West Hill Rd Town of: Mansfield Catt-LV Central School:

NYS Tax & Finance School District Code:

31.900

100.00

31.900

311 - Res vac land Roll Sect. 1 42.25

Parcel Acreage: Account No.

**Estimated State Aid:** 

**Bank Code** 

CNTY 21,300,484

TOWN 143,891

#### PROPERTY TAXPAYER'S BILL OF RIGHTS

The Total Assessed Value of this property is:

The Uniform Percentage of Value used to establish assessments in your municipality was: The assessor estimates the Full Market Value of this property as of July 1, 2015 was:

If you feel your assessment is too high, you have the right to seek a reduction in the future. For further information, please talk to your assessor or go to www.cattco.org/real\_property. Please note that the period for filing complaints

on the above assessment has passed.

For more information, call your assessor at 716/307-3959

Value Tax Purpose Full Value Estimate Value Exemption Exemption Tax Purpose Full Value Estimate

PROPERTY TAXES		% Change From	Taxable Assessed Value or Units	Rates per \$1000			
Taxing Purpose	Total Tax Levy	Prior Year		<u>or per Unit</u>	Tax Amount		
County Tax - 2017	54,596,538	2.2	31,900.00	12.855235	410.08		
Town Tax - 2017	609,801	10.4	31,900.00	5.099040	162.66		
L.v. Fire Protection TOTAL	21,500	0.0	31,900.00	.696210	22.21		
If 65 or over, and this is your primary residence, you may be							
eligible for a Sr. Citizen exemption. You must apply by 3/1.							

PENALTY SCHEDULE		Penalty/Interest	Amount	<b>Total Due</b>	
Due By:	01/31/2017	0.00	594.95	594.95	
	02/28/2017	5.95	594.95	600.90	
	03/31/2017	11.90	594.95	606.85	

TOTAL TAXES DUE

\$594.95

000050

\$594.95

Apply For Third Party Notification By: 11/01/2017

#### CHECK BOX [ ] AND RETURN ENTIRE BILL FOR RECEIPT

Mansfield Town of: School: Catt-LV Central Property Address: West Hill Rd

Banas Mitchell J 1695 Sweeney St North Tonawanda, NY 14120

Bill No. 2017 TOWN & COUNTY TAXES 046000 45.003-1-25.4 RECEIVER'S STUB Pay By: 01/31/2017 **Bank Code** 0.00 594.95 594.95 02/28/2017 5.95 594.95 600.90 TOTAL TAXES DUE 606.85 03/31/2017 11.90 594.95



\* For Fiscal Year 01/01/2017 to 12/31/2017

\* Warrant Date 01/01/2017

Bill No. Sequence No.

000051 45

Page No.

1 of 1

#### MAKE CHECKS PAYABLE TO:

Betty Jane Horning, Collector Town of Mansfield 7691 Toad Hollow Rd Little Valley, NY 14755 716-938-9360 716-257-9288

#### TO PAY IN PERSON

Monday 9:30AM-3:30PM Thursday 5PM-8PM Saturday 9AM-1PM At Mansfield Town Hall 7691 Toad Hollow Rd

Banas Mitchell J

1695 Sweeney St N Tonawanda, NY 14120

#### SWIS S/B/L ADDRESS & LEGAL DESCRIPTION & CK DIGIT

45.018-1-54 046000 Address: 6697 W Hill Rd Town of: Mansfield Catt-LV Central School:

NYS Tax & Finance School District Code:

270 - Mfg housing Roll Sect. 1

26.80

Parcel Acreage: Account No.

**Bank Code** 

CNTY 21,300,484 **Estimated State Aid:** 

52,800

100.00

52,800

TOWN 143,891

PROPERTY TAXPAYER'S BILL OF RIGHTS

The Total Assessed Value of this property is:

The Uniform Percentage of Value used to establish assessments in your municipality was: The assessor estimates the Full Market Value of this property as of July 1, 2015 was:

If you feel your assessment is too high, you have the right to seek a reduction in the future. For further information, please talk to your assessor or go to www.cattco.org/real\_property. Please note that the period for filing complaints

on the above assessment has passed.

For more information, call your assessor at 716/307-3959

Value Tax Purpose Full Value Estimate Value Exemption Exemption Tax Purpose Full Value Estimate

PROPERTY TAXES		% Change From	Taxable Assessed Value or Units	Rates per \$1000			
Taxing Purpose	Total Tax Levy	Prior Year	Tunus Tassessed Value of Chills	or per Unit	Tax Amount		
County Tax - 2017	54,596,538	2.2	52,800.00	12.855235	678.76		
Town Tax - 2017	609,801	10.4	52,800.00	5.099040	269.23		
L.v. Fire Protection TOTA	L 21,500	0.0	52,800.00	.696210	36.76		
If 65 or over, and this is your primary residence, you may be							
eligible for a Sr. Citizen exemption. You must apply by 3/1.							

Property description(s): 59 04 07 Indian Village Sub Div

PENALTY SCHEDULE	Penalty/Interest	<u>Amount</u>	Total Due
Due By: 01/31/2017	0.00	984.75	984.75
02/28/2017	9.85	984.75	994.60
03/31/2017	19.70	984.75	1,004.45

TOTAL TAXES DUE

\$984.75

Apply For Third Party Notification By: 11/01/2017

#### CHECK BOX [ ] AND RETURN ENTIRE BILL FOR RECEIPT

Bill No. 000051 2017 TOWN & COUNTY TAXES 046000 RECEIVER'S STUB 45.018-1-54 Mansfield Town of: Pay By: 01/31/2017 **Bank Code** 0.00 984.75 984.75 School: Catt-LV Central 02/28/2017 9.85 984.75 994.60 Property Address: 6697 W Hill Rd TOTAL TAXES DUE 03/31/2017 19.70 984.75 1,004.45 \$984.75

Banas Mitchell J 1695 Sweeney St N Tonawanda, NY 14120



\* For Fiscal Year 01/01/2017 to 12/31/2017

\* Warrant Date 01/01/2017

Bill No. Sequence No.

000052 46 1 of 1

Page No.

MAKE CHECKS PAYABLE TO:

Betty Jane Horning, Collector Town of Mansfield 7691 Toad Hollow Rd Little Valley, NY 14755 716-938-9360 716-257-9288

#### TO PAY IN PERSON

Monday 9:30AM-3:30PM Thursday 5PM-8PM Saturday 9AM-1PM At Mansfield Town Hall 7691 Toad Hollow Rd

Banas Mitchell J Jr Banas Roberta L 1695 Sweeny St

North Tonawanda, NY 14120

#### SWIS S/B/L ADDRESS & LEGAL DESCRIPTION & CK DIGIT

45.003-1-24.1 046000 Address: W Hill Rd Town of: Mansfield Catt-LV Central School:

NYS Tax & Finance School District Code:

18,900

100.00

18,900

314 - Rural vac<10 Roll Sect. 1 4.95

Parcel Acreage: Account No.

**Bank Code** 

**Estimated State Aid:** 

CNTY 21,300,484

TOWN 143,891

PROPERTY TAXPAYER'S BILL OF RIGHTS

The Total Assessed Value of this property is:

The Uniform Percentage of Value used to establish assessments in your municipality was:

The assessor estimates the Full Market Value of this property as of July 1, 2015 was:

If you feel your assessment is too high, you have the right to seek a reduction in the future. For further information, please talk to your assessor or go to www.cattco.org/real\_property. Please note that the period for filing complaints on the above assessment has passed.

Value Tax Purpose Full Value Estimate Value Exemption Exemption Tax Purpose Full Value Estimate

PROPERTY TAXES	T-4-1 T I	% Change From	Taxable Assessed Value or Units	Rates per \$1000	T A	
Taxing Purpose	Total Tax Levy	Prior Year		<u>or per Unit</u>	Tax Amount	
County Tax - 2017	54,596,538	2.2	18,900.00	12.855235	242.96	
Town Tax - 2017	609,801	10.4	18,900.00	5.099040	96.37	
L.v. Fire Protection TO	OTAL 21,500	0.0	18,900.00	.696210	13.16	
If 65 or over, and this is your primary residence, you may be						
eligible for a Sr. Citizen exemption. You must apply by 3/1.						
For more information, call your assessor at 716/307-3959						

Property description(s): 59 04 07

PENALTY SCHEDULE	Penalty/Interest	<b>Amount</b>	Total Due	
Due By: 01/31/2017	0.00	352.49	352.49	
02/28/2017	3.52	352.49	356.01	
03/31/2017	7.05	352.49	359.54	

TOTAL TAXES DUE

\$352,49

Apply For Third Party Notification By: 11/01/2017

#### CHECK BOX [ ] AND RETURN ENTIRE BILL FOR RECEIPT

Bill No. 000052 2017 TOWN & COUNTY TAXES 046000 45.003-1-24.1 RECEIVER'S STUB Mansfield Town of: Pay By: 01/31/2017 **Bank Code** 0.00 352.49 352.49 School: Catt-LV Central 02/28/2017 3.52 352.49 356.01 Property Address: W Hill Rd TOTAL TAXES DUE 03/31/2017 7.05 352.49 359.54 \$352.49

Banas Mitchell J Jr Banas Roberta L 1695 Sweenv St North Tonawanda, NY 14120



\* For Fiscal Year 01/01/2017 to 12/31/2017

\* Warrant Date 01/01/2017

Bill No. Sequence No.

000053 47

Page No.

1 of 1

MAKE CHECKS PAYABLE TO:

Betty Jane Horning, Collector Town of Mansfield 7691 Toad Hollow Rd Little Valley, NY 14755 716-938-9360 716-257-9288

#### TO PAY IN PERSON

Monday 9:30AM-3:30PM Thursday 5PM-8PM Saturday 9AM-1PM At Mansfield Town Hall 7691 Toad Hollow Rd

Banas Mitchell J Jr 1695 Sweeney St

N. Tonawanda, NY 14120

#### SWIS S/B/L ADDRESS & LEGAL DESCRIPTION & CK DIGIT

45.003-1-24.2 046000 Address: 6738 W Hill Rd Town of: Mansfield Catt-LV Central School:

NYS Tax & Finance School District Code:

240 - Rural res Roll Sect. 1

53.00

Parcel Acreage: 1050

Account No.

**Bank Code** 

CNTY 21,300,484 **Estimated State Aid:** 

75,000

TOWN 143,891

PROPERTY TAXPAYER'S BILL OF RIGHTS The Total Assessed Value of this property is:

For more information, call your assessor at 716/307-3959

The Uniform Percentage of Value used to establish assessments in your municipality was: 100.00 The assessor estimates the Full Market Value of this property as of July 1, 2015 was: 75,000

If you feel your assessment is too high, you have the right to seek a reduction in the future. For further information, please talk to your assessor or go to www.cattco.org/real\_property. Please note that the period for filing complaints on the above assessment has passed.

Value Tax Purpose Full Value Estimate Value Exemption Exemption Tax Purpose Full Value Estimate

PROPERTY TAXES		% Change From Taxable Assessed Value or Units		Rates per \$1000			
Taxing Purpose	Total Tax Levy	Prior Year		or per Unit	Tax Amount		
County Tax - 2017	54,596,538	2.2	75,000.00	12.855235	964.14		
Town Tax - 2017	609,801	10.4	75,000.00	5.099040	382.43		
L.v. Fire Protection TOTAL	21,500	0.0	75,000.00	.696210	52.22		
If 65 or over, and this is your primary residence, you may be							
eligible for a Sr. Citizen exemption. You must apply by 3/1.							

Property description(s): 59 04 07

PENALTY SCHEDULE	Penalty/Interest	Amount	<b>Total Due</b>	TOTAL TAXES DIE
Due By: 01/31/2017	0.00	1,398.79	1,398.79	TOTAL TAXES DUE
02/28/2017	13.99	1,398.79	1,412.78	
03/31/2017	27.98	1,398.79	1,426.77	

\$1,398.79

Apply For Third Party Notification By: 11/01/2017

#### CHECK BOX [ ] AND RETURN ENTIRE BILL FOR RECEIPT

Bill No. 000053 2017 TOWN & COUNTY TAXES 046000 45.003-1-24.2 RECEIVER'S STUB Mansfield Town of: Pay By: 01/31/2017 **Bank Code** 0.00 1.398.79 1,398,79 School: Catt-LV Central 02/28/2017 13.99 1,398.79 1,412.78 Property Address: 6738 W Hill Rd TOTAL TAXES DUE 03/31/2017 27.98 1,398.79 1,426.77 \$1,398.79

Banas Mitchell J Jr 1695 Sweeney St N. Tonawanda, NY 14120



\* For Fiscal Year 01/01/2017 to 12/31/2017

\* Warrant Date 01/01/2017

Bill No. Sequence No.

000054 48

Roll Sect. 1

Page No.

1 of 1

#### MAKE CHECKS PAYABLE TO:

Betty Jane Horning, Collector Town of Mansfield 7691 Toad Hollow Rd Little Valley, NY 14755 716-938-9360 716-257-9288

#### TO PAY IN PERSON

Monday 9:30AM-3:30PM Thursday 5PM-8PM Saturday 9AM-1PM At Mansfield Town Hall 7691 Toad Hollow Rd

Banas Mitchell J Jr Banas Roberta 1695 Sweeney St

North Tonawanda, NY 14120

#### SWIS S/B/L ADDRESS & LEGAL DESCRIPTION & CK DIGIT

45.018-1-60 046000 Address: 6725 W Hill Rd Town of: Mansfield Catt-LV Central School:

NYS Tax & Finance School District Code:

260 - Seasonal res

Parcel Acreage: 2.64

Account No.

**Bank Code** 

CNTY 21,300,484 **Estimated State Aid:** 

42,000

TOWN 143,891

PROPERTY TAXPAYER'S BILL OF RIGHTS

The Total Assessed Value of this property is:

The Uniform Percentage of Value used to establish assessments in your municipality was: 100.00 The assessor estimates the Full Market Value of this property as of July 1, 2015 was: 42,000

If you feel your assessment is too high, you have the right to seek a reduction in the future. For further information, please talk to your assessor or go to www.cattco.org/real\_property. Please note that the period for filing complaints

on the above assessment has passed.

For more information, call your assessor at 716/307-3959

Value Tax Purpose Full Value Estimate Value Exemption Exemption Tax Purpose Full Value Estimate

PROPERTY TAXES		% Change From	Taxable Assessed Value or Units	Rates per \$1000		
Taxing Purpose	Total Tax Levy	Prior Year		or per Unit	Tax Amount	
County Tax - 2017	54,596,538	2.2	42,000.00	12.855235	539.92	
Town Tax - 2017	609,801	10.4	42,000.00	5.099040	214.16	
L.v. Fire Protection TOT.	AL 21,500	0.0	42,000.00	.696210	29.24	
If 65 or over, and this is your primary residence, you may be						
eligible for a Sr. Citizen exemption. You must apply by 3/1.						

Property description(s): 59 04 07 Indian Village Sub Div

PENALTY SCHEDULE	Penaity/Interest	<u>Amount</u>	Total Due
Due By: 01/31/2017	0.00	783.32	783.32
02/28/2017	7.83	783.32	791.15
03/31/2017	15.67	783.32	798.99

TOTAL TAXES DUE

\$783.32

Apply For Third Party Notification By: 11/01/2017

#### CHECK BOX [ ] AND RETURN ENTIRE BILL FOR RECEIPT

Bill No. 000054 2017 TOWN & COUNTY TAXES 046000 RECEIVER'S STUB 45.018-1-60 Mansfield Town of: 783,32 Bank Code Pay By: 01/31/2017 0.00 783.32 School: Catt-LV Central 02/28/2017 7.83 783.32 791.15 Property Address: 6725 W Hill Rd TOTAL TAXES DUE 03/31/2017 783.32 798.99 15.67 \$783.32

Banas Mitchell J Jr Banas Roberta 1695 Sweeney St North Tonawanda, NY 14120



\* For Fiscal Year 01/01/2017 to 12/31/2017

\* Warrant Date 01/01/2017

Bill No. Sequence No.

Page No.

# MAKE CHECKS PAYABLE TO:

Betty Jane Horning, Collector Town of Mansfield 7691 Toad Hollow Rd Little Valley, NY 14755 716-938-9360 716-257-9288

#### TO PAY IN PERSON

Monday 9:30AM-3:30PM Thursday 5PM-8PM Saturday 9AM-1PM At Mansfield Town Hall 7691 Toad Hollow Rd

Banas Mitchell J Jr 1695 Sweeney St N. Tonawanda, NY 14120

#### SWIS S/B/L ADDRESS & LEGAL DESCRIPTION & CK DIGIT

04600045.018-1-63Address:W Hill RdTown of:MansfieldSchool:Catt-LV Central

**NYS Tax & Finance School District Code:** 

4,000

4,000

100.00

314 - Rural vac<10 **Roll Sect.** 1 **Parcel Dimensions:** 45.00 X 0.00

Account No. 0808

**Estimated State Aid:** 

**Bank Code** 

CNTY 21,300,484

TOWN 143,891

#### PROPERTY TAXPAYER'S BILL OF RIGHTS

The Total Assessed Value of this property is:

The Uniform Percentage of Value used to establish assessments in your municipality was:
The assessor estimates the Full Market Value of this property as of July 1, 2015 was:

If you feel your assessment is too high, you have the right to seek a reduction in the future. For further information, please talk to your assessor or go to www.cattco.org/real\_property. Please note that the period for filing complaints

on the above assessment has passed.

<b>Exemption</b>	<u>Value</u>	Tax Purpose	Full Value Estimate	<b>Exemption</b>	Value	Tax Purpose	Full Value Estimate
------------------	--------------	-------------	---------------------	------------------	-------	-------------	---------------------

PROPERTY TAXES Taxing Purpose	Total Tax Levy	% Change From Prior Year	Taxable Assessed Value or Units	Rates per \$1000 or per Unit	Tax Amount	
County Tax - 2017	54,596,538	2.2	4.000.00	12.855235	51.42	
County Tax - 2017	34,390,338	2.2	4,000.00	12.633233	31.42	
Town Tax - 2017	609,801	10.4	4,000.00	5.099040	20.40	
L.v. Fire Protection TOTA	L 21,500	0.0	4,000.00	.696210	2.78	
If 65 or over, and this is your	primary residence, you may be					
eligible for a Sr. Citizen exemption. You must apply by 3/1.						
For more information, call your assessor at 716/307-3959						

Property description(s): 59 04 07 Indian Village Sub Div

Penaity/Interest	<u>Amount</u>	<u> 1 otal Due</u>
0.00	74.60	74.60
0.75	74.60	75.35
1.49	74.60	76.09
	<b>0.00</b> 0.75	<b>0.00 74.60</b> 0.75 74.60

TOTAL TAXES DUE

\$74.60

Apply For Third Party Notification By: 11/01/2017

Taxes paid by \_\_\_\_\_CA CH

#### CHECK BOX [ ] AND RETURN ENTIRE BILL FOR RECEIPT

Bill No. 000055 2017 TOWN & COUNTY TAXES 046000 RECEIVER'S STUB 45.018-1-63 Mansfield Town of: 74.60 Bank Code Pay By: 01/31/2017 0.00 74.60 School: Catt-LV Central 02/28/2017 0.75 74.60 75.35 Property Address: W Hill Rd TOTAL TAXES DUE 03/31/2017 1.49 74.60 76.09 \$74.60

Banas Mitchell J Jr 1695 Sweeney St N. Tonawanda, NY 14120



\* For Fiscal Year 01/01/2017 to 12/31/2017

\* Warrant Date 01/01/2017

Bill No. Sequence No.

000056 50 1 of 1

Page No.

#### MAKE CHECKS PAYABLE TO:

Betty Jane Horning, Collector Town of Mansfield 7691 Toad Hollow Rd Little Valley, NY 14755 716-938-9360 716-257-9288

#### TO PAY IN PERSON

Monday 9:30AM-3:30PM Thursday 5PM-8PM Saturday 9AM-1PM At Mansfield Town Hall 7691 Toad Hollow Rd

**Bangert Justine** 401 Bennett St

North Tonawanda, NY 14120

#### SWIS S/B/L ADDRESS & LEGAL DESCRIPTION & CK DIGIT

55.001-1-12.7 046000 Address: Dublin Rd Town of: Mansfield Ellicottville Cent School:

NYS Tax & Finance School District Code:

15.800

100.00

15.800

314 - Rural vac<10 Roll Sect. 1 1.80

Parcel Acreage:

Account No.

**Bank Code** 

**Estimated State Aid:** 

CNTY 21,300,484

TOWN 143,891

PROPERTY TAXPAYER'S BILL OF RIGHTS

The Total Assessed Value of this property is:

For more information, call your assessor at 716/307-3959

The Uniform Percentage of Value used to establish assessments in your municipality was: The assessor estimates the Full Market Value of this property as of July 1, 2015 was:

If you feel your assessment is too high, you have the right to seek a reduction in the future. For further information, please talk to your assessor or go to www.cattco.org/real\_property. Please note that the period for filing complaints on the above assessment has passed.

Value Tax Purpose Full Value Estimate Value Exemption Exemption Tax Purpose Full Value Estimate

PROPERTY TAXES  Taxing Purpose	Total Tax Levy	% Change From <u>Prior Year</u>	Taxable Assessed Value or Units	Rates per \$1000 or per Unit	Tax Amount	
County Tax - 2017	54,596,538	2.2	15,800.00	12.855235	203.11	
Town Tax - 2017	609,801	10.4	15,800.00	5.099040	80.56	
L.v. Fire Protection TOT	AL 21,500	0.0	15,800.00	.696210	11.00	
If 65 or over, and this is your primary residence, you may be						
eligible for a Sr. Citizen exe	mption. You must apply by 3/1.					

Property description(s): 09 04 07

PENALTY SCHEDULE	Penaity/Interest	<u>Amount</u>	Total Due
Due By: 01/31/2017	0.00	294.67	294.67
02/28/2017	2.95	294.67	297.62
03/31/2017	5.89	294.67	300.56

TOTAL TAXES DUE

\$294.67

Apply For Third Party Notification By: 11/01/2017

#### CHECK BOX [ ] AND RETURN ENTIRE BILL FOR RECEIPT

Bill No. 000056 2017 TOWN & COUNTY TAXES 046000 55.001-1-12.7 RECEIVER'S STUB Mansfield Town of: Pay By: 01/31/2017 **Bank Code** 0.00 294.67 294.67 School: Ellicottville Cent 02/28/2017 2.95 294.67 297.62 Property Address: Dublin Rd TOTAL TAXES DUE 03/31/2017 5.89 294.67 300.56 \$294.67

**Bangert Justine** 401 Bennett St

North Tonawanda, NY 14120



\* For Fiscal Year 01/01/2017 to 12/31/2017

\* Warrant Date 01/01/2017

Bill No. Sequence No.

000057 51

Page No. 1 of 1

#### MAKE CHECKS PAYABLE TO:

Betty Jane Horning, Collector Town of Mansfield 7691 Toad Hollow Rd Little Valley, NY 14755 716-938-9360 716-257-9288

#### TO PAY IN PERSON

Monday 9:30AM-3:30PM Thursday 5PM-8PM Saturday 9AM-1PM At Mansfield Town Hall 7691 Toad Hollow Rd

Barber James 8679 Krager Hill Rd Little Valley, NY 14755

#### SWIS S/B/L ADDRESS & LEGAL DESCRIPTION & CK DIGIT

45.001-2-26.2 046000

Address: 8679 Krager Hill Rd

Town of: Mansfield Catt-LV Central School:

NYS Tax & Finance School District Code:

130,000

100.00

130,000

240 - Rural res Roll Sect. 1

Parcel Acreage: 18.60 Account No. 0113

**Bank Code** 

**Estimated State Aid:** 

CNTY 21,300,484

TOWN 143,891

PROPERTY TAXPAYER'S BILL OF RIGHTS

The Total Assessed Value of this property is:

The Uniform Percentage of Value used to establish assessments in your municipality was:

The assessor estimates the Full Market Value of this property as of July 1, 2015 was:

If you feel your assessment is too high, you have the right to seek a reduction in the future. For further information, please talk to your assessor or go to www.cattco.org/real\_property. Please note that the period for filing complaints

on the above assessment has passed.

Value Tax Purpose Full Value Estimate Value Exemption Exemption Tax Purpose Full Value Estimate Vet Com Ct 20,000 COUNTY/TOWN 20,000

PROPERTY TAXES  Taxing Purpose	Total Tax Levy	% Change From <u>Prior Year</u>	<b>Taxable Assessed Value or Units</b>	Rates per \$1000 or per Unit	Tax Amount
County Tax - 2017	54,596,538	2.2	110,000.00	12.855235	1,414.08
Town Tax - 2017	609,801	10.4	110,000.00	5.099040	560.89
School Relevy					1,597.30
L.v. Fire Protection TOTAL	21,500	0.0	130,000.00	.696210	90.51
If 65 or over, and this is your primar	v residence, vou may be				

eligible for a Sr. Citizen exemption. You must apply by 3/1. For more information, call your assessor at 716/307-3959 Taxes from one or more prior levies remain due and owing. For payment information contact the County Treasurers

Office at 716/701-3296 or 716/938-2290.

CONTINUED FAILURE TO PAY ALL OF THE TAXES LEVIED AGAINST THE

PROPERTY WILL RESULT IN THE LOSS OF YOUR PROPERTY.

Property description(s): 45 04 07

PENALTY SCHEDULE	Penalty/Interest	<b>Amount</b>	<b>Total Due</b>	
Due By: 01/31/2017	0.00	3,662.78	3,662.78	
02/28/2017	36.63	3,662.78	3,699.41	
03/31/2017	73.26	3,662.78	3,736.04	

TOTAL TAXES DUE

\$3,662.78

Apply For Third Party Notification By: 11/01/2017

CHECK BOX [ ] AND RETURN ENTIRE BILL FOR RECEIPT

2017 TOWN & COUNTY TAXES RECEIVER'S STUB

Pay By: 01/31/2017 0.00 3,662,78 3,662.78 02/28/2017 36.63 3,662.78 3,699.41 03/31/2017 3,662.78 3,736.04 73.26

Bill No. 000057 046000 45.001-2-26.2

**Bank Code** 

TOTAL TAXES DUE \$3,662.78

\*\* Prior Taxes Due \*\*

Barber James 8679 Krager Hill Rd Little Valley, NY 14755

Town of:

School:

Property Address:

Mansfield

Catt-LV Central

8679 Krager Hill Rd



\* For Fiscal Year 01/01/2017 to 12/31/2017

\* Warrant Date 01/01/2017

Bill No. Sequence No.

000058 52 1 of 1

Page No.

#### MAKE CHECKS PAYABLE TO:

Betty Jane Horning, Collector Town of Mansfield 7691 Toad Hollow Rd Little Valley, NY 14755 716-938-9360 716-257-9288

#### TO PAY IN PERSON

Monday 9:30AM-3:30PM Thursday 5PM-8PM Saturday 9AM-1PM At Mansfield Town Hall 7691 Toad Hollow Rd

# SWIS S/B/L ADDRESS & LEGAL DESCRIPTION & CK DIGIT

36.004-1-29.11 046000 Address: Cross Rd

Town of: Mansfield Catt-LV Central School:

NYS Tax & Finance School District Code:

1.100

311 - Res vac land Roll Sect. 1

**Parcel Dimensions:** 135.00 X 234.00

Account No.

**Bank Code** 

CNTY 21,300,484 **Estimated State Aid:** 

TOWN 143,891

PROPERTY TAXPAYER'S BILL OF RIGHTS The Total Assessed Value of this property is:

Barnett James M Jr

7676 Toad Hollow Rd Little Valley, NY 14755

The Uniform Percentage of Value used to establish assessments in your municipality was: 100.00 The assessor estimates the Full Market Value of this property as of July 1, 2015 was: 1.100

If you feel your assessment is too high, you have the right to seek a reduction in the future. For further information, please talk to your assessor or go to www.cattco.org/real\_property. Please note that the period for filing complaints

on the above assessment has passed.

Value Tax Purpose Full Value Estimate Value Exemption Exemption Tax Purpose Full Value Estimate

PROPERTY TAXES  Taxing Purpose		Total Tax Levy	% Change From <u>Prior Year</u>	<b>Taxable Assessed Value or Units</b>	Rates per \$1000 or per Unit	Tax Amount
County Tax - 2017		54,596,538	2.2	1,100.00	12.855235	14.14
Town Tax - 2017		609,801	10.4	1,100.00	5.099040	5.61
Fire	TOTAL	55,000	1.0	1,100.00	1.249200	1.37
If 65 or over, and this is your primary residence, you may be						
eligible for a Sr. Citizen exemption. You must apply by 3/1.						
For more information, call your assessor at 716/307-3959						

PENALTY SCHEDULE	Penalty/Interest	Amount	<b>Total Due</b>	TOTAL TAXES DUE	\$21.12
Due By: 01/31/2017	0.00	21.12	21.12	IOIAL TAXES DUE	\$41.12
02/28/2017	0.21	21.12	21.33		
03/31/2017	0.42	21.12	21.54		

Apply For Third Party Notification By: 11/01/2017

#### CHECK BOX [ ] AND RETURN ENTIRE BILL FOR RECEIPT

Bill No. 000058 2017 TOWN & COUNTY TAXES 046000 36.004-1-29.11 RECEIVER'S STUB Mansfield Town of: Pay By: 01/31/2017 Bank Code 0.00 21.12 21.12 School: Catt-LV Central 02/28/2017 0.21 21.12 21.33 Property Address: TOTAL TAXES DUE Cross Rd 21.54 03/31/2017 21.12 0.42 \$21.12

Barnett James M Jr 7676 Toad Hollow Rd Little Valley, NY 14755



\* For Fiscal Year 01/01/2017 to 12/31/2017

\* Warrant Date 01/01/2017

Bill No. Sequence No.

000059 53 1 of 1

Page No.

# MAKE CHECKS PAYABLE TO:

Betty Jane Horning, Collector Town of Mansfield 7691 Toad Hollow Rd Little Valley, NY 14755 716-938-9360 716-257-9288

#### TO PAY IN PERSON

Monday 9:30AM-3:30PM Thursday 5PM-8PM Saturday 9AM-1PM At Mansfield Town Hall 7691 Toad Hollow Rd

SWIS S/B/L ADDRESS & LEGAL DESCRIPTION & CK DIGIT

36.020-1-4 046000

Address: 7676 Toad Hollow Rd

Town of: Mansfield Catt-LV Central School:

NYS Tax & Finance School District Code:

210 - 1 Family Res Roll Sect. 1 **Parcel Dimensions:** 

Account No.

114.84 X 164.62

**Bank Code** 

**Estimated State Aid:** 

CNTY 21,300,484

TOWN 143,891

PROPERTY TAXPAYER'S BILL OF RIGHTS

Barnett James M Jr

7676 Toad Hollow Rd Little Valley, NY 14755

The Total Assessed Value of this property is:

42,000 The Uniform Percentage of Value used to establish assessments in your municipality was: 100.00

The assessor estimates the Full Market Value of this property as of July 1, 2015 was: 42,000 If you feel your assessment is too high, you have the right to seek a reduction in the future. For further information,

please talk to your assessor or go to www.cattco.org/real\_property. Please note that the period for filing complaints on the above assessment has passed.

Value Tax Purpose Full Value Estimate Value Exemption Exemption Tax Purpose Full Value Estimate

PROPERTY TAXES	<u>S</u>		% Change From	Taxable Assessed Value or Units	Rates per \$1000	
Taxing Purpose		Total Tax Levy	Prior Year		or per Unit	Tax Amount
County Tax - 2017		54,596,538	2.2	42,000.00	12.855235	539.92
Town Tax - 2017		609,801	10.4	42,000.00	5.099040	214.16
Fire	TOTAL	55,000	1.0	42,000.00	1.249200	52.47
If 65 or over, and this is your primary residence, you may be						
eligible for a Sr. Citizen exemption. You must apply by 3/1.						

Property description(s): 39 04 07 Life Use

For more information, call your assessor at 716/307-3959

PENALTY SCHEDULE Penalty/Interest Amount **Total Due** Due By: 01/31/2017 0.00 806.55 806.55 02/28/2017 814.62 8.07 806.55 03/31/2017 806.55 822.68 16.13

TOTAL TAXES DUE

\$806.55

Apply For Third Party Notification By: 11/01/2017

#### CHECK BOX [ ] AND RETURN ENTIRE BILL FOR RECEIPT

Bill No. 000059 2017 TOWN & COUNTY TAXES 046000 RECEIVER'S STUB 36.020-1-4 Mansfield Town of: Pay By: 01/31/2017 **Bank Code** 0.00 806.55 806.55 School: Catt-LV Central 02/28/2017 8.07 806.55 814.62 Property Address: 7676 Toad Hollow Rd TOTAL TAXES DUE 03/31/2017 806.55 822.68 16.13 \$806.55

Barnett James M Jr 7676 Toad Hollow Rd Little Valley, NY 14755



\* For Fiscal Year 01/01/2017 to 12/31/2017

\* Warrant Date 01/01/2017

Bill No. Sequence No.

000060 54

Page No.

1 of 1

# MAKE CHECKS PAYABLE TO:

Betty Jane Horning, Collector Town of Mansfield 7691 Toad Hollow Rd Little Valley, NY 14755 716-938-9360 716-257-9288

#### TO PAY IN PERSON

Monday 9:30AM-3:30PM Thursday 5PM-8PM Saturday 9AM-1PM At Mansfield Town Hall 7691 Toad Hollow Rd

SWIS S/B/L ADDRESS & LEGAL DESCRIPTION & CK DIGIT

36.020-1-5.2 046000 Address: Toad Hollow Rd Town of: Mansfield Catt-LV Central School:

NYS Tax & Finance School District Code:

100

100

100.00

311 - Res vac land Roll Sect. 1 **Parcel Dimensions:** 10.00 X 162.44

Account No.

**Bank Code** 

**Estimated State Aid:** 

CNTY 21,300,484

TOWN 143,891

PROPERTY TAXPAYER'S BILL OF RIGHTS

Barnett James M Jr

7676 Toad Hollow Rd Little Valley, NY 14755

The Total Assessed Value of this property is:

The Uniform Percentage of Value used to establish assessments in your municipality was: The assessor estimates the Full Market Value of this property as of July 1, 2015 was:

If you feel your assessment is too high, you have the right to seek a reduction in the future. For further information, please talk to your assessor or go to www.cattco.org/real\_property. Please note that the period for filing complaints on the above assessment has passed.

Value Tax Purpose Full Value Estimate Value Exemption Exemption Tax Purpose Full Value Estimate

PROPERTY TAXES Taxing Purpose	Total Tax Levy	% Change From Prior Year	<b>Taxable Assessed Value or Units</b>	Rates per \$1000 or per Unit	Tax Amount		
Tuning Tun pose	10001 1001 1001,	<u> </u>		or per care			
County Tax - 2017	54,596,538	2.2	100.00	12.855235	1.29		
Town Tax - 2017	609,801	10.4	100.00	5.099040	0.51		
Fire 7	TOTAL 55,000	1.0	100.00	1.249200	0.12		
If 65 or over, and this is	If 65 or over, and this is your primary residence, you may be						
eligible for a Sr. Citizen exemption. You must apply by 3/1.							
For more information, call your assessor at 716/307-3959							

PENALTY SCHEDULE	Penalty/Interest	Amount	Total Due	TOTAL TAVES DUE	¢1 02
Due By: 01/31/2017	0.00	1.92	1.92	TOTAL TAXES DUE	\$1.92
02/28/2017	0.02	1.92	1.94		
03/31/2017	0.04	1 92	1 96		

Apply For Third Party Notification By: 11/01/2017

#### CHECK BOX [ ] AND RETURN ENTIRE BILL FOR RECEIPT

Bill No. 000060 2017 TOWN & COUNTY TAXES 046000 36.020-1-5.2 RECEIVER'S STUB Mansfield Town of: 1.92 Bank Code Pay By: 01/31/2017 0.00 1.92 School: Catt-LV Central 02/28/2017 0.02 1.92 1.94 Property Address: Toad Hollow Rd TOTAL TAXES DUE 03/31/2017 0.04 1.92 1.96 \$1.92

Barnett James M Jr 7676 Toad Hollow Rd Little Valley, NY 14755



\* For Fiscal Year 01/01/2017 to 12/31/2017

\* Warrant Date 01/01/2017

Bill No. Sequence No.

000065

Page No.

55 1 of 1

#### MAKE CHECKS PAYABLE TO:

Betty Jane Horning, Collector Town of Mansfield 7691 Toad Hollow Rd Little Valley, NY 14755 716-938-9360 716-257-9288

#### TO PAY IN PERSON

Monday 9:30AM-3:30PM Thursday 5PM-8PM Saturday 9AM-1PM At Mansfield Town Hall 7691 Toad Hollow Rd

# SWIS S/B/L ADDRESS & LEGAL DESCRIPTION & CK DIGIT

54.002-1-32.3 046000 Address: 7975 Dublin Rd Town of: Mansfield Catt-LV Central School:

NYS Tax & Finance School District Code:

312 - Vac w/imprv Roll Sect. 1 5.00

Parcel Acreage: Account No.

**Estimated State Aid:** 

**Bank Code** 

CNTY 21,300,484 TOWN 143,891

#### PROPERTY TAXPAYER'S BILL OF RIGHTS

Batiuk Leonard R

8005 Dublin Rd Salamanca, NY 14779

The Total Assessed Value of this property is:

For more information, call your assessor at 716/307-3959

10,700 The Uniform Percentage of Value used to establish assessments in your municipality was: 100.00 The assessor estimates the Full Market Value of this property as of July 1, 2015 was: 10,700

If you feel your assessment is too high, you have the right to seek a reduction in the future. For further information, please talk to your assessor or go to www.cattco.org/real\_property. Please note that the period for filing complaints on the above assessment has passed.

Value Tax Purpose Full Value Estimate Value Exemption Exemption Tax Purpose Full Value Estimate

PROPERTY TAXES			% Change From	Taxable Assessed Value or Units	Rates per \$1000	
Taxing Purpose		Total Tax Levy	Prior Year	Tunus Tabbesseu Vuide 62 Cinus	or per Unit	Tax Amount
County Tax - 2017		54,596,538	2.2	10,700.00	12.855235	137.55
Town Tax - 2017		609,801	10.4	10,700.00	5.099040	54.56
L.v. Fire Protection	TOTAL	21,500	0.0	10,700.00	.696210	7.45
If 65 or over, and this is your primary residence, you may be						
eligible for a Sr. Citizer	n exemption.	You must apply by 3/1.				

Property description(s): 33 04 07 Ff 570.0

Penalty/Interest	Amount	<u> 1 otal Due</u>
0.00	199.56	199.56
2.00	199.56	201.56
3.99	199.56	203.55
	<b>0.00</b> 2.00	<b>0.00 199.56</b> 2.00 199.56

TOTAL TAXES DUE

\$199.56

Apply For Third Party Notification By: 11/01/2017

#### CHECK BOX [ ] AND RETURN ENTIRE BILL FOR RECEIPT

Bill No. 000065 2017 TOWN & COUNTY TAXES 046000 54.002-1-32.3 RECEIVER'S STUB Mansfield Town of: 199.56 Bank Code Pay By: 01/31/2017 0.00 199.56 School: Catt-LV Central 02/28/2017 2.00 199.56 201.56 Property Address: 7975 Dublin Rd TOTAL TAXES DUE 03/31/2017 3.99 199.56 203.55 \$199.56

Batiuk Leonard R 8005 Dublin Rd Salamanca, NY 14779



\* For Fiscal Year 01/01/2017 to 12/31/2017

\* Warrant Date 01/01/2017

Bill No. Sequence No.

000066 56 1 of 1

Page No.

#### MAKE CHECKS PAYABLE TO:

Betty Jane Horning, Collector Town of Mansfield 7691 Toad Hollow Rd Little Valley, NY 14755 716-938-9360 716-257-9288

#### TO PAY IN PERSON

Monday 9:30AM-3:30PM Thursday 5PM-8PM Saturday 9AM-1PM At Mansfield Town Hall 7691 Toad Hollow Rd

# SWIS S/B/L ADDRESS & LEGAL DESCRIPTION & CK DIGIT

54.002-1-32.5 046000 Address: 8005 Dublin Rd Town of: Mansfield Catt-LV Central School:

NYS Tax & Finance School District Code:

210 - 1 Family Res Roll Sect. 1

Parcel Acreage: 27.00 Account No. 5017

**Bank Code** 

CNTY 21,300,484 **Estimated State Aid:** 84,900

100.00

84,900

TOWN 143,891

PROPERTY TAXPAYER'S BILL OF RIGHTS

Batiuk Leonard R

8005 Dublin Rd Salamanca, NY 14779

The Total Assessed Value of this property is:

The Uniform Percentage of Value used to establish assessments in your municipality was:

The assessor estimates the Full Market Value of this property as of July 1, 2015 was:

If you feel your assessment is too high, you have the right to seek a reduction in the future. For further information, please talk to your assessor or go to www.cattco.org/real\_property. Please note that the period for filing complaints on the above assessment has passed.

Value Tax Purpose Full Value Estimate Value Exemption Exemption Tax Purpose Full Value Estimate

PROPERTY TAXES		% Change From	Taxable Assessed Value or Units	Rates per \$1000	
Taxing Purpose	Total Tax Levy	Prior Year		or per Unit	Tax Amount
County Tax - 2017	54,596,538	2.2	84,900.00	12.855235	1,091.41
Town Tax - 2017	609,801	10.4	84,900.00	5.099040	432.91
L.v. Fire Protection TOTAL	21,500	0.0	84,900.00	.696210	59.11
If 65 or over, and this is your primary residence, you may be					
eligible for a Sr. Citizen exemption. You must apply by 3/1.					
For more information, call your assessor at 716/307-3959					

PENALTY SCHEDULE	Penalty/Interest	<b>Amount</b>	Total Due	TOTAL TAVECDIE
Due By: 01/31/2017	0.00	1,583.43	1,583.43	TOTAL TAXES DUE
02/28/2017	15.83	1,583.43	1,599.26	
03/31/2017	31.67	1,583.43	1,615.10	

\$1,583.43

Apply For Third Party Notification By: 11/01/2017

#### CHECK BOX [ ] AND RETURN ENTIRE BILL FOR RECEIPT

Bill No. 000066 2017 TOWN & COUNTY TAXES 046000 54.002-1-32.5 RECEIVER'S STUB Mansfield Town of: Pay By: 01/31/2017 **Bank Code** 0.00 1.583.43 1,583,43 School: Catt-LV Central 02/28/2017 15.83 1,583.43 1,599.26 Property Address: 8005 Dublin Rd TOTAL TAXES DUE 03/31/2017 1,583.43 1,615.10 31.67 \$1,583.43

Batiuk Leonard R 8005 Dublin Rd Salamanca, NY 14779



\* For Fiscal Year 01/01/2017 to 12/31/2017

MAKE CHECKS PAYABLE TO:

\* Warrant Date 01/01/2017

Bill No. Sequence No.

000067 57

Roll Sect. 1

Page No.

1 of 1

#### SWIS S/B/L ADDRESS & LEGAL DESCRIPTION & CK DIGIT TO PAY IN PERSON

Betty Jane Horning, Collector Town of Mansfield 7691 Toad Hollow Rd Little Valley, NY 14755 716-938-9360 716-257-9288

Monday 9:30AM-3:30PM Thursday 5PM-8PM Saturday 9AM-1PM At Mansfield Town Hall 7691 Toad Hollow Rd

Bauer Manfred P Bauer Martha 831 Shadeland Ave Burlington Ontario, Canada L7T2M2

54.002-1-11.10 046000 Address: Dublin Ter Town of: Mansfield Catt-LV Central School:

NYS Tax & Finance School District Code:

14.300

314 - Rural vac<10 2.35

Parcel Acreage: Account No. 0850

**Estimated State Aid:** 

**Bank Code** 

CNTY 21,300,484

TOWN 143,891

PROPERTY TAXPAYER'S BILL OF RIGHTS

The Total Assessed Value of this property is:

For more information, call your assessor at 716/307-3959

The Uniform Percentage of Value used to establish assessments in your municipality was: 100.00 The assessor estimates the Full Market Value of this property as of July 1, 2015 was: 14.300

If you feel your assessment is too high, you have the right to seek a reduction in the future. For further information, please talk to your assessor or go to www.cattco.org/real\_property. Please note that the period for filing complaints on the above assessment has passed.

Value Tax Purpose Full Value Estimate Value Exemption Exemption Tax Purpose Full Value Estimate

PROPERTY TAXES <u>Taxing Purpose</u>	Total Tax Levy	% Change From <u>Prior Year</u>	<b>Taxable Assessed Value or Units</b>	Rates per \$1000 or per Unit	Tax Amount
County Tax - 2017	54,596,538	2.2	14,300.00	12.855235	183.83
Town Tax - 2017	609,801	10.4	14,300.00	5.099040	72.92
L.v. Fire Protection TOTAL	21,500	0.0	14,300.00	.696210	9.96
If 65 or over, and this is your primary residence, you may be					
eligible for a Sr. Citizen exemption. You must apply by 3/1.					

Property description(s): 34 04 07

PENALTY SCHEDULE	renaity/interest	Amount	1 otai Due
Due By: 01/31/2017	0.00	266.71	266.71
02/28/2017	2.67	266.71	269.38
03/31/2017	5.33	266.71	272.04

TOTAL TAXES DUE

\$266.71

Apply For Third Party Notification By: 11/01/2017

#### CHECK BOX [ ] AND RETURN ENTIRE BILL FOR RECEIPT

Bill No. 000067 2017 TOWN & COUNTY TAXES 046000 54.002-1-11.10 RECEIVER'S STUB Mansfield Town of: Pay By: 01/31/2017 **Bank Code** 0.00 266.71 266.71 School: Catt-LV Central 02/28/2017 2.67 266.71 269.38 Property Address: Dublin Ter TOTAL TAXES DUE 03/31/2017 272.04 5.33 266.71 \$266.71

Bauer Manfred P Bauer Martha 831 Shadeland Ave Burlington Ontario, Canada L7T2M2



\* For Fiscal Year 01/01/2017 to 12/31/2017

\* Warrant Date 01/01/2017

Bill No. Sequence No.

Page No.

#### MAKE CHECKS PAYABLE TO:

Betty Jane Horning, Collector Town of Mansfield 7691 Toad Hollow Rd Little Valley, NY 14755 716-938-9360 716-257-9288

#### TO PAY IN PERSON

Monday 9:30AM-3:30PM Thursday 5PM-8PM Saturday 9AM-1PM At Mansfield Town Hall 7691 Toad Hollow Rd

Bavette Karen L 13049 Van Slyke Rd East Concord, NY 14055

#### SWIS S/B/L ADDRESS & LEGAL DESCRIPTION & CK DIGIT

37.003-1-30.2 046000

Address: 7040 Hinman Hollow Rd

Town of: Mansfield Ellicottville Cent School:

NYS Tax & Finance School District Code:

16,000

100.00

16,000

270 - Mfg housing Roll Sect. 1

3.38

Parcel Acreage:

Account No.

**Bank Code** 

**Estimated State Aid:** 

CNTY 21,300,484

TOWN 143,891

PROPERTY TAXPAYER'S BILL OF RIGHTS

The Total Assessed Value of this property is:

The Uniform Percentage of Value used to establish assessments in your municipality was:

The assessor estimates the Full Market Value of this property as of July 1, 2015 was:

If you feel your assessment is too high, you have the right to seek a reduction in the future. For further information, please talk to your assessor or go to www.cattco.org/real\_property. Please note that the period for filing complaints on the above assessment has passed.

Value Tax Purpose Full Value Estimate Value Exemption Exemption Tax Purpose Full Value Estimate

PROPERTY TAXE	<u>S</u>		% Change From	Taxable Assessed Value or Units	Rates per \$1000	
Taxing Purpose		Total Tax Levy	Prior Year		or per Unit	Tax Amount
County Tax - 2017		54,596,538	2.2	16,000.00	12.855235	205.68
Town Tax - 2017		609,801	10.4	16,000.00	5.099040	81.58
Fire	TOTAL	55,000	1.0	16,000.00	1.249200	19.99
If 65 or over, and this is your primary residence, you may be						
eligible for a Sr. Citizen exemption. You must apply by 3/1.						
For more information, call your assessor at 716/307-3959						

Property description(s): 07 04 07

PENALTY SCHEDULE	Penaity/Interest	<u>Amount</u>	Total Due
Due By: 01/31/2017	0.00	307.25	307.25
02/28/2017	3.07	307.25	310.32
03/31/2017	6.15	307.25	313.40

TOTAL TAXES DUE

\$307.25

Apply For Third Party Notification By: 11/01/2017

#### CHECK BOX [ ] AND RETURN ENTIRE BILL FOR RECEIPT

Bill No. 000068 2017 TOWN & COUNTY TAXES 046000 37.003-1-30.2 RECEIVER'S STUB Mansfield Town of: Pay By: 01/31/2017 **Bank Code** 0.00 307.25 307.25 School: Ellicottville Cent 02/28/2017 3.07 307.25 310.32 Property Address: 7040 Hinman Hollow Rd TOTAL TAXES DUE 03/31/2017 307.25 313.40 6.15 \$307.25

Bayette Karen L 13049 Van Slyke Rd East Concord, NY 14055



\* For Fiscal Year 01/01/2017 to 12/31/2017

\* Warrant Date 01/01/2017

Bill No. Sequence No.

000069 59

Page No. 1 of 1

# MAKE CHECKS PAYABLE TO:

Betty Jane Horning, Collector Town of Mansfield 7691 Toad Hollow Rd Little Valley, NY 14755 716-938-9360 716-257-9288

#### TO PAY IN PERSON

Monday 9:30AM-3:30PM Thursday 5PM-8PM Saturday 9AM-1PM At Mansfield Town Hall 7691 Toad Hollow Rd

SWIS S/B/L ADDRESS & LEGAL DESCRIPTION & CK DIGIT

55.001-2-8 046000

Address: 6363 Hencoop Hollow Rd

Town of: Mansfield Ellicottville Cent School:

NYS Tax & Finance School District Code:

260,000

100.00

210 - 1 Family Res Roll Sect. 1 **Parcel Dimensions:** 130.00 X 270.00

Account No.

**Bank Code** 

**Estimated State Aid:** 

CNTY 21,300,484

TOWN 143,891

PROPERTY TAXPAYER'S BILL OF RIGHTS

Bebie Nicole R

28555 E Brockway Westlake, OH 44145

The Total Assessed Value of this property is:

The Uniform Percentage of Value used to establish assessments in your municipality was:

The assessor estimates the Full Market Value of this property as of July 1, 2015 was: 260,000 If you feel your assessment is too high, you have the right to seek a reduction in the future. For further information, please talk to your assessor or go to www.cattco.org/real\_property. Please note that the period for filing complaints

on the above assessment has passed.

For more information, call your assessor at 716/307-3959

Value Tax Purpose Full Value Estimate Value Exemption Exemption Tax Purpose Full Value Estimate

PROPERTY TAXES			% Change From	Taxable Assessed Value or Units	Rates per \$1000	
<b>Taxing Purpose</b>		Total Tax Levy	Prior Year		or per Unit	Tax Amount
County Tax - 2017		54,596,538	2.2	260,000.00	12.855235	3,342.36
Town Tax - 2017		609,801	10.4	260,000.00	5.099040	1,325.75
Evil Fire Protection T	ΓΟΤΑL	24,291	0.0	260,000.00	.525293	136.58
If 65 or over, and this is your primary residence, you may be						
eligible for a Sr. Citizen exemption. You must apply by 3/1.						

Property description(s): 02 04 07

Penalty/Interest	<u>Amount</u>	Total Due
0.00	4,804.69	4,804.69
48.05	4,804.69	4,852.74
96.09	4,804.69	4,900.78
	<b>0.00</b> 48.05	<b>0.00 4,804.69</b> 48.05 4,804.69

TOTAL TAXES DUE

96.09

\$4,804.69

000069

\$4,804.69

Apply For Third Party Notification By: 11/01/2017

4,900.78

#### CHECK BOX [ ] AND RETURN ENTIRE BILL FOR RECEIPT

Bill No. 2017 TOWN & COUNTY TAXES 046000 RECEIVER'S STUB 55.001-2-8 Mansfield Town of: Pay By: 01/31/2017 **Bank Code** 0.00 4.804.69 4.804.69 School: Ellicottville Cent 02/28/2017 48.05 4,804.69 4,852.74 Property Address: TOTAL TAXES DUE 6363 Hencoop Hollow Rd

03/31/2017

Bebie Nicole R 28555 E Brockway Westlake, OH 44145



4,804.69

\* For Fiscal Year 01/01/2017 to 12/31/2017

\* Warrant Date 01/01/2017

Bill No. Sequence No.

000070

Page No.

60 1 of 1

# MAKE CHECKS PAYABLE TO:

Betty Jane Horning, Collector Town of Mansfield 7691 Toad Hollow Rd Little Valley, NY 14755 716-938-9360 716-257-9288

#### TO PAY IN PERSON

Monday 9:30AM-3:30PM Thursday 5PM-8PM Saturday 9AM-1PM At Mansfield Town Hall 7691 Toad Hollow Rd

# SWIS S/B/L ADDRESS & LEGAL DESCRIPTION & CK DIGIT

55.001-2-35.5 046000

Address: Hencoop Hollow Rd

Town of: Mansfield Ellicottville Cent School:

NYS Tax & Finance School District Code:

25,800

311 - Res vac land Roll Sect. 1

Parcel Acreage: Account No.

2.20 1102

**Bank Code** 

**Estimated State Aid:** 

CNTY 21,300,484

TOWN 143,891

PROPERTY TAXPAYER'S BILL OF RIGHTS

Bebie Nicole R

28555 E Brockway Westlake, OH 44145

The Total Assessed Value of this property is:

The Uniform Percentage of Value used to establish assessments in your municipality was: The assessor estimates the Full Market Value of this property as of July 1, 2015 was:

100.00 25,800

If you feel your assessment is too high, you have the right to seek a reduction in the future. For further information, please talk to your assessor or go to www.cattco.org/real\_property. Please note that the period for filing complaints

on the above assessment has passed.

For more information, call your assessor at 716/307-3959

Value Tax Purpose Full Value Estimate Value Exemption Exemption Tax Purpose Full Value Estimate

PROPERTY TAXES <u>Taxing Purpose</u>	Total Tax Levy	% Change From <u>Prior Year</u>	Taxable Assessed Value or Units	Rates per \$1000 or per Unit	Tax Amount
County Tax - 2017	54,596,538	2.2	25,800.00	12.855235	331.67
Town Tax - 2017	609,801	10.4	25,800.00	5.099040	131.56
Evil Fire Protection TOTAL	24,291	0.0	25,800.00	.525293	13.55
If 65 or over, and this is your primary residence, you may be					
eligible for a Sr. Citizen exemption. You must apply by 3/1.					

Property description(s): 02 04 07

Penalty/Interest	<u>Amount</u>	Total Due
0.00	476.78	476.78
4.77	476.78	481.55
9.54	476.78	486.32
	<b>0.00</b> 4.77	<b>0.00 476.78</b> 4.77 476.78

TOTAL TAXES DUE

\$476.78

Apply For Third Party Notification By: 11/01/2017

#### CHECK BOX [ ] AND RETURN ENTIRE BILL FOR RECEIPT

Bill No. 000070 2017 TOWN & COUNTY TAXES 046000 55.001-2-35.5 RECEIVER'S STUB Mansfield Town of: Pay By: 01/31/2017 **Bank Code** 0.00 476.78 476.78 School: Ellicottville Cent 02/28/2017 4.77 476.78 481.55 Property Address: Hencoop Hollow Rd TOTAL TAXES DUE 03/31/2017 9.54 476.78 486.32 \$476.78

Bebie Nicole R 28555 E Brockway Westlake, OH 44145



\* For Fiscal Year 01/01/2017 to 12/31/2017

\* Warrant Date 01/01/2017

Bill No. Sequence No.

000071 61

Page No. 1 of 1

#### MAKE CHECKS PAYABLE TO:

Betty Jane Horning, Collector Town of Mansfield 7691 Toad Hollow Rd Little Valley, NY 14755 716-938-9360 716-257-9288

#### TO PAY IN PERSON

Monday 9:30AM-3:30PM Thursday 5PM-8PM Saturday 9AM-1PM At Mansfield Town Hall 7691 Toad Hollow Rd

# SWIS S/B/L ADDRESS & LEGAL DESCRIPTION & CK DIGIT

36.004-1-27 046000 Address: 7886 Cross Rd Town of: Mansfield Catt-LV Central School:

NYS Tax & Finance School District Code:

80,000

210 - 1 Family Res Roll Sect. 1 1.09

Parcel Acreage: Account No.

**Bank Code** 

CNTY 21,300,484 **Estimated State Aid:** 

TOWN 143,891

# PROPERTY TAXPAYER'S BILL OF RIGHTS

Becker Anita 7886 Cross Rd

Becker Richard E

Little Valley, NY 14755

The Total Assessed Value of this property is:

For more information, call your assessor at 716/307-3959

The Uniform Percentage of Value used to establish assessments in your municipality was:

100.00 The assessor estimates the Full Market Value of this property as of July 1, 2015 was: 80,000

If you feel your assessment is too high, you have the right to seek a reduction in the future. For further information, please talk to your assessor or go to www.cattco.org/real\_property. Please note that the period for filing complaints on the above assessment has passed.

Value Tax Purpose Full Value Estimate Value Exemption Exemption Tax Purpose Full Value Estimate Vet War Ct 12,000 COUNTY/TOWN 12,000

PROPERTY TAXES Taxing Purpose	<u> </u>	Total Tax Levy	% Change From Prior Year	Taxable Assessed Value or Units	Rates per \$1000 or per Unit	Tax Amount
Taxing Turposc		Total Tax Ecvy	THOI ICAL		or per cint	1 ax Amount
County Tax - 2017		54,596,538	2.2	68,000.00	12.855235	874.16
Town Tax - 2017		609,801	10.4	68,000.00	5.099040	346.73
Fire	TOTAL	55,000	1.0	80,000.00	1.249200	99.94
If 65 or over, and this is your primary residence, you may be						
eligible for a Sr. Citizen exemption. You must apply by 3/1.						

Property description(s): 31 04 07

PENALTY SCHEDULE	Penaity/Interest	<u>Amount</u>	Total Due
Due By: 01/31/2017	0.00	1,320.83	1,320.83
02/28/2017	13.21	1,320.83	1,334.04
03/31/2017	26.42	1,320.83	1,347.25

TOTAL TAXES DUE

\$1,320.83

Apply For Third Party Notification By: 11/01/2017

#### CHECK BOX [ ] AND RETURN ENTIRE BILL FOR RECEIPT

Bill No. 000071 2017 TOWN & COUNTY TAXES 046000 RECEIVER'S STUB 36.004-1-27 Mansfield Town of: Pay By: 01/31/2017 **Bank Code** 0.00 1.320.83 1.320.83 School: Catt-LV Central 02/28/2017 13.21 1,320.83 1,334.04 Property Address: 7886 Cross Rd TOTAL TAXES DUE 1,347.25 03/31/2017 26.42 1,320.83 \$1,320.83

Becker Richard E Becker Anita 7886 Cross Rd Little Valley, NY 14755



\* For Fiscal Year 01/01/2017 to 12/31/2017

\* Warrant Date 01/01/2017

Bill No. Sequence No.

000072 62 1 of 1

Page No.

MAKE CHECKS PAYABLE TO:

Betty Jane Horning, Collector Town of Mansfield 7691 Toad Hollow Rd Little Valley, NY 14755 716-938-9360 716-257-9288

#### TO PAY IN PERSON

Monday 9:30AM-3:30PM Thursday 5PM-8PM Saturday 9AM-1PM At Mansfield Town Hall 7691 Toad Hollow Rd

Beeles John D Beeles Loretta

7587 Jersey Hollow Rd Little Valley, NY 14755

#### SWIS S/B/L ADDRESS & LEGAL DESCRIPTION & CK DIGIT

36.003-2-10.2 046000

Address: 7587 Jersey Hollow Rd

Town of: Mansfield Catt-LV Central School:

NYS Tax & Finance School District Code:

115,000

100.00

115,000

210 - 1 Family Res Roll Sect. 1

3.30

Parcel Acreage:

Account No.

**Estimated State Aid:** 

**Bank Code** 

CNTY 21,300,484

TOWN 143,891

#### PROPERTY TAXPAYER'S BILL OF RIGHTS

The Total Assessed Value of this property is:

The Uniform Percentage of Value used to establish assessments in your municipality was:

The assessor estimates the Full Market Value of this property as of July 1, 2015 was:

If you feel your assessment is too high, you have the right to seek a reduction in the future. For further information, please talk to your assessor or go to www.cattco.org/real\_property. Please note that the period for filing complaints

on the above assessment has passed.

Exemption	Value	Tax Purpose	Full Value Estimate	Exemption	Value	Tax Purpose	Full Value Estimate
Exchiption	v aruc	Tux Turpose	I dii value Estillate	Excliption	v aruc	Tax Turpose	Tull value Estillate

PROPERTY TAXE	<u>S</u>		% Change From	Taxable Assessed Value or Units	Rates per \$1000	
Taxing Purpose		Total Tax Levy	Prior Year	Tunuse Tablessed Value of Chills	or per Unit	Tax Amount
County Tax - 2017		54,596,538	2.2	115,000.00	12.855235	1,478.35
Town Tax - 2017		609,801	10.4	115,000.00	5.099040	586.39
Fire	TOTAL	55,000	1.0	115,000.00	1.249200	143.66
If 65 or over, and this is your primary residence, you may be						
eligible for a Sr. Citizen exemption. You must apply by 3/1.						
For more information, call your assessor at 716/307-3959						

Property description(s): 63 04 07

PENALTY SCHEDULE	Penaity/Interest	<u>Amount</u>	Total Due
Due By: 01/31/2017	0.00	2,208.40	2,208.40
02/28/2017	22.08	2,208.40	2,230.48
03/31/2017	44.17	2,208.40	2,252.57

TOTAL TAXES DUE

0.00

22.08

44.17

\$2,208.40

Apply For Third Party Notification By: 11/01/2017

Catt-LV Central

7587 Jersey Hollow Rd

#### CHECK BOX [ ] AND RETURN ENTIRE BILL FOR RECEIPT

2017 TOWN & COUNTY TAXES RECEIVER'S STUB Mansfield Town of:

Pay By: 01/31/2017 02/28/2017

03/31/2017

2,208,40 2,208.40 2.208.40

2,208,40 2,230.48 2,252.57

Bill No. 000072 046000 36.003-2-10.2

**Bank Code** 

TOTAL TAXES DUE

\$2,208.40

Beeles John D Beeles Loretta 7587 Jersey Hollow Rd Little Valley, NY 14755

School:

Property Address:



\* For Fiscal Year 01/01/2017 to 12/31/2017

\* Warrant Date 01/01/2017

Bill No. Sequence No.

000073 63

Page No.

1 of 1

SWIS S/B/L ADDRESS & LEGAL DESCRIPTION & CK DIGIT

#### MAKE CHECKS PAYABLE TO:

Betty Jane Horning, Collector Town of Mansfield 7691 Toad Hollow Rd Little Valley, NY 14755 716-938-9360 716-257-9288

#### TO PAY IN PERSON

Monday 9:30AM-3:30PM Thursday 5PM-8PM Saturday 9AM-1PM At Mansfield Town Hall 7691 Toad Hollow Rd

36.020-1-17 046000

Address: 7681 Toad Hollow Rd

Town of: Mansfield Catt-LV Central School:

NYS Tax & Finance School District Code:

210 - 1 Family Res Roll Sect. 1 **Parcel Dimensions:** 234.00 X 110.00

Account No.

**Bank Code** 

CNTY 21,300,484 **Estimated State Aid:** 

80,000

TOWN 143,891

PROPERTY TAXPAYER'S BILL OF RIGHTS The Total Assessed Value of this property is:

Bellia Samuel A

Grand Island, NY 14072

Bellia Mary P 94 White Tail Run Ct

The Uniform Percentage of Value used to establish assessments in your municipality was: 100.00 The assessor estimates the Full Market Value of this property as of July 1, 2015 was: 80,000

If you feel your assessment is too high, you have the right to seek a reduction in the future. For further information, please talk to your assessor or go to www.cattco.org/real\_property. Please note that the period for filing complaints

on the above assessment has passed.

For more information, call your assessor at 716/307-3959

Value Tax Purpose Full Value Estimate Value Exemption Exemption Tax Purpose Full Value Estimate

PROPERTY T Taxing Purpo		Total Tax Levy	% Change From <u>Prior Year</u>	Taxable Assessed Value or Units	Rates per \$1000 or per Unit	<u>Tax Amount</u>
County Tax - 20	017	54,596,538	2.2	80,000.00	12.855235	1,028.42
Town Tax - 201	17	609,801	10.4	80,000.00	5.099040	407.92
Fire	TOTAL	55,000	1.0	80,000.00	1.249200	99.94
If 65 or over, and this is your primary residence, you may be						
eligible for a Sr	Citizen exemption	You must apply by 3/1				

Property description(s): 39 04 07

PENALTY SCHEDULE	renaity/interest	Amount	10tal Due
Due By: 01/31/2017	0.00	1,536.28	1,536.28
02/28/2017	15.36	1,536.28	1,551.64
03/31/2017	30.73	1,536.28	1,567.01

TOTAL TAXES DUE

\$1,536.28

Apply For Third Party Notification By: 11/01/2017

#### CHECK BOX [ ] AND RETURN ENTIRE BILL FOR RECEIPT

Bill No. 000073 2017 TOWN & COUNTY TAXES 046000 RECEIVER'S STUB 36.020-1-17 Mansfield Town of: Pay By: 01/31/2017 **Bank Code** 0.00 1.536.28 1,536.28 School: Catt-LV Central 02/28/2017 15.36 1,536.28 1,551.64 Property Address: 7681 Toad Hollow Rd TOTAL TAXES DUE 03/31/2017 30.73 1,536.28 1,567.01 \$1,536.28

Bellia Samuel A Bellia Mary P 94 White Tail Run Ct Grand Island, NY 14072



\* For Fiscal Year 01/01/2017 to 12/31/2017

\* Warrant Date 01/01/2017

Bill No. Sequence No.

000074 64

Page No. 1 of 1

#### MAKE CHECKS PAYABLE TO:

Betty Jane Horning, Collector Town of Mansfield 7691 Toad Hollow Rd Little Valley, NY 14755 716-938-9360 716-257-9288

#### TO PAY IN PERSON

Monday 9:30AM-3:30PM Thursday 5PM-8PM Saturday 9AM-1PM At Mansfield Town Hall 7691 Toad Hollow Rd

Belluz Paul Belluz Jo-Anne 26 Renata Ct

Dundas, Ont. L9H 6X2

#### SWIS S/B/L ADDRESS & LEGAL DESCRIPTION & CK DIGIT

55.001-1-3.7 046000 Address: Windsor Rd Town of: Mansfield Ellicottville Cent School:

NYS Tax & Finance School District Code:

14,100

314 - Rural vac<10 Roll Sect. 1 1.30

Parcel Acreage: Account No.

**Bank Code** 

CNTY 21,300,484 **Estimated State Aid:** 

TOWN 143,891

PROPERTY TAXPAYER'S BILL OF RIGHTS

The Total Assessed Value of this property is:

The Uniform Percentage of Value used to establish assessments in your municipality was: 100.00 The assessor estimates the Full Market Value of this property as of July 1, 2015 was: 14,100

If you feel your assessment is too high, you have the right to seek a reduction in the future. For further information, please talk to your assessor or go to www.cattco.org/real\_property. Please note that the period for filing complaints on the above assessment has passed.

Value Tax Purpose Full Value Estimate Value Exemption Exemption Tax Purpose Full Value Estimate

PROPERTY TAXES <u>Taxing Purpose</u>	<u>S</u>	Total Tax Levy	% Change From <u>Prior Year</u>	Taxable Assessed Value or Units	Rates per \$1000 or per Unit	Tax Amount
County Tax - 2017		54,596,538	2.2	14,100.00	12.855235	181.26
Town Tax - 2017		609,801	10.4	14,100.00	5.099040	71.90
School Relevy						130.20
L.v. Fire Protection	TOTAL	21,500	0.0	14,100.00	.696210	9.82
If 65 or over, and this	is your prima	ry residence, you may be				

eligible for a Sr. Citizen exemption. You must apply by 3/1. For more information, call your assessor at 716/307-3959 Taxes from one or more prior levies remain due and owing. For payment information contact the County Treasurers

Office at 716/701-3296 or 716/938-2290.

CONTINUED FAILURE TO PAY ALL OF THE TAXES LEVIED AGAINST THE PROPERTY WILL RESULT IN THE LOSS OF YOUR PROPERTY.

Property description(s): 18 04 07

PENALTY SCHEDULE	Penalty/Interest	<b>Amount</b>	Total Due
Due By: 01/31/2017	0.00	393.18	393.18
02/28/2017	3.93	393.18	397.11
03/31/2017	7.86	393.18	401.04

TOTAL TAXES DUE

\$393.18

\*\* Prior Taxes Due \*\*

Apply For Third Party Notification By: 11/01/2017

#### CHECK BOX [ ] AND RETURN ENTIRE BILL FOR RECEIPT

Bill No. 000074 2017 TOWN & COUNTY TAXES 046000 55.001-1-3.7 RECEIVER'S STUB Mansfield Town of: Pay By: 01/31/2017 Bank Code 0.00 393.18 393.18 School: Ellicottville Cent 02/28/2017 3.93 393.18 397.11 Property Address: TOTAL TAXES DUE Windsor Rd 03/31/2017 7.86 393.18 401.04 \$393.18

Belluz Paul Belluz Jo-Anne 26 Renata Ct Dundas, Ont, L9H 6X2



\* For Fiscal Year 01/01/2017 to 12/31/2017

\* Warrant Date 01/01/2017

Bill No. Sequence No.

000075 65

Page No.

1 of 1

# MAKE CHECKS PAYABLE TO:

Betty Jane Horning, Collector Town of Mansfield 7691 Toad Hollow Rd Little Valley, NY 14755 716-938-9360 716-257-9288

#### TO PAY IN PERSON

Monday 9:30AM-3:30PM Thursday 5PM-8PM Saturday 9AM-1PM At Mansfield Town Hall 7691 Toad Hollow Rd

#### SWIS S/B/L ADDRESS & LEGAL DESCRIPTION & CK DIGIT

45.004-1-16.2 046000 Address: 7686 Watson Rd Town of: Mansfield Ellicottville Cent School:

NYS Tax & Finance School District Code:

107,900

100.00

107,900

270 - Mfg housing Roll Sect. 1

Parcel Acreage: Account No. 0623

124.94

**Bank Code** 

**Estimated State Aid:** 

CNTY 21,300,484

TOWN 143,891

PROPERTY TAXPAYER'S BILL OF RIGHTS

Cich Rose M 140 Elk St

Beltran Douglas B II

Buffalo, NY 14210

The Total Assessed Value of this property is:

The Uniform Percentage of Value used to establish assessments in your municipality was: The assessor estimates the Full Market Value of this property as of July 1, 2015 was:

If you feel your assessment is too high, you have the right to seek a reduction in the future. For further information, please talk to your assessor or go to www.cattco.org/real\_property. Please note that the period for filing complaints on the above assessment has passed.

Value Tax Purpose Full Value Estimate Value Exemption Exemption Tax Purpose Full Value Estimate

PROPERTY TAXE	<u>s</u>		% Change From	Taxable Assessed Value or Units	Rates per \$1000	
Taxing Purpose		Total Tax Levy	<u>Prior Year</u>		<u>or per Unit</u>	Tax Amount
County Tax - 2017		54,596,538	2.2	107,900.00	12.855235	1,387.08
Town Tax - 2017		609,801	10.4	107,900.00	5.099040	550.19
Fire	TOTAL	55,000	1.0	107,900.00	1.249200	134.79
If 65 or over, and this is your primary residence, you may be						
eligible for a Sr. Citizen exemption. You must apply by 3/1.						
For more information, call your assessor at 716/307-3959						

Property description(s): 27 04 07

PENALT	Y SCHEDULE	Penaity/Interest	<u>Amount</u>	Total Due
Due By:	01/31/2017	0.00	2,072.06	2,072.06
	02/28/2017	20.72	2,072.06	2,092.78
	03/31/2017	41.44	2,072.06	2,113.50

TOTAL TAXES DUE

\$2,072.06

Apply For Third Party Notification By: 11/01/2017

#### CHECK BOX [ ] AND RETURN ENTIRE BILL FOR RECEIPT

Bill No. 000075 2017 TOWN & COUNTY TAXES 046000 45.004-1-16.2 RECEIVER'S STUB Mansfield Town of: Pay By: 01/31/2017 **Bank Code** 0.00 2,072.06 2,072.06 School: Ellicottville Cent 02/28/2017 20.72 2,072.06 2,092.78 Property Address: 7686 Watson Rd TOTAL TAXES DUE 03/31/2017 41.44 2,113.50 2.072.06 \$2,072.06

Beltran Douglas B II Cich Rose M 140 Elk St Buffalo, NY 14210



\* For Fiscal Year 01/01/2017 to 12/31/2017

\* Warrant Date 01/01/2017

Bill No. Sequence No.

000076

Page No.

66 1 of 1

#### MAKE CHECKS PAYABLE TO:

Betty Jane Horning, Collector Town of Mansfield 7691 Toad Hollow Rd Little Valley, NY 14755 716-938-9360 716-257-9288

#### TO PAY IN PERSON

Monday 9:30AM-3:30PM Thursday 5PM-8PM Saturday 9AM-1PM At Mansfield Town Hall 7691 Toad Hollow Rd

SWIS S/B/L ADDRESS & LEGAL DESCRIPTION & CK DIGIT

45.003-1-25.3 046000 Address: West Hill Rd Town of: Mansfield Catt-LV Central School:

NYS Tax & Finance School District Code:

311 - Res vac land Roll Sect. 1

Parcel Acreage: 16.65 Account No.

**Bank Code** 

CNTY 21,300,484 **Estimated State Aid:** 

12,600

TOWN 143,891

PROPERTY TAXPAYER'S BILL OF RIGHTS The Total Assessed Value of this property is:

For more information, call your assessor at 716/307-3959

Benson Charlene

7211 Snyder Hill Rd Cattaraugus, NY 14719

The Uniform Percentage of Value used to establish assessments in your municipality was: 100.00 The assessor estimates the Full Market Value of this property as of July 1, 2015 was: 12,600

If you feel your assessment is too high, you have the right to seek a reduction in the future. For further information, please talk to your assessor or go to www.cattco.org/real\_property. Please note that the period for filing complaints on the above assessment has passed.

Value Tax Purpose Full Value Estimate Value Exemption Exemption Tax Purpose Full Value Estimate

PROPERTY TAXES <u>Taxing Purpose</u>	Total Tax Levy	% Change From <u>Prior Year</u>	Taxable Assessed Value or Units	Rates per \$1000 or per Unit	Tax Amount
County Tax - 2017	54,596,538	2.2	12,600.00	12.855235	161.98
Town Tax - 2017	609,801	10.4	12,600.00	5.099040	64.25
L.v. Fire Protection TOTAL	21,500	0.0	12,600.00	.696210	8.77
If 65 or over, and this is your prima	ary residence, you may be				
eligible for a Sr. Citizen exemption	1. You must apply by 3/1.				

PENALTY SCHEDULE	Penalty/Interest	<b>Amount</b>	<b>Total Due</b>	TO
Due By: 01/31/2017	0.00	235.00	235.00	TOT
02/28/2017	2.35	235.00	237.35	
03/31/2017	4.70	235.00	239.70	

TAL TAXES DUE

\$235.00

Apply For Third Party Notification By: 11/01/2017

#### CHECK BOX [ ] AND RETURN ENTIRE BILL FOR RECEIPT

Bill No. 000076 2017 TOWN & COUNTY TAXES 046000 45.003-1-25.3 RECEIVER'S STUB Mansfield Town of: Pay By: 01/31/2017 **Bank Code** 0.00 235.00 235.00 School: Catt-LV Central 02/28/2017 2.35 235.00 237.35 Property Address: West Hill Rd TOTAL TAXES DUE 03/31/2017 4.70 235.00 239.70 \$235.00

Benson Charlene 7211 Snyder Hill Rd Cattaraugus, NY 14719



\* For Fiscal Year 01/01/2017 to 12/31/2017

\* Warrant Date 01/01/2017

Bill No. Sequence No.

000077 67

Page No. 1 of 1

# MAKE CHECKS PAYABLE TO:

Betty Jane Horning, Collector Town of Mansfield 7691 Toad Hollow Rd Little Valley, NY 14755 716-938-9360 716-257-9288

#### TO PAY IN PERSON

Monday 9:30AM-3:30PM Thursday 5PM-8PM Saturday 9AM-1PM At Mansfield Town Hall 7691 Toad Hollow Rd

# SWIS S/B/L ADDRESS & LEGAL DESCRIPTION & CK DIGIT

36.004-1-10 046000

Address: 7937 Erdman Hill Rd

Town of: Mansfield Ellicottville Cent School:

NYS Tax & Finance School District Code:

210 - 1 Family Res Roll Sect. 1 **Parcel Dimensions:** 

80.00 X 225.00

Account No.

**Bank Code** 

**Estimated State Aid:** 

CNTY 21,300,484

TOWN 143,891

#### PROPERTY TAXPAYER'S BILL OF RIGHTS

Benson Janice D

7937 Erdman Rd Little Valley, NY 14755

The Total Assessed Value of this property is:

For more information, call your assessor at 716/307-3959

92,000 The Uniform Percentage of Value used to establish assessments in your municipality was: 100.00 The assessor estimates the Full Market Value of this property as of July 1, 2015 was: 92,000

If you feel your assessment is too high, you have the right to seek a reduction in the future. For further information, please talk to your assessor or go to www.cattco.org/real\_property. Please note that the period for filing complaints on the above assessment has passed.

Value Tax Purpose Full Value Estimate Value Exemption Exemption Tax Purpose Full Value Estimate

PROPERTY TAXES  Taxing Purpose	<u>Total Tax Levy</u>	% Change From <u>Prior Year</u>	Taxable Assessed Value or Units	Rates per \$1000 or per Unit	Tax Amount	
County Tax - 2017	54,596,538	2.2	92,000.00	12.855235	1,182.68	
Town Tax - 2017	609,801	10.4	92,000.00	5.099040	469.11	
Fire TO	TAL 55,000	1.0	92,000.00	1.249200	114.93	
If 65 or over, and this is yo	ur primary residence, you may be	e				
eligible for a Sr. Citizen exemption. You must apply by 3/1.						

Property description(s): 24 04 07

Penalty/Interest	Amount	<u> 1 otai Due</u>
0.00	1,766.72	1,766.72
17.67	1,766.72	1,784.39
35.33	1,766.72	1,802.05
	<b>0.00</b> 17.67	0.00         1,766.72           17.67         1,766.72

TOTAL TAXES DUE

\$1,766.72

Apply For Third Party Notification By: 11/01/2017

#### CHECK BOX [ ] AND RETURN ENTIRE BILL FOR RECEIPT

Bill No. 000077 2017 TOWN & COUNTY TAXES 046000 RECEIVER'S STUB 36.004-1-10 Mansfield Town of: Pay By: 01/31/2017 **Bank Code** 0.00 1.766.72 1,766,72 School: Ellicottville Cent 02/28/2017 17.67 1,766.72 1,784.39 Property Address: 7937 Erdman Hill Rd TOTAL TAXES DUE 03/31/2017 1,766.72 1,802.05 35.33 \$1,766.72

Benson Janice D 7937 Erdman Rd Little Valley, NY 14755



\* For Fiscal Year 01/01/2017 to 12/31/2017

\* Warrant Date 01/01/2017

Bill No. Sequence No.

Page No.

#### MAKE CHECKS PAYABLE TO:

Betty Jane Horning, Collector Town of Mansfield 7691 Toad Hollow Rd Little Valley, NY 14755 716-938-9360 716-257-9288

#### TO PAY IN PERSON

Monday 9:30AM-3:30PM Thursday 5PM-8PM Saturday 9AM-1PM At Mansfield Town Hall 7691 Toad Hollow Rd

# SWIS S/B/L ADDRESS & LEGAL DESCRIPTION & CK DIGIT

46.003-1-17.3 046000

Address: 6912 Ellicottville-Maples Rd

Town of: Mansfield Ellicottville Cent School:

NYS Tax & Finance School District Code:

210 - 1 Family Res Roll Sect. 1

1.00

Parcel Acreage: Account No.

**Bank Code** 

CNTY 21,300,484 **Estimated State Aid:** 

170,000

100.00

170,000

TOWN 143,891

PROPERTY TAXPAYER'S BILL OF RIGHTS

Benz Sharon

30 Brinton St Buffalo, NY 14214

The Total Assessed Value of this property is:

For more information, call your assessor at 716/307-3959

The Uniform Percentage of Value used to establish assessments in your municipality was:

The assessor estimates the Full Market Value of this property as of July 1, 2015 was:

If you feel your assessment is too high, you have the right to seek a reduction in the future. For further information, please talk to your assessor or go to www.cattco.org/real\_property. Please note that the period for filing complaints on the above assessment has passed.

Value Tax Purpose Full Value Estimate Value Exemption Exemption Tax Purpose Full Value Estimate

PROPERTY TAXES <u>Taxing Purpose</u>	Total Tax Levy	% Change From <u>Prior Year</u>	Taxable Assessed Value or Units	Rates per \$1000 or per Unit	Tax Amount
County Tax - 2017	54,596,538	2.2	170,000.00	12.855235	2,185.39
Town Tax - 2017	609,801	10.4	170,000.00	5.099040	866.84
Evil Fire Protection TOTAL	24,291	0.0	170,000.00	.525293	89.30
If 65 or over, and this is your primary residence, you may be eligible for a Sr. Citizen exemption. You must apply by 3/1.					

Property description(s): 04 04 07

PENALTY SCHEDULE	renaity/interest	Amount	1 otai Due
Due By: 01/31/2017	0.00	3,141.53	3,141.53
02/28/2017	31.42	3,141.53	3,172.95
03/31/2017	62.83	3,141.53	3,204.36

TOTAL TAXES DUE

\$3,141.53

Apply For Third Party Notification By: 11/01/2017

#### CHECK BOX [ ] AND RETURN ENTIRE BILL FOR RECEIPT

Bill No. 000078 2017 TOWN & COUNTY TAXES 046000 46.003-1-17.3 RECEIVER'S STUB Mansfield Town of: Pay By: 01/31/2017 **Bank Code** 0.00 3.141.53 3.141.53 School: Ellicottville Cent 02/28/2017 31.42 3,141.53 3,172.95 Property Address: TOTAL TAXES DUE 6912 Ellicottville-Maples Rd 03/31/2017 62.83 3,141.53 3,204.36 \$3,141.53

Benz Sharon 30 Brinton St Buffalo, NY 14214



\* For Fiscal Year 01/01/2017 to 12/31/2017

\* Warrant Date 01/01/2017

Bill No. Sequence No. Page No.

000079 69

1 of 1

#### MAKE CHECKS PAYABLE TO:

Betty Jane Horning, Collector Town of Mansfield 7691 Toad Hollow Rd Little Valley, NY 14755 716-938-9360 716-257-9288

#### TO PAY IN PERSON

Monday 9:30AM-3:30PM Thursday 5PM-8PM Saturday 9AM-1PM At Mansfield Town Hall 7691 Toad Hollow Rd

# SWIS S/B/L ADDRESS & LEGAL DESCRIPTION & CK DIGIT

45.002-1-24.2 046000

Address: 7056 California Hill Rd

Town of: Mansfield Ellicottville Cent School:

NYS Tax & Finance School District Code:

311 - Res vac land Roll Sect. 1

Parcel Acreage: Account No.

19.80

**Estimated State Aid:** 

**Bank Code** 

CNTY 21,300,484

TOWN 143,891

#### PROPERTY TAXPAYER'S BILL OF RIGHTS

Benzel Nate

Benzel Kelly 8101 Traffic St

East Otto, NY 14729

The Total Assessed Value of this property is:

19,400

The Uniform Percentage of Value used to establish assessments in your municipality was: 100.00

The assessor estimates the Full Market Value of this property as of July 1, 2015 was: 19,400 If you feel your assessment is too high, you have the right to seek a reduction in the future. For further information, please talk to your assessor or go to www.cattco.org/real\_property. Please note that the period for filing complaints

on the above assessment has passed.

For more information, call your assessor at 716/307-3959

Value Tax Purpose Full Value Estimate Value Exemption Exemption Tax Purpose Full Value Estimate

PROPERTY TAXES Taxing Purpose	Total Tax Levy	% Change From Prior Year	<b>Taxable Assessed Value or Units</b>	Rates per \$1000 or per Unit	Tax Amount
Gt T 2017	E4 50C 529	2.2	10,400,00	12.055225	240.20
County Tax - 2017	54,596,538	2.2	19,400.00	12.855235	249.39
Town Tax - 2017	609,801	10.4	19,400.00	5.099040	98.92
Fire TOTAL	55,000	1.0	19,400.00	1.249200	24.23
If 65 or over, and this is your pr	rimary residence, you may be				
eligible for a Sr. Citizen exemp	tion. You must apply by 3/1.				

PENALTY SCHEDULE	Penalty/Interest	Amount	<b>Total Due</b>	TOTAL TAVES DUE	\$372.54
Due By: 01/31/2017	0.00	372.54	372.54	TOTAL TAXES DUE	\$31 <b>2.</b> 54
02/28/2017	3.73	372.54	376.27		
03/31/2017	7.45	372.54	370.00		

Apply For Third Party Notification By: 11/01/2017

#### CHECK BOX [ ] AND RETURN ENTIRE BILL FOR RECEIPT

Bill No. 000079 2017 TOWN & COUNTY TAXES 046000 45.002-1-24.2 RECEIVER'S STUB Mansfield Town of: Pay By: 01/31/2017 **Bank Code** 0.00 372.54 372.54 School: Ellicottville Cent 02/28/2017 3.73 372.54 376.27 Property Address: 7056 California Hill Rd TOTAL TAXES DUE 03/31/2017 7.45 372.54 379.99 \$372.54

Benzel Nate Benzel Kelly 8101 Traffic St East Otto, NY 14729



\* For Fiscal Year 01/01/2017 to 12/31/2017

\* Warrant Date 01/01/2017

Bill No. Sequence No.

000080 70

Page No.

1 of 1

#### MAKE CHECKS PAYABLE TO:

Betty Jane Horning, Collector Town of Mansfield 7691 Toad Hollow Rd Little Valley, NY 14755 716-938-9360 716-257-9288

#### TO PAY IN PERSON

Monday 9:30AM-3:30PM Thursday 5PM-8PM Saturday 9AM-1PM At Mansfield Town Hall 7691 Toad Hollow Rd

SWIS S/B/L ADDRESS & LEGAL DESCRIPTION & CK DIGIT

45.001-2-6.2 046000 Address: Jersey Hollow Rd Town of: Mansfield

Catt-LV Central NYS Tax & Finance School District Code:

321 - Abandoned ag Roll Sect. 1

Parcel Acreage:

1.84 Account No.

**Bank Code** 

School:

CNTY 21,300,484 **Estimated State Aid:** 1,400

100.00

1,400

TOWN 143,891

Little Valley, NY 14755

PROPERTY TAXPAYER'S BILL OF RIGHTS The Total Assessed Value of this property is:

For more information, call your assessor at 716/307-3959

Berglund Joel V

Berglund Teresa M 7374 Jersey Hollow Rd

The Uniform Percentage of Value used to establish assessments in your municipality was:

The assessor estimates the Full Market Value of this property as of July 1, 2015 was:

If you feel your assessment is too high, you have the right to seek a reduction in the future. For further information, please talk to your assessor or go to www.cattco.org/real\_property. Please note that the period for filing complaints on the above assessment has passed.

Value Tax Purpose Full Value Estimate Value Exemption Exemption Tax Purpose Full Value Estimate

PROPERTY TAXES Taxing Purpose	Total Tax Levy	% Change From <u>Prior Year</u>	<b>Taxable Assessed Value or Units</b>	Rates per \$1000 or per Unit	Tax Amount
County Tax - 2017	54,596,538	2.2	1,400.00	12.855235	18.00
Town Tax - 2017	609,801	10.4	1,400.00	5.099040	7.14
Fire TOT	TAL 55,000	1.0	1,400.00	1.249200	1.75
If 65 or over, and this is you	or primary residence, you may be				
eligible for a Sr. Citizen exe	emption. You must apply by 3/1.				

Property description(s): 62 04 07

PENALTY SCHEDULE	Penaity/Interest	<u>Amount</u>	Total Due
Due By: 01/31/2017	0.00	26.89	26.89
02/28/2017	0.27	26.89	27.16
03/31/2017	0.54	26.89	27.43

TOTAL TAXES DUE

\$26.89

Apply For Third Party Notification By: 11/01/2017

#### CHECK BOX [ ] AND RETURN ENTIRE BILL FOR RECEIPT

Bill No. 000080 2017 TOWN & COUNTY TAXES 046000 45.001-2-6.2 RECEIVER'S STUB Mansfield Town of: Pay By: 01/31/2017 **Bank Code** 0.00 26.89 26.89 School: Catt-LV Central 02/28/2017 0.27 26.89 27.16 Property Address: Jersey Hollow Rd TOTAL TAXES DUE 03/31/2017 0.54 26.89 27.43 \$26.89

Berglund Joel V Berglund Teresa M 7374 Jersey Hollow Rd Little Valley, NY 14755



\* For Fiscal Year 01/01/2017 to 12/31/2017

\* Warrant Date 01/01/2017

Bill No. Sequence No.

000081 71

Page No. 1 of 1

MAKE CHECKS PAYABLE TO:

Betty Jane Horning, Collector Town of Mansfield 7691 Toad Hollow Rd Little Valley, NY 14755 716-938-9360 716-257-9288

TO PAY IN PERSON

Monday 9:30AM-3:30PM Thursday 5PM-8PM Saturday 9AM-1PM At Mansfield Town Hall 7691 Toad Hollow Rd

Berry Douglas Berry Robert C 365 Payne Ave

N Tonawanda, NY 14120

SWIS S/B/L ADDRESS & LEGAL DESCRIPTION & CK DIGIT

55.001-1-13 046000

Address: 7391 Nys Rte 242

Town of: Mansfield Ellicottville Cent School:

NYS Tax & Finance School District Code:

118,800

100.00

118,800

210 - 1 Family Res Roll Sect. 1

**Parcel Dimensions:** 223.00 X 162.00

Account No.

**Bank Code** 

**Estimated State Aid:** 

CNTY 21,300,484

TOWN 143,891

PROPERTY TAXPAYER'S BILL OF RIGHTS

The Total Assessed Value of this property is:

The Uniform Percentage of Value used to establish assessments in your municipality was: The assessor estimates the Full Market Value of this property as of July 1, 2015 was:

If you feel your assessment is too high, you have the right to seek a reduction in the future. For further information, please talk to your assessor or go to www.cattco.org/real\_property. Please note that the period for filing complaints on the above assessment has passed.

For more information, call your assessor at 716/307-3959

Value Tax Purpose Full Value Estimate Value Exemption Exemption Tax Purpose Full Value Estimate

PROPERTY TAXES		% Change From	Taxable Assessed Value or Units	Rates per \$1000	
Taxing Purpose	Total Tax Levy	Prior Year		or per Unit	Tax Amount
County Tax - 2017	54,596,538	2.2	118,800.00	12.855235	1,527.20
Town Tax - 2017	609,801	10.4	118,800.00	5.099040	605.77
L.v. Fire Protection TO	ΓAL 21,500	0.0	118,800.00	.696210	82.71
If 65 or over, and this is your primary residence, you may be					
eligible for a Sr. Citizen exe	emption. You must apply by 3/1.				

Property description(s): 09 04 07

PENALTY SCHEDULE	Penalty/Interest	<u>Amount</u>	Total Due
Due By: 01/31/2017	0.00	2,215.68	2,215.68
02/28/2017	22.16	2,215.68	2,237.84
03/31/2017	44.31	2,215.68	2,259.99

TOTAL TAXES DUE

\$2,215.68

Apply For Third Party Notification By: 11/01/2017

7391 Nys Rte 242

CHECK BOX [ ] AND RETURN ENTIRE BILL FOR RECEIPT

2017 TOWN & COUNTY TAXES RECEIVER'S STUB Mansfield Town of: School: Ellicottville Cent

Pay By: 01/31/2017 0.00 2,215.68 2,215.68 02/28/2017 22.16 2,215.68 03/31/2017 44.31 2,215.68

2,237.84 2,259.99 Bill No. 000081 046000 55.001-1-13

**Bank Code** 

TOTAL TAXES DUE

\$2,215.68

Berry Douglas Berry Robert C 365 Pavne Ave N Tonawanda, NY 14120

Property Address:



\* For Fiscal Year 01/01/2017 to 12/31/2017

Bill No. Sequence No.

000082 72 1 of 1

Page No.

MAKE CHECKS PAYABLE TO:

\* Warrant Date 01/01/2017

Betty Jane Horning, Collector Town of Mansfield 7691 Toad Hollow Rd Little Valley, NY 14755 716-938-9360 716-257-9288

TO PAY IN PERSON

Monday 9:30AM-3:30PM Thursday 5PM-8PM Saturday 9AM-1PM At Mansfield Town Hall 7691 Toad Hollow Rd

Berry Robert Berry Douglas 365 Payne Ave

North Tonawanda, NY 14120

SWIS S/B/L ADDRESS & LEGAL DESCRIPTION & CK DIGIT

55.001-1-12.2 046000 Address: Nys Rte 242 Town of: Mansfield Ellicottville Cent School:

NYS Tax & Finance School District Code:

321 - Abandoned ag Roll Sect. 1

Parcel Acreage: 127.75 Account No.

**Bank Code** 

**Estimated State Aid:** 

63,200

100.00

63,200

CNTY 21,300,484

TOWN 143,891

PROPERTY TAXPAYER'S BILL OF RIGHTS

The Total Assessed Value of this property is:

The Uniform Percentage of Value used to establish assessments in your municipality was: The assessor estimates the Full Market Value of this property as of July 1, 2015 was:

If you feel your assessment is too high, you have the right to seek a reduction in the future. For further information, please talk to your assessor or go to www.cattco.org/real\_property. Please note that the period for filing complaints

on the above assessment has passed.

For more information, call your assessor at 716/307-3959

Value Tax Purpose Full Value Estimate Value Exemption Exemption Tax Purpose Full Value Estimate

PROPERTY TAXES <u>Taxing Purpose</u>	Total Tax Levy	% Change From <u>Prior Year</u>	Taxable Assessed Value or Units	Rates per \$1000 or per Unit	Tax Amount	
County Tax - 2017	54,596,538	2.2	63,200.00	12.855235	812.45	
Town Tax - 2017	609,801	10.4	63,200.00	5.099040	322.26	
L.v. Fire Protection TOTAL	21,500	0.0	63,200.00	.696210	44.00	
If 65 or over, and this is your primary residence, you may be						
eligible for a Sr. Citizen exemption. You must apply by 3/1.						

Property description(s): 09 04 07

PENALTY SCHEDULE	renaity/interest	Amount	<u> 10tai Due</u>
Due By: 01/31/2017	0.00	1,178.71	1,178.71
02/28/2017	11.79	1,178.71	1,190.50
03/31/2017	23.57	1,178.71	1,202.28

TOTAL TAXES DUE

\$1,178.71

Apply For Third Party Notification By: 11/01/2017

CHECK BOX [ ] AND RETURN ENTIRE BILL FOR RECEIPT

Bill No. 000082 2017 TOWN & COUNTY TAXES 046000 55.001-1-12.2 RECEIVER'S STUB Mansfield Town of: Pay By: 01/31/2017 **Bank Code** 0.00 1.178.71 1.178.71 School: Ellicottville Cent 02/28/2017 11.79 1,178.71 1,190.50 Property Address: TOTAL TAXES DUE Nys Rte 242 03/31/2017 1,178.71 1,202.28 23.57 \$1,178.71

Berry Robert Berry Douglas 365 Pavne Ave North Tonawanda, NY 14120



\* For Fiscal Year 01/01/2017 to 12/31/2017

Bill No. Sequence No.

000083

Page No.

73 1 of 1

\* Warrant Date 01/01/2017

## MAKE CHECKS PAYABLE TO:

Betty Jane Horning, Collector Town of Mansfield 7691 Toad Hollow Rd Little Valley, NY 14755 716-938-9360 716-257-9288

#### TO PAY IN PERSON

Monday 9:30AM-3:30PM Thursday 5PM-8PM Saturday 9AM-1PM At Mansfield Town Hall 7691 Toad Hollow Rd

36.004-1-23 046000 Address: Cross Rd

Town of: Mansfield Ellicottville Cent School:

NYS Tax & Finance School District Code:

SWIS S/B/L ADDRESS & LEGAL DESCRIPTION & CK DIGIT

323 - Vacant rural Roll Sect. 1

10.69

Parcel Acreage: Account No.

**Bank Code** 

**Estimated State Aid:** 

Value

CNTY 21,300,484

TOWN 143,891

Full Value Estimate

PROPERTY TAXPAYER'S BILL OF RIGHTS

Bestine Kenneth

Bestine Bonnie 6948 Munson Rd

Westfield, NY 14787

Value

Tax Purpose

The Total Assessed Value of this property is:

The Uniform Percentage of Value used to establish assessments in your municipality was: The assessor estimates the Full Market Value of this property as of July 1, 2015 was:

If you feel your assessment is too high, you have the right to seek a reduction in the future. For further information, please talk to your assessor or go to www.cattco.org/real\_property. Please note that the period for filing complaints

Full Value Estimate

on the above assessment has passed.

Exemption

19,700 100.00 19,700

Tax Purpose

PROPERTY TAXE Taxing Purpose	<u>es</u>	Total Tax Levy	% Change From <u>Prior Year</u>	Taxable Assessed Value or Units	Rates per \$1000 or per Unit	Tax Amount
County Tax - 2017		54,596,538	2.2	19,700.00	12.855235	253.25
Town Tax - 2017		609,801	10.4	19,700.00	5.099040	100.45
Fire	TOTAL	55,000	1.0	19,700.00	1.249200	24.61
If 65 or over, and this is your primary residence, you may be						

eligible for a Sr. Citizen exemption. You must apply by 3/1. For more information, call your assessor at 716/307-3959

Property description(s): 31 04 07

PENALTY SCHEDULE	Penaity/Interest	<u>Amount</u>	Total Due
Due By: 01/31/2017	0.00	378.31	378.31
02/28/2017	3.78	378.31	382.09
03/31/2017	7.57	378.31	385.88

TOTAL TAXES DUE

Exemption

\$378.31

\$378.31

Apply For Third Party Notification By: 11/01/2017

#### CHECK BOX [ ] AND RETURN ENTIRE BILL FOR RECEIPT

Bill No. 000083 2017 TOWN & COUNTY TAXES 046000 RECEIVER'S STUB 36.004-1-23 Mansfield Town of: Pay By: 01/31/2017 **Bank Code** 0.00 378.31 378.31 School: Ellicottville Cent 02/28/2017 3.78 378.31 382.09 Property Address: TOTAL TAXES DUE Cross Rd 03/31/2017 7.57 378.31 385.88

Bestine Kenneth Bestine Bonnie 6948 Munson Rd Westfield, NY 14787



\* For Fiscal Year 01/01/2017 to 12/31/2017

\* Warrant Date 01/01/2017

Bill No. Sequence No.

15.70

000084

Page No.

74 1 of 1

## MAKE CHECKS PAYABLE TO:

Betty Jane Horning, Collector Town of Mansfield 7691 Toad Hollow Rd Little Valley, NY 14755 716-938-9360 716-257-9288

#### TO PAY IN PERSON

Monday 9:30AM-3:30PM Thursday 5PM-8PM Saturday 9AM-1PM At Mansfield Town Hall 7691 Toad Hollow Rd

Betz Robert C Betz Maureen E 10963 Winterberry Ln Brighton, MI 48114-8157

## SWIS S/B/L ADDRESS & LEGAL DESCRIPTION & CK DIGIT

37.003-1-45 046000 Address: 7733 Cross Rd Town of: Mansfield Ellicottville Cent School:

NYS Tax & Finance School District Code:

130,900

100.00

130,900

240 - Rural res Roll Sect. 1

Parcel Acreage: Account No. 0031

**Bank Code** 

**Estimated State Aid:** 

CNTY 21,300,484

TOWN 143,891

PROPERTY TAXPAYER'S BILL OF RIGHTS

The Total Assessed Value of this property is:

The Uniform Percentage of Value used to establish assessments in your municipality was: The assessor estimates the Full Market Value of this property as of July 1, 2015 was:

If you feel your assessment is too high, you have the right to seek a reduction in the future. For further information, please talk to your assessor or go to www.cattco.org/real\_property. Please note that the period for filing complaints

on the above assessment has passed.

For more information, call your assessor at 716/307-3959

Value Tax Purpose Full Value Estimate Value Exemption Exemption Tax Purpose Full Value Estimate

PROPERTY TAXE	<u>S</u>		% Change From	Taxable Assessed Value or Units	Rates per \$1000	
Taxing Purpose		Total Tax Levy	Prior Year		or per Unit	Tax Amount
County Tax - 2017		54,596,538	2.2	130,900.00	12.855235	1,682.75
Town Tax - 2017		609,801	10.4	130,900.00	5.099040	667.46
Fire	TOTAL	55,000	1.0	130,900.00	1.249200	163.52
If 65 or over, and this is your primary residence, you may be						
eligible for a Sr. Citizen exemption. You must apply by 3/1.						

Property description(s): 23 04 07

renaity/interest	Amount	1 otal Due
0.00	2,513.73	2,513.73
25.14	2,513.73	2,538.87
50.27	2,513.73	2,564.00
	<b>0.00</b> 25.14	25.14 2,513.73

TOTAL TAXES DUE

\$2,513.73

Apply For Third Party Notification By: 11/01/2017

#### CHECK BOX [ ] AND RETURN ENTIRE BILL FOR RECEIPT

Bill No. 000084 2017 TOWN & COUNTY TAXES 046000 RECEIVER'S STUB 37.003-1-45 Mansfield Town of: Pay By: 01/31/2017 **Bank Code** 0.00 2.513.73 2,513.73 School: Ellicottville Cent 02/28/2017 25.14 2,513.73 2,538.87 Property Address: 7733 Cross Rd TOTAL TAXES DUE 03/31/2017 50.27 2,564.00 2.513.73 \$2,513.73

Betz Robert C Betz Maureen E 10963 Winterberry Ln Brighton, MI 48114-8157



\* For Fiscal Year 01/01/2017 to 12/31/2017

\* Warrant Date 01/01/2017

Bill No. Sequence No.

Page No.

## MAKE CHECKS PAYABLE TO:

Betty Jane Horning, Collector Town of Mansfield 7691 Toad Hollow Rd Little Valley, NY 14755 716-938-9360 716-257-9288

#### TO PAY IN PERSON

Monday 9:30AM-3:30PM Thursday 5PM-8PM Saturday 9AM-1PM At Mansfield Town Hall 7691 Toad Hollow Rd

## SWIS S/B/L ADDRESS & LEGAL DESCRIPTION & CK DIGIT

046000 54.002-1-24.11

Address: Dublin Rd (Off) Lot 16

Town of: Mansfield School: Catt-LV Central

NYS Tax & Finance School District Code:

225,000

100.00

210 - 1 Family Res Roll Sect. 1

18.20

Parcel Acreage:

Account No. 0988

**Bank Code** 

**Estimated State Aid:** CNTY 21,300,484

TOWN 143,891

PROPERTY TAXPAYER'S BILL OF RIGHTS

Bianchi Kenneth J

654 Crescent Ave Buffalo, NY 14216

The Total Assessed Value of this property is:

The **Uniform Percentage of Value** used to establish assessments in your municipality was:

The assessor estimates the **Full Market Value** of this property **as of July 1, 2015 was:** 

The assessor estimates the **Full Market Value** of this property **as of July 1, 2015 was:** 225,000

If you feel your assessment is too high, you have the right to seek a reduction in the future. For further information, please talk to your assessor or go to www.cattco.org/real\_property. Please note that the period for filing complaints

on the above assessment has passed.

For more information, call your assessor at 716/307-3959

<u>Exemption</u> <u>Value Tax Purpose</u> <u>Full Value Estimate</u> <u>Exemption</u> <u>Value Tax Purpose</u> <u>Full Value Estimate</u>

PROPERTY TAXES		% Change From	Taxable Assessed Value or Units	Rates per \$1000			
Taxing Purpose	Total Tax Levy	Prior Year		or per Unit	Tax Amount		
County Tax - 2017	54,596,538	2.2	225,000.00	12.855235	2,892.43		
Town Tax - 2017	609,801	10.4	225,000.00	5.099040	1,147.28		
L.v. Fire Protection TOTAL	21,500	0.0	225,000.00	.696210	156.65		
If 65 or over, and this is your primary residence, you may be							
eligible for a Sr. Citizen exemption. You must apply by 3/1.							

Property description(s): 25 04 07

Penalty/Interest	<u>Amount</u>	Total Due
0.00	4,196.36	4,196.36
41.96	4,196.36	4,238.32
83.93	4,196.36	4,280.29
	<b>0.00</b> 41.96	<b>0.00 4,196.36</b> 41.96 4,196.36

TOTAL TAXES DUE

\$4,196.36

Apply For Third Party Notification By: 11/01/2017

Taxes paid by \_\_\_\_\_CA CF

#### CHECK BOX [ ] AND RETURN ENTIRE BILL FOR RECEIPT

Bill No. 000085 2017 TOWN & COUNTY TAXES 046000 54.002-1-24.11 RECEIVER'S STUB Mansfield Town of: Pay By: 01/31/2017 **Bank Code** 0.00 4.196.36 4.196.36 School: Catt-LV Central 02/28/2017 41.96 4,196.36 4,238.32 Property Address: Dublin Rd (Off) Lot 16 TOTAL TAXES DUE 03/31/2017 83.93 4,196.36 4,280.29 \$4,196.36

Bianchi Kenneth J 654 Crescent Ave Buffalo, NY 14216



\* For Fiscal Year 01/01/2017 to 12/31/2017

\* Warrant Date 01/01/2017

Bill No. Sequence No.

000087 76

Page No.

1 of 1

#### MAKE CHECKS PAYABLE TO:

Betty Jane Horning, Collector Town of Mansfield 7691 Toad Hollow Rd Little Valley, NY 14755 716-938-9360 716-257-9288

#### TO PAY IN PERSON

Monday 9:30AM-3:30PM Thursday 5PM-8PM Saturday 9AM-1PM At Mansfield Town Hall 7691 Toad Hollow Rd

SWIS S/B/L ADDRESS & LEGAL DESCRIPTION & CK DIGIT

36.003-2-19.2 046000 Address: W Hill Rd Town of: Mansfield Catt-LV Central School:

NYS Tax & Finance School District Code:

25,500

100.00

25,500

270 - Mfg housing Roll Sect. 1 2.90

Parcel Acreage: Account No.

**Bank Code** 

CNTY 21,300,484 **Estimated State Aid:** 

TOWN 143,891

Lackawanna, NY 14218

PROPERTY TAXPAYER'S BILL OF RIGHTS

For more information, call your assessor at 716/307-3959

Bigaj Ellen

Bigaj Mark 730 Willet Rd

The Total Assessed Value of this property is: The Uniform Percentage of Value used to establish assessments in your municipality was:

The assessor estimates the Full Market Value of this property as of July 1, 2015 was:

If you feel your assessment is too high, you have the right to seek a reduction in the future. For further information, please talk to your assessor or go to www.cattco.org/real\_property. Please note that the period for filing complaints on the above assessment has passed.

Value Tax Purpose Full Value Estimate Value Exemption Exemption Tax Purpose Full Value Estimate

PROPERTY TAXES  Taxing Purpose		Total Tax Levy	% Change From <u>Prior Year</u>	Taxable Assessed Value or Units	Rates per \$1000 or per Unit	Tax Amount
County Tax - 2017		54,596,538	2.2	25,500.00	12.855235	327.81
Town Tax - 2017		609,801	10.4	25,500.00	5.099040	130.03
Fire	TOTAL	55,000	1.0	25,500.00	1.249200	31.85
If 65 or over, and this is your primary residence, you may be						
eligible for a Sr. Citizen exemption. You must apply by 3/1.						

Property description(s): 72 4 7

PENALTY SCHEDULE	Penalty/Interest	<u>Amount</u>	Total Due
Due By: 01/31/2017	0.00	489.69	489.69
02/28/2017	4.90	489.69	494.59
03/31/2017	9.79	489.69	499.48

TOTAL TAXES DUE

\$489.69

Apply For Third Party Notification By: 11/01/2017

## CHECK BOX [ ] AND RETURN ENTIRE BILL FOR RECEIPT

Bill No. 000087 2017 TOWN & COUNTY TAXES 046000 36.003-2-19.2 RECEIVER'S STUB Mansfield Town of: Pay By: 01/31/2017 **Bank Code** 0.00 489.69 489.69 School: Catt-LV Central 02/28/2017 4.90 489.69 494.59 Property Address: W Hill Rd TOTAL TAXES DUE 03/31/2017 9.79 489.69 499.48 \$489.69

Bigaj Ellen Bigaj Mark 730 Willet Rd Lackawanna, NY 14218



\* For Fiscal Year 01/01/2017 to 12/31/2017

\* Warrant Date 01/01/2017

Bill No. Sequence No.

000088 77

Page No.

1 of 1

#### MAKE CHECKS PAYABLE TO:

Betty Jane Horning, Collector Town of Mansfield 7691 Toad Hollow Rd Little Valley, NY 14755 716-938-9360 716-257-9288

#### TO PAY IN PERSON

Monday 9:30AM-3:30PM Thursday 5PM-8PM Saturday 9AM-1PM At Mansfield Town Hall 7691 Toad Hollow Rd

SWIS S/B/L ADDRESS & LEGAL DESCRIPTION & CK DIGIT

45.018-1-56 046000 Address: 6682 W Hill Rd Town of: Mansfield Catt-LV Central School:

NYS Tax & Finance School District Code:

210 - 1 Family Res Roll Sect. 1 2.48

Parcel Acreage: Account No.

**Bank Code** 

CNTY 21,300,484 **Estimated State Aid:** 

76,500

100.00

76,500

TOWN 143,891

PROPERTY TAXPAYER'S BILL OF RIGHTS

Bigelow Wanda

6682 W Hill Rd Little Valley, NY 14755

The Total Assessed Value of this property is:

The Uniform Percentage of Value used to establish assessments in your municipality was: The assessor estimates the Full Market Value of this property as of July 1, 2015 was:

If you feel your assessment is too high, you have the right to seek a reduction in the future. For further information, please talk to your assessor or go to www.cattco.org/real\_property. Please note that the period for filing complaints

on the above assessment has passed.

Value Tax Purpose Full Value Estimate Value Exemption Exemption Tax Purpose Full Value Estimate

PROPERTY TAXES <u>Taxing Purpose</u>	Total Tax Levy	% Change From <u>Prior Year</u>	Taxable Assessed Value or Units	Rates per \$1000 or per Unit	Tax Amount		
County Tax - 2017	54,596,538	2.2	76,500.00	12.855235	983.43		
Town Tax - 2017	609,801	10.4	76,500.00	5.099040	390.08		
L.v. Fire Protection TOTAL	21,500	0.0	76,500.00	.696210	53.26		
If 65 or over, and this is your primary residence, you may be							
eligible for a Sr. Citizen exemption. You must apply by 3/1.							

For more information, call your assessor at 716/307-3959

PENALTY SCHEDULE Penalty/Interest Amount **Total Due** Due By: 01/31/2017 1,426.77 1,426,77 0.00 1.441.04 02/28/2017 14.27 1,426.77 03/31/2017 28.54 1,426.77 1,455.31

Indian Village Sub Div

TOTAL TAXES DUE \$1,426.77

Apply For Third Party Notification By: 11/01/2017

CHECK BOX [ ] AND RETURN ENTIRE BILL FOR RECEIPT

Bill No. 000088 2017 TOWN & COUNTY TAXES 046000 RECEIVER'S STUB 45.018-1-56 Mansfield Town of: Pay By: 01/31/2017 **Bank Code** 0.00 1,426,77 1,426.77 School: Catt-LV Central 02/28/2017 14.27 1,426.77 1,441.04 Property Address: 6682 W Hill Rd TOTAL TAXES DUE 03/31/2017 28.54 1,455.31 1,426.77 \$1,426.77

Bigelow Wanda 6682 W Hill Rd Little Valley, NY 14755

Property description(s): 59 04 07



\* For Fiscal Year 01/01/2017 to 12/31/2017

\* Warrant Date 01/01/2017

Bill No. Sequence No.

Page No.

MAKE CHECKS PAYABLE TO:

Betty Jane Horning, Collector Town of Mansfield 7691 Toad Hollow Rd Little Valley, NY 14755 716-938-9360 716-257-9288

#### TO PAY IN PERSON

Monday 9:30AM-3:30PM Thursday 5PM-8PM Saturday 9AM-1PM At Mansfield Town Hall 7691 Toad Hollow Rd

Bilotta Diane M 1541 Olean-Portville Rd Olean, NY 14760

## SWIS S/B/L ADDRESS & LEGAL DESCRIPTION & CK DIGIT

55.001-1-16.16 046000 Address: Dublin Meadows Rd

Town of: Mansfield Ellicottville Cent School:

NYS Tax & Finance School District Code:

16,800

100.00

16,800

314 - Rural vac<10 Roll Sect. 1

Parcel Acreage: Account No.

**Bank Code** 

CNTY 21,300,484 **Estimated State Aid:** 

1.15

TOWN 143,891

PROPERTY TAXPAYER'S BILL OF RIGHTS

The Total Assessed Value of this property is:

The Uniform Percentage of Value used to establish assessments in your municipality was: The assessor estimates the Full Market Value of this property as of July 1, 2015 was:

If you feel your assessment is too high, you have the right to seek a reduction in the future. For further information, please talk to your assessor or go to www.cattco.org/real\_property. Please note that the period for filing complaints

on the above assessment has passed.

For more information, call your assessor at 716/307-3959

Value Tax Purpose Full Value Estimate Value Exemption Exemption Tax Purpose Full Value Estimate

PROPERTY TAXES Taxing Purpose	Total Tax Levy	% Change From <u>Prior Year</u>	<b>Taxable Assessed Value or Units</b>	Rates per \$1000 or per Unit	Tax Amount		
County Tax - 2017	54,596,538	2.2	16,800.00	12.855235	215.97		
Town Tax - 2017	609,801	10.4	16,800.00	5.099040	85.66		
School Relevy					155.13		
L.v. Fire Protection TOTAL	21,500	0.0	16,800.00	.696210	11.70		
If 65 or over, and this is your primary residence, you may be							
eligible for a Sr. Citizen exemption. You must apply by 3/1.							

Property description(s): 17 04 07

PENALTY SCHEDULE	Penalty/Interest	<b>Amount</b>	<b>Total Due</b>
Due By: 01/31/2017	0.00	468.46	468.46
02/28/2017	4.68	468.46	473.14
03/31/2017	9.37	468.46	477.83

TOTAL TAXES DUE

\$468.46

Apply For Third Party Notification By: 11/01/2017

## CHECK BOX [ ] AND RETURN ENTIRE BILL FOR RECEIPT

Bill No. 000089 2017 TOWN & COUNTY TAXES 046000 55.001-1-16.16 RECEIVER'S STUB Mansfield Town of: Pay By: 01/31/2017 **Bank Code** 0.00 468.46 468.46 School: Ellicottville Cent 02/28/2017 4.68 468.46 473.14 Property Address: Dublin Meadows Rd TOTAL TAXES DUE 477.83 03/31/2017 9.37 468.46 \$468.46

Bilotta Diane M 1541 Olean-Portville Rd Olean, NY 14760



\* For Fiscal Year 01/01/2017 to 12/31/2017

\* Warrant Date 01/01/2017

Bill No. Sequence No.

000090 79

Page No.

1 of 1

# MAKE CHECKS PAYABLE TO:

Betty Jane Horning, Collector Town of Mansfield 7691 Toad Hollow Rd Little Valley, NY 14755 716-938-9360 716-257-9288

#### TO PAY IN PERSON

Monday 9:30AM-3:30PM Thursday 5PM-8PM Saturday 9AM-1PM At Mansfield Town Hall 7691 Toad Hollow Rd

# SWIS S/B/L ADDRESS & LEGAL DESCRIPTION & CK DIGIT

45.014-1-16 046000 Address: Sodum Rd Town of: Mansfield Catt-LV Central School:

NYS Tax & Finance School District Code:

323 - Vacant rural Roll Sect. 1

Parcel Acreage:

Account No.

12.84

**Bank Code** 

**Estimated State Aid:** 

CNTY 21,300,484 TOWN 143,891

PROPERTY TAXPAYER'S BILL OF RIGHTS

Bingenheimer Harry J

Bingenheimer Alice J 9238 Route 240

West Valley, NY 14171

The Total Assessed Value of this property is:

20,900 The Uniform Percentage of Value used to establish assessments in your municipality was: 100.00 The assessor estimates the Full Market Value of this property as of July 1, 2015 was: 20,900

If you feel your assessment is too high, you have the right to seek a reduction in the future. For further information, please talk to your assessor or go to www.cattco.org/real\_property. Please note that the period for filing complaints

on the above assessment has passed.

For more information, call your assessor at 716/307-3959

Value Tax Purpose Full Value Estimate Value Exemption Exemption Tax Purpose Full Value Estimate

PROPERTY TAXES			% Change From	Taxable Assessed Value or Units	Rates per \$1000		
Taxing Purpose		Total Tax Levy	Prior Year		or per Unit	Tax Amount	
County Tax - 2017		54,596,538	2.2	20,900.00	12.855235	268.67	
Town Tax - 2017		609,801	10.4	20,900.00	5.099040	106.57	
L.v. Fire Protection	TOTAL	21,500	0.0	20,900.00	.696210	14.55	
If 65 or over, and this is your primary residence, you may be							
eligible for a Sr. Citizen exemption. You must apply by 3/1.							

Property description(s): 52 04 07 Indian Village Sub Div

PENALTY SCHEDULE	Penalty/Interest	<u>Amount</u>	Total Due
Due By: 01/31/2017	0.00	389.79	389.79
02/28/2017	3.90	389.79	393.69
03/31/2017	7.80	389.79	397.59

TOTAL TAXES DUE

\$389.79

Apply For Third Party Notification By: 11/01/2017

#### CHECK BOX [ ] AND RETURN ENTIRE BILL FOR RECEIPT

Bill No. 000090 2017 TOWN & COUNTY TAXES 046000 RECEIVER'S STUB 45.014-1-16 Mansfield Town of: Pay By: 01/31/2017 **Bank Code** 0.00 389.79 389.79 School: Catt-LV Central 02/28/2017 3.90 389.79 393.69 Property Address: Sodum Rd TOTAL TAXES DUE 03/31/2017 7.80 389.79 397.59 \$389.79

Bingenheimer Harry J Bingenheimer Alice J 9238 Route 240 West Valley, NY 14171



\* For Fiscal Year 01/01/2017 to 12/31/2017

\* Warrant Date 01/01/2017

Bill No. Sequence No.

000092 80

Page No.

80 1 of 1

# MAKE CHECKS PAYABLE TO:

Betty Jane Horning, Collector Town of Mansfield 7691 Toad Hollow Rd Little Valley, NY 14755 716-938-9360 716-257-9288

#### TO PAY IN PERSON

Monday 9:30AM-3:30PM Thursday 5PM-8PM Saturday 9AM-1PM At Mansfield Town Hall 7691 Toad Hollow Rd

Blesy Daniel R Blesy Susan J

7333 Hinman Hollow Rd Little Valley, NY 14755

## SWIS S/B/L ADDRESS & LEGAL DESCRIPTION & CK DIGIT

046000 37.003-1-36.2

Address: 7333 Hinman Hollow Rd

**Town of:** Mansfield **School:** Ellicottville Cent

NYS Tax & Finance School District Code:

105,000

100.00

210 - 1 Family Res Roll Sect. 1

1.00

Parcel Acreage: Account No. 0749

Account No. 0749

Bank Code

**Estimated State Aid:** 

CNTY 21,300,484

TOWN 143,891

PROPERTY TAXPAYER'S BILL OF RIGHTS

The Total Assessed Value of this property is:

The Uniform Percentage of Value used to establish assessments in your municipality was:
The assessor estimates the Full Market Value of this property as of July 1, 2015 was:

The assessor estimates the **Full Market Value** of this property **as of July 1, 2015 was:** 105,000

If you feel your assessment is too high, you have the right to seek a reduction in the future. For further information, please talk to your assessor or go to www.cattco.org/real\_property. Please note that the period for filing complaints

on the above assessment has passed.

Exemption Value Tax Purpose Full Value Estimate Exemption Value Tax Purpose Full Value Estimate

Vet War Ct 12,000 COUNTY/TOWN 12,000

PROPERTY Taxing Purp		Total Tax Levy	% Change From <u>Prior Year</u>	Taxable Assessed Value or Units	Rates per \$1000 or per Unit	Tax Amount
County Tax - 2	2017	54,596,538	2.2	93,000.00	12.855235	1,195.54
Town Tax - 20	017	609,801	10.4	93,000.00	5.099040	474.21
Fire	TOTAL	55,000	1.0	105,000.00	1.249200	131.17
If 65 or over, and this is your primary residence, you may be						

eligible for a Sr. Citizen exemption. You must apply by 3/1. For more information, call your assessor at 716/307-3959

Property description(s): 15 04 07

PENALTY SCHEDULE	Penalty/Interest	<b>Amount</b>	<b>Total Due</b>
Due By: 01/31/2017	0.00	1,800.92	1,800.92
02/28/2017	18.01	1,800.92	1,818.93
03/31/2017	36.02	1,800.92	1,836.94

TOTAL TAXES DUE

\$1,800.92

Apply For Third Party Notification By: 11/01/2017

Taxes paid by\_\_\_\_\_

#### CHECK BOX [ ] AND RETURN ENTIRE BILL FOR RECEIPT

Bill No. 000092 2017 TOWN & COUNTY TAXES 046000 37.003-1-36.2 RECEIVER'S STUB Mansfield Town of: Pay By: 01/31/2017 **Bank Code** 0.00 1.800.92 1.800.92 School: Ellicottville Cent 02/28/2017 18.01 1,800.92 1,818.93 Property Address: 7333 Hinman Hollow Rd TOTAL TAXES DUE 03/31/2017 1,800.92 1,836.94 36.02 \$1,800.92

Blesy Daniel R Blesy Susan J 7333 Hinman Hollow Rd Little Valley, NY 14755



\* For Fiscal Year 01/01/2017 to 12/31/2017

\* Warrant Date 01/01/2017

Bill No. Sequence No.

000093 81

Page No. 1 of 1

MAKE CHECKS PAYABLE TO:

Betty Jane Horning, Collector Town of Mansfield 7691 Toad Hollow Rd Little Valley, NY 14755

716-938-9360 716-257-9288

#### TO PAY IN PERSON

Monday 9:30AM-3:30PM Thursday 5PM-8PM Saturday 9AM-1PM At Mansfield Town Hall 7691 Toad Hollow Rd

Bloch Living Trust Rosemary 7 Forsythia Ct Orchard Park, NY 14127

## SWIS S/B/L ADDRESS & LEGAL DESCRIPTION & CK DIGIT

046000 36.004-1-29.6

Address: 7375 California Hill Rd

Town of: Mansfield School: Catt-LV Central

NYS Tax & Finance School District Code:

260 - Seasonal res Roll Sect. 1

Parcel Acreage: 7

71.20

Account No. 0780

Bank Code

**Estimated State Aid:** CN

187,700

100.00

CNTY 21,300,484

TOWN 143,891

PROPERTY TAXPAYER'S BILL OF RIGHTS

The Total Assessed Value of this property is:

The Uniform Percentage of Value used to establish assessment

The **Uniform Percentage of Value** used to establish assessments in your municipality was:

The assessor estimates the **Full Market Value** of this property **as of July 1, 2015 was:** 

The assessor estimates the **Full Market Value** of this property **as of July 1, 2015 was:** 187,700

If you feel your assessment is too high, you have the right to seek a reduction in the future. For further information, please talk to your assessor or go to www.cattco.org/real\_property. Please note that the period for filing complaints

on the above assessment has passed.

For more information, call your assessor at 716/307-3959

**Exemption** Value Tax Purpose Full Value Estimate **Exemption** Value Tax Purpose Full Value Estimate

PROPERTY TAXE	<u>S</u>		% Change From	Taxable Assessed Value or Units	Rates per \$1000	
Taxing Purpose		Total Tax Levy	Prior Year		or per Unit	Tax Amount
County Tax - 2017		54,596,538	2.2	187,700.00	12.855235	2,412.93
Town Tax - 2017		609,801	10.4	187,700.00	5.099040	957.09
Fire	TOTAL	55,000	1.0	187,700.00	1.249200	234.47
If 65 or over, and this is your primary residence, you may be						
eligible for a Sr. Citizen exemption. You must apply by 3/1.						

Property description(s): 38/39 04 07

PENALTY SCHEDULE		Penalty/Interest	<u>Amount</u>	Total Due
Due By:	01/31/2017	0.00	3,604.49	3,604.49
	02/28/2017	36.04	3,604.49	3,640.53
	03/31/2017	72.09	3,604.49	3,676.58

TOTAL TAXES DUE

\$3,604.49

000093

Apply For Third Party Notification By: 11/01/2017

7375 California Hill Rd

Taxes paid by \_\_\_\_\_CA CI

#### CHECK BOX [ ] AND RETURN ENTIRE BILL FOR RECEIPT

 2017 TOWN & COUNTY TAXES

 Town of:
 Mansfield
 RECEIVER'S STUB

 School:
 Catt-LV Central
 Pay By: 01/31/2017 0.00 3,604.49 3

y By: 01/31/2017 0.00 3,604.49 3,604.49 02/28/2017 36.04 3,604.49 3,640.53 03/31/2017 72.09 3.604.49 3,676.58

TOTAL TAXES DUE \$3,604.49

046000 36.004-1-29.6

Bill No.

**Bank Code** 

Bloch Living Trust Rosemary 7 Forsythia Ct Orchard Park, NY 14127

Property Address:



\* For Fiscal Year 01/01/2017 to 12/31/2017

\* Warrant Date 01/01/2017

Bill No. Sequence No.

000094 82

Page No.

1 of 1

#### MAKE CHECKS PAYABLE TO:

Betty Jane Horning, Collector Town of Mansfield 7691 Toad Hollow Rd Little Valley, NY 14755 716-938-9360 716-257-9288

#### TO PAY IN PERSON

Monday 9:30AM-3:30PM Thursday 5PM-8PM Saturday 9AM-1PM At Mansfield Town Hall 7691 Toad Hollow Rd

**BLTM** Properties, LLC 11164 Malvern Drive North Royalton, OH 44133

## SWIS S/B/L ADDRESS & LEGAL DESCRIPTION & CK DIGIT

55.001-2-19 046000 Address: 7011 Niles Rd Town of: Mansfield Ellicottville Cent School:

NYS Tax & Finance School District Code:

360,000

100.00

360,000

210 - 1 Family Res Roll Sect. 1 **Parcel Dimensions:** 150.00 X 165.00

Account No.

**Bank Code** 

**Estimated State Aid:** 

CNTY 21,300,484

TOWN 143,891

#### PROPERTY TAXPAYER'S BILL OF RIGHTS

The Total Assessed Value of this property is:

For more information, call your assessor at 716/307-3959

The Uniform Percentage of Value used to establish assessments in your municipality was: The assessor estimates the Full Market Value of this property as of July 1, 2015 was:

If you feel your assessment is too high, you have the right to seek a reduction in the future. For further information, please talk to your assessor or go to www.cattco.org/real\_property. Please note that the period for filing complaints on the above assessment has passed.

Value Tax Purpose Full Value Estimate Value Exemption Exemption Tax Purpose Full Value Estimate

PROPERTY TAXES <u>Taxing Purpose</u>	Total Tax Levy	% Change From <u>Prior Year</u>	Taxable Assessed Value or Units	Rates per \$1000 or per Unit	Tax Amount
County Tax - 2017	54,596,538	2.2	360,000.00	12.855235	4,627.88
Town Tax - 2017	609,801	10.4	360,000.00	5.099040	1,835.65
Evil Fire Protection TOTAL	24,291	0.0	360,000.00	.525293	189.11
If 65 or over, and this is your primary residence, you may be					
eligible for a Sr. Citizen exemption	You must apply by 3/1.				

Property description(s): 02 04 07

PENALTY SCHEDULE	Penaity/Interest	<u>Amount</u>	Total Due
Due By: 01/31/2017	0.00	6,652.64	6,652.64
02/28/2017	66.53	6,652.64	6,719.17
03/31/2017	133.05	6,652.64	6,785.69

TOTAL TAXES DUE

133.05

\$6,652.64

000094

\$6,652.64

55.001-2-19

Apply For Third Party Notification By: 11/01/2017

#### CHECK BOX [ ] AND RETURN ENTIRE BILL FOR RECEIPT

Bill No. 2017 TOWN & COUNTY TAXES 046000 RECEIVER'S STUB Mansfield Town of: Pay By: 01/31/2017 **Bank Code** 0.00 6,652,64 6,652,64 School: Ellicottville Cent 02/28/2017 66.53 6,652.64 6,719.17 Property Address: 7011 Niles Rd TOTAL TAXES DUE 6,652.64 6,785.69

03/31/2017

**BLTM Properties, LLC** 11164 Malvern Drive North Royalton, OH 44133



\* For Fiscal Year 01/01/2017 to 12/31/2017

\* Warrant Date 01/01/2017

Bill No. Sequence No.

Page No.

#### MAKE CHECKS PAYABLE TO:

Betty Jane Horning, Collector Town of Mansfield 7691 Toad Hollow Rd Little Valley, NY 14755 716-938-9360 716-257-9288

#### TO PAY IN PERSON

Monday 9:30AM-3:30PM Thursday 5PM-8PM Saturday 9AM-1PM At Mansfield Town Hall 7691 Toad Hollow Rd

SWIS S/B/L ADDRESS & LEGAL DESCRIPTION & CK DIGIT

37.003-1-20.2 046000 Address: Maples-Plato Rd Town of: Mansfield Ellicottville Cent School:

NYS Tax & Finance School District Code:

105 - Vac farmland Roll Sect. 1 85.15

Parcel Acreage: Account No.

50,600

100.00

50,600

**Bank Code** 

**Estimated State Aid:** 

CNTY 21,300,484

TOWN 143,891

PROPERTY TAXPAYER'S BILL OF RIGHTS

**Bobsein Bruce** 

**Bobsein Annette** 5268 Feigle Rd

Lockport, NY 14094

The Total Assessed Value of this property is:

For more information, call your assessor at 716/307-3959

The Uniform Percentage of Value used to establish assessments in your municipality was: The assessor estimates the Full Market Value of this property as of July 1, 2015 was:

If you feel your assessment is too high, you have the right to seek a reduction in the future. For further information, please talk to your assessor or go to www.cattco.org/real\_property. Please note that the period for filing complaints on the above assessment has passed.

Value Tax Purpose Full Value Estimate Value Exemption Exemption Tax Purpose Full Value Estimate

PROPERTY TAXES	<u>S</u>		% Change From	Taxable Assessed Value or Units	Rates per \$1000	
Taxing Purpose		Total Tax Levy	Prior Year		or per Unit	Tax Amount
County Tax - 2017		54,596,538	2.2	50,600.00	12.855235	650.47
Town Tax - 2017		609,801	10.4	50,600.00	5.099040	258.01
Fire	TOTAL	55,000	1.0	50,600.00	1.249200	63.21
If 65 or over, and this is your primary residence, you may be						
eligible for a Sr. Citizen exemption. You must apply by 3/1.						

Property description(s): 8 4 7

Penalty/Interest	<u>Amount</u>	Total Due
0.00	971.69	971.69
9.72	971.69	981.41
19.43	971.69	991.12
	<b>0.00</b> 9.72	<b>0.00 971.69</b> 9.72 971.69

TOTAL TAXES DUE

\$971.69

Apply For Third Party Notification By: 11/01/2017

## CHECK BOX [ ] AND RETURN ENTIRE BILL FOR RECEIPT

Bill No. 000095 2017 TOWN & COUNTY TAXES 046000 37.003-1-20.2 RECEIVER'S STUB Mansfield Town of: Pay By: 01/31/2017 **Bank Code** 0.00 971.69 971.69 School: Ellicottville Cent 02/28/2017 9.72 971.69 981.41 Property Address: TOTAL TAXES DUE Maples-Plato Rd 971.69 991.12 03/31/2017 19.43 \$971.69

**Bobsein Bruce Bobsein Annette** 5268 Feigle Rd Lockport, NY 14094



\* For Fiscal Year 01/01/2017 to 12/31/2017

\* Warrant Date 01/01/2017

Bill No. Sequence No.

000096 84

Page No.

1 of 1

#### MAKE CHECKS PAYABLE TO:

Betty Jane Horning, Collector Town of Mansfield 7691 Toad Hollow Rd Little Valley, NY 14755 716-938-9360 716-257-9288

#### TO PAY IN PERSON

Monday 9:30AM-3:30PM Thursday 5PM-8PM Saturday 9AM-1PM At Mansfield Town Hall 7691 Toad Hollow Rd

SWIS S/B/L ADDRESS & LEGAL DESCRIPTION & CK DIGIT

54.002-1-19.1 046000

Address: 7724 Dublin Hollow Rd

Town of: Mansfield Catt-LV Central School:

NYS Tax & Finance School District Code:

314 - Rural vac<10 Roll Sect. 1

6.08

Parcel Acreage:

Account No.

**Bank Code** 

CNTY 21,300,484 **Estimated State Aid:** 18.500

TOWN 143,891

PROPERTY TAXPAYER'S BILL OF RIGHTS

Bognar Edward A

Kenmore, NY 14217

Bognar Eileen C 50 Victoria Blvd

The Total Assessed Value of this property is:

The Uniform Percentage of Value used to establish assessments in your municipality was: 100.00 The assessor estimates the Full Market Value of this property as of July 1, 2015 was: 18.500

If you feel your assessment is too high, you have the right to seek a reduction in the future. For further information, please talk to your assessor or go to www.cattco.org/real\_property. Please note that the period for filing complaints

on the above assessment has passed.

For more information, call your assessor at 716/307-3959

Value Tax Purpose Full Value Estimate Value Exemption Exemption Tax Purpose Full Value Estimate

PROPERTY TAXES <u>Taxing Purpose</u>	Total Tax Levy	% Change From <u>Prior Year</u>	<b>Taxable Assessed Value or Units</b>	Rates per \$1000 or per Unit	Tax Amount	
County Tax - 2017	54,596,538	2.2	18,500.00	12.855235	237.82	
Town Tax - 2017	609,801	10.4	18,500.00	5.099040	94.33	
L.v. Fire Protection TOTAL	21,500	0.0	18,500.00	.696210	12.88	
If 65 or over, and this is your primary residence, you may be						
eligible for a Sr. Citizen exemption. You must apply by 3/1.						

Property description(s): 25 04 07

PENALTY SCHEDULE	Penalty/Interest	Amount	<b>Total Due</b>	
Due By: 01/31/2017	0.00	345.03	345.03	
02/28/2017	3.45	345.03	348.48	
03/31/2017	6.90	345.03	351.93	

TOTAL TAXES DUE

\$345.03

Apply For Third Party Notification By: 11/01/2017

#### CHECK BOX [ ] AND RETURN ENTIRE BILL FOR RECEIPT

Bill No. 000096 2017 TOWN & COUNTY TAXES 046000 54.002-1-19.1 RECEIVER'S STUB Mansfield Town of: Pay By: 01/31/2017 **Bank Code** 0.00 345.03 345.03 School: Catt-LV Central 02/28/2017 3.45 345.03 348.48 Property Address: 7724 Dublin Hollow Rd TOTAL TAXES DUE 03/31/2017 6.90 345.03 351.93 \$345.03

Bognar Edward A Bognar Eileen C 50 Victoria Blvd Kenmore, NY 14217



\* For Fiscal Year 01/01/2017 to 12/31/2017

\* Warrant Date 01/01/2017

Bill No. Sequence No.

000097 85

Page No.

1 of 1

# MAKE CHECKS PAYABLE TO:

Betty Jane Horning, Collector Town of Mansfield 7691 Toad Hollow Rd Little Valley, NY 14755 716-938-9360 716-257-9288

#### TO PAY IN PERSON

Monday 9:30AM-3:30PM Thursday 5PM-8PM Saturday 9AM-1PM At Mansfield Town Hall 7691 Toad Hollow Rd

SWIS S/B/L ADDRESS & LEGAL DESCRIPTION & CK DIGIT

54.002-1-21 046000 Address: 7765 Dublin Rd Town of: Mansfield Catt-LV Central School:

NYS Tax & Finance School District Code:

260 - Seasonal res Roll Sect. 1

Parcel Acreage: 90.00 Account No.

**Bank Code** 

**Estimated State Aid:** 

CNTY 21,300,484 TOWN 143,891

94,400

100.00

94,400

PROPERTY TAXPAYER'S BILL OF RIGHTS

Bognar Edward A

Kenmore, NY 14217

Bognar Eileen C 50 Victoria Blvd

The Total Assessed Value of this property is:

For more information, call your assessor at 716/307-3959

The Uniform Percentage of Value used to establish assessments in your municipality was:

The assessor estimates the Full Market Value of this property as of July 1, 2015 was:

If you feel your assessment is too high, you have the right to seek a reduction in the future. For further information, please talk to your assessor or go to www.cattco.org/real\_property. Please note that the period for filing complaints on the above assessment has passed.

Value Tax Purpose Full Value Estimate Value Exemption Exemption Tax Purpose Full Value Estimate

PROPERTY TAXES		% Change From	Taxable Assessed Value or Units	Rates per \$1000		
Taxing Purpose	Total Tax Levy	Prior Year		or per Unit	Tax Amount	
County Tax - 2017	54,596,538	2.2	94,400.00	12.855235	1,213.53	
Town Tax - 2017	609,801	10.4	94,400.00	5.099040	481.35	
L.v. Fire Protection TOTAL	21,500	0.0	94,400.00	.696210	65.72	
If 65 or over, and this is your primary residence, you may be						
eligible for a Sr. Citizen exemption. You must apply by 3/1.						

Property description(s): 25 04 07

Penalty/Interest	Amount	<u> 1 otal Due</u>
0.00	1,760.60	1,760.60
17.61	1,760.60	1,778.21
35.21	1,760.60	1,795.81
	<b>0.00</b> 17.61	<b>0.00 1,760.60</b> 17.61 1,760.60

TOTAL TAXES DUE

\$1,760.60

Apply For Third Party Notification By: 11/01/2017

## CHECK BOX [ ] AND RETURN ENTIRE BILL FOR RECEIPT

Bill No. 000097 2017 TOWN & COUNTY TAXES 046000 RECEIVER'S STUB 54.002-1-21 Mansfield Town of: Pay By: 01/31/2017 **Bank Code** 0.00 1.760.60 1.760.60 School: Catt-LV Central 02/28/2017 17.61 1,760.60 1,778.21 Property Address: 7765 Dublin Rd TOTAL TAXES DUE 03/31/2017 35.21 1,760.60 1,795.81 \$1,760.60

Bognar Edward A Bognar Eileen C 50 Victoria Blvd Kenmore, NY 14217



\* For Fiscal Year 01/01/2017 to 12/31/2017

\* Warrant Date 01/01/2017

Bill No. Sequence No.

39.70

000098 86

Page No.

1 of 1

#### MAKE CHECKS PAYABLE TO:

Betty Jane Horning, Collector Town of Mansfield 7691 Toad Hollow Rd Little Valley, NY 14755 716-938-9360 716-257-9288

#### TO PAY IN PERSON

Monday 9:30AM-3:30PM Thursday 5PM-8PM Saturday 9AM-1PM At Mansfield Town Hall 7691 Toad Hollow Rd

Bognar Joseph Bognar Debra M 7629 Dublin Rd Salamanca, NY 14779

## SWIS S/B/L ADDRESS & LEGAL DESCRIPTION & CK DIGIT

55.001-1-17.2 046000

Address: 7629 Dublin Hollow Rd

Town of: Mansfield Ellicottville Cent School:

NYS Tax & Finance School District Code:

63,000

100.00

63,000

312 - Vac w/imprv Roll Sect. 1

Parcel Acreage: Account No.

**Bank Code** 

**Estimated State Aid:** 

CNTY 21,300,484

TOWN 143,891

PROPERTY TAXPAYER'S BILL OF RIGHTS

The Total Assessed Value of this property is:

For more information, call your assessor at 716/307-3959

The Uniform Percentage of Value used to establish assessments in your municipality was: The assessor estimates the Full Market Value of this property as of July 1, 2015 was:

If you feel your assessment is too high, you have the right to seek a reduction in the future. For further information, please talk to your assessor or go to www.cattco.org/real\_property. Please note that the period for filing complaints on the above assessment has passed.

Value Tax Purpose Full Value Estimate Value Exemption Exemption Tax Purpose Full Value Estimate

PROPERTY TAXES <u>Taxing Purpose</u>	Total Tax Levy	% Change From <u>Prior Year</u>	Taxable Assessed Value or Units	Rates per \$1000 or per Unit	Tax Amount
County Tax - 2017	54,596,538	2.2	63,000.00	12.855235	809.88
Town Tax - 2017	609,801	10.4	63,000.00	5.099040	321.24
L.v. Fire Protection TOTAL	21,500	0.0	63,000.00	.696210	43.86
If 65 or over, and this is your prim	ary residence, you may be				
eligible for a Sr. Citizen exemption	n. You must apply by 3/1.				

Property description(s): 17 4 7

Penalty/Interest	<u>Amount</u>	Total Due
0.00	1,174.98	1,174.98
11.75	1,174.98	1,186.73
23.50	1,174.98	1,198.48
	<b>0.00</b> 11.75	0.00         1,174.98           11.75         1,174.98

TOTAL TAXES DUE

\$1,174.98

Apply For Third Party Notification By: 11/01/2017

## CHECK BOX [ ] AND RETURN ENTIRE BILL FOR RECEIPT

Bill No. 000098 2017 TOWN & COUNTY TAXES 046000 55.001-1-17.2 RECEIVER'S STUB Mansfield Town of: Pay By: 01/31/2017 **Bank Code** 0.00 1.174.98 1.174.98 School: Ellicottville Cent 02/28/2017 11.75 1,174.98 1,186.73 Property Address: 7629 Dublin Hollow Rd TOTAL TAXES DUE 03/31/2017 1,174.98 1,198.48 23.50 \$1,174.98

Bognar Joseph Bognar Debra M 7629 Dublin Rd Salamanca, NY 14779



\* For Fiscal Year 01/01/2017 to 12/31/2017

\* Warrant Date 01/01/2017

Bill No. Sequence No.

000099 87

Page No. 1 of 1

#### MAKE CHECKS PAYABLE TO:

Betty Jane Horning, Collector Town of Mansfield 7691 Toad Hollow Rd Little Valley, NY 14755 716-938-9360 716-257-9288

#### TO PAY IN PERSON

Monday 9:30AM-3:30PM Thursday 5PM-8PM Saturday 9AM-1PM At Mansfield Town Hall 7691 Toad Hollow Rd

# SWIS S/B/L ADDRESS & LEGAL DESCRIPTION & CK DIGIT

54.002-1-23 046000 Address: Dublin Rd (Off) Town of: Mansfield Catt-LV Central School:

NYS Tax & Finance School District Code:

321 - Abandoned ag Roll Sect. 1

Parcel Acreage: Account No.

25.00

**Bank Code** 

CNTY 21,300,484 **Estimated State Aid:** 

24,500

100.00

TOWN 143,891

## PROPERTY TAXPAYER'S BILL OF RIGHTS

Bognar Richard J

94 Ullman St Buffalo, NY 14207

The Total Assessed Value of this property is:

The Uniform Percentage of Value used to establish assessments in your municipality was:

The assessor estimates the Full Market Value of this property as of July 1, 2015 was: 24,500 If you feel your assessment is too high, you have the right to seek a reduction in the future. For further information, please talk to your assessor or go to www.cattco.org/real\_property. Please note that the period for filing complaints

on the above assessment has passed.

For more information, call your assessor at 716/307-3959

Value Tax Purpose Full Value Estimate Value Exemption Exemption Tax Purpose Full Value Estimate

PROPERTY TAXES  Taxing Purpose	Total Tax Levy	% Change From <u>Prior Year</u>	Taxable Assessed Value or Units	Rates per \$1000 or per Unit	Tax Amount
County Tax - 2017	54,596,538	2.2	24,500.00	12.855235	314.95
Town Tax - 2017	609,801	10.4	24,500.00	5.099040	124.93
L.v. Fire Protection TO	OTAL 21,500	0.0	24,500.00	.696210	17.06
If 65 or over, and this is yo	our primary residence, you may be				
eligible for a Sr. Citizen ex	remption. You must apply by 3/1				

Property description(s): 25 04 07

Penalty/Interest	<u>Amount</u>	Total Due
0.00	456.94	456.94
4.57	456.94	461.51
9.14	456.94	466.08
	<b>0.00</b> 4.57	<b>0.00 456.94</b> 4.57 456.94

TOTAL TAXES DUE

\$456.94

Apply For Third Party Notification By: 11/01/2017

#### CHECK BOX [ ] AND RETURN ENTIRE BILL FOR RECEIPT

Bill No. 000099 2017 TOWN & COUNTY TAXES 046000 RECEIVER'S STUB 54.002-1-23 Mansfield Town of: Pay By: 01/31/2017 **Bank Code** 0.00 456.94 456.94 School: Catt-LV Central 02/28/2017 4.57 456.94 461.51 Property Address: Dublin Rd (Off) TOTAL TAXES DUE 03/31/2017 9.14 456.94 466.08 \$456.94

Bognar Richard J 94 Ullman St Buffalo, NY 14207



\* For Fiscal Year 01/01/2017 to 12/31/2017

\* Warrant Date 01/01/2017

Bill No. Sequence No.

2.15

 $000100 \\ 88$ 

.

Page No. 1 of 1

MAKE CHECKS PAYABLE TO:

Betty Jane Horning, Collector Town of Mansfield 7691 Toad Hollow Rd Little Valley, NY 14755 716-938-9360 716-257-9288

#### TO PAY IN PERSON

Monday 9:30AM-3:30PM Thursday 5PM-8PM Saturday 9AM-1PM At Mansfield Town Hall 7691 Toad Hollow Rd

Boland Kathy 2612 Canterbury Rd Cleveland Heights, OH 44118

# SWIS S/B/L ADDRESS & LEGAL DESCRIPTION & CK DIGIT

 046000
 55.001-1-12.8

 Address:
 7436 Nys Rte 242

 Town of:
 Mansfield

 School:
 Ellicottville Cent

NYS Tax & Finance School District Code:

210 - 1 Family Res Roll Sect. 1

Parcel Acreage:

Account No. 0964

Bank Code

**Estimated State Aid:** CNTY 21,300,484

112,000

100.00

112,000

TOWN 143,891

PROPERTY TAXPAYER'S BILL OF RIGHTS

The Total Assessed Value of this property is:

The **Uniform Percentage of Value** used to establish assessments in your municipality was:

The assessor estimates the **Full Market Value** of this property **as of July 1, 2015 was:** 

If you feel your assessment is too high, you have the right to seek a reduction in the future. For further information, please talk to your assessor or go to www.cattco.org/real\_property. Please note that the period for filing complaints on the above assessment has passed.

Exemption Value Tax Purpose Full Value Estimate Exemption Value Tax Purpose Full Value Estimate

PROPERTY TAXES		% Change From	Taxable Assessed Value or Units	Rates per \$1000	
Taxing Purpose	Total Tax Levy	Prior Year		or per Unit	Tax Amount
County Tax - 2017	54,596,538	2.2	112,000.00	12.855235	1,439.79
Town Tax - 2017	609,801	10.4	112,000.00	5.099040	571.09
L.v. Fire Protection TOTAL	21,500	0.0	112,000.00	.696210	77.98
If 65 or over, and this is your primary residence, you may be					
eligible for a Sr. Citizen exemption. You must apply by 3/1.					
For more information, call your as	sessor at 716/307-3959				

Property description(s): 09 04 07

Ff 550.00

 PENALTY SCHEDULE
 Penalty/Interest
 Amount
 Total Due

 Due By:
 01/31/2017
 0.00
 2,088.86
 2,088.86

 02/28/2017
 20.89
 2,088.86
 2,109.75

 03/31/2017
 41.78
 2,088.86
 2,130.64

TOTAL TAXES DUE

\$2,088.86

000100

Apply For Third Party Notification By: 11/01/2017

7436 Nys Rte 242

Taxes paid by \_\_\_\_\_CA CI

#### CHECK BOX [ ] AND RETURN ENTIRE BILL FOR RECEIPT

Town of: Mansfield RECEIVER'S STUB
School: Ellicottville Cent Pay By: 01/31/2017 0.00 2,6

 Pay By:
 01/31/2017
 0.00
 2,088.86
 2,088.86

 02/28/2017
 20.89
 2,088.86
 2,109.75

 03/31/2017
 41.78
 2,088.86
 2,130.64

TOTAL TAXES DUE \$2,088.86

046000 55.001-1-12.8

Bill No.

**Bank Code** 

Boland Kathy 2612 Canterbury Rd Cleveland Heights, OH 44118

Property Address:



\* For Fiscal Year 01/01/2017 to 12/31/2017

\* Warrant Date 01/01/2017

Bill No. Sequence No.

Page No.

000101 89

1 of 1

#### MAKE CHECKS PAYABLE TO:

Betty Jane Horning, Collector Town of Mansfield 7691 Toad Hollow Rd Little Valley, NY 14755 716-938-9360 716-257-9288

#### TO PAY IN PERSON

Monday 9:30AM-3:30PM Thursday 5PM-8PM Saturday 9AM-1PM At Mansfield Town Hall 7691 Toad Hollow Rd

# SWIS S/B/L ADDRESS & LEGAL DESCRIPTION & CK DIGIT

55.001-1-19 046000 Address: Windsor Rd Town of: Mansfield Ellicottville Cent School:

NYS Tax & Finance School District Code:

314 - Rural vac<10 Roll Sect. 1 Parcel Acreage: 9.50

Account No.

**Bank Code** 

**Estimated State Aid:** 

37,800

100.00

37,800

CNTY 21,300,484

TOWN 143,891

PROPERTY TAXPAYER'S BILL OF RIGHTS

Bollinger John

1218 South St Key West, FL 33040

The Total Assessed Value of this property is:

The Uniform Percentage of Value used to establish assessments in your municipality was:

The assessor estimates the Full Market Value of this property as of July 1, 2015 was:

If you feel your assessment is too high, you have the right to seek a reduction in the future. For further information, please talk to your assessor or go to www.cattco.org/real\_property. Please note that the period for filing complaints

on the above assessment has passed.

For more information, call your assessor at 716/307-3959

Value Tax Purpose Full Value Estimate Value Exemption Exemption Tax Purpose Full Value Estimate

PROPERTY TAXES			% Change From	Taxable Assessed Value or Units	Rates per \$1000	
Taxing Purpose		Total Tax Levy	Prior Year	14.14.70 125505504 V 4.140 02 C 12.145	or per Unit	Tax Amount
County Tax - 2017		54,596,538	2.2	37,800.00	12.855235	485.93
Town Tax - 2017		609,801	10.4	37,800.00	5.099040	192.74
L.v. Fire Protection	TOTAL	21,500	0.0	37,800.00	.696210	26.32
If 65 or over, and this is your primary residence, you may be						
eligible for a Sr. Citize	en exemption.	You must apply by 3/1.				

Property description(s): 10/18 04 07

PENALTY SCHEDUL	E <u>Penalty/Interest</u>	Amount	Total Due
Due By: 01/31/2017	0.00	704.99	704.99
02/28/2017	7.05	704.99	712.04
03/31/2017	14.10	704.99	719.09

TOTAL TAXES DUE

\$704.99

Apply For Third Party Notification By: 11/01/2017

## CHECK BOX [ ] AND RETURN ENTIRE BILL FOR RECEIPT

Bill No. 000101 2017 TOWN & COUNTY TAXES 046000 RECEIVER'S STUB 55.001-1-19 Mansfield Town of: Pay By: 01/31/2017 **Bank Code** 0.00 704.99 704.99 School: Ellicottville Cent 02/28/2017 7.05 704.99 712.04 Windsor Rd Property Address: TOTAL TAXES DUE 03/31/2017 14.10 704.99 719.09 \$704.99

Bollinger John 1218 South St Key West, FL 33040



\* For Fiscal Year 01/01/2017 to 12/31/2017

\* Warrant Date 01/01/2017

Bill No. Sequence No.

000102 90 1 of 1

Page No.

## MAKE CHECKS PAYABLE TO:

Betty Jane Horning, Collector Town of Mansfield 7691 Toad Hollow Rd Little Valley, NY 14755 716-938-9360 716-257-9288

#### TO PAY IN PERSON

Monday 9:30AM-3:30PM Thursday 5PM-8PM Saturday 9AM-1PM At Mansfield Town Hall 7691 Toad Hollow Rd

Bolya Andrew D 7002 Hinman Hollow Rd Ellicottville, NY 14731

## SWIS S/B/L ADDRESS & LEGAL DESCRIPTION & CK DIGIT

046000 37.003-1-31.2

Address: 7002 Hinman Hollow Rd

**Town of:** Mansfield **School:** Ellicottville Cent

NYS Tax & Finance School District Code:

46,000

100.00

46,000

210 - 1 Family Res Roll Sect. 1

1.70

Parcel Acreage: Account No. 0798

Deal Cal

**Estimated State Aid:** 

**Bank Code** 

CNTY 21,300,484

TOWN 143,891

#### PROPERTY TAXPAYER'S BILL OF RIGHTS

The Total Assessed Value of this property is:

The Uniform Percentage of Value used to establish assessments in your municipality was:

The assessor estimates the Full Market Value of this property as of July 1, 2015 was:

If you feel your assessment is too high, you have the right to seek a reduction in the future. For further information, please talk to your assessor or go to www.cattco.org/real\_property. Please note that the period for filing complaints

on the above assessment has passed.

For more information, call your assessor at 716/307-3959

<u>Exemption</u> <u>Value Tax Purpose</u> <u>Full Value Estimate</u> <u>Exemption</u> <u>Value Tax Purpose</u> <u>Full Value Estimate</u>

PROPERTY TAXES <u>Taxing Purpose</u>		Total Tax Levy	% Change From <u>Prior Year</u>	Taxable Assessed Value or Units	Rates per \$1000 or per Unit	Tax Amount
County Tax - 2017		54,596,538	2.2	46,000.00	12.855235	591.34
Town Tax - 2017		609,801	10.4	46,000.00	5.099040	234.56
Fire	TOTAL	55,000	1.0	46,000.00	1.249200	57.46
If 65 or over, and this is	s your primar	ry residence, you may be				
eligible for a Sr. Citizen exemption. You must apply by 3/1.						

Property description(s): 07 04 07

PENALTY SCHEDULE	Penaity/Interest	<u>Amount</u>	Total Due
Due By: 01/31/2017	0.00	883.36	883.36
02/28/2017	8.83	883.36	892.19
03/31/2017	17.67	883.36	901.03

TOTAL TAXES DUE

\$883.36

000102

\$883.36

046000 37.003-1-31.2

TOTAL TAXES DUE

Apply For Third Party Notification By: 11/01/2017

Ellicottville Cent

7002 Hinman Hollow Rd

Taxes paid by \_\_\_\_\_CA CH

Bill No.

**Bank Code** 

#### CHECK BOX [ ] AND RETURN ENTIRE BILL FOR RECEIPT

Town of: Mansfield 2017 TOWN & COUNTY TAXES RECEIVER'S STUB

 Pay By:
 01/31/2017
 0.00
 883.36
 883.36

 02/28/2017
 8.83
 883.36
 892.19

 03/31/2017
 17.67
 883.36
 901.03

Bolya Andrew D 7002 Hinman Hollow Rd Ellicottville, NY 14731

School:

Property Address:



\* For Fiscal Year 01/01/2017 to 12/31/2017

\* Warrant Date 01/01/2017

Bill No. Sequence No.

Page No.

#### MAKE CHECKS PAYABLE TO:

Betty Jane Horning, Collector Town of Mansfield 7691 Toad Hollow Rd Little Valley, NY 14755 716-938-9360 716-257-9288

#### TO PAY IN PERSON

Monday 9:30AM-3:30PM Thursday 5PM-8PM Saturday 9AM-1PM At Mansfield Town Hall 7691 Toad Hollow Rd

Borro Anthony Borro Terri L 507 S East St

Coudersport, PA 16915

## SWIS S/B/L ADDRESS & LEGAL DESCRIPTION & CK DIGIT

**046000 55.001-1-16.17 Address:** Dublin Meadows Rd

**Town of:** Mansfield **School:** Ellicottville Cent

**NYS Tax & Finance School District Code:** 

229,000

100.00

229,000

210 - 1 Family Res Roll Sect. 1

1.70

Parcel Acreage:

Account No. 0685

**Estimated State Aid:** 

Bank Code

CNTY 21,300,484

TOWN 143,891

PROPERTY TAXPAYER'S BILL OF RIGHTS

The Total Assessed Value of this property is:

The **Uniform Percentage of Value** used to establish assessments in your municipality was: The assessor estimates the **Full Market Value** of this property **as of July 1, 2015 was:** 

If you feel your assessment is too high, you have the right to seek a reduction in the future. For further information, please talk to your assessor or go to www.cattco.org/real\_property. Please note that the period for filing complaints

on the above assessment has passed.

For more information, call your assessor at 716/307-3959

**Exemption** Value Tax Purpose Full Value Estimate **Exemption** Value Tax Purpose Full Value Estimate

PROPERTY TAXES			% Change From	Taxable Assessed Value or Units	Rates per \$1000	
Taxing Purpose		Total Tax Levy	Prior Year		or per Unit	Tax Amount
County Tax - 2017		54,596,538	2.2	229,000.00	12.855235	2,943.85
Town Tax - 2017		609,801	10.4	229,000.00	5.099040	1,167.68
L.v. Fire Protection	TOTAL	21,500	0.0	229,000.00	.696210	159.43
If 65 or over, and this is your primary residence, you may be						
eligible for a Sr. Citizen exemption. You must apply by 3/1.						

Property description(s): 17 04 07

PENALTY SCHEDULE	Penalty/Interest	<u>Amount</u>	Total Due
Due By: 01/31/2017	0.00	4,270.96	4,270.96
02/28/2017	42.71	4,270.96	4,313.67
03/31/2017	85.42	4,270.96	4,356.38

TOTAL TAXES DUE

\$4,270.96

Apply For Third Party Notification By: 11/01/2017

Taxes paid by \_\_\_\_\_CA CH

#### CHECK BOX [ ] AND RETURN ENTIRE BILL FOR RECEIPT

Bill No. 000103 2017 TOWN & COUNTY TAXES 046000 55.001-1-16.17 RECEIVER'S STUB Mansfield Town of: Pay By: 01/31/2017 **Bank Code** 0.00 4.270.96 4,270,96 School: Ellicottville Cent 02/28/2017 42.71 4,270.96 4,313.67 Property Address: Dublin Meadows Rd TOTAL TAXES DUE 03/31/2017 85.42 4,270.96 4,356.38 \$4,270.96

Borro Anthony Borro Terri L 507 S East St Coudersport, PA 16915



\* For Fiscal Year 01/01/2017 to 12/31/2017

\* Warrant Date 01/01/2017

Bill No. Sequence No.

000104

92

Page No. 1 of 1

#### MAKE CHECKS PAYABLE TO:

Betty Jane Horning, Collector Town of Mansfield 7691 Toad Hollow Rd Little Valley, NY 14755 716-938-9360 716-257-9288

#### TO PAY IN PERSON

Monday 9:30AM-3:30PM Thursday 5PM-8PM Saturday 9AM-1PM At Mansfield Town Hall 7691 Toad Hollow Rd

Borvszewski David Boryszewski Sharo 86 Ďartwood Dr Cheektowaga, NY 14227

## SWIS S/B/L ADDRESS & LEGAL DESCRIPTION & CK DIGIT

54.002-1-9 046000

Address: 6382 California Hill Rd

Town of: Mansfield Catt-LV Central School:

NYS Tax & Finance School District Code:

312 - Vac w/imprv Roll Sect. 1

23.15

Parcel Acreage:

Account No.

**Bank Code** 

CNTY 21,300,484 **Estimated State Aid:** 32,600

100.00

32,600

TOWN 143,891

PROPERTY TAXPAYER'S BILL OF RIGHTS

The Total Assessed Value of this property is:

The Uniform Percentage of Value used to establish assessments in your municipality was: The assessor estimates the Full Market Value of this property as of July 1, 2015 was:

If you feel your assessment is too high, you have the right to seek a reduction in the future. For further information, please talk to your assessor or go to www.cattco.org/real\_property. Please note that the period for filing complaints on the above assessment has passed.

For more information, call your assessor at 716/307-3959

Value Tax Purpose Full Value Estimate Value Exemption Exemption Tax Purpose Full Value Estimate

PROPERTY TAXES <u>Taxing Purpose</u>	Total Tax Le	% Change From <u>Prior Year</u>	<b>Taxable Assessed Value or Units</b>	Rates per \$1000 or per Unit	Tax Amount		
County Tax - 2017	54,596,5	38 2.2	32,600.00	12.855235	419.08		
Town Tax - 2017	609,8	10.4	32,600.00	5.099040	166.23		
Fire T	OTAL 55,0	000 1.0	32,600.00	1.249200	40.72		
If 65 or over, and this is your primary residence, you may be							
eligible for a Sr. Citizen	eligible for a Sr. Citizen exemption. You must apply by 3/1.						

Property description(s): 34 04 07

Penaity/Interest	Amount	<u> 1 otai Due</u>
0.00	626.03	626.03
6.26	626.03	632.29
12.52	626.03	638.55
	<b>0.00</b> 6.26	0.00         626.03           6.26         626.03

TOTAL TAXES DUE

\$626.03

Apply For Third Party Notification By: 11/01/2017

## CHECK BOX [ ] AND RETURN ENTIRE BILL FOR RECEIPT

Bill No. 000104 2017 TOWN & COUNTY TAXES 046000 RECEIVER'S STUB 54.002-1-9 Mansfield Town of: Pay By: 01/31/2017 **Bank Code** 0.00 626.03 626.03 School: Catt-LV Central 02/28/2017 6.26 626.03 632.29 Property Address: 6382 California Hill Rd TOTAL TAXES DUE 03/31/2017 12.52 638.55 626.03 \$626.03

Boryszewski David Boryszewski Sharo 86 Dartwood Dr Cheektowaga, NY 14227



\* For Fiscal Year 01/01/2017 to 12/31/2017

\* Warrant Date 01/01/2017

Bill No. Sequence No.

000105 93

Page No. 1 of 1

#### MAKE CHECKS PAYABLE TO:

Betty Jane Horning, Collector Town of Mansfield 7691 Toad Hollow Rd Little Valley, NY 14755 716-938-9360 716-257-9288

#### TO PAY IN PERSON

Monday 9:30AM-3:30PM Thursday 5PM-8PM Saturday 9AM-1PM At Mansfield Town Hall 7691 Toad Hollow Rd

Borvszewski David K Boryszewski Sharon L 86 Ďartwood Dr Cheektowaga, NY 14227

## SWIS S/B/L ADDRESS & LEGAL DESCRIPTION & CK DIGIT

54.002-1-8 046000

Address: 6368 California Hill Rd

Town of: Mansfield Catt-LV Central School:

NYS Tax & Finance School District Code:

210 - 1 Family Res Roll Sect. 1

Parcel Acreage:

23.15

Account No.

288,000

100.00

288,000

**Bank Code** 

**Estimated State Aid:** 

CNTY 21,300,484

TOWN 143,891

PROPERTY TAXPAYER'S BILL OF RIGHTS

The Total Assessed Value of this property is:

The Uniform Percentage of Value used to establish assessments in your municipality was: The assessor estimates the Full Market Value of this property as of July 1, 2015 was:

If you feel your assessment is too high, you have the right to seek a reduction in the future. For further information, please talk to your assessor or go to www.cattco.org/real\_property. Please note that the period for filing complaints

on the above assessment has passed.

For more information, call your assessor at 716/307-3959

Value Tax Purpose Full Value Estimate Value Exemption Exemption Tax Purpose Full Value Estimate

PROPERTY TAXE Taxing Purpose	<u> </u>	Total Tax Levy	% Change From <u>Prior Year</u>	Taxable Assessed Value or Units	Rates per \$1000 or per Unit	Tax Amount	
County Tax - 2017		54,596,538	2.2	288,000.00	12.855235	3,702.31	
Town Tax - 2017		609,801	10.4	288,000.00	5.099040	1,468.52	
Fire	TOTAL	55,000	1.0	288,000.00	1.249200	359.77	
If 65 or over, and this is your primary residence, you may be							
eligible for a Sr. Citi	eligible for a Sr. Citizen exemption. You must apply by 3/1.						

Property description(s): 34 04 07

PENALTY SCHEDULE	Penalty/Interest	<b>Amount</b>	Total Due
Due By: 01/31/2017	0.00	5,530.60	5,530.60
02/28/2017	55.31	5,530.60	5,585.91
03/31/2017	110.61	5,530.60	5,641.21

TOTAL TAXES DUE

\$5,530.60

Apply For Third Party Notification By: 11/01/2017

#### CHECK BOX [ ] AND RETURN ENTIRE BILL FOR RECEIPT

Bill No. 000105 2017 TOWN & COUNTY TAXES 046000 RECEIVER'S STUB 54.002-1-8 Mansfield Town of: Pay By: 01/31/2017 **Bank Code** 0.00 5.530.60 5,530.60 School: Catt-LV Central 02/28/2017 55.31 5,530.60 5,585.91 Property Address: 6368 California Hill Rd TOTAL TAXES DUE 03/31/2017 110.61 5,530.60 5,641.21 \$5,530.60

Boryszewski David K Boryszewski Sharon L 86 Dartwood Dr Cheektowaga, NY 14227



\* For Fiscal Year 01/01/2017 to 12/31/2017

\* Warrant Date 01/01/2017

Bill No. Sequence No.

000106

Page No. 1 of 1

94

#### MAKE CHECKS PAYABLE TO:

Betty Jane Horning, Collector Town of Mansfield 7691 Toad Hollow Rd Little Valley, NY 14755 716-938-9360 716-257-9288

#### TO PAY IN PERSON

Monday 9:30AM-3:30PM Thursday 5PM-8PM Saturday 9AM-1PM At Mansfield Town Hall 7691 Toad Hollow Rd

Bottomley Craig S Bottomley Melissa R 5652 Second Line Orton, Ont. Canada LON 1N0

## SWIS S/B/L ADDRESS & LEGAL DESCRIPTION & CK DIGIT

55.001-1-4.15 046000 Address: 6470 Woodard Rd Town of: Mansfield

Ellicottville Cent NYS Tax & Finance School District Code:

254,700

210 - 1 Family Res Roll Sect. 1 Parcel Acreage: 4.80

Account No.

**Bank Code** 

School:

**Estimated State Aid:** 

CNTY 21,300,484

TOWN 143,891

PROPERTY TAXPAYER'S BILL OF RIGHTS The Total Assessed Value of this property is:

For more information, call your assessor at 716/307-3959

The Uniform Percentage of Value used to establish assessments in your municipality was:

100.00 The assessor estimates the Full Market Value of this property as of July 1, 2015 was: 254,700 If you feel your assessment is too high, you have the right to seek a reduction in the future. For further information,

please talk to your assessor or go to www.cattco.org/real\_property. Please note that the period for filing complaints on the above assessment has passed.

Value Tax Purpose Full Value Estimate Value Exemption Exemption Tax Purpose Full Value Estimate

PROPERTY TAXES		% Change From	Taxable Assessed Value or Units	Rates per_\$1000		
Taxing Purpose	Total Tax Levy	Prior Year		<u>or per Unit</u>	Tax Amount	
County Tax - 2017	54,596,538	2.2	254,700.00	12.855235	3,274.23	
Town Tax - 2017	609,801	10.4	254,700.00	5.099040	1,298.73	
Evil Fire Protection TOTAL	24,291	0.0	254,700.00	.525293	133.79	
If 65 or over, and this is your primary residence, you may be						
eligible for a Sr. Citizen exemp	tion. You must apply by 3/1.					

Property description(s): 19 04 07

Penalty/Interest	<u>Amount</u>	Total Due
0.00	4,706.75	4,706.75
47.07	4,706.75	4,753.82
94.14	4,706.75	4,800.89
	<b>0.00</b> 47.07	<b>0.00 4,706.75</b> 47.07 4,706.75

TOTAL TAXES DUE

\$4,706.75

Apply For Third Party Notification By: 11/01/2017

#### CHECK BOX [ ] AND RETURN ENTIRE BILL FOR RECEIPT

Bill No. 000106 2017 TOWN & COUNTY TAXES 046000 55.001-1-4.15 RECEIVER'S STUB Mansfield Town of: Pay By: 01/31/2017 **Bank Code** 0.00 4,706,75 4,706,75 School: Ellicottville Cent 02/28/2017 47.07 4,706.75 4,753.82 Property Address: 6470 Woodard Rd TOTAL TAXES DUE 03/31/2017 94.14 4,706.75 4,800.89 \$4,706.75

Bottomley Craig S Bottomley Melissa R 5652 Second Line Orton, Ont, Canada L0N 1N0



\* For Fiscal Year 01/01/2017 to 12/31/2017

Bill No. Sequence No.

000107 95

Page No.

1 of 1

\* Warrant Date 01/01/2017

#### MAKE CHECKS PAYABLE TO:

Betty Jane Horning, Collector Town of Mansfield 7691 Toad Hollow Rd Little Valley, NY 14755 716-938-9360 716-257-9288

#### TO PAY IN PERSON

Monday 9:30AM-3:30PM Thursday 5PM-8PM Saturday 9AM-1PM At Mansfield Town Hall 7691 Toad Hollow Rd

Bowden Janice

4862 Upper Mountain Rd Lockport, NY 14094

## SWIS S/B/L ADDRESS & LEGAL DESCRIPTION & CK DIGIT

45.004-1-25.7 046000 Address: Kidney Rd Town of: Mansfield Catt-LV Central School:

NYS Tax & Finance School District Code:

19,400

100.00

19,400

323 - Vacant rural Roll Sect. 1

Parcel Acreage: 5.25

Account No.

**Bank Code** 

**Estimated State Aid:** 

CNTY 21,300,484

TOWN 143,891

PROPERTY TAXPAYER'S BILL OF RIGHTS

The Total Assessed Value of this property is:

The Uniform Percentage of Value used to establish assessments in your municipality was: The assessor estimates the Full Market Value of this property as of July 1, 2015 was:

If you feel your assessment is too high, you have the right to seek a reduction in the future. For further information, please talk to your assessor or go to www.cattco.org/real\_property. Please note that the period for filing complaints

on the above assessment has passed.

For more information, call your assessor at 716/307-3959

Value Tax Purpose Full Value Estimate Value Exemption Exemption Tax Purpose Full Value Estimate

PROPERTY TAXES		% Change From	Taxable Assessed Value or Units	Rates per \$1000		
Taxing Purpose	Total Tax Levy	Prior Year		or per Unit	Tax Amount	
County Tax - 2017	54,596,538	2.2	19,400.00	12.855235	249.39	
Town Tax - 2017	609,801	10.4	19,400.00	5.099040	98.92	
School Relevy					309.43	
L.v. Fire Protection TOTAL	21,500	0.0	19,400.00	.696210	13.51	
If 65 or over, and this is your primary residence, you may be						
eligible for a Sr. Citizen exemption. You must apply by 3/1.						

Property description(s): 51 04 07

PENALTY SCHEDULE	Penalty/Interest	<b>Amount</b>	Total Due
Due By: 01/31/2017	0.00	671.25	671.25
02/28/2017	6.71	671.25	677.96
03/31/2017	13.43	671.25	684.68

TOTAL TAXES DUE

\$671.25

Apply For Third Party Notification By: 11/01/2017

#### CHECK BOX [ ] AND RETURN ENTIRE BILL FOR RECEIPT

Bill No. 000107 2017 TOWN & COUNTY TAXES 046000 45.004-1-25.7 RECEIVER'S STUB Mansfield Town of: Pay By: 01/31/2017 **Bank Code** 0.00 671.25 671.25 School: Catt-LV Central 02/28/2017 6.71 671.25 677.96 Property Address: TOTAL TAXES DUE Kidney Rd 03/31/2017 671.25 684.68 13.43 \$671.25

Bowden Janice 4862 Upper Mountain Rd Lockport, NY 14094



\* For Fiscal Year 01/01/2017 to 12/31/2017

\* Warrant Date 01/01/2017

Bill No. Sequence No.

000108 96 1 of 1

Page No.

#### **MAKE CHECKS PAYABLE TO:**

Betty Jane Horning, Collector Town of Mansfield 7691 Toad Hollow Rd Little Valley, NY 14755 716-938-9360 716-257-9288

#### TO PAY IN PERSON

Monday 9:30AM-3:30PM Thursday 5PM-8PM Saturday 9AM-1PM At Mansfield Town Hall 7691 Toad Hollow Rd

Bowden Joseph L Bowden Janice A 4862 Upper Mountain Rd Lockport, NY 14094

## SWIS S/B/L ADDRESS & LEGAL DESCRIPTION & CK DIGIT

046000 55.001-2-32.14Address: Westmont RidgeTown of: MansfieldSchool: Ellicottville Cent

NYS Tax & Finance School District Code:

311 - Res vac land Roll Sect. 1
Parcel Acreage: 0.55

Parcel Acreage: Account No. 1206

Bank Code

**Estimated State Aid:** CNTY 21,300,484

136,500

100.00

136,500

TOWN 143,891

PROPERTY TAXPAYER'S BILL OF RIGHTS

The Total Assessed Value of this property is:

For more information, call your assessor at 716/307-3959

The **Uniform Percentage of Value** used to establish assessments in your municipality was:

The assessor estimates the **Full Market Value** of this property **as of July 1, 2015 was:** 

If you feel your assessment is too high, you have the right to seek a reduction in the future. For further information, please talk to your assessor or go to www.cattco.org/real\_property. Please note that the period for filing complaints on the above assessment has passed.

Exemption Value Tax Purpose Full Value Estimate Exemption Value Tax Purpose Full Value Estimate

PROPERTY TAXES  Taxing Purpose	Total Tax Levy	% Change From <u>Prior Year</u>	<b>Taxable Assessed Value or Units</b>	Rates per \$1000 or per Unit	Tax Amount	
County Tax - 2017	54,596,538	2.2	136,500.00	12.855235	1,754.74	
Town Tax - 2017	609,801	10.4	136,500.00	5.099040	696.02	
School Relevy					1,260.41	
Evil Fire Protection TOTAL	24,291	0.0	136,500.00	.525293	71.70	
If 65 or over, and this is your primary residence, you may be						
eligible for a Sr. Citizen exemption	. You must apply by 3/1.					

PE	NALTY SCHEDULE	Penalty/Interest	Amount	<b>Total Due</b>	TOTAL TAYES DIE
Du	e By: 01/31/2017	0.00	3,782.87	3,782.87	TOTAL TAXES DUE
	02/28/2017	37.83	3,782.87	3,820.70	
	03/31/2017	75.66	3 782 87	3 959 53	

\$3,782.87

Apply For Third Party Notification By: 11/01/2017

Taxes paid by \_\_\_\_\_CA CH

#### CHECK BOX [ ] AND RETURN ENTIRE BILL FOR RECEIPT

Bill No. 000108 2017 TOWN & COUNTY TAXES 046000 55.001-2-32.14 RECEIVER'S STUB Mansfield Town of: Pay By: 01/31/2017 **Bank Code** 0.00 3,782.87 3,782,87 School: Ellicottville Cent 02/28/2017 37.83 3,782.87 3,820.70 Property Address: TOTAL TAXES DUE Westmont Ridge 03/31/2017 3,858.53 75.66 3,782.87 \$3,782.87

Bowden Joseph L Bowden Janice A 4862 Upper Mountain Rd Lockport, NY 14094



\* For Fiscal Year 01/01/2017 to 12/31/2017

Bill No. Sequence No.

000109 97 1 of 1

Page No.

MAKE CHECKS PAYABLE TO:

\* Warrant Date 01/01/2017

Betty Jane Horning, Collector Town of Mansfield 7691 Toad Hollow Rd Little Valley, NY 14755 716-938-9360 716-257-9288

#### TO PAY IN PERSON

Monday 9:30AM-3:30PM Thursday 5PM-8PM Saturday 9AM-1PM At Mansfield Town Hall 7691 Toad Hollow Rd

Bowen Eugene R Bowen Sheila A PO Box 173

Westons Mills, NY 14788

## SWIS S/B/L ADDRESS & LEGAL DESCRIPTION & CK DIGIT

37.003-1-10 046000 Address: Bailey Hill Rd Town of: Mansfield Ellicottville Cent School:

NYS Tax & Finance School District Code:

17,000

100.00

17,000

314 - Rural vac<10 Roll Sect. 1 6.17

Parcel Acreage: Account No.

**Estimated State Aid:** 

**Bank Code** 

CNTY 21,300,484

TOWN 143,891

#### PROPERTY TAXPAYER'S BILL OF RIGHTS

The Total Assessed Value of this property is:

The Uniform Percentage of Value used to establish assessments in your municipality was: The assessor estimates the Full Market Value of this property as of July 1, 2015 was:

If you feel your assessment is too high, you have the right to seek a reduction in the future. For further information, please talk to your assessor or go to www.cattco.org/real\_property. Please note that the period for filing complaints

on the above assessment has passed.

For more information, call your assessor at 716/307-3959

Value Tax Purpose Full Value Estimate Value Exemption Exemption Tax Purpose Full Value Estimate

PROPERTY TAXES	<u>S</u>		% Change From	Taxable Assessed Value or Units	Rates per \$1000	
Taxing Purpose		Total Tax Levy	Prior Year		or per Unit	Tax Amount
County Tax - 2017		54,596,538	2.2	17,000.00	12.855235	218.54
Town Tax - 2017		609,801	10.4	17,000.00	5.099040	86.68
Fire	TOTAL	55,000	1.0	17,000.00	1.249200	21.24
If 65 or over, and this is your primary residence, you may be						
eligible for a Sr. Citizen exemption. You must apply by 3/1.						

Property description(s): 16 04 07

PENALTY SCHEDULE	Penaity/Interest	<u>Amount</u>	Total Due
Due By: 01/31/2017	0.00	326.46	326.46
02/28/2017	3.26	326.46	329.72
03/31/2017	6.53	326.46	332.99

TOTAL TAXES DUE

\$326,46

Apply For Third Party Notification By: 11/01/2017

## CHECK BOX [ ] AND RETURN ENTIRE BILL FOR RECEIPT

Bill No. 000109 2017 TOWN & COUNTY TAXES 046000 RECEIVER'S STUB 37.003-1-10 Mansfield Town of: Pay By: 01/31/2017 **Bank Code** 0.00 326.46 326.46 School: Ellicottville Cent 02/28/2017 3.26 326.46 329.72 Property Address: Bailey Hill Rd TOTAL TAXES DUE 03/31/2017 326.46 332.99 6.53 \$326.46

Bowen Eugene R Bowen Sheila A PO Box 173 Westons Mills, NY 14788



\* For Fiscal Year 01/01/2017 to 12/31/2017

\* Warrant Date 01/01/2017

Bill No. Sequence No.

000110 98

Page No. 1 of 1

# MAKE CHECKS PAYABLE TO:

Betty Jane Horning, Collector Town of Mansfield 7691 Toad Hollow Rd Little Valley, NY 14755 716-938-9360 716-257-9288

#### TO PAY IN PERSON

Monday 9:30AM-3:30PM Thursday 5PM-8PM Saturday 9AM-1PM At Mansfield Town Hall 7691 Toad Hollow Rd

## SWIS S/B/L ADDRESS & LEGAL DESCRIPTION & CK DIGIT

36.020-1-6 046000

Address: 7660 Toad Hollow Rd

Town of: Mansfield Catt-LV Central School:

NYS Tax & Finance School District Code:

30,000

100.00

30,000

260 - Seasonal res Roll Sect. 1 **Parcel Dimensions:** 

Account No.

75.00 X 160.00

**Bank Code** 

**Estimated State Aid:** 

CNTY 21,300,484 TOWN 143,891

PROPERTY TAXPAYER'S BILL OF RIGHTS

PO Box 512

Bowen Family Assoc

Zirconia, NC 28790

Attn: Laura Armstrong

The Total Assessed Value of this property is:

The Uniform Percentage of Value used to establish assessments in your municipality was:

The assessor estimates the Full Market Value of this property as of July 1, 2015 was:

If you feel your assessment is too high, you have the right to seek a reduction in the future. For further information, please talk to your assessor or go to www.cattco.org/real\_property. Please note that the period for filing complaints on the above assessment has passed.

Value Tax Purpose Full Value Estimate Value Exemption Exemption Tax Purpose Full Value Estimate

PROPERTY TAXE	<u>S</u>		% Change From	Taxable Assessed Value or Units	Rates per \$1000	
Taxing Purpose		Total Tax Levy	Prior Year		or per Unit	Tax Amount
County Tax - 2017		54,596,538	2.2	30,000.00	12.855235	385.66
Town Tax - 2017		609,801	10.4	30,000.00	5.099040	152.97
Fire	TOTAL	55,000	1.0	30,000.00	1.249200	37.48
If 65 or over, and this	If 65 or over, and this is your primary residence, you may be					
eligible for a Sr. Citizen exemption. You must apply by 3/1.						
For more information, call your assessor at 716/307-3959						

Property description(s): 39 04 07

Penalty/Interest	Amount	<u> 1 otal Due</u>
0.00	576.11	576.11
5.76	576.11	581.87
11.52	576.11	587.63
	<b>0.00</b> 5.76	<b>0.00 576.11</b> 5.76 576.11

TOTAL TAXES DUE

\$576.11

Apply For Third Party Notification By: 11/01/2017

## CHECK BOX [ ] AND RETURN ENTIRE BILL FOR RECEIPT

Bill No. 000110 2017 TOWN & COUNTY TAXES 046000 RECEIVER'S STUB 36.020-1-6 Mansfield Town of: Pay By: 01/31/2017 **Bank Code** 0.00 576.11 576.11 School: Catt-LV Central 02/28/2017 5.76 576.11 581.87 Property Address: 7660 Toad Hollow Rd TOTAL TAXES DUE 576.11 03/31/2017 11.52 587.63 \$576.11

Bowen Family Assoc Attn: Laura Armstrong PO Box 512 Zirconia, NC 28790



\* For Fiscal Year 01/01/2017 to 12/31/2017

\* Warrant Date 01/01/2017

Bill No. Sequence No.

000111

Page No.

99

1 of 1

#### MAKE CHECKS PAYABLE TO:

Betty Jane Horning, Collector Town of Mansfield 7691 Toad Hollow Rd Little Valley, NY 14755 716-938-9360 716-257-9288

#### TO PAY IN PERSON

Monday 9:30AM-3:30PM Thursday 5PM-8PM Saturday 9AM-1PM At Mansfield Town Hall 7691 Toad Hollow Rd

Bowen Richard **Bowen Beverly** 

7646 Ellicottville Maples Rd Little Valley, NY 14755

## SWIS S/B/L ADDRESS & LEGAL DESCRIPTION & CK DIGIT

37.003-1-50.1 046000

Address: 7646 Ellicottville-Maples Rd

Town of: Mansfield Ellicottville Cent School:

NYS Tax & Finance School District Code:

106,000

100.00

106,000

210 - 1 Family Res Roll Sect. 1 **Parcel Dimensions:** 200.00 X 183.00

Account No.

**Bank Code** 

**Estimated State Aid:** 

CNTY 21,300,484

TOWN 143,891

PROPERTY TAXPAYER'S BILL OF RIGHTS The Total Assessed Value of this property is:

For more information, call your assessor at 716/307-3959

The Uniform Percentage of Value used to establish assessments in your municipality was: The assessor estimates the Full Market Value of this property as of July 1, 2015 was:

If you feel your assessment is too high, you have the right to seek a reduction in the future. For further information, please talk to your assessor or go to www.cattco.org/real\_property. Please note that the period for filing complaints on the above assessment has passed.

Exemption	<u>Value                                    </u>	<u>Exemption</u>	Value <u>Tax Purpose</u>	Full Value Estimate
Vet War Ct	12,000 COUNTY/TOWN 12,000	Aged C/t/s	32,900 COUNTY	32,900
Aged C/t/s	32,900 TOWN 32,900			

PROPERTY TAXES	<u>S</u>		% Change From	Taxable Assessed Value or Units	Rates per \$1000	
Taxing Purpose		Total Tax Levy	Prior Year		or per Unit	Tax Amount
County Tax - 2017		54,596,538	2.2	61,100.00	12.855235	785.45
Town Tax - 2017		609,801	10.4	61,100.00	5.099040	311.55
Fire	TOTAL	55,000	1.0	106,000.00	1.249200	132.42
If 65 or over, and this is your primary residence, you may be						
eligible for a Sr. Citizen exemption. You must apply by 3/1.						

Property description(s): 23 04 07

PENALTY SCHEDULE	renaity/interest	Amount	1 otal Due
Due By: 01/31/2017	0.00	1,229.42	1,229.42
02/28/2017	12.29	1,229.42	1,241.71
03/31/2017	24.59	1,229.42	1,254.01

TOTAL TAXES DUE

\$1,229.42

Apply For Third Party Notification By: 11/01/2017

## CHECK BOX [ ] AND RETURN ENTIRE BILL FOR RECEIPT

Bill No. 000111 2017 TOWN & COUNTY TAXES 046000 37.003-1-50.1 RECEIVER'S STUB Mansfield Town of: Pay By: 01/31/2017 **Bank Code** 0.00 1,229,42 1,229,42 School: Ellicottville Cent 02/28/2017 12.29 1,229.42 1,241.71 Property Address: TOTAL TAXES DUE 7646 Ellicottville-Maples Rd 24.59 1,229.42 1,254.01 03/31/2017 \$1,229.42

Bowen Richard Bowen Beverly 7646 Ellicottville Maples Rd Little Valley, NY 14755



\* For Fiscal Year 01/01/2017 to 12/31/2017

\* Warrant Date 01/01/2017

Bill No. Sequence No.

000112

Page No.

100 1 of 1

#### MAKE CHECKS PAYABLE TO:

Betty Jane Horning, Collector Town of Mansfield 7691 Toad Hollow Rd Little Valley, NY 14755 716-938-9360 716-257-9288

#### TO PAY IN PERSON

Monday 9:30AM-3:30PM Thursday 5PM-8PM Saturday 9AM-1PM At Mansfield Town Hall 7691 Toad Hollow Rd

Bowman Kevin J Bowman Pamela J 166 Brush Creek Dr Williamsville, NY 14221

## SWIS S/B/L ADDRESS & LEGAL DESCRIPTION & CK DIGIT

55.001-2-29.10 046000 Address: 7286 Bibbs Rd Town of: Mansfield Ellicottville Cent School:

NYS Tax & Finance School District Code:

240 - Rural res Roll Sect. 1

Parcel Acreage: 32.16 Account No. 0657

**Bank Code** 

CNTY 21,300,484 **Estimated State Aid:** 

590,000

100.00

590,000

TOWN 143,891

PROPERTY TAXPAYER'S BILL OF RIGHTS

The Total Assessed Value of this property is:

The Uniform Percentage of Value used to establish assessments in your municipality was:

The assessor estimates the Full Market Value of this property as of July 1, 2015 was:

If you feel your assessment is too high, you have the right to seek a reduction in the future. For further information, please talk to your assessor or go to www.cattco.org/real\_property. Please note that the period for filing complaints on the above assessment has passed.

For more information, call your assessor at 716/307-3959

Value Tax Purpose Full Value Estimate Value Exemption Exemption Tax Purpose Full Value Estimate

PROPERTY TAXES <u>Taxing Purpose</u>	Total Tax Levy	% Change From <u>Prior Year</u>	Taxable Assessed Value or Units	Rates per \$1000 or per Unit	Tax Amount		
County Tax - 2017	54,596,538	2.2	590,000.00	12.855235	7,584.59		
Town Tax - 2017	609,801	10.4	590,000.00	5.099040	3,008.43		
Evil Fire Protection TOTAL	24,291	0.0	590,000.00	.525293	309.92		
If 65 or over, and this is your primary residence, you may be							
eligible for a Sr. Citizen exemption. You must apply by 3/1.							

Property description(s): 02/10 04 07

PENALT	Y SCHEDULE	Penalty/Interest	Amount	Total Due
<b>Due By:</b>	01/31/2017	0.00	10,902.94	10,902.94
	02/28/2017	109.03	10,902.94	11,011.97
	03/31/2017	218.06	10,902.94	11,121.00
	03/31/2017	218.00	10,902.94	11,121.

TOTAL TAXES DUE

\$10,902.94

Apply For Third Party Notification By: 11/01/2017

#### CHECK BOX [ ] AND RETURN ENTIRE BILL FOR RECEIPT

2017 TOWN & COUNTY TAXES RECEIVER'S STUB Mansfield Town of: Pay By: 01/31/2017 0.00 10,902,94 10,902,94 School: Ellicottville Cent 02/28/2017 109.03 10,902.94 11,011.97 Property Address: 7286 Bibbs Rd

10,902.94 218.06 11,121.00 03/31/2017

TOTAL TAXES DUE

046000 55.001-2-29.10

Bill No.

**Bank Code** 

\$10,902.94

000112

Bowman Kevin J Bowman Pamela J 166 Brush Creek Dr Williamsville, NY 14221



\* For Fiscal Year 01/01/2017 to 12/31/2017

Bill No. Sequence No.

000113 101

Page No. 1 of 1

MAKE CHECKS PAYABLE TO:

\* Warrant Date 01/01/2017

Betty Jane Horning, Collector Town of Mansfield 7691 Toad Hollow Rd Little Valley, NY 14755 716-938-9360 716-257-9288

#### TO PAY IN PERSON

Monday 9:30AM-3:30PM Thursday 5PM-8PM Saturday 9AM-1PM At Mansfield Town Hall 7691 Toad Hollow Rd

Brachmann Robert Brachmann Barbar 7590 Ellicottville-Maples Little Valley, NY 14755

## SWIS S/B/L ADDRESS & LEGAL DESCRIPTION & CK DIGIT

37.003-1-43 046000 Address: 7590 Maples Rd Town of: Mansfield Ellicottville Cent School:

NYS Tax & Finance School District Code:

210 - 1 Family Res Roll Sect. 1 1.06

Parcel Acreage:

Account No.

**Bank Code** 

**Estimated State Aid:** 

76,000

100.00

76,000

CNTY 21,300,484

TOWN 143,891

PROPERTY TAXPAYER'S BILL OF RIGHTS The Total Assessed Value of this property is:

For more information, call your assessor at 716/307-3959

The Uniform Percentage of Value used to establish assessments in your municipality was:

The assessor estimates the Full Market Value of this property as of July 1, 2015 was:

If you feel your assessment is too high, you have the right to seek a reduction in the future. For further information, please talk to your assessor or go to www.cattco.org/real\_property. Please note that the period for filing complaints on the above assessment has passed.

Value Tax Purpose Full Value Estimate Exemption

Value Exemption Tax Purpose Full Value Estimate

PROPERTY TAXES	<u>S</u>		% Change From	Taxable Assessed Value or Units	Rates per \$1000	
Taxing Purpose		Total Tax Levy	Prior Year		or per Unit	Tax Amount
County Tax - 2017		54,596,538	2.2	76,000.00	12.855235	977.00
Town Tax - 2017		609,801	10.4	76,000.00	5.099040	387.53
Fire	TOTAL	55,000	1.0	76,000.00	1.249200	94.94
If 65 or over, and this is your primary residence, you may be						
eligible for a Sr. Citizen exemption. You must apply by 3/1.						

Property description(s): 23 04 07

PENALTY SCHEDULE	renaity/interest	Amount	Total Due
Due By: 01/31/2017	0.00	1,459.47	1,459.47
02/28/2017	14.59	1,459.47	1,474.06
03/31/2017	29.19	1,459.47	1,488.66

TOTAL TAXES DUE

\$1,459.47

Apply For Third Party Notification By: 11/01/2017

## CHECK BOX [ ] AND RETURN ENTIRE BILL FOR RECEIPT

Bill No. 000113 2017 TOWN & COUNTY TAXES 046000 RECEIVER'S STUB 37.003-1-43 Mansfield Town of: Pay By: 01/31/2017 **Bank Code** 0.00 1,459,47 1,459,47 School: Ellicottville Cent 02/28/2017 14.59 1,459.47 1,474.06 Property Address: TOTAL TAXES DUE 7590 Maples Rd 03/31/2017 29.19 1,459.47 1,488.66 \$1,459.47

Brachmann Robert Brachmann Barbar 7590 Ellicottville-Maples Little Valley, NY 14755



\* For Fiscal Year 01/01/2017 to 12/31/2017

\* Warrant Date 01/01/2017

Bill No. Sequence No.

000114 102

nence No. 102 Page No. 1 of 1

#### MAKE CHECKS PAYABLE TO:

Betty Jane Horning, Collector Town of Mansfield 7691 Toad Hollow Rd Little Valley, NY 14755 716-938-9360 716-257-9288

#### TO PAY IN PERSON

Monday 9:30AM-3:30PM Thursday 5PM-8PM Saturday 9AM-1PM At Mansfield Town Hall 7691 Toad Hollow Rd SWIS S/B/L ADDRESS & LEGAL DESCRIPTION & CK DIGIT

04600045.018-1-39Address:6661 W Hill RdTown of:MansfieldSchool:Catt-LV Central

**NYS Tax & Finance School District Code:** 

32,800

100.00

32,800

210 - 1 Family Res Roll Sect. 1
Parcel Acreage: 1.86

Parcel Acreage: Account No. 0509

**Estimated State Aid:** 

Bank Code

CNTY 21,300,484

TOWN 143,891

Braun Daniel 304 Nagel Dr Cheektowaga

Cheektowaga, NY 14225

PROPERTY TAXPAYER'S BILL OF RIGHTS

The Total Assessed Value of this property is:

The Uniform Percentage of Value used to establish assessments in your municipality was:

The assessor estimates the Full Market Value of this property as of July 1, 2015 was:

If you feel your assessment is too high, you have the right to seek a reduction in the future. For further information, please talk to your assessor or go to www.cattco.org/real\_property. Please note that the period for filing complaints on the above assessment has passed.

Exemption Value Tax Purpose Full Value Estimate Exemption Value Tax Purpose Full Value Estimate

PROPERTY TAXES			% Change From	Taxable Assessed Value or Units	Rates per \$1000			
Taxing Purpose		Total Tax Levy	Prior Year		or per Unit	Tax Amount		
County Tax - 2017		54,596,538	2.2	32,800.00	12.855235	421.65		
Town Tax - 2017		609,801	10.4	32,800.00	5.099040	167.25		
L.v. Fire Protection	TOTAL	21,500	0.0	32,800.00	.696210	22.84		
If 65 or over, and this is	If 65 or over, and this is your primary residence, you may be							
eligible for a Sr. Citizen exemption. You must apply by 3/1.								
For more information, c	For more information, call your assessor at 716/307-3959							

Property description(s): 59 04 07 Indian Village Sub Div

Penalty/Interest	Amount	<u> 1 otal Due</u>
0.00	611.74	611.74
6.12	611.74	617.86
12.23	611.74	623.97
	<b>0.00</b> 6.12	<b>0.00 611.74</b> 6.12 611.74

TOTAL TAXES DUE

\$611.74

Apply For Third Party Notification By: 11/01/2017

Taxes paid by \_\_\_\_\_CA CH

## CHECK BOX [ ] AND RETURN ENTIRE BILL FOR RECEIPT

Bill No. 000114 2017 TOWN & COUNTY TAXES 046000 RECEIVER'S STUB 45.018-1-39 Mansfield Town of: Pay By: 01/31/2017 **Bank Code** 0.00 611.74 611.74 School: Catt-LV Central 02/28/2017 6.12 611.74 617.86 Property Address: 6661 W Hill Rd TOTAL TAXES DUE 03/31/2017 12.23 623.97 611.74 \$611.74

Braun Daniel 304 Nagel Dr

Cheektowaga, NY 14225



\* For Fiscal Year 01/01/2017 to 12/31/2017

\* Warrant Date 01/01/2017

Bill No. Sequence No.

000115 103

Page No. 1 of 1

#### MAKE CHECKS PAYABLE TO:

Betty Jane Horning, Collector Town of Mansfield 7691 Toad Hollow Rd Little Valley, NY 14755 716-938-9360 716-257-9288

#### TO PAY IN PERSON

Monday 9:30AM-3:30PM Thursday 5PM-8PM Saturday 9AM-1PM At Mansfield Town Hall 7691 Toad Hollow Rd

## SWIS S/B/L ADDRESS & LEGAL DESCRIPTION & CK DIGIT

36.004-1-37.1 046000 Address: Otto-Maples Rd Town of: Mansfield Catt-LV Central School:

NYS Tax & Finance School District Code:

314 - Rural vac<10 Roll Sect. 1

Parcel Acreage: 10.00 Account No.

**Bank Code** 

CNTY 21,300,484 **Estimated State Aid:** 

TOWN 143,891

PROPERTY TAXPAYER'S BILL OF RIGHTS The Total Assessed Value of this property is:

For more information, call your assessor at 716/307-3959

Brennan John

Ellicottville, NY 14731

PO Box 185

21,000 The Uniform Percentage of Value used to establish assessments in your municipality was: 100.00 The assessor estimates the Full Market Value of this property as of July 1, 2015 was: 21,000

If you feel your assessment is too high, you have the right to seek a reduction in the future. For further information, please talk to your assessor or go to www.cattco.org/real\_property. Please note that the period for filing complaints on the above assessment has passed.

Value Tax Purpose Full Value Estimate Value Exemption Exemption Tax Purpose Full Value Estimate

PROPERTY TAXE	<u>S</u>		% Change From	Taxable Assessed Value or Units	Rates per \$1000	
<b>Taxing Purpose</b>		Total Tax Levy	Prior Year	Tunus Tabbesseu Vuide 62 Cinus	or per Unit	Tax Amount
County Tax - 2017		54,596,538	2.2	21,000.00	12.855235	269.96
Town Tax - 2017		609,801	10.4	21,000.00	5.099040	107.08
Fire	TOTAL	55,000	1.0	21,000.00	1.249200	26.23
If 65 or over, and this is your primary residence, you may be						
eligible for a Sr. Citizen exemption. You must apply by 3/1.						

Property description(s): 56 04 07

PENALTY SCHEDULE	renaity/interest	Amount	Total Due
Due By: 01/31/2017	0.00	403.27	403.27
02/28/2017	4.03	403.27	407.30
03/31/2017	8.07	403.27	411.34

TOTAL TAXES DUE

\$403.27

Apply For Third Party Notification By: 11/01/2017

#### CHECK BOX [ ] AND RETURN ENTIRE BILL FOR RECEIPT

Bill No. 000115 2017 TOWN & COUNTY TAXES 046000 36.004-1-37.1 RECEIVER'S STUB Mansfield Town of: Pay By: 01/31/2017 **Bank Code** 0.00 403.27 403.27 School: Catt-LV Central 02/28/2017 4.03 403.27 407.30 Property Address: TOTAL TAXES DUE Otto-Maples Rd 03/31/2017 403.27 411.34 8.07 \$403.27

Brennan John PO Box 185 Ellicottville, NY 14731



\* For Fiscal Year 01/01/2017 to 12/31/2017

\* Warrant Date 01/01/2017

Bill No. Sequence No. Page No.

000116 104

1 of 1

# MAKE CHECKS PAYABLE TO:

Betty Jane Horning, Collector Town of Mansfield 7691 Toad Hollow Rd Little Valley, NY 14755 716-938-9360 716-257-9288

#### TO PAY IN PERSON

Monday 9:30AM-3:30PM Thursday 5PM-8PM Saturday 9AM-1PM At Mansfield Town Hall 7691 Toad Hollow Rd

Brennan Robert N Brennan Rachel 333 Daniel Dr

North Tonawanda, NY 14120

## SWIS S/B/L ADDRESS & LEGAL DESCRIPTION & CK DIGIT

46.001-1-14 046000

Address: 7064 Ellicottville-Maples Rd

Town of: Mansfield Ellicottville Cent School:

NYS Tax & Finance School District Code:

242 - Rurl res&rec Roll Sect. 1

12.90

Parcel Acreage: Account No.

**Bank Code** 

CNTY 21,300,484 **Estimated State Aid:** 

436,900

TOWN 143,891

PROPERTY TAXPAYER'S BILL OF RIGHTS The Total Assessed Value of this property is:

The Uniform Percentage of Value used to establish assessments in your municipality was: 100.00 The assessor estimates the Full Market Value of this property as of July 1, 2015 was: 436,900

If you feel your assessment is too high, you have the right to seek a reduction in the future. For further information, please talk to your assessor or go to www.cattco.org/real\_property. Please note that the period for filing complaints

on the above assessment has passed.

For more information, call your assessor at 716/307-3959

Value Tax Purpose Full Value Estimate Value Exemption Exemption Tax Purpose Full Value Estimate

PROPERTY TAXES <u>Taxing Purpose</u>	Total Tax Levy	% Change From <u>Prior Year</u>	<b>Taxable Assessed Value or Units</b>	Rates per \$1000 or per Unit	Tax Amount
County Tax - 2017	54,596,538	2.2	436,900.00	12.855235	5,616.45
Town Tax - 2017	609,801	10.4	436,900.00	5.099040	2,227.77
Evil Fire Protection TOTAL	24,291	0.0	436,900.00	.525293	229.50
If 65 or over, and this is your primar	ry residence, you may be				
eligible for a Sr. Citizen exemption.	You must apply by 3/1.				

Property description(s): 04/05/12 04 07

Penalty/Interest	<u>Amount</u>	Total Due
0.00	8,073.72	8,073.72
80.74	8,073.72	8,154.46
161.47	8,073.72	8,235.19
	<b>0.00</b> 80.74	0.00         8,073.72           80.74         8,073.72

TOTAL TAXES DUE

\$8,073.72

Apply For Third Party Notification By: 11/01/2017

#### CHECK BOX [ ] AND RETURN ENTIRE BILL FOR RECEIPT

Bill No. 000116 2017 TOWN & COUNTY TAXES 046000 RECEIVER'S STUB 46.001-1-14 Mansfield Town of: Pay By: 01/31/2017 **Bank Code** 0.00 8.073.72 8.073.72 School: Ellicottville Cent 02/28/2017 80.74 8,073.72 8,154.46 Property Address: TOTAL TAXES DUE 7064 Ellicottville-Maples Rd 03/31/2017 161.47 8,073.72 8,235.19 \$8,073.72

Brennan Robert N Brennan Rachel 333 Daniel Dr North Tonawanda, NY 14120



\* For Fiscal Year 01/01/2017 to 12/31/2017

\* Warrant Date 01/01/2017

Bill No. Sequence No.

000118 105

Page No. 1 of 1

#### MAKE CHECKS PAYABLE TO:

Betty Jane Horning, Collector Town of Mansfield 7691 Toad Hollow Rd Little Valley, NY 14755 716-938-9360 716-257-9288

#### TO PAY IN PERSON

Monday 9:30AM-3:30PM Thursday 5PM-8PM Saturday 9AM-1PM At Mansfield Town Hall 7691 Toad Hollow Rd

SWIS S/B/L ADDRESS & LEGAL DESCRIPTION & CK DIGIT

36.004-1-20.2 046000 Address: 7721 Cross Rd Town of: Mansfield Ellicottville Cent School:

NYS Tax & Finance School District Code:

180,000

100.00

210 - 1 Family Res Roll Sect. 1

14.75

Parcel Acreage:

Account No. 0567

**Bank Code** 

CNTY 21,300,484 **Estimated State Aid:** 

TOWN 143,891

## PROPERTY TAXPAYER'S BILL OF RIGHTS

Bridge Carol G

14 Shelbourne Ct Williamsville, NY 14221

The Total Assessed Value of this property is:

The Uniform Percentage of Value used to establish assessments in your municipality was: The assessor estimates the Full Market Value of this property as of July 1, 2015 was:

180,000 If you feel your assessment is too high, you have the right to seek a reduction in the future. For further information, please talk to your assessor or go to www.cattco.org/real\_property. Please note that the period for filing complaints

on the above assessment has passed.

For more information, call your assessor at 716/307-3959

Value Tax Purpose Full Value Estimate Value Exemption Exemption Tax Purpose Full Value Estimate

PROPERTY TAXES  Taxing Purpose	Total Tax Levy	% Change From <u>Prior Year</u>	Taxable Assessed Value or Units	Rates per \$1000 or per Unit	Tax Amount
County Tax - 2017	54,596,538	2.2	180,000.00	12.855235	2,313.94
Town Tax - 2017	609,801	10.4	180,000.00	5.099040	917.83
Fire TO	OTAL 55,000	1.0	180,000.00	1.249200	224.86
If 65 or over, and this is yo	our primary residence, you may	be			
eligible for a Sr. Citizen ex	kemption. You must apply by 3/	/1.			

Property description(s): 31 04 07

Penalty/Interest	Amount	<u> 1 otal Due</u>
0.00	3,456.63	3,456.63
34.57	3,456.63	3,491.20
69.13	3,456.63	3,525.76
	<b>0.00</b> 34.57	0.00     3,456.63       34.57     3,456.63

TOTAL TAXES DUE

\$3,456.63

Apply For Third Party Notification By: 11/01/2017

#### CHECK BOX [ ] AND RETURN ENTIRE BILL FOR RECEIPT

Bill No. 000118 2017 TOWN & COUNTY TAXES 046000 36.004-1-20.2 RECEIVER'S STUB Mansfield Town of: Pay By: 01/31/2017 **Bank Code** 0.00 3,456.63 3,456.63 School: Ellicottville Cent 02/28/2017 34.57 3,456.63 3,491.20 Property Address: 7721 Cross Rd TOTAL TAXES DUE 03/31/2017 69.13 3,525.76 3,456,63 \$3,456.63

Bridge Carol G 14 Shelbourne Ct Williamsville, NY 14221



\* For Fiscal Year 01/01/2017 to 12/31/2017

\* Warrant Date 01/01/2017

Bill No. Sequence No.

000119 106

Page No.

1 of 1

#### MAKE CHECKS PAYABLE TO:

Betty Jane Horning, Collector Town of Mansfield 7691 Toad Hollow Rd Little Valley, NY 14755 716-938-9360 716-257-9288

#### TO PAY IN PERSON

Monday 9:30AM-3:30PM Thursday 5PM-8PM Saturday 9AM-1PM At Mansfield Town Hall 7691 Toad Hollow Rd

Brindisi Anthony A 330 Deerwood Ln Grand Island, NY 14072

## SWIS S/B/L ADDRESS & LEGAL DESCRIPTION & CK DIGIT

55.001-1-16.23 046000

Address: 1347 Dublin Meadows Rd

Town of: Mansfield Ellicottville Cent School:

NYS Tax & Finance School District Code:

217,900

100.00

217,900

210 - 1 Family Res Roll Sect. 1

Parcel Acreage: 1.10

Account No.

**Bank Code** 

CNTY 21,300,484 **Estimated State Aid:** 

TOWN 143,891

PROPERTY TAXPAYER'S BILL OF RIGHTS

The Total Assessed Value of this property is:

The Uniform Percentage of Value used to establish assessments in your municipality was: The assessor estimates the Full Market Value of this property as of July 1, 2015 was:

If you feel your assessment is too high, you have the right to seek a reduction in the future. For further information, please talk to your assessor or go to www.cattco.org/real\_property. Please note that the period for filing complaints

on the above assessment has passed.

For more information, call your assessor at 716/307-3959

Value Tax Purpose Full Value Estimate Value Exemption Exemption Tax Purpose Full Value Estimate

PROPERTY TAXES Taxing Purpose	Total Tax Levy	% Change From Prior Year	Taxable Assessed Value or Units	Rates per \$1000 or per Unit	Tax Amount
Tuning Turpose	Total Tax Esty	11101 1011		or per eme	Tun mount
County Tax - 2017	54,596,538	2.2	217,900.00	12.855235	2,801.16
Town Tax - 2017	609,801	10.4	217,900.00	5.099040	1,111.08
L.v. Fire Protection TOTA	AL 21,500	0.0	217,900.00	.696210	151.70
If 65 or over, and this is your	primary residence, you may be				
eligible for a Sr. Citizen exen	aption. You must apply by 3/1.				

Property description(s): 17 04 07

Penalty/Interest	<u>Amount</u>	Total Due
0.00	4,063.94	4,063.94
40.64	4,063.94	4,104.58
81.28	4,063.94	4,145.22
	<b>0.00</b> 40.64	<b>0.00 4,063.94</b> 40.64 4,063.94

TOTAL TAXES DUE

\$4,063.94

Apply For Third Party Notification By: 11/01/2017

#### CHECK BOX [ ] AND RETURN ENTIRE BILL FOR RECEIPT

Bill No. 000119 2017 TOWN & COUNTY TAXES 046000 55.001-1-16.23 RECEIVER'S STUB Mansfield Town of: Pay By: 01/31/2017 **Bank Code** 0.00 4,063,94 4.063.94 School: Ellicottville Cent 02/28/2017 40.64 4,063.94 4,104.58 Property Address: 1347 Dublin Meadows Rd TOTAL TAXES DUE 4,145.22 03/31/2017 81.28 4,063.94 \$4,063.94

Brindisi Anthony A 330 Deerwood Ln Grand Island, NY 14072



\* For Fiscal Year 01/01/2017 to 12/31/2017

\* Warrant Date 01/01/2017

Bill No. Sequence No.

000120 107

Page No.

1 of 1

# MAKE CHECKS PAYABLE TO:

Betty Jane Horning, Collector Town of Mansfield 7691 Toad Hollow Rd Little Valley, NY 14755 716-938-9360 716-257-9288

#### TO PAY IN PERSON

Monday 9:30AM-3:30PM Thursday 5PM-8PM Saturday 9AM-1PM At Mansfield Town Hall 7691 Toad Hollow Rd

# SWIS S/B/L ADDRESS & LEGAL DESCRIPTION & CK DIGIT

46.003-1-17.2 046000

Address: 6938 Ellicottville-Maples Rd

Town of: Mansfield Ellicottville Cent School:

NYS Tax & Finance School District Code:

152,100

100.00

152,100

210 - 1 Family Res Roll Sect. 1

Parcel Acreage:

Account No.

3.25

**Bank Code** 

CNTY 21,300,484 **Estimated State Aid:** 

TOWN 143,891

PROPERTY TAXPAYER'S BILL OF RIGHTS

Briselden Thomas D

Northeast, PA 16428

Briselden Janet M 190 Sunset Beach Rd

The Total Assessed Value of this property is:

For more information, call your assessor at 716/307-3959

The Uniform Percentage of Value used to establish assessments in your municipality was: The assessor estimates the Full Market Value of this property as of July 1, 2015 was:

If you feel your assessment is too high, you have the right to seek a reduction in the future. For further information, please talk to your assessor or go to www.cattco.org/real\_property. Please note that the period for filing complaints on the above assessment has passed.

Value Tax Purpose Full Value Estimate Value Exemption Exemption Tax Purpose Full Value Estimate

PROPERTY TAXES  Taxing Purpose	Total Tax Levy	% Change From <u>Prior Year</u>	<b>Taxable Assessed Value or Units</b>	Rates per \$1000 or per Unit	Tax Amount
County Tax - 2017	54,596,538	2.2	152,100.00	12.855235	1,955.28
Town Tax - 2017	609,801	10.4	152,100.00	5.099040	775.56
School Relevy					1,404.46
Evil Fire Protection TOTAL	24,291	0.0	152,100.00	.525293	79.90
If 65 or over, and this is your primar	ry residence, you may be				
eligible for a Sr. Citizen exemption.	You must apply by 3/1.				

Property description(s): 04 04 07 Hwy Approp 1021/84 PENALTY SCHEDULE Penalty/Interest Amount **Total Due** Due By: 01/31/2017 0.00 4,215.20 4.215.20 02/28/2017 4,215.20 4,257.35 42.15 03/31/2017 84.30 4,215.20 4,299.50

TOTAL TAXES DUE

84.30

\$4,215.20

\$4,215.20

Apply For Third Party Notification By: 11/01/2017

4,299.50

#### CHECK BOX [ ] AND RETURN ENTIRE BILL FOR RECEIPT

Bill No. 000120 2017 TOWN & COUNTY TAXES 046000 46.003-1-17.2 RECEIVER'S STUB Mansfield Town of: Pay By: 01/31/2017 **Bank Code** 0.00 4.215.20 4.215.20 School: Ellicottville Cent 02/28/2017 42.15 4,215.20 4,257.35 Property Address: TOTAL TAXES DUE 6938 Ellicottville-Maples Rd

03/31/2017

Briselden Thomas D Briselden Janet M 190 Sunset Beach Rd Northeast, PA 16428



4,215.20

\* For Fiscal Year 01/01/2017 to 12/31/2017

\* Warrant Date 01/01/2017

Bill No. Sequence No.

000121 108 1 of 1

Page No.

MAKE CHECKS PAYABLE TO:

Betty Jane Horning, Collector Town of Mansfield 7691 Toad Hollow Rd Little Valley, NY 14755 716-938-9360 716-257-9288

#### TO PAY IN PERSON

Monday 9:30AM-3:30PM Thursday 5PM-8PM Saturday 9AM-1PM At Mansfield Town Hall 7691 Toad Hollow Rd

Brooks Guv C Brooks Heather J 7816 Erdman Hill Rd Little Valley, NY 14755

## SWIS S/B/L ADDRESS & LEGAL DESCRIPTION & CK DIGIT

37.003-1-3 046000

Address: 7816 Erdman Hill Rd

Town of: Mansfield Ellicottville Cent School:

NYS Tax & Finance School District Code:

65,000

65,000

210 - 1 Family Res Roll Sect. 1

Parcel Acreage: Account No.

**Bank Code** 

CNTY 21,300,484 **Estimated State Aid:** 

1.09

TOWN 143,891

#### PROPERTY TAXPAYER'S BILL OF RIGHTS

The Total Assessed Value of this property is:

The Uniform Percentage of Value used to establish assessments in your municipality was: 100.00 The assessor estimates the Full Market Value of this property as of July 1, 2015 was:

If you feel your assessment is too high, you have the right to seek a reduction in the future. For further information, please talk to your assessor or go to www.cattco.org/real\_property. Please note that the period for filing complaints on the above assessment has passed.

For more information, call your assessor at 716/307-3959

Value Tax Purpose Full Value Estimate Value Exemption Exemption Tax Purpose Full Value Estimate

PROPERTY TAXE	<u>S</u>		% Change From	Taxable Assessed Value or Units	Rates per \$1000	
<b>Taxing Purpose</b>		Total Tax Levy	Prior Year		or per Unit	Tax Amount
County Tax - 2017		54,596,538	2.2	65,000.00	12.855235	835.59
Town Tax - 2017		609,801	10.4	65,000.00	5.099040	331.44
Fire	TOTAL	55,000	1.0	65,000.00	1.249200	81.20
If 65 or over, and thi	s is your prima	ry residence, you may be				
eligible for a Sr. Citi	zen exemption	You must apply by 3/1.				

Property description(s): 24 04 07

PENALTY SCHEDULE	Penalty/Interest	Amount	<u> 1 otal Due</u>
Due By: 01/31/2017	0.00	1,248.23	1,248.23
02/28/2017	12.48	1,248.23	1,260.71
03/31/2017	24.96	1,248.23	1,273.19

TOTAL TAXES DUE

\$1,248.23

Apply For Third Party Notification By: 11/01/2017

#### CHECK BOX [ ] AND RETURN ENTIRE BILL FOR RECEIPT

Bill No. 000121 2017 TOWN & COUNTY TAXES 046000 RECEIVER'S STUB 37.003-1-3 Mansfield Town of: Pay By: 01/31/2017 **Bank Code** 0.00 1.248.23 1,248.23 School: Ellicottville Cent 02/28/2017 12.48 1,248.23 1,260.71 Property Address: 7816 Erdman Hill Rd TOTAL TAXES DUE 03/31/2017 24.96 1,248.23 1,273.19 \$1,248.23

Brooks Guy C Brooks Heather J 7816 Erdman Hill Rd Little Valley, NY 14755



\* For Fiscal Year 01/01/2017 to 12/31/2017

\* Warrant Date 01/01/2017

Bill No. Sequence No.

000122 109

Page No. 1 of 1

#### MAKE CHECKS PAYABLE TO:

Betty Jane Horning, Collector Town of Mansfield 7691 Toad Hollow Rd Little Valley, NY 14755 716-938-9360 716-257-9288

#### TO PAY IN PERSON

Monday 9:30AM-3:30PM Thursday 5PM-8PM Saturday 9AM-1PM At Mansfield Town Hall 7691 Toad Hollow Rd

# SWIS S/B/L ADDRESS & LEGAL DESCRIPTION & CK DIGIT

36.003-2-21 046000

Address: 7533 Jersey Hollow Rd

Town of: Mansfield Catt-LV Central School:

NYS Tax & Finance School District Code:

240 - Rural res Roll Sect. 1

10.30

Parcel Acreage: Account No.

**Bank Code** 

CNTY 21,300,484 **Estimated State Aid:** 

TOWN 143,891

PROPERTY TAXPAYER'S BILL OF RIGHTS

Brown Lloyd E

Brown Nancy E 7533 Jersey Hollow Rd

Little Valley, NY 14755

The Total Assessed Value of this property is:

96,000 The Uniform Percentage of Value used to establish assessments in your municipality was: 100.00 The assessor estimates the Full Market Value of this property as of July 1, 2015 was: 96,000

If you feel your assessment is too high, you have the right to seek a reduction in the future. For further information, please talk to your assessor or go to www.cattco.org/real\_property. Please note that the period for filing complaints

on the above assessment has passed.

For more information, call your assessor at 716/307-3959

Value Tax Purpose Full Value Estimate Value Exemption Exemption Tax Purpose Full Value Estimate

PROPERTY TAXE	<u>S</u>		% Change From	Taxable Assessed Value or Units	Rates per \$1000	
Taxing Purpose		Total Tax Levy	Prior Year		or per Unit	Tax Amount
County Tax - 2017		54,596,538	2.2	96,000.00	12.855235	1,234.10
Town Tax - 2017		609,801	10.4	96,000.00	5.099040	489.51
Fire	TOTAL	55,000	1.0	96,000.00	1.249200	119.92
If 65 or over, and this is your primary residence, you may be						
eligible for a Sr. Citiz	en exemption.	You must apply by 3/1.				

Property description(s): 63 04 07

PENALTY SCHEDULE	renaity/interest	Amount	Total Due
Due By: 01/31/2017	0.00	1,843.53	1,843.53
02/28/2017	18.44	1,843.53	1,861.97
03/31/2017	36.87	1,843.53	1,880.40

TOTAL TAXES DUE

\$1,843.53

Apply For Third Party Notification By: 11/01/2017

#### CHECK BOX [ ] AND RETURN ENTIRE BILL FOR RECEIPT

Bill No. 000122 2017 TOWN & COUNTY TAXES 046000 RECEIVER'S STUB 36.003-2-21 Mansfield Town of: Pay By: 01/31/2017 **Bank Code** 0.00 1.843.53 1.843.53 School: Catt-LV Central 02/28/2017 18.44 1,843.53 1,861.97 Property Address: TOTAL TAXES DUE 7533 Jersey Hollow Rd 03/31/2017 1,843.53 1,880.40 36.87 \$1,843.53

Brown Lloyd E Brown Nancy E 7533 Jersey Hollow Rd Little Valley, NY 14755



\* For Fiscal Year 01/01/2017 to 12/31/2017

\* Warrant Date 01/01/2017

Bill No. Sequence No.

000124 110

Page No. 1 of 1

# MAKE CHECKS PAYABLE TO:

Betty Jane Horning, Collector Town of Mansfield 7691 Toad Hollow Rd Little Valley, NY 14755 716-938-9360 716-257-9288

#### TO PAY IN PERSON

Monday 9:30AM-3:30PM Thursday 5PM-8PM Saturday 9AM-1PM At Mansfield Town Hall 7691 Toad Hollow Rd

Brownschidle Lee A 2065 W River Rd Grand Island, NY 14072

# SWIS S/B/L ADDRESS & LEGAL DESCRIPTION & CK DIGIT

46.003-1-40.1 046000 Address: Watson Rd Town of: Mansfield Ellicottville Cent School:

NYS Tax & Finance School District Code:

25,300

100.00

25,300

314 - Rural vac<10 Roll Sect. 1 Parcel Acreage: 4.34

Account No.

**Bank Code** 

**Estimated State Aid:** 

CNTY 21,300,484

TOWN 143,891

PROPERTY TAXPAYER'S BILL OF RIGHTS

The Total Assessed Value of this property is:

For more information, call your assessor at 716/307-3959

The Uniform Percentage of Value used to establish assessments in your municipality was:

The assessor estimates the Full Market Value of this property as of July 1, 2015 was:

If you feel your assessment is too high, you have the right to seek a reduction in the future. For further information, please talk to your assessor or go to www.cattco.org/real\_property. Please note that the period for filing complaints on the above assessment has passed.

Value Tax Purpose Full Value Estimate Value Exemption Exemption Tax Purpose Full Value Estimate

PROPERTY TAXES		% Change From	Taxable Assessed Value or Units	Rates per \$1000	
Taxing Purpose	Total Tax Levy	Prior Year	Tunuse Tassessed Value of Chills	or per Unit	Tax Amount
County Tax - 2017	54,596,538	2.2	25,300.00	12.855235	325.24
Town Tax - 2017	609,801	10.4	25,300.00	5.099040	129.01
Evil Fire Protection TOTAL	24,291	0.0	25,300.00	.525293	13.29
If 65 or over, and this is your pr	imary residence, you may be				
eligible for a Sr. Citizen exempt	ion. You must apply by 3/1.				

Property description(s): 11 04 07

Penalty/Interest	<u>Amount</u>	Total Due
0.00	467.54	467.54
4.68	467.54	472.22
9.35	467.54	476.89
	<b>0.00</b> 4.68	<b>0.00 467.54</b> 4.68 467.54

TOTAL TAXES DUE

\$467.54

Apply For Third Party Notification By: 11/01/2017

### CHECK BOX [ ] AND RETURN ENTIRE BILL FOR RECEIPT

Bill No. 000124 2017 TOWN & COUNTY TAXES 046000 46.003-1-40.1 RECEIVER'S STUB Mansfield Town of: Pay By: 01/31/2017 **Bank Code** 0.00 467.54 467.54 School: Ellicottville Cent 02/28/2017 4.68 467.54 472.22 Property Address: Watson Rd TOTAL TAXES DUE 03/31/2017 9.35 467.54 476.89 \$467.54

Brownschidle Lee A 2065 W River Rd Grand Island, NY 14072



\* For Fiscal Year 01/01/2017 to 12/31/2017

\* Warrant Date 01/01/2017

Bill No. Sequence No.

000125

Page No.

111 1 of 1

### MAKE CHECKS PAYABLE TO:

Betty Jane Horning, Collector Town of Mansfield 7691 Toad Hollow Rd Little Valley, NY 14755 716-938-9360 716-257-9288

#### TO PAY IN PERSON

Monday 9:30AM-3:30PM Thursday 5PM-8PM Saturday 9AM-1PM At Mansfield Town Hall 7691 Toad Hollow Rd

SWIS S/B/L ADDRESS & LEGAL DESCRIPTION & CK DIGIT

55.001-1-10.7 046000 Address: Nys Rte 242 Town of: Mansfield Ellicottville Cent School:

NYS Tax & Finance School District Code:

14.000

100.00

14,000

314 - Rural vac<10 Roll Sect. 1 Parcel Acreage: 3.34

Account No.

**Bank Code** 

CNTY 21,300,484 **Estimated State Aid:** 

TOWN 143,891

PROPERTY TAXPAYER'S BILL OF RIGHTS

Brundage John

981 Escarpment Dr Lewiston, NY 14092

The Total Assessed Value of this property is:

The Uniform Percentage of Value used to establish assessments in your municipality was: The assessor estimates the Full Market Value of this property as of July 1, 2015 was:

If you feel your assessment is too high, you have the right to seek a reduction in the future. For further information, please talk to your assessor or go to www.cattco.org/real\_property. Please note that the period for filing complaints

on the above assessment has passed.

For more information, call your assessor at 716/307-3959

Value Tax Purpose Full Value Estimate Value Exemption Exemption Tax Purpose Full Value Estimate

PROPERTY TAXES Taxing Purpose		Total Tax Levy	% Change From <u>Prior Year</u>	Taxable Assessed Value or Units	Rates per \$1000 or per Unit	Tax Amount
County Tax - 2017		54,596,538	2.2	14,000.00	12.855235	179.97
Town Tax - 2017		609,801	10.4	14,000.00	5.099040	71.39
L.v. Fire Protection	TOTAL	21,500	0.0	14,000.00	.696210	9.75
If 65 or over, and this is your primary residence, you may be						
eligible for a Sr. Citizer	n exemption.	You must apply by 3/1.				

Property description(s): 09 04 07

PENALTY SCHEDULE	renaity/interest	Amount	1 otal Due
Due By: 01/31/2017	0.00	261.11	261.11
02/28/2017	2.61	261.11	263.72
03/31/2017	5.22	261.11	266.33

TOTAL TAXES DUE

\$261.11

Apply For Third Party Notification By: 11/01/2017

# CHECK BOX [ ] AND RETURN ENTIRE BILL FOR RECEIPT

Bill No. 000125 2017 TOWN & COUNTY TAXES 046000 55.001-1-10.7 RECEIVER'S STUB Mansfield Town of: Pay By: 01/31/2017 **Bank Code** 0.00 261.11 261.11 School: Ellicottville Cent 02/28/2017 2.61 261.11 263.72 Property Address: TOTAL TAXES DUE Nys Rte 242 03/31/2017 261.11 266.33 5.22 \$261.11

Brundage John 981 Escarpment Dr Lewiston, NY 14092



\* For Fiscal Year 01/01/2017 to 12/31/2017

\* Warrant Date 01/01/2017

Bill No. Sequence No.

000126 112

Page No.

1 of 1

# MAKE CHECKS PAYABLE TO:

Betty Jane Horning, Collector Town of Mansfield 7691 Toad Hollow Rd Little Valley, NY 14755 716-938-9360 716-257-9288

#### TO PAY IN PERSON

Monday 9:30AM-3:30PM Thursday 5PM-8PM Saturday 9AM-1PM At Mansfield Town Hall 7691 Toad Hollow Rd

# SWIS S/B/L ADDRESS & LEGAL DESCRIPTION & CK DIGIT

55.001-1-10.2 046000 Address: 7257 Nys Rte 242 Town of: Mansfield Ellicottville Cent School:

NYS Tax & Finance School District Code:

259,000

100.00

259,000

210 - 1 Family Res Roll Sect. 1

Parcel Acreage: 7.34

Account No.

**Bank Code** 

CNTY 21,300,484 **Estimated State Aid:** 

TOWN 143,891

# PROPERTY TAXPAYER'S BILL OF RIGHTS

Brundage John A

981 Escarpment Dr Lewiston, NY 14092

The Total Assessed Value of this property is:

The Uniform Percentage of Value used to establish assessments in your municipality was: The assessor estimates the Full Market Value of this property as of July 1, 2015 was:

If you feel your assessment is too high, you have the right to seek a reduction in the future. For further information, please talk to your assessor or go to www.cattco.org/real\_property. Please note that the period for filing complaints

on the above assessment has passed.

For more information, call your assessor at 716/307-3959

Value Tax Purpose Full Value Estimate Value Exemption Exemption Tax Purpose Full Value Estimate

PROPERTY TAXES			% Change From	Taxable Assessed Value or Units	Rates per \$1000	
Taxing Purpose		Total Tax Levy	Prior Year		or per Unit	Tax Amount
County Tax - 2017		54,596,538	2.2	259,000.00	12.855235	3,329.51
Town Tax - 2017		609,801	10.4	259,000.00	5.099040	1,320.65
L.v. Fire Protection	TOTAL	21,500	0.0	259,000.00	.696210	180.32
If 65 or over, and this is your primary residence, you may be						
eligible for a Sr. Citize	en exemption.	You must apply by 3/1.				

Property description(s): 10 04 07

Penalty/Interest	<u>Amount</u>	Total Due
0.00	4,830.48	4,830.48
48.30	4,830.48	4,878.78
96.61	4,830.48	4,927.09
	<b>0.00</b> 48.30	<b>0.00 4,830.48</b> 48.30 4,830.48

TOTAL TAXES DUE

\$4,830.48

Apply For Third Party Notification By: 11/01/2017

### CHECK BOX [ ] AND RETURN ENTIRE BILL FOR RECEIPT

2017 TOWN & COUNTY TAXES RECEIVER'S STUB Mansfield Town of: Pay By: 01/31/2017 School: Ellicottville Cent Property Address: 7257 Nys Rte 242

0.00 4.830.48 4.830.48 02/28/2017 48.30 4,830.48 03/31/2017 96.61 4,830.48

**Bank Code** 4,878.78 4,927.09

Bill No.

TOTAL TAXES DUE \$4,830.48

046000 55.001-1-10.2

000126

Brundage John A 981 Escarpment Dr Lewiston, NY 14092



\* For Fiscal Year 01/01/2017 to 12/31/2017

\* Warrant Date 01/01/2017

Bill No. Sequence No.

000127 113

Page No. 1 of 1

### MAKE CHECKS PAYABLE TO:

Betty Jane Horning, Collector Town of Mansfield 7691 Toad Hollow Rd Little Valley, NY 14755 716-938-9360 716-257-9288

#### TO PAY IN PERSON

Monday 9:30AM-3:30PM Thursday 5PM-8PM Saturday 9AM-1PM At Mansfield Town Hall 7691 Toad Hollow Rd

# SWIS S/B/L ADDRESS & LEGAL DESCRIPTION & CK DIGIT

55.001-1-10.6 046000 Address: Nys Rte 242 Town of: Mansfield Ellicottville Cent School:

NYS Tax & Finance School District Code:

314 - Rural vac<10 Roll Sect. 1

5.41

Parcel Acreage: Account No.

**Bank Code** 

CNTY 21,300,484 **Estimated State Aid:** 26,400

TOWN 143,891

PROPERTY TAXPAYER'S BILL OF RIGHTS The Total Assessed Value of this property is:

Brundage John A

981 Escarpment Dr Lewiston, NY 14092

The Uniform Percentage of Value used to establish assessments in your municipality was: 100.00 The assessor estimates the Full Market Value of this property as of July 1, 2015 was: 26,400

If you feel your assessment is too high, you have the right to seek a reduction in the future. For further information, please talk to your assessor or go to www.cattco.org/real\_property. Please note that the period for filing complaints

on the above assessment has passed.

For more information, call your assessor at 716/307-3959

Value Tax Purpose Full Value Estimate Value Exemption Exemption Tax Purpose Full Value Estimate

PROPERTY TAXES		% Change From	Taxable Assessed Value or Units	Rates per \$1000		
Taxing Purpose	Total Tax Levy	Prior Year		or per Unit	Tax Amount	
County Tax - 2017	54,596,538	2.2	26,400.00	12.855235	339.38	
Town Tax - 2017	609,801	10.4	26,400.00	5.099040	134.61	
L.v. Fire Protection TOTAL	21,500	0.0	26,400.00	.696210	18.38	
If 65 or over, and this is your prima	ry residence, you may be					
eligible for a Sr. Citizen exemption. You must apply by 3/1.						

Property description(s): 09 04 07

PENALTY SCHEDULE	Penalty/Interest	<b>Amount</b>	<b>Total Due</b>
Due By: 01/31/2017	0.00	492.37	492.37
02/28/2017	4.92	492.37	497.29
03/31/2017	9.85	492.37	502.22

TOTAL TAXES DUE

\$492.37

Apply For Third Party Notification By: 11/01/2017

#### CHECK BOX [ ] AND RETURN ENTIRE BILL FOR RECEIPT

Bill No. 000127 2017 TOWN & COUNTY TAXES 046000 55.001-1-10.6 RECEIVER'S STUB Mansfield Town of: Pay By: 01/31/2017 **Bank Code** 0.00 492.37 492.37 School: Ellicottville Cent 02/28/2017 4.92 492.37 497.29 Property Address: TOTAL TAXES DUE Nys Rte 242 502.22 03/31/2017 9.85 492.37 \$492.37

Brundage John A 981 Escarpment Dr Lewiston, NY 14092



\* For Fiscal Year 01/01/2017 to 12/31/2017

\* Warrant Date 01/01/2017

Bill No. Sequence No.

000128 114 1 of 1

Page No.

MAKE CHECKS PAYABLE TO:

Betty Jane Horning, Collector Town of Mansfield 7691 Toad Hollow Rd Little Valley, NY 14755 716-938-9360 716-257-9288

#### TO PAY IN PERSON

Monday 9:30AM-3:30PM Thursday 5PM-8PM Saturday 9AM-1PM At Mansfield Town Hall 7691 Toad Hollow Rd

Bryant Florence Kilburn 6321 Kahler Hill Rd Little Valley, NY 14755

# SWIS S/B/L ADDRESS & LEGAL DESCRIPTION & CK DIGIT

54.001-2-5 046000

Address: 6321 Kahler Hill Rd

Town of: Mansfield Catt-LV Central School:

NYS Tax & Finance School District Code:

210 - 1 Family Res Roll Sect. 1

Parcel Acreage: 2.67

Account No.

**Bank Code** 

**Estimated State Aid:** 

53.500

100.00

53.500

CNTY 21,300,484

TOWN 143,891

# PROPERTY TAXPAYER'S BILL OF RIGHTS

The Total Assessed Value of this property is:

The Uniform Percentage of Value used to establish assessments in your municipality was: The assessor estimates the Full Market Value of this property as of July 1, 2015 was:

If you feel your assessment is too high, you have the right to seek a reduction in the future. For further information, please talk to your assessor or go to www.cattco.org/real\_property. Please note that the period for filing complaints on the above assessment has passed.

Value Tax Purpose Full Value Estimate Value Exemption Exemption Tax Purpose Full Value Estimate

PROPERTY TAXES		% Change From	Taxable Assessed Value or Units	Rates per \$1000	
Taxing Purpose	Total Tax Levy	Prior Year		or per Unit	Tax Amount
County Tax - 2017	54,596,538	2.2	53,500.00	12.855235	687.76
Town Tax - 2017	609,801	10.4	53,500.00	5.099040	272.80
L.v. Fire Protection TO	TAL 21,500	0.0	53,500.00	.696210	37.25
If 65 or over, and this is your primary residence, you may be					
eligible for a Sr. Citizen exemption. You must apply by 3/1.					
For more information, call	your assessor at 716/307-3959				

Property description(s): 50 04 07

PENALTY SCHEDULE	renaity/interest	Amount	<u> 10tai Due</u>
Due By: 01/31/2017	0.00	997.81	997.81
02/28/2017	9.98	997.81	1,007.79
03/31/2017	19.96	997.81	1,017.77

TOTAL TAXES DUE

\$997.81

000128

\$997.81

54.001-2-5

Bill No.

**Bank Code** 

046000

TOTAL TAXES DUE

Apply For Third Party Notification By: 11/01/2017

# CHECK BOX [ ] AND RETURN ENTIRE BILL FOR RECEIPT

2017 TOWN & COUNTY TAXES RECEIVER'S STUB Mansfield Town of: Pay By: 01/31/2017 0.00 School: Catt-LV Central Property Address: 6321 Kahler Hill Rd

997.81 997.81 02/28/2017 9.98 997.81 1,007.79 1,017.77 03/31/2017 19.96 997.81

Bryant Florence Kilburn 6321 Kahler Hill Rd Little Valley, NY 14755



\* For Fiscal Year 01/01/2017 to 12/31/2017

\* Warrant Date 01/01/2017

Bill No. Sequence No.

000130 115

nence No. 115 Page No. 1 of 1

### MAKE CHECKS PAYABLE TO:

Betty Jane Horning, Collector Town of Mansfield 7691 Toad Hollow Rd Little Valley, NY 14755 716-938-9360 716-257-9288

#### TO PAY IN PERSON

Monday 9:30AM-3:30PM Thursday 5PM-8PM Saturday 9AM-1PM At Mansfield Town Hall 7691 Toad Hollow Rd

Bryant Randy C 6256 Kahler Hill Rd Little Valley, NY 14755

# SWIS S/B/L ADDRESS & LEGAL DESCRIPTION & CK DIGIT

046000 54.001-3-7.2

Address: 6256 Kahler Hill Rd

Town of: Mansfield School: Catt-LV Central

NYS Tax & Finance School District Code:

50,000

100.00

50,000

210 - 1 Family Res Roll Sect. 1

7.30

Parcel Acreage: Account No. 0727

Bank Code

**Estimated State Aid:** 

CNTY 21,300,484

TOWN 143,891

PROPERTY TAXPAYER'S BILL OF RIGHTS

The Total Assessed Value of this property is:

The **Uniform Percentage of Value** used to establish assessments in your municipality was:

The assessor estimates the **Full Market Value** of this property **as of July 1, 2015 was:** 

If you feel your assessment is too high, you have the right to seek a reduction in the future. For further information, please talk to your assessor or go to www.cattco.org/real\_property. Please note that the period for filing complaints

on the above assessment has passed.

For more information, call your assessor at 716/307-3959

**Exemption** Value Tax Purpose Full Value Estimate **Exemption** Value Tax Purpose Full Value Estimate

PROPERTY TAXES			% Change From	Taxable Assessed Value or Units	Rates per \$1000		
Taxing Purpose		Total Tax Levy	Prior Year		or per Unit	Tax Amount	
County Tax - 2017		54,596,538	2.2	50,000.00	12.855235	642.76	
Town Tax - 2017		609,801	10.4	50,000.00	5.099040	254.95	
L.v. Fire Protection	TOTAL	21,500	0.0	50,000.00	.696210	34.81	
If 65 or over, and this is your primary residence, you may be							
eligible for a Sr. Citize	eligible for a Sr. Citizen exemption. You must apply by 3/1.						

Property description(s): 49 04 07

PENALTY SCHEDULE	renaity/interest	Amount	Total Due
Due By: 01/31/2017	0.00	932.52	932.52
02/28/2017	9.33	932.52	941.85
03/31/2017	18.65	932.52	951.17

TOTAL TAXES DUE

\$932.52

Apply For Third Party Notification By: 11/01/2017

Taxes paid by \_\_\_\_\_CA CH

# CHECK BOX [ ] AND RETURN ENTIRE BILL FOR RECEIPT

Bill No. 000130 2017 TOWN & COUNTY TAXES 046000 54.001-3-7.2 RECEIVER'S STUB Mansfield Town of: 932.52 Bank Code Pay By: 01/31/2017 0.00 932.52 School: Catt-LV Central 02/28/2017 9.33 932.52 941.85 Property Address: 6256 Kahler Hill Rd TOTAL TAXES DUE 03/31/2017 18.65 932.52 951.17 \$932.52

Bryant Randy C 6256 Kahler Hill Rd Little Valley, NY 14755



\* For Fiscal Year 01/01/2017 to 12/31/2017

\* Warrant Date 01/01/2017

Bill No. Sequence No.

000131 116

Page No. 1 of 1

### MAKE CHECKS PAYABLE TO:

Betty Jane Horning, Collector Town of Mansfield 7691 Toad Hollow Rd Little Valley, NY 14755 716-938-9360 716-257-9288

#### TO PAY IN PERSON

Monday 9:30AM-3:30PM Thursday 5PM-8PM Saturday 9AM-1PM At Mansfield Town Hall 7691 Toad Hollow Rd

# SWIS S/B/L ADDRESS & LEGAL DESCRIPTION & CK DIGIT

46.003-1-44 046000 Address: 7524 Watson Rd Town of: Mansfield Ellicottville Cent School:

NYS Tax & Finance School District Code:

92,100

100.00

92,100

270 - Mfg housing Roll Sect. 1

Parcel Acreage: 92.50 Account No.

**Bank Code** 

**Estimated State Aid:** 

CNTY 21,300,484

TOWN 143,891

Bucella Dolore 218 Highland Ave Buffalo, NY 14222

Bucella Franklin

PROPERTY TAXPAYER'S BILL OF RIGHTS

The Total Assessed Value of this property is:

For more information, call your assessor at 716/307-3959

The Uniform Percentage of Value used to establish assessments in your municipality was:

The assessor estimates the Full Market Value of this property as of July 1, 2015 was:

If you feel your assessment is too high, you have the right to seek a reduction in the future. For further information, please talk to your assessor or go to www.cattco.org/real\_property. Please note that the period for filing complaints on the above assessment has passed.

Value Tax Purpose Full Value Estimate Value Exemption Exemption Tax Purpose Full Value Estimate

PROPERTY TAXES		% Change From	Taxable Assessed Value or Units	Rates per \$1000	
Taxing Purpose	Total Tax Levy	Prior Year	Tunusci i zisesseu Vuitue or einius	or per Unit	Tax Amount
County Tax - 2017	54,596,538	2.2	92,100.00	12.855235	1,183.97
Town Tax - 2017	609,801	10.4	92,100.00	5.099040	469.62
Evil Fire Protection TOTAL	24,291	0.0	92,100.00	.525293	48.38
If 65 or over, and this is your primary residence, you may be					
eligible for a Sr. Citizen exempt	ion. You must apply by 3/1.				

Property description(s): 19/20 04 07

renaity/interest	Amount	<u> 10tai Due</u>
0.00	1,701.97	1,701.97
17.02	1,701.97	1,718.99
34.04	1,701.97	1,736.01
	<b>0.00</b> 17.02	0.00 1,701.97 17.02 1,701.97

TOTAL TAXES DUE

\$1,701.97

Apply For Third Party Notification By: 11/01/2017

### CHECK BOX [ ] AND RETURN ENTIRE BILL FOR RECEIPT

Bill No. 000131 2017 TOWN & COUNTY TAXES 046000 RECEIVER'S STUB 46.003-1-44 Mansfield Town of: Pay By: 01/31/2017 **Bank Code** 0.00 1,701.97 1,701.97 School: Ellicottville Cent 02/28/2017 17.02 1,701.97 1,718.99 Property Address: 7524 Watson Rd TOTAL TAXES DUE 1,736.01 03/31/2017 34.04 1,701.97 \$1,701.97

Bucella Franklin Bucella Dolore 218 Highland Ave Buffalo, NY 14222



\* For Fiscal Year 01/01/2017 to 12/31/2017

\* Warrant Date 01/01/2017

Bill No. Sequence No.

000133 117

Page No.

1 of 1

# MAKE CHECKS PAYABLE TO:

Betty Jane Horning, Collector Town of Mansfield 7691 Toad Hollow Rd Little Valley, NY 14755 716-938-9360 716-257-9288

#### TO PAY IN PERSON

Monday 9:30AM-3:30PM Thursday 5PM-8PM Saturday 9AM-1PM At Mansfield Town Hall 7691 Toad Hollow Rd

Budniewski Nicholas 539 Meadow Dr

West Seneca, NY 14224-1517

# SWIS S/B/L ADDRESS & LEGAL DESCRIPTION & CK DIGIT

45.003-1-7.4 046000 Address: Toad Hollow Rd Town of: Mansfield Catt-LV Central School:

NYS Tax & Finance School District Code:

16,500

100.00

16,500

314 - Rural vac<10 Roll Sect. 1 5.68

Parcel Acreage: Account No.

**Estimated State Aid:** 

**Bank Code** 

CNTY 21,300,484

TOWN 143,891

### PROPERTY TAXPAYER'S BILL OF RIGHTS

The Total Assessed Value of this property is:

For more information, call your assessor at 716/307-3959

The Uniform Percentage of Value used to establish assessments in your municipality was:

The assessor estimates the Full Market Value of this property as of July 1, 2015 was:

If you feel your assessment is too high, you have the right to seek a reduction in the future. For further information, please talk to your assessor or go to www.cattco.org/real\_property. Please note that the period for filing complaints on the above assessment has passed.

Value Tax Purpose Full Value Estimate Value Exemption Exemption Tax Purpose Full Value Estimate

PROPERTY TAXE Taxing Purpose	<u>S</u>	Total Tax Levy	% Change From <u>Prior Year</u>	Taxable Assessed Value or Units	Rates per \$1000 or per Unit	Tax Amount		
County Tax - 2017		54,596,538	2.2	16,500.00	12.855235	212.11		
Town Tax - 2017		609,801	10.4	16,500.00	5.099040	84.13		
School Relevy						263.18		
Fire	TOTAL	55,000	1.0	16,500.00	1.249200	20.61		
If 65 or over, and this is your primary residence, you may be								
eligible for a Sr. Citi:	eligible for a Sr. Citizen exemption. You must apply by 3/1.							

Property description(s): 52 04 07

PENALTY SCHEDULE	Penaity/Interest	<u>Amount</u>	Total Due
Due By: 01/31/2017	0.00	580.03	580.03
02/28/2017	5.80	580.03	585.83
03/31/2017	11.60	580.03	591.63

TOTAL TAXES DUE

\$580.03

000133

Apply For Third Party Notification By: 11/01/2017

### CHECK BOX [ ] AND RETURN ENTIRE BILL FOR RECEIPT

2017 TOWN & COUNTY TAXES RECEIVER'S STUB Mansfield Town of: Pay By: 01/31/2017 School: Catt-LV Central Property Address: Toad Hollow Rd

0.00 580.03 580.03 02/28/2017 5.80 580.03 585.83 03/31/2017 580.03 591.63 11.60

TOTAL TAXES DUE \$580.03

046000 45.003-1-7.4

Bill No.

**Bank Code** 

Budniewski Nicholas 539 Meadow Dr West Seneca, NY 14224-1517



\* For Fiscal Year 01/01/2017 to 12/31/2017

\* Warrant Date 01/01/2017

Bill No. Sequence No.

000134 118 1 of 1

Page No.

#### **MAKE CHECKS PAYABLE TO:**

Betty Jane Horning, Collector Town of Mansfield 7691 Toad Hollow Rd Little Valley, NY 14755 716-938-9360 716-257-9288

#### TO PAY IN PERSON

Monday 9:30AM-3:30PM Thursday 5PM-8PM Saturday 9AM-1PM At Mansfield Town Hall 7691 Toad Hollow Rd

Bulger Brian D 353 Reid St

Peterborough, Ont, Canada

K9H 4G3

# SWIS S/B/L ADDRESS & LEGAL DESCRIPTION & CK DIGIT

046000 54.002-1-11.5Address: Dublin TerTown of: MansfieldSchool: Catt-LV Central

NYS Tax & Finance School District Code:

314 - Rural vac<10 **Roll Sect.** 1

Parcel Acreage: 2.25

Account No. 0835

**Bank Code** 

**Estimated State Aid:** CNTY 21,300,484

10,000

100.00

10,000

TOWN 143,891

PROPERTY TAXPAYER'S BILL OF RIGHTS

The Total Assessed Value of this property is:

The **Uniform Percentage of Value** used to establish assessments in your municipality was:

The assessor estimates the **Full Market Value** of this property **as of July 1, 2015 was:** 

If you feel your assessment is too high, you have the right to seek a reduction in the future. For further information, please talk to your assessor or go to www.cattco.org/real\_property. Please note that the period for filing complaints

on the above assessment has passed.

For more information, call your assessor at 716/307-3959

**Exemption** Value Tax Purpose Full Value Estimate **Exemption** Value Tax Purpose Full Value Estimate

PROPERTY TAXES Taxing Purpose		Total Tax Levy	% Change From <u>Prior Year</u>	Taxable Assessed Value or Units	Rates per \$1000 or per Unit	Tax Amount
County Tax - 2017		54,596,538	2.2	10,000.00	12.855235	128.55
Town Tax - 2017		609,801	10.4	10,000.00	5.099040	50.99
L.v. Fire Protection	TOTAL	21,500	0.0	10,000.00	.696210	6.96
If 65 or over, and this is your primary residence, you may be						
eligible for a Sr. Citizer	n exemption.	You must apply by 3/1.				

Property description(s): 34 04 07

PENALTY SCHEDULE	Penaity/Interest	<u>Amount</u>	Total Due
Due By: 01/31/2017	0.00	186.50	186.50
02/28/2017	1.87	186.50	188.37
03/31/2017	3.73	186.50	190.23

TOTAL TAXES DUE

\$186.50

Apply For Third Party Notification By: 11/01/2017

Taxes paid by \_\_\_\_\_CA CH

#### CHECK BOX [ ] AND RETURN ENTIRE BILL FOR RECEIPT

Bill No. 000134 2017 TOWN & COUNTY TAXES 046000 54.002-1-11.5 RECEIVER'S STUB Mansfield Town of: Pay By: 01/31/2017 **Bank Code** 0.00 186.50 186.50 School: Catt-LV Central 02/28/2017 1.87 186.50 188.37 Property Address: Dublin Ter TOTAL TAXES DUE 03/31/2017 3.73 186.50 190.23 \$186.50

Bulger Brian D 353 Reid St Peterborough, Ont, Canada K9H 4G3



\* For Fiscal Year 01/01/2017 to 12/31/2017

\* Warrant Date 01/01/2017

Bill No. Sequence No.

000135 119

1 of 1

Page No.

#### MAKE CHECKS PAYABLE TO:

Betty Jane Horning, Collector Town of Mansfield 7691 Toad Hollow Rd Little Valley, NY 14755 716-938-9360 716-257-9288

#### TO PAY IN PERSON

Monday 9:30AM-3:30PM Thursday 5PM-8PM Saturday 9AM-1PM At Mansfield Town Hall 7691 Toad Hollow Rd

Bulger Brian Dv 353 Reid St

Peterborough Ontario, Canada

K9H 4G3

# SWIS S/B/L ADDRESS & LEGAL DESCRIPTION & CK DIGIT

54.002-1-11.13 046000 Address: **Dublin** Ter Town of: Mansfield Catt-LV Central School:

NYS Tax & Finance School District Code:

314 - Rural vac<10 Roll Sect. 1

Parcel Acreage: 1.67

10,000

Account No.

**Bank Code** 

CNTY 21,300,484 **Estimated State Aid:** 

TOWN 143,891

PROPERTY TAXPAYER'S BILL OF RIGHTS

The Total Assessed Value of this property is:

The Uniform Percentage of Value used to establish assessments in your municipality was: 100.00 The assessor estimates the Full Market Value of this property as of July 1, 2015 was: 10,000

If you feel your assessment is too high, you have the right to seek a reduction in the future. For further information, please talk to your assessor or go to www.cattco.org/real\_property. Please note that the period for filing complaints

on the above assessment has passed.

For more information, call your assessor at 716/307-3959

Value Tax Purpose Full Value Estimate Value Exemption Exemption Tax Purpose Full Value Estimate

PROPERTY TAXES			% Change From	Taxable Assessed Value or Units	Rates per \$1000		
Taxing Purpose		Total Tax Levy	Prior Year	Tunus 1255esseu Vuite 62 Cinus	or per Unit	Tax Amount	
County Tax - 2017		54,596,538	2.2	10,000.00	12.855235	128.55	
Town Tax - 2017		609,801	10.4	10,000.00	5.099040	50.99	
L.v. Fire Protection	TOTAL	21,500	0.0	10,000.00	.696210	6.96	
If 65 or over, and this is your primary residence, you may be							
eligible for a Sr. Citize	eligible for a Sr. Citizen exemption. You must apply by 3/1.						

Property description(s): 34 04 07

Penalty/Interest	<u>Amount</u>	Total Due
0.00	186.50	186.50
1.87	186.50	188.37
3.73	186.50	190.23
	<b>0.00</b> 1.87	0.00         186.50           1.87         186.50

TOTAL TAXES DUE

\$186.50

Apply For Third Party Notification By: 11/01/2017

### CHECK BOX [ ] AND RETURN ENTIRE BILL FOR RECEIPT

Bill No. 000135 2017 TOWN & COUNTY TAXES 046000 54.002-1-11.13 RECEIVER'S STUB Mansfield Town of: Pay By: 01/31/2017 **Bank Code** 0.00 186.50 186.50 School: Catt-LV Central 02/28/2017 1.87 186.50 188.37 Property Address: Dublin Ter TOTAL TAXES DUE 03/31/2017 3.73 186.50 190.23 \$186.50

Bulger Brian Dv 353 Reid St Peterborough Ontario.Canada K9H 4G3



\* For Fiscal Year 01/01/2017 to 12/31/2017

Bill No. Sequence No.

000136 120

Page No.

1 of 1

\* Warrant Date 01/01/2017

#### MAKE CHECKS PAYABLE TO:

Betty Jane Horning, Collector Town of Mansfield 7691 Toad Hollow Rd Little Valley, NY 14755 716-938-9360 716-257-9288

#### TO PAY IN PERSON

Monday 9:30AM-3:30PM Thursday 5PM-8PM Saturday 9AM-1PM At Mansfield Town Hall 7691 Toad Hollow Rd

Bulger Brian Dv 353 Reid St

Peterborough Ontario, Canada

K9H 4G3

# SWIS S/B/L ADDRESS & LEGAL DESCRIPTION & CK DIGIT

54.002-1-11.16 046000 Address: **Dublin** Ter Town of: Mansfield Catt-LV Central School:

NYS Tax & Finance School District Code:

314 - Rural vac<10 Roll Sect. 1

Parcel Acreage: 2.33

Account No. 0856

**Bank Code** 

CNTY 21,300,484 **Estimated State Aid:** 10,000

100.00

10,000

TOWN 143,891

PROPERTY TAXPAYER'S BILL OF RIGHTS

The Total Assessed Value of this property is:

The Uniform Percentage of Value used to establish assessments in your municipality was: The assessor estimates the Full Market Value of this property as of July 1, 2015 was:

If you feel your assessment is too high, you have the right to seek a reduction in the future. For further information, please talk to your assessor or go to www.cattco.org/real\_property. Please note that the period for filing complaints

on the above assessment has passed.

For more information, call your assessor at 716/307-3959

Value Tax Purpose Full Value Estimate Value Exemption Exemption Tax Purpose Full Value Estimate

PROPERTY TAXES		% Change From	Taxable Assessed Value or Units	Rates per \$1000		
Taxing Purpose	Total Tax Levy	Prior Year		or per Unit	Tax Amount	
County Tax - 2017	54,596,538	2.2	10,000.00	12.855235	128.55	
Town Tax - 2017	609,801	10.4	10,000.00	5.099040	50.99	
L.v. Fire Protection TOTA	L 21,500	0.0	10,000.00	.696210	6.96	
If 65 or over, and this is your primary residence, you may be						
eligible for a Sr. Citizen exemption. You must apply by 3/1.						

Property description(s): 34 04 07

PENALTY SCHEDULE	Penalty/Interest	<u>Amount</u>	Total Due
Due By: 01/31/2017	0.00	186.50	186.50
02/28/2017	1.87	186.50	188.37
03/31/2017	3.73	186.50	190.23

TOTAL TAXES DUE

\$186.50

Apply For Third Party Notification By: 11/01/2017

#### CHECK BOX [ ] AND RETURN ENTIRE BILL FOR RECEIPT

Bill No. 000136 2017 TOWN & COUNTY TAXES 046000 54.002-1-11.16 RECEIVER'S STUB Mansfield Town of: Pay By: 01/31/2017 **Bank Code** 0.00 186.50 186.50 School: Catt-LV Central 02/28/2017 1.87 186.50 188.37 Property Address: Dublin Ter TOTAL TAXES DUE 03/31/2017 3.73 186.50 190.23 \$186.50

Bulger Brian Dv 353 Reid St Peterborough Ontario.Canada K9H 4G3



\* For Fiscal Year 01/01/2017 to 12/31/2017

Bill No. Sequence No.

000137 121

Page No. 1 of 1

MAKE CHECKS PAYABLE TO:

\* Warrant Date 01/01/2017

Betty Jane Horning, Collector Town of Mansfield 7691 Toad Hollow Rd Little Valley, NY 14755 716-938-9360 716-257-9288

#### TO PAY IN PERSON

Monday 9:30AM-3:30PM Thursday 5PM-8PM Saturday 9AM-1PM At Mansfield Town Hall 7691 Toad Hollow Rd

# SWIS S/B/L ADDRESS & LEGAL DESCRIPTION & CK DIGIT

45.018-1-23 046000 Address: Toad Hollow Rd Town of: Mansfield Catt-LV Central School:

NYS Tax & Finance School District Code:

6,000

6,000

100.00

260 - Seasonal res Roll Sect. 1

Parcel Acreage: Account No.

**Bank Code** 

CNTY 21,300,484 **Estimated State Aid:** 

4.80

TOWN 143,891

Bund Sandra 6712 Toad Hollow Rd Little Valley, NY 14755

PROPERTY TAXPAYER'S BILL OF RIGHTS

**Bund Barbara** 

The Total Assessed Value of this property is:

The Uniform Percentage of Value used to establish assessments in your municipality was:

The assessor estimates the Full Market Value of this property as of July 1, 2015 was:

If you feel your assessment is too high, you have the right to seek a reduction in the future. For further information, please talk to your assessor or go to www.cattco.org/real\_property. Please note that the period for filing complaints on the above assessment has passed.

Value Tax Purpose Full Value Estimate Value Exemption Exemption Tax Purpose Full Value Estimate

PROPERTY TAXES	m . 17	n r	% Change From	Taxable Assessed Value or Units	Rates per \$1000	T
Taxing Purpose	Total	<u> Fax Levy</u>	<u>Prior Year</u>		<u>or per Unit</u>	Tax Amount
County Tax - 2017	5	4,596,538	2.2	6,000.00	12.855235	77.13
Town Tax - 2017		609,801	10.4	6,000.00	5.099040	30.59
L.v. Fire Protection T	OTAL	21,500	0.0	6,000.00	.696210	4.18
If 65 or over, and this is your primary residence, you may be						
eligible for a Sr. Citizen exemption. You must apply by 3/1.						
For more information, ca	all your assessor at 710	5/307-3959				

Property description(s): 59 04 07

Penaity/Interest	<u>Amount</u>	<u> 1 otai Due</u>
0.00	111.90	111.90
1.12	111.90	113.02
2.24	111.90	114.14
	<b>0.00</b> 1.12	0.00 111.90 1.12 111.90

TOTAL TAXES DUE

\$111.90

Apply For Third Party Notification By: 11/01/2017

### CHECK BOX [ ] AND RETURN ENTIRE BILL FOR RECEIPT

Bill No. 000137 2017 TOWN & COUNTY TAXES 046000 RECEIVER'S STUB 45.018-1-23 Mansfield Town of: 111.90 Bank Code Pay By: 01/31/2017 0.00 111.90 School: Catt-LV Central 02/28/2017 1.12 111.90 113.02 Property Address: Toad Hollow Rd TOTAL TAXES DUE 111.90 03/31/2017 114.14 2.24 \$111.90

Bund Barbara Bund Sandra 6712 Toad Hollow Rd Little Valley, NY 14755



\* For Fiscal Year 01/01/2017 to 12/31/2017

\* Warrant Date 01/01/2017

Bill No. Sequence No.

000138

Page No.

122 1 of 1

# MAKE CHECKS PAYABLE TO:

Betty Jane Horning, Collector Town of Mansfield 7691 Toad Hollow Rd Little Valley, NY 14755 716-938-9360 716-257-9288

#### TO PAY IN PERSON

Monday 9:30AM-3:30PM Thursday 5PM-8PM Saturday 9AM-1PM At Mansfield Town Hall 7691 Toad Hollow Rd

# SWIS S/B/L ADDRESS & LEGAL DESCRIPTION & CK DIGIT

45.018-1-30.2 046000

Address: 6712 Toad Hollow Rd

Town of: Mansfield Catt-LV Central School:

NYS Tax & Finance School District Code:

270 - Mfg housing Roll Sect. 1

3.00

Parcel Acreage: Account No.

**Bank Code** 

CNTY 21,300,484 **Estimated State Aid:** 

19,600

100.00

19,600

TOWN 143,891

PROPERTY TAXPAYER'S BILL OF RIGHTS

**Bund Barbara** 

**Bund Ronald** 

6712 Toad Hollow Rd

Little Valley, NY 14755

The Total Assessed Value of this property is:

The Uniform Percentage of Value used to establish assessments in your municipality was: The assessor estimates the Full Market Value of this property as of July 1, 2015 was:

If you feel your assessment is too high, you have the right to seek a reduction in the future. For further information, please talk to your assessor or go to www.cattco.org/real\_property. Please note that the period for filing complaints

on the above assessment has passed.

<b>Exemption</b>	<u>Value</u> <u>Tax Purpose</u>	Full Value Estimate	<b>Exemption</b>	<u>Value</u> <u>Tax Purpose</u>	Full Value Estimate
Aged C/t/s	9,800 COUNTY	9,800	Aged C/t/s	9,800 TOWN	9,800

PROPERTY TAXES		% Change From	Taxable Assessed Value or Units	Rates per \$1000	
Taxing Purpose	Total Tax Levy	Prior Year		or per Unit	Tax Amount
County Tax - 2017	54,596,538	2.2	9,800.00	12.855235	125.98
Town Tax - 2017	609,801	10.4	9,800.00	5.099040	49.97
L.v. Fire Protection T	OTAL 21,500	0.0	19,600.00	.696210	13.65
If 65 or over, and this is your primary residence, you may be					
eligible for a Sr. Citizen exemption. You must apply by 3/1.					
For more information, ca	all your assessor at 716/307-3959				

Property description(s): 59 4 7

PENALTY SCHEDULE	Penalty/Interest	<u>Amount</u>	Total Due
Due By: 01/31/2017	0.00	189.60	189.60
02/28/2017	1.90	189.60	191.50
03/31/2017	3.79	189.60	193.39

TOTAL TAXES DUE

\$189.60

Apply For Third Party Notification By: 11/01/2017

### CHECK BOX [ ] AND RETURN ENTIRE BILL FOR RECEIPT

Bill No. 000138 2017 TOWN & COUNTY TAXES 046000 45.018-1-30.2 RECEIVER'S STUB Mansfield Town of: Pay By: 01/31/2017 **Bank Code** 0.00 189.60 189.60 School: Catt-LV Central 02/28/2017 1.90 189.60 191.50 Property Address: 6712 Toad Hollow Rd TOTAL TAXES DUE 03/31/2017 3.79 189.60 193.39 \$189.60

Bund Barbara **Bund Ronald** 6712 Toad Hollow Rd Little Valley, NY 14755



\* For Fiscal Year 01/01/2017 to 12/31/2017

\* Warrant Date 01/01/2017

Bill No. Sequence No.

000139 123

Page No.

1 of 1

### MAKE CHECKS PAYABLE TO:

Betty Jane Horning, Collector Town of Mansfield 7691 Toad Hollow Rd Little Valley, NY 14755 716-938-9360 716-257-9288

#### TO PAY IN PERSON

Monday 9:30AM-3:30PM Thursday 5PM-8PM Saturday 9AM-1PM At Mansfield Town Hall 7691 Toad Hollow Rd

# SWIS S/B/L ADDRESS & LEGAL DESCRIPTION & CK DIGIT

54.002-1-30 046000

Address: 8050 Dublin Hollow Rd

Town of: Mansfield Catt-LV Central School:

NYS Tax & Finance School District Code:

147,200

100.00

210 - 1 Family Res Roll Sect. 1

9.19

Parcel Acreage:

Account No.

**Bank Code** 

**Estimated State Aid:** 

CNTY 21,300,484

TOWN 143,891

PROPERTY TAXPAYER'S BILL OF RIGHTS

Bundy Marilyn A

Toronto, Ont, Čanada

Bundy Susan A 260 Scarborough Rd

The Total Assessed Value of this property is:

M4E 3MB

The Uniform Percentage of Value used to establish assessments in your municipality was: The assessor estimates the Full Market Value of this property as of July 1, 2015 was:

147,200 If you feel your assessment is too high, you have the right to seek a reduction in the future. For further information, please talk to your assessor or go to www.cattco.org/real\_property. Please note that the period for filing complaints

on the above assessment has passed.

For more information, call your assessor at 716/307-3959

Value Tax Purpose Full Value Estimate Value Exemption Exemption Tax Purpose Full Value Estimate

PROPERTY TAXES  Taxing Purpose	Total Tax Levy	% Change From <u>Prior Year</u>	<b>Taxable Assessed Value or Units</b>	Rates per \$1000 or per Unit	Tax Amount	
County Tax - 2017	54,596,538	2.2	147,200.00	12.855235	1,892.29	
Town Tax - 2017	609,801	10.4	147,200.00	5.099040	750.58	
School Relevy					2,347.92	
L.v. Fire Protection TOTAL	21,500	0.0	147,200.00	.696210	102.48	
If 65 or over, and this is your primary residence, you may be						
eligible for a Sr. Citizen exempt	ion. You must apply by 3/1.					

Property description(s): 33 04 07

Penaity/Interest	Amount	<u> 1 otai Due</u>
0.00	5,093.27	5,093.27
50.93	5,093.27	5,144.20
101.87	5,093.27	5,195.14
	<b>0.00</b> 50.93	0.00     5,093.27       50.93     5,093.27

TOTAL TAXES DUE

\$5,093.27

Apply For Third Party Notification By: 11/01/2017

#### CHECK BOX [ ] AND RETURN ENTIRE BILL FOR RECEIPT

Bill No. 000139 2017 TOWN & COUNTY TAXES 046000 RECEIVER'S STUB 54.002-1-30 Mansfield Town of: Pay By: 01/31/2017 **Bank Code** 0.00 5.093.27 5,093.27 School: Catt-LV Central 02/28/2017 50.93 5,093.27 5,144.20 Property Address: 8050 Dublin Hollow Rd TOTAL TAXES DUE 03/31/2017 101.87 5,093.27 5,195.14 \$5,093.27

Bundy Marilyn A Bundy Susan A 260 Scarborough Rd Toronto, Ont, Canada M4E 3MB



\* For Fiscal Year 01/01/2017 to 12/31/2017

\* Warrant Date 01/01/2017

Bill No. Sequence No.

000140 124

Page No.

1 of 1

#### MAKE CHECKS PAYABLE TO:

Betty Jane Horning, Collector Town of Mansfield 7691 Toad Hollow Rd Little Valley, NY 14755 716-938-9360 716-257-9288

#### TO PAY IN PERSON

Monday 9:30AM-3:30PM Thursday 5PM-8PM Saturday 9AM-1PM At Mansfield Town Hall 7691 Toad Hollow Rd

SWIS S/B/L ADDRESS & LEGAL DESCRIPTION & CK DIGIT

45.002-1-9 046000

School:

Address: 7372 California Hill Rd Town of: Mansfield

Catt-LV Central NYS Tax & Finance School District Code:

210 - 1 Family Res Roll Sect. 1

Parcel Acreage: 62.15

Account No.

**Bank Code** 

CNTY 21,300,484 **Estimated State Aid:** 

120,000

TOWN 143,891

PROPERTY TAXPAYER'S BILL OF RIGHTS The Total Assessed Value of this property is:

Burdick Kevin

7372 California Hill Rd Little Valley, NY 14755

The Uniform Percentage of Value used to establish assessments in your municipality was: 100.00 The assessor estimates the Full Market Value of this property as of July 1, 2015 was: 120,000

If you feel your assessment is too high, you have the right to seek a reduction in the future. For further information, please talk to your assessor or go to www.cattco.org/real\_property. Please note that the period for filing complaints

on the above assessment has passed.

For more information, call your assessor at 716/307-3959

Value Tax Purpose Full Value Estimate Value Exemption Exemption Tax Purpose Full Value Estimate

PROPERTY TAXES  Taxing Purpose	Total Tax Levy	% Change From <u>Prior Year</u>	<b>Taxable Assessed Value or Units</b>	Rates per \$1000 or per Unit	Tax Amount
County Tax - 2017	54,596,538	2.2	120,000.00	12.855235	1,542.63
Town Tax - 2017	609,801	10.4	120,000.00	5.099040	611.88
Fire TOTA	L 55,000	1.0	120,000.00	1.249200	149.90
If 65 or over, and this is your primary residence, you may be					
eligible for a Sr. Citizen exemption. You must apply by 3/1.					

Property description(s): 38 04 07

renaity/interest	Amount	<u> 10tai Due</u>
0.00	2,304.41	2,304.41
23.04	2,304.41	2,327.45
46.09	2,304.41	2,350.50
	<b>0.00</b> 23.04	23.04 2,304.41

TOTAL TAXES DUE

\$2,304.41

Apply For Third Party Notification By: 11/01/2017

#### CHECK BOX [ ] AND RETURN ENTIRE BILL FOR RECEIPT

Bill No. 000140 2017 TOWN & COUNTY TAXES 046000 RECEIVER'S STUB 45.002-1-9 Mansfield Town of: Pay By: 01/31/2017 **Bank Code** 0.00 2.304.41 2,304,41 School: Catt-LV Central 02/28/2017 23.04 2,304.41 2,327.45 Property Address: 7372 California Hill Rd TOTAL TAXES DUE 03/31/2017 46.09 2,304.41 2,350.50 \$2,304.41

Burdick Kevin 7372 California Hill Rd Little Valley, NY 14755



\* For Fiscal Year 01/01/2017 to 12/31/2017

MAKE CHECKS PAYABLE TO:

Betty Jane Horning, Collector

716-938-9360 716-257-9288

Town of Mansfield

7691 Toad Hollow Rd

Little Valley, NY 14755

\* Warrant Date 01/01/2017

Bill No. Sequence No.

Page No.

000141 125

125 1 of 1

SWIS S/B/L ADDRESS & LEGAL DESCRIPTION & CK DIGIT

TO PAY IN PERSON

Thurse Sature At Ma

Monday 9:30AM-3:30PM Thursday 5PM-8PM Saturday 9AM-1PM At Mansfield Town Hall 7691 Toad Hollow Rd

Burdick Teresa M 7374 Jersey Hollow Rd Little Valley, NY 14755 046000 45.001-2-12.2

Address: 7374 Jersey Hollow Rd
Town of: Mansfield
School: Catt-LV Central

NYS Tax & Finance School District Code:

79,000

100.00

79,000

210 - 1 Family Res Roll Sect. 1

Parcel Acreage: Account No. 0935

4.40

Bank Code

Jank Cout

**Estimated State Aid:** 

CNTY 21,300,484

TOWN 143,891

PROPERTY TAXPAYER'S BILL OF RIGHTS

The Total Assessed Value of this property is:

The **Uniform Percentage of Value** used to establish assessments in your municipality was:

The assessor estimates the **Full Market Value** of this property **as of July 1, 2015 was:** 

If you feel your assessment is too high, you have the right to seek a reduction in the future. For further information, please talk to your assessor or go to www.cattco.org/real\_property. Please note that the period for filing complaints

on the above assessment has passed.

For more information, call your assessor at 716/307-3959

**Exemption** Value Tax Purpose Full Value Estimate **Exemption** Value Tax Purpose Full Value Estimate

PROPERTY TAXES Taxing Purpose	<u>S</u>	Total Tax Levy	% Change From <u>Prior Year</u>	Taxable Assessed Value or Units	Rates per \$1000 or per Unit	Tax Amount	
County Tax - 2017		54,596,538	2.2	79,000.00	12.855235	1,015.56	
Town Tax - 2017		609,801	10.4	79,000.00	5.099040	402.82	
Fire	TOTAL	55,000	1.0	79,000.00	1.249200	98.69	
If 65 or over, and this is your primary residence, you may be							
eligible for a Sr. Citiz	eligible for a Sr. Citizen exemption. You must apply by 3/1.						

Property description(s): 62 04 07

PENALTY SCHEDULE	Penaity/Interest	<u>Amount</u>	<u> 1 otal Due</u>
Due By: 01/31/2017	0.00	1,517.07	1,517.07
02/28/2017	15.17	1,517.07	1,532.24
03/31/2017	30.34	1,517.07	1,547.41

TOTAL TAXES DUE

\$1,517.07

Apply For Third Party Notification By: 11/01/2017

Taxes paid by \_\_\_\_\_CA CH

### CHECK BOX [ ] AND RETURN ENTIRE BILL FOR RECEIPT

Bill No. 000141 2017 TOWN & COUNTY TAXES 046000 45.001-2-12.2 RECEIVER'S STUB Mansfield Town of: Pay By: 01/31/2017 **Bank Code** 0.00 1.517.07 1,517.07 School: Catt-LV Central 02/28/2017 15.17 1,517.07 1,532.24 Property Address: TOTAL TAXES DUE 7374 Jersey Hollow Rd 03/31/2017 30.34 1,517.07 1,547.41 \$1,517.07

Burdick Teresa M 7374 Jersey Hollow Rd Little Valley, NY 14755



\* For Fiscal Year 01/01/2017 to 12/31/2017

\* Warrant Date 01/01/2017

Bill No. Sequence No.

000142

Page No.

126 1 of 1

#### MAKE CHECKS PAYABLE TO:

Betty Jane Horning, Collector Town of Mansfield 7691 Toad Hollow Rd Little Valley, NY 14755 716-938-9360 716-257-9288

#### TO PAY IN PERSON

Monday 9:30AM-3:30PM Thursday 5PM-8PM Saturday 9AM-1PM At Mansfield Town Hall 7691 Toad Hollow Rd

# SWIS S/B/L ADDRESS & LEGAL DESCRIPTION & CK DIGIT

45.001-2-12.4 046000 Address: Jersey Hollow Rd Town of: Mansfield Catt-LV Central

NYS Tax & Finance School District Code:

3,800

3,800

100.00

314 - Rural vac<10 Roll Sect. 1 2.50

Parcel Acreage:

Account No.

**Bank Code** 

School:

CNTY 21,300,484 **Estimated State Aid:** 

TOWN 143,891

PROPERTY TAXPAYER'S BILL OF RIGHTS

Burdick Teresa M

7374 Jersey Hollow Rd Little Valley, NY 14755

The Total Assessed Value of this property is:

The Uniform Percentage of Value used to establish assessments in your municipality was:

The assessor estimates the Full Market Value of this property as of July 1, 2015 was:

If you feel your assessment is too high, you have the right to seek a reduction in the future. For further information, please talk to your assessor or go to www.cattco.org/real\_property. Please note that the period for filing complaints on the above assessment has passed.

Value Tax Purpose Full Value Estimate Value Exemption Exemption Tax Purpose Full Value Estimate

PROPERTY TAXE	<u>S</u>		% Change From	Taxable Assessed Value or Units	Rates per \$1000	
Taxing Purpose		Total Tax Levy	Prior Year		or per Unit	Tax Amount
County Tax - 2017		54,596,538	2.2	3,800.00	12.855235	48.85
Town Tax - 2017		609,801	10.4	3,800.00	5.099040	19.38
Fire	TOTAL	55,000	1.0	3,800.00	1.249200	4.75
If 65 or over, and this is your primary residence, you may be						
eligible for a Sr. Citizen exemption. You must apply by 3/1.						
For more information	n, call your asso	essor at 716/307-3959				

Property description(s): 54/62 04 07

PENALTY SCHEDULE	Penaity/Interest	<u>Amount</u>	Total Due
Due By: 01/31/2017	0.00	72.98	72.98
02/28/2017	0.73	72.98	73.71
03/31/2017	1.46	72.98	74.44

TOTAL TAXES DUE

\$72.98

Apply For Third Party Notification By: 11/01/2017

# CHECK BOX [ ] AND RETURN ENTIRE BILL FOR RECEIPT

Bill No. 000142 2017 TOWN & COUNTY TAXES 046000 45.001-2-12.4 RECEIVER'S STUB Mansfield Town of: Pay By: 01/31/2017 **Bank Code** 0.00 72.98 72.98 School: Catt-LV Central 02/28/2017 0.73 72.98 73.71 Property Address: TOTAL TAXES DUE Jersey Hollow Rd 03/31/2017 72.98 74.44 1.46 \$72.98

Burdick Teresa M 7374 Jersey Hollow Rd Little Valley, NY 14755



\* For Fiscal Year 01/01/2017 to 12/31/2017

\* Warrant Date 01/01/2017

Bill No. Sequence No.

000143 127

Page No. 1 of 1

# MAKE CHECKS PAYABLE TO:

Betty Jane Horning, Collector Town of Mansfield 7691 Toad Hollow Rd Little Valley, NY 14755 716-938-9360 716-257-9288

#### TO PAY IN PERSON

Monday 9:30AM-3:30PM Thursday 5PM-8PM Saturday 9AM-1PM At Mansfield Town Hall 7691 Toad Hollow Rd

# SWIS S/B/L ADDRESS & LEGAL DESCRIPTION & CK DIGIT

36.004-1-20.1 046000 Address: Cross Rd Town of: Mansfield Ellicottville Cent School:

NYS Tax & Finance School District Code:

323 - Vacant rural Roll Sect. 1

Parcel Acreage:

37.04

Account No. 0050

**Bank Code** 

**Estimated State Aid:** 

CNTY 21,300,484

TOWN 143,891

# PROPERTY TAXPAYER'S BILL OF RIGHTS

Burke Colleen M

40 Pelham Dr Buffalo, NY 14214

The Total Assessed Value of this property is:

33,000 The Uniform Percentage of Value used to establish assessments in your municipality was: 100.00 The assessor estimates the Full Market Value of this property as of July 1, 2015 was: 33,000

If you feel your assessment is too high, you have the right to seek a reduction in the future. For further information, please talk to your assessor or go to www.cattco.org/real\_property. Please note that the period for filing complaints on the above assessment has passed.

Value Tax Purpose Full Value Estimate Value Exemption Exemption Tax Purpose Full Value Estimate

PROPERTY TAXI Taxing Purpose	<u>ES</u>	Total Tax Levy	% Change From <u>Prior Year</u>	Taxable Assessed Value or Units	Rates per \$1000 or per Unit	Tax Amount
County Tax - 2017		54,596,538	2.2	33,000.00	12.855235	424.22
Town Tax - 2017		609,801	10.4	33,000.00	5.099040	168.27
Fire	TOTAL	55,000	1.0	33,000.00	1.249200	41.22
If 65 or over, and this is your primary residence, you may be						
eligible for a Sr. Citizen exemption. You must apply by 3/1.						
For more information, call your assessor at 716/307-3959						

Property description(s): 23 04 07

PENALTY SCHEDULE	renaity/interest	Amount	1 otai Due
Due By: 01/31/2017	0.00	633.71	633.71
02/28/2017	6.34	633.71	640.05
03/31/2017	12.67	633.71	646.38

TOTAL TAXES DUE

\$633.71

Apply For Third Party Notification By: 11/01/2017

# CHECK BOX [ ] AND RETURN ENTIRE BILL FOR RECEIPT

Bill No. 000143 2017 TOWN & COUNTY TAXES 046000 36.004-1-20.1 RECEIVER'S STUB Mansfield Town of: Pay By: 01/31/2017 **Bank Code** 0.00 633.71 633.71 School: Ellicottville Cent 02/28/2017 6.34 633.71 640.05 Property Address: TOTAL TAXES DUE Cross Rd 03/31/2017 646.38 12.67 633.71 \$633.71

Burke Colleen M 40 Pelham Dr Buffalo, NY 14214



\* For Fiscal Year 01/01/2017 to 12/31/2017

\* Warrant Date 01/01/2017

Bill No. Sequence No.

000144 128

Page No. 1 of 1

#### **MAKE CHECKS PAYABLE TO:**

Betty Jane Horning, Collector Town of Mansfield 7691 Toad Hollow Rd Little Valley, NY 14755 716-938-9360 716-257-9288

#### TO PAY IN PERSON

Monday 9:30AM-3:30PM Thursday 5PM-8PM Saturday 9AM-1PM At Mansfield Town Hall 7691 Toad Hollow Rd SWIS S/B/L ADDRESS & LEGAL DESCRIPTION & CK DIGIT

046000 45.003-1-7.3

Address: 6951 Toad Hollow Rd

Town of: Mansfield School: Catt-LV Central

NYS Tax & Finance School District Code:

7,900

312 - Vac w/imprv Roll Sect. 1

Parcel Acreage:

0.88

Account No. 0573

**Bank Code** 

**Estimated State Aid:** 

CNTY 21,300,484

TOWN 143,891

PROPERTY TAXPAYER'S BILL OF RIGHTS

Burkhard Richard A

6951 Toad Hollow Rd Little Valley, NY 14755

The Total Assessed Value of this property is:

The **Uniform Percentage of Value** used to establish assessments in your municipality was:

The assessor estimates the **Full Market Value** of this property **as of July 1, 2015 was:** 

100.00 7.900

If you feel your assessment is too high, you have the right to seek a reduction in the future. For further information, please talk to your assessor or go to www.cattco.org/real\_property. Please note that the period for filing complaints

on the above assessment has passed.

**Exemption** Value Tax Purpose Full Value Estimate **Exemption** Value Tax Purpose Full Value Estimate

PROPERTY TAXES			% Change From	Taxable Assessed Value or Units	Rates per \$1000			
Taxing Purpose		Total Tax Levy	Prior Year		or per Unit	Tax Amount		
County Tax - 2017		54,596,538	2.2	7,900.00	12.855235	101.56		
Town Tax - 2017		609,801	10.4	7,900.00	5.099040	40.28		
L.v. Fire Protection	TOTAL	21,500	0.0	7,900.00	.696210	5.50		
If 65 or over, and this is your primary residence, you may be								
eligible for a Sr. Citizen exemption. You must apply by 3/1.								
For more information, o	For more information, call your assessor at 716/307-3959							

Property description(s): 52 04 07

PENALTY SCHEDULE	Penalty/Interest	<b>Amount</b>	Total Due	
Due By: 01/31/2017	0.00	147.34	147.34	
02/28/2017	1.47	147.34	148.81	
03/31/2017	2.95	147.34	150.29	

TOTAL TAXES DUE

\$147.34

Apply For Third Party Notification By: 11/01/2017

Taxes paid by \_\_\_\_\_CA CH

# CHECK BOX [ ] AND RETURN ENTIRE BILL FOR RECEIPT

Bill No. 000144 2017 TOWN & COUNTY TAXES 046000 45.003-1-7.3 RECEIVER'S STUB Mansfield Town of: Pay By: 01/31/2017 **Bank Code** 0.00 147.34 147.34 School: Catt-LV Central 02/28/2017 1.47 147.34 148.81 Property Address: 6951 Toad Hollow Rd TOTAL TAXES DUE 03/31/2017 2.95 147.34 150.29 \$147.34

Burkhard Richard A 6951 Toad Hollow Rd Little Valley, NY 14755



\* For Fiscal Year 01/01/2017 to 12/31/2017

\* Warrant Date 01/01/2017

Bill No. Sequence No.

000145

Page No.

129 1 of 1

#### MAKE CHECKS PAYABLE TO:

Betty Jane Horning, Collector Town of Mansfield 7691 Toad Hollow Rd Little Valley, NY 14755 716-938-9360 716-257-9288

#### TO PAY IN PERSON

Monday 9:30AM-3:30PM Thursday 5PM-8PM Saturday 9AM-1PM At Mansfield Town Hall 7691 Toad Hollow Rd

**Burroughs Gail** Burroughs Jennifer 7140 California Hill Rd Little Valley, NY 14755

# SWIS S/B/L ADDRESS & LEGAL DESCRIPTION & CK DIGIT

45.002-1-24.1 046000

Address: 7140 California Hill Rd

Town of: Mansfield Ellicottville Cent School:

NYS Tax & Finance School District Code:

165,400

210 - 1 Family Res Roll Sect. 1

60.37

Parcel Acreage:

Account No.

**Bank Code** 

CNTY 21,300,484 **Estimated State Aid:** 

TOWN 143,891

PROPERTY TAXPAYER'S BILL OF RIGHTS

The Total Assessed Value of this property is:

The Uniform Percentage of Value used to establish assessments in your municipality was: 100.00 The assessor estimates the Full Market Value of this property as of July 1, 2015 was: 165,400

If you feel your assessment is too high, you have the right to seek a reduction in the future. For further information, please talk to your assessor or go to www.cattco.org/real\_property. Please note that the period for filing complaints

on the above assessment has passed.

For more information, call your assessor at 716/307-3959

Value Tax Purpose Full Value Estimate Value Exemption Exemption Tax Purpose Full Value Estimate

PROPERTY TAXES  Taxing Purpose	<u> </u>	Total Tax Levy	% Change From <u>Prior Year</u>	Taxable Assessed Value or Units	Rates per \$1000 or per Unit	Tax Amount
County Tax - 2017		54,596,538	2.2	165,400.00	12.855235	2,126.26
Town Tax - 2017		609,801	10.4	165,400.00	5.099040	843.38
Fire	TOTAL	55,000	1.0	165,400.00	1.249200	206.62
If 65 or over, and this is your primary residence, you may be						
eligible for a Sr. Citizen exemption. You must apply by 3/1.						

Property description(s): 37 04 07

Penalty/Interest	Amount	<u> 1 otal Due</u>
0.00	3,176.26	3,176.26
31.76	3,176.26	3,208.02
63.53	3,176.26	3,239.79
	<b>0.00</b> 31.76	0.00     3,176.26       31.76     3,176.26

TOTAL TAXES DUE

\$3,176.26

Apply For Third Party Notification By: 11/01/2017

# CHECK BOX [ ] AND RETURN ENTIRE BILL FOR RECEIPT

Bill No. 000145 2017 TOWN & COUNTY TAXES 046000 45.002-1-24.1 RECEIVER'S STUB Mansfield Town of: Pay By: 01/31/2017 **Bank Code** 0.00 3.176.26 3.176.26 School: Ellicottville Cent 02/28/2017 31.76 3,176.26 3,208.02 Property Address: 7140 California Hill Rd TOTAL TAXES DUE 03/31/2017 3,239.79 63.53 3.176.26 \$3,176.26

Burroughs Gail Burroughs Jennifer 7140 California Hill Rd Little Valley, NY 14755



\* For Fiscal Year 01/01/2017 to 12/31/2017

\* Warrant Date 01/01/2017

Bill No. Sequence No. Page No.

000146 130

1 of 1

TO PAY IN PERSON

#### MAKE CHECKS PAYABLE TO:

Betty Jane Horning, Collector Town of Mansfield 7691 Toad Hollow Rd Little Valley, NY 14755 716-938-9360 716-257-9288

Monday 9:30AM-3:30PM Thursday 5PM-8PM Saturday 9AM-1PM At Mansfield Town Hall 7691 Toad Hollow Rd

SWIS S/B/L ADDRESS & LEGAL DESCRIPTION & CK DIGIT

45.004-1-1.1 046000 Address: Kidney Rd Town of: Mansfield Catt-LV Central School:

NYS Tax & Finance School District Code:

163,200

100.00

240 - Rural res Roll Sect. 1 Parcel Acreage: 108.65

Account No. 0098

**Bank Code** 

**Estimated State Aid:** 

CNTY 21,300,484

TOWN 143,891

PROPERTY TAXPAYER'S BILL OF RIGHTS

Bursik Joseph

8929 Rivershore Dr

Niagara Falls, NY 14304

Mary Ann

The Total Assessed Value of this property is:

The Uniform Percentage of Value used to establish assessments in your municipality was:

The assessor estimates the Full Market Value of this property as of July 1, 2015 was: 163,200 If you feel your assessment is too high, you have the right to seek a reduction in the future. For further information, please talk to your assessor or go to www.cattco.org/real\_property. Please note that the period for filing complaints

on the above assessment has passed.

Value Tax Purpose Full Value Estimate Value Exemption Exemption Tax Purpose Full Value Estimate Ag Dist 11,315 CO/TOWN/SCH 11,315

PROPERTY TAXE	<u>S</u>		% Change From	Taxable Assessed Value or Units	Rates per \$1000	
Taxing Purpose		Total Tax Levy	Prior Year	Tunus Tabbesseu Vuide 62 Cinus	or per Unit	Tax Amount
County Tax - 2017		54,596,538	2.2	151,885.00	12.855235	1,952.52
Town Tax - 2017		609,801	10.4	151,885.00	5.099040	774.47
Fire	TOTAL	55,000	1.0	163,200.00	1.249200	203.87
If 65 or over, and this is your primary residence, you may be						
eligible for a Sr. Citizen exemption. You must apply by 3/1.						

MAY BE SUBJECT TO PAYMENT UNDER AG DIST LAW UNTIL 2020

For more information, call your assessor at 716/307-3959

Property description(s): 44/45 04 07 Ff 1190.00

30.86
60.17
89.48

TOTAL TAXES DUE

\$2,930.86

000146

Apply For Third Party Notification By: 11/01/2017

### CHECK BOX [ ] AND RETURN ENTIRE BILL FOR RECEIPT

2017 TOWN & COUNTY TAXES RECEIVER'S STUB Mansfield Town of: Pay By: 01/31/2017 0.00 School: Catt-LV Central

2,930.86 2,930.86 02/28/2017 29.31 2,930.86 2,960.17 03/31/2017 2,930.86 2,989.48 58.62

TOTAL TAXES DUE \$2,930.86

046000 45.004-1-1.1

Bill No.

**Bank Code** 

Bursik Joseph Mary Ann 8929 Rivershore Dr Niagara Falls, NY 14304

Kidney Rd

Property Address:



\* For Fiscal Year 01/01/2017 to 12/31/2017

MAKE CHECKS PAYABLE TO:

\* Warrant Date 01/01/2017

Bill No. Sequence No. Page No.

000147 131

1 of 1

#### TO PAY IN PERSON

Betty Jane Horning, Collector Town of Mansfield 7691 Toad Hollow Rd Little Valley, NY 14755 716-938-9360 716-257-9288

Monday 9:30AM-3:30PM Thursday 5PM-8PM Saturday 9AM-1PM At Mansfield Town Hall 7691 Toad Hollow Rd

Ellicottville Cent NYS Tax & Finance School District Code:

SWIS S/B/L ADDRESS & LEGAL DESCRIPTION & CK DIGIT

7325 Boyce Hill Rd

46.003-1-4.2

Mansfield

270 - Mfg housing Roll Sect. 1 Parcel Acreage: 1.00

Account No.

**Bank Code** 

046000

Address:

Town of:

School:

CNTY 21,300,484 **Estimated State Aid:** 69,000

TOWN 143,891

PROPERTY TAXPAYER'S BILL OF RIGHTS The Total Assessed Value of this property is:

For more information, call your assessor at 716/307-3959

**Button Peter** 

Kent Kristin 7325 Boyce Hill Rd

Ellicottville, NY 14731

The Uniform Percentage of Value used to establish assessments in your municipality was: 100.00 The assessor estimates the Full Market Value of this property as of July 1, 2015 was: 69,000

If you feel your assessment is too high, you have the right to seek a reduction in the future. For further information, please talk to your assessor or go to www.cattco.org/real\_property. Please note that the period for filing complaints on the above assessment has passed.

Value Tax Purpose Full Value Estimate Value Exemption Exemption Tax Purpose Full Value Estimate

PROPERTY TAXES Taxing Purpose	Total Tax Levy	% Change From <u>Prior Year</u>	<b>Taxable Assessed Value or Units</b>	Rates per \$1000 or per Unit	Tax Amount		
County Tax - 2017	54,596,538	2.2	69,000.00	12.855235	887.01		
Town Tax - 2017	609,801	10.4	69,000.00	5.099040	351.83		
School Relevy					637.13		
Fire TOTAL	55,000	1.0	69,000.00	1.249200	86.19		
If 65 or over, and this is your primary residence, you may be							
eligible for a Sr. Citizen exemption. You must apply by 3/1.							

Property description(s): 12 04 07

PENALTY SCHEDULE	Penalty/Interest	<b>Amount</b>	<b>Total Due</b>	TOTAL TAYED DIE
Due By: 01/31/2017	0.00	1,962.16	1,962.16	TOTAL TAXES DUE
02/28/2017	19.62	1,962.16	1,981.78	
03/31/2017	39.24	1.962.16	2.001.40	

\$1,962.16

Apply For Third Party Notification By: 11/01/2017

#### CHECK BOX [ ] AND RETURN ENTIRE BILL FOR RECEIPT

Bill No. 000147 2017 TOWN & COUNTY TAXES 046000 46.003-1-4.2 RECEIVER'S STUB Mansfield Town of: Pay By: 01/31/2017 **Bank Code** 0.00 1.962.16 1.962.16 School: Ellicottville Cent 02/28/2017 19.62 1,962.16 1,981.78 Property Address: TOTAL TAXES DUE 7325 Boyce Hill Rd 03/31/2017 39.24 1,962.16 2,001.40 \$1,962.16

**Button Peter** Kent Kristin 7325 Boyce Hill Rd Ellicottville, NY 14731



\* For Fiscal Year 01/01/2017 to 12/31/2017

\* Warrant Date 01/01/2017

Bill No. Sequence No.

000148

Page No.

132 1 of 1

# MAKE CHECKS PAYABLE TO:

Betty Jane Horning, Collector Town of Mansfield 7691 Toad Hollow Rd Little Valley, NY 14755 716-938-9360 716-257-9288

#### TO PAY IN PERSON

Monday 9:30AM-3:30PM Thursday 5PM-8PM Saturday 9AM-1PM At Mansfield Town Hall 7691 Toad Hollow Rd

# SWIS S/B/L ADDRESS & LEGAL DESCRIPTION & CK DIGIT

46.001-1-15.2 046000 Address: Kent Rd Town of: Mansfield Ellicottville Cent School:

NYS Tax & Finance School District Code:

210 - 1 Family Res Roll Sect. 1

Parcel Acreage: 12.50 Account No.

**Bank Code** 

CNTY 21,300,484 **Estimated State Aid:** 294,000

100.00

294,000

TOWN 143,891

PROPERTY TAXPAYER'S BILL OF RIGHTS

Calarco Carl Jr

Ellicottville, NY 14731

Calarco Kelly PO Box 693

The Total Assessed Value of this property is:

The Uniform Percentage of Value used to establish assessments in your municipality was: The assessor estimates the Full Market Value of this property as of July 1, 2015 was:

If you feel your assessment is too high, you have the right to seek a reduction in the future. For further information, please talk to your assessor or go to www.cattco.org/real\_property. Please note that the period for filing complaints on the above assessment has passed.

Value Tax Purpose Full Value Estimate Value Exemption Exemption Tax Purpose Full Value Estimate

PROPERTY TAXES Taxing Purpose	Total Tax Levy	% Change From Prior Year	<b>Taxable Assessed Value or Units</b>	Rates per \$1000 or per Unit	Tax Amount				
County Tax - 2017	54,596,538	2.2	294,000.00	12.855235	3,779.44				
Town Tax - 2017	609.801	10.4	294,000.00	5.099040	1,499.12				
School Relevy			,		2,447.33				
Evil Fire Protection TOT	CAL 24,291	0.0	294,000.00	.525293	154.44				
If 65 or over, and this is your primary residence, you may be									
eligible for a Sr. Citizen exe	eligible for a Sr. Citizen exemption. You must apply by 3/1.								

Property description(s): 13 04 07

Ff 660.00

**Total Due** 

7.880.33

7,959.13

8,037.94

PENALTY SCHEDULE Penalty/Interest Amount Due By: 01/31/2017 0.00 7,880.33 02/28/2017 78.80 7.880.33 03/31/2017 157.61 7,880.33

Mansfield

Kent Rd

Ellicottville Cent

For more information, call your assessor at 716/307-3959

TOTAL TAXES DUE

\$7,880.33

Apply For Third Party Notification By: 11/01/2017

### CHECK BOX [ ] AND RETURN ENTIRE BILL FOR RECEIPT

2017 TOWN & COUNTY TAXES RECEIVER'S STUB

Pay By: 01/31/2017 0.00 7.880.33 7.880.33 02/28/2017 78.80 7,880.33 03/31/2017 157.61 7,880.33

7,959.13 8,037.94 046000 46.001-1-15.2

000148

**Bank Code** 

Bill No.

TOTAL TAXES DUE \$7,880.33

Calarco Carl Jr Calarco Kelly PO Box 693 Ellicottville, NY 14731

Town of:

School:

Property Address:



\* For Fiscal Year 01/01/2017 to 12/31/2017

\* Warrant Date 01/01/2017

Bill No. Sequence No.

000149 133

Page No.

1 of 1

# MAKE CHECKS PAYABLE TO:

Betty Jane Horning, Collector Town of Mansfield 7691 Toad Hollow Rd Little Valley, NY 14755 716-938-9360 716-257-9288

#### TO PAY IN PERSON

Monday 9:30AM-3:30PM Thursday 5PM-8PM Saturday 9AM-1PM At Mansfield Town Hall 7691 Toad Hollow Rd

SWIS S/B/L ADDRESS & LEGAL DESCRIPTION & CK DIGIT

46.001-1-15.6 046000

Address: Ellicottville-Maples Rd

Town of: Mansfield Ellicottville Cent School:

NYS Tax & Finance School District Code:

321 - Abandoned ag Roll Sect. 1

13.25

Parcel Acreage:

Account No.

**Bank Code** 

CNTY 21,300,484 **Estimated State Aid:** 

TOWN 143,891

PROPERTY TAXPAYER'S BILL OF RIGHTS

Calarco Matthew A

2203 Keysburg Rd Clarksville, TN 37043

The Total Assessed Value of this property is:

30,900 The Uniform Percentage of Value used to establish assessments in your municipality was: 100.00 The assessor estimates the Full Market Value of this property as of July 1, 2015 was: 30,900

If you feel your assessment is too high, you have the right to seek a reduction in the future. For further information, please talk to your assessor or go to www.cattco.org/real\_property. Please note that the period for filing complaints

on the above assessment has passed.

Value Tax Purpose Full Value Estimate Value Exemption Exemption Tax Purpose Full Value Estimate

PROPERTY TAXES			% Change From	Taxable Assessed Value or Units	Rates per \$1000		
Taxing Purpose	Tota	ıl Tax Levy	<u>Prior Year</u>		<u>or per Unit</u>	Tax Amount	
County Tax - 2017		54,596,538	2.2	30,900.00	12.855235	397.23	
Town Tax - 2017		609,801	10.4	30,900.00	5.099040	157.56	
Evil Fire Protection T	TOTAL	24,291	0.0	30,900.00	.525293	16.23	
If 65 or over, and this is	If 65 or over, and this is your primary residence, you may be						
eligible for a Sr. Citizen exemption. You must apply by 3/1.							
For more information, ca	all your assessor at 7	716/307-3959					

Property description(s): 12/13 04 07

Ff 850.00

PENALTY SCHEDULE	Penalty/Interest	<u>Amount</u>	Total Due
Due By: 01/31/2017	0.00	571.02	571.02
02/28/2017	5.71	571.02	576.73
03/31/2017	11.42	571.02	582.44

TOTAL TAXES DUE

\$571.02

Apply For Third Party Notification By: 11/01/2017

### CHECK BOX [ ] AND RETURN ENTIRE BILL FOR RECEIPT

Bill No. 000149 2017 TOWN & COUNTY TAXES 046000 46.001-1-15.6 RECEIVER'S STUB Mansfield Town of: 571.02 Bank Code Pay By: 01/31/2017 0.00 571.02 School: Ellicottville Cent 02/28/2017 5.71 571.02 576.73 Property Address: Ellicottville-Maples Rd TOTAL TAXES DUE 571.02 03/31/2017 582.44 11.42 \$571.02

Calarco Matthew A 2203 Keysburg Rd Clarksville, TN 37043



\* For Fiscal Year 01/01/2017 to 12/31/2017

\* Warrant Date 01/01/2017

Bill No. Sequence No.

000150 134

Page No. 1 of 1

#### MAKE CHECKS PAYABLE TO:

Betty Jane Horning, Collector Town of Mansfield 7691 Toad Hollow Rd Little Valley, NY 14755 716-938-9360 716-257-9288

#### TO PAY IN PERSON

Monday 9:30AM-3:30PM Thursday 5PM-8PM Saturday 9AM-1PM At Mansfield Town Hall 7691 Toad Hollow Rd

Calder James 36 N Twin Maple Rd St. Augustine, FL 32084

# SWIS S/B/L ADDRESS & LEGAL DESCRIPTION & CK DIGIT

45.003-1-4.5 046000

Address: 7039 Jersey Hollow Rd

Town of: Mansfield Catt-LV Central School:

NYS Tax & Finance School District Code:

210 - 1 Family Res Roll Sect. 1

3.65

Parcel Acreage:

Account No.

**Bank Code** 

CNTY 21,300,484 **Estimated State Aid:** 

103.000

100.00

103,000

TOWN 143,891

PROPERTY TAXPAYER'S BILL OF RIGHTS

The Total Assessed Value of this property is:

The Uniform Percentage of Value used to establish assessments in your municipality was: The assessor estimates the Full Market Value of this property as of July 1, 2015 was:

If you feel your assessment is too high, you have the right to seek a reduction in the future. For further information, please talk to your assessor or go to www.cattco.org/real\_property. Please note that the period for filing complaints on the above assessment has passed.

Value Tax Purpose Full Value Estimate Value Exemption Exemption Tax Purpose Full Value Estimate

PROPERTY TAXE	<u>S</u>		% Change From	Taxable Assessed Value or Units	Rates per \$1000		
Taxing Purpose		Total Tax Levy	Prior Year	Tunusci i zisesseu Vuitue or einius	or per Unit	Tax Amount	
County Tax - 2017		54,596,538	2.2	103,000.00	12.855235	1,324.09	
Town Tax - 2017		609,801	10.4	103,000.00	5.099040	525.20	
Fire	TOTAL	55,000	1.0	103,000.00	1.249200	128.67	
If 65 or over, and this	If 65 or over, and this is your primary residence, you may be						
eligible for a Sr. Citi:	eligible for a Sr. Citizen exemption. You must apply by 3/1.						
For more information	For more information, call your assessor at 716/307-3959						

Property description(s): 59 04 07

naity/interest	<u>Amount</u>	Total Due
0.00	1,977.96	1,977.96
19.78	1,977.96	1,997.74
39.56	1,977.96	2,017.52
	19.78	<b>0.00 1,977.96</b> 19.78 1,977.96

TOTAL TAXES DUE

\$1,977.96

Apply For Third Party Notification By: 11/01/2017

### CHECK BOX [ ] AND RETURN ENTIRE BILL FOR RECEIPT

Bill No. 000150 2017 TOWN & COUNTY TAXES 046000 45.003-1-4.5 RECEIVER'S STUB Mansfield Town of: Pay By: 01/31/2017 **Bank Code** 0.00 1.977.96 1.977.96 School: Catt-LV Central 02/28/2017 19.78 1,977.96 1,997.74 Property Address: 7039 Jersey Hollow Rd TOTAL TAXES DUE 03/31/2017 39.56 1,977.96 2,017.52 \$1,977.96

Calder James 36 N Twin Maple Rd St. Augustine, FL 32084



\* For Fiscal Year 01/01/2017 to 12/31/2017

\* Warrant Date 01/01/2017

Bill No. Sequence No. Page No.

000151 135

1 of 1

#### MAKE CHECKS PAYABLE TO:

Betty Jane Horning, Collector Town of Mansfield 7691 Toad Hollow Rd Little Valley, NY 14755 716-938-9360 716-257-9288

#### TO PAY IN PERSON

Monday 9:30AM-3:30PM Thursday 5PM-8PM Saturday 9AM-1PM At Mansfield Town Hall 7691 Toad Hollow Rd

# SWIS S/B/L ADDRESS & LEGAL DESCRIPTION & CK DIGIT

45.002-1-46 046000 Address: 7547 Barse Rd Town of: Mansfield Catt-LV Central School:

NYS Tax & Finance School District Code:

240 - Rural res Roll Sect. 1 29.85

Parcel Acreage: Account No. 0785

**Bank Code** 

**Estimated State Aid:** 

190,000

100.00

190,000

CNTY 21,300,484 TOWN 143,891

# PROPERTY TAXPAYER'S BILL OF RIGHTS

Callaghan Sean

Callaghan Elizabet 202 Clinton St

Salamanca, NY 14779

The Total Assessed Value of this property is:

For more information, call your assessor at 716/307-3959

The Uniform Percentage of Value used to establish assessments in your municipality was: The assessor estimates the Full Market Value of this property as of July 1, 2015 was:

If you feel your assessment is too high, you have the right to seek a reduction in the future. For further information, please talk to your assessor or go to www.cattco.org/real\_property. Please note that the period for filing complaints on the above assessment has passed.

Value Tax Purpose Full Value Estimate Value Exemption Exemption Tax Purpose Full Value Estimate

PROPERTY TAXE	<u>S</u>		% Change From	Taxable Assessed Value or Units	Rates per \$1000			
Taxing Purpose		Total Tax Levy	Prior Year		or per Unit	Tax Amount		
County Tax - 2017		54,596,538	2.2	190,000.00	12.855235	2,442.49		
Town Tax - 2017		609,801	10.4	190,000.00	5.099040	968.82		
Fire	TOTAL	55,000	1.0	190,000.00	1.249200	237.35		
If 65 or over, and this is your primary residence, you may be								
eligible for a Sr. Citiz	eligible for a Sr. Citizen exemption. You must apply by 3/1.							

Property description(s): 38/39 04 07

Penalty/Interest	<u>Amount</u>	Total Due
0.00	3,648.66	3,648.66
36.49	3,648.66	3,685.15
72.97	3,648.66	3,721.63
	36.49	0.00     3,648.66       36.49     3,648.66

TOTAL TAXES DUE

\$3,648.66

Apply For Third Party Notification By: 11/01/2017

7547 Barse Rd

### CHECK BOX [ ] AND RETURN ENTIRE BILL FOR RECEIPT

2017 TOWN & COUNTY TAXES RECEIVER'S STUB Mansfield Town of: Pay By: 01/31/2017 School: Catt-LV Central

0.00 3,648.66 02/28/2017 36.49 3,648.66 03/31/2017 72.97 3,648.66

3,648.66 3,685.15 3,721.63

Bill No. 000151 046000 45.002-1-46

**Bank Code** 

TOTAL TAXES DUE

\$3,648.66

Callaghan Sean Callaghan Elizabet 202 Clinton St Salamanca, NY 14779

Property Address:



\* For Fiscal Year 01/01/2017 to 12/31/2017

\* Warrant Date 01/01/2017

Bill No. Sequence No.

000152 136

Page No.

1 of 1

### MAKE CHECKS PAYABLE TO:

Betty Jane Horning, Collector Town of Mansfield 7691 Toad Hollow Rd Little Valley, NY 14755 716-938-9360 716-257-9288

#### TO PAY IN PERSON

Monday 9:30AM-3:30PM Thursday 5PM-8PM Saturday 9AM-1PM At Mansfield Town Hall 7691 Toad Hollow Rd

# SWIS S/B/L ADDRESS & LEGAL DESCRIPTION & CK DIGIT

37.003-1-23.1 046000 Address: Plato Rd Town of: Mansfield Ellicottville Cent School:

NYS Tax & Finance School District Code:

34,700

100.00

34,700

105 - Vac farmland Roll Sect. 1

55.20

Parcel Acreage: Account No. 0208

**Estimated State Aid:** 

**Bank Code** 

CNTY 21,300,484 TOWN 143,891

Campbell Mary Ellen 1832 Valley View Dr Medford, ÓR 97504

PROPERTY TAXPAYER'S BILL OF RIGHTS

The Total Assessed Value of this property is:

The Uniform Percentage of Value used to establish assessments in your municipality was:

The assessor estimates the Full Market Value of this property as of July 1, 2015 was:

If you feel your assessment is too high, you have the right to seek a reduction in the future. For further information, please talk to your assessor or go to www.cattco.org/real\_property. Please note that the period for filing complaints on the above assessment has passed.

Value Tax Purpose Full Value Estimate Value Full Value Estimate Exemption Exemption Tax Purpose Ag Dist 5,228 CO/TOWN/SCH 5,228

PROPERTY TAXES Taxing Purpose	<u>S</u>	<u>Total Tax Levy</u>	% Change From <u>Prior Year</u>	Taxable Assessed Value or Units	Rates per \$1000 or per Unit	Tax Amount
County Tax - 2017		54,596,538	2.2	29,472.00	12.855235	378.87
Town Tax - 2017		609,801	10.4	29,472.00	5.099040	150.28
Fire	TOTAL	55,000	1.0	34,700.00	1.249200	43.35
If 65 or over, and this is your primary residence, you may be						

eligible for a Sr. Citizen exemption. You must apply by 3/1. For more information, call your assessor at 716/307-3959

MAY BE SUBJECT TO PAYMENT UNDER AG DIST LAW UNTIL 2020

Property description(s): 08 04 07

Penalty/Interest	<u>Amount</u>	Total Due	TO
0.00	572.50	572.50	TO
5.73	572.50	578.23	
11.45	572.50	583.95	
	<b>0.00</b> 5.73	0.00         572.50           5.73         572.50	0.00         572.50         572.50           5.73         572.50         578.23

OTAL TAXES DUE

\$572.50

Apply For Third Party Notification By: 11/01/2017

Taxes paid by\_

### CHECK BOX [ ] AND RETURN ENTIRE BILL FOR RECEIPT

		20	17 TOWN & 0	COUNTY TA	XES		BIII NO.	000152
Town of:	Mansfield		RECEIVER'S	S STUB			046000	37.003-1-23.1
School:	Ellicottville Cent	Pay By:	01/31/2017	0.00	572.50	572.50	Bank Coo	de
Property Address:	Plato Rd	(	02/28/2017	5.73	572.50	578.23	TOTAL	TAXES DUE
1 7		(	03/31/2017	11.45	572.50	583.95	101111	\$572.50

Campbell Mary Ellen 1832 Valley View Dr Medford, OR 97504



\* For Fiscal Year 01/01/2017 to 12/31/2017

\* Warrant Date 01/01/2017

Bill No. Sequence No.

000153

Page No. 1 of 1

137

# MAKE CHECKS PAYABLE TO:

Betty Jane Horning, Collector Town of Mansfield 7691 Toad Hollow Rd Little Valley, NY 14755 716-938-9360 716-257-9288

#### TO PAY IN PERSON

Monday 9:30AM-3:30PM Thursday 5PM-8PM Saturday 9AM-1PM At Mansfield Town Hall 7691 Toad Hollow Rd

# SWIS S/B/L ADDRESS & LEGAL DESCRIPTION & CK DIGIT

46.001-1-16 046000 Address: 7122 Kent Rd Town of: Mansfield Ellicottville Cent School:

NYS Tax & Finance School District Code:

183,300

100.00

183,300

210 - 1 Family Res Roll Sect. 1

1.35

Parcel Acreage:

Account No.

**Estimated State Aid:** 

**Bank Code** 

CNTY 21,300,484

TOWN 143,891

PROPERTY TAXPAYER'S BILL OF RIGHTS

Campbell Mary Ellen

1832 Valley View Dr Medford, ÓR 97504

The Total Assessed Value of this property is:

The Uniform Percentage of Value used to establish assessments in your municipality was:

The assessor estimates the Full Market Value of this property as of July 1, 2015 was:

If you feel your assessment is too high, you have the right to seek a reduction in the future. For further information, please talk to your assessor or go to www.cattco.org/real\_property. Please note that the period for filing complaints on the above assessment has passed.

Value Tax Purpose Full Value Estimate Value Exemption Exemption Tax Purpose Full Value Estimate

PROPERTY TAXE	<u>S</u>		% Change From	Taxable Assessed Value or Units	Rates per \$1000		
Taxing Purpose		Total Tax Levy	Prior Year		or per Unit	Tax Amount	
County Tax - 2017		54,596,538	2.2	183,300.00	12.855235	2,356.36	
Town Tax - 2017		609,801	10.4	183,300.00	5.099040	934.65	
Fire	TOTAL	55,000	1.0	183,300.00	1.249200	228.98	
If 65 or over, and this	If 65 or over, and this is your primary residence, you may be						
eligible for a Sr. Citizen exemption. You must apply by 3/1.							
For more information	For more information, call your assessor at 716/307-3959						

Property description(s): 13 04 07

PENALTY SCHEDULE	renaity/interest	Amount	Total Due
Due By: 01/31/2017	0.00	3,519.99	3,519.99
02/28/2017	35.20	3,519.99	3,555.19
03/31/2017	70.40	3,519.99	3,590.39

TOTAL TAXES DUE

\$3,519.99

Apply For Third Party Notification By: 11/01/2017

### CHECK BOX [ ] AND RETURN ENTIRE BILL FOR RECEIPT

Bill No. 000153 2017 TOWN & COUNTY TAXES 046000 RECEIVER'S STUB 46.001-1-16 Mansfield Town of: Pay By: 01/31/2017 **Bank Code** 0.00 3.519.99 3,519,99 School: Ellicottville Cent 02/28/2017 35.20 3,519.99 3,555.19 Property Address: 7122 Kent Rd TOTAL TAXES DUE 03/31/2017 70.40 3,519.99 3,590.39 \$3,519.99

Campbell Mary Ellen 1832 Valley View Dr Medford, OR 97504



\* For Fiscal Year 01/01/2017 to 12/31/2017

\* Warrant Date 01/01/2017

Bill No. Sequence No.

000154 138

Page No. 1 of 1

MAKE CHECKS PAYABLE TO:

Betty Jane Horning, Collector Town of Mansfield 7691 Toad Hollow Rd Little Valley, NY 14755 716-938-9360 716-257-9288

TO PAY IN PERSON

Monday 9:30AM-3:30PM Thursday 5PM-8PM Saturday 9AM-1PM At Mansfield Town Hall 7691 Toad Hollow Rd

SWIS S/B/L ADDRESS & LEGAL DESCRIPTION & CK DIGIT

45.002-1-42 046000

Address: 7426 California Hill Rd

Town of: Mansfield Catt-LV Central School:

NYS Tax & Finance School District Code:

210 - 1 Family Res Roll Sect. 1

Parcel Acreage: Account No.

19.89

**Bank Code** 

CNTY 21,300,484 **Estimated State Aid:** 

359,700

100.00

359,700

TOWN 143,891

PROPERTY TAXPAYER'S BILL OF RIGHTS

Canna Anthony R

Ellicottville, NY 14731

PO Box 1144

The Total Assessed Value of this property is:

The Uniform Percentage of Value used to establish assessments in your municipality was: The assessor estimates the Full Market Value of this property as of July 1, 2015 was:

If you feel your assessment is too high, you have the right to seek a reduction in the future. For further information, please talk to your assessor or go to www.cattco.org/real\_property. Please note that the period for filing complaints

on the above assessment has passed.

For more information, call your assessor at 716/307-3959

Value Tax Purpose Full Value Estimate Value Exemption Exemption Tax Purpose Full Value Estimate

PROPERTY TAXE	<u>S</u>		% Change From	Taxable Assessed Value or Units	Rates per \$1000			
<b>Taxing Purpose</b>		Total Tax Levy	Prior Year	Tunus Tabbesseu Vuide 62 Cinus	or per Unit	Tax Amount		
County Tax - 2017		54,596,538	2.2	359,700.00	12.855235	4,624.03		
Town Tax - 2017		609,801	10.4	359,700.00	5.099040	1,834.12		
Fire	TOTAL	55,000	1.0	359,700.00	1.249200	449.34		
If 65 or over, and this is your primary residence, you may be								
eligible for a Sr. Citiz	eligible for a Sr. Citizen exemption. You must apply by 3/1.							

Property description(s): 39 04 07

PENALTY SCHEDULE	Penalty/Interest	<u>Amount</u>	Total Due
Due By: 01/31/2017	0.00	6,907.49	6,907.49
02/28/2017	69.07	6,907.49	6,976.56
03/31/2017	138.15	6,907.49	7,045.64

TOTAL TAXES DUE

\$6,907.49

Apply For Third Party Notification By: 11/01/2017

Catt-LV Central

7426 California Hill Rd

### CHECK BOX [ ] AND RETURN ENTIRE BILL FOR RECEIPT

2017 TOWN & COUNTY TAXES RECEIVER'S STUB Mansfield

Pay By: 01/31/2017 0.00 6,907,49

6.907.49 02/28/2017 69.07 6,907.49 6,976.56 03/31/2017 138.15 6,907.49 7,045.64

Bill No. 000154 046000 45.002-1-42

**Bank Code** 

TOTAL TAXES DUE

\$6,907.49

Canna Anthony R PO Box 1144 Ellicottville, NY 14731

Town of:

School:

Property Address:



\* For Fiscal Year 01/01/2017 to 12/31/2017

\* Warrant Date 01/01/2017

Bill No. Sequence No.

Page No.

000155 139

1 of 1

#### MAKE CHECKS PAYABLE TO:

Betty Jane Horning, Collector Town of Mansfield 7691 Toad Hollow Rd Little Valley, NY 14755 716-938-9360 716-257-9288

#### TO PAY IN PERSON

Monday 9:30AM-3:30PM Thursday 5PM-8PM Saturday 9AM-1PM At Mansfield Town Hall 7691 Toad Hollow Rd

# SWIS S/B/L ADDRESS & LEGAL DESCRIPTION & CK DIGIT

45.002-1-48.1 046000

Address: 7406 California Hill Rd

Town of: Mansfield Catt-LV Central School:

NYS Tax & Finance School District Code:

210 - 1 Family Res Roll Sect. 1

Parcel Acreage: 4.80

Account No.

**Bank Code** 

CNTY 21,300,484 **Estimated State Aid:** 112,000

100.00

112,000

TOWN 143,891

PROPERTY TAXPAYER'S BILL OF RIGHTS

Canna Anthony R

Getsville, NY 14068

Dehn Sharon L PO Box 534

The Total Assessed Value of this property is:

The Uniform Percentage of Value used to establish assessments in your municipality was: The assessor estimates the Full Market Value of this property as of July 1, 2015 was:

If you feel your assessment is too high, you have the right to seek a reduction in the future. For further information, please talk to your assessor or go to www.cattco.org/real\_property. Please note that the period for filing complaints

on the above assessment has passed.

<b>Exemption</b>	<u>Value</u>	Tax Purpose	Full Value Estimate	<b>Exemption</b>	Value	Tax Purpose	Full Value Estimate
------------------	--------------	-------------	---------------------	------------------	-------	-------------	---------------------

PROPERTY TAXES		% Change From	Taxable Assessed Value or Units	Rates per \$1000		
Taxing Purpose	Total Tax Levy	Prior Year		or per Unit	Tax Amount	
County Tax - 2017	54,596,538	2.2	112,000.00	12.855235	1,439.79	
Town Tax - 2017	609,801	10.4	112,000.00	5.099040	571.09	
Fire TOT	TAL 55,000	1.0	112,000.00	1.249200	139.91	
If 65 or over, and this is your primary residence, you may be						
eligible for a Sr. Citizen exemption. You must apply by 3/1.						
For more information, call v	your assessor at 716/307-3959					

Property description(s): 38 04 07

PENALTY SCHEDULE	Penalty/Interest	Amount	<b>Total Due</b>	r
Due By: 01/31/2017	0.00	2,150.79	2,150.79	_
02/28/2017	21.51	2,150.79	2,172.30	
03/31/2017	43.02	2,150.79	2,193.81	

TOTAL TAXES DUE

\$2,150.79

Apply For Third Party Notification By: 11/01/2017

# CHECK BOX [ ] AND RETURN ENTIRE BILL FOR RECEIPT

Bill No. 000155 2017 TOWN & COUNTY TAXES 046000 45.002-1-48.1 RECEIVER'S STUB Mansfield Town of: Pay By: 01/31/2017 **Bank Code** 0.00 2,150,79 2.150.79 School: Catt-LV Central 02/28/2017 21.51 2,150.79 2,172.30 Property Address: 7406 California Hill Rd TOTAL TAXES DUE 03/31/2017 2,150.79 2,193.81 43.02 \$2,150.79

Canna Anthony R Dehn Sharon L PO Box 534 Getsville, NY 14068



\* For Fiscal Year 01/01/2017 to 12/31/2017

Canna Anthony R

Getzville, NY 14068

Dehn Sharon L 345 Getzville Rd

PO Box 534

PROPERTY TAXPAYER'S BILL OF RIGHTS

For more information, call your assessor at 716/307-3959

\* Warrant Date 01/01/2017

Bill No. Sequence No.

000156 140

Page No. 1 of 1

### MAKE CHECKS PAYABLE TO:

Betty Jane Horning, Collector Town of Mansfield 7691 Toad Hollow Rd Little Valley, NY 14755 716-938-9360 716-257-9288

#### TO PAY IN PERSON

Monday 9:30AM-3:30PM Thursday 5PM-8PM Saturday 9AM-1PM At Mansfield Town Hall 7691 Toad Hollow Rd

# SWIS S/B/L ADDRESS & LEGAL DESCRIPTION & CK DIGIT

45.002-1-48.2 046000 Address: California Hill Rd Town of: Mansfield Catt-LV Central School:

NYS Tax & Finance School District Code:

323 - Vacant rural Roll Sect. 1 Parcel Acreage: 36.20

Account No.

**Bank Code** 

CNTY 21,300,484 **Estimated State Aid:** 

34.500

TOWN 143,891

The Total Assessed Value of this property is: The Uniform Percentage of Value used to establish assessments in your municipality was:

100.00 The assessor estimates the Full Market Value of this property as of July 1, 2015 was: 34.500

If you feel your assessment is too high, you have the right to seek a reduction in the future. For further information, please talk to your assessor or go to www.cattco.org/real\_property. Please note that the period for filing complaints on the above assessment has passed.

Value Tax Purpose Full Value Estimate Value Exemption Exemption Tax Purpose Full Value Estimate

PROPERTY TAXES	<u>S</u>		% Change From	Taxable Assessed Value or Units	Rates per \$1000	
<b>Taxing Purpose</b>		Total Tax Levy	Prior Year		or per Unit	Tax Amount
County Tax - 2017		54,596,538	2.2	34,500.00	12.855235	443.51
Town Tax - 2017		609,801	10.4	34,500.00	5.099040	175.92
Fire	TOTAL	55,000	1.0	34,500.00	1.249200	43.10
If 65 or over, and this is your primary residence, you may be						
eligible for a Sr. Citizen exemption. You must apply by 3/1.						

Property description(s): 38 04 07

PENALTY SCHEDULE	Penaity/Interest	<u>Amount</u>	Total Due
Due By: 01/31/2017	0.00	662.53	662.53
02/28/2017	6.63	662.53	669.16
03/31/2017	13.25	662.53	675.78

TOTAL TAXES DUE

\$662.53

Apply For Third Party Notification By: 11/01/2017

#### CHECK BOX [ ] AND RETURN ENTIRE BILL FOR RECEIPT

Bill No. 000156 2017 TOWN & COUNTY TAXES 046000 45.002-1-48.2 RECEIVER'S STUB Mansfield Town of: Pay By: 01/31/2017 **Bank Code** 0.00 662.53 662.53 School: Catt-LV Central 02/28/2017 6.63 662.53 669.16 Property Address: California Hill Rd TOTAL TAXES DUE 03/31/2017 662.53 675.78 13.25 \$662.53

Canna Anthony R Dehn Sharon L 345 Getzville Rd PO Box 534 Getzville, NY 14068



\* For Fiscal Year 01/01/2017 to 12/31/2017

\* Warrant Date 01/01/2017

Bill No. Sequence No. Page No.

000157 141

1 of 1

### MAKE CHECKS PAYABLE TO:

Betty Jane Horning, Collector Town of Mansfield 7691 Toad Hollow Rd Little Valley, NY 14755 716-938-9360 716-257-9288

#### TO PAY IN PERSON

Monday 9:30AM-3:30PM Thursday 5PM-8PM Saturday 9AM-1PM At Mansfield Town Hall 7691 Toad Hollow Rd

# SWIS S/B/L ADDRESS & LEGAL DESCRIPTION & CK DIGIT

45.018-1-19 046000 Address: Toad Hollow Rd Town of: Mansfield Catt-LV Central School:

NYS Tax & Finance School District Code:

4,400

4,400

100.00

314 - Rural vac<10 Roll Sect. 1

Parcel Acreage: 2.92

Account No.

**Bank Code** 

**Estimated State Aid:** 

CNTY 21,300,484

TOWN 143,891

# PROPERTY TAXPAYER'S BILL OF RIGHTS

Cannavo Joseph

119 Campus Dr E Amherst, NY 14226

The Total Assessed Value of this property is:

The Uniform Percentage of Value used to establish assessments in your municipality was: The assessor estimates the Full Market Value of this property as of July 1, 2015 was:

If you feel your assessment is too high, you have the right to seek a reduction in the future. For further information, please talk to your assessor or go to www.cattco.org/real\_property. Please note that the period for filing complaints

on the above assessment has passed.

For more information, call your assessor at 716/307-3959

Value Tax Purpose Full Value Estimate Value Exemption Exemption Tax Purpose Full Value Estimate

PROPERTY TAXES  Taxing Purpose	Total Tax Levy	% Change From <u>Prior Year</u>	Taxable Assessed Value or Units	Rates per \$1000 or per Unit	Tax Amount			
County Tax - 2017	54,596,538	2.2	4,400.00	12.855235	56.56			
Town Tax - 2017	609,801	10.4	4,400.00	5.099040	22.44			
School Relevy					70.18			
L.v. Fire Protection TOTAL	21,500	0.0	4,400.00	.696210	3.06			
If 65 or over, and this is your primary	y residence, you may be							
eligible for a Sr. Citizen exemption.	eligible for a Sr. Citizen exemption. You must apply by 3/1.							

Property description(s): 59 04 07 Indian Village Sub Div

Amount	Total Due
152.24	152.24
152.24	153.76
152.24	155.28
	152.24

TOTAL TAXES DUE

\$152.24

Apply For Third Party Notification By: 11/01/2017

### CHECK BOX [ ] AND RETURN ENTIRE BILL FOR RECEIPT

Bill No. 000157 2017 TOWN & COUNTY TAXES 046000 RECEIVER'S STUB 45.018-1-19 Mansfield Town of: Pay By: 01/31/2017 **Bank Code** 0.00 152.24 152.24 School: Catt-LV Central 02/28/2017 1.52 152.24 153.76 Property Address: Toad Hollow Rd TOTAL TAXES DUE 03/31/2017 3.04 152.24 155.28 \$152.24

Cannavo Joseph 119 Campus Dr E Amherst, NY 14226



\* For Fiscal Year 01/01/2017 to 12/31/2017

Cannon Tracy L

Cannon Elton L 7656 Wilson Rd

PROPERTY TAXPAYER'S BILL OF RIGHTS

Little Valley, NY 14755

MAKE CHECKS PAYABLE TO:

\* Warrant Date 01/01/2017

Bill No. Sequence No.

000158 142

Page No.

1 of 1

#### SWIS S/B/L ADDRESS & LEGAL DESCRIPTION & CK DIGIT TO PAY IN PERSON 36.003-2-4.3 046000

Address:

Town of:

School:

Betty Jane Horning, Collector Town of Mansfield 7691 Toad Hollow Rd Little Valley, NY 14755 716-938-9360 716-257-9288

Monday 9:30AM-3:30PM Thursday 5PM-8PM Saturday 9AM-1PM At Mansfield Town Hall 7691 Toad Hollow Rd

NYS Tax & Finance School District Code: 240 - Rural res

Mansfield

7656 Wilson Rd

Catt-LV Central

Roll Sect. 1 Parcel Acreage: 16.55

Account No. 1035

**Bank Code** 

CNTY 21,300,484 **Estimated State Aid:** 

TOWN 143,891 92,800

The Total Assessed Value of this property is: The Uniform Percentage of Value used to establish assessments in your municipality was:

100.00 The assessor estimates the Full Market Value of this property as of July 1, 2015 was: 92,800

If you feel your assessment is too high, you have the right to seek a reduction in the future. For further information, please talk to your assessor or go to www.cattco.org/real\_property. Please note that the period for filing complaints on the above assessment has passed.

Value Tax Purpose Full Value Estimate Value Exemption Exemption Tax Purpose Full Value Estimate

PROPERTY TAXE	<u>S</u>		% Change From	Taxable Assessed Value or Units	Rates per \$1000		
Taxing Purpose		Total Tax Levy	Prior Year	Tunusci i zisesseu Vuitue or einius	or per Unit	Tax Amount	
County Tax - 2017		54,596,538	2.2	92,800.00	12.855235	1,192.97	
Town Tax - 2017		609,801	10.4	92,800.00	5.099040	473.19	
Fire	TOTAL	55,000	1.0	92,800.00	1.249200	115.93	
If 65 or over, and this is your primary residence, you may be							
eligible for a Sr. Citizen exemption. You must apply by 3/1.							
For more information	For more information, call your assessor at 716/307-3959						

Property description(s): 25 04 07

Penalty/Interest	Amount	<u> 1 otal Due</u>
0.00	1,782.09	1,782.09
17.82	1,782.09	1,799.91
35.64	1,782.09	1,817.73
	<b>0.00</b> 17.82	17.82 1,782.09

TOTAL TAXES DUE

\$1,782.09

Apply For Third Party Notification By: 11/01/2017

### CHECK BOX [ ] AND RETURN ENTIRE BILL FOR RECEIPT

Bill No. 000158 2017 TOWN & COUNTY TAXES 046000 36.003-2-4.3 RECEIVER'S STUB Mansfield Town of: Pay By: 01/31/2017 **Bank Code** 0.00 1.782.09 1.782.09 School: Catt-LV Central 02/28/2017 17.82 1,782.09 1,799.91 Property Address: 7656 Wilson Rd TOTAL TAXES DUE 03/31/2017 1,782.09 1,817.73 35.64 \$1,782.09

Cannon Tracy L Cannon Elton L 7656 Wilson Rd Little Valley, NY 14755



\* For Fiscal Year 01/01/2017 to 12/31/2017

\* Warrant Date 01/01/2017

Bill No. Sequence No.

000159

Page No.

143

1 of 1

#### MAKE CHECKS PAYABLE TO:

Betty Jane Horning, Collector Town of Mansfield 7691 Toad Hollow Rd Little Valley, NY 14755 716-938-9360 716-257-9288

#### TO PAY IN PERSON

Monday 9:30AM-3:30PM Thursday 5PM-8PM Saturday 9AM-1PM At Mansfield Town Hall 7691 Toad Hollow Rd

# SWIS S/B/L ADDRESS & LEGAL DESCRIPTION & CK DIGIT

55.001-2-10 046000

Address: 6353 Hencoop Hollow Rd

Town of: Mansfield Ellicottville Cent School:

NYS Tax & Finance School District Code:

210 - 1 Family Res Roll Sect. 1 **Parcel Dimensions:** 

Account No.

116.00 X 240.00

**Bank Code** 

CNTY 21,300,484 **Estimated State Aid:** 

226,000

TOWN 143,891

PROPERTY TAXPAYER'S BILL OF RIGHTS

Cansick Michael T

Jacot Maria Theresa 82 Dongall Dr

Toronto, Ont, Canada

The Total Assessed Value of this property is:

For more information, call your assessor at 716/307-3959

M4G3G8

The Uniform Percentage of Value used to establish assessments in your municipality was:

100.00 The assessor estimates the Full Market Value of this property as of July 1, 2015 was: 226,000 If you feel your assessment is too high, you have the right to seek a reduction in the future. For further information,

please talk to your assessor or go to www.cattco.org/real\_property. Please note that the period for filing complaints on the above assessment has passed.

Value Tax Purpose Full Value Estimate Value Exemption Exemption Tax Purpose Full Value Estimate

PROPERTY TAXES Taxing Purpose	Total Tax Levy	% Change From Prior Year	<b>Taxable Assessed Value or Units</b>	Rates per \$1000 or per Unit	Tax Amount
County Tax - 2017	54,596,538	2.2	226,000.00	12.855235	2,905.28
Town Tax - 2017	609,801	10.4	226,000.00	5.099040	1,152.38
Evil Fire Protection TOTAL	24,291	0.0	226,000.00	.525293	118.72
If 65 or over, and this is your prima	ry residence, you may be				
eligible for a Sr. Citizen exemption.	You must apply by 3/1.				

Property description(s): 02 04 07

Penalty/Interest	<u>Amount</u>	Total Due
0.00	4,176.38	4,176.38
41.76	4,176.38	4,218.14
83.53	4,176.38	4,259.91
	<b>0.00</b> 41.76	0.00     4,176.38       41.76     4,176.38

TOTAL TAXES DUE

\$4,176.38

Apply For Third Party Notification By: 11/01/2017

# CHECK BOX [ ] AND RETURN ENTIRE BILL FOR RECEIPT

Bill No. 000159 2017 TOWN & COUNTY TAXES 046000 RECEIVER'S STUB 55.001-2-10 Mansfield Town of: Pay By: 01/31/2017 **Bank Code** 0.00 4.176.38 4.176.38 School: Ellicottville Cent 02/28/2017 41.76 4,176.38 4,218.14 Property Address: TOTAL TAXES DUE 6353 Hencoop Hollow Rd 03/31/2017 83.53 4,176.38 4,259.91 \$4,176.38

Cansick Michael T Jacot Maria Theresa 82 Dongall Dr Toronto, Ont, Canada M4G3G8



\* For Fiscal Year 01/01/2017 to 12/31/2017

\* Warrant Date 01/01/2017

Bill No. Sequence No.

000160 144

Page No. 1 of 1

#### MAKE CHECKS PAYABLE TO:

Betty Jane Horning, Collector Town of Mansfield 7691 Toad Hollow Rd Little Valley, NY 14755 716-938-9360 716-257-9288

#### TO PAY IN PERSON

Monday 9:30AM-3:30PM Thursday 5PM-8PM Saturday 9AM-1PM At Mansfield Town Hall 7691 Toad Hollow Rd

# SWIS S/B/L ADDRESS & LEGAL DESCRIPTION & CK DIGIT

36.004-1-4.4 046000

Address: 7724 Toad Hollow Rd

Town of: Mansfield Catt-LV Central School:

NYS Tax & Finance School District Code:

210 - 1 Family Res Roll Sect. 1

Parcel Acreage:

14.50

Account No.

**Bank Code** 

CNTY 21,300,484 **Estimated State Aid:** 

105,000

TOWN 143,891

PROPERTY TAXPAYER'S BILL OF RIGHTS

Carter John III

Carter Nancy S 7724 Toad Hollow Rd

Little Valley, NY 14755

The Total Assessed Value of this property is:

The Uniform Percentage of Value used to establish assessments in your municipality was: 100.00 The assessor estimates the Full Market Value of this property as of July 1, 2015 was: 105,000

If you feel your assessment is too high, you have the right to seek a reduction in the future. For further information, please talk to your assessor or go to www.cattco.org/real\_property. Please note that the period for filing complaints

on the above assessment has passed.

For more information, call your assessor at 716/307-3959

<b>Exemption</b>	Value <u>Tax Purpose</u> <u>Full Value Estimate</u>	<u>Exemption</u> <u>Val</u>	ue Tax Purpose	Full Value Estimate
Ag Dist	1.668 CO/TOWN/SCH 1.668			

PROPERTY TAXI Taxing Purpose	<u>ES</u>	Total Tax Levy	% Change From <u>Prior Year</u>	<b>Taxable Assessed Value or Units</b>	Rates per \$1000 or per Unit	Tax Amount		
County Tax - 2017		54,596,538	2.2	103,332.00	12.855235	1,328.36		
Town Tax - 2017		609,801	10.4	103,332.00	5.099040	526.89		
Fire	TOTAL	55,000	1.0	105,000.00	1.249200	131.17		
If 65 or over, and this is your primary residence, you may be								
eligible for a Sr. Citizen exemption. You must apply by 3/1.								

MAY BE SUBJECT TO PAYMENT UNDER AG DIST LAW UNTIL 2020

Property description(s): 39/40 04 07

PENALTY SCHEDULE	Penalty/Interest	<b>Amount</b>	<b>Total Due</b>	TOTAL T
Due By: 01/31/2017	0.00	1,986.42	1,986.42	TOTAL TA
02/28/2017	19.86	1,986.42	2,006.28	
03/31/2017	39.73	1,986.42	2,026.15	

**AXES DUE** 

\$1,986.42

Apply For Third Party Notification By: 11/01/2017

### CHECK BOX [ ] AND RETURN ENTIRE BILL FOR RECEIPT

Bill No. 000160 2017 TOWN & COUNTY TAXES 046000 36.004-1-4.4 RECEIVER'S STUB Mansfield Town of: 1,986.42 Bank Code Pay By: 01/31/2017 0.00 1.986.42 School: Catt-LV Central 02/28/2017 19.86 1,986.42 2,006.28 Property Address: 7724 Toad Hollow Rd TOTAL TAXES DUE 03/31/2017 39.73 1,986.42 2,026.15 \$1,986.42

Carter John III Carter Nancy S 7724 Toad Hollow Rd Little Valley, NY 14755



\* For Fiscal Year 01/01/2017 to 12/31/2017

\* Warrant Date 01/01/2017

Bill No. Sequence No.

000161 145

Page No. 1 of 1

## MAKE CHECKS PAYABLE TO:

Betty Jane Horning, Collector Town of Mansfield 7691 Toad Hollow Rd Little Valley, NY 14755 716-938-9360 716-257-9288

#### TO PAY IN PERSON

Monday 9:30AM-3:30PM Thursday 5PM-8PM Saturday 9AM-1PM At Mansfield Town Hall 7691 Toad Hollow Rd

# SWIS S/B/L ADDRESS & LEGAL DESCRIPTION & CK DIGIT

45.003-1-7.7 046000 Address: 6910 Sodum Rd Town of: Mansfield Catt-LV Central School:

NYS Tax & Finance School District Code:

210 - 1 Family Res Roll Sect. 1

Parcel Acreage:

22.35

Account No. 0665

**Bank Code** 

CNTY 21,300,484

TOWN 143,891

# PROPERTY TAXPAYER'S BILL OF RIGHTS

Caruso Anthony R

Little Valley, NY 14755

Caruso Linda L 6910 Sodum Rd

The Total Assessed Value of this property is:

For more information, call your assessor at 716/307-3959

60,000

**Estimated State Aid:** 

The Uniform Percentage of Value used to establish assessments in your municipality was: 100.00 The assessor estimates the Full Market Value of this property as of July 1, 2015 was: 60,000

If you feel your assessment is too high, you have the right to seek a reduction in the future. For further information, please talk to your assessor or go to www.cattco.org/real\_property. Please note that the period for filing complaints on the above assessment has passed.

Value Tax Purpose Full Value Estimate Value Exemption Exemption Tax Purpose Full Value Estimate

PROPERTY TAXES Taxing Purpose	Total Tax Levy	% Change From Prior Year	Taxable Assessed Value or Units	Rates per \$1000 or per Unit	Tax Amount			
Turning Turpose	10441 1411 2501,	21101 1011		or per cane	2411 12110 1111			
County Tax - 2017	54,596,538	2.2	60,000.00	12.855235	771.31			
Town Tax - 2017	609,801	10.4	60,000.00	5.099040	305.94			
L.v. Fire Protection TOTAL	21,500	0.0	60,000.00	.696210	41.77			
If 65 or over, and this is your primary residence, you may be								
eligible for a Sr. Citizen exemption	You must apply by 3/1.							

Property description(s): 52 04 07

PENALTY SCHEDULE	Penalty/Interest	<u>Amount</u>	Total Due
Due By: 01/31/2017	0.00	1,119.02	1,119.02
02/28/2017	11.19	1,119.02	1,130.21
03/31/2017	22.38	1,119.02	1,141.40

TOTAL TAXES DUE

\$1,119.02

Apply For Third Party Notification By: 11/01/2017

## CHECK BOX [ ] AND RETURN ENTIRE BILL FOR RECEIPT

Bill No. 000161 2017 TOWN & COUNTY TAXES 046000 45.003-1-7.7 RECEIVER'S STUB Mansfield Town of: 1,119.02 Bank Code Pay By: 01/31/2017 0.00 1.119.02 School: Catt-LV Central 02/28/2017 11.19 1,119.02 1,130.21 Property Address: 6910 Sodum Rd TOTAL TAXES DUE 03/31/2017 22.38 1,119.02 1,141.40 \$1,119.02

Caruso Anthony R Caruso Linda L 6910 Sodum Rd Little Valley, NY 14755



\* For Fiscal Year 01/01/2017 to 12/31/2017

\* Warrant Date 01/01/2017

Bill No. Sequence No.

000163 146 1 of 1

Page No.

MAKE CHECKS PAYABLE TO:

Betty Jane Horning, Collector Town of Mansfield 7691 Toad Hollow Rd Little Valley, NY 14755 716-938-9360 716-257-9288 TO PAY IN PERSON

Monday 9:30AM-3:30PM Thursday 5PM-8PM Saturday 9AM-1PM At Mansfield Town Hall 7691 Toad Hollow Rd SWIS S/B/L ADDRESS & LEGAL DESCRIPTION & CK DIGIT

046000 37.003-1-29Address: Town Line Rd MansfieldSchool: Ellicottville Cent

NYS Tax & Finance School District Code:

300

300

314 - Rural vac<10 **Roll Sect.** 1 **Parcel Dimensions:** 170.00 X 60.00

Account No. 0067

Bank Code

**Estimated State Aid:** 

CNTY 21,300,484

TOWN 143,891

PROPERTY TAXPAYER'S BILL OF RIGHTS

Castine Edward A Jr

Castine Kevin M 159 Bryant St

Buffalo, NY 14222

The Total Assessed Value of this property is:

The Uniform Percentage of Value used to establish assessments in your municipality was:

100.00

The assessor estimates the Full Market Value of this property as of July 1, 2015 was:

If you feel your assessment is too high, you have the right to seek a reduction in the future. For further information, please talk to your assessor or go to www.cattco.org/real\_property. Please note that the period for filing complaints

on the above assessment has passed.

For more information, call your assessor at 716/307-3959

<u>Exemption</u> <u>Value Tax Purpose</u> <u>Full Value Estimate</u> <u>Exemption</u> <u>Value Tax Purpose</u> <u>Full Value Estimate</u>

PROPERTY TAXES Taxing Purpose	Total Tax Levy	% Change From Prior Year	<b>Taxable Assessed Value or Units</b>	Rates per \$1000 or per Unit	Tax Amount		
Turning Turpose	10001 1011 1011	21101 1011		or per cane			
County Tax - 2017	54,596,538	2.2	300.00	12.855235	3.86		
Town Tax - 2017	609,801	10.4	300.00	5.099040	1.53		
Fire TOT	AL 55,000	1.0	300.00	1.249200	0.37		
If 65 or over, and this is your primary residence, you may be							
eligible for a Sr. Citizen exemption. You must apply by 3/1.							

Property description(s): 07	04 0/ Trus	tee	
PENALTY SCHEDULE	Penalty/Interest	<b>Amount</b>	<b>Total Due</b>
Due By: 01/31/2017	0.00	5.76	5.76
02/28/2017	0.06	5.76	5.82
03/31/2017	0.12	5.76	5.88

TOTAL TAXES DUE

\$5.76

Apply For Third Party Notification By: 11/01/2017

Taxes paid by \_\_\_\_\_CA CH

## CHECK BOX [ ] AND RETURN ENTIRE BILL FOR RECEIPT

Bill No. 000163 2017 TOWN & COUNTY TAXES 046000 RECEIVER'S STUB 37.003-1-29 Mansfield Town of: Pay By: 01/31/2017 **Bank Code** 0.00 5.76 5.76 School: Ellicottville Cent 02/28/2017 0.06 5.76 5.82 Town Line Rd Property Address: TOTAL TAXES DUE 03/31/2017 5.76 5.88 0.12 \$5.76

Castine Edward A Jr Castine Kevin M 159 Bryant St Buffalo, NY 14222



\* For Fiscal Year 01/01/2017 to 12/31/2017

\* Warrant Date 01/01/2017

Bill No. Sequence No.

000164

Page No.

147 1 of 1

## MAKE CHECKS PAYABLE TO:

Betty Jane Horning, Collector Town of Mansfield 7691 Toad Hollow Rd Little Valley, NY 14755 716-938-9360 716-257-9288

#### TO PAY IN PERSON

Monday 9:30AM-3:30PM Thursday 5PM-8PM Saturday 9AM-1PM At Mansfield Town Hall 7691 Toad Hollow Rd

# SWIS S/B/L ADDRESS & LEGAL DESCRIPTION & CK DIGIT

37.003-1-12.2 046000 Address: Crumb Hill Rd Town of: Mansfield Ellicottville Cent School:

NYS Tax & Finance School District Code:

311 - Res vac land Roll Sect. 1

Parcel Acreage: 7.71 Account No.

**Bank Code** 

CNTY 21,300,484 **Estimated State Aid:** 

TOWN 143,891

Grand Island, NY 14072

PROPERTY TAXPAYER'S BILL OF RIGHTS The Total Assessed Value of this property is:

Caswell John A

Caswell Louise M 3036 E River Rd

5,500 The Uniform Percentage of Value used to establish assessments in your municipality was: 100.00 The assessor estimates the Full Market Value of this property as of July 1, 2015 was: 5,500

If you feel your assessment is too high, you have the right to seek a reduction in the future. For further information, please talk to your assessor or go to www.cattco.org/real\_property. Please note that the period for filing complaints

on the above assessment has passed.

Value Tax Purpose Full Value Estimate Value Exemption Exemption Tax Purpose Full Value Estimate

PROPERTY TAXI	E <u>S</u>		% Change From	Taxable Assessed Value or Units	Rates per \$1000		
Taxing Purpose		Total Tax Levy	Prior Year		or per Unit	Tax Amount	
County Tax - 2017		54,596,538	2.2	5,500.00	12.855235	70.70	
Town Tax - 2017		609,801	10.4	5,500.00	5.099040	28.04	
Fire	TOTAL	55,000	1.0	5,500.00	1.249200	6.87	
If 65 or over, and th	If 65 or over, and this is your primary residence, you may be						
eligible for a Sr. Citizen exemption. You must apply by 3/1.							
For more information	n, call your asse	essor at 716/307-3959					

PENALTY SCHEDULE	Penalty/Interest	<b>Amount</b>	Total Due	TOTAL TAVES DIE
Due By: 01/31/2017	0.00	105.61	105.61	TOTAL TAXES DUE
02/28/2017	1.06	105.61	106.67	
03/31/2017	2.11	105.61	107.72	

\$105.61

Apply For Third Party Notification By: 11/01/2017

## CHECK BOX [ ] AND RETURN ENTIRE BILL FOR RECEIPT

Bill No. 000164 2017 TOWN & COUNTY TAXES 046000 37.003-1-12.2 RECEIVER'S STUB Mansfield Town of: Pay By: 01/31/2017 **Bank Code** 0.00 105.61 105.61 School: Ellicottville Cent 02/28/2017 1.06 105.61 106.67 Property Address: Crumb Hill Rd TOTAL TAXES DUE 03/31/2017 105.61 107.72 2.11 \$105.61

Caswell John A Caswell Louise M 3036 E River Rd Grand Island, NY 14072



\* For Fiscal Year 01/01/2017 to 12/31/2017

\* Warrant Date 01/01/2017

Bill No. Sequence No.

000165 148

Page No. 1 of 1

#### MAKE CHECKS PAYABLE TO:

Betty Jane Horning, Collector Town of Mansfield 7691 Toad Hollow Rd Little Valley, NY 14755 716-938-9360 716-257-9288

#### TO PAY IN PERSON

Monday 9:30AM-3:30PM Thursday 5PM-8PM Saturday 9AM-1PM At Mansfield Town Hall 7691 Toad Hollow Rd

# SWIS S/B/L ADDRESS & LEGAL DESCRIPTION & CK DIGIT

046000 37.003-1-13Address: 7320 Plato RdTown of: MansfieldSchool: Ellicottville Cent

NYS Tax & Finance School District Code:

34,600

100.00

34,600

210 - 1 Family Res Roll Sect. 1
Parcel Acreage: 15.66

Parcel Acreage: Account No. 0034

**Estimated State Aid:** 

**Bank Code** 

CNTY 21,300,484

TOWN 143,891

# PROPERTY TAXPAYER'S BILL OF RIGHTS

Caswell John A

Caswell Louise M 3036 E River Rd

Grand Island, NY 14072

The Total Assessed Value of this property is:

The Uniform Percentage of Value used to establish assessments in your municipality was:

The assessor estimates the Full Market Value of this property as of July 1, 2015 was:

If you feel your assessment is too high you have the right to seek a reduction in the future.

If you feel your assessment is too high, you have the right to seek a reduction in the future. For further information, please talk to your assessor or go to www.cattco.org/real\_property. Please note that the period for filing complaints on the above assessment has passed.

**Exemption** Value Tax Purpose Full Value Estimate **Exemption** Value Tax Purpose Full Value Estimate

PROPERTY TAXE Taxing Purpose	<u>CS</u>	Total Tax Levy	% Change From <u>Prior Year</u>	Taxable Assessed Value or Units	Rates per \$1000 or per Unit	Tax Amount
County Tax - 2017		54,596,538	2.2	34,600.00	12.855235	444.79
Town Tax - 2017		609,801	10.4	34,600.00	5.099040	176.43
Fire	TOTAL	55,000	1.0	34,600.00	1.249200	43.22
If 65 or over, and thi	s is your prima	ry residence, you may be				

eligible for a Sr. Citizen exemption. You must apply by 3/1. For more information, call your assessor at 716/307-3959

Property description(s): 16 04 07

PENALTY SCHEDULE	Penalty/Interest	<b>Amount</b>	<b>Total Due</b>
Due By: 01/31/2017	0.00	664.44	664.44
02/28/2017	6.64	664.44	671.08
03/31/2017	13.29	664.44	677.73

TOTAL TAXES DUE

\$664.44

Apply For Third Party Notification By: 11/01/2017

Taxes paid by \_\_\_\_\_CA CF

## CHECK BOX [ ] AND RETURN ENTIRE BILL FOR RECEIPT

Bill No. 000165 2017 TOWN & COUNTY TAXES 046000 RECEIVER'S STUB 37.003-1-13 Mansfield Town of: Pay By: 01/31/2017 **Bank Code** 0.00 664.44 664.44 School: Ellicottville Cent 02/28/2017 6.64 664.44 671.08 7320 Plato Rd Property Address: TOTAL TAXES DUE 677.73 03/31/2017 13.29 664.44 \$664.44

Caswell John A Caswell Louise M 3036 E River Rd Grand Island, NY 14072



\* For Fiscal Year 01/01/2017 to 12/31/2017

Bill No. Sequence No.

000166 149

1 of 1

Page No.

MAKE CHECKS PAYABLE TO:

\* Warrant Date 01/01/2017

Betty Jane Horning, Collector Town of Mansfield 7691 Toad Hollow Rd Little Valley, NY 14755 716-938-9360 716-257-9288

#### TO PAY IN PERSON

Monday 9:30AM-3:30PM Thursday 5PM-8PM Saturday 9AM-1PM At Mansfield Town Hall 7691 Toad Hollow Rd

# SWIS S/B/L ADDRESS & LEGAL DESCRIPTION & CK DIGIT

55.001-1-4.5 046000 Address: Woodard Rd Town of: Mansfield Ellicottville Cent School:

NYS Tax & Finance School District Code:

323 - Vacant rural Roll Sect. 1

4.75

Parcel Acreage: Account No.

**Bank Code** 

**Estimated State Aid:** 

49,500

100.00

49,500

CNTY 21,300,484 TOWN 143,891

PROPERTY TAXPAYER'S BILL OF RIGHTS

PO Box 569

Cavce Whistler Susan

Ellicottville, NY 14731

The Total Assessed Value of this property is:

The Uniform Percentage of Value used to establish assessments in your municipality was: The assessor estimates the Full Market Value of this property as of July 1, 2015 was:

If you feel your assessment is too high, you have the right to seek a reduction in the future. For further information, please talk to your assessor or go to www.cattco.org/real\_property. Please note that the period for filing complaints

on the above assessment has passed.

Exemption	Value	Tax Purpose	Full Value Estimate	Exemption	Value	Tax Purpose	Full Value Estimate
Exchiption	v aruc	Tux Turpose	I dii value Estillate	Excliption	v aruc	Tax Turpose	Tull value Estillate

PROPERTY TAXES			% Change From	Taxable Assessed Value or Units	Rates per \$1000			
Taxing Purpose		Total Tax Levy	Prior Year		or per Unit	Tax Amount		
County Tax - 2017		54,596,538	2.2	49,500.00	12.855235	636.33		
Town Tax - 2017		609,801	10.4	49,500.00	5.099040	252.40		
<b>Evil Fire Protection</b>	TOTAL	24,291	0.0	49,500.00	.525293	26.00		
If 65 or over, and this is	If 65 or over, and this is your primary residence, you may be							
eligible for a Sr. Citizer	eligible for a Sr. Citizen exemption. You must apply by 3/1.							
For more information, of	call your asse	essor at 716/307-3959						

Property description(s): 19 04 07

E <u>Penaity/Interest</u>	Amount	<u> 1 otai Due</u>
0.00	914.73	914.73
9.15	914.73	923.88
18.29	914.73	933.02
	<b>0.00</b> 9.15	<b>0.00 914.73</b> 9.15 914.73

TOTAL TAXES DUE

\$914.73

Apply For Third Party Notification By: 11/01/2017

## CHECK BOX [ ] AND RETURN ENTIRE BILL FOR RECEIPT

Bill No. 000166 2017 TOWN & COUNTY TAXES 046000 55.001-1-4.5 RECEIVER'S STUB Mansfield Town of: 914.73 Bank Code Pay By: 01/31/2017 0.00 914.73 School: Ellicottville Cent 02/28/2017 9.15 914.73 923.88 Property Address: Woodard Rd TOTAL TAXES DUE 03/31/2017 18.29 914.73 933.02 \$914.73

Cayce Whistler Susan PO Box 569 Ellicottville, NY 14731



\* For Fiscal Year 01/01/2017 to 12/31/2017

\* Warrant Date 01/01/2017

Bill No. Sequence No.

000167 150

Page No. 1 of 1

#### MAKE CHECKS PAYABLE TO:

Betty Jane Horning, Collector Town of Mansfield 7691 Toad Hollow Rd Little Valley, NY 14755 716-938-9360 716-257-9288

#### TO PAY IN PERSON

Monday 9:30AM-3:30PM Thursday 5PM-8PM Saturday 9AM-1PM At Mansfield Town Hall 7691 Toad Hollow Rd

SWIS S/B/L ADDRESS & LEGAL DESCRIPTION & CK DIGIT

55.001-2-32.3 046000 Address: Westmont Ridge Town of: Mansfield Ellicottville Cent School:

NYS Tax & Finance School District Code:

310,000

100.00

311 - Res vac land Roll Sect. 1 Parcel Acreage: 1.10

Account No.

**Bank Code** 

**Estimated State Aid:** 

CNTY 21,300,484

TOWN 143,891

PROPERTY TAXPAYER'S BILL OF RIGHTS

Cellino Ross M Jr

Cellino Anna Marie 860 Orchard Park Rd

West Seneca, NY 14224

The Total Assessed Value of this property is:

For more information, call your assessor at 716/307-3959

The Uniform Percentage of Value used to establish assessments in your municipality was:

The assessor estimates the Full Market Value of this property as of July 1, 2015 was:

310,000 If you feel your assessment is too high, you have the right to seek a reduction in the future. For further information, please talk to your assessor or go to www.cattco.org/real\_property. Please note that the period for filing complaints

on the above assessment has passed. Value Tax Purpose Full Value Estimate Value Exemption Exemption Tax Purpose Full Value Estimate

PROPERTY TAXES		% Change From	Taxable Assessed Value or Units	Rates per \$1000				
Taxing Purpose	Total Tax Levy	Prior Year		or per Unit	Tax Amount			
County Tax - 2017	54,596,538	2.2	310,000.00	12.855235	3,985.12			
Town Tax - 2017	609,801	10.4	310,000.00	5.099040	1,580.70			
School Relevy					2,862.45			
Evil Fire Protection TOTAL	24,291	0.0	310,000.00	.525293	162.84			
If 65 or over, and this is your primary residence, you may be								
eligible for a Sr. Citizen exemption. You must apply by 3/1.								

PENALTY SCHEDULE	Penalty/Interest	Amount	<b>Total Due</b>	TOTAL TAXES DIE	φο <b>ε</b> 01 11
Due By: 01/31/2017	0.00	8,591.11	8,591.11	TOTAL TAXES DUE	\$8,591.11
02/28/2017	85.91	8,591.11	8,677.02		
03/31/2017	171.82	8,591.11	8,762.93		

Apply For Third Party Notification By: 11/01/2017

#### CHECK BOX [ ] AND RETURN ENTIRE BILL FOR RECEIPT

Bill No. 000167 2017 TOWN & COUNTY TAXES 046000 55.001-2-32.3 RECEIVER'S STUB Mansfield Town of: Pay By: 01/31/2017 **Bank Code** 0.00 8.591.11 8.591.11 School: Ellicottville Cent 02/28/2017 85.91 8,591.11 8,677.02 Property Address: TOTAL TAXES DUE Westmont Ridge 03/31/2017 171.82 8,591.11 8,762.93 \$8,591.11

Cellino Ross M Jr Cellino Anna Marie 860 Orchard Park Rd West Seneca, NY 14224



\* For Fiscal Year 01/01/2017 to 12/31/2017

\* Warrant Date 01/01/2017

Bill No. Sequence No.

000168 151

Page No. 1 of 1

#### MAKE CHECKS PAYABLE TO:

Betty Jane Horning, Collector Town of Mansfield 7691 Toad Hollow Rd Little Valley, NY 14755 716-938-9360 716-257-9288

#### TO PAY IN PERSON

Monday 9:30AM-3:30PM Thursday 5PM-8PM Saturday 9AM-1PM At Mansfield Town Hall 7691 Toad Hollow Rd

# SWIS S/B/L ADDRESS & LEGAL DESCRIPTION & CK DIGIT

46.003-1-21.3 046000

Address: 6674 Plum Creek Rd Town of: Mansfield

Ellicottville Cent School:

NYS Tax & Finance School District Code:

300,000

100.00

300,000

210 - 1 Family Res Roll Sect. 1 **Parcel Dimensions:** 225.00 X 0.00

Account No.

**Bank Code** 

**Estimated State Aid:** 

CNTY 21,300,484

TOWN 143,891

PROPERTY TAXPAYER'S BILL OF RIGHTS

Chamberlain Mary

10 Kingston Cir Lockport, NY 14094

The Total Assessed Value of this property is:

The Uniform Percentage of Value used to establish assessments in your municipality was:

The assessor estimates the Full Market Value of this property as of July 1, 2015 was:

If you feel your assessment is too high, you have the right to seek a reduction in the future. For further information, please talk to your assessor or go to www.cattco.org/real\_property. Please note that the period for filing complaints

on the above assessment has passed.

Value Tax Purpose Full Value Estimate Value Exemption Exemption Tax Purpose Full Value Estimate

PROPERTY TAXES <u>Taxing Purpose</u>		Total Tax Levy	% Change From <u>Prior Year</u>	Taxable Assessed Value or Units	Rates per \$1000 or per Unit	Tax Amount
County Tax - 2017		54,596,538	2.2	300,000.00	12.855235	3,856.57
Town Tax - 2017		609,801	10.4	300,000.00	5.099040	1,529.71
Evil Fire Protection To	OTAL	24,291	0.0	300,000.00	.525293	157.59
If 65 or over, and this is your primary residence, you may be						

eligible for a Sr. Citizen exemption. You must apply by 3/1. For more information, call your assessor at 716/307-3959

Lot 6 Plum Creek N Property description(s): 03 04 07

PENALTY SCHEDULE	Penalty/Interest	<b>Amount</b>	Total Due	
Due By: 01/31/2017	0.00	5,543.87	5,543.87	
02/28/2017	55.44	5,543.87	5,599.31	
03/31/2017	110.88	5,543.87	5,654.75	

TOTAL TAXES DUE

\$5,543.87

Apply For Third Party Notification By: 11/01/2017

Mansfield

Ellicottville Cent

6674 Plum Creek Rd

CHECK BOX [ ] AND RETURN ENTIRE BILL FOR RECEIPT

2017 TOWN & COUNTY TAXES RECEIVER'S STUB

Pay By: 01/31/2017 0.00 5.543.87 02/28/2017 55.44 5,543.87 03/31/2017 110.88 5,543.87 5,654.75

**Bank Code** 5,543.87 5,599.31

Bill No.

TOTAL TAXES DUE

046000 46.003-1-21.3

\$5,543.87

000168

Chamberlain Mary 10 Kingston Cir Lockport, NY 14094

Town of:

School:

Property Address:



\* For Fiscal Year 01/01/2017 to 12/31/2017

\* Warrant Date 01/01/2017

Bill No. Sequence No.

000169 152

Page No.

1 of 1

## MAKE CHECKS PAYABLE TO:

Betty Jane Horning, Collector Town of Mansfield 7691 Toad Hollow Rd Little Valley, NY 14755 716-938-9360 716-257-9288

#### TO PAY IN PERSON

Monday 9:30AM-3:30PM Thursday 5PM-8PM Saturday 9AM-1PM At Mansfield Town Hall 7691 Toad Hollow Rd

# SWIS S/B/L ADDRESS & LEGAL DESCRIPTION & CK DIGIT

45.002-1-23 046000 Address: 7217 Barse Rd Town of: Mansfield Ellicottville Cent School:

NYS Tax & Finance School District Code:

33.800

100.00

33.800

260 - Seasonal res Roll Sect. 1 25.86

Parcel Acreage: Account No.

**Bank Code** 

**Estimated State Aid:** 

CNTY 21,300,484

TOWN 143,891

# PROPERTY TAXPAYER'S BILL OF RIGHTS

Chamberlin Daniel R

E Amherst, NY 14051

Chamberlin Mar 8245 W Phalanger Rd

The Total Assessed Value of this property is:

For more information, call your assessor at 716/307-3959

The Uniform Percentage of Value used to establish assessments in your municipality was:

The assessor estimates the Full Market Value of this property as of July 1, 2015 was:

If you feel your assessment is too high, you have the right to seek a reduction in the future. For further information, please talk to your assessor or go to www.cattco.org/real\_property. Please note that the period for filing complaints on the above assessment has passed.

Value Tax Purpose Full Value Estimate Value Exemption Exemption Tax Purpose Full Value Estimate

PROPERTY TAXES Taxing Purpose	<u>S</u>	Total Tax Levy	% Change From <u>Prior Year</u>	Taxable Assessed Value or Units	Rates per \$1000 or per Unit	Tax Amount
County Tax - 2017		54,596,538	2.2	33,800.00	12.855235	434.51
Town Tax - 2017		609,801	10.4	33,800.00	5.099040	172.35
Fire	TOTAL	55,000	1.0	33,800.00	1.249200	42.22
If 65 or over, and this is your primary residence, you may be eligible for a Sr. Citizen exemption. You must apply by 3/1.						

Property description(s): 29 04 07

Penalty/Interest	<u>Amount</u>	<u> 1 otai Due</u>
0.00	649.08	649.08
6.49	649.08	655.57
12.98	649.08	662.06
	<b>0.00</b> 6.49	<b>0.00 649.08</b> 6.49 649.08

TOTAL TAXES DUE

\$649.08

Apply For Third Party Notification By: 11/01/2017

655.57

662.06

## CHECK BOX [ ] AND RETURN ENTIRE BILL FOR RECEIPT

2017 TOWN & COUNTY TAXES RECEIVER'S STUB Mansfield Town of: Pay By: 01/31/2017 School: Ellicottville Cent 02/28/2017 Property Address: 7217 Barse Rd

0.00 6.49 03/31/2017 12.98 649.08 649.08 649.08

Bill No. 000169 046000 45.002-1-23 649.08

**Bank Code** 

TOTAL TAXES DUE

\$649.08

Chamberlin Daniel R Chamberlin Mar 8245 W Phalanger Rd E Amherst, NY 14051



\* For Fiscal Year 01/01/2017 to 12/31/2017

\* Warrant Date 01/01/2017

Bill No. Sequence No. Page No. 000171 153

155 1 of 1

## MAKE CHECKS PAYABLE TO:

Betty Jane Horning, Collector Town of Mansfield 7691 Toad Hollow Rd Little Valley, NY 14755 716-938-9360 716-257-9288

#### TO PAY IN PERSON

Monday 9:30AM-3:30PM Thursday 5PM-8PM Saturday 9AM-1PM At Mansfield Town Hall 7691 Toad Hollow Rd

School: Ellicottville Cent

NYS Tax & Finance School District Code:

55.001-1-10.10

Windsor Rd

Mansfield

314 - Rural vac<10 **Roll Sect.** 1

34.500

100.00

34.500

SWIS S/B/L ADDRESS & LEGAL DESCRIPTION & CK DIGIT

Parcel Acreage: 9.50

Account No. 0743

Bank Code

046000

Address:

Town of:

**Estimated State Aid:** 

CNTY 21,300,484

TOWN 143,891

PROPERTY TAXPAYER'S BILL OF RIGHTS

Chandler Peter

317 Bushwood Ct Waterloo Ontario, Canada

The Total Assessed Value of this property is:

N2T2E5

The **Uniform Percentage of Value** used to establish assessments in your municipality was:

The assessor estimates the **Full Market Value** of this property **as of July 1, 2015 was:** 

If you feel your assessment is too high, you have the right to seek a reduction in the future. For further information, please talk to your assessor or go to www.cattco.org/real\_property. Please note that the period for filing complaints

on the above assessment has passed.

For more information, call your assessor at 716/307-3959

<u>Exemption</u> <u>Value Tax Purpose</u> <u>Full Value Estimate</u> <u>Exemption</u> <u>Value Tax Purpose</u> <u>Full Value Estimate</u>

PROPERTY TAXES		% Change From	Taxable Assessed Value or Units	Rates per \$1000		
Taxing Purpose	Total Tax Levy	Prior Year		or per Unit	Tax Amount	
County Tax - 2017	54,596,538	2.2	34,500.00	12.855235	443.51	
Town Tax - 2017	609,801	10.4	34,500.00	5.099040	175.92	
L.v. Fire Protection TOTAL	21,500	0.0	34,500.00	.696210	24.02	
If 65 or over, and this is your primary residence, you may be						
eligible for a Sr. Citizen exemption. You must apply by 3/1.						

Property description(s): 10 04 07

PENALTY SCI	HEDULE <u>P</u> e	enaity/interest	<u>Amount</u>	Total Due
Due By: 01/31/	2017	0.00	643.45	643.45
02/28/	2017	6.43	643.45	649.88
03/31/	2017	12.87	643.45	656.32

TOTAL TAXES DUE

\$643.45

Apply For Third Party Notification By: 11/01/2017

Taxes paid by \_\_\_\_\_CA CI

## CHECK BOX [ ] AND RETURN ENTIRE BILL FOR RECEIPT

Bill No. 000171 2017 TOWN & COUNTY TAXES 046000 55.001-1-10.10 RECEIVER'S STUB Mansfield Town of: Pay By: 01/31/2017 **Bank Code** 0.00 643.45 643.45 School: Ellicottville Cent 02/28/2017 6.43 643.45 649.88 Property Address: Windsor Rd TOTAL TAXES DUE 03/31/2017 12.87 643.45 656.32 \$643.45

Chandler Peter 317 Bushwood Ct Waterloo Ontario, Canada N2T2E5



\* For Fiscal Year 01/01/2017 to 12/31/2017

\* Warrant Date 01/01/2017

Bill No. Sequence No.

000172 154

Page No.

1 of 1

#### MAKE CHECKS PAYABLE TO:

Betty Jane Horning, Collector Town of Mansfield 7691 Toad Hollow Rd Little Valley, NY 14755 716-938-9360 716-257-9288

#### TO PAY IN PERSON

Monday 9:30AM-3:30PM Thursday 5PM-8PM Saturday 9AM-1PM At Mansfield Town Hall 7691 Toad Hollow Rd

# SWIS S/B/L ADDRESS & LEGAL DESCRIPTION & CK DIGIT

37.003-1-9.2 046000

Address: 7984 Bailey Hill Rd

Town of: Mansfield Ellicottville Cent School:

NYS Tax & Finance School District Code:

210 - 1 Family Res Roll Sect. 1

Parcel Acreage:

3.45

Account No.

**Bank Code** 

CNTY 21,300,484 **Estimated State Aid:** 

105,600

100.00

TOWN 143,891

PROPERTY TAXPAYER'S BILL OF RIGHTS

Chapman Edward

East Otto, NY 14729

Chapman Karen 7984 Bailey Hill Rd

The Total Assessed Value of this property is:

The Uniform Percentage of Value used to establish assessments in your municipality was: The assessor estimates the Full Market Value of this property as of July 1, 2015 was:

105,600 If you feel your assessment is too high, you have the right to seek a reduction in the future. For further information, please talk to your assessor or go to www.cattco.org/real\_property. Please note that the period for filing complaints

on the above assessment has passed.

For more information, call your assessor at 716/307-3959

Value Tax Purpose Full Value Estimate Value Exemption Exemption Tax Purpose Full Value Estimate

PROPERTY TAXE Taxing Purpose	<u>S</u>	Total Tax Levy	% Change From Prior Year	Taxable Assessed Value or Units	Rates per \$1000 or per Unit	Tax Amount		
Taxing Turpose		Total Tax Ecvy	<u> 11101 1 Cai</u>		or per cint	1 da 11 mount		
County Tax - 2017		54,596,538	2.2	105,600.00	12.855235	1,357.51		
Town Tax - 2017		609,801	10.4	105,600.00	5.099040	538.46		
Fire	TOTAL	55,000	1.0	105,600.00	1.249200	131.92		
If 65 or over, and this is your primary residence, you may be								
eligible for a Sr. Citiz	eligible for a Sr. Citizen exemption. You must apply by 3/1.							

Property description(s): 16 04 07

PENALT	Y SCHEDULE	Penaity/Interest	<u>Amount</u>	Total Due
Due By:	01/31/2017	0.00	2,027.89	2,027.89
	02/28/2017	20.28	2,027.89	2,048.17
	03/31/2017	40.56	2,027.89	2,068.45

TOTAL TAXES DUE

\$2,027.89

Apply For Third Party Notification By: 11/01/2017

#### CHECK BOX [ ] AND RETURN ENTIRE BILL FOR RECEIPT

Bill No. 000172 2017 TOWN & COUNTY TAXES 046000 37.003-1-9.2 RECEIVER'S STUB Mansfield Town of: Pay By: 01/31/2017 **Bank Code** 0.00 2.027.89 2.027.89 School: Ellicottville Cent 02/28/2017 20.28 2,027.89 2,048.17 Property Address: 7984 Bailey Hill Rd TOTAL TAXES DUE 03/31/2017 40.56 2,027.89 2,068.45 \$2,027.89

Chapman Edward Chapman Karen 7984 Bailev Hill Rd East Otto, NY 14729



\* For Fiscal Year 01/01/2017 to 12/31/2017

\* Warrant Date 01/01/2017

Bill No. Sequence No.

000173 155 1 of 1

Page No.

## MAKE CHECKS PAYABLE TO:

Betty Jane Horning, Collector Town of Mansfield 7691 Toad Hollow Rd Little Valley, NY 14755 716-938-9360 716-257-9288

#### TO PAY IN PERSON

Monday 9:30AM-3:30PM Thursday 5PM-8PM Saturday 9AM-1PM At Mansfield Town Hall 7691 Toad Hollow Rd

# SWIS S/B/L ADDRESS & LEGAL DESCRIPTION & CK DIGIT

046000 37.003-1-9.1

Address: 7300 Crumb Hill Rd

**Town of:** Mansfield **School:** Ellicottville Cent

NYS Tax & Finance School District Code:

64,900

100.00

312 - Vac w/imprv Roll Sect. 1

38.29

Parcel Acreage:

Account No. 0400

**Estimated State Aid:** 

Bank Code

CNTY 21,300,484

TOWN 143,891

PROPERTY TAXPAYER'S BILL OF RIGHTS

Chapman Jeanne M

Little Valley, NY 14755

Abramo Mark J 404 Rock City St

The Total Assessed Value of this property is:

The Uniform Percentage of Value used to establish assessments in your municipality was:

The assessor estimates the **Full Market Value** of this property **as of July 1, 2015 was:** 64,900 If you feel your assessment is too high, you have the right to seek a reduction in the future. For further information, please talk to your assessor or go to www.cattco.org/real\_property. Please note that the period for filing complaints

on the above assessment has passed.

For more information, call your assessor at 716/307-3959

<u>Exemption</u> <u>Value Tax Purpose</u> <u>Full Value Estimate</u> <u>Exemption</u> <u>Value Tax Purpose</u> <u>Full Value Estimate</u>

PROPERTY TAXES	<u>S</u>		% Change From	Taxable Assessed Value or Units	Rates per \$1000		
Taxing Purpose		Total Tax Levy	Prior Year	Tullunio I appendica y unue o a culto	or per Unit	Tax Amount	
County Tax - 2017		54,596,538	2.2	64,900.00	12.855235	834.30	
Town Tax - 2017		609,801	10.4	64,900.00	5.099040	330.93	
Fire	TOTAL	55,000	1.0	64,900.00	1.249200	81.07	
If 65 or over, and this is your primary residence, you may be							
eligible for a Sr. Citiz	eligible for a Sr. Citizen exemption. You must apply by 3/1.						

Property description(s): 16 04 07

PENALTY SCHEDULE	Penaity/Interest	<u>Amount</u>	Total Due
Due By: 01/31/2017	0.00	1,246.30	1,246.30
02/28/2017	12.46	1,246.30	1,258.76
03/31/2017	24.93	1,246.30	1,271.23

TOTAL TAXES DUE

\$1,246.30

Apply For Third Party Notification By: 11/01/2017

Taxes paid by \_\_\_\_\_CA CI

#### CHECK BOX [ ] AND RETURN ENTIRE BILL FOR RECEIPT

Bill No. 000173 2017 TOWN & COUNTY TAXES 046000 37.003-1-9.1 RECEIVER'S STUB Mansfield Town of: Pay By: 01/31/2017 **Bank Code** 0.00 1,246.30 1,246.30 School: Ellicottville Cent 02/28/2017 12.46 1,246.30 1,258.76 Property Address: 7300 Crumb Hill Rd TOTAL TAXES DUE 03/31/2017 24.93 1,246.30 1,271.23 \$1,246.30

Chapman Jeanne M Abramo Mark J 404 Rock City St Little Valley, NY 14755



\* For Fiscal Year 01/01/2017 to 12/31/2017

\* Warrant Date 01/01/2017

Bill No. Sequence No. Page No.

000174

156 1 of 1

## MAKE CHECKS PAYABLE TO:

Betty Jane Horning, Collector Town of Mansfield 7691 Toad Hollow Rd Little Valley, NY 14755 716-938-9360 716-257-9288

#### TO PAY IN PERSON

Monday 9:30AM-3:30PM Thursday 5PM-8PM Saturday 9AM-1PM At Mansfield Town Hall 7691 Toad Hollow Rd

46.001-1-17 046000 Address: 7113 Kent Rd

Town of: Mansfield Ellicottville Cent School:

NYS Tax & Finance School District Code:

SWIS S/B/L ADDRESS & LEGAL DESCRIPTION & CK DIGIT

210 - 1 Family Res Roll Sect. 1

Parcel Acreage: 1.52 Account No.

**Bank Code** 

CNTY 21,300,484 **Estimated State Aid:** 

96,600

TOWN 143,891

PROPERTY TAXPAYER'S BILL OF RIGHTS The Total Assessed Value of this property is:

For more information, call your assessor at 716/307-3959

PO Box 161

Chapman Thomas D

Ellicottville, NY 14731

Chapman Sharon Kent Rd

The Uniform Percentage of Value used to establish assessments in your municipality was: 100.00 The assessor estimates the Full Market Value of this property as of July 1, 2015 was: 96,600

If you feel your assessment is too high, you have the right to seek a reduction in the future. For further information, please talk to your assessor or go to www.cattco.org/real\_property. Please note that the period for filing complaints on the above assessment has passed.

Value Tax Purpose Full Value Estimate Value Exemption Exemption Tax Purpose Full Value Estimate

PROPERTY TAXE	<u>S</u>		% Change From	Taxable Assessed Value or Units	Rates per \$1000		
Taxing Purpose		Total Tax Levy	Prior Year		or per Unit	Tax Amount	
County Tax - 2017		54,596,538	2.2	96,600.00	12.855235	1,241.82	
Town Tax - 2017		609,801	10.4	96,600.00	5.099040	492.57	
Fire	TOTAL	55,000	1.0	96,600.00	1.249200	120.67	
If 65 or over, and this is your primary residence, you may be							
eligible for a Sr. Citiz	eligible for a Sr. Citizen exemption. You must apply by 3/1.						

Property description(s): 13 04 07

Deed 1012/1173

PENALTY SCHEDULE Penalty/Interest Amount **Total Due** Due By: 01/31/2017 0.00 1.855.06 1.855.06 02/28/2017 18.55 1,855.06 1,873.61 03/31/2017 37.10 1,855.06 1,892.16

TOTAL TAXES DUE

\$1,855.06

Apply For Third Party Notification By: 11/01/2017

#### CHECK BOX [ ] AND RETURN ENTIRE BILL FOR RECEIPT

2017 TOWN & COUNTY TAXES RECEIVER'S STUB

Bill No. 000174 046000 46.001-1-17

**Bank Code** 

Mansfield Town of: School: Ellicottville Cent Property Address: 7113 Kent Rd

Pay By: 01/31/2017 0.00 1.855.06 1.855.06 02/28/2017 18.55 1,855.06 1,873.61 03/31/2017 37.10 1,855.06 1,892.16

TOTAL TAXES DUE \$1,855.06

Chapman Thomas D Chapman Sharon Kent Rd PO Box 161 Ellicottville, NY 14731



\* For Fiscal Year 01/01/2017 to 12/31/2017

\* Warrant Date 01/01/2017

Bill No. Sequence No.

000175 157

Roll Sect. 1

Page No.

1 of 1

MAKE CHECKS PAYABLE TO:

Betty Jane Horning, Collector

716-938-9360 716-257-9288

Town of Mansfield

7691 Toad Hollow Rd

Little Valley, NY 14755

TO PAY IN PERSON

SWIS S/B/L ADDRESS & LEGAL DESCRIPTION & CK DIGIT

046000

Address:

54.001-3-1 Nys Rte 353

Town of: Mansfield Catt-LV Central School:

NYS Tax & Finance School District Code:

105 - Vac farmland

Parcel Acreage: Account No. 0084

150.00

**Bank Code** 

**Estimated State Aid:** 

CNTY 21,300,484

TOWN 143,891

PROPERTY TAXPAYER'S BILL OF RIGHTS

PO Box 164

Charlesworth Family Farms, LLC

Little Valley, NY 14755

The Total Assessed Value of this property is:

56,500

The Uniform Percentage of Value used to establish assessments in your municipality was: 100.00 The assessor estimates the Full Market Value of this property as of July 1, 2015 was: 56,500

Monday 9:30AM-3:30PM

Thursday 5PM-8PM

Saturday 9AM-1PM

At Mansfield Town Hall

7691 Toad Hollow Rd

If you feel your assessment is too high, you have the right to seek a reduction in the future. For further information, please talk to your assessor or go to www.cattco.org/real\_property. Please note that the period for filing complaints on the above assessment has passed.

Value Tax Purpose Full Value Estimate Value Exemption Exemption Tax Purpose Full Value Estimate Ag Dist CO/TOWN/SCH

PROPERTY TAXES		% Change From	Taxable Assessed Value or Units	Rates per \$1000		
Taxing Purpose	Total Tax Levy	Prior Year		or per Unit	Tax Amount	
County Tax - 2017	54,596,538	2.2	56,500.00	12.855235	726.32	
Town Tax - 2017	609,801	10.4	56,500.00	5.099040	288.10	
L.v. Fire Protection TO	TAL 21,500	0.0	56,500.00	.696210	39.34	
If 65 or over, and this is your primary residence, you may be						
eligible for a Sr. Citizen exemption. You must apply by 3/1.						

MAY BE SUBJECT TO PAYMENT UNDER AG DIST LAW UNTIL 2020

For more information, call your assessor at 716/307-3959

Property description(s): 59 04 07

PENALTY SC	HEDULE	Penaity/Interest	Amount	Total Due
Due By: 01/31	/2017	0.00	1,053.76	1,053.76
02/28	/2017	10.54	1,053.76	1,064.30
03/31	/2017	21.08	1,053.76	1,074.84

TOTAL TAXES DUE

\$1,053.76

Apply For Third Party Notification By: 11/01/2017

CHECK BOX [ ] AND RETURN ENTIRE BILL FOR RECEIPT

Bill No. 000175 2017 TOWN & COUNTY TAXES 046000 RECEIVER'S STUB 54.001-3-1 Mansfield Town of: Pay By: 01/31/2017 **Bank Code** 0.00 1.053.76 1.053.76 School: Catt-LV Central 02/28/2017 10.54 1,053.76 1,064.30 Property Address: TOTAL TAXES DUE Nys Rte 353 03/31/2017 21.08 1,053.76 1,074.84 \$1,053.76

Charlesworth Family Farms, LLC PO Box 164 Little Valley, NY 14755



\* For Fiscal Year 01/01/2017 to 12/31/2017

\* Warrant Date 01/01/2017

Bill No. Sequence No.

000176 158

Page No. 1 of 1

MAKE CHECKS PAYABLE TO:

Betty Jane Horning, Collector Town of Mansfield 7691 Toad Hollow Rd Little Valley, NY 14755 716-938-9360 716-257-9288

#### TO PAY IN PERSON

Monday 9:30AM-3:30PM Thursday 5PM-8PM Saturday 9AM-1PM At Mansfield Town Hall 7691 Toad Hollow Rd

Address: Sodum Rd

046000

Town of: Mansfield Catt-LV Central School:

NYS Tax & Finance School District Code:

30,200

100.00

30,200

SWIS S/B/L ADDRESS & LEGAL DESCRIPTION & CK DIGIT

45.003-1-16.3

323 - Vacant rural Roll Sect. 1

46.46

Parcel Acreage: Account No. 1066

**Bank Code** 

**Estimated State Aid:** 

CNTY 21,300,484

TOWN 143,891

PROPERTY TAXPAYER'S BILL OF RIGHTS

Charlesworth John R

8984 New Albion Rd Little Valley, NY 14755

The Total Assessed Value of this property is:

The Uniform Percentage of Value used to establish assessments in your municipality was: The assessor estimates the Full Market Value of this property as of July 1, 2015 was:

If you feel your assessment is too high, you have the right to seek a reduction in the future. For further information, please talk to your assessor or go to www.cattco.org/real\_property. Please note that the period for filing complaints

on the above assessment has passed.

<b>Exemption</b>	<u>Value</u>	Tax Purpose	Full Value Estimate	<u>Exemption</u>	<u>Value</u>	Tax Purpose	Full Value Estimate

PROPERTY TAXES		% Change From	Taxable Assessed Value or Units	Rates per \$1000	
Taxing Purpose	Total Tax Levy	Prior Year		or per Unit	Tax Amount
County Tax - 2017	54,596,538	2.2	30,200.00	12.855235	388.23
Town Tax - 2017	609,801	10.4	30,200.00	5.099040	153.99
L.v. Fire Protection T	OTAL 21,500	0.0	30,200.00	.696210	21.03
If 65 or over, and this is your primary residence, you may be					
eligible for a Sr. Citizen exemption. You must apply by 3/1.					
For more information, call your assessor at 716/307-3959					

Property description(s): 51 04 07

Penalty/Interest	<u>Amount</u>	Total Due
0.00	563.25	563.25
5.63	563.25	568.88
11.27	563.25	574.52
	<b>0.00</b> 5.63	0.00     563.25       5.63     563.25

TOTAL TAXES DUE

\$563.25

Apply For Third Party Notification By: 11/01/2017

## CHECK BOX [ ] AND RETURN ENTIRE BILL FOR RECEIPT

		2017 TOWN & C RECEIVER'S		XES		Bill No. 046000	000176 45.003-1-16.3
Town of:	Mansfield	RECEIVER	5 S I U D				
School:	Catt-LV Central	Pay By: 01/31/2017	0.00	563.25	563.25	Bank Code	e
Property Address:	Sodum Rd	02/28/2017	5.63	563.25	568.88	TOTAL '	TAXES DUE
		03/31/2017	11.27	563.25	574.52		\$563.25

Charlesworth John R 8984 New Albion Rd Little Valley, NY 14755



\* For Fiscal Year 01/01/2017 to 12/31/2017

MAKE CHECKS PAYABLE TO:

\* Warrant Date 01/01/2017

Bill No. Sequence No. Page No.

000177 159

1 of 1

TO PAY IN PERSON

Betty Jane Horning, Collector Town of Mansfield

Little Valley, NY 14755 716-938-9360 716-257-9288

7691 Toad Hollow Rd

Monday 9:30AM-3:30PM Thursday 5PM-8PM Saturday 9AM-1PM At Mansfield Town Hall

7691 Toad Hollow Rd

Catt-LV Central NYS Tax & Finance School District Code:

64,400

100.00

64,400

Toad Hollow Rd

105 - Vac farmland Roll Sect. 1

SWIS S/B/L ADDRESS & LEGAL DESCRIPTION & CK DIGIT

Parcel Acreage: 172.30 Account No. 0082

45.003-1-19

Mansfield

**Estimated State Aid:** 

**Bank Code** 

046000

Address:

Town of:

School:

CNTY 21,300,484

TOWN 143,891

PROPERTY TAXPAYER'S BILL OF RIGHTS

Charlesworth John R

8984 New Albion Rd Little Valley, NY 14755

The Total Assessed Value of this property is:

The Uniform Percentage of Value used to establish assessments in your municipality was: The assessor estimates the Full Market Value of this property as of July 1, 2015 was:

If you feel your assessment is too high, you have the right to seek a reduction in the future. For further information, please talk to your assessor or go to www.cattco.org/real\_property. Please note that the period for filing complaints

on the above assessment has passed.

For more information, call your assessor at 716/307-3959

Value Tax Purpose Full Value Estimate Value Exemption Exemption Tax Purpose Full Value Estimate Ag Dist CO/TOWN/SCH

PROPERTY TAXES		% Change From	Taxable Assessed Value or Units	Rates per \$1000	
Taxing Purpose	Total Tax Levy	Prior Year		or per Unit	Tax Amount
County Tax - 2017	54,596,538	2.2	64,400.00	12.855235	827.88
Town Tax - 2017	609,801	10.4	64,400.00	5.099040	328.38
If 65 or over, and this is your primary residence, you may be					
eligible for a Sr. Citizen exempt	tion. You must apply by 3/1.				

MAY BE SUBJECT TO PAYMENT UNDER AG DIST LAW UNTIL 2020

Property description(s): 65 04 07

PENALTY SCHEDULE	Penalty/Interest	<u>Amount</u>	Total Due
Due By: 01/31/2017	0.00	1,156.26	1,156.26
02/28/2017	11.56	1,156.26	1,167.82
03/31/2017	23.13	1,156.26	1,179.39

TOTAL TAXES DUE

\$1,156.26

Apply For Third Party Notification By: 11/01/2017

## CHECK BOX [ ] AND RETURN ENTIRE BILL FOR RECEIPT

Bill No. 000177 2017 TOWN & COUNTY TAXES 046000 RECEIVER'S STUB 45.003-1-19 Mansfield Town of: Pay By: 01/31/2017 **Bank Code** 0.00 1.156.26 1.156.26 School: Catt-LV Central 02/28/2017 11.56 1,156.26 1,167.82 Property Address: Toad Hollow Rd TOTAL TAXES DUE 03/31/2017 1,156.26 1,179.39 23.13 \$1,156.26

Charlesworth John R 8984 New Albion Rd Little Valley, NY 14755



\* For Fiscal Year 01/01/2017 to 12/31/2017

\* Warrant Date 01/01/2017

Bill No. Sequence No.

000178 160

Page No. 1 of 1

## MAKE CHECKS PAYABLE TO:

Betty Jane Horning, Collector Town of Mansfield 7691 Toad Hollow Rd Little Valley, NY 14755 716-938-9360 716-257-9288

#### TO PAY IN PERSON

Monday 9:30AM-3:30PM Thursday 5PM-8PM Saturday 9AM-1PM At Mansfield Town Hall 7691 Toad Hollow Rd

# SWIS S/B/L ADDRESS & LEGAL DESCRIPTION & CK DIGIT

54.001-3-24 046000

Address: 8990 New Albion-Lv Rd

Town of: Mansfield Catt-LV Central School:

NYS Tax & Finance School District Code:

210 - 1 Family Res Roll Sect. 1 **Parcel Dimensions:** 186.00 X 90.00

Account No.

**Bank Code** 

**Estimated State Aid:** 

CNTY 21,300,484

TOWN 143,891

## PROPERTY TAXPAYER'S BILL OF RIGHTS

Charlesworth John R

Charlesworth Mary Lou 8984 New Albion Road

Little Valley, NY 14755

The Total Assessed Value of this property is:

57,600 The Uniform Percentage of Value used to establish assessments in your municipality was: 100.00 The assessor estimates the Full Market Value of this property as of July 1, 2015 was: 57,600

If you feel your assessment is too high, you have the right to seek a reduction in the future. For further information, please talk to your assessor or go to www.cattco.org/real\_property. Please note that the period for filing complaints

on the above assessment has passed.

For more information, call your assessor at 716/307-3959

Value Tax Purpose Full Value Estimate Value Exemption Exemption Tax Purpose Full Value Estimate

PROPERTY TAXES Taxing Purpose		Total Tax Levy	% Change From Prior Year	Taxable Assessed Value or Units	Rates per \$1000 or per Unit	Tax Amount
Taxing Turpose		Total Tax Levy	THO Tear		or per cint	Tax Ethiount
County Tax - 2017		54,596,538	2.2	57,600.00	12.855235	740.46
Town Tax - 2017		609,801	10.4	57,600.00	5.099040	293.70
L.v. Fire Protection	TOTAL	21,500	0.0	57,600.00	.696210	40.10
If 65 or over, and this is your primary residence, you may be						
eligible for a Sr. Citizen exemption. You must apply by 3/1.						

Property description(s): 65 04 07

Penaity/Interest	Amount	<u> 1 otal Due</u>
0.00	1,074.26	1,074.26
10.74	1,074.26	1,085.00
21.49	1,074.26	1,095.75
	<b>0.00</b> 10.74	0.00         1,074.26           10.74         1,074.26

TOTAL TAXES DUE

\$1,074.26

Apply For Third Party Notification By: 11/01/2017

## CHECK BOX [ ] AND RETURN ENTIRE BILL FOR RECEIPT

Bill No. 000178 2017 TOWN & COUNTY TAXES 046000 RECEIVER'S STUB 54.001-3-24 Mansfield Town of: Pay By: 01/31/2017 **Bank Code** 0.00 1.074.26 1.074.26 School: Catt-LV Central 02/28/2017 10.74 1,074.26 1,085.00 Property Address: TOTAL TAXES DUE 8990 New Albion-Lv Rd 03/31/2017 21.49 1,074.26 1,095.75 \$1,074.26

Charlesworth John R Charlesworth Mary Lou 8984 New Albion Road Little Valley, NY 14755



\* For Fiscal Year 01/01/2017 to 12/31/2017

\* Warrant Date 01/01/2017

Bill No. Sequence No.

000179 161

Page No.

1 of 1

#### MAKE CHECKS PAYABLE TO:

Betty Jane Horning, Collector Town of Mansfield 7691 Toad Hollow Rd Little Valley, NY 14755 716-938-9360 716-257-9288

#### TO PAY IN PERSON

Monday 9:30AM-3:30PM Thursday 5PM-8PM Saturday 9AM-1PM At Mansfield Town Hall 7691 Toad Hollow Rd

SWIS S/B/L ADDRESS & LEGAL DESCRIPTION & CK DIGIT

54.001-3-25.1 046000

Address: 8984 New Albion-Lv Rd Town of: Mansfield

Catt-LV Central NYS Tax & Finance School District Code:

216,400

100.00

216,400

113 - Cattle farm Roll Sect. 1

Parcel Acreage: 49.05

Account No. 0081

**Bank Code** 

School:

CNTY 21,300,484 **Estimated State Aid:** 

TOWN 143,891

PROPERTY TAXPAYER'S BILL OF RIGHTS

Charlesworth John R

8984 New Albion Rd Little Valley, NY 14755

The Total Assessed Value of this property is:

The Uniform Percentage of Value used to establish assessments in your municipality was:

The assessor estimates the Full Market Value of this property as of July 1, 2015 was:

If you feel your assessment is too high, you have the right to seek a reduction in the future. For further information, please talk to your assessor or go to www.cattco.org/real\_property. Please note that the period for filing complaints on the above assessment has passed.

Value Tax Purpose Full Value Estimate Exemption Exemption Value Tax Purpose Full Value Estimate Ag Dist CO/TOWN/SCH Silo T/c/s 10.998 CO/TOWN/SCH 10,998

PROPERTY TAXES	<u> </u>		% Change From	Taxable Assessed Value or Units	Rates per \$1000	
Taxing Purpose		Total Tax Levy	Prior Year	Tunus Tabbesseu Vuide 62 Cinus	or per Unit	Tax Amount
County Tax - 2017		54,596,538	2.2	205,402.00	12.855235	2,640.49
Town Tax - 2017		609,801	10.4	205,402.00	5.099040	1,047.35
L.v. Fire Protection	TOTAL	21,500	0.0	216,400.00	.696210	150.66
If 65 or over, and this is your primary residence, you may be						
eligible for a Sr. Citize	en exemption.	You must apply by 3/1.				

MAY BE SUBJECT TO PAYMENT UNDER AG DIST LAW UNTIL 2020

For more information, call your assessor at 716/307-3959

Property description(s): 65 04 07

Penaity/Interest	<u>Amount</u>	<u> 1 otai Due</u>
0.00	3,838.50	3,838.50
38.39	3,838.50	3,876.89
76.77	3,838.50	3,915.27
	<b>0.00</b> 38.39	0.00         3,838.50           38.39         3,838.50

TOTAL TAXES DUE

\$3,838.50

Apply For Third Party Notification By: 11/01/2017

Mansfield

Catt-LV Central

8984 New Albion-Lv Rd

CHECK BOX [ ] AND RETURN ENTIRE BILL FOR RECEIPT

2017 TOWN & COUNTY TAXES RECEIVER'S STUB

Pay By: 01/31/2017

02/28/2017

0.00 3.838.50 38.39 3,838.50 03/31/2017 76.77 3,838.50 3.838.50

3,876.89

3,915.27

000179 046000 54.001-3-25.1

Bank Code

Bill No.

TOTAL TAXES DUE

\$3,838.50

Charlesworth John R 8984 New Albion Rd Little Valley, NY 14755

Town of:

School:

Property Address:



\* For Fiscal Year 01/01/2017 to 12/31/2017

\* Warrant Date 01/01/2017

Bill No. Sequence No.

000180 162 1 of 1

Page No.

## MAKE CHECKS PAYABLE TO:

Betty Jane Horning, Collector Town of Mansfield 7691 Toad Hollow Rd Little Valley, NY 14755 716-938-9360 716-257-9288

#### TO PAY IN PERSON

Monday 9:30AM-3:30PM Thursday 5PM-8PM Saturday 9AM-1PM At Mansfield Town Hall 7691 Toad Hollow Rd

# SWIS S/B/L ADDRESS & LEGAL DESCRIPTION & CK DIGIT

45.001-2-5 046000

Address: 7284 Jersey Hollow Rd

Town of: Mansfield Catt-LV Central School:

NYS Tax & Finance School District Code:

322 - Rural vac>10 Roll Sect. 1

Parcel Acreage:

126.40

Account No. 0301

**Bank Code** 

CNTY 21,300,484 **Estimated State Aid:** 79,700

100.00

79,700

TOWN 143,891

PROPERTY TAXPAYER'S BILL OF RIGHTS

Chiacchia Daniel J

Hamburg, NY 14075

Chiacchia Jill L 4134 Tasseff Terr

The Total Assessed Value of this property is:

For more information, call your assessor at 716/307-3959

The Uniform Percentage of Value used to establish assessments in your municipality was:

The assessor estimates the Full Market Value of this property as of July 1, 2015 was:

If you feel your assessment is too high, you have the right to seek a reduction in the future. For further information, please talk to your assessor or go to www.cattco.org/real\_property. Please note that the period for filing complaints on the above assessment has passed.

Value Tax Purpose Full Value Estimate Value Exemption Exemption Tax Purpose Full Value Estimate

PROPERTY TAXES <u>Taxing Purpose</u>		Total Tax Levy	% Change From <u>Prior Year</u>	Taxable Assessed Value or Units	Rates per \$1000 or per Unit	Tax Amount
County Tax - 2017		54,596,538	2.2	79,700.00	12.855235	1,024.56
Town Tax - 2017		609,801	10.4	79,700.00	5.099040	406.39
Fire	TOTAL	55,000	1.0	79,700.00	1.249200	99.56
If 65 or over, and this is your primary residence, you may be						
eligible for a Sr. Citizen exemption. You must apply by 3/1.						

Property description(s): 62 04 07

PENALTY SCHEDULE	Penaity/Interest	<u>Amount</u>	Total Due
Due By: 01/31/2017	0.00	1,530.51	1,530.51
02/28/2017	15.31	1,530.51	1,545.82
03/31/2017	30.61	1,530.51	1,561.12

TOTAL TAXES DUE

\$1,530.51

Apply For Third Party Notification By: 11/01/2017

## CHECK BOX [ ] AND RETURN ENTIRE BILL FOR RECEIPT

Bill No. 000180 2017 TOWN & COUNTY TAXES 046000 RECEIVER'S STUB 45.001-2-5 Mansfield Town of: Pay By: 01/31/2017 **Bank Code** 0.00 1.530.51 1,530.51 School: Catt-LV Central 02/28/2017 15.31 1,530.51 1,545.82 Property Address: TOTAL TAXES DUE 7284 Jersey Hollow Rd 03/31/2017 30.61 1,530.51 1,561.12 \$1,530.51

Chiacchia Daniel J Chiacchia Jill L 4134 Tasseff Terr Hamburg, NY 14075



\* For Fiscal Year 01/01/2017 to 12/31/2017

\* Warrant Date 01/01/2017

Bill No. Sequence No.

000181

Page No.

163 1 of 1

#### MAKE CHECKS PAYABLE TO:

Betty Jane Horning, Collector Town of Mansfield 7691 Toad Hollow Rd Little Valley, NY 14755 716-938-9360 716-257-9288

#### TO PAY IN PERSON

Monday 9:30AM-3:30PM Thursday 5PM-8PM Saturday 9AM-1PM At Mansfield Town Hall 7691 Toad Hollow Rd

# SWIS S/B/L ADDRESS & LEGAL DESCRIPTION & CK DIGIT

37.003-1-20.1 046000 Address: Plato Rd Town of: Mansfield Ellicottville Cent School:

NYS Tax & Finance School District Code:

105 - Vac farmland Roll Sect. 1

Parcel Acreage: 14.50 Account No. 0229

**Bank Code** 

**Estimated State Aid:** 

CNTY 21,300,484

TOWN 143,891

# PROPERTY TAXPAYER'S BILL OF RIGHTS

Chinchen Michael

7102 Plato Rd East Otto, NY 14729

The Total Assessed Value of this property is:

7,900

The Uniform Percentage of Value used to establish assessments in your municipality was: 100.00 The assessor estimates the Full Market Value of this property as of July 1, 2015 was: 7,900

If you feel your assessment is too high, you have the right to seek a reduction in the future. For further information, please talk to your assessor or go to www.cattco.org/real\_property. Please note that the period for filing complaints on the above assessment has passed.

Exemption	<u>Value</u> <u>Tax Purpose</u> <u>I</u>	Full Value Estimate	<u>Exemption</u>	Value	Tax Purpose	Full Value Estimate
Ag Dist	1,181 CO/TOWN/SCH	1,181				

PROPERTY TAXES Taxing Purpose		Total Tax Levy	% Change From <u>Prior Year</u>	Taxable Assessed Value or Units	Rates per \$1000 or per Unit	Tax Amount
County Tax - 2017		54,596,538	2.2	6,719.00	12.855235	86.37
Town Tax - 2017		609,801	10.4	6,719.00	5.099040	34.26
Fire	TOTAL	55,000	1.0	7,900.00	1.249200	9.87
If 65 or over, and this is your primary residence, you may be						
eligible for a Sr. Citizen exemption. You must apply by 3/1.						

MAY BE SUBJECT TO PAYMENT UNDER AG DIST LAW UNTIL 2020

For more information, call your assessor at 716/307-3959

Property description(s): 08 04 07 Ff 1100.00

Penaity/Interest	Amount	<u> 1 otal Due</u>
0.00	130.50	130.50
1.31	130.50	131.81
2.61	130.50	133.11
	<b>0.00</b> 1.31	0.00         130.50           1.31         130.50

## TOTAL TAXES DUE

\$130.50

Apply For Third Party Notification By: 11/01/2017

## CHECK BOX [ ] AND RETURN ENTIRE BILL FOR RECEIPT

Bill No. 000181 2017 TOWN & COUNTY TAXES 046000 37.003-1-20.1 RECEIVER'S STUB Mansfield Town of: 130.50 Bank Code Pay By: 01/31/2017 0.00 130.50 School: Ellicottville Cent 02/28/2017 1.31 130.50 131.81 Property Address: Plato Rd TOTAL TAXES DUE 133.11 03/31/2017 130.50 2.61 \$130.50

Chinchen Michael 7102 Plato Rd East Otto, NY 14729



\* For Fiscal Year 01/01/2017 to 12/31/2017

\* Warrant Date 01/01/2017

Bill No. Sequence No.

000182 164 1 of 1

Page No.

## MAKE CHECKS PAYABLE TO:

Betty Jane Horning, Collector Town of Mansfield 7691 Toad Hollow Rd Little Valley, NY 14755 716-938-9360 716-257-9288

#### TO PAY IN PERSON

Monday 9:30AM-3:30PM Thursday 5PM-8PM Saturday 9AM-1PM At Mansfield Town Hall 7691 Toad Hollow Rd

## SWIS S/B/L ADDRESS & LEGAL DESCRIPTION & CK DIGIT

37.003-1-21 046000 Address: 7102 Plato Rd Town of: Mansfield Ellicottville Cent School:

NYS Tax & Finance School District Code:

112 - Dairy farm Roll Sect. 1

Parcel Acreage: 4.59

85,000

100.00

Account No. 0230

**Bank Code** 

**Estimated State Aid:** 

CNTY 21,300,484

TOWN 143,891

PROPERTY TAXPAYER'S BILL OF RIGHTS

The Total Assessed Value of this property is:

The Uniform Percentage of Value used to establish assessments in your municipality was:

Chinchen Michael

7102 Plato Rd East Otto, NY 14729

The assessor estimates the Full Market Value of this property as of July 1, 2015 was:

85,000 If you feel your assessment is too high, you have the right to seek a reduction in the future. For further information, please talk to your assessor or go to www.cattco.org/real\_property. Please note that the period for filing complaints

on the above assessment has passed.

For more information, call your assessor at 716/307-3959

Value Tax Purpose Full Value Estimate Value Exemption Exemption Tax Purpose Full Value Estimate Silo T/c/s 11,545 CO/TOWN/SCH 11,545

PROPERTY TAXE Taxing Purpose	<u>s</u>	Total Tax Levy	% Change From <u>Prior Year</u>	Taxable Assessed Value or Units	Rates per \$1000 or per Unit	Tax Amount
County Tax - 2017		54,596,538	2.2	73,455.00	12.855235	944.28
Town Tax - 2017		609,801	10.4	73,455.00	5.099040	374.55
Fire	TOTAL	55,000	1.0	85,000.00	1.249200	106.18
If 65 or over, and this is your primary residence, you may be						
eligible for a Sr. Citizen exemption. You must apply by 3/1.						

Property description(s): 08 04 07 Ff 740.00

Penalty/Interest	Amount	<u> 1 otai Due</u>
0.00	1,425.01	1,425.01
14.25	1,425.01	1,439.26
28.50	1,425.01	1,453.51
	<b>0.00</b> 14.25	0.00         1,425.01           14.25         1,425.01

TOTAL TAXES DUE

\$1,425.01

Apply For Third Party Notification By: 11/01/2017

## CHECK BOX [ ] AND RETURN ENTIRE BILL FOR RECEIPT

Bill No. 000182 2017 TOWN & COUNTY TAXES 046000 RECEIVER'S STUB 37.003-1-21 Mansfield Town of: Pay By: 01/31/2017 **Bank Code** 0.00 1.425.01 1,425.01 School: Ellicottville Cent 02/28/2017 14.25 1,425.01 1,439.26 Property Address: 7102 Plato Rd TOTAL TAXES DUE 03/31/2017 28.50 1,425.01 1,453.51 \$1,425.01

Chinchen Michael 7102 Plato Rd East Otto, NY 14729



\* For Fiscal Year 01/01/2017 to 12/31/2017

\* Warrant Date 01/01/2017

Bill No. Sequence No.

000183 165

Page No.

1 of 1

## MAKE CHECKS PAYABLE TO:

Betty Jane Horning, Collector Town of Mansfield 7691 Toad Hollow Rd Little Valley, NY 14755 716-938-9360 716-257-9288

#### TO PAY IN PERSON

Monday 9:30AM-3:30PM Thursday 5PM-8PM Saturday 9AM-1PM At Mansfield Town Hall 7691 Toad Hollow Rd

Cizek Judith PO Box 290191

Port Orange, FL 32129-0191

## SWIS S/B/L ADDRESS & LEGAL DESCRIPTION & CK DIGIT

45.018-1-37 046000

Address: 6636 Toad Hollow Rd

Town of: Mansfield Catt-LV Central School:

NYS Tax & Finance School District Code:

45,000

100.00

45,000

260 - Seasonal res Roll Sect. 1

Parcel Acreage:

Account No.

**Bank Code** 

CNTY 21,300,484 **Estimated State Aid:** 

2.88

TOWN 143,891

PROPERTY TAXPAYER'S BILL OF RIGHTS

The Total Assessed Value of this property is:

The Uniform Percentage of Value used to establish assessments in your municipality was: The assessor estimates the Full Market Value of this property as of July 1, 2015 was:

If you feel your assessment is too high, you have the right to seek a reduction in the future. For further information, please talk to your assessor or go to www.cattco.org/real\_property. Please note that the period for filing complaints

on the above assessment has passed.

<b>Exemption</b>	<u>Value</u>	Tax Purpose	Full Value Estimate	<b>Exemption</b>	Value	Tax Purpose	Full Value Estimate
------------------	--------------	-------------	---------------------	------------------	-------	-------------	---------------------

PROPERTY TAXES		% Change From	Taxable Assessed Value or Units	Rates per \$1000			
Taxing Purpose	Total Tax Levy	Prior Year		or per Unit	Tax Amount		
County Tax - 2017	54,596,538	2.2	45,000.00	12.855235	578.49		
Town Tax - 2017	609,801	10.4	45,000.00	5.099040	229.46		
School Relevy					717.78		
L.v. Fire Protection TOTAL	21,500	0.0	45,000.00	.696210	31.33		
If 65 or over, and this is your primary residence, you may be							
eligible for a Sr. Citizen exemption. You must apply by 3/1.							
For more information, call your assessor at 716/307-3959							

Property description(s): 59 04 07 Indian Village Sub Div

Penaity/Interest	Amount	<u> 1 otal Due</u>
0.00	1,557.06	1,557.06
15.57	1,557.06	1,572.63
31.14	1,557.06	1,588.20
	<b>0.00</b> 15.57	0.00 1,557.06 15.57 1,557.06

TOTAL TAXES DUE

\$1,557.06

Apply For Third Party Notification By: 11/01/2017

#### CHECK BOX [ ] AND RETURN ENTIRE BILL FOR RECEIPT

Bill No. 000183 2017 TOWN & COUNTY TAXES 046000 RECEIVER'S STUB 45.018-1-37 Mansfield Town of: Pay By: 01/31/2017 Bank Code 0.00 1,557.06 1,557.06 School: Catt-LV Central 02/28/2017 15.57 1,557.06 1,572.63 Property Address: 6636 Toad Hollow Rd TOTAL TAXES DUE 03/31/2017 1,557.06 1,588.20 31.14 \$1,557.06

Cizek Judith PO Box 290191

Port Orange, FL 32129-0191



\* For Fiscal Year 01/01/2017 to 12/31/2017

\* Warrant Date 01/01/2017

Bill No. Sequence No.

000184 166

Page No. 1 of 1

#### MAKE CHECKS PAYABLE TO:

Betty Jane Horning, Collector Town of Mansfield 7691 Toad Hollow Rd Little Valley, NY 14755 716-938-9360 716-257-9288

#### TO PAY IN PERSON

Monday 9:30AM-3:30PM Thursday 5PM-8PM Saturday 9AM-1PM At Mansfield Town Hall 7691 Toad Hollow Rd

Clark Phyllis J 7123 Maples Rd Little Valley, NY 14755

## SWIS S/B/L ADDRESS & LEGAL DESCRIPTION & CK DIGIT

46.001-1-15.4 046000

Address: 7123 Ellicottville-Maples Rd

Town of: Mansfield Ellicottville Cent School:

NYS Tax & Finance School District Code:

119,500

210 - 1 Family Res Roll Sect. 1

Parcel Acreage: 2.84

Account No.

**Bank Code** 

CNTY 21,300,484 **Estimated State Aid:** 

TOWN 143,891

PROPERTY TAXPAYER'S BILL OF RIGHTS

The Total Assessed Value of this property is:

The Uniform Percentage of Value used to establish assessments in your municipality was: 100.00 The assessor estimates the Full Market Value of this property as of July 1, 2015 was: 119,500

If you feel your assessment is too high, you have the right to seek a reduction in the future. For further information, please talk to your assessor or go to www.cattco.org/real\_property. Please note that the period for filing complaints on the above assessment has passed.

For more information, call your assessor at 716/307-3959

Value Tax Purpose Full Value Estimate Value Exemption Exemption Tax Purpose Full Value Estimate

PROPERTY TAXE	<u>S</u>		% Change From	Taxable Assessed Value or Units	Rates per \$1000	
Taxing Purpose		Total Tax Levy	Prior Year		or per Unit	Tax Amount
County Tax - 2017		54,596,538	2.2	119,500.00	12.855235	1,536.20
Town Tax - 2017		609,801	10.4	119,500.00	5.099040	609.34
Fire	TOTAL	55,000	1.0	119,500.00	1.249200	149.28
If 65 or over, and this is your primary residence, you may be						
eligible for a Sr. Citizen exemption. You must apply by 3/1.						

Property description(s): 13 04 07

Penaity/Interest	<u>Amount</u>	<u> 1 otai Due</u>
0.00	2,294.82	2,294.82
22.95	2,294.82	2,317.77
45.90	2,294.82	2,340.72
	<b>0.00</b> 22.95	0.00     2,294.82       22.95     2,294.82

TOTAL TAXES DUE

\$2,294.82

Apply For Third Party Notification By: 11/01/2017

## CHECK BOX [ ] AND RETURN ENTIRE BILL FOR RECEIPT

Bill No. 000184 2017 TOWN & COUNTY TAXES 046000 46.001-1-15.4 RECEIVER'S STUB Mansfield Town of: **Bank Code** Pay By: 01/31/2017 0.00 2,294,82 2,294.82 School: Ellicottville Cent 02/28/2017 22.95 2,294.82 2,317.77 Property Address: TOTAL TAXES DUE 7123 Ellicottville-Maples Rd 45.90 2,294.82 2,340.72 03/31/2017 \$2,294.82

Clark Phyllis J 7123 Maples Rd Little Valley, NY 14755



\* For Fiscal Year 01/01/2017 to 12/31/2017

\* Warrant Date 01/01/2017

Bill No. Sequence No.

000186 167

Page No.

1 of 1

## MAKE CHECKS PAYABLE TO:

Betty Jane Horning, Collector Town of Mansfield 7691 Toad Hollow Rd Little Valley, NY 14755 716-938-9360 716-257-9288

#### TO PAY IN PERSON

Monday 9:30AM-3:30PM Thursday 5PM-8PM Saturday 9AM-1PM At Mansfield Town Hall 7691 Toad Hollow Rd

# SWIS S/B/L ADDRESS & LEGAL DESCRIPTION & CK DIGIT

36.020-1-15 046000

Address: 7641 California Hill Rd

Town of: Mansfield Catt-LV Central School:

NYS Tax & Finance School District Code:

70,000

100.00

70,000

210 - 1 Family Res Roll Sect. 1

2.20

Parcel Acreage: Account No.

**Estimated State Aid:** 

**Bank Code** 

CNTY 21,300,484

TOWN 143,891

Allegany, NY 14706

PROPERTY TAXPAYER'S BILL OF RIGHTS

Cobado Kent

Cobado Barbara 4544 Five Mile Rd

The Total Assessed Value of this property is:

For more information, call your assessor at 716/307-3959

The Uniform Percentage of Value used to establish assessments in your municipality was:

The assessor estimates the Full Market Value of this property as of July 1, 2015 was:

If you feel your assessment is too high, you have the right to seek a reduction in the future. For further information, please talk to your assessor or go to www.cattco.org/real\_property. Please note that the period for filing complaints on the above assessment has passed.

Value Tax Purpose Full Value Estimate Value Exemption Exemption Tax Purpose Full Value Estimate

PROPERTY TAXE	<u>S</u>		% Change From	Taxable Assessed Value or Units	Rates per \$1000	
Taxing Purpose		Total Tax Levy	Prior Year		or per Unit	Tax Amount
County Tax - 2017		54,596,538	2.2	70,000.00	12.855235	899.87
Town Tax - 2017		609,801	10.4	70,000.00	5.099040	356.93
Fire	TOTAL	55,000	1.0	70,000.00	1.249200	87.44
If 65 or over, and this is your primary residence, you may be						
eligible for a Sr. Citizen exemption. You must apply by 3/1.						

Property description(s): 39 04 07

Penalty/Interest	<u>Amount</u>	Total Due	
0.00	1,344.24	1,344.24	
13.44	1,344.24	1,357.68	
26.88	1,344.24	1,371.12	
	<b>0.00</b> 13.44	0.00         1,344.24           13.44         1,344.24	

TOTAL TAXES DUE

\$1,344.24

Apply For Third Party Notification By: 11/01/2017

## CHECK BOX [ ] AND RETURN ENTIRE BILL FOR RECEIPT

Bill No. 000186 2017 TOWN & COUNTY TAXES 046000 RECEIVER'S STUB 36.020-1-15 Mansfield Town of: Pay By: 01/31/2017 **Bank Code** 0.00 1.344.24 1,344.24 School: Catt-LV Central 02/28/2017 13.44 1,344.24 1,357.68 Property Address: 7641 California Hill Rd TOTAL TAXES DUE 1,344.24 1,371.12 03/31/2017 26.88 \$1,344.24

Cobado Kent Cobado Barbara 4544 Five Mile Rd Allegany, NY 14706



\* For Fiscal Year 01/01/2017 to 12/31/2017

\* Warrant Date 01/01/2017

Bill No. Sequence No.

000187 168

Page No. 1 of 1

## MAKE CHECKS PAYABLE TO:

Betty Jane Horning, Collector Town of Mansfield 7691 Toad Hollow Rd Little Valley, NY 14755 716-938-9360 716-257-9288

#### TO PAY IN PERSON

Monday 9:30AM-3:30PM Thursday 5PM-8PM Saturday 9AM-1PM At Mansfield Town Hall 7691 Toad Hollow Rd

# SWIS S/B/L ADDRESS & LEGAL DESCRIPTION & CK DIGIT

37.003-1-51.2 046000

Address: 7651 Ellicottville-Maples Rd

Town of: Mansfield Ellicottville Cent School:

NYS Tax & Finance School District Code:

210 - 1 Family Res Roll Sect. 1

Parcel Acreage: 8.08

Account No.

**Bank Code** 

CNTY 21,300,484 **Estimated State Aid:** 

24,000

TOWN 143,891

PROPERTY TAXPAYER'S BILL OF RIGHTS The Total Assessed Value of this property is:

Cobado Kent

Cobado Barbara 4544 Five Mile Rd

Allegany, NY 14706

The Uniform Percentage of Value used to establish assessments in your municipality was: 100.00 The assessor estimates the Full Market Value of this property as of July 1, 2015 was: 24,000

If you feel your assessment is too high, you have the right to seek a reduction in the future. For further information, please talk to your assessor or go to www.cattco.org/real\_property. Please note that the period for filing complaints

on the above assessment has passed.

For more information, call your assessor at 716/307-3959

Value Tax Purpose Full Value Estimate Value Exemption Exemption Tax Purpose Full Value Estimate

PROPERTY TAXI Taxing Purpose	<u>ES</u>	Total Tax Levy	% Change From <u>Prior Year</u>	<b>Taxable Assessed Value or Units</b>	Rates per \$1000 or per Unit	Tax Amount
County Tax - 2017		54,596,538	2.2	24,000.00	12.855235	308.53
Town Tax - 2017		609,801	10.4	24,000.00	5.099040	122.38
Fire	TOTAL	55,000	1.0	24,000.00	1.249200	29.98
If 65 or over, and this is your primary residence, you may be						
eligible for a Sr. Citizen exemption. You must apply by 3/1.						

Property description(s): 23 04 07

PENALTY SCHEDULE	Penaity/Interest	<u>Amount</u>	Total Due
Due By: 01/31/2017	0.00	460.89	460.89
02/28/2017	4.61	460.89	465.50
03/31/2017	9.22	460.89	470.11

TOTAL TAXES DUE

\$460.89

Apply For Third Party Notification By: 11/01/2017

## CHECK BOX [ ] AND RETURN ENTIRE BILL FOR RECEIPT

Bill No. 000187 2017 TOWN & COUNTY TAXES 046000 37.003-1-51.2 RECEIVER'S STUB Mansfield Town of: Pay By: 01/31/2017 **Bank Code** 0.00 460.89 460.89 School: Ellicottville Cent 02/28/2017 4.61 460.89 465.50 Property Address: TOTAL TAXES DUE 7651 Ellicottville-Maples Rd 9.22 03/31/2017 460.89 470.11 \$460.89

Cobado Kent Cobado Barbara 4544 Five Mile Rd Allegany, NY 14706



\* For Fiscal Year 01/01/2017 to 12/31/2017

\* Warrant Date 01/01/2017

Bill No. Sequence No.

000188 169

Page No.

1 of 1

# MAKE CHECKS PAYABLE TO:

Betty Jane Horning, Collector Town of Mansfield 7691 Toad Hollow Rd Little Valley, NY 14755 716-938-9360 716-257-9288

#### TO PAY IN PERSON

Monday 9:30AM-3:30PM Thursday 5PM-8PM Saturday 9AM-1PM At Mansfield Town Hall 7691 Toad Hollow Rd

SWIS S/B/L ADDRESS & LEGAL DESCRIPTION & CK DIGIT

55.001-2-6 046000

Address: 6398 Hencoop Hollow Rd

Town of: Mansfield Ellicottville Cent **School:** 

NYS Tax & Finance School District Code:

260 - Seasonal res Roll Sect. 1 **Parcel Dimensions:** 

222.60 X 217.40

Account No.

**Bank Code** 

CNTY 21,300,484 **Estimated State Aid:** 

85,000

100.00

85,000

TOWN 143,891

PROPERTY TAXPAYER'S BILL OF RIGHTS

Cobado Larry

Cobado Marie L 4876 Clifton Pwy

Hamburg, NY 14075

The Total Assessed Value of this property is:

For more information, call your assessor at 716/307-3959

The Uniform Percentage of Value used to establish assessments in your municipality was:

The assessor estimates the Full Market Value of this property as of July 1, 2015 was: If you feel your assessment is too high, you have the right to seek a reduction in the future. For further information,

please talk to your assessor or go to www.cattco.org/real\_property. Please note that the period for filing complaints on the above assessment has passed.

Value Tax Purpose Full Value Estimate Value Exemption Exemption Tax Purpose Full Value Estimate

PROPERTY TAXES <u>Taxing Purpose</u>	Total Tax Levy	% Change From <u>Prior Year</u>	Taxable Assessed Value or Units	Rates per \$1000 or per Unit	Tax Amount
County Tax - 2017	54,596,538	2.2	85,000.00	12.855235	1,092.69
Town Tax - 2017	609,801	10.4	85,000.00	5.099040	433.42
Evil Fire Protection TOTAL	24,291	0.0	85,000.00	.525293	44.65
If 65 or over, and this is your primary residence, you may be eligible for a Sr. Citizen exemption. You must apply by 3/1.					

Property description(s): 02 04 07

PENALTY SCHEDULE		Penalty/Interest	<u>Amount</u>	Total Due	
Due By:	01/31/2017	0.00	1,570.76	1,570.76	
	02/28/2017	15.71	1,570.76	1,586.47	
	03/31/2017	31.42	1,570.76	1,602.18	

TOTAL TAXES DUE

\$1,570.76

Apply For Third Party Notification By: 11/01/2017

## CHECK BOX [ ] AND RETURN ENTIRE BILL FOR RECEIPT

Bill No. 000188 2017 TOWN & COUNTY TAXES 046000 RECEIVER'S STUB 55.001-2-6 Mansfield Town of: Pay By: 01/31/2017 **Bank Code** 0.00 1.570.76 1,570.76 School: Ellicottville Cent 02/28/2017 15.71 1,570.76 1,586.47 Property Address: TOTAL TAXES DUE 6398 Hencoop Hollow Rd 03/31/2017 1,570.76 1,602.18 31.42 \$1,570.76

Cobado Larry Cobado Marie L 4876 Clifton Pwy Hamburg, NY 14075



\* For Fiscal Year 01/01/2017 to 12/31/2017

\* Warrant Date 01/01/2017

Bill No. Sequence No.

000189 170

Page No. 1 of 1

#### MAKE CHECKS PAYABLE TO:

Betty Jane Horning, Collector Town of Mansfield 7691 Toad Hollow Rd Little Valley, NY 14755 716-938-9360 716-257-9288

#### TO PAY IN PERSON

Monday 9:30AM-3:30PM Thursday 5PM-8PM Saturday 9AM-1PM At Mansfield Town Hall 7691 Toad Hollow Rd

# SWIS S/B/L ADDRESS & LEGAL DESCRIPTION & CK DIGIT

45.018-1-52 046000 Address: W Hill Rd (Off) Town of: Mansfield Catt-LV Central School:

NYS Tax & Finance School District Code:

18.500

100.00

18.500

312 - Vac w/imprv Roll Sect. 1 2.75

Parcel Acreage: Account No.

**Estimated State Aid:** 

**Bank Code** 

CNTY 21,300,484

TOWN 143,891

# PROPERTY TAXPAYER'S BILL OF RIGHTS

Combs Robin

Combs Paulette 9687 Oakland St

Angola, NY 14006

The Total Assessed Value of this property is:

The Uniform Percentage of Value used to establish assessments in your municipality was:

The assessor estimates the Full Market Value of this property as of July 1, 2015 was:

If you feel your assessment is too high, you have the right to seek a reduction in the future. For further information, please talk to your assessor or go to www.cattco.org/real\_property. Please note that the period for filing complaints

on the above assessment has passed.

For more information, call your assessor at 716/307-3959

Value Tax Purpose Full Value Estimate Value Exemption Exemption Tax Purpose Full Value Estimate

PROPERTY TAXES		Total Tay Lawy	% Change From	Taxable Assessed Value or Units	Rates per \$1000	Tor Amount
Taxing Purpose		Total Tax Levy	<u>Prior Year</u>		<u>or per Unit</u>	Tax Amount
County Tax - 2017		54,596,538	2.2	18,500.00	12.855235	237.82
Town Tax - 2017		609,801	10.4	18,500.00	5.099040	94.33
L.v. Fire Protection	TOTAL	21,500	0.0	18,500.00	.696210	12.88
If 65 or over, and this is your primary residence, you may be						
eligible for a Sr. Citizen exemption. You must apply by 3/1.						

Property description(s): 59 04 07 Indian Village Sub Div

PENALTY SCHEDULE	Penaity/Interest	<u>Amount</u>	Total Due
Due By: 01/31/2017	0.00	345.03	345.03
02/28/2017	3.45	345.03	348.48
03/31/2017	6.90	345.03	351.93

TOTAL TAXES DUE

\$345.03

Apply For Third Party Notification By: 11/01/2017

## CHECK BOX [ ] AND RETURN ENTIRE BILL FOR RECEIPT

Bill No. 2017 TOWN & COUNTY TAXES 000189 046000 RECEIVER'S STUB 45.018-1-52 Mansfield Town of: 345.03 Bank Code Pay By: 01/31/2017 0.00 345.03 School: Catt-LV Central 02/28/2017 3.45 345.03 348.48 Property Address: W Hill Rd (Off) TOTAL TAXES DUE 03/31/2017 6.90 345.03 351.93 \$345.03

Combs Robin Combs Paulette 9687 Oakland St Angola, NY 14006



\* For Fiscal Year 01/01/2017 to 12/31/2017

\* Warrant Date 01/01/2017

Bill No. Sequence No.

000190 171 1 of 1

Page No.

# MAKE CHECKS PAYABLE TO:

Betty Jane Horning, Collector Town of Mansfield 7691 Toad Hollow Rd Little Valley, NY 14755 716-938-9360 716-257-9288

#### TO PAY IN PERSON

Monday 9:30AM-3:30PM Thursday 5PM-8PM Saturday 9AM-1PM At Mansfield Town Hall 7691 Toad Hollow Rd

# SWIS S/B/L ADDRESS & LEGAL DESCRIPTION & CK DIGIT

46.003-1-43.14 046000 Address: Woodard Rd Town of: Mansfield Ellicottville Cent School:

NYS Tax & Finance School District Code:

322 - Rural vac>10 Roll Sect. 1 20.60

Parcel Acreage: Account No.

**Bank Code** 

CNTY 21,300,484 **Estimated State Aid:** 40,500

100.00

40,500

TOWN 143,891

# PROPERTY TAXPAYER'S BILL OF RIGHTS

Comerford Hope P

201 Rollingwood Amherst, NY 14221

The Total Assessed Value of this property is:

The Uniform Percentage of Value used to establish assessments in your municipality was: The assessor estimates the Full Market Value of this property as of July 1, 2015 was:

If you feel your assessment is too high, you have the right to seek a reduction in the future. For further information, please talk to your assessor or go to www.cattco.org/real\_property. Please note that the period for filing complaints

on the above assessment has passed.

For more information, call your assessor at 716/307-3959

Value Tax Purpose Full Value Estimate Value Exemption Exemption Tax Purpose Full Value Estimate

PROPERTY TAXES		% Change From	Taxable Assessed Value or Units	Rates per \$1000		
Taxing Purpose	Total Tax Levy	Prior Year		or per Unit	Tax Amount	
County Tax - 2017	54,596,53	8 2.2	40,500.00	12.855235	520.64	
Town Tax - 2017	609,80	1 10.4	40,500.00	5.099040	206.51	
Evil Fire Protection To	OTAL 24,29	0.0	40,500.00	.525293	21.27	
If 65 or over, and this is your primary residence, you may be						
eligible for a Sr. Citizen exemption. You must apply by 3/1.						

Property description(s): 19 04 07

Ff 1100.00

Penalty/Interest	<u>Amount</u>	Total Due
0.00	748.42	748.42
7.48	748.42	755.90
14.97	748.42	763.39
	<b>0.00</b> 7.48	0.00         748.42           7.48         748.42

TOTAL TAXES DUE

\$748.42

Apply For Third Party Notification By: 11/01/2017

## CHECK BOX [ ] AND RETURN ENTIRE BILL FOR RECEIPT

Bill No. 000190 2017 TOWN & COUNTY TAXES 046000 46.003-1-43.14 RECEIVER'S STUB Mansfield Town of: Pay By: 01/31/2017 **Bank Code** 0.00 748.42 748.42 School: Ellicottville Cent 02/28/2017 7.48 748.42 755.90 Property Address: Woodard Rd TOTAL TAXES DUE 03/31/2017 14.97 748.42 763.39 \$748.42

Comerford Hope P 201 Rollingwood Amherst, NY 14221



\* For Fiscal Year 01/01/2017 to 12/31/2017

\* Warrant Date 01/01/2017

Bill No. Sequence No.

000191

Page No.

172 1 of 1

#### MAKE CHECKS PAYABLE TO:

Betty Jane Horning, Collector Town of Mansfield 7691 Toad Hollow Rd Little Valley, NY 14755 716-938-9360 716-257-9288

#### TO PAY IN PERSON

Monday 9:30AM-3:30PM Thursday 5PM-8PM Saturday 9AM-1PM At Mansfield Town Hall 7691 Toad Hollow Rd

Complete Resource Mgmt LLC 3400 Calvano Dr Grand Island, NY 14072

## SWIS S/B/L ADDRESS & LEGAL DESCRIPTION & CK DIGIT

55.001-1-10.25 046000 Address: Windsor Rd Town of: Mansfield Ellicottville Cent School:

NYS Tax & Finance School District Code:

311 - Res vac land Roll Sect. 1

Parcel Acreage: 2.80

Account No.

**Bank Code** 

CNTY 21,300,484 **Estimated State Aid:** 25,400

TOWN 143,891

PROPERTY TAXPAYER'S BILL OF RIGHTS

For more information, call your assessor at 716/307-3959

The Total Assessed Value of this property is:

The Uniform Percentage of Value used to establish assessments in your municipality was: 100.00 The assessor estimates the Full Market Value of this property as of July 1, 2015 was: 25,400

If you feel your assessment is too high, you have the right to seek a reduction in the future. For further information, please talk to your assessor or go to www.cattco.org/real\_property. Please note that the period for filing complaints on the above assessment has passed.

Value Tax Purpose Full Value Estimate Value Exemption Exemption Tax Purpose Full Value Estimate

PROPERTY TAXES <u>Taxing Purpose</u>	Total Tax Levy	% Change From <u>Prior Year</u>	Taxable Assessed Value or Units	Rates per \$1000 or per Unit	Tax Amount	
County Tax - 2017	54,596,538	2.2	25,400.00	12.855235	326.52	
Town Tax - 2017	609,801	10.4	25,400.00	5.099040	129.52	
L.v. Fire Protection TOTAL	L 21,500	0.0	25,400.00	.696210	17.68	
If 65 or over, and this is your p	orimary residence, you may be					
eligible for a Sr. Citizen exemption. You must apply by 3/1.						

PENALTY SCHEDULE	Penalty/Interest	<b>Amount</b>	<b>Total Due</b>	TOTAL TAVECDIE
Due By: 01/31/2017	0.00	473.72	473.72	TOTAL TAXES DUE
02/28/2017	4.74	473.72	478.46	
03/31/2017	9.47	473.72	483.19	

\$473.72

Apply For Third Party Notification By: 11/01/2017

#### CHECK BOX [ ] AND RETURN ENTIRE BILL FOR RECEIPT

Bill No. 000191 2017 TOWN & COUNTY TAXES 046000 55.001-1-10.25 RECEIVER'S STUB Mansfield Town of: Pay By: 01/31/2017 **Bank Code** 0.00 473.72 473.72 School: Ellicottville Cent 02/28/2017 4.74 473.72 478.46 Property Address: Windsor Rd TOTAL TAXES DUE 03/31/2017 9.47 473.72 483.19 \$473.72

Complete Resource Mgmt LLC 3400 Calvano Dr Grand Island, NY 14072



\* For Fiscal Year 01/01/2017 to 12/31/2017

\* Warrant Date 01/01/2017

Bill No. Sequence No.

000192 173

Page No.

1 of 1

#### MAKE CHECKS PAYABLE TO:

Betty Jane Horning, Collector Town of Mansfield 7691 Toad Hollow Rd Little Valley, NY 14755 716-938-9360 716-257-9288

#### TO PAY IN PERSON

Monday 9:30AM-3:30PM Thursday 5PM-8PM Saturday 9AM-1PM At Mansfield Town Hall 7691 Toad Hollow Rd

# SWIS S/B/L ADDRESS & LEGAL DESCRIPTION & CK DIGIT

55.001-1-16.19 046000 Address: Dublin Meadows Rd

Town of: Mansfield Ellicottville Cent School:

NYS Tax & Finance School District Code:

16,300

314 - Rural vac<10 Roll Sect. 1

1.10

Parcel Acreage:

Account No.

**Bank Code** 

CNTY 21,300,484 **Estimated State Aid:** 

TOWN 143,891

PROPERTY TAXPAYER'S BILL OF RIGHTS

Cooper James C II

19005 Watercrest Ave Maple Hts, OH 44137

The Total Assessed Value of this property is:

For more information, call your assessor at 716/307-3959

The Uniform Percentage of Value used to establish assessments in your municipality was:

100.00 The assessor estimates the Full Market Value of this property as of July 1, 2015 was: 16,300

If you feel your assessment is too high, you have the right to seek a reduction in the future. For further information, please talk to your assessor or go to www.cattco.org/real\_property. Please note that the period for filing complaints on the above assessment has passed.

Value Tax Purpose Full Value Estimate Value Exemption Exemption Tax Purpose Full Value Estimate

PROPERTY TAXES		% Change From Taxable Assessed Value or Units		Rates per \$1000		
Taxing Purpose	Total Tax Levy	Prior Year		or per Unit	Tax Amount	
County Tax - 2017	54,596,538	2.2	16,300.00	12.855235	209.54	
Town Tax - 2017	609,801	10.4	16,300.00	5.099040	83.11	
L.v. Fire Protection TOTAL	21,500	0.0	16,300.00	.696210	11.35	
If 65 or over, and this is your primary residence, you may be						
eligible for a Sr. Citizen exemption. You must apply by 3/1.						

Property description(s): 17 04 07

Penalty/Interest	<u>Amount</u>	<u> 1 otai Due</u>
0.00	304.00	304.00
3.04	304.00	307.04
6.08	304.00	310.08
	<b>0.00</b> 3.04	0.00 304.00 3.04 304.00

TOTAL TAXES DUE

\$304.00

Apply For Third Party Notification By: 11/01/2017

## CHECK BOX [ ] AND RETURN ENTIRE BILL FOR RECEIPT

Bill No. 000192 2017 TOWN & COUNTY TAXES 046000 55.001-1-16.19 RECEIVER'S STUB Mansfield Town of: Pay By: 01/31/2017 **Bank Code** 0.00 304.00 304.00 School: Ellicottville Cent 02/28/2017 3.04 304.00 307.04 Property Address: Dublin Meadows Rd TOTAL TAXES DUE 03/31/2017 304.00 310.08 6.08 \$304.00

Cooper James C II 19005 Watercrest Ave Maple Hts, OH 44137



\* For Fiscal Year 01/01/2017 to 12/31/2017

\* Warrant Date 01/01/2017

Bill No. Sequence No.

000193 174

Page No.

1 of 1

#### MAKE CHECKS PAYABLE TO:

Betty Jane Horning, Collector Town of Mansfield 7691 Toad Hollow Rd Little Valley, NY 14755 716-938-9360 716-257-9288

#### TO PAY IN PERSON

Monday 9:30AM-3:30PM Thursday 5PM-8PM Saturday 9AM-1PM At Mansfield Town Hall 7691 Toad Hollow Rd

# SWIS S/B/L ADDRESS & LEGAL DESCRIPTION & CK DIGIT

55.001-2-11 046000

Address: 6349 Hencoop Hollow Rd

Town of: Mansfield Ellicottville Cent School:

NYS Tax & Finance School District Code:

210 - 1 Family Res Roll Sect. 1 **Parcel Dimensions:** 197.00 X 235.00

Account No.

225,000

100.00

225,000

**Bank Code** 

**Estimated State Aid:** 

CNTY 21,300,484

TOWN 143,891

PROPERTY TAXPAYER'S BILL OF RIGHTS

Cooper Jay E

Cooper Colleen 51 Vanderhoof Ave

Toronto, Ont, Canada

The Total Assessed Value of this property is:

M4G 2H3

The Uniform Percentage of Value used to establish assessments in your municipality was: The assessor estimates the Full Market Value of this property as of July 1, 2015 was:

If you feel your assessment is too high, you have the right to seek a reduction in the future. For further information, please talk to your assessor or go to www.cattco.org/real\_property. Please note that the period for filing complaints

on the above assessment has passed.

For more information, call your assessor at 716/307-3959

Value Tax Purpose Full Value Estimate Value Exemption Exemption Tax Purpose Full Value Estimate

PROPERTY TAXES <u>Taxing Purpose</u>	Total Tax Levy	% Change From <u>Prior Year</u>	Taxable Assessed Value or Units	Rates per \$1000 or per Unit	Tax Amount	
County Tax - 2017	54,596,538	2.2	225,000.00	12.855235	2,892.43	
Town Tax - 2017	609,801	10.4	225,000.00	5.099040	1,147.28	
Evil Fire Protection TOTAL	24,291	0.0	225,000.00	.525293	118.19	
If 65 or over, and this is your primary residence, you may be						
eligible for a Sr. Citizen exemption.	You must apply by 3/1.					

Property description(s): 02 04 07

PENALTY SCHEDULE	Penalty/Interest	<u>Amount</u>	Total Due
Due By: 01/31/2017	0.00	4,157.90	4,157.90
02/28/2017	41.58	4,157.90	4,199.48
03/31/2017	83.16	4,157.90	4,241.06

TOTAL TAXES DUE

\$4,157.90

Apply For Third Party Notification By: 11/01/2017

## CHECK BOX [ ] AND RETURN ENTIRE BILL FOR RECEIPT

Bill No. 000193 2017 TOWN & COUNTY TAXES 046000 RECEIVER'S STUB 55.001-2-11 Mansfield Town of: Pay By: 01/31/2017 **Bank Code** 0.00 4.157.90 4.157.90 School: Ellicottville Cent 02/28/2017 41.58 4,157.90 4,199.48 Property Address: TOTAL TAXES DUE 6349 Hencoop Hollow Rd 83.16 03/31/2017 4,157.90 4,241.06 \$4,157.90

Cooper Jay E Cooper Colleen 51 Vanderhoof Ave Toronto, Ont, Canada M4G 2H3



\* For Fiscal Year 01/01/2017 to 12/31/2017

\* Warrant Date 01/01/2017

Bill No. Sequence No.

000194 175

Page No. 1 of 1

## MAKE CHECKS PAYABLE TO:

Betty Jane Horning, Collector Town of Mansfield 7691 Toad Hollow Rd Little Valley, NY 14755 716-938-9360 716-257-9288

#### TO PAY IN PERSON

Monday 9:30AM-3:30PM Thursday 5PM-8PM Saturday 9AM-1PM At Mansfield Town Hall 7691 Toad Hollow Rd

SWIS S/B/L ADDRESS & LEGAL DESCRIPTION & CK DIGIT

54.001-2-10 046000 Address: 6440 Hart Rd Town of: Mansfield Catt-LV Central School:

NYS Tax & Finance School District Code:

270 - Mfg housing Roll Sect. 1 23.53

Parcel Acreage: Account No.

**Bank Code** 

CNTY 21,300,484 **Estimated State Aid:** 44,300

100.00

44,300

TOWN 143,891

PROPERTY TAXPAYER'S BILL OF RIGHTS

Coppola Ignatius J

Buffalo, NY 14213

C/O Maryann Shubbuck

Coppola Mary

614 Fargo Ave

The Total Assessed Value of this property is:

The Uniform Percentage of Value used to establish assessments in your municipality was: The assessor estimates the Full Market Value of this property as of July 1, 2015 was:

If you feel your assessment is too high, you have the right to seek a reduction in the future. For further information, please talk to your assessor or go to www.cattco.org/real\_property. Please note that the period for filing complaints

on the above assessment has passed.

Value Tax Purpose Full Value Estimate Value Exemption Exemption Tax Purpose Full Value Estimate

PROPERTY TAXES		% Change From	Taxable Assessed Value or Units	Rates per \$1000			
Taxing Purpose	Total Tax Levy	Prior Year		or per Unit	Tax Amount		
County Tax - 2017	54,596,538	2.2	44,300.00	12.855235	569.49		
Town Tax - 2017	609,801	10.4	44,300.00	5.099040	225.89		
School Relevy					706.61		
L.v. Fire Protection TOTAL	21,500	0.0	44,300.00	.696210	30.84		
If 65 or over, and this is your primary residence, you may be							
eligible for a Sr. Citizen exemption. You must apply by 3/1.							
For more information, call your assessor at 716/307-3959							

Property description(s): 58 04 07 Lot 10 High Meadows

PENALTY SCHEDULE	renaity/interest	Amount	Total Due
Due By: 01/31/2017	0.00	1,532.83	1,532.83
02/28/2017	15.33	1,532.83	1,548.16
03/31/2017	30.66	1,532.83	1,563.49

TOTAL TAXES DUE

\$1,532.83

Apply For Third Party Notification By: 11/01/2017

## CHECK BOX [ ] AND RETURN ENTIRE BILL FOR RECEIPT

Bill No. 000194 2017 TOWN & COUNTY TAXES 046000 RECEIVER'S STUB 54.001-2-10 Mansfield Town of: Pay By: 01/31/2017 **Bank Code** 0.00 1.532.83 1,532.83 School: Catt-LV Central 02/28/2017 15.33 1,532.83 1,548.16 6440 Hart Rd Property Address: TOTAL TAXES DUE 03/31/2017 30.66 1,532.83 1,563.49 \$1,532.83

Coppola Ignatius J Coppola Mary C/O Maryann Shubbuck 614 Fargo Ave Buffalo, NY 14213



\* For Fiscal Year 01/01/2017 to 12/31/2017

\* Warrant Date 01/01/2017

Bill No. Sequence No.

000195 176

Page No.

1 of 1

#### MAKE CHECKS PAYABLE TO:

Betty Jane Horning, Collector Town of Mansfield 7691 Toad Hollow Rd Little Valley, NY 14755 716-938-9360 716-257-9288

#### TO PAY IN PERSON

Monday 9:30AM-3:30PM Thursday 5PM-8PM Saturday 9AM-1PM At Mansfield Town Hall 7691 Toad Hollow Rd

# SWIS S/B/L ADDRESS & LEGAL DESCRIPTION & CK DIGIT

046000 45.004-1-6

Address: 8134 Meacham Hill Rd

Town of: Mansfield Ellicottville Cent School:

NYS Tax & Finance School District Code:

210 - 1 Family Res Roll Sect. 1

10.81

Parcel Acreage: Account No.

**Bank Code** 

CNTY 21,300,484 **Estimated State Aid:** 

80,800

TOWN 143,891

PROPERTY TAXPAYER'S BILL OF RIGHTS

Corcoran Corinne

Corcoran John H 367 Cumberland Ave

Buffalo, NY 14220

The Total Assessed Value of this property is:

The Uniform Percentage of Value used to establish assessments in your municipality was: 100.00 The assessor estimates the Full Market Value of this property as of July 1, 2015 was: 80,800

If you feel your assessment is too high, you have the right to seek a reduction in the future. For further information, please talk to your assessor or go to www.cattco.org/real\_property. Please note that the period for filing complaints

on the above assessment has passed.

<b>Exemption</b>	<u>Value</u>	Tax Purpose	Full Value Estimate	<b>Exemption</b>	Value	Tax Purpose	Full Value Estimate
------------------	--------------	-------------	---------------------	------------------	-------	-------------	---------------------

PROPERTY TAXE	<u>S</u>		% Change From	Taxable Assessed Value or Units	Rates per \$1000		
Taxing Purpose		Total Tax Levy	Prior Year		or per Unit	Tax Amount	
County Tax - 2017		54,596,538	2.2	80,800.00	12.855235	1,038.70	
Town Tax - 2017		609,801	10.4	80,800.00	5.099040	412.00	
Fire	TOTAL	55,000	1.0	80,800.00	1.249200	100.94	
If 65 or over, and this is your primary residence, you may be							
eligible for a Sr. Citizen exemption. You must apply by 3/1.							
For more information	For more information, call your assessor at 716/307-3959						

Property description(s): 36 04 07

PENALTY SCHEDULE	renaity/interest	Amount	1 otal Due
Due By: 01/31/2017	0.00	1,551.64	1,551.64
02/28/2017	15.52	1,551.64	1,567.16
03/31/2017	31.03	1,551.64	1,582.67

TOTAL TAXES DUE

\$1,551.64

Apply For Third Party Notification By: 11/01/2017

## CHECK BOX [ ] AND RETURN ENTIRE BILL FOR RECEIPT

		2017 TOWN & 0	COUNTY TA	AXES		Bill No.	000195
Town of:	Mansfield	RECEIVER'S	S STUB			046000	45.004-1-6
School:	Ellicottville Cent	Pay By: 01/31/2017	0.00	1,551.64	1,551.64	Bank Code	
Property Address:	8134 Meacham Hill Rd	02/28/2017	15.52	1,551.64	1,567.16	TOTAL T	AXES DUE
1	org i madadismi rim red	03/31/2017	31.03	1,551.64	1,582.67		\$1,551.64

Corcoran Corinne Corcoran John H 367 Cumberland Ave Buffalo, NY 14220



\* For Fiscal Year 01/01/2017 to 12/31/2017

\* Warrant Date 01/01/2017

Bill No. Sequence No.

000196 177

nence No. 177
Page No. 1 of 1

## MAKE CHECKS PAYABLE TO:

Betty Jane Horning, Collector Town of Mansfield 7691 Toad Hollow Rd Little Valley, NY 14755 716-938-9360 716-257-9288

#### TO PAY IN PERSON

Monday 9:30AM-3:30PM Thursday 5PM-8PM Saturday 9AM-1PM At Mansfield Town Hall 7691 Toad Hollow Rd

# SWIS S/B/L ADDRESS & LEGAL DESCRIPTION & CK DIGIT

04600054.002-1-11.4Address:Dublin TerTown of:MansfieldSchool:Catt-LV Central

NYS Tax & Finance School District Code:

314 - Rural vac<10 **Roll Sect.** 1 **Parcel Acreage:** 1.50

Parcel Acreage: Account No. 0834

**Bank Code** 

**Estimated State Aid:** CNTY 21,300,484

13.000

100.00

13.000

TOWN 143,891

PROPERTY TAXPAYER'S BILL OF RIGHTS

M5T2Z8

Cormack Gloria E

175 Elm St 802 Toronto Ontario, Canada

The Total Assessed Value of this property is:

The **Uniform Percentage of Value** used to establish assessments in your municipality was:

The assessor estimates the **Full Market Value** of this property **as of July 1, 2015 was:** 

If you feel your assessment is too high, you have the right to seek a reduction in the future. For further information, please talk to your assessor or go to www.cattco.org/real\_property. Please note that the period for filing complaints

on the above assessment has passed.

For more information, call your assessor at 716/307-3959

<u>Exemption</u> <u>Value Tax Purpose</u> <u>Full Value Estimate</u> <u>Exemption</u> <u>Value Tax Purpose</u> <u>Full Value Estimate</u>

PROPERTY TAXES Taxing Purpose		Total Tax Levy	% Change From Prior Year	Taxable Assessed Value or Units	Rates per \$1000 or per Unit	Tax Amount
Taxing Ful pose		Total Tax Levy	riidi ieai		or per Cint	1 ax Amount
County Tax - 2017		54,596,538	2.2	13,000.00	12.855235	167.12
Town Tax - 2017		609,801	10.4	13,000.00	5.099040	66.29
L.v. Fire Protection	TOTAL	21,500	0.0	13,000.00	.696210	9.05
If 65 or over, and this is your primary residence, you may be						
eligible for a Sr. Citizen exemption. You must apply by 3/1.						

Property description(s): 34 04 07

Penaity/Interest	Amount	<u> 1 otai Due</u>
0.00	242.46	242.46
2.42	242.46	244.88
4.85	242.46	247.31
	<b>0.00</b> 2.42	0.00         242.46           2.42         242.46

TOTAL TAXES DUE

\$242,46

Apply For Third Party Notification By: 11/01/2017

Taxes paid by \_\_\_\_\_CA CH

#### CHECK BOX [ ] AND RETURN ENTIRE BILL FOR RECEIPT

Bill No. 000196 2017 TOWN & COUNTY TAXES 046000 54.002-1-11.4 RECEIVER'S STUB Mansfield Town of: Pay By: 01/31/2017 **Bank Code** 0.00 242.46 242.46 School: Catt-LV Central 02/28/2017 2.42 242.46 244.88 Property Address: Dublin Ter TOTAL TAXES DUE 247.31 03/31/2017 242.46 4.85 \$242.46

Cormack Gloria E 175 Elm St 802 Toronto Ontario, Canada M5T2Z8



\* For Fiscal Year 01/01/2017 to 12/31/2017

\* Warrant Date 01/01/2017

Bill No. Sequence No.

000197 178

Page No.

1 of 1

#### MAKE CHECKS PAYABLE TO:

Betty Jane Horning, Collector Town of Mansfield 7691 Toad Hollow Rd Little Valley, NY 14755 716-938-9360 716-257-9288

#### TO PAY IN PERSON

Monday 9:30AM-3:30PM Thursday 5PM-8PM Saturday 9AM-1PM At Mansfield Town Hall 7691 Toad Hollow Rd

SWIS S/B/L ADDRESS & LEGAL DESCRIPTION & CK DIGIT

46.003-1-21.24 046000 Address: 6605 Plum Creek Rd

Town of: Mansfield Ellicottville Cent School:

NYS Tax & Finance School District Code:

210 - 1 Family Res Roll Sect. 1 **Parcel Dimensions:** 260.00 X 0.00

Account No.

**Bank Code** 

CNTY 21,300,484 **Estimated State Aid:** 243,000

100.00

243,000

TOWN 143,891

L6M 2Z5

PROPERTY TAXPAYER'S BILL OF RIGHTS The Total Assessed Value of this property is:

Cory Jeffrey

Cory Susan 1615 Hertitage Way

Oakville, Ont, Cananda

The Uniform Percentage of Value used to establish assessments in your municipality was: The assessor estimates the Full Market Value of this property as of July 1, 2015 was:

If you feel your assessment is too high, you have the right to seek a reduction in the future. For further information, please talk to your assessor or go to www.cattco.org/real\_property. Please note that the period for filing complaints on the above assessment has passed.

Value Tax Purpose Full Value Estimate Value Exemption Exemption Tax Purpose Full Value Estimate

PROPERTY TAXES			% Change From	Taxable Assessed Value or Units	Rates per \$1000	
Taxing Purpose		Total Tax Levy	Prior Year		or per Unit	Tax Amount
County Tax - 2017		54,596,538	2.2	243,000.00	12.855235	3,123.82
Town Tax - 2017		609,801	10.4	243,000.00	5.099040	1,239.07
Evil Fire Protection T	TOTAL	24,291	0.0	243,000.00	.525293	127.65
If 65 or over, and this is your primary residence, you may be						
eligible for a Sr. Citizen exemption. You must apply by 3/1.						

Property description(s): 03 04 07 Lot 10 Plum Creek N

For more information, call your assessor at 716/307-3959

PENALTY SCHEDULE	Penalty/Interest	<u>Amount</u>	Total Due	
Due By: 01/31/2017	0.00	4,490.54	4,490.54	
02/28/2017	44.91	4,490.54	4,535.45	
03/31/2017	89.81	4,490.54	4,580.35	

TOTAL TAXES DUE

\$4,490.54

Apply For Third Party Notification By: 11/01/2017

#### CHECK BOX [ ] AND RETURN ENTIRE BILL FOR RECEIPT

Bill No. 000197 2017 TOWN & COUNTY TAXES 046000 46.003-1-21.24 RECEIVER'S STUB Mansfield Town of: Pay By: 01/31/2017 **Bank Code** 0.00 4,490.54 4,490.54 School: Ellicottville Cent 02/28/2017 44.91 4,490.54 4,535.45 Property Address: 6605 Plum Creek Rd TOTAL TAXES DUE 4,490.54 03/31/2017 89.81 4,580.35 \$4,490.54

Cory Jeffrey Cory Susan 1615 Hertitage Way Oakville, Ont, Cananda L6M 2Z5



\* For Fiscal Year 01/01/2017 to 12/31/2017

\* Warrant Date 01/01/2017

Bill No. Sequence No.

000198 179

Page No.

1 of 1

MAKE CHECKS PAYABLE TO:

Betty Jane Horning, Collector

716-938-9360 716-257-9288

Town of Mansfield

7691 Toad Hollow Rd

Little Valley, NY 14755

TO PAY IN PERSON

Monday 9:30AM-3:30PM Thursday 5PM-8PM Saturday 9AM-1PM At Mansfield Town Hall 7691 Toad Hollow Rd

Costilow Rev. Liv. Trust Angel 207 Schimwood Ct Getzville, NY 14068

SWIS S/B/L ADDRESS & LEGAL DESCRIPTION & CK DIGIT

46.001-1-3 046000 Address: Kent Rd Town of: Mansfield Ellicottville Cent School:

NYS Tax & Finance School District Code:

33.500

323 - Vacant rural Roll Sect. 1

Parcel Acreage: 33.84 Account No. 0135

**Bank Code** 

CNTY 21,300,484 **Estimated State Aid:** 

TOWN 143,891

PROPERTY TAXPAYER'S BILL OF RIGHTS

The Total Assessed Value of this property is:

For more information, call your assessor at 716/307-3959

The Uniform Percentage of Value used to establish assessments in your municipality was: 100.00 The assessor estimates the Full Market Value of this property as of July 1, 2015 was: 33.500

If you feel your assessment is too high, you have the right to seek a reduction in the future. For further information, please talk to your assessor or go to www.cattco.org/real\_property. Please note that the period for filing complaints on the above assessment has passed.

Value Tax Purpose Full Value Estimate Value Exemption Exemption Tax Purpose Full Value Estimate

PROPERTY T  Taxing Purpos		Total Tax Levy	% Change From <u>Prior Year</u>	Taxable Assessed Value or Units	Rates per \$1000 or per Unit	Tax Amount
County Tax - 20	)17	54,596,538	2.2	33,500.00	12.855235	430.65
Town Tax - 201	7	609,801	10.4	33,500.00	5.099040	170.82
Fire	TOTAL	55,000	1.0	33,500.00	1.249200	41.85
If 65 or over, and this is your primary residence, you may be						
eligible for a Sr. Citizen exemption. You must apply by 3/1						

Ff 1000.00 Property description(s): 23 04 07

PENALTY SCHEDULE	Penalty/Interest	Amount	<b>Total Due</b>
Due By: 01/31/2017	0.00	643.32	643.32
02/28/2017	6.43	643.32	649.75
03/31/2017	12.87	643.32	656.19

TOTAL TAXES DUE

\$643.32

Apply For Third Party Notification By: 11/01/2017

#### CHECK BOX [ ] AND RETURN ENTIRE BILL FOR RECEIPT

Bill No. 000198 2017 TOWN & COUNTY TAXES 046000 RECEIVER'S STUB 46.001-1-3 Mansfield Town of: Pay By: 01/31/2017 **Bank Code** 0.00 643.32 643.32 School: Ellicottville Cent 02/28/2017 6.43 643.32 649.75 Property Address: Kent Rd TOTAL TAXES DUE 03/31/2017 12.87 643.32 656.19 \$643.32

Costilow Rev. Liv. Trust Angel 207 Schimwood Ct Getzville, NY 14068



\* For Fiscal Year 01/01/2017 to 12/31/2017

\* Warrant Date 01/01/2017

Bill No. Sequence No.

000199 180

Page No. 1 of 1

MAKE CHECKS PAYABLE TO:

Betty Jane Horning, Collector Town of Mansfield 7691 Toad Hollow Rd Little Valley, NY 14755 716-938-9360 716-257-9288

TO PAY IN PERSON

Monday 9:30AM-3:30PM Thursday 5PM-8PM Saturday 9AM-1PM At Mansfield Town Hall 7691 Toad Hollow Rd

SWIS S/B/L ADDRESS & LEGAL DESCRIPTION & CK DIGIT

45.001-2-3.3 046000

Address: 7384 Jersey Hollow Rd

Town of: Mansfield Catt-LV Central School:

NYS Tax & Finance School District Code:

106,500

100.00

106,500

210 - 1 Family Res Roll Sect. 1

Parcel Acreage: 12.85 Account No.

**Estimated State Aid:** 

**Bank Code** 

CNTY 21,300,484

TOWN 143,891

PROPERTY TAXPAYER'S BILL OF RIGHTS

The Total Assessed Value of this property is:

The Uniform Percentage of Value used to establish assessments in your municipality was:

Couhig Clinton C

Couhig Lorraine 7384 Jersey Hollow Rd

Little Valley, NY 14755

The assessor estimates the Full Market Value of this property as of July 1, 2015 was:

If you feel your assessment is too high, you have the right to seek a reduction in the future. For further information, please talk to your assessor or go to www.cattco.org/real\_property. Please note that the period for filing complaints on the above assessment has passed.

For more information, call your assessor at 716/307-3959

Value Tax Purpose Full Value Estimate Value Exemption Exemption Tax Purpose Full Value Estimate Vet C/t 3,800 COUNTY/TOWN 3,800

PROPERTY TAXES Taxing Purpose	<u>S</u>	Total Tax Levy	% Change From <u>Prior Year</u>	Taxable Assessed Value or Units	Rates per \$1000 or per Unit	Tax Amount
County Tax - 2017		54,596,538	2.2	102,700.00	12.855235	1,320.23
Town Tax - 2017		609,801	10.4	102,700.00	5.099040	523.67
Fire	TOTAL	55,000	1.0	106,500.00	1.249200	133.04
If 65 or over, and this is your primary residence, you may be						
eligible for a Sr. Citizen exemption. You must apply by 3/1.						

Property description(s): 62 04 07

Penalty/Interest	<u>Amount</u>	Total Due
0.00	1,976.94	1,976.94
19.77	1,976.94	1,996.71
39.54	1,976.94	2,016.48
	<b>0.00</b> 19.77	<b>0.00 1,976.94</b> 19.77 1,976.94

TOTAL TAXES DUE

\$1,976.94

Apply For Third Party Notification By: 11/01/2017

## CHECK BOX [ ] AND RETURN ENTIRE BILL FOR RECEIPT

Bill No. 000199 2017 TOWN & COUNTY TAXES 046000 45.001-2-3.3 RECEIVER'S STUB Mansfield Town of: Pay By: 01/31/2017 **Bank Code** 0.00 1,976,94 1.976.94 School: Catt-LV Central 02/28/2017 19.77 1,976.94 1,996.71 Property Address: TOTAL TAXES DUE 7384 Jersey Hollow Rd 03/31/2017 39.54 1,976.94 2,016.48 \$1,976.94

Couhig Clinton C Couhig Lorraine 7384 Jersey Hollow Rd Little Valley, NY 14755



\* For Fiscal Year 01/01/2017 to 12/31/2017

\* Warrant Date 01/01/2017

Bill No. Sequence No.

000200 181

Page No.

1 of 1

#### MAKE CHECKS PAYABLE TO:

Betty Jane Horning, Collector Town of Mansfield 7691 Toad Hollow Rd Little Valley, NY 14755 716-938-9360 716-257-9288

#### TO PAY IN PERSON

Monday 9:30AM-3:30PM Thursday 5PM-8PM Saturday 9AM-1PM At Mansfield Town Hall 7691 Toad Hollow Rd

Country Property Partnership 7500 Shawnee Rd N. Tonawanda, NY 14120

## SWIS S/B/L ADDRESS & LEGAL DESCRIPTION & CK DIGIT

45.001-2-30 046000 Address: 7019 W Hill Rd Town of: Mansfield Catt-LV Central School:

NYS Tax & Finance School District Code:

78,000

100.00

78,000

260 - Seasonal res Roll Sect. 1

49.25

Parcel Acreage: Account No.

**Bank Code** 

**Estimated State Aid:** 

CNTY 21,300,484

TOWN 143,891

PROPERTY TAXPAYER'S BILL OF RIGHTS

The Total Assessed Value of this property is:

For more information, call your assessor at 716/307-3959

The Uniform Percentage of Value used to establish assessments in your municipality was: The assessor estimates the Full Market Value of this property as of July 1, 2015 was:

If you feel your assessment is too high, you have the right to seek a reduction in the future. For further information, please talk to your assessor or go to www.cattco.org/real\_property. Please note that the period for filing complaints

on the above assessment has passed. Value Tax Purpose Full Value Estimate Exemption

Value Exemption Tax Purpose Full Value Estimate

PROPERTY TAXES <u>Taxing Purpose</u>	Total Tax Levy	% Change From <u>Prior Year</u>	<b>Taxable Assessed Value or Units</b>	Rates per \$1000 or per Unit	Tax Amount
County Tax - 2017	54,596,538	2.2	78,000.00	12.855235	1,002.71
Town Tax - 2017	609,801	10.4	78,000.00	5.099040	397.73
L.v. Fire Protection TOTAL	21,500	0.0	78,000.00	.696210	54.30
If 65 or over, and this is your primary residence, you may be					
eligible for a Sr. Citizen exemption	You must apply by 3/1.				

Property description(s): 69 04 07

Penalty/Interest	Amount	<u> 1 otal Due</u>
0.00	1,454.74	1,454.74
14.55	1,454.74	1,469.29
29.09	1,454.74	1,483.83
	<b>0.00</b> 14.55	0.00         1,454.74           14.55         1,454.74

TOTAL TAXES DUE

\$1,454.74

Apply For Third Party Notification By: 11/01/2017

### CHECK BOX [ ] AND RETURN ENTIRE BILL FOR RECEIPT

Bill No. 000200 2017 TOWN & COUNTY TAXES 046000 RECEIVER'S STUB 45.001-2-30 Mansfield Town of: Pay By: 01/31/2017 **Bank Code** 0.00 1.454.74 1,454,74 School: Catt-LV Central 02/28/2017 14.55 1,454.74 1,469.29 Property Address: 7019 W Hill Rd TOTAL TAXES DUE 1,454.74 03/31/2017 29.09 1,483.83 \$1,454.74

Country Property Partnership 7500 Shawnee Rd N. Tonawanda, NY 14120



\* For Fiscal Year 01/01/2017 to 12/31/2017

\* Warrant Date 01/01/2017

Bill No. Sequence No.

000201

Page No.

182 1 of 1

## MAKE CHECKS PAYABLE TO:

Betty Jane Horning, Collector Town of Mansfield 7691 Toad Hollow Rd Little Valley, NY 14755 716-938-9360 716-257-9288

#### TO PAY IN PERSON

Monday 9:30AM-3:30PM Thursday 5PM-8PM Saturday 9AM-1PM At Mansfield Town Hall 7691 Toad Hollow Rd

## SWIS S/B/L ADDRESS & LEGAL DESCRIPTION & CK DIGIT

54.002-1-6.4 046000 Address: 8132 Crandall Rd Town of: Mansfield Catt-LV Central School:

NYS Tax & Finance School District Code:

172,800

210 - 1 Family Res Roll Sect. 1

Parcel Acreage: 3.00

Account No.

**Estimated State Aid:** 

**Bank Code** 

CNTY 21,300,484

TOWN 143,891

## PROPERTY TAXPAYER'S BILL OF RIGHTS

Coustenis Alexander S

Salamanca, NY 14779

Coustenis Kelly M 835 Front Ave

The Total Assessed Value of this property is:

For more information, call your assessor at 716/307-3959

The Uniform Percentage of Value used to establish assessments in your municipality was:

100.00 The assessor estimates the Full Market Value of this property as of July 1, 2015 was: 172,800

If you feel your assessment is too high, you have the right to seek a reduction in the future. For further information, please talk to your assessor or go to www.cattco.org/real\_property. Please note that the period for filing complaints on the above assessment has passed.

Value Tax Purpose Full Value Estimate Value Exemption Exemption Tax Purpose Full Value Estimate

PROPERTY TAXES <u>Taxing Purpose</u>	Total Tax Levy	% Change From <u>Prior Year</u>	<b>Taxable Assessed Value or Units</b>	Rates per \$1000 or per Unit	Tax Amount
County Tax - 2017	54,596,538	2.2	172,800.00	12.855235	2,221.38
Town Tax - 2017	609,801	10.4	172,800.00	5.099040	881.11
L.v. Fire Protection TOTAL	21,500	0.0	172,800.00	.696210	120.31
If 65 or over, and this is your prim	ary residence, you may be				
eligible for a Sr. Citizen exemption	n. You must apply by 3/1.				

PENALTY SCHEDULE	Penalty/Interest	<b>Amount</b>	Total Due	TOTAL TAXES DUE
Due By: 01/31/2017	0.00	3,222.80	3,222.80	IUIAL IAXES DUE
02/28/2017	32.23	3,222.80	3,255.03	
03/31/2017	64.46	3 222 80	3 287 26	

\$3,222.80

000201

\$3,222.80

046000 54.002-1-6.4

TOTAL TAXES DUE

Bill No.

**Bank Code** 

Apply For Third Party Notification By: 11/01/2017

#### CHECK BOX [ ] AND RETURN ENTIRE BILL FOR RECEIPT

2017 TOWN & COUNTY TAXES RECEIVER'S STUB Mansfield Town of: Pay By: 01/31/2017 School: Catt-LV Central Property Address: 8132 Crandall Rd

0.00 3,222,80 3,222.80 02/28/2017 32.23 3,222.80 3,255.03 64.46 3,222.80 3,287.26 03/31/2017

Coustenis Alexander S Coustenis Kelly M 835 Front Ave Salamanca, NY 14779



\* For Fiscal Year 01/01/2017 to 12/31/2017

\* Warrant Date 01/01/2017

Bill No. Sequence No.

000202 183 1 of 1

Page No.

#### MAKE CHECKS PAYABLE TO: TO PAY IN PERSON

Betty Jane Horning, Collector Town of Mansfield 7691 Toad Hollow Rd Little Valley, NY 14755 716-938-9360 716-257-9288 Monday 9:30AM-3:30PM Thursday 5PM-8PM Saturday 9AM-1PM At Mansfield Town Hall 7691 Toad Hollow Rd

Covington Thomas J Covington Suzanne P 14 Nye Hill Rd East Aurora, NY 14052 SWIS S/B/L ADDRESS & LEGAL DESCRIPTION & CK DIGIT

046000 45.003-1-8

Address: 7088 Toad Hollow Rd

**Town of:** Mansfield **School:** Catt-LV Central

NYS Tax & Finance School District Code:

132,500

240 - Rural res Roll Sect. 1

Parcel Acreage: 63.15 Account No. 0330

Donk Code

Bank Code

**Estimated State Aid:** CNTY 21,300,484

TOWN 143,891

PROPERTY TAXPAYER'S BILL OF RIGHTS
The Total Assessed Value of this property is:

The Total Assessed Value of this property is:

The **Uniform Percentage of Value** used to establish assessments in your municipality was: 100.00

The assessor estimates the **Full Market Value** of this property **as of July 1, 2015 was:** 132,500

If you feel your assessment is too high, you have the right to seek a reduction in the future. For further information, please talk to your assessor or go to www.cattco.org/real\_property. Please note that the period for filing complaints on the above assessment has passed.

Exemption Value Tax Purpose Full Value Estimate Exemption Value Tax Purpose Full Value Estimate

PROPERTY TAXE	<u>S</u>		% Change From	Taxable Assessed Value or Units	Rates per \$1000	
<b>Taxing Purpose</b>		Total Tax Levy	Prior Year		or per Unit	Tax Amount
County Tax - 2017		54,596,538	2.2	132,500.00	12.855235	1,703.32
Town Tax - 2017		609,801	10.4	132,500.00	5.099040	675.62
Fire	TOTAL	55,000	1.0	132,500.00	1.249200	165.52
If 65 or over, and this is your primary residence, you may be						
eligible for a Sr. Citi	zen exemption.	You must apply by 3/1.				

Property description(s): 44/45/52/53 04 07

For more information, call your assessor at 716/307-3959

PENALTY SCHEDULE	Penaity/Interest	<u>Amount</u>	Total Due
Due By: 01/31/2017	0.00	2,544.46	2,544.46
02/28/2017	25.44	2,544.46	2,569.90
03/31/2017	50.89	2,544.46	2,595.35

TOTAL TAXES DUE

\$2,544.46

Apply For Third Party Notification By: 11/01/2017

Taxes paid by \_\_\_\_\_CA CF

### CHECK BOX [ ] AND RETURN ENTIRE BILL FOR RECEIPT

Bill No. 000202 2017 TOWN & COUNTY TAXES 046000 RECEIVER'S STUB 45.003-1-8 Mansfield Town of: Pay By: 01/31/2017 **Bank Code** 0.00 2,544,46 2,544,46 School: Catt-LV Central 02/28/2017 25.44 2,544.46 2,569.90 Property Address: 7088 Toad Hollow Rd TOTAL TAXES DUE 03/31/2017 50.89 2,544.46 2,595.35 \$2,544.46

Covington Thomas J Covington Suzanne P 14 Nye Hill Rd East Aurora, NY 14052



\* For Fiscal Year 01/01/2017 to 12/31/2017

\* Warrant Date 01/01/2017

Bill No. Sequence No.

000203 184

Page No. 1 of 1

## MAKE CHECKS PAYABLE TO:

Betty Jane Horning, Collector Town of Mansfield 7691 Toad Hollow Rd Little Valley, NY 14755 716-938-9360 716-257-9288

#### TO PAY IN PERSON

Monday 9:30AM-3:30PM Thursday 5PM-8PM Saturday 9AM-1PM At Mansfield Town Hall 7691 Toad Hollow Rd

## SWIS S/B/L ADDRESS & LEGAL DESCRIPTION & CK DIGIT

54.002-1-29 046000

Address: 8010 Dublin Hollow Rd

Town of: Mansfield Catt-LV Central School:

NYS Tax & Finance School District Code:

210 - 1 Family Res Roll Sect. 1 **Parcel Dimensions:** 

Account No.

171.14 X 118.42

**Bank Code** 

CNTY 21,300,484 **Estimated State Aid:** 41,900

TOWN 143,891

PROPERTY TAXPAYER'S BILL OF RIGHTS

Crawford Richard L

Salamanca, NY 14779

Crawford Randy T 8010 Dublin Rď

The Total Assessed Value of this property is:

The Uniform Percentage of Value used to establish assessments in your municipality was: 100.00 The assessor estimates the Full Market Value of this property as of July 1, 2015 was: 41,900

If you feel your assessment is too high, you have the right to seek a reduction in the future. For further information, please talk to your assessor or go to www.cattco.org/real\_property. Please note that the period for filing complaints

on the above assessment has passed.

For more information, call your assessor at 716/307-3959

Value Tax Purpose Full Value Estimate Value Exemption Exemption Tax Purpose Full Value Estimate

PROPERTY TAXES <u>Taxing Purpose</u>	Total Tax Levy	% Change From <u>Prior Year</u>	Taxable Assessed Value or Units	Rates per \$1000 or per Unit	Tax Amount	
County Tax - 2017	54,596,538	2.2	41,900.00	12.855235	538.63	
Town Tax - 2017	609,801	10.4	41,900.00	5.099040	213.65	
L.v. Fire Protection TOTAL	L 21,500	0.0	41,900.00	.696210	29.17	
If 65 or over, and this is your p	orimary residence, you may be					
eligible for a Sr. Citizen exemption. You must apply by 3/1.						

Property description(s): 33 04 07

PENALTY SCHEDULE	Penalty/Interest	<u>Amount</u>	Total Due
Due By: 01/31/2017	0.00	781.45	781.45
02/28/2017	7.81	781.45	789.26
03/31/2017	15.63	781.45	797.08

TOTAL TAXES DUE

\$781.45

Apply For Third Party Notification By: 11/01/2017

### CHECK BOX [ ] AND RETURN ENTIRE BILL FOR RECEIPT

Bill No. 000203 2017 TOWN & COUNTY TAXES 046000 RECEIVER'S STUB 54.002-1-29 Mansfield Town of: Pay By: 01/31/2017 **Bank Code** 0.00 781.45 781.45 School: Catt-LV Central 02/28/2017 7.81 781.45 789.26 Property Address: 8010 Dublin Hollow Rd TOTAL TAXES DUE 03/31/2017 781.45 797.08 15.63 \$781.45

Crawford Richard L Crawford Randy T 8010 Dublin Rd Salamanca, NY 14779



\* For Fiscal Year 01/01/2017 to 12/31/2017

\* Warrant Date 01/01/2017

Bill No. Sequence No.

Page No.

#### MAKE CHECKS PAYABLE TO:

Betty Jane Horning, Collector Town of Mansfield 7691 Toad Hollow Rd Little Valley, NY 14755 716-938-9360 716-257-9288

#### TO PAY IN PERSON

Monday 9:30AM-3:30PM Thursday 5PM-8PM Saturday 9AM-1PM At Mansfield Town Hall 7691 Toad Hollow Rd

SWIS S/B/L ADDRESS & LEGAL DESCRIPTION & CK DIGIT

36.003-2-15 046000

Address: 7693 Jersey Hollow Rd

Town of: Mansfield Catt-LV Central School:

NYS Tax & Finance School District Code:

55,000

100.00

55,000

210 - 1 Family Res Roll Sect. 1 **Parcel Dimensions:** 90.00 X 60.00

Account No.

**Bank Code** 

**Estimated State Aid:** 

CNTY 21,300,484

TOWN 143,891

PROPERTY TAXPAYER'S BILL OF RIGHTS

Criss Alta E

7693 Jersey Hollow Rd Little Valley, NY 14755

The Total Assessed Value of this property is:

For more information, call your assessor at 716/307-3959

The Uniform Percentage of Value used to establish assessments in your municipality was:

The assessor estimates the Full Market Value of this property as of July 1, 2015 was:

If you feel your assessment is too high, you have the right to seek a reduction in the future. For further information, please talk to your assessor or go to www.cattco.org/real\_property. Please note that the period for filing complaints on the above assessment has passed.

Value Tax Purpose Full Value Estimate Value Exemption Exemption Tax Purpose Full Value Estimate

PROPERTY TAXE	<u>S</u>		% Change From	Taxable Assessed Value or Units	Rates per \$1000	
Taxing Purpose		Total Tax Levy	Prior Year	Tunus Tabbesseu Vuide 62 Cinus	or per Unit	Tax Amount
County Tax - 2017		54,596,538	2.2	55,000.00	12.855235	707.04
Town Tax - 2017		609,801	10.4	55,000.00	5.099040	280.45
Fire	TOTAL	55,000	1.0	55,000.00	1.249200	68.71
If 65 or over, and this is your primary residence, you may be						
eligible for a Sr. Citiz	zen exemption.	You must apply by 3/1.				

Property description(s): 63 04 07

Penalty/Interest	<u>Amount</u>	Total Due
0.00	1,056.20	1,056.20
10.56	1,056.20	1,066.76
21.12	1,056.20	1,077.32
	<b>0.00</b> 10.56	0.00 1,056.20 10.56 1,056.20

TOTAL TAXES DUE

\$1,056.20

Apply For Third Party Notification By: 11/01/2017

### CHECK BOX [ ] AND RETURN ENTIRE BILL FOR RECEIPT

Bill No. 000204 2017 TOWN & COUNTY TAXES 046000 RECEIVER'S STUB 36.003-2-15 Mansfield Town of: Pay By: 01/31/2017 **Bank Code** 0.00 1.056.20 1.056.20 School: Catt-LV Central 02/28/2017 10.56 1,056.20 1,066.76 Property Address: TOTAL TAXES DUE 7693 Jersey Hollow Rd 03/31/2017 21.12 1,056.20 1,077.32 \$1,056.20

Criss Alta E 7693 Jersey Hollow Rd Little Valley, NY 14755



\* For Fiscal Year 01/01/2017 to 12/31/2017

\* Warrant Date 01/01/2017

Bill No. Sequence No.

Page No.

000205

186 1 of 1

### MAKE CHECKS PAYABLE TO:

Betty Jane Horning, Collector Town of Mansfield 7691 Toad Hollow Rd Little Valley, NY 14755 716-938-9360 716-257-9288

#### TO PAY IN PERSON

Monday 9:30AM-3:30PM Thursday 5PM-8PM Saturday 9AM-1PM At Mansfield Town Hall 7691 Toad Hollow Rd

Crites Wendy B

## SWIS S/B/L ADDRESS & LEGAL DESCRIPTION & CK DIGIT

54.002-1-3.3 046000

Address: 6456 California Hill Rd

Town of: Mansfield Catt-LV Central School:

NYS Tax & Finance School District Code:

260 - Seasonal res Roll Sect. 1

Parcel Acreage: 4.84

Account No.

**Bank Code** 

CNTY 21,300,484 **Estimated State Aid:** 

136,300

TOWN 143,891

PROPERTY TAXPAYER'S BILL OF RIGHTS

28521 W Oviatt Rd Bay Village, OH 44140

The Total Assessed Value of this property is:

For more information, call your assessor at 716/307-3959

The Uniform Percentage of Value used to establish assessments in your municipality was: 100.00 The assessor estimates the Full Market Value of this property as of July 1, 2015 was: 136,300

If you feel your assessment is too high, you have the right to seek a reduction in the future. For further information, please talk to your assessor or go to www.cattco.org/real\_property. Please note that the period for filing complaints on the above assessment has passed.

Value Tax Purpose Full Value Estimate Value Exemption Exemption Tax Purpose Full Value Estimate

PROPERTY TAXE Taxing Purpose	E <u>S</u>	Total Tax Levy	% Change From <u>Prior Year</u>	Taxable Assessed Value or Units	Rates per \$1000 or per Unit	Tax Amount
County Tax - 2017		54,596,538	2.2	136,300.00	12.855235	1,752.17
Town Tax - 2017		609,801	10.4	136,300.00	5.099040	695.00
Fire	TOTAL	55,000	1.0	136,300.00	1.249200	170.27
If 65 or over, and thi	is is your prima	ry residence, you may be				
eligible for a Sr. Citi	zen exemption.	You must apply by 3/1.				

Property description(s): 34 04 07

Penaity/Interest	Amount	<u> 1 otai Due</u>
0.00	2,617.44	2,617.44
26.17	2,617.44	2,643.61
52.35	2,617.44	2,669.79
	<b>0.00</b> 26.17	0.00         2,617.44           26.17         2,617.44

TOTAL TAXES DUE

\$2,617.44

Apply For Third Party Notification By: 11/01/2017

### CHECK BOX [ ] AND RETURN ENTIRE BILL FOR RECEIPT

Bill No. 000205 2017 TOWN & COUNTY TAXES 046000 54.002-1-3.3 RECEIVER'S STUB Mansfield Town of: Pay By: 01/31/2017 **Bank Code** 0.00 2,617,44 2,617,44 School: Catt-LV Central 02/28/2017 26.17 2,617.44 2,643.61 Property Address: 6456 California Hill Rd TOTAL TAXES DUE 2,617.44 2,669.79 03/31/2017 52.35 \$2,617.44

Crites Wendy B 28521 W Oviatt Rd Bay Village, OH 44140



\* For Fiscal Year 01/01/2017 to 12/31/2017

\* Warrant Date 01/01/2017

Bill No. Sequence No.

000206 187

Page No. 1 of 1

## MAKE CHECKS PAYABLE TO:

Betty Jane Horning, Collector Town of Mansfield 7691 Toad Hollow Rd Little Valley, NY 14755 716-938-9360 716-257-9288

#### TO PAY IN PERSON

Monday 9:30AM-3:30PM Thursday 5PM-8PM Saturday 9AM-1PM At Mansfield Town Hall 7691 Toad Hollow Rd

## SWIS S/B/L ADDRESS & LEGAL DESCRIPTION & CK DIGIT

54.002-1-7.6 046000

Address: 6300 Bedient Hill Rd

Town of: Mansfield Catt-LV Central School:

NYS Tax & Finance School District Code:

312 - Vac w/imprv Roll Sect. 1

17.85

Parcel Acreage:

Account No.

**Bank Code** 

CNTY 21,300,484 **Estimated State Aid:** 

40,000

100.00

40,000

TOWN 143,891

PROPERTY TAXPAYER'S BILL OF RIGHTS

Croce Anthony

640 Columbus Pkwy Buffalo, NY 14213

The Total Assessed Value of this property is:

For more information, call your assessor at 716/307-3959

The Uniform Percentage of Value used to establish assessments in your municipality was:

The assessor estimates the Full Market Value of this property as of July 1, 2015 was:

If you feel your assessment is too high, you have the right to seek a reduction in the future. For further information, please talk to your assessor or go to www.cattco.org/real\_property. Please note that the period for filing complaints on the above assessment has passed.

Value Tax Purpose Full Value Estimate Value Exemption Exemption Tax Purpose Full Value Estimate

PROPERTY TAXES  Taxing Purpose	<u>Total Tax Levy</u>	% Change From <u>Prior Year</u>	Taxable Assessed Value or Units	Rates per \$1000 or per Unit	Tax Amount	
County Tax - 2017	54,596,538	2.2	40,000.00	12.855235	514.21	
Town Tax - 2017	609,801	10.4	40,000.00	5.099040	203.96	
L.v. Fire Protection TO	TAL 21,500	0.0	40,000.00	.696210	27.85	
If 65 or over, and this is your primary residence, you may be						
eligible for a Sr. Citizen ex	emption You must apply by 3/1					

Property description(s): 42 04 07

864/1120

PENALTY SCHEDULE	Penalty/Interest	Amount	Total Due
Due By: 01/31/2017	0.00	746.02	746.02
02/28/2017	7.46	746.02	753.48
03/31/2017	14.92	746.02	760.94

TOTAL TAXES DUE

14.92

\$746.02

000206

\$746.02

Apply For Third Party Notification By: 11/01/2017

760.94

### CHECK BOX [ ] AND RETURN ENTIRE BILL FOR RECEIPT

Bill No. 2017 TOWN & COUNTY TAXES 046000 54.002-1-7.6 RECEIVER'S STUB Mansfield Town of: Pay By: 01/31/2017 **Bank Code** 0.00 746.02 746.02 School: Catt-LV Central 02/28/2017 7.46 746.02 753.48 Property Address: 6300 Bedient Hill Rd TOTAL TAXES DUE

03/31/2017

Croce Anthony 640 Columbus Pkwy Buffalo, NY 14213

746.02

\* For Fiscal Year 01/01/2017 to 12/31/2017

\* Warrant Date 01/01/2017

Bill No. Sequence No.

Page No.

000207 188

1 of 1

#### MAKE CHECKS PAYABLE TO:

Betty Jane Horning, Collector Town of Mansfield 7691 Toad Hollow Rd Little Valley, NY 14755 716-938-9360 716-257-9288

#### TO PAY IN PERSON

Monday 9:30AM-3:30PM Thursday 5PM-8PM Saturday 9AM-1PM At Mansfield Town Hall 7691 Toad Hollow Rd

## SWIS S/B/L ADDRESS & LEGAL DESCRIPTION & CK DIGIT

54.002-1-7.7 046000 Address: Bedient Hill Rd Town of: Mansfield Catt-LV Central School:

NYS Tax & Finance School District Code:

20,200

100.00

20,200

322 - Rural vac>10 Roll Sect. 1

Parcel Acreage: 17.80

Account No.

**Estimated State Aid:** 

**Bank Code** 

CNTY 21,300,484

TOWN 143,891

PROPERTY TAXPAYER'S BILL OF RIGHTS

Croce Anthony

640 Columbus Pkwy Buffalo, NY 14213

The Total Assessed Value of this property is:

The Uniform Percentage of Value used to establish assessments in your municipality was: The assessor estimates the Full Market Value of this property as of July 1, 2015 was:

If you feel your assessment is too high, you have the right to seek a reduction in the future. For further information, please talk to your assessor or go to www.cattco.org/real\_property. Please note that the period for filing complaints

on the above assessment has passed.

For more information, call your assessor at 716/307-3959

Value Tax Purpose Full Value Estimate Value Exemption Exemption Tax Purpose Full Value Estimate

PROPERTY TAXES			% Change From	Taxable Assessed Value or Units	Rates per \$1000		
Taxing Purpose		Total Tax Levy	Prior Year	Tulium 12 125505500 Vulue 02 Claus	or per Unit	Tax Amount	
County Tax - 2017		54,596,538	2.2	20,200.00	12.855235	259.68	
Town Tax - 2017		609,801	10.4	20,200.00	5.099040	103.00	
L.v. Fire Protection	TOTAL	21,500	0.0	20,200.00	.696210	14.06	
If 65 or over, and this is your primary residence, you may be							
eligible for a Sr. Citizen exemption. You must apply by 3/1.							

Property description(s): 42 04 07

Also 864/1120

PENALTY SCHEDULE	Penalty/Interest	<u>Amount</u>	Total Due
Due By: 01/31/2017	0.00	376.74	376.74
02/28/2017	3.77	376.74	380.51
03/31/2017	7.53	376.74	384.27

TOTAL TAXES DUE

\$376.74

Apply For Third Party Notification By: 11/01/2017

### CHECK BOX [ ] AND RETURN ENTIRE BILL FOR RECEIPT

Bill No. 000207 2017 TOWN & COUNTY TAXES 046000 54.002-1-7.7 RECEIVER'S STUB Mansfield Town of: Pay By: 01/31/2017 **Bank Code** 0.00 376.74 376.74 School: Catt-LV Central 02/28/2017 3.77 376.74 380.51 Property Address: Bedient Hill Rd TOTAL TAXES DUE 03/31/2017 7.53 376.74 384.27 \$376.74

Croce Anthony 640 Columbus Pkwy Buffalo, NY 14213



\* For Fiscal Year 01/01/2017 to 12/31/2017

\* Warrant Date 01/01/2017

Bill No. Sequence No.

000208 189

Page No.

1 of 1

### MAKE CHECKS PAYABLE TO:

Betty Jane Horning, Collector Town of Mansfield 7691 Toad Hollow Rd Little Valley, NY 14755 716-938-9360 716-257-9288

#### TO PAY IN PERSON

Monday 9:30AM-3:30PM Thursday 5PM-8PM Saturday 9AM-1PM At Mansfield Town Hall 7691 Toad Hollow Rd

Cross Nichole Ann Ratzel 7140 Jersey Hollow Rd Little Valley, NY 14755

## SWIS S/B/L ADDRESS & LEGAL DESCRIPTION & CK DIGIT

45.001-2-21.4 046000

Address: 7140 Jersey Hollow Rd

Town of: Mansfield Catt-LV Central School:

NYS Tax & Finance School District Code:

61.500

100.00

61.500

270 - Mfg housing Roll Sect. 1

Parcel Acreage: Account No.

**Bank Code** 

CNTY 21,300,484 **Estimated State Aid:** 

7.50

TOWN 143,891

PROPERTY TAXPAYER'S BILL OF RIGHTS

The Total Assessed Value of this property is:

The Uniform Percentage of Value used to establish assessments in your municipality was: The assessor estimates the Full Market Value of this property as of July 1, 2015 was:

If you feel your assessment is too high, you have the right to seek a reduction in the future. For further information, please talk to your assessor or go to www.cattco.org/real\_property. Please note that the period for filing complaints

on the above assessment has passed. Value Tax Purpose Exemption

Exemption	Value	Tax Purpose	Full Value Estimate	<u>Exemption</u>	Value	Tax Purpose	Full Value Estimate

PROPERTY TAXES  Taxing Purpose	Total Tax Levy	% Change From <u>Prior Year</u>	<b>Taxable Assessed Value or Units</b>	Rates per \$1000 or per Unit	Tax Amount	
County Tax - 2017	54,596,538	2.2	61,500.00	12.855235	790.60	
Town Tax - 2017	609,801	10.4	61,500.00	5.099040	313.59	
School Relevy					504.69	
Fire TO	OTAL 55,000	1.0	61,500.00	1.249200	76.83	
If 65 or over, and this is your primary residence, you may be						
eligible for a Sr. Citizen e	xemption. You must apply by 3	/1.				

For more information, call your assessor at 716/307-3959 Taxes from one or more prior levies remain due and owing. For payment information contact the County Treasurers

Office at 716/701-3296 or 716/938-2290.

CONTINUED FAILURE TO PAY ALL OF THE TAXES LEVIED AGAINST THE

PROPERTY WILL RESULT IN THE LOSS OF YOUR PROPERTY.

Property description(s): 61	04	07	Ff 1140 00

Penaity/Interest	Amount	Total Due
0.00	1,685.71	1,685.71
16.86	1,685.71	1,702.57
33.71	1,685.71	1,719.42
	<b>0.00</b> 16.86	16.86 1,685.71

TOTAL TAXES DUE

\$1,685.71

Apply For Third Party Notification By: 11/01/2017

#### CHECK BOX [ ] AND RETURN ENTIRE BILL FOR RECEIPT

2017 TOWN & COUNTY TAXES 046000 45.001-2-21.4 RECEIVER'S STUB Mansfield Town of: Pay By: 01/31/2017 **Bank Code** 0.00 1.685.71 1.685.71 School: Catt-LV Central 02/28/2017 16.86 1,685.71 1,702.57 Property Address: 7140 Jersey Hollow Rd

Cross Nichole Ann Ratzel 7140 Jersey Hollow Rd Little Valley, NY 14755

1,685.71 1,719.42 03/31/2017 33.71

TOTAL TAXES DUE

000208

\$1,685.71 \*\* Prior Taxes Due \*\*

Bill No.



\* For Fiscal Year 01/01/2017 to 12/31/2017

\* Warrant Date 01/01/2017

Bill No. Sequence No.

000209 190

Page No. 1 of 1

### MAKE CHECKS PAYABLE TO:

Betty Jane Horning, Collector Town of Mansfield 7691 Toad Hollow Rd Little Valley, NY 14755 716-938-9360 716-257-9288

#### TO PAY IN PERSON

Monday 9:30AM-3:30PM Thursday 5PM-8PM Saturday 9AM-1PM At Mansfield Town Hall 7691 Toad Hollow Rd

SWIS S/B/L ADDRESS & LEGAL DESCRIPTION & CK DIGIT

45.001-2-20.1 046000 Address: Jersey Hollow Rd Town of: Mansfield

NYS Tax & Finance School District Code:

Catt-LV Central

105 - Vac farmland Roll Sect. 1 Parcel Acreage: 13.94

Account No.

**Bank Code** 

School:

CNTY 21,300,484 **Estimated State Aid:** 15.800

TOWN 143,891

PROPERTY TAXPAYER'S BILL OF RIGHTS

Cross Sue M

7159 Jersey Hollow Rd Little Valley, NY 14755

The Total Assessed Value of this property is:

The Uniform Percentage of Value used to establish assessments in your municipality was: 100.00 The assessor estimates the Full Market Value of this property as of July 1, 2015 was: 15.800

If you feel your assessment is too high, you have the right to seek a reduction in the future. For further information, please talk to your assessor or go to www.cattco.org/real\_property. Please note that the period for filing complaints

on the above assessment has passed.

For more information, call your assessor at 716/307-3959

Value Tax Purpose Full Value Estimate Value Exemption Exemption Tax Purpose Full Value Estimate

PROPERTY TAXE	<u>S</u>		% Change From	Taxable Assessed Value or Units	Rates per \$1000	
<b>Taxing Purpose</b>		Total Tax Levy	Prior Year	Tunus Tabbesseu Vuide 62 Cinus	or per Unit	Tax Amount
County Tax - 2017		54,596,538	2.2	15,800.00	12.855235	203.11
Town Tax - 2017		609,801	10.4	15,800.00	5.099040	80.56
Fire	TOTAL	55,000	1.0	15,800.00	1.249200	19.74
If 65 or over, and this is your primary residence, you may be						
eligible for a Sr. Citiz	zen exemption.	You must apply by 3/1.				

Property description(s): 61 04 07

Penaity/Interest	<u>Amount</u>	<u> 1 otai Due</u>
0.00	303.41	303.41
3.03	303.41	306.44
6.07	303.41	309.48
	<b>0.00</b> 3.03	0.00     303.41       3.03     303.41

TOTAL TAXES DUE

\$303.41

Apply For Third Party Notification By: 11/01/2017

### CHECK BOX [ ] AND RETURN ENTIRE BILL FOR RECEIPT

Bill No. 000209 2017 TOWN & COUNTY TAXES 046000 45.001-2-20.1 RECEIVER'S STUB Mansfield Town of: Pay By: 01/31/2017 **Bank Code** 0.00 303.41 303.41 School: Catt-LV Central 02/28/2017 3.03 303.41 306.44 Property Address: TOTAL TAXES DUE Jersey Hollow Rd 03/31/2017 303.41 309.48 6.07 \$303.41

Cross Sue M 7159 Jersey Hollow Rd Little Valley, NY 14755



\* For Fiscal Year 01/01/2017 to 12/31/2017

\* Warrant Date 01/01/2017

Bill No. Sequence No.

000210 191 1 of 1

Page No.

## MAKE CHECKS PAYABLE TO:

Betty Jane Horning, Collector Town of Mansfield 7691 Toad Hollow Rd Little Valley, NY 14755 716-938-9360 716-257-9288

#### TO PAY IN PERSON

Monday 9:30AM-3:30PM Thursday 5PM-8PM Saturday 9AM-1PM At Mansfield Town Hall 7691 Toad Hollow Rd

# SWIS S/B/L ADDRESS & LEGAL DESCRIPTION & CK DIGIT

046000 45.001-2-22

Address: 7159 Jersey Hollow Rd

Town of: Mansfield School: Catt-LV Central

NYS Tax & Finance School District Code:

240 - Rural res Roll Sect. 1

Parcel Acreage: 24.50 Account No. 0095

Bank Code

**Estimated State Aid:** CNTY 21,300,484

141.800

100.00

141.800

TOWN 143,891

PROPERTY TAXPAYER'S BILL OF RIGHTS

Cross Sue M

7159 Jersey Hollow Rd Little Valley, NY 14755

The Total Assessed Value of this property is:

For more information, call your assessor at 716/307-3959

The Uniform Percentage of Value used to establish assessments in your municipality was:

The assessor estimates the Full Market Value of this property as of July 1, 2015 was:

If you feel your assessment is too high, you have the right to seek a reduction in the future. For further information, please talk to your assessor or go to www.cattco.org/real\_property. Please note that the period for filing complaints on the charge agreement has passed.

on the above assessment has passed.

Exemption Value Tax Purpose Full Value Estimate Exemption Value Tax Purpose Full Value Estimate
Vet Com Ct 20,000 COUNTY/TOWN 20,000

PROPERTY TAXES	<u>S</u>		% Change From	Taxable Assessed Value or Units	Rates per \$1000	
Taxing Purpose		Total Tax Levy	Prior Year	Tulium 1 1 1 1 1 1 1 1 1 1 1 1 1 1 1 1 1 1 1	or per Unit	Tax Amount
County Tax - 2017		54,596,538	2.2	121,800.00	12.855235	1,565.77
Town Tax - 2017		609,801	10.4	121,800.00	5.099040	621.06
Fire	TOTAL	55,000	1.0	141,800.00	1.249200	177.14
If 65 or over, and this is your primary residence, you may be						
eligible for a Sr. Citizen exemption. You must apply by 3/1.						

Property description(s): 61 04 07

PENALTY SCHEDULE	Penaity/Interest	<u>Amount</u>	Total Due
Due By: 01/31/2017	0.00	2,363.97	2,363.97
02/28/2017	23.64	2,363.97	2,387.61
03/31/2017	47.28	2,363.97	2,411.25

TOTAL TAXES DUE

\$2,363.97

Apply For Third Party Notification By: 11/01/2017

Taxes paid by \_\_\_\_\_CA CF

## CHECK BOX [ ] AND RETURN ENTIRE BILL FOR RECEIPT

Bill No. 000210 2017 TOWN & COUNTY TAXES 046000 RECEIVER'S STUB 45.001-2-22 Mansfield Town of: Pay By: 01/31/2017 **Bank Code** 0.00 2.363.97 2,363,97 School: Catt-LV Central 02/28/2017 23.64 2,363.97 2,387.61 Property Address: TOTAL TAXES DUE 7159 Jersey Hollow Rd 03/31/2017 47.28 2,363.97 2,411.25 \$2,363.97

Cross Sue M 7159 Jersey Hollow Rd Little Valley, NY 14755



\* For Fiscal Year 01/01/2017 to 12/31/2017

\* Warrant Date 01/01/2017

Bill No. Sequence No.

000211 192

Page No.

1 of 1

#### MAKE CHECKS PAYABLE TO:

Betty Jane Horning, Collector Town of Mansfield 7691 Toad Hollow Rd Little Valley, NY 14755 716-938-9360 716-257-9288

#### TO PAY IN PERSON

Monday 9:30AM-3:30PM Thursday 5PM-8PM Saturday 9AM-1PM At Mansfield Town Hall 7691 Toad Hollow Rd

## SWIS S/B/L ADDRESS & LEGAL DESCRIPTION & CK DIGIT

55.001-1-10.3 046000 Address: 7365 Windsor Rd Town of: Mansfield Ellicottville Cent School:

NYS Tax & Finance School District Code:

259,000

210 - 1 Family Res Roll Sect. 1 Parcel Acreage: 18.50

Account No.

**Bank Code** 

**Estimated State Aid:** 

CNTY 21,300,484

TOWN 143,891

PROPERTY TAXPAYER'S BILL OF RIGHTS

Crotty Sean

Crotty Kimberly M 5805 Cloverfield Dr

Hamburg, NY 14075

The Total Assessed Value of this property is:

The Uniform Percentage of Value used to establish assessments in your municipality was:

100.00 The assessor estimates the Full Market Value of this property as of July 1, 2015 was: 259,000

If you feel your assessment is too high, you have the right to seek a reduction in the future. For further information, please talk to your assessor or go to www.cattco.org/real\_property. Please note that the period for filing complaints on the above assessment has passed.

Value Tax Purpose Full Value Estimate Value Exemption Exemption Tax Purpose Full Value Estimate

PROPERTY TAXES		% Change From Taxable Assessed Value or Units		Rates per \$1000			
Taxing Purpose	Total Tax Levy	Prior Year		or per Unit	Tax Amount		
County Tax - 2017	54,596,538	2.2	259,000.00	12.855235	3,329.51		
Town Tax - 2017	609,801	10.4	259,000.00	5.099040	1,320.65		
L.v. Fire Protection TOTAL	21,500	0.0	259,000.00	.696210	180.32		
If 65 or over, and this is your primary residence, you may be							
eligible for a Sr. Citizen exemption. You must apply by 3/1.							

Property description(s): 09/10/18 04 07

For more information, call your assessor at 716/307-3959

PENALTY SCHEDULE	Penalty/Interest	Amount	<b>Total Due</b>
Due By: 01/31/2017	0.00	4,830.48	4,830.48
02/28/2017	48.30	4,830.48	4,878.78
03/31/2017	96.61	4,830.48	4,927.09

 $I/n 770_{-}070$ 

TOTAL TAXES DUE

\$4,830.48

Apply For Third Party Notification By: 11/01/2017

#### CHECK BOX [ ] AND RETURN ENTIRE BILL FOR RECEIPT

Bill No. 000211 2017 TOWN & COUNTY TAXES 046000 55.001-1-10.3 RECEIVER'S STUB Mansfield Town of: Pay By: 01/31/2017 **Bank Code** 0.00 4.830.48 4.830.48 School: Ellicottville Cent 02/28/2017 48.30 4,830.48 4,878.78 Property Address: 7365 Windsor Rd TOTAL TAXES DUE 03/31/2017 96.61 4,830.48 4,927.09 \$4,830.48

Crotty Sean Crotty Kimberly M 5805 Cloverfield Dr Hamburg, NY 14075



\* For Fiscal Year 01/01/2017 to 12/31/2017

\* Warrant Date 01/01/2017

Bill No. Sequence No.

000212 193

Page No. 193

MAKE CHECKS PAYABLE TO:

Betty Jane Horning, Collector

716-938-9360 716-257-9288

Town of Mansfield

7691 Toad Hollow Rd

Little Valley, NY 14755

TO PAY IN PERSON

Monday 9:30AM-3:30PM
Thursday 5PM-8PM
Saturday 9AM-1PM
At Mansfield Town Hall
7691 Toad Hollow Rd

SWIS S/B/L ADDRESS & LEGAL DESCRIPTION & CK DIGIT

 046000
 54.002-1-34.4

 Address:
 6101 Co Rd 15

 Town of:
 Mansfield

 School:
 Catt-LV Central

NYS Tax & Finance School District Code:

270 - Mfg housing Roll Sect. 1
Parcel Acreage: 1.90

Parcel Acreage: Account No. 0951

**Bank Code** 

**Estimated State Aid:** CNTY 21,300,484

37,400

100.00

37,400

TOWN 143,891

PROPERTY TAXPAYER'S BILL OF RIGHTS

Crouse Antoine R

6101 Dublin Rd Salamanca, NY 14779

The Total Assessed Value of this property is:

The **Uniform Percentage of Value** used to establish assessments in your municipality was:

The assessor estimates the **Full Market Value** of this property **as of July 1, 2015 was:** 

If you feel your assessment is too high, you have the right to seek a reduction in the future. For further information, please talk to your assessor or go to www.cattco.org/real\_property. Please note that the period for filing complaints

on the above assessment has passed.

For more information, call your assessor at 716/307-3959

<u>Exemption</u> <u>Value Tax Purpose</u> <u>Full Value Estimate</u> <u>Exemption</u> <u>Value Tax Purpose</u> <u>Full Value Estimate</u>

PROPERTY TAXES	<u> </u>		% Change From	Taxable Assessed Value or Units	Rates per \$1000	
Taxing Purpose		Total Tax Levy	Prior Year	Tunus Tabbesseu Vuide 62 Cinus	or per Unit	Tax Amount
County Tax - 2017		54,596,538	2.2	37,400.00	12.855235	480.79
Town Tax - 2017		609,801	10.4	37,400.00	5.099040	190.70
L.v. Fire Protection	TOTAL	21,500	0.0	37,400.00	.696210	26.04
If 65 or over, and this is your primary residence, you may be						
eligible for a Sr. Citize	en exemption.	You must apply by 3/1.				

Property description(s): 33 04 07

Penalty/Interest	<u>Amount</u>	Total Due
0.00	697.53	697.53
6.98	697.53	704.51
13.95	697.53	711.48
	<b>0.00</b> 6.98	<b>0.00 697.53</b> 6.98 697.53

TOTAL TAXES DUE

\$697.53

Apply For Third Party Notification By: 11/01/2017

Taxes paid by \_\_\_\_\_CA CH

#### CHECK BOX [ ] AND RETURN ENTIRE BILL FOR RECEIPT

Bill No. 000212 2017 TOWN & COUNTY TAXES 046000 54.002-1-34.4 RECEIVER'S STUB Mansfield Town of: 697.53 Bank Code Pay By: 01/31/2017 0.00 697.53 School: Catt-LV Central 02/28/2017 6.98 697.53 704.51 Property Address: 6101 Co Rd 15 TOTAL TAXES DUE 03/31/2017 13.95 697.53 711.48 \$697.53

Crouse Antoine R 6101 Dublin Rd Salamanca, NY 14779



\* For Fiscal Year 01/01/2017 to 12/31/2017

\* Warrant Date 01/01/2017

Bill No. Sequence No.

000213 194 1 of 1

\$80.20

Page No.

### MAKE CHECKS PAYABLE TO:

Betty Jane Horning, Collector Town of Mansfield 7691 Toad Hollow Rd Little Valley, NY 14755 716-938-9360 716-257-9288

#### TO PAY IN PERSON

Monday 9:30AM-3:30PM Thursday 5PM-8PM Saturday 9AM-1PM At Mansfield Town Hall 7691 Toad Hollow Rd

D'Amico Daniel D'Amico Leigh-Ann 2799 7th Ave

Jordan, Ont, Canada LOR I50

## SWIS S/B/L ADDRESS & LEGAL DESCRIPTION & CK DIGIT

55.001-1-17.9 046000 Address: Dublin Hollow Rd

Town of: Mansfield Ellicottville Cent School:

NYS Tax & Finance School District Code:

311 - Res vac land Roll Sect. 1

Parcel Acreage: 4.90 Account No.

**Bank Code** 

CNTY 21,300,484 **Estimated State Aid:** 4,300

TOWN 143,891

PROPERTY TAXPAYER'S BILL OF RIGHTS The Total Assessed Value of this property is:

For more information, call your assessor at 716/307-3959

The Uniform Percentage of Value used to establish assessments in your municipality was: 100.00 The assessor estimates the Full Market Value of this property as of July 1, 2015 was: 4,300

If you feel your assessment is too high, you have the right to seek a reduction in the future. For further information, please talk to your assessor or go to www.cattco.org/real\_property. Please note that the period for filing complaints

on the above assessment has passed. Value Tax Purpose Full Value Estimate Exemption

Value Exemption Tax Purpose Full Value Estimate

PROPERTY TAXES		% Change From	Taxable Assessed Value or Units	Rates per \$1000		
Taxing Purpose	Total Tax Levy	Prior Year		or per Unit	Tax Amount	
County Tax - 2017	54,596,538	2.2	4,300.00	12.855235	55.28	
Town Tax - 2017	609,801	10.4	4,300.00	5.099040	21.93	
L.v. Fire Protection TOTAL	21,500	0.0	4,300.00	.696210	2.99	
If 65 or over, and this is your primary residence, you may be						
eligible for a Sr. Citizen exemption. You must apply by 3/1.						

PENALTY SCHEDULE	Penalty/Interest	Amount	<b>Total Due</b>	TOTAL TAXES DUE
Due By: 01/31/2017	0.00	80.20	80.20	IUIAL IAXES DUE
02/28/2017	0.80	80.20	81.00	
03/31/2017	1.60	80.20	81.80	

CHECK BOX [ ] AND RETURN ENTIRE BILL FOR RECEIPT

Bill No. 000213 2017 TOWN & COUNTY TAXES 046000 55.001-1-17.9 RECEIVER'S STUB Mansfield Town of: Pay By: 01/31/2017 **Bank Code** 0.00 80.20 80.20 School: Ellicottville Cent 02/28/2017 0.80 80.20 81.00 Property Address: Dublin Hollow Rd TOTAL TAXES DUE 03/31/2017 80.20 81.80 1.60 \$80.20

D'Amico Daniel D'Amico Leigh-Ann 2799 7th Ave Jordan, Ont, Canada LOR I50



Apply For Third Party Notification By: 11/01/2017

\* For Fiscal Year 01/01/2017 to 12/31/2017

\* Warrant Date 01/01/2017

Bill No. Sequence No. Page No.

000214 195

1 of 1

### MAKE CHECKS PAYABLE TO:

Betty Jane Horning, Collector Town of Mansfield 7691 Toad Hollow Rd Little Valley, NY 14755 716-938-9360 716-257-9288

#### TO PAY IN PERSON

Monday 9:30AM-3:30PM Thursday 5PM-8PM Saturday 9AM-1PM At Mansfield Town Hall 7691 Toad Hollow Rd

# SWIS S/B/L ADDRESS & LEGAL DESCRIPTION & CK DIGIT

37.003-1-31.3 046000 Address: 7632 Tough Hill Rd

Town of: Mansfield Ellicottville Cent School:

NYS Tax & Finance School District Code:

260 - Seasonal res Roll Sect. 1

1.25

Parcel Acreage: Account No.

**Bank Code** 

CNTY 21,300,484 **Estimated State Aid:** 

TOWN 143,891

PROPERTY TAXPAYER'S BILL OF RIGHTS

Dalaba Peter

2820 Groveland Dr Erie, PA 16510

The Total Assessed Value of this property is:

For more information, call your assessor at 716/307-3959

The Uniform Percentage of Value used to establish assessments in your municipality was: The assessor estimates the Full Market Value of this property as of July 1, 2015 was:

If you feel your assessment is too high, you have the right to seek a reduction in the future. For further information, please talk to your assessor or go to www.cattco.org/real\_property. Please note that the period for filing complaints on the above assessment has passed.

Value Tax Purpose Full Value Estimate Exemption

Value Exemption Tax Purpose Full Value Estimate

13.500

100.00

13.500

PROPERTY TAXE	<u>S</u>		% Change From	Taxable Assessed Value or Units	Rates per \$1000	
<b>Taxing Purpose</b>		Total Tax Levy	Prior Year	Tunus Tabbesseu Vuide 62 Cinus	or per Unit	Tax Amount
County Tax - 2017		54,596,538	2.2	13,500.00	12.855235	173.55
Town Tax - 2017		609,801	10.4	13,500.00	5.099040	68.84
Fire	TOTAL	55,000	1.0	13,500.00	1.249200	16.86
If 65 or over, and this is your primary residence, you may be						
eligible for a Sr. Citiz	en exemption.	You must apply by 3/1.				

Property description(s): 07 04 07

Penalty/Interest	Amount	Total Due
0.00	259.25	259.25
2.59	259.25	261.84
5.19	259.25	264.44
	<b>0.00</b> 2.59	0.00         259.25           2.59         259.25

TOTAL TAXES DUE

\$259.25

Apply For Third Party Notification By: 11/01/2017

## CHECK BOX [ ] AND RETURN ENTIRE BILL FOR RECEIPT

Bill No. 000214 2017 TOWN & COUNTY TAXES 046000 37.003-1-31.3 RECEIVER'S STUB Mansfield Town of: Pay By: 01/31/2017 **Bank Code** 0.00 259.25 259.25 School: Ellicottville Cent 02/28/2017 2.59 259.25 261.84 Property Address: 7632 Tough Hill Rd TOTAL TAXES DUE 03/31/2017 5.19 259.25 264.44 \$259.25

Dalaba Peter 2820 Groveland Dr Erie, PA 16510



\* For Fiscal Year 01/01/2017 to 12/31/2017

\* Warrant Date 01/01/2017

Bill No. Sequence No.

000215

Page No.

196 1 of 1

### MAKE CHECKS PAYABLE TO:

Betty Jane Horning, Collector Town of Mansfield 7691 Toad Hollow Rd Little Valley, NY 14755 716-938-9360 716-257-9288

#### TO PAY IN PERSON

Monday 9:30AM-3:30PM Thursday 5PM-8PM Saturday 9AM-1PM At Mansfield Town Hall 7691 Toad Hollow Rd

Dallas Steven L 8185 South Hill Rd Cattaraugus, NY 14719

## SWIS S/B/L ADDRESS & LEGAL DESCRIPTION & CK DIGIT

36.003-2-1 046000 Address: W Hill Rd Town of: Mansfield Catt-LV Central School:

NYS Tax & Finance School District Code:

120 - Field crops

Roll Sect. 1 Parcel Acreage: 17.05

Account No.

**Bank Code** 

CNTY 21,300,484 **Estimated State Aid:** 

TOWN 143,891

### PROPERTY TAXPAYER'S BILL OF RIGHTS

The Total Assessed Value of this property is:

25,000 The Uniform Percentage of Value used to establish assessments in your municipality was: 100.00 The assessor estimates the Full Market Value of this property as of July 1, 2015 was: 25,000

If you feel your assessment is too high, you have the right to seek a reduction in the future. For further information, please talk to your assessor or go to www.cattco.org/real\_property. Please note that the period for filing complaints

on the above assessment has passed.

<b>Exemption</b>	<u>Value</u>	Tax Purpose	Full Value Estimate	<b>Exemption</b>	Value	Tax Purpose	Full Value Estimate
------------------	--------------	-------------	---------------------	------------------	-------	-------------	---------------------

PROPERTY TAXE Taxing Purpose	<u>S</u>	Total Tax Levy	% Change From <u>Prior Year</u>	<b>Taxable Assessed Value or Units</b>	Rates per \$1000 or per Unit	Tax Amount
County Tax - 2017		54.596.538	2.2	25.000.00	12.855235	321.38
•		- ,		-,		
Town Tax - 2017		609,801	10.4	25,000.00	5.099040	127.48
Fire	TOTAL	55,000	1.0	25,000.00	1.249200	31.23
If 65 or over, and this	If 65 or over, and this is your primary residence, you may be					
eligible for a Sr. Citizen exemption. You must apply by 3/1.						
For more information, call your assessor at 716/307-3959						

Property description(s): 72 04 07

PENALTY SCHEDULE	renaity/interest	Amount	1 otal Due
Due By: 01/31/2017	0.00	480.09	480.09
02/28/2017	4.80	480.09	484.89
03/31/2017	9.60	480.09	489.69

TOTAL TAXES DUE

\$480.09

\$480.09

Apply For Third Party Notification By: 11/01/2017

### CHECK BOX [ ] AND RETURN ENTIRE BILL FOR RECEIPT

Bill No. 000215 2017 TOWN & COUNTY TAXES 046000 RECEIVER'S STUB 36.003-2-1 Mansfield Town of: Pay By: 01/31/2017 **Bank Code** 0.00 480.09 480.09 School: Catt-LV Central 02/28/2017 4.80 480.09 484.89 Property Address: W Hill Rd TOTAL TAXES DUE 03/31/2017 9.60 480.09 489.69

Dallas Steven L 8185 South Hill Rd Cattaraugus, NY 14719



\* For Fiscal Year 01/01/2017 to 12/31/2017

\* Warrant Date 01/01/2017

Bill No. Sequence No.

000216 197

Page No.

1 of 1

### MAKE CHECKS PAYABLE TO:

Betty Jane Horning, Collector Town of Mansfield 7691 Toad Hollow Rd Little Valley, NY 14755 716-938-9360 716-257-9288

#### TO PAY IN PERSON

Monday 9:30AM-3:30PM Thursday 5PM-8PM Saturday 9AM-1PM At Mansfield Town Hall 7691 Toad Hollow Rd

Damon Steve N Damon Patricia 7602 Jersey Holw PO Box 106 Little Valley, NY 14755 SWIS S/B/L ADDRESS & LEGAL DESCRIPTION & CK DIGIT

54.001-3-19.2 046000 Address: 6060 Nys Rte 353 Town of: Mansfield

Catt-LV Central NYS Tax & Finance School District Code:

430 - Mtor veh srv Roll Sect. 1

4.33

Parcel Acreage: Account No. 0818

**Bank Code** 

School:

CNTY 21,300,484 **Estimated State Aid:** 179,500

TOWN 143,891

PROPERTY TAXPAYER'S BILL OF RIGHTS The Total Assessed Value of this property is:

The Uniform Percentage of Value used to establish assessments in your municipality was: 100.00 The assessor estimates the Full Market Value of this property as of July 1, 2015 was: 179,500

If you feel your assessment is too high, you have the right to seek a reduction in the future. For further information, please talk to your assessor or go to www.cattco.org/real\_property. Please note that the period for filing complaints

on the above assessment has passed.

For more information, call your assessor at 716/307-3959

Value Tax Purpose Full Value Estimate Value Exemption Exemption Tax Purpose Full Value Estimate

PROPERTY TAXES <u>Taxing Purpose</u>	Total Tax Levy	% Change From <u>Prior Year</u>	Taxable Assessed Value or Units	Rates per \$1000 or per Unit	Tax Amount		
County Tax - 2017	54,596,538	2.2	179,500.00	12.855235	2,307.51		
Town Tax - 2017	609,801	10.4	179,500.00	5.099040	915.28		
L.v. Fire Protection TOTAL	21,500	0.0	179,500.00	.696210	124.97		
If 65 or over, and this is your primary residence, you may be							
eligible for a Sr. Citizen exemption. You must apply by 3/1.							

Property description(s): 65 04 07

PENALI	Y SCHEDULE	Penalty/Interest	<u>Amount</u>	Total Due
Due By:	01/31/2017	0.00	3,347.76	3,347.76
	02/28/2017	33.48	3,347.76	3,381.24
	03/31/2017	66.96	3,347.76	3,414.72

TOTAL TAXES DUE

\$3,347.76

Apply For Third Party Notification By: 11/01/2017

#### CHECK BOX [ ] AND RETURN ENTIRE BILL FOR RECEIPT

Bill No. 000216 2017 TOWN & COUNTY TAXES 046000 54.001-3-19.2 RECEIVER'S STUB Mansfield Town of: Pay By: 01/31/2017 **Bank Code** 0.00 3,347.76 3,347.76 School: Catt-LV Central 02/28/2017 33.48 3,347.76 3,381.24 Property Address: TOTAL TAXES DUE 6060 Nys Rte 353 03/31/2017 66.96 3,347.76 3,414.72 \$3,347.76

Damon Steve N Damon Patricia 7602 Jersev Holw PO Box 106 Little Valley, NY 14755



\* For Fiscal Year 01/01/2017 to 12/31/2017

\* Warrant Date 01/01/2017

Bill No. Sequence No.

000217

Page No.

198 1 of 1

### MAKE CHECKS PAYABLE TO:

Betty Jane Horning, Collector Town of Mansfield 7691 Toad Hollow Rd Little Valley, NY 14755 716-938-9360 716-257-9288

#### TO PAY IN PERSON

Monday 9:30AM-3:30PM Thursday 5PM-8PM Saturday 9AM-1PM At Mansfield Town Hall 7691 Toad Hollow Rd

SWIS S/B/L ADDRESS & LEGAL DESCRIPTION & CK DIGIT

36.003-2-10.1 046000

Address: 7602 Jersey Hollow Rd

Town of: Mansfield Catt-LV Central School:

NYS Tax & Finance School District Code:

106,500

100.00

240 - Rural res Roll Sect. 1 Parcel Acreage:

20.69

Account No. 0580

**Bank Code** 

**Estimated State Aid:** 

CNTY 21,300,484

TOWN 143,891

PROPERTY TAXPAYER'S BILL OF RIGHTS

PO Box 106

Damon Steven

Damon Patricia 7602 Jersey Hollow Rd

Little Valley, NY 14755

The Total Assessed Value of this property is:

The Uniform Percentage of Value used to establish assessments in your municipality was: The assessor estimates the Full Market Value of this property as of July 1, 2015 was:

106,500 If you feel your assessment is too high, you have the right to seek a reduction in the future. For further information, please talk to your assessor or go to www.cattco.org/real\_property. Please note that the period for filing complaints

on the above assessment has passed.

For more information, call your assessor at 716/307-3959

Value Tax Purpose Full Value Estimate Value Exemption Exemption Tax Purpose Full Value Estimate

PROPERTY TAXES	<u>S</u>		% Change From	Taxable Assessed Value or Units	Rates per \$1000	
Taxing Purpose		Total Tax Levy	Prior Year		or per Unit	Tax Amount
County Tax - 2017		54,596,538	2.2	106,500.00	12.855235	1,369.08
Town Tax - 2017		609,801	10.4	106,500.00	5.099040	543.05
Fire	TOTAL	55,000	1.0	106,500.00	1.249200	133.04
If 65 or over, and this is your primary residence, you may be						
eligible for a Sr. Citiz	en exemption.	You must apply by 3/1.				

Property description(s): 63 04 07

PENALTY SCHEDULE	Penalty/Interest	<b>Amount</b>	<b>Total Due</b>
Due By: 01/31/2017	0.00	2,045.17	2,045.17
02/28/2017	20.45	2,045.17	2,065.62
03/31/2017	40.90	2,045.17	2,086.07

TOTAL TAXES DUE

\$2,045.17

Apply For Third Party Notification By: 11/01/2017

### CHECK BOX [ ] AND RETURN ENTIRE BILL FOR RECEIPT

Bill No. 000217 2017 TOWN & COUNTY TAXES 046000 36.003-2-10.1 RECEIVER'S STUB Mansfield Town of: Pay By: 01/31/2017 **Bank Code** 0.00 2.045.17 2.045.17 School: Catt-LV Central 02/28/2017 20.45 2,045.17 2,065.62 Property Address: TOTAL TAXES DUE 7602 Jersey Hollow Rd 03/31/2017 40.90 2,045.17 2,086.07 \$2,045.17

Damon Steven Damon Patricia 7602 Jersev Hollow Rd PO Box 106 Little Valley, NY 14755



\* For Fiscal Year 01/01/2017 to 12/31/2017

\* Warrant Date 01/01/2017

Bill No. Sequence No.

Page No.

000218 199

1 of 1

### MAKE CHECKS PAYABLE TO:

Betty Jane Horning, Collector Town of Mansfield 7691 Toad Hollow Rd Little Valley, NY 14755 716-938-9360 716-257-9288

#### TO PAY IN PERSON

Monday 9:30AM-3:30PM Thursday 5PM-8PM Saturday 9AM-1PM At Mansfield Town Hall 7691 Toad Hollow Rd

## SWIS S/B/L ADDRESS & LEGAL DESCRIPTION & CK DIGIT

45.002-1-2.5 046000 Address: Kidney Rd Town of: Mansfield Catt-LV Central School:

NYS Tax & Finance School District Code:

14.800

100.00

14.800

314 - Rural vac<10 Roll Sect. 1

4.20

Parcel Acreage: Account No.

**Bank Code** 

**Estimated State Aid:** 

CNTY 21,300,484

TOWN 143,891

## PROPERTY TAXPAYER'S BILL OF RIGHTS

Darbee Alvin N

Darbee Rosemary 6308 Heritage Pt S

Lockport, NY 14094

The Total Assessed Value of this property is:

The Uniform Percentage of Value used to establish assessments in your municipality was: The assessor estimates the Full Market Value of this property as of July 1, 2015 was:

If you feel your assessment is too high, you have the right to seek a reduction in the future. For further information, please talk to your assessor or go to www.cattco.org/real\_property. Please note that the period for filing complaints

on the above assessment has passed.

For more information, call your assessor at 716/307-3959

Value Tax Purpose Full Value Estimate Value Exemption Exemption Tax Purpose Full Value Estimate

PROPERTY TAXES Taxing Purpose	<u>S</u>	Total Tax Levy	% Change From <u>Prior Year</u>	Taxable Assessed Value or Units	Rates per \$1000 or per Unit	Tax Amount
County Tax - 2017		54,596,538	2.2	14,800.00	12.855235	190.26
Town Tax - 2017		609,801	10.4	14,800.00	5.099040	75.47
Fire	TOTAL	55,000	1.0	14,800.00	1.249200	18.49
If 65 or over, and this is your primary residence, you may be eligible for a Sr. Citizen exemption. You must apply by 3/1.						

Property description(s): 45 04 07 Ff 381.0

1 otal Due
284.22
287.06
289.90

TOTAL TAXES DUE

\$284.22

Apply For Third Party Notification By: 11/01/2017

## CHECK BOX [ ] AND RETURN ENTIRE BILL FOR RECEIPT

Bill No. 000218 2017 TOWN & COUNTY TAXES 046000 45.002-1-2.5 RECEIVER'S STUB Mansfield Town of: 284.22 Bank Code Pay By: 01/31/2017 0.00 284.22 School: Catt-LV Central 02/28/2017 2.84 284.22 287.06 Property Address: TOTAL TAXES DUE Kidney Rd 03/31/2017 284.22 289.90 5.68 \$284.22

Darbee Alvin N **Darbee Rosemary** 6308 Heritage Pt S Lockport, NY 14094



\* For Fiscal Year 01/01/2017 to 12/31/2017

\* Warrant Date 01/01/2017

Bill No. Sequence No.

000219 200

Page No.

1 of 1

### MAKE CHECKS PAYABLE TO:

Betty Jane Horning, Collector Town of Mansfield 7691 Toad Hollow Rd Little Valley, NY 14755 716-938-9360 716-257-9288

#### TO PAY IN PERSON

Monday 9:30AM-3:30PM Thursday 5PM-8PM Saturday 9AM-1PM At Mansfield Town Hall 7691 Toad Hollow Rd

Dattner Family Assoc Lp Attn: Benjamin Dattner Phd 91 Central Park W Ste #12E New York, NY 10023

## SWIS S/B/L ADDRESS & LEGAL DESCRIPTION & CK DIGIT

46.001-1-6.1 046000

Address: Ellicottville-Maples Rd

Town of: Mansfield Ellicottville Cent School:

NYS Tax & Finance School District Code:

323 - Vacant rural Roll Sect. 1

Parcel Acreage: 126.40 Account No.

**Estimated State Aid:** 

**Bank Code** 

122,000

100.00

122,000

CNTY 21,300,484 TOWN 143,891

PROPERTY TAXPAYER'S BILL OF RIGHTS

The Total Assessed Value of this property is:

For more information, call your assessor at 716/307-3959

The Uniform Percentage of Value used to establish assessments in your municipality was:

The assessor estimates the Full Market Value of this property as of July 1, 2015 was:

If you feel your assessment is too high, you have the right to seek a reduction in the future. For further information, please talk to your assessor or go to www.cattco.org/real\_property. Please note that the period for filing complaints on the above assessment has passed.

Value Tax Purpose Full Value Estimate Value Exemption Exemption Tax Purpose Full Value Estimate

PROPERTY TAXES	<u>S</u>		% Change From	Taxable Assessed Value or Units	Rates per \$1000	
Taxing Purpose		Total Tax Levy	Prior Year		or per Unit	Tax Amount
County Tax - 2017		54,596,538	2.2	122,000.00	12.855235	1,568.34
Town Tax - 2017		609,801	10.4	122,000.00	5.099040	622.08
Fire	TOTAL	55,000	1.0	122,000.00	1.249200	152.40
If 65 or over, and this	is your prima	ry residence, you may be				
eligible for a Sr. Citiz	en exemption.	You must apply by 3/1.				

Property description(s): 05/06 04 07

Penalty/Interest	<u>Amount</u>	Total Due
0.00	2,342.82	2,342.82
23.43	2,342.82	2,366.25
46.86	2,342.82	2,389.68
	<b>0.00</b> 23.43	0.00     2,342.82       23.43     2,342.82

TOTAL TAXES DUE

\$2,342.82

Apply For Third Party Notification By: 11/01/2017

### CHECK BOX [ ] AND RETURN ENTIRE BILL FOR RECEIPT

Bill No. 000219 2017 TOWN & COUNTY TAXES 046000 46.001-1-6.1 RECEIVER'S STUB Mansfield Town of: Pay By: 01/31/2017 **Bank Code** 0.00 2,342,82 2,342.82 School: Ellicottville Cent 02/28/2017 23.43 2,342.82 2,366.25 Property Address: TOTAL TAXES DUE Ellicottville-Maples Rd 03/31/2017 46.86 2,342.82 2,389.68 \$2,342.82

Dattner Family Assoc Lp Attn: Benjamin Dattner Phd 91 Central Park W Ste #12E New York, NY 10023



\* For Fiscal Year 01/01/2017 to 12/31/2017

\* Warrant Date 01/01/2017

Bill No. Sequence No.

000220 201

Page No.

1 of 1

### MAKE CHECKS PAYABLE TO:

Betty Jane Horning, Collector Town of Mansfield 7691 Toad Hollow Rd Little Valley, NY 14755 716-938-9360 716-257-9288

#### TO PAY IN PERSON

Monday 9:30AM-3:30PM Thursday 5PM-8PM Saturday 9AM-1PM At Mansfield Town Hall 7691 Toad Hollow Rd

Dattner Family Associates LP Attn: Benjamin Dattner, PHD 91 Central Park W Ste #12E New York, NY 10023

## SWIS S/B/L ADDRESS & LEGAL DESCRIPTION & CK DIGIT

37.003-1-34.2 046000

Address: Hinman Hollow Rd

Town of: Mansfield Ellicottville Cent School:

NYS Tax & Finance School District Code:

120,000

100.00

120,000

311 - Res vac land Roll Sect. 1

Parcel Acreage: 223.00

Account No. 0721

**Estimated State Aid:** 

**Bank Code** 

CNTY 21,300,484

TOWN 143,891

PROPERTY TAXPAYER'S BILL OF RIGHTS

The Total Assessed Value of this property is:

For more information, call your assessor at 716/307-3959

The Uniform Percentage of Value used to establish assessments in your municipality was: The assessor estimates the Full Market Value of this property as of July 1, 2015 was:

If you feel your assessment is too high, you have the right to seek a reduction in the future. For further information, please talk to your assessor or go to www.cattco.org/real\_property. Please note that the period for filing complaints on the above assessment has passed.

Value Tax Purpose Full Value Estimate Value Exemption Exemption Tax Purpose Full Value Estimate

PROPERTY TAXES Taxing Purpose	<u>S</u>	<u>Total Tax Levy</u>	% Change From <u>Prior Year</u>	Taxable Assessed Value or Units	Rates per \$1000 or per Unit	Tax Amount
County Tax - 2017		54,596,538	2.2	120,000.00	12.855235	1,542.63
Town Tax - 2017		609,801	10.4	120,000.00	5.099040	611.88
Fire	TOTAL	55,000	1.0	120,000.00	1.249200	149.90
If 65 or over, and this is your primary residence, you may be eligible for a Sr. Citizen exemption. You must apply by 3/1.						

Property description(s): 07 04 07

renaity/interest	Amount	<u> 10tai Due</u>
0.00	2,304.41	2,304.41
23.04	2,304.41	2,327.45
46.09	2,304.41	2,350.50
	<b>0.00</b> 23.04	23.04 2,304.41

TOTAL TAXES DUE

\$2,304.41

Apply For Third Party Notification By: 11/01/2017

### CHECK BOX [ ] AND RETURN ENTIRE BILL FOR RECEIPT

Bill No. 000220 2017 TOWN & COUNTY TAXES 046000 37.003-1-34.2 RECEIVER'S STUB Mansfield Town of: Pay By: 01/31/2017 **Bank Code** 0.00 2.304.41 2,304,41 School: Ellicottville Cent 02/28/2017 23.04 2,304.41 2,327.45 Property Address: Hinman Hollow Rd TOTAL TAXES DUE 03/31/2017 46.09 2,304.41 2,350.50 \$2,304.41

Dattner Family Associates LP Attn: Benjamin Dattner, PHD 91 Central Park W Ste #12E New York, NY 10023



\* For Fiscal Year 01/01/2017 to 12/31/2017

\* Warrant Date 01/01/2017

Bill No. Sequence No.

000221 202

Page No.

1 of 1

## MAKE CHECKS PAYABLE TO:

Betty Jane Horning, Collector Town of Mansfield 7691 Toad Hollow Rd Little Valley, NY 14755 716-938-9360 716-257-9288

#### TO PAY IN PERSON

Monday 9:30AM-3:30PM Thursday 5PM-8PM Saturday 9AM-1PM At Mansfield Town Hall 7691 Toad Hollow Rd

Dattner Family Associates LP Attn: Benjamin Dattner, PHD 91 Central Park W Ste #12E New York, NY 10023

## SWIS S/B/L ADDRESS & LEGAL DESCRIPTION & CK DIGIT

46.001-1-6.2 046000 Address: Poverty Hill Rd Town of: Mansfield Ellicottville Cent School:

NYS Tax & Finance School District Code:

113,300

100.00

113,300

330 - Vacant comm Roll Sect. 1

Parcel Acreage: 267.30 Account No. 0564

**Estimated State Aid:** 

**Bank Code** 

CNTY 21,300,484

TOWN 143,891

### PROPERTY TAXPAYER'S BILL OF RIGHTS

The Total Assessed Value of this property is:

The Uniform Percentage of Value used to establish assessments in your municipality was: The assessor estimates the Full Market Value of this property as of July 1, 2015 was:

If you feel your assessment is too high, you have the right to seek a reduction in the future. For further information, please talk to your assessor or go to www.cattco.org/real\_property. Please note that the period for filing complaints

on the above assessment has passed.

For more information, call your assessor at 716/307-3959

Value Tax Purpose Full Value Estimate Value Exemption Exemption Tax Purpose Full Value Estimate

PROPERTY TAXES <u>Taxing Purpose</u>		Total Tax Levy	% Change From <u>Prior Year</u>	<b>Taxable Assessed Value or Units</b>	Rates per \$1000 or per Unit	Tax Amount
County Tax - 2017		54,596,538	2.2	113,300.00	12.855235	1,456.50
Town Tax - 2017		609,801	10.4	113,300.00	5.099040	577.72
<b>Evil Fire Protection</b>	TOTAL	24,291	0.0	113,300.00	.525293	59.52
If 65 or over, and this is your primary residence, you may be						
eligible for a Sr. Citizer	n exemption.	You must apply by 3/1.				

Property description(s): 05 04 07

Penaity/Interest	Amount	<u> 1 otai Due</u>
0.00	2,093.74	2,093.74
20.94	2,093.74	2,114.68
41.87	2,093.74	2,135.61
	<b>0.00</b> 20.94	0.00     2,093.74       20.94     2,093.74

TOTAL TAXES DUE

\$2,093.74

Apply For Third Party Notification By: 11/01/2017

Poverty Hill Rd

### CHECK BOX [ ] AND RETURN ENTIRE BILL FOR RECEIPT

2017 TOWN & COUNTY TAXES RECEIVER'S STUB Mansfield Town of: Pay By: 01/31/2017 School: Ellicottville Cent

02/28/2017 03/31/2017

0.00 20.94 41.87

2.093.74 2,093,74 2,093.74 2,114.68 2,093.74 2,135.61

Bill No. 000221 046000 46.001-1-6.2

**Bank Code** 

TOTAL TAXES DUE

\$2,093.74

Dattner Family Associates LP Attn: Benjamin Dattner, PHD 91 Central Park W Ste #12E New York, NY 10023

Property Address:



\* For Fiscal Year 01/01/2017 to 12/31/2017

\* Warrant Date 01/01/2017

Bill No. Sequence No.

000222 203

Page No. 1 of 1

#### MAKE CHECKS PAYABLE TO:

Betty Jane Horning, Collector Town of Mansfield 7691 Toad Hollow Rd Little Valley, NY 14755 716-938-9360 716-257-9288

#### TO PAY IN PERSON

Monday 9:30AM-3:30PM Thursday 5PM-8PM Saturday 9AM-1PM At Mansfield Town Hall 7691 Toad Hollow Rd

# SWIS S/B/L ADDRESS & LEGAL DESCRIPTION & CK DIGIT

54.002-1-26 046000 Address: Dublin Rd Town of: Mansfield Catt-LV Central School:

NYS Tax & Finance School District Code:

314 - Rural vac<10 Roll Sect. 1 **Parcel Dimensions:** 222.00 X 157.00

Account No.

**Bank Code** 

CNTY 21,300,484 **Estimated State Aid:** 

12,800

100.00

12,800

TOWN 143,891

Davis Micheal Davis Ursula PO Box 244 Hamlin, NY 14464

PROPERTY TAXPAYER'S BILL OF RIGHTS

The Total Assessed Value of this property is:

For more information, call your assessor at 716/307-3959

The Uniform Percentage of Value used to establish assessments in your municipality was:

The assessor estimates the Full Market Value of this property as of July 1, 2015 was:

If you feel your assessment is too high, you have the right to seek a reduction in the future. For further information, please talk to your assessor or go to www.cattco.org/real\_property. Please note that the period for filing complaints on the above assessment has passed.

Value Tax Purpose Full Value Estimate Value Exemption Exemption Tax Purpose Full Value Estimate

PROPERTY TAXES <u>Taxing Purpose</u>	Total Tax Levy	% Change From <u>Prior Year</u>	Taxable Assessed Value or Units	Rates per \$1000 or per Unit	Tax Amount
County Tax - 2017	54,596,538	2.2	12,800.00	12.855235	164.55
Town Tax - 2017	609,801	10.4	12,800.00	5.099040	65.27
L.v. Fire Protection TOTAL	21,500	0.0	12,800.00	.696210	8.91
If 65 or over, and this is your prin	nary residence, you may be				
eligible for a Sr. Citizen exemption	n. You must apply by 3/1.				

Property description(s): 34 04 07

Penalty/Interest	<u>Amount</u>	<u> 1 otai Due</u>
0.00	238.73	238.73
2.39	238.73	241.12
4.77	238.73	243.50
	<b>0.00</b> 2.39	0.00         238.73           2.39         238.73

TOTAL TAXES DUE

\$238.73

Apply For Third Party Notification By: 11/01/2017

## CHECK BOX [ ] AND RETURN ENTIRE BILL FOR RECEIPT

Bill No. 000222 2017 TOWN & COUNTY TAXES 046000 RECEIVER'S STUB 54.002-1-26 Mansfield Town of: Pay By: 01/31/2017 **Bank Code** 0.00 238.73 238.73 School: Catt-LV Central 02/28/2017 2.39 238.73 241.12 Property Address: Dublin Rd TOTAL TAXES DUE 03/31/2017 4.77 243.50 238.73 \$238.73

Davis Micheal Davis Ursula PO Box 244 Hamlin, NY 14464



\* For Fiscal Year 01/01/2017 to 12/31/2017

\* Warrant Date 01/01/2017

Bill No. Sequence No. Page No.

000223

204 1 of 1

### MAKE CHECKS PAYABLE TO:

Betty Jane Horning, Collector Town of Mansfield 7691 Toad Hollow Rd Little Valley, NY 14755 716-938-9360 716-257-9288

#### TO PAY IN PERSON

Monday 9:30AM-3:30PM Thursday 5PM-8PM Saturday 9AM-1PM At Mansfield Town Hall 7691 Toad Hollow Rd

## SWIS S/B/L ADDRESS & LEGAL DESCRIPTION & CK DIGIT

55.001-1-17.3 046000

Address: 7572 Dublin Hollow Rd

Town of: Mansfield Ellicottville Cent School:

NYS Tax & Finance School District Code:

314 - Rural vac<10 Roll Sect. 1

5.80

Parcel Acreage: Account No.

**Bank Code** 

CNTY 21,300,484 **Estimated State Aid:** 23,300

100.00

23,300

TOWN 143,891

PROPERTY TAXPAYER'S BILL OF RIGHTS

DeBoy Rhonda E

64 Livingston St Buffalo, NY 14213

The Total Assessed Value of this property is:

The Uniform Percentage of Value used to establish assessments in your municipality was: The assessor estimates the Full Market Value of this property as of July 1, 2015 was:

If you feel your assessment is too high, you have the right to seek a reduction in the future. For further information, please talk to your assessor or go to www.cattco.org/real\_property. Please note that the period for filing complaints on the above assessment has passed.

Value Tax Purpose Full Value Estimate Value Exemption Exemption Tax Purpose Full Value Estimate

PROPERTY TAXES		% Change From	Taxable Assessed Value or Units	Rates per \$1000		
Taxing Purpose	<b>Total Tax Levy</b>	Prior Year		or per Unit	Tax Amount	
County Tax - 2017	54,596,538	2.2	23,300.00	12.855235	299.53	
Town Tax - 2017	609,801	10.4	23,300.00	5.099040	118.81	
L.v. Fire Protection TC	OTAL 21,500	0.0	23,300.00	.696210	16.22	
If 65 or over, and this is yo	If 65 or over, and this is your primary residence, you may be					
eligible for a Sr. Citizen exemption. You must apply by 3/1.						
For more information, call	l your assessor at 716/307-3959					

Property description(s): 17 04 07

Penalty/Interest	<u>Amount</u>	Total Due
0.00	434.56	434.56
4.35	434.56	438.91
8.69	434.56	443.25
	<b>0.00</b> 4.35	0.00     434.56       4.35     434.56

TOTAL TAXES DUE

\$434.56

Apply For Third Party Notification By: 11/01/2017

### CHECK BOX [ ] AND RETURN ENTIRE BILL FOR RECEIPT

Bill No. 000223 2017 TOWN & COUNTY TAXES 046000 55.001-1-17.3 RECEIVER'S STUB Mansfield Town of: Pay By: 01/31/2017 **Bank Code** 0.00 434.56 434.56 School: Ellicottville Cent 02/28/2017 4.35 434.56 438.91 Property Address: 7572 Dublin Hollow Rd TOTAL TAXES DUE 03/31/2017 434.56 443.25 8.69 \$434.56

DeBoy Rhonda E 64 Livingston St Buffalo, NY 14213



\* For Fiscal Year 01/01/2017 to 12/31/2017

\* Warrant Date 01/01/2017

Bill No. Sequence No.

000225 205

ence No. 205 Page No. 1 of 1

## MAKE CHECKS PAYABLE TO:

Betty Jane Horning, Collector Town of Mansfield 7691 Toad Hollow Rd Little Valley, NY 14755 716-938-9360 716-257-9288

#### TO PAY IN PERSON

Monday 9:30AM-3:30PM Thursday 5PM-8PM Saturday 9AM-1PM At Mansfield Town Hall 7691 Toad Hollow Rd

# SWIS S/B/L ADDRESS & LEGAL DESCRIPTION & CK DIGIT

046000 46.001-1-27.7Address: Kent RdTown of: MansfieldSchool: Ellicottville Cent

NYS Tax & Finance School District Code:

9,000

9,000

100.00

311 - Res vac land Roll Sect. 1
Parcel Acreage: 13.90

Account No. 1173

Bank Code

**Estimated State Aid:** 

CNTY 21,300,484

TOWN 143,891

PROPERTY TAXPAYER'S BILL OF RIGHTS

Decinque Gregory T

Little Valley, NY 14755

Decinque Laura L 7349 Kent Rd

The Total Assessed Value of this property is:

The **Uniform Percentage of Value** used to establish assessments in your municipality was:

The assessor estimates the **Full Market Value** of this property **as of July 1, 2015 was:** 

If you feel your assessment is too high, you have the right to seek a reduction in the future. For further information, please talk to your assessor or go to www.cattco.org/real\_property. Please note that the period for filing complaints

on the above assessment has passed.

For more information, call your assessor at 716/307-3959

<u>Exemption</u> <u>Value Tax Purpose</u> <u>Full Value Estimate</u> <u>Exemption</u> <u>Value Tax Purpose</u> <u>Full Value Estimate</u>

PROPERTY TAXE	<u>S</u>		% Change From	Taxable Assessed Value or Units	Rates per \$1000		
Taxing Purpose		Total Tax Levy	Prior Year		or per Unit	Tax Amount	
County Tax - 2017		54,596,538	2.2	9,000.00	12.855235	115.70	
Town Tax - 2017		609,801	10.4	9,000.00	5.099040	45.89	
Fire	TOTAL	55,000	1.0	9,000.00	1.249200	11.24	
If 65 or over, and this is your primary residence, you may be							
eligible for a Sr. Citiz	eligible for a Sr. Citizen exemption. You must apply by 3/1.						

PENALTY SCHEDULE	Penalty/Interest	<b>Amount</b>	Total Due	TOTAL TAXES DUE
Due By: 01/31/2017	0.00	172.83	172.83	TOTAL TAXES DUE
02/28/2017	1.73	172.83	174.56	
03/31/2017	3 46	172.83	176 29	

\$172.83

Apply For Third Party Notification By: 11/01/2017

Taxes paid by \_\_\_\_\_CA CF

CHECK BOX [ ] AND RETURN ENTIRE BILL FOR RECEIPT

Bill No. 000225 2017 TOWN & COUNTY TAXES 046000 46.001-1-27.7 RECEIVER'S STUB Mansfield Town of: Pay By: 01/31/2017 **Bank Code** 0.00 172.83 172.83 School: Ellicottville Cent 02/28/2017 1.73 172.83 174.56 Property Address: Kent Rd TOTAL TAXES DUE 03/31/2017 176.29 3.46 172.83 \$172.83

Decinque Gregory T Decinque Laura L 7349 Kent Rd Little Valley, NY 14755



\* For Fiscal Year 01/01/2017 to 12/31/2017

\* Warrant Date 01/01/2017

Bill No. Sequence No.

000226

Page No.

206 1 of 1

## MAKE CHECKS PAYABLE TO:

Betty Jane Horning, Collector Town of Mansfield 7691 Toad Hollow Rd Little Valley, NY 14755 716-938-9360 716-257-9288

#### TO PAY IN PERSON

Monday 9:30AM-3:30PM Thursday 5PM-8PM Saturday 9AM-1PM At Mansfield Town Hall 7691 Toad Hollow Rd

Delazzer Sandra McNevin Angus 174 Woodside Dr St. Catharines, Ont, Canada

L2T 1X6

## SWIS S/B/L ADDRESS & LEGAL DESCRIPTION & CK DIGIT

46.001-1-18 046000 Address: 7125 Kent Rd Town of: Mansfield Ellicottville Cent School:

NYS Tax & Finance School District Code:

85,100

85,100

210 - 1 Family Res Roll Sect. 1 **Parcel Dimensions:** 99.00 X 123.50

Account No.

**Bank Code** 

**Estimated State Aid:** 

CNTY 21,300,484

TOWN 143,891

PROPERTY TAXPAYER'S BILL OF RIGHTS The Total Assessed Value of this property is:

The Uniform Percentage of Value used to establish assessments in your municipality was: 100.00 The assessor estimates the Full Market Value of this property as of July 1, 2015 was:

If you feel your assessment is too high, you have the right to seek a reduction in the future. For further information, please talk to your assessor or go to www.cattco.org/real\_property. Please note that the period for filing complaints

on the above assessment has passed.

For more information, call your assessor at 716/307-3959

Value Tax Purpose Full Value Estimate Value Exemption Exemption Tax Purpose Full Value Estimate

PROPERTY TAXES	<u>S</u>		% Change From	Taxable Assessed Value or Units	Rates per \$1000	
Taxing Purpose		Total Tax Levy	Prior Year		or per Unit	Tax Amount
County Tax - 2017		54,596,538	2.2	85,100.00	12.855235	1,093.98
Town Tax - 2017		609,801	10.4	85,100.00	5.099040	433.93
Fire	TOTAL	55,000	1.0	85,100.00	1.249200	106.31
If 65 or over, and this is your primary residence, you may be						
eligible for a Sr. Citizen exemption. You must apply by 3/1.						

Property description(s): 13 04 07

PENALTY SCHEDULE	Penaity/Interest	Amount	<u> 1 otal Due</u>
Due By: 01/31/2017	0.00	1,634.22	1,634.22
02/28/2017	16.34	1,634.22	1,650.56
03/31/2017	32.68	1,634.22	1,666.90

TOTAL TAXES DUE

\$1,634.22

Apply For Third Party Notification By: 11/01/2017

### CHECK BOX [ ] AND RETURN ENTIRE BILL FOR RECEIPT

Bill No. 000226 2017 TOWN & COUNTY TAXES 046000 RECEIVER'S STUB 46.001-1-18 Mansfield Town of: Pay By: 01/31/2017 **Bank Code** 0.00 1.634.22 1,634,22 School: Ellicottville Cent 02/28/2017 16.34 1,634.22 1,650.56 Property Address: 7125 Kent Rd TOTAL TAXES DUE 03/31/2017 1,634.22 1,666.90 32.68 \$1,634.22

Delazzer Sandra McNevin Angus 174 Woodside Dr St. Catharines, Ont, Canada L2T 1X6



\* For Fiscal Year 01/01/2017 to 12/31/2017

\* Warrant Date 01/01/2017

Bill No. Sequence No.

000227 207

Page No.

207 1 of 1

## MAKE CHECKS PAYABLE TO:

Betty Jane Horning, Collector Town of Mansfield 7691 Toad Hollow Rd Little Valley, NY 14755 716-938-9360 716-257-9288

#### TO PAY IN PERSON

Monday 9:30AM-3:30PM Thursday 5PM-8PM Saturday 9AM-1PM At Mansfield Town Hall 7691 Toad Hollow Rd

# SWIS S/B/L ADDRESS & LEGAL DESCRIPTION & CK DIGIT

046000 55.001-1-4.4
Address: 6408 Woodard Rd
Town of: Mansfield
School: Ellicottville Cent

NYS Tax & Finance School District Code:

240 - Rural res Roll Sect. 1

32.90

Parcel Acreage: Account No. 0688

**Estimated State Aid:** 

Bank Code

CNTY 21,300,484

154,000

100.00

154,000

TOWN 143,891

PROPERTY TAXPAYER'S BILL OF RIGHTS

Delecki Thomas R

Buffalo, NY 14218

Delecki Laura 74 Windmill Rd

The Total Assessed Value of this property is:

The Uniform Percentage of Value used to establish assessments in your municipality was:

For more information, call your assessor at 716/307-3959

The assessor estimates the Full Market Value of this property as of July 1, 2015 was:

If you feel your assessment is too high, you have the right to seek a reduction in the future. For further information, please talk to your assessor or go to www.cattco.org/real\_property. Please note that the period for filing complaints on the above assessment has passed.

Exemption Value Tax Purpose Full Value Estimate Exemption Value Tax Purpose Full Value Estimate

PROPERTY TAXES Taxing Purpose		Total Tax Levy	% Change From <u>Prior Year</u>	Taxable Assessed Value or Units	Rates per \$1000 or per Unit	Tax Amount	
County Tax - 2017		54,596,538	2.2	154,000.00	12.855235	1,979.71	
Town Tax - 2017		609,801	10.4	154,000.00	5.099040	785.25	
<b>Evil Fire Protection</b>	TOTAL	24,291	0.0	154,000.00	.525293	80.90	
If 65 or over, and this is your primary residence, you may be							
eligible for a Sr. Citizen exemption. You must apply by 3/1.							

Property description(s): 10/18 04 07

Penalty/Interest	<u>Amount</u>	Total Due
0.00	2,845.86	2,845.86
28.46	2,845.86	2,874.32
56.92	2,845.86	2,902.78
	<b>0.00</b> 28.46	0.00     2,845.86       28.46     2,845.86

TOTAL TAXES DUE

\$2,845.86

Apply For Third Party Notification By: 11/01/2017

Taxes paid by \_\_\_\_\_CA CH

## CHECK BOX [ ] AND RETURN ENTIRE BILL FOR RECEIPT

Bill No. 000227 2017 TOWN & COUNTY TAXES 046000 55.001-1-4.4 RECEIVER'S STUB Mansfield Town of: Pay By: 01/31/2017 **Bank Code** 0.00 2.845.86 2,845.86 School: Ellicottville Cent 02/28/2017 28.46 2,845.86 2,874.32 Property Address: 6408 Woodard Rd TOTAL TAXES DUE 03/31/2017 56.92 2,845.86 2,902.78 \$2,845.86

Delecki Thomas R Delecki Laura 74 Windmill Rd Buffalo, NY 14218



\* For Fiscal Year 01/01/2017 to 12/31/2017

\* Warrant Date 01/01/2017

Bill No. Sequence No.

000228 208

Page No.

1 of 1

### MAKE CHECKS PAYABLE TO:

Betty Jane Horning, Collector Town of Mansfield 7691 Toad Hollow Rd Little Valley, NY 14755 716-938-9360 716-257-9288

#### TO PAY IN PERSON

Monday 9:30AM-3:30PM Thursday 5PM-8PM Saturday 9AM-1PM At Mansfield Town Hall 7691 Toad Hollow Rd

Delle Donne Mark Delle Donne Linda PO Box 654

Ellicottville, NY 14731

## SWIS S/B/L ADDRESS & LEGAL DESCRIPTION & CK DIGIT

55.001-1-10.26 046000 Address: 7331 Windsor Rd Town of: Mansfield

Ellicottville Cent School:

NYS Tax & Finance School District Code:

225,000

100.00

210 - 1 Family Res Roll Sect. 1

Parcel Acreage: 2.90

Account No.

**Bank Code** 

**Estimated State Aid:** 

CNTY 21,300,484

TOWN 143,891

PROPERTY TAXPAYER'S BILL OF RIGHTS

The Total Assessed Value of this property is:

The Uniform Percentage of Value used to establish assessments in your municipality was: The assessor estimates the Full Market Value of this property as of July 1, 2015 was:

225,000 If you feel your assessment is too high, you have the right to seek a reduction in the future. For further information, please talk to your assessor or go to www.cattco.org/real\_property. Please note that the period for filing complaints

on the above assessment has passed.

For more information, call your assessor at 716/307-3959

Full Value Estimate Value Exemption Value Tax Purpose Exemption Tax Purpose Full Value Estimate Vet Com Ct 20,000 COUNTY/TOWN 20,000

PROPERTY TAXES	<u> </u>		% Change From	Taxable Assessed Value or Units	Rates per \$1000	
Taxing Purpose		Total Tax Levy	Prior Year	Tunusci i zisesseu Vuitue or einius	or per Unit	Tax Amount
County Tax - 2017		54,596,538	2.2	205,000.00	12.855235	2,635.32
Town Tax - 2017		609,801	10.4	205,000.00	5.099040	1,045.30
L.v. Fire Protection	TOTAL	21,500	0.0	225,000.00	.696210	156.65
If 65 or over, and this is your primary residence, you may be						
eligible for a Sr. Citize	en exemption.	You must apply by 3/1.				

PENALTY SCHEDULE	Penalty/Interest	Amount	<b>Total Due</b>	TOTAL TAXES DIE
Due By: 01/31/2017	0.00	3,837.27	3,837.27	TOTAL TAXES DUE
02/28/2017	38.37	3,837.27	3,875.64	
03/31/2017	76.75	3 837 27	3 914 02	

\$3,837.27

000228

\$3,837.27

Apply For Third Party Notification By: 11/01/2017

3,914.02

CHECK BOX [ ] AND RETURN ENTIRE BILL FOR RECEIPT

Bill No. 2017 TOWN & COUNTY TAXES 046000 55.001-1-10.26 RECEIVER'S STUB Mansfield Town of: Pay By: 01/31/2017 **Bank Code** 0.00 3,837,27 3.837.27 School: Ellicottville Cent 02/28/2017 38.37 3,837.27 3,875.64 Property Address: 7331 Windsor Rd TOTAL TAXES DUE

03/31/2017

Delle Donne Mark Delle Donne Linda PO Box 654 Ellicottville, NY 14731



3.837.27

76.75

\* For Fiscal Year 01/01/2017 to 12/31/2017

\* Warrant Date 01/01/2017

Bill No. Sequence No. Page No. 000229 209

209 1 of 1

### MAKE CHECKS PAYABLE TO:

Betty Jane Horning, Collector Town of Mansfield 7691 Toad Hollow Rd Little Valley, NY 14755 716-938-9360 716-257-9288

#### TO PAY IN PERSON

Monday 9:30AM-3:30PM Thursday 5PM-8PM Saturday 9AM-1PM At Mansfield Town Hall 7691 Toad Hollow Rd

Denijs Jack Denijs Monique 161 Tanglewood Rd Orchard Park, NY 14127

## SWIS S/B/L ADDRESS & LEGAL DESCRIPTION & CK DIGIT

046000 55.001-2-7.5

Address: 6471 Plum Creek Rd

**Town of:** Mansfield **School:** Ellicottville Cent

NYS Tax & Finance School District Code:

319,000

210 - 1 Family Res Roll Sect. 1

Parcel Acreage: 4.80

Account No. 0643

Bank Code

**Estimated State Aid:** 

CNTY 21,300,484

TOWN 143,891

PROPERTY TAXPAYER'S BILL OF RIGHTS

The Total Assessed Value of this property is:

The **Uniform Percentage of Value** used to establish assessments in your municipality was: 100.00

The assessor estimates the **Full Market Value** of this property **as of July 1, 2015 was:** 319,000

If you feel your assessment is too high, you have the right to seek a reduction in the future. For further information, please talk to your assessor or go to www.cattco.org/real\_property. Please note that the period for filing complaints on the above assessment has passed.

Exemption Value Tax Purpose Full Value Estimate Exemption Value Tax Purpose Full Value Estimate

PROPERTY TAXES			% Change From	Taxable Assessed Value or Units	Rates per \$1000			
Taxing Purpose		Total Tax Levy	Prior Year	Tunus Tabbesseu Vuide 62 Cinus	or per Unit	Tax Amount		
County Tax - 2017		54,596,538	2.2	319,000.00	12.855235	4,100.82		
Town Tax - 2017		609,801	10.4	319,000.00	5.099040	1,626.59		
Evil Fire Protection	TOTAL	24,291	0.0	319,000.00	.525293	167.57		
If 65 or over, and this is your primary residence, you may be								
eligible for a Sr. Citizen	eligible for a Sr. Citizen exemption. You must apply by 3/1.							

Property description(s): 02 04 07 Lot 16 Plum Creek N

For more information, call your assessor at 716/307-3959

PENALTY SCHEDULE	Penaity/Interest	<u>Amount</u>	Total Due
Due By: 01/31/2017	0.00	5,894.98	5,894.98
02/28/2017	58.95	5,894.98	5,953.93
03/31/2017	117.90	5,894.98	6,012.88

TOTAL TAXES DUE

\$5,894.98

Apply For Third Party Notification By: 11/01/2017

Taxes paid by \_\_\_\_\_CA CH

### CHECK BOX [ ] AND RETURN ENTIRE BILL FOR RECEIPT

Bill No. 000229 2017 TOWN & COUNTY TAXES 046000 55.001-2-7.5 RECEIVER'S STUB Mansfield Town of: Pay By: 01/31/2017 **Bank Code** 0.00 5,894.98 5.894.98 School: Ellicottville Cent 02/28/2017 58.95 5,894.98 5,953.93 Property Address: 6471 Plum Creek Rd TOTAL TAXES DUE 03/31/2017 117.90 5,894.98 6,012.88 \$5,894.98

Denijs Jack Denijs Monique 161 Tanglewood Rd Orchard Park, NY 14127



\* For Fiscal Year 01/01/2017 to 12/31/2017

\* Warrant Date 01/01/2017

Bill No. Sequence No.

000230 210

Page No.

1 of 1

## MAKE CHECKS PAYABLE TO:

Betty Jane Horning, Collector Town of Mansfield 7691 Toad Hollow Rd Little Valley, NY 14755 716-938-9360 716-257-9288

#### TO PAY IN PERSON

Monday 9:30AM-3:30PM Thursday 5PM-8PM Saturday 9AM-1PM At Mansfield Town Hall 7691 Toad Hollow Rd

## SWIS S/B/L ADDRESS & LEGAL DESCRIPTION & CK DIGIT

45.004-1-25.1 046000 Address: 7004 Kidney Rd Town of: Mansfield Catt-LV Central School:

NYS Tax & Finance School District Code:

55,000

100.00

55,000

210 - 1 Family Res Roll Sect. 1 4.09

Parcel Acreage: Account No.

**Bank Code** 

**Estimated State Aid:** 

CNTY 21,300,484

TOWN 143,891

## PROPERTY TAXPAYER'S BILL OF RIGHTS

Dennis John

Dennis Marcia

7571 Jersey Hollow Rd

Little Valley, NY 14755

The Total Assessed Value of this property is:

The Uniform Percentage of Value used to establish assessments in your municipality was: The assessor estimates the Full Market Value of this property as of July 1, 2015 was:

If you feel your assessment is too high, you have the right to seek a reduction in the future. For further information, please talk to your assessor or go to www.cattco.org/real\_property. Please note that the period for filing complaints

on the above assessment has passed.

For more information, call your assessor at 716/307-3959

Value Tax Purpose Full Value Estimate Value Exemption Exemption Tax Purpose Full Value Estimate

PROPERTY TAXES	<u>S</u>		% Change From	Taxable Assessed Value or Units	Rates per \$1000	
Taxing Purpose		Total Tax Levy	Prior Year		or per Unit	Tax Amount
County Tax - 2017		54,596,538	2.2	55,000.00	12.855235	707.04
Town Tax - 2017		609,801	10.4	55,000.00	5.099040	280.45
Fire	TOTAL	55,000	1.0	55,000.00	1.249200	68.71
If 65 or over, and this is your primary residence, you may be						
eligible for a Sr. Citiz	en exemption.	You must apply by 3/1.				

Property description(s): 43/44/51/52 04 07

Penalty/Interest	<u>Amount</u>	Total Due
0.00	1,056.20	1,056.20
10.56	1,056.20	1,066.76
21.12	1,056.20	1,077.32
	<b>0.00</b> 10.56	0.00 1,056.20 10.56 1,056.20

TOTAL TAXES DUE

\$1,056.20

Apply For Third Party Notification By: 11/01/2017

### CHECK BOX [ ] AND RETURN ENTIRE BILL FOR RECEIPT

Mansfield Town of: School: Catt-LV Central Property Address: 7004 Kidney Rd

Pay By: 01/31/2017

RECEIVER'S STUB 0.00 10.56 21.12

2017 TOWN & COUNTY TAXES

02/28/2017

03/31/2017

1.056.20 1,056.20 1,056.20 1.056.20 1,066.76 1,077.32

Bill No. 000230 046000 45.004-1-25.1

**Bank Code** 

TOTAL TAXES DUE

\$1,056.20

Dennis John Dennis Marcia 7571 Jersev Hollow Rd Little Valley, NY 14755



\* For Fiscal Year 01/01/2017 to 12/31/2017

\* Warrant Date 01/01/2017

Bill No. Sequence No. Page No. 000231 211

211 1 of 1

## MAKE CHECKS PAYABLE TO:

Betty Jane Horning, Collector Town of Mansfield 7691 Toad Hollow Rd Little Valley, NY 14755 716-938-9360 716-257-9288

#### TO PAY IN PERSON

Monday 9:30AM-3:30PM Thursday 5PM-8PM Saturday 9AM-1PM At Mansfield Town Hall 7691 Toad Hollow Rd

## SWIS S/B/L ADDRESS & LEGAL DESCRIPTION & CK DIGIT

046000 36.003-2-16

Address: 7751 Jersey Hollow Rd

Town of: Mansfield School: Catt-LV Central

NYS Tax & Finance School District Code:

75,000

100.00

75,000

270 - Mfg housing **Roll Sect.** 1 **Parcel Dimensions:** 175.00 X 250.00

Account No. 0148

Bank Code

**Estimated State Aid:** 

CNTY 21,300,484

TOWN 143,891

PROPERTY TAXPAYER'S BILL OF RIGHTS

Dennis Marcia

7751 Jersey Hollow Rd

Little Valley, NY 14755

Dennis John

The Total Assessed Value of this property is:

For more information, call your assessor at 716/307-3959

The **Uniform Percentage of Value** used to establish assessments in your municipality was:

The assessor estimates the **Full Market Value** of this property **as of July 1, 2015 was:** 

If you feel your assessment is too high, you have the right to seek a reduction in the future. For further information, please talk to your assessor or go to www.cattco.org/real\_property. Please note that the period for filing complaints on the above assessment has passed.

Exemption Value Tax Purpose Full Value Estimate Exemption Value Tax Purpose Full Value Estimate

PROPERTY TAXES  Taxing Purpose		Total Tax Levy	% Change From <u>Prior Year</u>	Taxable Assessed Value or Units	Rates per \$1000 or per Unit	Tax Amount
County Tax - 2017		54,596,538	2.2	75,000.00	12.855235	964.14
Town Tax - 2017		609,801	10.4	75,000.00	5.099040	382.43
Fire	TOTAL	55,000	1.0	75,000.00	1.249200	93.69
If 65 or over, and this is your primary residence, you may be						
eligible for a Sr. Citizen	exemption. Y	ou must apply by 3/1.				

Property description(s): 63 04 07

PENALTY SCHEDULE	renaity/interest	Amount	1 otal Due
Due By: 01/31/2017	0.00	1,440.26	1,440.26
02/28/2017	14.40	1,440.26	1,454.66
03/31/2017	28.81	1,440.26	1,469.07

TOTAL TAXES DUE

\$1,440.26

Apply For Third Party Notification By: 11/01/2017

Taxes paid by \_\_\_\_\_CA CI

### CHECK BOX [ ] AND RETURN ENTIRE BILL FOR RECEIPT

Bill No. 000231 2017 TOWN & COUNTY TAXES 046000 RECEIVER'S STUB 36.003-2-16 Mansfield Town of: Pay By: 01/31/2017 **Bank Code** 0.00 1,440.26 1,440.26 School: Catt-LV Central 02/28/2017 14.40 1,440.26 1,454.66 Property Address: TOTAL TAXES DUE 7751 Jersey Hollow Rd 1,440.26 03/31/2017 28.81 1,469.07 \$1,440.26

Dennis Marcia Dennis John 7751 Jersey Hollow Rd Little Valley, NY 14755



\* For Fiscal Year 01/01/2017 to 12/31/2017

\* Warrant Date 01/01/2017

Bill No. Sequence No.

000232 212

Page No.

1 of 1

### MAKE CHECKS PAYABLE TO:

Betty Jane Horning, Collector Town of Mansfield 7691 Toad Hollow Rd Little Valley, NY 14755 716-938-9360 716-257-9288

#### TO PAY IN PERSON

Monday 9:30AM-3:30PM Thursday 5PM-8PM Saturday 9AM-1PM At Mansfield Town Hall 7691 Toad Hollow Rd

# SWIS S/B/L ADDRESS & LEGAL DESCRIPTION & CK DIGIT

46.001-1-9.5 046000 Address: 7232 Maples Rd Town of: Mansfield Ellicottville Cent School:

NYS Tax & Finance School District Code:

208,000

210 - 1 Family Res Roll Sect. 1 Parcel Acreage: 3.00

Account No.

**Bank Code** 

**Estimated State Aid:** 

CNTY 21,300,484

TOWN 143,891

PROPERTY TAXPAYER'S BILL OF RIGHTS

DeOrbe Inigo

Hughey Elisa PO Box 1735

Ellicottville, NY 14731

The Total Assessed Value of this property is:

The Uniform Percentage of Value used to establish assessments in your municipality was:

100.00 The assessor estimates the Full Market Value of this property as of July 1, 2015 was: 208,000

If you feel your assessment is too high, you have the right to seek a reduction in the future. For further information, please talk to your assessor or go to www.cattco.org/real\_property. Please note that the period for filing complaints on the above assessment has passed.

Value Tax Purpose Full Value Estimate Value Exemption Exemption Tax Purpose Full Value Estimate

PROPERTY TAXES <u>Taxing Purpose</u>	Total Tax Levy	% Change From <u>Prior Year</u>	<b>Taxable Assessed Value or Units</b>	Rates per \$1000 or per Unit	Tax Amount
County Tax - 2017	54,596,538	2.2	208,000.00	12.855235	2,673.89
Town Tax - 2017	609,801	10.4	208,000.00	5.099040	1,060.60
Fire TOTAL  If 65 or over, and this is your prima	55,000 ary residence, you may be	1.0	208,000.00	1.249200	259.83

eligible for a Sr. Citizen exemption. You must apply by 3/1. For more information, call your assessor at 716/307-3959

Property description(s): 13 04 07

PENALTY SCHEDULE	Penalty/Interest	<u>Amount</u>	Total Due	n
Due By: 01/31/2017	0.00	3,994.32	3,994.32	J
02/28/2017	39.94	3,994.32	4,034.26	
03/31/2017	79.89	3,994.32	4,074.21	

TOTAL TAXES DUE

\$3,994.32

Apply For Third Party Notification By: 11/01/2017

#### CHECK BOX [ ] AND RETURN ENTIRE BILL FOR RECEIPT

Bill No. 000232 2017 TOWN & COUNTY TAXES 046000 46.001-1-9.5 RECEIVER'S STUB Mansfield Town of: Pay By: 01/31/2017 **Bank Code** 0.00 3,994.32 3,994.32 School: Ellicottville Cent 02/28/2017 39.94 3,994.32 4,034.26 Property Address: TOTAL TAXES DUE 7232 Maples Rd 03/31/2017 79.89 3,994.32 4,074.21 \$3,994.32

DeOrbe Inigo Hughey Elisa PO Box 1735 Ellicottville, NY 14731



\* For Fiscal Year 01/01/2017 to 12/31/2017

\* Warrant Date 01/01/2017

Bill No. Sequence No.

000233 213 1 of 1

Page No.

#### MAKE CHECKS PAYABLE TO: TO

Betty Jane Horning, Collector Town of Mansfield 7691 Toad Hollow Rd Little Valley, NY 14755 716-938-9360 716-257-9288

#### TO PAY IN PERSON

Monday 9:30AM-3:30PM Thursday 5PM-8PM Saturday 9AM-1PM At Mansfield Town Hall 7691 Toad Hollow Rd

# SWIS S/B/L ADDRESS & LEGAL DESCRIPTION & CK DIGIT

046000 55.001-1-16.6Address: 7444 Dublin RdTown of: MansfieldSchool: Ellicottville Cent

NYS Tax & Finance School District Code:

210 - 1 Family Res Roll Sect. 1

13.38

Parcel Acreage:
Account No. 0656

account No. 0030

Bank Code

**Estimated State Aid:** CNTY 21,300,484

320,000

100.00

320,000

TOWN 143,891

PROPERTY TAXPAYER'S BILL OF RIGHTS

L6L 6T5

The Total Assessed Value of this property is:

For more information, call your assessor at 716/307-3959

The Uniform Percentage of Value used to establish assessments in your municipality was:

Dermott Evelvn Louise

172 Creek Path Ave Oakville, Ont, Canada

The assessor estimates the Full Market Value of this property as of July 1, 2015 was:

If you feel your assessment is too high, you have the right to seek a reduction in the future. For further information, please talk to your assessor or go to www.cattco.org/real\_property. Please note that the period for filing complaints on the above assessment has passed.

Exemption Value Tax Purpose Full Value Estimate Exemption Value Tax Purpose Full Value Estimate

PROPERTY TAXES <u>Taxing Purpose</u>	Total Tax Levy	% Change From <u>Prior Year</u>	Taxable Assessed Value or Units	Rates per \$1000 or per Unit	Tax Amount
County Tax - 2017	54,596,538	2.2	320,000.00	12.855235	4,113.68
Town Tax - 2017	609,801	10.4	320,000.00	5.099040	1,631.69
L.v. Fire Protection TOTAL	21,500	0.0	320,000.00	.696210	222.79
If 65 or over, and this is your primary residence, you may be eligible for a Sr. Citizen exemption. You must apply by 3/1.					

Property description(s): 17 04 07

PENALTY SCHED	OULE <u>Penalty/Interest</u>	<u>Amount</u>	Total Due
Due By: 01/31/2017	0.00	5,968.16	5,968.16
02/28/2017	59.68	5,968.16	6,027.84
03/31/2017	119.36	5,968.16	6,087.52

TOTAL TAXES DUE

\$5,968.16

Apply For Third Party Notification By: 11/01/2017

Taxes paid by \_\_\_\_\_CA CH

### CHECK BOX [ ] AND RETURN ENTIRE BILL FOR RECEIPT

2017 TOWN & COUNTY TAXES RECEIVER'S STUB Mansfield Town of: Pay By: 01/31/2017 0.00 5.968.16 5,968.16 School: Ellicottville Cent 02/28/2017 59.68 5,968.16 6,027.84 Property Address: 7444 Dublin Rd 03/31/2017 119.36 5,968.16 6,087.52

Dermott Evelyn Louise 172 Creek Path Ave Oakville, Ont, Canada L6L 6T5



\_\_\_\_\_

Bill No. 000233 046000 55.001-1-16.6

**Bank Code** 

TOTAL TAXES DUE

\$5,968.16

\* For Fiscal Year 01/01/2017 to 12/31/2017

\* Warrant Date 01/01/2017

Bill No. Sequence No.

000234 214

Page No.

1 of 1

## MAKE CHECKS PAYABLE TO:

Betty Jane Horning, Collector Town of Mansfield 7691 Toad Hollow Rd Little Valley, NY 14755 716-938-9360 716-257-9288

#### TO PAY IN PERSON

Monday 9:30AM-3:30PM Thursday 5PM-8PM Saturday 9AM-1PM At Mansfield Town Hall 7691 Toad Hollow Rd

Dery Kenneth Dery Linda 9671 Smith Rd Waite Hill, OH 44094

## SWIS S/B/L ADDRESS & LEGAL DESCRIPTION & CK DIGIT

46.003-1-21.12 046000 Address: 6584 Plum Creek Rd

Town of: Mansfield Ellicottville Cent School:

NYS Tax & Finance School District Code: 210 - 1 Family Res Roll Sect. 1

**Parcel Dimensions:** 200.00 X 0.00

Account No.

**Bank Code** 

**Estimated State Aid:** 

265,000

100.00

265,000

CNTY 21,300,484

TOWN 143,891

PROPERTY TAXPAYER'S BILL OF RIGHTS

The Total Assessed Value of this property is:

The Uniform Percentage of Value used to establish assessments in your municipality was: The assessor estimates the Full Market Value of this property as of July 1, 2015 was:

If you feel your assessment is too high, you have the right to seek a reduction in the future. For further information, please talk to your assessor or go to www.cattco.org/real\_property. Please note that the period for filing complaints on the above assessment has passed.

Value Tax Purpose Full Value Estimate Value Exemption Exemption Tax Purpose Full Value Estimate

PROPERTY TAXES		% Change From	Taxable Assessed Value or Units	Rates per \$1000	
Taxing Purpose	Total Tax Levy	Prior Year		or per Unit	Tax Amount
County Tax - 2017	54,596,538	2.2	265,000.00	12.855235	3,406.64
Town Tax - 2017	609,801	10.4	265,000.00	5.099040	1,351.25
Evil Fire Protection TOTAL	24,291	0.0	265,000.00	.525293	139.20
If 65 or over, and this is your primary residence, you may be					
eligible for a Sr. Citizen exemption. You must apply by 3/1.					

Property description(s): 03 04 07 Lot 24 Plum Creek N

For more information, call your assessor at 716/307-3959

PENALTY SCHEDULE	Penaity/Interest	<u>Amount</u>	Total Due
Due By: 01/31/2017	0.00	4,897.09	4,897.09
02/28/2017	48.97	4,897.09	4,946.06
03/31/2017	97.94	4,897.09	4,995.03

TOTAL TAXES DUE

\$4,897.09

Apply For Third Party Notification By: 11/01/2017

#### CHECK BOX [ ] AND RETURN ENTIRE BILL FOR RECEIPT

Bill No. 000234 2017 TOWN & COUNTY TAXES 046000 46.003-1-21.12 RECEIVER'S STUB Mansfield Town of: Pay By: 01/31/2017 **Bank Code** 0.00 4.897.09 4.897.09 School: Ellicottville Cent 02/28/2017 48.97 4,897.09 4,946.06 TOTAL TAXES DUE Property Address: 6584 Plum Creek Rd 97.94 03/31/2017 4,897.09 4,995.03 \$4,897.09

Dery Kenneth Dery Linda 9671 Smith Rd Waite Hill, OH 44094



\* For Fiscal Year 01/01/2017 to 12/31/2017

\* Warrant Date 01/01/2017

Bill No. Sequence No.

000235 215

Page No. 1 of 1

### MAKE CHECKS PAYABLE TO:

Betty Jane Horning, Collector Town of Mansfield 7691 Toad Hollow Rd Little Valley, NY 14755 716-938-9360 716-257-9288

#### TO PAY IN PERSON

Monday 9:30AM-3:30PM Thursday 5PM-8PM Saturday 9AM-1PM At Mansfield Town Hall 7691 Toad Hollow Rd

SWIS S/B/L ADDRESS & LEGAL DESCRIPTION & CK DIGIT

46.003-1-21.13 046000 Address: Plum Creek Rd Town of: Mansfield Ellicottville Cent School:

NYS Tax & Finance School District Code:

314 - Rural vac<10 Roll Sect. 1 **Parcel Dimensions:** 200.00 X 0.00

Account No.

**Bank Code** 

**Estimated State Aid:** 

CNTY 21,300,484 TOWN 143,891

50,000

100.00

PROPERTY TAXPAYER'S BILL OF RIGHTS

Dery Kenneth

Waite Hill, OH 44094

Dery Linda 9671 Smith Rd

The Total Assessed Value of this property is:

The Uniform Percentage of Value used to establish assessments in your municipality was: The assessor estimates the Full Market Value of this property as of July 1, 2015 was:

50,000 If you feel your assessment is too high, you have the right to seek a reduction in the future. For further information, please talk to your assessor or go to www.cattco.org/real\_property. Please note that the period for filing complaints

on the above assessment has passed.

Value Tax Purpose Full Value Estimate Value Exemption Exemption Tax Purpose Full Value Estimate

PROPERTY TAXES		% Change From	Taxable Assessed Value or Units	Rates per \$1000		
Taxing Purpose	Total Tax Levy	Prior Year		or per Unit	Tax Amount	
County Tax - 2017	54,596,538	2.2	50,000.00	12.855235	642.76	
Town Tax - 2017	609,801	10.4	50,000.00	5.099040	254.95	
Evil Fire Protection TOTAL	24,291	0.0	50,000.00	.525293	26.26	
If 65 or over, and this is your primary residence, you may be						
eligible for a Sr. Citizen exemption. You must apply by 3/1.						

For more information, call your assessor at 716/307-3959

Property description(s): 03 04 07 Lot 23 Plum Creek N

PENALTY SCHEDULE	Penalty/Interest	<b>Amount</b>	<b>Total Due</b>
Due By: 01/31/2017	0.00	923.97	923.97
02/28/2017	9.24	923.97	933.21
03/31/2017	18.48	923.97	942.45

TOTAL TAXES DUE

\$923.97

Apply For Third Party Notification By: 11/01/2017

### CHECK BOX [ ] AND RETURN ENTIRE BILL FOR RECEIPT

Bill No. 2017 TOWN & COUNTY TAXES 000235 046000 46.003-1-21.13 RECEIVER'S STUB Mansfield Town of: Pay By: 01/31/2017 **Bank Code** 0.00 923.97 923.97 School: Ellicottville Cent 02/28/2017 9.24 923.97 933.21 Property Address: Plum Creek Rd TOTAL TAXES DUE 03/31/2017 18.48 923.97 942.45 \$923.97

Dery Kenneth Dery Linda 9671 Smith Rd Waite Hill, OH 44094



\* For Fiscal Year 01/01/2017 to 12/31/2017

PROPERTY TAXPAYER'S BILL OF RIGHTS

\* Warrant Date 01/01/2017

Bill No. Sequence No. Page No.

000236 216

1 of 1

Roll Sect. 1

#### SWIS S/B/L ADDRESS & LEGAL DESCRIPTION & CK DIGIT TO PAY IN PERSON 45.004-1-25.5 046000

Address:

Town of:

**School:** 

MAKE CHECKS PAYABLE TO: Betty Jane Horning, Collector Town of Mansfield 7691 Toad Hollow Rd Little Valley, NY 14755 716-938-9360 716-257-9288

Monday 9:30AM-3:30PM Thursday 5PM-8PM Saturday 9AM-1PM At Mansfield Town Hall 7691 Toad Hollow Rd

260 - Seasonal res Dietl Christine M Parcel Acreage: 28 Kingswood Dr Cheektowaga, NY 14225

12.40 Account No.

Shuppenhouer Rd

Catt-LV Central

NYS Tax & Finance School District Code:

Mansfield

**Bank Code** 

CNTY 21,300,484 **Estimated State Aid:** TOWN 143,891

The Total Assessed Value of this property is: 131.700 The Uniform Percentage of Value used to establish assessments in your municipality was: 100.00 The assessor estimates the Full Market Value of this property as of July 1, 2015 was: 131,700

If you feel your assessment is too high, you have the right to seek a reduction in the future. For further information, please talk to your assessor or go to www.cattco.org/real\_property. Please note that the period for filing complaints on the above assessment has passed.

Value Tax Purpose Full Value Estimate Value Exemption Exemption Tax Purpose Full Value Estimate

PROPERTY TAXES		% Change From	Taxable Assessed Value or Units	Rates per \$1000				
Taxing Purpose	Total Tax Levy	Prior Year		or per Unit	Tax Amount			
County Tax - 2017	54,596,538	2.2	131,700.00	12.855235	1,693.03			
Town Tax - 2017	609,801	10.4	131,700.00	5.099040	671.54			
L.v. Fire Protection TOTAL	21,500	0.0	131,700.00	.696210	91.69			
If 65 or over, and this is your primary residence, you may be								
eligible for a Sr. Citizen exemption. You must apply by 3/1.								
For more information, call your assessor at 716/307-3959								

Property description(s): 51 04 07

PENA	ALTY SCHEDULE	Penaity/Interest	Amount	Total Due	TOTAL TAVEC DIE
Due !	By: 01/31/2017	0.00	2,456.26	2,456.26	TOTAL TAXES DUE
	02/28/2017	24.56	2,456.26	2,480.82	
	03/31/2017	49.13	2,456.26	2,505.39	

\$2,456.26

Apply For Third Party Notification By: 11/01/2017

### CHECK BOX [ ] AND RETURN ENTIRE BILL FOR RECEIPT

Bill No. 000236 2017 TOWN & COUNTY TAXES 046000 45.004-1-25.5 RECEIVER'S STUB Mansfield Town of: Pay By: 01/31/2017 Bank Code 0.00 2,456,26 2,456.26 School: Catt-LV Central 02/28/2017 24.56 2,456.26 2,480.82 Property Address: TOTAL TAXES DUE Shuppenhouer Rd 49.13 2,456.26 2,505.39 03/31/2017 \$2,456.26

Dietl Christine M 28 Kingswood Dr Cheektowaga, NY 14225



\* For Fiscal Year 01/01/2017 to 12/31/2017

\* Warrant Date 01/01/2017

Bill No. Sequence No.

000237 217

Page No. 1 of 1

#### MAKE CHECKS PAYABLE TO:

Betty Jane Horning, Collector Town of Mansfield 7691 Toad Hollow Rd Little Valley, NY 14755 716-938-9360 716-257-9288

#### TO PAY IN PERSON

Monday 9:30AM-3:30PM Thursday 5PM-8PM Saturday 9AM-1PM At Mansfield Town Hall 7691 Toad Hollow Rd

45.002-1-27 046000

Address: 7240 California Hill Rd

Town of: Mansfield Ellicottville Cent School:

NYS Tax & Finance School District Code:

SWIS S/B/L ADDRESS & LEGAL DESCRIPTION & CK DIGIT

270 - Mfg housing Roll Sect. 1

Parcel Acreage: Account No.

76.45

**Bank Code** 

**Estimated State Aid:** 

CNTY 21,300,484

TOWN 143,891

PROPERTY TAXPAYER'S BILL OF RIGHTS

Dietz Douglas

7240 California Hill Rd Little Valley, NY 14755

The Total Assessed Value of this property is:

66,000 The Uniform Percentage of Value used to establish assessments in your municipality was: 100.00 The assessor estimates the Full Market Value of this property as of July 1, 2015 was: 66,000

If you feel your assessment is too high, you have the right to seek a reduction in the future. For further information, please talk to your assessor or go to www.cattco.org/real\_property. Please note that the period for filing complaints

on the above assessment has passed.

For more information, call your assessor at 716/307-3959

Value Tax Purpose Full Value Estimate Value Exemption Exemption Tax Purpose Full Value Estimate

PROPERTY TAXES Taxing Purpose	<u>S</u>	<u>Total Tax Levy</u>	% Change From <u>Prior Year</u>	Taxable Assessed Value or Units	Rates per \$1000 or per Unit	Tax Amount
County Tax - 2017		54,596,538	2.2	66,000.00	12.855235	848.45
Town Tax - 2017		609,801	10.4	66,000.00	5.099040	336.54
Fire	TOTAL	55,000	1.0	66,000.00	1.249200	82.45
If 65 or over, and this is your primary residence, you may be eligible for a Sr. Citizen exemption. You must apply by 3/1.						

Property description(s): 38 04 07

Ff 966.90

PENALTY SCHEDULE	Penalty/Interest	<b>Amount</b>	<b>Total Due</b>	
Due By: 01/31/2017	0.00	1,267.44	1,267.44	
02/28/2017	12.67	1,267.44	1,280.11	
03/31/2017	25.35	1,267.44	1,292.79	

TOTAL TAXES DUE

\$1,267.44

\$1,267.44

Apply For Third Party Notification By: 11/01/2017

## CHECK BOX [ ] AND RETURN ENTIRE BILL FOR RECEIPT

Bill No. 000237 2017 TOWN & COUNTY TAXES 046000 RECEIVER'S STUB 45.002-1-27 Mansfield Town of: Pay By: 01/31/2017 **Bank Code** 0.00 1,267,44 1,267,44 School: Ellicottville Cent 02/28/2017 12.67 1,267.44 1,280.11 Property Address: 7240 California Hill Rd TOTAL TAXES DUE 03/31/2017 25.35 1,267.44 1,292.79

Dietz Douglas 7240 California Hill Rd Little Valley, NY 14755

\* For Fiscal Year 01/01/2017 to 12/31/2017

\* Warrant Date 01/01/2017

Bill No. Sequence No.

000238 218

Page No.

1 of 1

# MAKE CHECKS PAYABLE TO:

Betty Jane Horning, Collector Town of Mansfield 7691 Toad Hollow Rd Little Valley, NY 14755 716-938-9360 716-257-9288

#### TO PAY IN PERSON

Monday 9:30AM-3:30PM Thursday 5PM-8PM Saturday 9AM-1PM At Mansfield Town Hall 7691 Toad Hollow Rd

DiGaetano John M DiGaetano Jennifer C 290 Stottle Rd Socksville, NY 14546

# SWIS S/B/L ADDRESS & LEGAL DESCRIPTION & CK DIGIT

45.001-2-24.1 046000

Address: 8680 Krager Hill Rd

Town of: Mansfield Catt-LV Central School:

NYS Tax & Finance School District Code:

240 - Rural res Roll Sect. 1

60.35

Parcel Acreage:

Account No. 0435

**Bank Code** 

CNTY 21,300,484 **Estimated State Aid:** 

135.000

100.00

135.000

TOWN 143,891

PROPERTY TAXPAYER'S BILL OF RIGHTS

The Total Assessed Value of this property is:

The Uniform Percentage of Value used to establish assessments in your municipality was:

For more information, call your assessor at 716/307-3959

The assessor estimates the Full Market Value of this property as of July 1, 2015 was:

If you feel your assessment is too high, you have the right to seek a reduction in the future. For further information, please talk to your assessor or go to www.cattco.org/real\_property. Please note that the period for filing complaints on the above assessment has passed.

Value Tax Purpose Full Value Estimate Value Exemption Exemption Tax Purpose Full Value Estimate

PROPERTY TAXES  Taxing Purpose	<u>Total '</u>	Tax Lev <u>y</u>	% Change From <u>Prior Year</u>	Taxable Assessed Value or Units	Rates per \$1000 or per Unit	Tax Amount
County Tax - 2017	5	4,596,538	2.2	135,000.00	12.855235	1,735.46
Town Tax - 2017		609,801	10.4	135,000.00	5.099040	688.37
L.v. Fire Protection T	OTAL	21,500	0.0	135,000.00	.696210	93.99
If 65 or over, and this is your primary residence, you may be eligible for a Sr. Citizen exemption. You must apply by 3/1.						

Property description(s): 61 04 07

PENALTY SCHEDULE	renaity/interest	Amount	1 otal Due
Due By: 01/31/2017	0.00	2,517.82	2,517.82
02/28/2017	25.18	2,517.82	2,543.00
03/31/2017	50.36	2,517.82	2,568.18

TOTAL TAXES DUE

\$2,517.82

Apply For Third Party Notification By: 11/01/2017

## CHECK BOX [ ] AND RETURN ENTIRE BILL FOR RECEIPT

Bill No. 000238 2017 TOWN & COUNTY TAXES 046000 45.001-2-24.1 RECEIVER'S STUB Mansfield Town of: Pay By: 01/31/2017 **Bank Code** 0.00 2,517.82 2,517.82 School: Catt-LV Central 02/28/2017 25.18 2,517.82 2,543.00 Property Address: TOTAL TAXES DUE 8680 Krager Hill Rd 03/31/2017 50.36 2,568.18 2.517.82 \$2,517.82

DiGaetano John M DiGaetano Jennifer C 290 Stottle Rd Socksville, NY 14546



\* For Fiscal Year 01/01/2017 to 12/31/2017

\* Warrant Date 01/01/2017

Bill No. Sequence No.

000239 219

Page No.

1 of 1

# MAKE CHECKS PAYABLE TO:

Betty Jane Horning, Collector Town of Mansfield 7691 Toad Hollow Rd Little Valley, NY 14755 716-938-9360 716-257-9288

#### TO PAY IN PERSON

Monday 9:30AM-3:30PM Thursday 5PM-8PM Saturday 9AM-1PM At Mansfield Town Hall 7691 Toad Hollow Rd

Ditcher Glenn M Ditcher Shirley

6893 Hencoop Hollow Rd Ellicottville, NY 14731

# SWIS S/B/L ADDRESS & LEGAL DESCRIPTION & CK DIGIT

46.003-1-6.1 046000

Address: 6893 Hencoop Hollow Rd

Town of: Mansfield Ellicottville Cent School:

NYS Tax & Finance School District Code:

240 - Rural res Roll Sect. 1

Parcel Acreage: 0118

Account No.

**Bank Code** 

CNTY 21,300,484 **Estimated State Aid:** 

1.40

TOWN 143,891

PROPERTY TAXPAYER'S BILL OF RIGHTS The Total Assessed Value of this property is:

147,100 The Uniform Percentage of Value used to establish assessments in your municipality was: 100.00 The assessor estimates the Full Market Value of this property as of July 1, 2015 was: 147,100

If you feel your assessment is too high, you have the right to seek a reduction in the future. For further information, please talk to your assessor or go to www.cattco.org/real\_property. Please note that the period for filing complaints on the above assessment has passed.

For more information, call your assessor at 716/307-3959

Value Tax Purpose Full Value Estimate Value Exemption Exemption Tax Purpose Full Value Estimate Vet Com Ct 20,000 COUNTY/TOWN 20,000

PROPERTY TAXES <u>Taxing Purpose</u>	Total Tax Levy	% Change From <u>Prior Year</u>	Taxable Assessed Value or Units	Rates per \$1000 or per Unit	Tax Amount	
County Tax - 2017	54,596,538	2.2	127,100.00	12.855235	1,633.90	
Town Tax - 2017	609,801	10.4	127,100.00	5.099040	648.09	
Evil Fire Protection TOTAL	24,291	0.0	147,100.00	.525293	77.27	
If 65 or over, and this is your primary residence, you may be						
eligible for a Sr. Citizen exemption. You must apply by 3/1.						

Property description(s): 12 04 07

PENALTY SCHEDULE	Penalty/Interest	Amount	Total Due
Due By: 01/31/2017	0.00	2,359.26	2,359.26
02/28/2017	23.59	2,359.26	2,382.85
03/31/2017	47.19	2,359.26	2,406.45

TOTAL TAXES DUE

\$2,359.26

Apply For Third Party Notification By: 11/01/2017

## CHECK BOX [ ] AND RETURN ENTIRE BILL FOR RECEIPT

Bill No. 000239 2017 TOWN & COUNTY TAXES 046000 46.003-1-6.1 RECEIVER'S STUB Mansfield Town of: Pay By: 01/31/2017 **Bank Code** 0.00 2,359,26 2,359.26 School: Ellicottville Cent 02/28/2017 23.59 2,359.26 2,382.85 Property Address: TOTAL TAXES DUE 6893 Hencoop Hollow Rd 03/31/2017 47.19 2,359.26 2,406.45 \$2,359.26

Ditcher Glenn M Ditcher Shirley 6893 Hencoop Hollow Rd Ellicottville, NY 14731



\* For Fiscal Year 01/01/2017 to 12/31/2017

Dixon Martin J

Brantford, Ont, Canada

96 Nelson St PO Box 367

PROPERTY TAXPAYER'S BILL OF RIGHTS

N3T 5N3

\* Warrant Date 01/01/2017

Bill No. Sequence No.

000240 220

Page No.

1 of 1

## MAKE CHECKS PAYABLE TO:

Betty Jane Horning, Collector Town of Mansfield 7691 Toad Hollow Rd Little Valley, NY 14755 716-938-9360 716-257-9288

#### TO PAY IN PERSON

Monday 9:30AM-3:30PM Thursday 5PM-8PM Saturday 9AM-1PM At Mansfield Town Hall 7691 Toad Hollow Rd

Ellicottville Cent NYS Tax & Finance School District Code:

Westmont Ridge

SWIS S/B/L ADDRESS & LEGAL DESCRIPTION & CK DIGIT

55.001-2-32.6

Mansfield

311 - Res vac land Roll Sect. 1 0.50

Parcel Acreage: Account No.

046000

Address:

Town of:

School:

**Bank Code** 

CNTY 21,300,484 **Estimated State Aid:** TOWN 143,891

The Total Assessed Value of this property is: 136,500 The Uniform Percentage of Value used to establish assessments in your municipality was: 100.00 The assessor estimates the Full Market Value of this property as of July 1, 2015 was: 136,500

If you feel your assessment is too high, you have the right to seek a reduction in the future. For further information, please talk to your assessor or go to www.cattco.org/real\_property. Please note that the period for filing complaints on the above assessment has passed.

Value Tax Purpose Full Value Estimate Value Exemption Exemption Tax Purpose Full Value Estimate

PROPERTY TAXES		% Change From	Taxable Assessed Value or Units	Rates per \$1000	
Taxing Purpose	Total Tax Levy	Prior Year	Tunus Tassesseu Vunue of China	or per Unit	Tax Amount
County Tax - 2017	54,596,538	2.2	136,500.00	12.855235	1,754.74
Town Tax - 2017	609,801	10.4	136,500.00	5.099040	696.02
Evil Fire Protection T	OTAL 24,291	0.0	136,500.00	.525293	71.70
If 65 or over, and this is your primary residence, you may be					
eligible for a Sr. Citizen exemption. You must apply by 3/1.					
For more information, call your assessor at 716/307-3959					

PENALTY SCHEDULE	Penalty/Interest	Amount	<b>Total Due</b>	TOTAL TAXES DUE	\$2 <b>5</b> 22 46
Due By: 01/31/2017	0.00	2,522.46	2,522.46	IUIAL IAAES DUE	\$2,522.46
02/28/2017	25.22	2,522.46	2,547.68		
03/31/2017	50.45	2,522.46	2,572.91		

Apply For Third Party Notification By: 11/01/2017

#### CHECK BOX [ ] AND RETURN ENTIRE BILL FOR RECEIPT

Bill No. 000240 2017 TOWN & COUNTY TAXES 046000 55.001-2-32.6 RECEIVER'S STUB Mansfield Town of: Pay By: 01/31/2017 **Bank Code** 0.00 2,522,46 2,522,46 School: Ellicottville Cent 02/28/2017 25.22 2,522.46 2,547.68 Property Address: TOTAL TAXES DUE Westmont Ridge 03/31/2017 50.45 2,522.46 2,572.91 \$2,522.46

Dixon Martin J 96 Nelson St PO Box 367 Brantford, Ont, Canada N3T 5N3



\* For Fiscal Year 01/01/2017 to 12/31/2017

\* Warrant Date 01/01/2017

Bill No. Sequence No.

000241 221

Page No.

1 of 1

#### MAKE CHECKS PAYABLE TO:

Betty Jane Horning, Collector Town of Mansfield 7691 Toad Hollow Rd Little Valley, NY 14755 716-938-9360 716-257-9288

#### TO PAY IN PERSON

Monday 9:30AM-3:30PM Thursday 5PM-8PM Saturday 9AM-1PM At Mansfield Town Hall 7691 Toad Hollow Rd

Donner Mary A 6705 Toad Hollow Rd Little Valley, NY 14755

# SWIS S/B/L ADDRESS & LEGAL DESCRIPTION & CK DIGIT

45.018-1-44 046000

Address: 6705 Toad Hollow Rd

Town of: Mansfield Catt-LV Central School:

NYS Tax & Finance School District Code:

270 - Mfg housing Roll Sect. 1

10.50

Parcel Acreage:

Account No.

**Bank Code** 

CNTY 21,300,484 **Estimated State Aid:** 

65,200

100.00

65,200

TOWN 143,891

PROPERTY TAXPAYER'S BILL OF RIGHTS The Total Assessed Value of this property is:

The Uniform Percentage of Value used to establish assessments in your municipality was: The assessor estimates the Full Market Value of this property as of July 1, 2015 was:

If you feel your assessment is too high, you have the right to seek a reduction in the future. For further information, please talk to your assessor or go to www.cattco.org/real\_property. Please note that the period for filing complaints on the above assessment has passed.

Value Tax Purpose Full Value Estimate Value Exemption Exemption Tax Purpose Full Value Estimate

PROPERTY TAXES		% Change From	Taxable Assessed Value or Units	Rates per \$1000	
Taxing Purpose	Total Tax Levy	Prior Year		or per Unit	Tax Amount
County Tax - 2017	54,596,538	2.2	65,200.00	12.855235	838.16
Town Tax - 2017	609,801	10.4	65,200.00	5.099040	332.46
L.v. Fire Protection TOTA	L 21,500	0.0	65,200.00	.696210	45.39
If 65 or over, and this is your primary residence, you may be					
eligible for a Sr. Citizen exemption. You must apply by 3/1.					
For more information, call your assessor at 716/307-3959					

Property description(s): 59 04 07 Indian Village Sub Div

Penaity/Interest	Amount	<u> 1 otai Due</u>
0.00	1,216.01	1,216.01
12.16	1,216.01	1,228.17
24.32	1,216.01	1,240.33
	<b>0.00</b> 12.16	0.00         1,216.01           12.16         1,216.01

TOTAL TAXES DUE

\$1,216.01

Apply For Third Party Notification By: 11/01/2017

## CHECK BOX [ ] AND RETURN ENTIRE BILL FOR RECEIPT

Bill No. 000241 2017 TOWN & COUNTY TAXES 046000 RECEIVER'S STUB 45.018-1-44 Mansfield Town of: Pay By: 01/31/2017 **Bank Code** 0.00 1.216.01 1,216.01 School: Catt-LV Central 02/28/2017 12.16 1,216.01 1,228.17 Property Address: 6705 Toad Hollow Rd TOTAL TAXES DUE 24.32 1,240.33 03/31/2017 1,216.01 \$1,216.01

Donner Mary A 6705 Toad Hollow Rd Little Valley, NY 14755



\* For Fiscal Year 01/01/2017 to 12/31/2017

\* Warrant Date 01/01/2017

Bill No. Sequence No.

000242

Page No.

222 1 of 1

## MAKE CHECKS PAYABLE TO:

Betty Jane Horning, Collector Town of Mansfield 7691 Toad Hollow Rd Little Valley, NY 14755 716-938-9360 716-257-9288

#### TO PAY IN PERSON

Monday 9:30AM-3:30PM Thursday 5PM-8PM Saturday 9AM-1PM At Mansfield Town Hall 7691 Toad Hollow Rd

Donovan Celeste 48 Mine Brook Rd Coltsneck, NJ 07722

# SWIS S/B/L ADDRESS & LEGAL DESCRIPTION & CK DIGIT

46.003-1-46.2 046000 Address: Watson Rd Town of: Mansfield Ellicottville Cent School:

NYS Tax & Finance School District Code:

314 - Rural vac<10 Roll Sect. 1 4.85

Parcel Acreage: Account No.

**Bank Code** 

CNTY 21,300,484 **Estimated State Aid:** 30,600

TOWN 143,891

PROPERTY TAXPAYER'S BILL OF RIGHTS

The Total Assessed Value of this property is:

The Uniform Percentage of Value used to establish assessments in your municipality was: 100.00 The assessor estimates the Full Market Value of this property as of July 1, 2015 was: 30,600

If you feel your assessment is too high, you have the right to seek a reduction in the future. For further information, please talk to your assessor or go to www.cattco.org/real\_property. Please note that the period for filing complaints

on the above assessment has passed.

Value Tax Purpose Full Value Estimate Value Exemption Exemption Tax Purpose Full Value Estimate

PROPERTY TAXES <u>Taxing Purpose</u>	<u>S</u>	Total Tax Levy	% Change From <u>Prior Year</u>	<b>Taxable Assessed Value or Units</b>	Rates per \$1000 or per Unit	Tax Amount
County Tax - 2017		54,596,538	2.2	30,600.00	12.855235	393.37
Town Tax - 2017		609,801	10.4	30,600.00	5.099040	156.03
School Relevy						282.55
Evil Fire Protection	TOTAL	24,291	0.0	30,600.00	.525293	16.07
If 65 or over, and this is your primary residence, you may be						

eligible for a Sr. Citizen exemption. You must apply by 3/1. For more information, call your assessor at 716/307-3959 Taxes from one or more prior levies remain due and owing.

For payment information contact the County Treasurers

Office at 716/701-3296 or 716/938-2290.

CONTINUED FAILURE TO PAY ALL OF THE TAXES LEVIED AGAINST THE

PROPERTY WILL RESULT IN THE LOSS OF YOUR PROPERTY.

Property description(s): 19/20 04 07

PENALTY SCHEDULE	Penalty/Interest	<b>Amount</b>	Total Due
Due By: 01/31/2017	0.00	848.02	848.02
02/28/2017	8.48	848.02	856.50
03/31/2017	16.96	848.02	864.98

TOTAL TAXES DUE

\$848.02

000242

\$848.02

Apply For Third Party Notification By: 11/01/2017

## CHECK BOX [ ] AND RETURN ENTIRE BILL FOR RECEIPT

2017 TOWN & COUNTY TAXES RECEIVER'S STUB Mansfield Town of: Pay By: 01/31/2017 School: Ellicottville Cent Property Address: Watson Rd

0.00 848.02 848.02 02/28/2017 8.48 848.02 856.50 03/31/2017 848.02 864.98 16.96

\*\* Prior Taxes Due \*\*

046000 46.003-1-46.2

TOTAL TAXES DUE

Bill No.

**Bank Code** 

Donovan Celeste 48 Mine Brook Rd Coltsneck, NJ 07722



\* For Fiscal Year 01/01/2017 to 12/31/2017

\* Warrant Date 01/01/2017

Bill No. Sequence No. Page No.

000243

223 1 of 1

## MAKE CHECKS PAYABLE TO:

Betty Jane Horning, Collector Town of Mansfield 7691 Toad Hollow Rd Little Valley, NY 14755 716-938-9360 716-257-9288

#### TO PAY IN PERSON

Monday 9:30AM-3:30PM Thursday 5PM-8PM Saturday 9AM-1PM At Mansfield Town Hall 7691 Toad Hollow Rd

Donovan Michael Donovan Celeste 48 Mine Brook Rd Colts Neck, NJ 07722

# SWIS S/B/L ADDRESS & LEGAL DESCRIPTION & CK DIGIT

45.004-1-11.2 046000 Address: Watson Rd Town of: Mansfield Ellicottville Cent School:

NYS Tax & Finance School District Code:

53,900

100.00

53,900

323 - Vacant rural Roll Sect. 1

74.75

Parcel Acreage: Account No. 0811

**Estimated State Aid:** 

**Bank Code** 

CNTY 21,300,484

TOWN 143,891

## PROPERTY TAXPAYER'S BILL OF RIGHTS

The Total Assessed Value of this property is:

The Uniform Percentage of Value used to establish assessments in your municipality was: The assessor estimates the Full Market Value of this property as of July 1, 2015 was:

If you feel your assessment is too high, you have the right to seek a reduction in the future. For further information, please talk to your assessor or go to www.cattco.org/real\_property. Please note that the period for filing complaints on the above assessment has passed.

Value Tax Purpose Full Value Estimate Value Exemption Exemption Tax Purpose Full Value Estimate

PROPERTY TAXES <u>Taxing Purpose</u>	Total Tax Levy	% Change From <u>Prior Year</u>	<b>Taxable Assessed Value or Units</b>	Rates per \$1000 or per Unit	Tax Amount	
County Tax - 2017	54,596,538	2.2	53,900.00	12.855235	692.90	
Town Tax - 2017	609,801	10.4	53,900.00	5.099040	274.84	
School Relevy					497.70	
Fire TOTA	AL 55,000	1.0	53,900.00	1.249200	67.33	
If 65 or over, and this is your primary residence, you may be						

eligible for a Sr. Citizen exemption. You must apply by 3/1. For more information, call your assessor at 716/307-3959 Taxes from one or more prior levies remain due and owing. For payment information contact the County Treasurers

Office at 716/701-3296 or 716/938-2290.

CONTINUED FAILURE TO PAY ALL OF THE TAXES LEVIED AGAINST THE PROPERTY WILL RESULT IN THE LOSS OF YOUR PROPERTY.

Property description(s): 28 04 07

PENALTY SCHEDULE	Penalty/Interest	Amount	Total Due
Due By: 01/31/2017	0.00	1,532.77	1,532.77
02/28/2017	15.33	1,532.77	1,548.10
03/31/2017	30.66	1,532.77	1,563.43

TOTAL TAXES DUE

\$1,532.77

\*\* Prior Taxes Due \*\*

Apply For Third Party Notification By: 11/01/2017

## CHECK BOX [ ] AND RETURN ENTIRE BILL FOR RECEIPT

Bill No. 000243 2017 TOWN & COUNTY TAXES 046000 45.004-1-11.2 RECEIVER'S STUB Mansfield Town of: Pay By: 01/31/2017 **Bank Code** 0.00 1.532.77 1,532,77 School: Ellicottville Cent 02/28/2017 15.33 1,532.77 1,548.10 TOTAL TAXES DUE Property Address: Watson Rd 03/31/2017 30.66 1,563.43 1,532.77 \$1,532,77

Donovan Michael Donovan Celeste 48 Mine Brook Rd Colts Neck, NJ 07722



\* For Fiscal Year 01/01/2017 to 12/31/2017

\* Warrant Date 01/01/2017

Bill No. Sequence No.

000244 224

Page No. 1 of 1

#### MAKE CHECKS PAYABLE TO:

Betty Jane Horning, Collector Town of Mansfield 7691 Toad Hollow Rd Little Valley, NY 14755 716-938-9360 716-257-9288

#### TO PAY IN PERSON

Monday 9:30AM-3:30PM Thursday 5PM-8PM Saturday 9AM-1PM At Mansfield Town Hall 7691 Toad Hollow Rd

# SWIS S/B/L ADDRESS & LEGAL DESCRIPTION & CK DIGIT

45.004-1-12 046000 Address: Watson Rd Town of: Mansfield Ellicottville Cent School:

NYS Tax & Finance School District Code:

41,500

100.00

321 - Abandoned ag Roll Sect. 1

49.65

Parcel Acreage: Account No.

**Bank Code** 

**Estimated State Aid:** 

CNTY 21,300,484

TOWN 143,891

# PROPERTY TAXPAYER'S BILL OF RIGHTS

Donovan Michael

Donovan Celeste 48 Mine Brook Rd

Colts Neck, NJ 07722

The Total Assessed Value of this property is:

The Uniform Percentage of Value used to establish assessments in your municipality was: The assessor estimates the Full Market Value of this property as of July 1, 2015 was:

41,500 If you feel your assessment is too high, you have the right to seek a reduction in the future. For further information, please talk to your assessor or go to www.cattco.org/real\_property. Please note that the period for filing complaints

on the above assessment has passed.

Value Tax Purpose Full Value Estimate Value Exemption Exemption Tax Purpose Full Value Estimate

PROPERTY TAXES <u>Taxing Purpose</u>	Total Tax Levy	% Change From <u>Prior Year</u>	Taxable Assessed Value or Units	Rates per \$1000 or per Unit	Tax Amount		
County Tax - 2017	54,596,538	2.2	41,500.00	12.855235	533.49		
Town Tax - 2017	609,801	10.4	41,500.00	5.099040	211.61		
School Relevy					383.20		
Fire TOTA	AL 55,000	1.0	41,500.00	1.249200	51.84		
If 65 or over, and this is your primary residence, you may be							

eligible for a Sr. Citizen exemption. You must apply by 3/1. For more information, call your assessor at 716/307-3959 Taxes from one or more prior levies remain due and owing. For payment information contact the County Treasurers

Office at 716/701-3296 or 716/938-2290.

CONTINUED FAILURE TO PAY ALL OF THE TAXES LEVIED AGAINST THE PROPERTY WILL RESULT IN THE LOSS OF YOUR PROPERTY.

Property description(s): 28 04 07

Penalty/Interest	Amount	<u> 1 otal Due</u>
0.00	1,180.14	1,180.14
11.80	1,180.14	1,191.94
23.60	1,180.14	1,203.74
	<b>0.00</b> 11.80	11.80 1,180.14

TOTAL TAXES DUE

\$1,180.14

Apply For Third Party Notification By: 11/01/2017

## CHECK BOX [ ] AND RETURN ENTIRE BILL FOR RECEIPT

2017 TOWN & COUNTY TAXES RECEIVER'S STUB Mansfield Town of: Pay By: 01/31/2017 School: Ellicottville Cent 02/28/2017 Property Address: Watson Rd

0.00 1.180.14 1.180.14 11.80 1,180.14 1,191.94 1,180.14 03/31/2017 1,203.74 23.60

Bill No. 000244 046000 45.004-1-12 **Bank Code** 

TOTAL TAXES DUE \$1,180,14

\*\* Prior Taxes Due \*\*

Donovan Michael Donovan Celeste 48 Mine Brook Rd Colts Neck, NJ 07722



\* For Fiscal Year 01/01/2017 to 12/31/2017

\* Warrant Date 01/01/2017

Bill No. Sequence No.

79.75

000245 225

Page No. 1 of 1

# MAKE CHECKS PAYABLE TO:

Betty Jane Horning, Collector Town of Mansfield 7691 Toad Hollow Rd Little Valley, NY 14755 716-938-9360 716-257-9288

#### TO PAY IN PERSON

Monday 9:30AM-3:30PM Thursday 5PM-8PM Saturday 9AM-1PM At Mansfield Town Hall 7691 Toad Hollow Rd

Donovan Michael Donovan Celeste 48 Mine Brook Rd Colts Neck, NJ 07722

# SWIS S/B/L ADDRESS & LEGAL DESCRIPTION & CK DIGIT

45.004-1-13.1 046000 Address: Watson Rd Town of: Mansfield Ellicottville Cent School:

NYS Tax & Finance School District Code:

56,400

100.00

56,400

323 - Vacant rural Roll Sect. 1

Parcel Acreage: Account No.

**Estimated State Aid:** 

**Bank Code** 

CNTY 21,300,484

TOWN 143,891

## PROPERTY TAXPAYER'S BILL OF RIGHTS

The Total Assessed Value of this property is:

The Uniform Percentage of Value used to establish assessments in your municipality was: The assessor estimates the Full Market Value of this property as of July 1, 2015 was:

If you feel your assessment is too high, you have the right to seek a reduction in the future. For further information, please talk to your assessor or go to www.cattco.org/real\_property. Please note that the period for filing complaints on the above assessment has passed.

Value Tax Purpose Full Value Estimate Value Exemption Exemption Tax Purpose Full Value Estimate

	ERTY TAXES ng Purpose	Total Tax Levy	% Change From <u>Prior Year</u>	<b>Taxable Assessed Value or Units</b>	Rates per \$1000 or per Unit	Tax Amount
County	y Tax - 2017	54,596,538	2.2	56,400.00	12.855235	725.04
Town 7	Tax - 2017	609,801	10.4	56,400.00	5.099040	287.59
School	Relevy					520.78
Fire	TOTAL	55,000	1.0	56,400.00	1.249200	70.45
If 65 o	r over, and this is your prin	nary residence, you may be				
elioible	e for a Sr. Citizen exemptio	n You must apply by 3/1				

For more information, call your assessor at 716/307-3959 Taxes from one or more prior levies remain due and owing. For payment information contact the County Treasurers

Office at 716/701-3296 or 716/938-2290.

CONTINUED FAILURE TO PAY ALL OF THE TAXES LEVIED AGAINST THE PROPERTY WILL RESULT IN THE LOSS OF YOUR PROPERTY.

Property description(s): 28 04 07

PENALTY SCHEDULE	Penalty/Interest	<b>Amount</b>	<b>Total Due</b>	TOTAT
Due By: 01/31/2017	0.00	1,603.86	1,603.86	TOTAL
02/28/2017	16.04	1,603.86	1,619.90	
03/31/2017	32.08	1,603.86	1,635.94	

TAXES DUE

\$1,603.86

Apply For Third Party Notification By: 11/01/2017

Watson Rd

## CHECK BOX [ ] AND RETURN ENTIRE BILL FOR RECEIPT

2017 TOWN & COUNTY TAXES RECEIVER'S STUB Mansfield Town of: School: Ellicottville Cent

Pay By: 01/31/2017 0.00 1.603.86 1,603.86 02/28/2017 16.04 1,603.86 1,619.90 1,635.94 03/31/2017 32.08 1,603.86

000245 046000 45.004-1-13.1 **Bank Code** 

Bill No.

TOTAL TAXES DUE \$1,603.86

\*\* Prior Taxes Due \*\*

Donovan Michael Donovan Celeste 48 Mine Brook Rd Colts Neck, NJ 07722

Property Address:



\* For Fiscal Year 01/01/2017 to 12/31/2017

\* Warrant Date 01/01/2017

Bill No. Sequence No.

000246 226

Page No. 226

MAKE CHECKS PAYABLE TO:

Betty Jane Horning, Collector Town of Mansfield 7691 Toad Hollow Rd Little Valley, NY 14755 716-938-9360 716-257-9288 TO PAY IN PERSON

Monday 9:30AM-3:30PM Thursday 5PM-8PM Saturday 9AM-1PM At Mansfield Town Hall 7691 Toad Hollow Rd

Donovan Michael Donovan Celeste 48 Mine Brook Colts Nook, NJ 07722 SWIS S/B/L ADDRESS & LEGAL DESCRIPTION & CK DIGIT

046000 46.003-1-46.1Address: 7574 Watson RdTown of: MansfieldSchool: Ellicottville Cent

NYS Tax & Finance School District Code:

195,000

100.00

260 - Seasonal res Roll Sect. 1
Parcel Acreage: 159.15

Parcel Acreage: Account No. 0202

**Bank Code** 

**Estimated State Aid:** 

CNTY 21,300,484

TOWN 143,891

PROPERTY TAXPAYER'S BILL OF RIGHTS

The Total Assessed Value of this property is:

The **Uniform Percentage of Value** used to establish assessments in your municipality was: The assessor estimates the **Full Market Value** of this property **as of July 1, 2015 was:** 

The assessor estimates the Full Market Value of this property as of July 1, 2015 was: 195,000

If you feel your assessment is too high, you have the right to seek a reduction in the future. For further information, please talk to your assessor or go to www.cattco.org/real\_property. Please note that the period for filing complaints

on the above assessment has passed.

<u>Exemption</u> <u>Value</u> <u>Tax Purpose</u> <u>Full Value Estimate</u> <u>Exemption</u> <u>Value</u> <u>Tax Purpose</u> <u>Full Value Estimate</u>

PROPERTY TAXES <u>Taxing Purpose</u>	<u>S</u>	Total Tax Levy	% Change From <u>Prior Year</u>	<b>Taxable Assessed Value or Units</b>	Rates per \$1000 or per Unit	Tax Amount
County Tax - 2017		54,596,538	2.2	195,000.00	12.855235	2,506.77
Town Tax - 2017		609,801	10.4	195,000.00	5.099040	994.31
School Relevy						1,800.57
Evil Fire Protection	TOTAL	24,291	0.0	195,000.00	.525293	102.43
If 65 or over, and this is your primary residence, you may be						

eligible for a Sr. Citizen exemption. You must apply by 3/1. For more information, call your assessor at 716/307-3959

Taxes from one or more prior levies remain due and owing. For payment information contact the County Treasurers

Office at 716/701-3296 or 716/938-2290.

CONTINUED FAILURE TO PAY ALL OF THE TAXES LEVIED AGAINST THE

PROPERTY WILL RESULT IN THE LOSS OF YOUR PROPERTY.

Property description(s): 19/20 04 07

PENALTY SCHEDULE	Penalty/Interest	<b>Amount</b>	<b>Total Due</b>
Due By: 01/31/2017	0.00	5,404.08	5,404.08
02/28/2017	54.04	5,404.08	5,458.12
03/31/2017	108.08	5,404.08	5,512.16

TOTAL TAXES DUE

\$5,404.08

Apply For Third Party Notification By: 11/01/2017

Mansfield

Ellicottville Cent

7574 Watson Rd

Taxes paid by \_\_\_\_\_CA CF

CHECK BOX [ ] AND RETURN ENTIRE BILL FOR RECEIPT

2017 TOWN & COUNTY TAXES RECEIVER'S STUB

 Pay By:
 01/31/2017
 0.00
 5,404.08
 5,404.08

 02/28/2017
 54.04
 5,404.08
 5,458.12

 03/31/2017
 108.08
 5,404.08
 5,512.16

TOTAL TAXES DUE \$5,404.08

046000 46.003-1-46.1

000246

\*\* Prior Taxes Due \*\*

Bill No.

**Bank Code** 

Donovan Michael Donovan Celeste 48 Mine Brook Colts Nook, NJ 07722

Town of:

School:

Property Address:



\* For Fiscal Year 01/01/2017 to 12/31/2017

\* Warrant Date 01/01/2017

Bill No. Sequence No.

000247 227

Page No. 1 of 1

# MAKE CHECKS PAYABLE TO:

Betty Jane Horning, Collector Town of Mansfield 7691 Toad Hollow Rd Little Valley, NY 14755 716-938-9360 716-257-9288

#### TO PAY IN PERSON

Monday 9:30AM-3:30PM Thursday 5PM-8PM Saturday 9AM-1PM At Mansfield Town Hall 7691 Toad Hollow Rd

# SWIS S/B/L ADDRESS & LEGAL DESCRIPTION & CK DIGIT

36.004-1-28.5 046000 Address: 7896 Cross Rd Town of: Mansfield Catt-LV Central School:

NYS Tax & Finance School District Code:

210 - 1 Family Res Roll Sect. 1 9.85

Parcel Acreage: Account No.

**Estimated State Aid:** 

**Bank Code** 

CNTY 21,300,484

TOWN 143,891

# PROPERTY TAXPAYER'S BILL OF RIGHTS

Dowdall Ronald P

Little Valley, NY 14755

Dowdall Wendy 7896 Cross Rd

The Total Assessed Value of this property is:

99,000 The Uniform Percentage of Value used to establish assessments in your municipality was: 100.00 The assessor estimates the Full Market Value of this property as of July 1, 2015 was: 99,000

If you feel your assessment is too high, you have the right to seek a reduction in the future. For further information, please talk to your assessor or go to www.cattco.org/real\_property. Please note that the period for filing complaints

on the above assessment has passed.

For more information, call your assessor at 716/307-3959

Value Tax Purpose Full Value Estimate Value Exemption Exemption Tax Purpose Full Value Estimate Vet War Ct 12,000 COUNTY/TOWN 12,000

PROPERTY TA Taxing Purpose		Total Tax Levy	% Change From <u>Prior Year</u>	Taxable Assessed Value or Units	Rates per \$1000 or per Unit	Tax Amount
County Tax - 201	7	54,596,538	2.2	87,000.00	12.855235	1,118.41
Town Tax - 2017		609,801	10.4	87,000.00	5.099040	443.62
Fire	TOTAL	55,000	1.0	99,000.00	1.249200	123.67
If 65 or over, and this is your primary residence, you may be						
eligible for a Sr. (	itizen exemption	You must apply by 3/1				

Property description(s): 39 04 07

Penalty/Interest	<u>Amount</u>	<u> 1 otai Due</u>
0.00	1,685.70	1,685.70
16.86	1,685.70	1,702.56
33.71	1,685.70	1,719.41
	<b>0.00</b> 16.86	16.86 1,685.70

TOTAL TAXES DUE

\$1,685.70

Apply For Third Party Notification By: 11/01/2017

# CHECK BOX [ ] AND RETURN ENTIRE BILL FOR RECEIPT

Mansfield Town of: School: Catt-LV Central Property Address: 7896 Cross Rd

RECEIVER'S STUB Pay By: 01/31/2017 0.00 1,685.70 02/28/2017 16.86 1,685.70 03/31/2017 1,685.70 33.71

2017 TOWN & COUNTY TAXES

1,685.70 1,702.56 1,719.41

Bill No. 000247 046000 36.004-1-28.5

**Bank Code** 

TOTAL TAXES DUE

\$1,685.70

Dowdall Ronald P Dowdall Wendy 7896 Cross Rd Little Valley, NY 14755



\* For Fiscal Year 01/01/2017 to 12/31/2017

\* Warrant Date 01/01/2017

Bill No. Sequence No.

000248

Page No.

228 1 of 1

# MAKE CHECKS PAYABLE TO:

Betty Jane Horning, Collector Town of Mansfield 7691 Toad Hollow Rd Little Valley, NY 14755 716-938-9360 716-257-9288

#### TO PAY IN PERSON

Monday 9:30AM-3:30PM Thursday 5PM-8PM Saturday 9AM-1PM At Mansfield Town Hall 7691 Toad Hollow Rd

# SWIS S/B/L ADDRESS & LEGAL DESCRIPTION & CK DIGIT

55.001-1-10.5 046000 Address: 7339 Nys Rte 242 Town of: Mansfield Ellicottville Cent School:

NYS Tax & Finance School District Code:

220,000

100.00

210 - 1 Family Res Roll Sect. 1 Parcel Acreage: 6.05

Account No.

**Bank Code** 

**Estimated State Aid:** 

CNTY 21,300,484

TOWN 143,891

# PROPERTY TAXPAYER'S BILL OF RIGHTS

Downey John G

Downey Barbara M PO Box 1056

Ellicottville, NY 14731

The Total Assessed Value of this property is:

The Uniform Percentage of Value used to establish assessments in your municipality was: The assessor estimates the Full Market Value of this property as of July 1, 2015 was:

220,000 If you feel your assessment is too high, you have the right to seek a reduction in the future. For further information, please talk to your assessor or go to www.cattco.org/real\_property. Please note that the period for filing complaints

on the above assessment has passed.

For more information, call your assessor at 716/307-3959

Value Tax Purpose Full Value Estimate Value Exemption Exemption Tax Purpose Full Value Estimate

PROPERTY TAXES			% Change From	Taxable Assessed Value or Units	Rates per \$1000		
Taxing Purpose		Total Tax Levy	Prior Year		or per Unit	Tax Amount	
County Tax - 2017		54,596,538	2.2	220,000.00	12.855235	2,828.15	
Town Tax - 2017		609,801	10.4	220,000.00	5.099040	1,121.79	
L.v. Fire Protection	TOTAL	21,500	0.0	220,000.00	.696210	153.17	
If 65 or over, and this is your primary residence, you may be							
eligible for a Sr. Citizen exemption. You must apply by 3/1.							

Property description(s): 09 04 07

PENALTY SCHEDULE	Penaity/Interest	<u>Amount</u>	Total Due
Due By: 01/31/2017	0.00	4,103.11	4,103.11
02/28/2017	41.03	4,103.11	4,144.14
03/31/2017	82.06	4,103.11	4,185.17

TOTAL TAXES DUE

\$4,103.11

000248

Apply For Third Party Notification By: 11/01/2017

7339 Nys Rte 242

#### CHECK BOX [ ] AND RETURN ENTIRE BILL FOR RECEIPT

2017 TOWN & COUNTY TAXES RECEIVER'S STUB Mansfield Town of: Pay By: 01/31/2017 School: Ellicottville Cent

0.00 4.103.11 4.103.11 02/28/2017 41.03 4,103.11 4,144.14 03/31/2017 4,103.11 4,185.17 82.06

TOTAL TAXES DUE \$4,103.11

046000 55.001-1-10.5

Bill No.

**Bank Code** 

Downey John G Downey Barbara M PO Box 1056 Ellicottville, NY 14731

Property Address:



\* For Fiscal Year 01/01/2017 to 12/31/2017

\* Warrant Date 01/01/2017

Bill No. Sequence No.

000249 229

Page No.

1 of 1

## MAKE CHECKS PAYABLE TO:

Betty Jane Horning, Collector Town of Mansfield 7691 Toad Hollow Rd Little Valley, NY 14755 716-938-9360 716-257-9288

#### TO PAY IN PERSON

Monday 9:30AM-3:30PM Thursday 5PM-8PM Saturday 9AM-1PM At Mansfield Town Hall 7691 Toad Hollow Rd

DreamBuilders, LLC 13700 Tri-County Business Park Chaffee, NY 14030

SWIS S/B/L ADDRESS & LEGAL DESCRIPTION & CK DIGIT

046000 55.001-2-35.1

Address: Hencoop Hollow Rd

Town of: Mansfield Ellicottville Cent School:

NYS Tax & Finance School District Code:

9,000

314 - Rural vac<10 Roll Sect. 1

Parcel Acreage: 2.00

Account No.

**Bank Code** 

**Estimated State Aid:** 

CNTY 21,300,484

TOWN 143,891

PROPERTY TAXPAYER'S BILL OF RIGHTS

The Total Assessed Value of this property is:

The Uniform Percentage of Value used to establish assessments in your municipality was: 100.00 The assessor estimates the Full Market Value of this property as of July 1, 2015 was: 9,000

If you feel your assessment is too high, you have the right to seek a reduction in the future. For further information, please talk to your assessor or go to www.cattco.org/real\_property. Please note that the period for filing complaints

on the above assessment has passed.

on the above assessment has passed.								
<b>Exemption</b>	<u>Value</u> <u>Tax Purpose</u>	Full Value Estimate	<b>Exemption</b>	Value	Tax Purpose	Full Value Estimate		

Taxing Purpose	-	Total Tax Levy	% Change From <u>Prior Year</u>	Taxable Assessed Value or Units	Rates per \$1000 or per Unit	Tax Amount
County Tax - 2017		54,596,538	2.2	9,000.00	12.855235	115.70
Town Tax - 2017		609,801	10.4	9,000.00	5.099040	45.89
School Relevy						83.11
Evil Fire Protection	TOTAL	24,291	0.0	9,000.00	.525293	4.73
If 65 or over, and this eligible for a Sr. Citize	, ,	, ,				

For more information, call your assessor at 716/307-3959 Taxes from one or more prior levies remain due and owing.

For payment information contact the County Treasurers

Office at 716/701-3296 or 716/938-2290.

DDODEDTV TAYES

CONTINUED FAILURE TO PAY ALL OF THE TAXES LEVIED AGAINST THE

PROPERTY WILL RESULT IN THE LOSS OF YOUR PROPERTY.

Property description(s): 02 04 07

PENALTY SCHEDULE	Penalty/Interest	<u>Amount</u>	Total Due	r
Due By: 01/31/2017	0.00	249.43	249.43	-
02/28/2017	2.49	249.43	251.92	
03/31/2017	4.99	249.43	254.42	

TOTAL TAXES DUE

\$249,43

Apply For Third Party Notification By: 11/01/2017

## CHECK BOX [ ] AND RETURN ENTIRE BILL FOR RECEIPT

Bill No. 000249 2017 TOWN & COUNTY TAXES 046000 55.001-2-35.1 RECEIVER'S STUB Mansfield Town of: 249.43 Bank Code Pay By: 01/31/2017 0.00 249.43 School: Ellicottville Cent 02/28/2017 2.49 249.43 251.92 TOTAL TAXES DUE Property Address: Hencoop Hollow Rd 03/31/2017 4.99 249.43 254.42 \$249.43

DreamBuilders, LLC 13700 Tri-County Business Park Chaffee, NY 14030

\*\* Prior Taxes Due \*\*



\* For Fiscal Year 01/01/2017 to 12/31/2017

\* Warrant Date 01/01/2017

Bill No. Sequence No. Page No. 000250 230

230 1 of 1

#### **MAKE CHECKS PAYABLE TO:**

Betty Jane Horning, Collector Town of Mansfield 7691 Toad Hollow Rd Little Valley, NY 14755 716-938-9360 716-257-9288

#### TO PAY IN PERSON

Monday 9:30AM-3:30PM Thursday 5PM-8PM Saturday 9AM-1PM At Mansfield Town Hall 7691 Toad Hollow Rd

DreamBuilders, LLC 13700 Tri-County Business Park Chaffee, NY 14030

# SWIS S/B/L ADDRESS & LEGAL DESCRIPTION & CK DIGIT

046000 55.001-2-35.3

Address: Hencoop Hollow Rd

**Town of:** Mansfield **School:** Ellicottville Cent

NYS Tax & Finance School District Code:

314 - Rural vac<10 **Roll Sect.** 1

**Parcel Dimensions:** 230.00 X 220.00

Account No. 0916

**Bank Code** 

**Estimated State Aid:** CNTY 21,300,484

18,700

TOWN 143,891

PROPERTY TAXPAYER'S BILL OF RIGHTS
The Total Assessed Value of this property is:

The **Uniform Percentage of Value** used to establish assessments in your municipality was: 100.00

The assessor estimates the **Full Market Value** of this property **as of July 1, 2015 was:** 18,700

If you feel your assessment is too high, you have the right to seek a reduction in the future. For further information, please talk to your assessor or go to www.cattco.org/real\_property. Please note that the period for filing complaints on the above assessment has passed.

Exemption Value Tax Purpose Full Value Estimate Exemption Value Tax Purpose Full Value Estimate

PROPERTY TAXES <u>Taxing Purpose</u>	Total Tax Levy	% Change From <u>Prior Year</u>	<b>Taxable Assessed Value or Units</b>	Rates per \$1000 or per Unit	Tax Amount
County Tax - 2017	54,596,538	2.2	18,700.00	12.855235	240.39
Town Tax - 2017	609,801	10.4	18,700.00	5.099040	95.35
School Relevy					172.68
Evil Fire Protection TOTAL	24,291	0.0	18,700.00	.525293	9.82
If 65 or over, and this is your prim	nary residence, you may be				

If 65 or over, and this is your primary residence, you may be eligible for a Sr. Citizen exemption. You must apply by 3/1. For more information, call your assessor at 716/307-3959 Taxes from one or more prior levies remain due and owing.

For payment information contact the County Treasurers

Office at 716/701-3296 or 716/938-2290.

CONTINUED FAILURE TO PAY ALL OF THE TAXES LEVIED AGAINST THE

PROPERTY WILL RESULT IN THE LOSS OF YOUR PROPERTY.

Property description(s): 02 04 07

PENALTY SCHEDULE	Penalty/Interest	<b>Amount</b>	<b>Total Due</b>	TOTAL TAYES DIE
Due By: 01/31/2017	0.00	518.24	518.24	TOTAL TAXES DUE
02/28/2017	5.18	518.24	523.42	
03/31/2017	10.36	518.24	528.60	

\$518.24

\*\* Prior Taxes Due \*\*

Apply For Third Party Notification By: 11/01/2017

Taxes paid by \_\_\_\_\_CA CF

#### CHECK BOX [ ] AND RETURN ENTIRE BILL FOR RECEIPT

		2017 TOWN &	& COUNTY TA	XES		Bill No.	000250
Town of:	Mansfield	RECEIVE	R'S STUB			046000	55.001-2-35.3
School:	Ellicottville Cent	Pay By: 01/31/2017	0.00	518.24	518.24	Bank Cod	le
Property Address:	Hencoop Hollow Rd	02/28/2017	5.18	518.24	523.42	TOTAL	TAXES DUE
1 ,		03/31/2017	10.36	518.24	528.60		\$518.24

DreamBuilders, LLC 13700 Tri-County Business Park Chaffee, NY 14030

\* For Fiscal Year 01/01/2017 to 12/31/2017

\* Warrant Date 01/01/2017

Bill No. Sequence No.

000251 231

Page No.

1 of 1

# MAKE CHECKS PAYABLE TO:

Betty Jane Horning, Collector Town of Mansfield 7691 Toad Hollow Rd Little Valley, NY 14755 716-938-9360 716-257-9288

#### TO PAY IN PERSON

Monday 9:30AM-3:30PM Thursday 5PM-8PM Saturday 9AM-1PM At Mansfield Town Hall 7691 Toad Hollow Rd

DreamBuilders, LLC 13700 Tri-County Business Park Chaffee, NY 14030

# SWIS S/B/L ADDRESS & LEGAL DESCRIPTION & CK DIGIT

55.001-2-35.4 046000

Address: Hencoop Hollow Rd

Town of: Mansfield Ellicottville Cent School:

NYS Tax & Finance School District Code:

18,000

314 - Rural vac<10 Roll Sect. 1

**Parcel Dimensions:** 160.00 X 295.00

Account No.

**Bank Code** 

**Estimated State Aid:** 

CNTY 21,300,484

TOWN 143,891

PROPERTY TAXPAYER'S BILL OF RIGHTS

The Total Assessed Value of this property is:

The Uniform Percentage of Value used to establish assessments in your municipality was: 100.00 The assessor estimates the Full Market Value of this property as of July 1, 2015 was: 18,000

If you feel your assessment is too high, you have the right to seek a reduction in the future. For further information, please talk to your assessor or go to www.cattco.org/real\_property. Please note that the period for filing complaints on the above assessment has passed.

<b>Exemption</b>	<u>Value</u>	Tax Purpose	Full Value Estimate	<b>Exemption</b>	Value	Tax Purpose	Full Value Estimate
------------------	--------------	-------------	---------------------	------------------	-------	-------------	---------------------

PROPERTY TAXES		% Change From	Taxable Assessed Value or Units	Rates per \$1000	
Taxing Purpose	Total Tax Levy	Prior Year		or per Unit	Tax Amount
County Tax - 2017	54,596,538	2.2	18,000.00	12.855235	231.39
Town Tax - 2017	609,801	10.4	18,000.00	5.099040	91.78
School Relevy					166.21
Evil Fire Protection TOTAL	24,291	0.0	18,000.00	.525293	9.46
If 65 or over, and this is your pri	mary residence, you may be				
eligible for a Sr. Citizen exempti					
For more information, call your a	assessor at 716/307-3959				

Taxes from one or more prior levies remain due and owing. For payment information contact the County Treasurers

Office at 716/701-3296 or 716/938-2290.

CONTINUED FAILURE TO PAY ALL OF THE TAXES LEVIED AGAINST THE

PROPERTY WILL RESULT IN THE LOSS OF YOUR PROPERTY.

Property description(s): 02 04 07

PENALTY SCHEDULE	Penaity/Interest	<u>Amount</u>	Total Due	п
Due By: 01/31/2017	0.00	498.84	498.84	J
02/28/2017	4.99	498.84	503.83	
03/31/2017	9.98	498.84	508.82	

TOTAL TAXES DUE

\$498.84

000251

Apply For Third Party Notification By: 11/01/2017

## CHECK BOX [ ] AND RETURN ENTIRE BILL FOR RECEIPT

2017 TOWN & COUNTY TAXES RECEIVER'S STUB Mansfield Town of: Pay By: 01/31/2017 0.00 498.84 School: Ellicottville Cent 02/28/2017 4.99 498.84 Property Address: Hencoop Hollow Rd

DreamBuilders, LLC 13700 Tri-County Business Park Chaffee, NY 14030

498.84 503.83 03/31/2017 9.98 498.84 508.82

TOTAL TAXES DUE \$498.84

046000 55.001-2-35.4

\*\* Prior Taxes Due \*\*

Bill No.

**Bank Code** 



\* For Fiscal Year 01/01/2017 to 12/31/2017

\* Warrant Date 01/01/2017

Bill No. Sequence No. Page No.

000252 232

1 of 1

# MAKE CHECKS PAYABLE TO:

Betty Jane Horning, Collector Town of Mansfield 7691 Toad Hollow Rd Little Valley, NY 14755 716-938-9360 716-257-9288

#### TO PAY IN PERSON

Monday 9:30AM-3:30PM Thursday 5PM-8PM Saturday 9AM-1PM At Mansfield Town Hall 7691 Toad Hollow Rd

# SWIS S/B/L ADDRESS & LEGAL DESCRIPTION & CK DIGIT

37.003-1-66 046000

Address: 7722 Otto-Maples Rd

Town of: Mansfield Ellicottville Cent School:

NYS Tax & Finance School District Code:

85,000

210 - 1 Family Res Roll Sect. 1 **Parcel Dimensions:** 

200.00 X 175.00

Account No. 0221

**Bank Code** 

**Estimated State Aid:** 

CNTY 21,300,484

TOWN 143,891

PROPERTY TAXPAYER'S BILL OF RIGHTS

Duhan Thomas A

7722 Otto-Maples Rd

Little Valley, NY 14755

The Total Assessed Value of this property is:

Donna Le

The Uniform Percentage of Value used to establish assessments in your municipality was: The assessor estimates the Full Market Value of this property as of July 1, 2015 was:

100.00 85,000

If you feel your assessment is too high, you have the right to seek a reduction in the future. For further information, please talk to your assessor or go to www.cattco.org/real\_property. Please note that the period for filing complaints

on the above assessment has passed.

For more information, call your assessor at 716/307-3959

Value Tax Purpose Full Value Estimate Value Exemption Exemption Tax Purpose Full Value Estimate Vet War Ct 12,000 COUNTY/TOWN 12,000

PROPERTY TAXE Taxing Purpose	E <u>S</u>	Total Tax Levy	% Change From <u>Prior Year</u>	Taxable Assessed Value or Units	Rates per \$1000 or per Unit	Tax Amount
County Tax - 2017		54,596,538	2.2	73,000.00	12.855235	938.43
Town Tax - 2017		609,801	10.4	73,000.00	5.099040	372.23
Fire	TOTAL	55,000	1.0	85,000.00	1.249200	106.18
If 65 or over, and thi	is is your prima	ry residence, you may be				
eligible for a Sr. Citi	zen exemption.	You must apply by 3/1.				

Property description(s): 23 04 07

PENALTY SCHEDULE	Penalty/Interest	<u>Amount</u>	Total Due
Due By: 01/31/2017	0.00	1,416.84	1,416.84
02/28/2017	14.17	1,416.84	1,431.01
03/31/2017	28.34	1,416.84	1,445.18

TOTAL TAXES DUE

\$1,416.84

Apply For Third Party Notification By: 11/01/2017

CHECK BOX [ ] AND RETURN ENTIRE BILL FOR RECEIPT

Bill No. 000252 2017 TOWN & COUNTY TAXES 046000 RECEIVER'S STUB 37.003-1-66 Mansfield Town of: Pay By: 01/31/2017 **Bank Code** 0.00 1.416.84 1,416.84 School: Ellicottville Cent 02/28/2017 14.17 1,416.84 1,431.01 Property Address: 7722 Otto-Maples Rd TOTAL TAXES DUE 03/31/2017 28.34 1,416.84 1,445.18 \$1,416.84

Duhan Thomas A Donna Le 7722 Otto-Maples Rd Little Valley, NY 14755



\* For Fiscal Year 01/01/2017 to 12/31/2017

\* Warrant Date 01/01/2017

Bill No. Sequence No.

000253 233

Page No. 233

## MAKE CHECKS PAYABLE TO:

Betty Jane Horning, Collector Town of Mansfield 7691 Toad Hollow Rd Little Valley, NY 14755 716-938-9360 716-257-9288

#### TO PAY IN PERSON

Monday 9:30AM-3:30PM Thursday 5PM-8PM Saturday 9AM-1PM At Mansfield Town Hall 7691 Toad Hollow Rd

Duke Lisa R 684 E Main St Bradford, PA 16701

# SWIS S/B/L ADDRESS & LEGAL DESCRIPTION & CK DIGIT

046000 46.001-1-25.1

Address: Ellicottville-Maples Rd

**Town of:** Mansfield **School:** Ellicottville Cent

NYS Tax & Finance School District Code:

20,800

100.00

20,800

314 - Rural vac<10 **Roll Sect.** 1

9.75

Parcel Acreage: Account No. 0136

Bank Code

**Estimated State Aid:** 

CNTY 21,300,484

TOWN 143,891

PROPERTY TAXPAYER'S BILL OF RIGHTS

The Total Assessed Value of this property is:

The **Uniform Percentage of Value** used to establish assessments in your municipality was:

The assessor estimates the **Full Market Value** of this property **as of July 1, 2015 was:** 

If you feel your assessment is too high, you have the right to seek a reduction in the future. For further information, please talk to your assessor or go to www.cattco.org/real\_property. Please note that the period for filing complaints

on the above assessment has passed.

For more information, call your assessor at 716/307-3959

**Exemption** Value Tax Purpose Full Value Estimate **Exemption** Value Tax Purpose Full Value Estimate

PROPERTY TAXI Taxing Purpose	<u>ES</u>	Total Tax Levy	% Change From <u>Prior Year</u>	<b>Taxable Assessed Value or Units</b>	Rates per \$1000 or per Unit	Tax Amount
County Tax - 2017		54,596,538	2.2	20,800.00	12.855235	267.39
Town Tax - 2017		609,801	10.4	20,800.00	5.099040	106.06
Fire	TOTAL	55,000	1.0	20,800.00	1.249200	25.98
If 65 or over, and th	is is your prima	ry residence, you may be				
eligible for a Sr. Cit	izen exemption	You must apply by 3/1.				

Property description(s): 21 04 07 Ff 829.62

PENALTY SCHEDULE	Penalty/Interest	Amount	Total Due
Due By: 01/31/2017	0.00	399.43	399.43
02/28/2017	3.99	399.43	403.42
03/31/2017	7.99	399.43	407.42

TOTAL TAXES DUE

\$399.43

Apply For Third Party Notification By: 11/01/2017

Taxes paid by \_\_\_\_\_CA CH

#### CHECK BOX [ ] AND RETURN ENTIRE BILL FOR RECEIPT

Bill No. 000253 2017 TOWN & COUNTY TAXES 046000 46.001-1-25.1 RECEIVER'S STUB Mansfield Town of: Pay By: 01/31/2017 **Bank Code** 0.00 399.43 399.43 School: Ellicottville Cent 02/28/2017 3.99 399.43 403.42 Property Address: Ellicottville-Maples Rd TOTAL TAXES DUE 03/31/2017 7.99 399.43 407.42 \$399.43

Duke Lisa R 684 E Main St Bradford, PA 16701



\* For Fiscal Year 01/01/2017 to 12/31/2017

\* Warrant Date 01/01/2017

Bill No. Sequence No.

000254 234

Page No. 1 of 1

#### MAKE CHECKS PAYABLE TO:

Betty Jane Horning, Collector Town of Mansfield 7691 Toad Hollow Rd Little Valley, NY 14755 716-938-9360 716-257-9288

#### TO PAY IN PERSON

Monday 9:30AM-3:30PM Thursday 5PM-8PM Saturday 9AM-1PM At Mansfield Town Hall 7691 Toad Hollow Rd

Dungan Robert L **Dungan Christine** 4657 Porter Hollow Rd Great Valley, NY 14741

# SWIS S/B/L ADDRESS & LEGAL DESCRIPTION & CK DIGIT

37.003-1-5.1 046000

Address: 7813 Crumb Hill Rd

Town of: Mansfield Ellicottville Cent School:

NYS Tax & Finance School District Code:

240 - Rural res Roll Sect. 1

Parcel Acreage: 33.50 Account No. 0033

**Bank Code** 

CNTY 21,300,484 **Estimated State Aid:** 

210,000

100.00

210,000

TOWN 143,891

PROPERTY TAXPAYER'S BILL OF RIGHTS

The Total Assessed Value of this property is:

For more information, call your assessor at 716/307-3959

The Uniform Percentage of Value used to establish assessments in your municipality was:

The assessor estimates the Full Market Value of this property as of July 1, 2015 was:

If you feel your assessment is too high, you have the right to seek a reduction in the future. For further information, please talk to your assessor or go to www.cattco.org/real\_property. Please note that the period for filing complaints on the above assessment has passed.

Value Tax Purpose Full Value Estimate Value Exemption Exemption Tax Purpose Full Value Estimate

PROPERTY TAXE	<u>S</u>		% Change From	Taxable Assessed Value or Units	Rates per \$1000			
Taxing Purpose		Total Tax Levy	Prior Year		or per Unit	Tax Amount		
County Tax - 2017		54,596,538	2.2	210,000.00	12.855235	2,699.60		
Town Tax - 2017		609,801	10.4	210,000.00	5.099040	1,070.80		
Fire	TOTAL	55,000	1.0	210,000.00	1.249200	262.33		
If 65 or over, and this is your primary residence, you may be								
eligible for a Sr. Citiz	eligible for a Sr. Citizen exemption. You must apply by 3/1.							

Property description(s): 16/24 04 07

PENALTY SCHEDULE	Penaity/Interest	<u>Amount</u>	Total Due
Due By: 01/31/2017	0.00	4,032.73	4,032.73
02/28/2017	40.33	4,032.73	4,073.06
03/31/2017	80.65	4,032.73	4,113.38

TOTAL TAXES DUE

\$4,032.73

000254

\$4,032.73

046000 37.003-1-5.1

TOTAL TAXES DUE

Bill No.

**Bank Code** 

Apply For Third Party Notification By: 11/01/2017

## CHECK BOX [ ] AND RETURN ENTIRE BILL FOR RECEIPT

2017 TOWN & COUNTY TAXES RECEIVER'S STUB Mansfield Town of: Pay By: 01/31/2017 School: Ellicottville Cent Property Address: 7813 Crumb Hill Rd

0.00 4.032.73 4.032.73 02/28/2017 40.33 4,032.73 4,073.06 03/31/2017 80.65 4,032.73 4,113.38

Dungan Robert L **Dungan Christine** 4657 Porter Hollow Rd Great Valley, NY 14741



\* For Fiscal Year 01/01/2017 to 12/31/2017

\* Warrant Date 01/01/2017

Bill No. Sequence No.

000256 235

Page No. 1 of 1

## MAKE CHECKS PAYABLE TO:

Betty Jane Horning, Collector Town of Mansfield 7691 Toad Hollow Rd Little Valley, NY 14755 716-938-9360 716-257-9288

#### TO PAY IN PERSON

Monday 9:30AM-3:30PM Thursday 5PM-8PM Saturday 9AM-1PM At Mansfield Town Hall 7691 Toad Hollow Rd

# SWIS S/B/L ADDRESS & LEGAL DESCRIPTION & CK DIGIT

046000 45.003-1-7.5

Address: 7018 Toad Hollow Rd

Town of: Mansfield School: Catt-LV Central

NYS Tax & Finance School District Code:

270 - Mfg housing Roll Sect. 1

Parcel Dimensions: 100.00 X 378.65

30,000

Account No. 0653

Bank Code

**Estimated State Aid:** 

CNTY 21,300,484

TOWN 143,891

PROPERTY TAXPAYER'S BILL OF RIGHTS

Dunkleman Ronnie T

Little Valley, NY 14755

Dunkleman Denise 7018 Toad Hollow Rd

The Total Assessed Value of this property is:

The **Uniform Percentage of Value** used to establish assessments in your municipality was: 100.00
The assessor estimates the **Full Market Value** of this property **as of July 1, 2015 was:** 30,000

If you feel your assessment is too high, you have the right to seek a reduction in the future. For further information, please talk to your assessor or go to www.cattco.org/real\_property. Please note that the period for filing complaints

on the above assessment has passed.

<b>Exemption</b>	<u>Value</u>	Tax Purpose	Full Value Estimate	<u>Exemption</u>	<u>Value</u>	Tax Purpose	Full Value Estimate

PROPERTY TAXES <u>Taxing Purpose</u>	Total Tax Levy	% Change From <u>Prior Year</u>	<b>Taxable Assessed Value or Units</b>	Rates per \$1000 or per Unit	Tax Amount		
County Tax - 2017	54,596,538	2.2	30,000.00	12.855235	385.66		
Town Tax - 2017	609,801	10.4	30,000.00	5.099040	152.97		
School Relevy					2.25		
Fire TOTA	L 55,000	1.0	30,000.00	1.249200	37.48		
If 65 or over, and this is your primary residence, you may be							
eligible for a Sr. Citizen exem	ption. You must apply by 3/1.						
F							

eligible for a Sr. Citizen exemption. You must apply by 3/1 For more information, call your assessor at 716/307-3959 Taxes from one or more prior levies remain due and owing. For payment information contact the County Treasurers

Office at 716/701-3296 or 716/938-2290.

CONTINUED FAILURE TO PAY ALL OF THE TAXES LEVIED AGAINST THE

PROPERTY WILL RESULT IN THE LOSS OF YOUR PROPERTY.

Property description(s): 53 04 07

PENALTY SCHEDULE	Penalty/Interest	<b>Amount</b>	<b>Total Due</b>	TOTAL TAXES DIE
Due By: 01/31/2017	0.00	578.36	578.36	TOTAL TAXES DUE
02/28/2017	5.78	578.36	584.14	
03/31/2017	11.57	578.36	589.93	

\$578.36

\*\* Prior Taxes Due \*\*

Apply For Third Party Notification By: 11/01/2017



Taxes paid by \_\_\_\_\_CA CH

## CHECK BOX [ ] AND RETURN ENTIRE BILL FOR RECEIPT

Bill No. 000256 2017 TOWN & COUNTY TAXES 046000 45.003-1-7.5 RECEIVER'S STUB Mansfield Town of: Pay By: 01/31/2017 **Bank Code** 0.00 578.36 578.36 School: Catt-LV Central 02/28/2017 5.78 578.36 584.14 Property Address: 7018 Toad Hollow Rd TOTAL TAXES DUE 589.93 03/31/2017 11.57 578.36 \$578.36

Dunkleman Ronnie T Dunkleman Denise 7018 Toad Hollow Rd Little Valley, NY 14755



\* For Fiscal Year 01/01/2017 to 12/31/2017

\* Warrant Date 01/01/2017

Bill No. Sequence No.

000259 236

Page No. 1 of 1

#### MAKE CHECKS PAYABLE TO:

Betty Jane Horning, Collector Town of Mansfield 7691 Toad Hollow Rd Little Valley, NY 14755 716-938-9360 716-257-9288

#### TO PAY IN PERSON

Monday 9:30AM-3:30PM Thursday 5PM-8PM Saturday 9AM-1PM At Mansfield Town Hall 7691 Toad Hollow Rd

**Dunkleman Russell** 7939 Erdman Hill Rd Little Valley, NY 14755

# SWIS S/B/L ADDRESS & LEGAL DESCRIPTION & CK DIGIT

46.003-1-14.1 046000

Address: 6968 Ellicottville-Maples Rd

Town of: Mansfield Ellicottville Cent **School:** 

NYS Tax & Finance School District Code:

314 - Rural vac<10 Roll Sect. 1 **Parcel Dimensions:** 199.90 X 113.90

Account No.

**Bank Code** 

CNTY 21,300,484 **Estimated State Aid:** 

19,800

TOWN 143,891

PROPERTY TAXPAYER'S BILL OF RIGHTS

The Total Assessed Value of this property is:

The Uniform Percentage of Value used to establish assessments in your municipality was: 100.00 The assessor estimates the Full Market Value of this property as of July 1, 2015 was: 19,800

If you feel your assessment is too high, you have the right to seek a reduction in the future. For further information, please talk to your assessor or go to www.cattco.org/real\_property. Please note that the period for filing complaints on the above assessment has passed.

Value Tax Purpose Full Value Estimate Value Exemption Exemption Tax Purpose Full Value Estimate

PROPERTY TAXES <u>Taxing Purpose</u>	Total Tax Levy	% Change From <u>Prior Year</u>	Taxable Assessed Value or Units	Rates per \$1000 or per Unit	Tax Amount
County Tax - 2017	54,596,538	2.2	19,800.00	12.855235	254.53
Town Tax - 2017	609,801	10.4	19,800.00	5.099040	100.96
School Relevy					182.83
Evil Fire Protection TOTAL	24,291	0.0	19,800.00	.525293	10.40
If 65 or over, and this is your primar	ry residence, you may be				

eligible for a Sr. Citizen exemption. You must apply by 3/1. For more information, call your assessor at 716/307-3959 Taxes from one or more prior levies remain due and owing. For payment information contact the County Treasurers

Office at 716/701-3296 or 716/938-2290.

CONTINUED FAILURE TO PAY ALL OF THE TAXES LEVIED AGAINST THE

PROPERTY WILL RESULT IN THE LOSS OF YOUR PROPERTY.

Property description(s): 04 04 07

PENALTY SCHEDULE	Penalty/Interest	<b>Amount</b>	<b>Total Due</b>	TOTAL TAVECDIE
Due By: 01/31/2017	0.00	548.72	548.72	TOTAL TAXES DUE
02/28/2017	5.49	548.72	554.21	
03/31/2017	10.97	548.72	559.69	

\$548.72

\*\* Prior Taxes Due \*\*

Apply For Third Party Notification By: 11/01/2017

## CHECK BOX [ ] AND RETURN ENTIRE BILL FOR RECEIPT

Bill No. 000259 2017 TOWN & COUNTY TAXES 046000 46.003-1-14.1 RECEIVER'S STUB Mansfield Town of: Pay By: 01/31/2017 **Bank Code** 0.00 548.72 548.72 School: Ellicottville Cent 02/28/2017 5.49 548.72 554.21 Property Address: TOTAL TAXES DUE 6968 Ellicottville-Maples Rd 03/31/2017 10.97 548.72 559.69 \$548.72

Dunkleman Russell 7939 Erdman Hill Rd Little Valley, NY 14755



\* For Fiscal Year 01/01/2017 to 12/31/2017

\* Warrant Date 01/01/2017

Bill No. Sequence No.

000260 237

Page No. 1 of 1

MAKE CHECKS PAYABLE TO:

Betty Jane Horning, Collector

716-938-9360 716-257-9288

Town of Mansfield

7691 Toad Hollow Rd

Little Valley, NY 14755

TO PAY IN PERSON Monday 9:30AM-3:30PM Thursday 5PM-8PM Saturday 9AM-1PM At Mansfield Town Hall 7691 Toad Hollow Rd

SWIS S/B/L ADDRESS & LEGAL DESCRIPTION & CK DIGIT

46.003-1-14.2 046000

Address: Ellicottville-Maples Rd

Town of: Mansfield Ellicottville Cent School:

NYS Tax & Finance School District Code:

314 - Rural vac<10 Roll Sect. 1 **Parcel Dimensions:** 

83.00 X 245.00

Account No.

**Estimated State Aid:** 

**Bank Code** 

CNTY 21,300,484

TOWN 143,891

# PROPERTY TAXPAYER'S BILL OF RIGHTS

Dunkleman Russell J

7939 Erdman Hill Rd Little Valley, NY 14755

The Total Assessed Value of this property is:

2,500

100.00

The Uniform Percentage of Value used to establish assessments in your municipality was: The assessor estimates the Full Market Value of this property as of July 1, 2015 was: 2,500

If you feel your assessment is too high, you have the right to seek a reduction in the future. For further information, please talk to your assessor or go to www.cattco.org/real\_property. Please note that the period for filing complaints on the above assessment has passed.

Value Tax Purpose Full Value Estimate Value Exemption Exemption Tax Purpose Full Value Estimate

PROPERTY TAXES <u>Taxing Purpose</u>	_	Total Tax Levy	% Change From <u>Prior Year</u>	<b>Taxable Assessed Value or Units</b>	Rates per \$1000 or per Unit	Tax Amount
County Tax - 2017		54,596,538	2.2	2,500.00	12.855235	32.14
Town Tax - 2017		609,801	10.4	2,500.00	5.099040	12.75
School Relevy						23.08
Evil Fire Protection	TOTAL	24,291	0.0	2,500.00	.525293	1.31
If 65 or over, and this is your primary residence, you may be						

eligible for a Sr. Citizen exemption. You must apply by 3/1. For more information, call your assessor at 716/307-3959 Taxes from one or more prior levies remain due and owing. For payment information contact the County Treasurers

Office at 716/701-3296 or 716/938-2290.

CONTINUED FAILURE TO PAY ALL OF THE TAXES LEVIED AGAINST THE PROPERTY WILL RESULT IN THE LOSS OF YOUR PROPERTY.

Property description(s): 04 04 07

PENALTY SCHEDULE	Penalty/Interest	Amount	<b>Total Due</b>	
Due By: 01/31/2017	0.00	69.28	69.28	
02/28/2017	0.69	69.28	69.97	
03/31/2017	1.39	69.28	70.67	

TOTAL TAXES DUE

\$69.28

000260

Apply For Third Party Notification By: 11/01/2017

Ellicottville Cent

Ellicottville-Maples Rd

## CHECK BOX [ ] AND RETURN ENTIRE BILL FOR RECEIPT

2017 TOWN & COUNTY TAXES RECEIVER'S STUB Mansfield Town of:

Pay By: 01/31/2017 0.00 69.28 69.28 02/28/2017 0.69 69.28 69.97 03/31/2017 1.39 69.28 70.67

TOTAL TAXES DUE \$69.28 \*\* Prior Taxes Due \*\*

046000 46.003-1-14.2

Bill No.

**Bank Code** 

Dunkleman Russell J 7939 Erdman Hill Rd Little Valley, NY 14755

School:

Property Address:

\* For Fiscal Year 01/01/2017 to 12/31/2017

\* Warrant Date 01/01/2017

Bill No. Sequence No. Page No.

4.53

000261 238

1 of 1

#### MAKE CHECKS PAYABLE TO:

Betty Jane Horning, Collector Town of Mansfield 7691 Toad Hollow Rd Little Valley, NY 14755 716-938-9360 716-257-9288

#### TO PAY IN PERSON

Monday 9:30AM-3:30PM Thursday 5PM-8PM Saturday 9AM-1PM At Mansfield Town Hall 7691 Toad Hollow Rd

SWIS S/B/L ADDRESS & LEGAL DESCRIPTION & CK DIGIT

46.003-1-15 046000

Address: Ellicottville-Maples Rd

Town of: Mansfield Ellicottville Cent School:

NYS Tax & Finance School District Code:

312 - Vac w/imprv Roll Sect. 1

Parcel Acreage:

Account No. 0268

**Bank Code** 

CNTY 21,300,484

TOWN 143,891

## PROPERTY TAXPAYER'S BILL OF RIGHTS

Dunkleman Russell J

7939 Erdman Hill Rd Little Valley, NY 14755

The Total Assessed Value of this property is:

36,900

**Estimated State Aid:** 

The Uniform Percentage of Value used to establish assessments in your municipality was: 100.00 The assessor estimates the Full Market Value of this property as of July 1, 2015 was: 36,900

If you feel your assessment is too high, you have the right to seek a reduction in the future. For further information, please talk to your assessor or go to www.cattco.org/real\_property. Please note that the period for filing complaints on the above assessment has passed.

Value Tax Purpose Full Value Estimate Value Exemption Exemption Tax Purpose Full Value Estimate

PROPERTY TAXES <u>Taxing Purpose</u>	<u>S</u>	Total Tax Levy	% Change From <u>Prior Year</u>	<b>Taxable Assessed Value or Units</b>	Rates per \$1000 or per Unit	Tax Amount
County Tax - 2017		54,596,538	2.2	36,900.00	12.855235	474.36
Town Tax - 2017		609,801	10.4	36,900.00	5.099040	188.15
School Relevy						340.72
Evil Fire Protection	TOTAL	24,291	0.0	36,900.00	.525293	19.38
If 65 or over, and this is your primary residence, you may be						

eligible for a Sr. Citizen exemption. You must apply by 3/1. For more information, call your assessor at 716/307-3959 Taxes from one or more prior levies remain due and owing.

For payment information contact the County Treasurers

Office at 716/701-3296 or 716/938-2290.

CONTINUED FAILURE TO PAY ALL OF THE TAXES LEVIED AGAINST THE

PROPERTY WILL RESULT IN THE LOSS OF YOUR PROPERTY.

Property description(s): 04 04 07

PENALTY SCHEDULE	renaity/interest	Amount	Total Due
Due By: 01/31/2017	0.00	1,022.61	1,022.61
02/28/2017	10.23	1,022.61	1,032.84
03/31/2017	20.45	1,022.61	1,043.06

TOTAL TAXES DUE

\$1,022.61

000261

46.003-1-15

Apply For Third Party Notification By: 11/01/2017

## CHECK BOX [ ] AND RETURN ENTIRE BILL FOR RECEIPT

RECEIVER'S STUB Mansfield Pay By: 01/31/2017 0.00 1.022.61 Ellicottville Cent Ellicottville-Maples Rd

Dunkleman Russell J 7939 Erdman Hill Rd Little Valley, NY 14755

Town of:

School:

Property Address:

1.022.61 02/28/2017 10.23 1,022.61 1,032.84 1,022.61 1,043.06 03/31/2017 20.45

2017 TOWN & COUNTY TAXES

**Bank Code** 

Bill No.

046000

TOTAL TAXES DUE \$1,022.61

\*\* Prior Taxes Due \*\*



\* For Fiscal Year 01/01/2017 to 12/31/2017

\* Warrant Date 01/01/2017

Bill No. Sequence No. Page No.

000262 239

1 of 1

# MAKE CHECKS PAYABLE TO:

Betty Jane Horning, Collector Town of Mansfield 7691 Toad Hollow Rd Little Valley, NY 14755 716-938-9360 716-257-9288

#### TO PAY IN PERSON

Monday 9:30AM-3:30PM Thursday 5PM-8PM Saturday 9AM-1PM At Mansfield Town Hall 7691 Toad Hollow Rd

Dunkleman Russell J 7939 Erdman Hill Rd Little Valley, NY 14755

# SWIS S/B/L ADDRESS & LEGAL DESCRIPTION & CK DIGIT

46.003-1-19 046000

Address: 6961 Ellicottville-Maples Rd

Town of: Mansfield Ellicottville Cent School:

NYS Tax & Finance School District Code:

31.900

100.00

31.900

270 - Mfg housing Roll Sect. 1 **Parcel Dimensions:** 

Account No.

100.00 X 225.00

**Bank Code** 

**Estimated State Aid:** 

CNTY 21,300,484

TOWN 143,891

PROPERTY TAXPAYER'S BILL OF RIGHTS

The Total Assessed Value of this property is:

The Uniform Percentage of Value used to establish assessments in your municipality was: The assessor estimates the Full Market Value of this property as of July 1, 2015 was:

If you feel your assessment is too high, you have the right to seek a reduction in the future. For further information, please talk to your assessor or go to www.cattco.org/real\_property. Please note that the period for filing complaints on the above assessment has passed.

Value Tax Purpose Full Value Estimate Value Exemption Exemption Tax Purpose Full Value Estimate

PROPERTY TAXES  Taxing Purpose	, -	<b>Fotal Tax Levy</b>	% Change From <u>Prior Year</u>	<b>Taxable Assessed Value or Units</b>	Rates per \$1000 or per Unit	Tax Amount
County Tax - 2017		54,596,538	2.2	31,900.00	12.855235	410.08
Town Tax - 2017		609,801	10.4	31,900.00	5.099040	162.66
School Relevy						294.56
Evil Fire Protection	TOTAL	24,291	0.0	31,900.00	.525293	16.76
If 65 or over, and this is	s your primary re	sidence, you may be				

eligible for a Sr. Citizen exemption. You must apply by 3/1. For more information, call your assessor at 716/307-3959 Taxes from one or more prior levies remain due and owing.

For payment information contact the County Treasurers

Office at 716/701-3296 or 716/938-2290.

CONTINUED FAILURE TO PAY ALL OF THE TAXES LEVIED AGAINST THE

PROPERTY WILL RESULT IN THE LOSS OF YOUR PROPERTY.

Property description(s): 04 04 07

PENALTY SCHEDULE	Penalty/Interest	<b>Amount</b>	Total Due	
Due By: 01/31/2017	0.00	884.06	884.06	
02/28/2017	8.84	884.06	892.90	
03/31/2017	17.68	884.06	901.74	

TOTAL TAXES DUE

\$884.06

000262

46.003-1-19

Apply For Third Party Notification By: 11/01/2017

6961 Ellicottville-Maples Rd

Mansfield

Ellicottville Cent

## CHECK BOX [ ] AND RETURN ENTIRE BILL FOR RECEIPT

2017 TOWN & COUNTY TAXES RECEIVER'S STUB

Pay By: 01/31/2017 0.00 884.06 884.06 02/28/2017 8.84 884.06 892.90 884.06 901.74 03/31/2017 17.68

TOTAL TAXES DUE \$884.06

Bill No.

046000

**Bank Code** 

\*\* Prior Taxes Due \*\*

Dunkleman Russell J 7939 Erdman Hill Rd Little Valley, NY 14755

Town of:

School:

Property Address:



\* For Fiscal Year 01/01/2017 to 12/31/2017

MAKE CHECKS PAYABLE TO:

\* Warrant Date 01/01/2017

Bill No. Sequence No.

000263 240

Page No. 1 of 1

TO PAY IN PERSON

7691 Toad Hollow Rd

Betty Jane Horning, Collector Town of Mansfield 7691 Toad Hollow Rd Little Valley, NY 14755 716-938-9360 716-257-9288

Monday 9:30AM-3:30PM Thursday 5PM-8PM Saturday 9AM-1PM At Mansfield Town Hall

Dunkleman Wavne Dunkleman Linda 6064 Dublin Hollow Rd Salamanca, NY 14779

SWIS S/B/L ADDRESS & LEGAL DESCRIPTION & CK DIGIT

54.002-1-35 046000

Address: 6064 Dublin Hollow Rd

Town of: Mansfield Catt-LV Central School:

NYS Tax & Finance School District Code:

240 - Rural res Roll Sect. 1

64.14

Account No. 0121

**Bank Code** 

Parcel Acreage:

CNTY 21,300,484 **Estimated State Aid:** 

190,000

TOWN 143,891

PROPERTY TAXPAYER'S BILL OF RIGHTS

The Total Assessed Value of this property is:

The Uniform Percentage of Value used to establish assessments in your municipality was: 100.00 The assessor estimates the Full Market Value of this property as of July 1, 2015 was: 190,000

If you feel your assessment is too high, you have the right to seek a reduction in the future. For further information, please talk to your assessor or go to www.cattco.org/real\_property. Please note that the period for filing complaints on the above assessment has passed.

For more information, call your assessor at 716/307-3959

Value Tax Purpose Full Value Estimate Value Exemption Exemption Tax Purpose Full Value Estimate Vet War Ct 12,000 COUNTY/TOWN 12,000

PROPERTY TAXES Taxing Purpose	<u>S</u>	Total Tax Levy	% Change From <u>Prior Year</u>	Taxable Assessed Value or Units	Rates per \$1000 or per Unit	Tax Amount
County Tax - 2017		54,596,538	2.2	178,000.00	12.855235	2,288.23
Town Tax - 2017		609,801	10.4	178,000.00	5.099040	907.63
L.v. Fire Protection	TOTAL	21,500	0.0	190,000.00	.696210	132.28
If 65 or over, and this	is your prima	ry residence, you may be				
eligible for a Sr. Citiz	en exemption.	You must apply by 3/1.				

Property description(s): 33 04 07

Penaity/Interest	Amount	<u> 1 otal Due</u>
0.00	3,328.14	3,328.14
33.28	3,328.14	3,361.42
66.56	3,328.14	3,394.70
	<b>0.00</b> 33.28	0.00     3,328.14       33.28     3,328.14

TOTAL TAXES DUE

\$3,328.14

Apply For Third Party Notification By: 11/01/2017

## CHECK BOX [ ] AND RETURN ENTIRE BILL FOR RECEIPT

Bill No. 000263 2017 TOWN & COUNTY TAXES 046000 RECEIVER'S STUB 54.002-1-35 Mansfield Town of: Pay By: 01/31/2017 **Bank Code** 0.00 3.328.14 3.328.14 School: Catt-LV Central 02/28/2017 33.28 3,328.14 3,361.42 Property Address: 6064 Dublin Hollow Rd TOTAL TAXES DUE 03/31/2017 66.56 3,328.14 3,394.70 \$3,328.14

Dunkleman Wayne Dunkleman Linda 6064 Dublin Hollow Rd Salamanca, NY 14779



\* For Fiscal Year 01/01/2017 to 12/31/2017

\* Warrant Date 01/01/2017

Bill No. Sequence No.

000264 241

Page No. 1 of 1

## MAKE CHECKS PAYABLE TO:

Betty Jane Horning, Collector Town of Mansfield 7691 Toad Hollow Rd Little Valley, NY 14755 716-938-9360 716-257-9288

#### TO PAY IN PERSON

Monday 9:30AM-3:30PM Thursday 5PM-8PM Saturday 9AM-1PM At Mansfield Town Hall 7691 Toad Hollow Rd

# SWIS S/B/L ADDRESS & LEGAL DESCRIPTION & CK DIGIT

046000 45.002-1-2.2

Address: 7294 Toad Hollow Rd

Town of: Mansfield School: Catt-LV Central

NYS Tax & Finance School District Code:

53,300

100.00

53,300

270 - Mfg housing Roll Sect. 1

1.30

Parcel Acreage: Account No. 0714

**Estimated State Aid:** 

Bank Code

CNTY 21,300,484

TOWN 143,891

PROPERTY TAXPAYER'S BILL OF RIGHTS

**Dunlap Scott** 

84 Sixteenth St Buffalo, NY 14213

The Total Assessed Value of this property is:

The Uniform Percentage of Value used to establish assessments in your municipality was:

The assessor estimates the Full Market Value of this property as of July 1, 2015 was:

If you feel your assessment is too high, you have the right to seek a reduction in the future. For further information, please talk to your assessor or go to www.cattco.org/real\_property. Please note that the period for filing complaints

on the above assessment has passed.

For more information, call your assessor at 716/307-3959

Exemption Value Tax Purpose Full Value Estimate Exemption Value Tax Purpose Full Value Estimate

PROPERTY TAXES Taxing Purpose	Total Tax Levy	% Change From Prior Year	Taxable Assessed Value or Units	Rates per \$1000 or per Unit	Tax Amount
Taxing Turpose	Total Tax Levy	11101 Teat		or per cint	1 ax Amount
County Tax - 2017	54,596,538	2.2	53,300.00	12.855235	685.18
Town Tax - 2017	609,801	10.4	53,300.00	5.099040	271.78
Fire TO	OTAL 55,000	1.0	53,300.00	1.249200	66.58
If 65 or over, and this is yo	our primary residence, you may	be			
eligible for a Sr. Citizen exemption. You must apply by 3/1.					

Property description(s): 46 04 07

PENALTY SCHEDULE	renaity/interest	Amount	1 otal Due
Due By: 01/31/2017	0.00	1,023.54	1,023.54
02/28/2017	10.24	1,023.54	1,033.78
03/31/2017	20.47	1,023.54	1,044.01

TOTAL TAXES DUE

\$1,023.54

Apply For Third Party Notification By: 11/01/2017

Taxes paid by \_\_\_\_\_CA CF

## CHECK BOX [ ] AND RETURN ENTIRE BILL FOR RECEIPT

Bill No. 000264 2017 TOWN & COUNTY TAXES 046000 45.002-1-2.2 RECEIVER'S STUB Mansfield Town of: Pay By: 01/31/2017 **Bank Code** 0.00 1.023.54 1.023.54 School: Catt-LV Central 02/28/2017 10.24 1,023.54 1,033.78 Property Address: 7294 Toad Hollow Rd TOTAL TAXES DUE 1,023.54 03/31/2017 20.47 1,044.01 \$1,023.54

Dunlap Scott 84 Sixteenth St Buffalo, NY 14213



\* For Fiscal Year 01/01/2017 to 12/31/2017

\* Warrant Date 01/01/2017

Bill No. Sequence No.

000265 242

Page No.

1 of 1

# MAKE CHECKS PAYABLE TO:

Betty Jane Horning, Collector Town of Mansfield 7691 Toad Hollow Rd Little Valley, NY 14755 716-938-9360 716-257-9288

#### TO PAY IN PERSON

Monday 9:30AM-3:30PM Thursday 5PM-8PM Saturday 9AM-1PM At Mansfield Town Hall 7691 Toad Hollow Rd

**Dupius Robert** Dupius Cheryl 2128 Argon Ct

Burlington Ontario, Canada

L7R4E6

# SWIS S/B/L ADDRESS & LEGAL DESCRIPTION & CK DIGIT

55.001-1-10.24 046000 Address: Windsor Rd Town of: Mansfield Ellicottville Cent School:

NYS Tax & Finance School District Code:

314 - Rural vac<10 Roll Sect. 1 **Parcel Dimensions:** 143.30 X 295.00

Account No.

**Bank Code** 

CNTY 21,300,484 **Estimated State Aid:** 19,600

100.00

TOWN 143,891

PROPERTY TAXPAYER'S BILL OF RIGHTS The Total Assessed Value of this property is:

The Uniform Percentage of Value used to establish assessments in your municipality was:

The assessor estimates the Full Market Value of this property as of July 1, 2015 was: 19,600 If you feel your assessment is too high, you have the right to seek a reduction in the future. For further information,

please talk to your assessor or go to www.cattco.org/real\_property. Please note that the period for filing complaints on the above assessment has passed.

For more information, call your assessor at 716/307-3959

Value Tax Purpose Full Value Estimate Value Exemption Exemption Tax Purpose Full Value Estimate

PROPERTY TAXES		% Change From	Taxable Assessed Value or Units	Rates per \$1000		
Taxing Purpose	Total Tax Levy	Prior Year		or per Unit	Tax Amount	
County Tax - 2017	54,596,538	2.2	19,600.00	12.855235	251.96	
Town Tax - 2017	609,801	10.4	19,600.00	5.099040	99.94	
L.v. Fire Protection TC	OTAL 21,500	0.0	19,600.00	.696210	13.65	
If 65 or over, and this is your primary residence, you may be						
eligible for a Sr. Citizen exemption. You must apply by 3/1.						

Property description(s): 10 04 07

PENALTY SCHEDULE	Penalty/Interest	Amount	Total Due
Due By: 01/31/2017	0.00	365.55	365.55
02/28/2017	3.66	365.55	369.21
03/31/2017	7.31	365.55	372.86

TOTAL TAXES DUE

\$365.55

Apply For Third Party Notification By: 11/01/2017

# CHECK BOX [ ] AND RETURN ENTIRE BILL FOR RECEIPT

Bill No. 000265 2017 TOWN & COUNTY TAXES 046000 55.001-1-10.24 RECEIVER'S STUB Mansfield Town of: Pay By: 01/31/2017 **Bank Code** 0.00 365.55 365.55 School: Ellicottville Cent 02/28/2017 3.66 365.55 369.21 Property Address: Windsor Rd TOTAL TAXES DUE 03/31/2017 7.31 365.55 372.86 \$365.55

**Dupius Robert** Dupius Cheryl 2128 Argon Ct Burlington Ontario, Canada L7R4E6



\* For Fiscal Year 01/01/2017 to 12/31/2017

Bill No. Sequence No.

000266 243

Page No. 1 of 1

MAKE CHECKS PAYABLE TO:

\* Warrant Date 01/01/2017

Betty Jane Horning, Collector Town of Mansfield 7691 Toad Hollow Rd Little Valley, NY 14755 716-938-9360 716-257-9288

## TO PAY IN PERSON

Monday 9:30AM-3:30PM Thursday 5PM-8PM Saturday 9AM-1PM At Mansfield Town Hall 7691 Toad Hollow Rd

# SWIS S/B/L ADDRESS & LEGAL DESCRIPTION & CK DIGIT

55.001-1-16.26 046000

Address: 7466 Dublin Hollow Rd

Town of: Mansfield Ellicottville Cent **School:** 

NYS Tax & Finance School District Code:

112,000

100.00

112,000

260 - Seasonal res Roll Sect. 1

2.45

Parcel Acreage: Account No. 5018

**Bank Code** 

**Estimated State Aid:** 

CNTY 21,300,484

TOWN 143,891

PROPERTY TAXPAYER'S BILL OF RIGHTS

Dupree Rubert

Dupree Mary G 649 91st Avenue N

Naples, FL 34108

The Total Assessed Value of this property is:

The Uniform Percentage of Value used to establish assessments in your municipality was:

The assessor estimates the Full Market Value of this property as of July 1, 2015 was:

If you feel your assessment is too high, you have the right to seek a reduction in the future. For further information, please talk to your assessor or go to www.cattco.org/real\_property. Please note that the period for filing complaints on the above assessment has passed.

Value Tax Purpose Full Value Estimate Value Exemption Exemption Tax Purpose Full Value Estimate

PROPERTY TAXES		% Change From	Taxable Assessed Value or Units	Rates per \$1000	
Taxing Purpose	Total Tax Levy	Prior Year		or per Unit	Tax Amount
County Tax - 2017	54,596,538	2.2	112,000.00	12.855235	1,439.79
Town Tax - 2017	609,801	10.4	112,000.00	5.099040	571.09
L.v. Fire Protection TOTAL	21,500	0.0	112,000.00	.696210	77.98
If 65 or over, and this is your primary residence, you may be					
eligible for a Sr. Citizen exemption. You must apply by 3/1.					
For more information, call your assessor at 716/307-3959					

PENALTY SCHEDULE	Penalty/Interest	<b>Amount</b>	Total Due	TOTAL TAXES DUE
Due By: 01/31/2017	0.00	2,088.86	2,088.86	TOTAL TAXES DUE
02/28/2017	20.89	2,088.86	2,109.75	
03/31/2017	41.78	2 088 86	2.130.64	

\$2,088.86

Apply For Third Party Notification By: 11/01/2017

CHECK BOX [ ] AND RETURN ENTIRE BILL FOR RECEIPT

Bill No. 000266 2017 TOWN & COUNTY TAXES 046000 55.001-1-16.26 RECEIVER'S STUB Mansfield Town of: Pay By: 01/31/2017 **Bank Code** 0.00 2,088.86 2.088.86 School: Ellicottville Cent 02/28/2017 20.89 2,088.86 2,109.75 Property Address: 7466 Dublin Hollow Rd TOTAL TAXES DUE 41.78 2,088.86 2,130.64 03/31/2017 \$2,088.86

Dupree Rubert Dupree Mary G 649 91st Avenue N Naples, FL 34108



\* For Fiscal Year 01/01/2017 to 12/31/2017

\* Warrant Date 01/01/2017

Bill No. Sequence No.

000267 244

Page No. 1 of 1

# MAKE CHECKS PAYABLE TO:

Betty Jane Horning, Collector Town of Mansfield 7691 Toad Hollow Rd Little Valley, NY 14755 716-938-9360 716-257-9288

#### TO PAY IN PERSON

Monday 9:30AM-3:30PM Thursday 5PM-8PM Saturday 9AM-1PM At Mansfield Town Hall 7691 Toad Hollow Rd

Eagle Ridge Development LLC C/O Tim Frank

110 Second St

Little Valley, NY 14755

# SWIS S/B/L ADDRESS & LEGAL DESCRIPTION & CK DIGIT

55.001-1-16.27 046000

Address: Dublin Meadows Rd

Town of: Mansfield Ellicottville Cent School:

NYS Tax & Finance School District Code:

51.000

100.00

311 - Res vac land Roll Sect. 1

Parcel Acreage: 4.00

Account No.

**Bank Code** 

**Estimated State Aid:** 

CNTY 21,300,484

TOWN 143,891

PROPERTY TAXPAYER'S BILL OF RIGHTS

The Total Assessed Value of this property is:

For more information, call your assessor at 716/307-3959

The Uniform Percentage of Value used to establish assessments in your municipality was: The assessor estimates the Full Market Value of this property as of July 1, 2015 was:

51.000 If you feel your assessment is too high, you have the right to seek a reduction in the future. For further information,

please talk to your assessor or go to www.cattco.org/real\_property. Please note that the period for filing complaints on the above assessment has passed.

Value Tax Purpose Full Value Estimate Value Exemption Exemption Tax Purpose Full Value Estimate

PROPERTY TAXES <u>Taxing Purpose</u>	Total Tax Levy	% Change From <u>Prior Year</u>	<b>Taxable Assessed Value or Units</b>	Rates per \$1000 or per Unit	Tax Amount
County Tax - 2017	54,596,538	2.2	51,000.00	12.855235	655.62
Town Tax - 2017	609,801	10.4	51,000.00	5.099040	260.05
L.v. Fire Protection TOTAL	21,500	0.0	51,000.00	.696210	35.51
If 65 or over, and this is your prima	ry residence, you may be				
eligible for a Sr. Citizen exemption.	You must apply by 3/1.				

PENALTY SO	CHEDULE	Penalty/Interest	Amount	<b>Total Due</b>
Due By: 01/3	31/2017	0.00	951.18	951.18
02/2	8/2017	9.51	951.18	960.69
03/3	1/2017	19.02	951.18	970.20

TOTAL TAXES DUE

\$951.18

000267

\$951.18

Apply For Third Party Notification By: 11/01/2017

#### CHECK BOX [ ] AND RETURN ENTIRE BILL FOR RECEIPT

Bill No. 2017 TOWN & COUNTY TAXES 046000 55.001-1-16.27 RECEIVER'S STUB Mansfield Town of: Pay By: 01/31/2017 **Bank Code** 0.00 951.18 951.18 School: Ellicottville Cent 02/28/2017 9.51 951.18 960.69 Property Address: Dublin Meadows Rd TOTAL TAXES DUE 03/31/2017 19.02 951.18 970.20

Eagle Ridge Development LLC C/O Tim Frank 110 Second St Little Valley, NY 14755



\* For Fiscal Year 01/01/2017 to 12/31/2017

\* Warrant Date 01/01/2017

Bill No. Sequence No.

3.00

000268 245

Page No.

1 of 1

# MAKE CHECKS PAYABLE TO:

Betty Jane Horning, Collector Town of Mansfield 7691 Toad Hollow Rd Little Valley, NY 14755 716-938-9360 716-257-9288

#### TO PAY IN PERSON

Monday 9:30AM-3:30PM Thursday 5PM-8PM Saturday 9AM-1PM At Mansfield Town Hall 7691 Toad Hollow Rd

Ebersole James Corbett Daniel L 10865 Keller Rd

Clarence Center, NY 14031

# SWIS S/B/L ADDRESS & LEGAL DESCRIPTION & CK DIGIT

45.018-1-8 046000

Address: Toad Hollow Rd Town of: Mansfield

Catt-LV Central School:

NYS Tax & Finance School District Code:

100,000

100.00

100,000

210 - 1 Family Res Roll Sect. 1

Parcel Acreage: Account No.

**Bank Code** 

**Estimated State Aid:** 

CNTY 21,300,484

TOWN 143,891

PROPERTY TAXPAYER'S BILL OF RIGHTS

The Total Assessed Value of this property is:

The Uniform Percentage of Value used to establish assessments in your municipality was: The assessor estimates the Full Market Value of this property as of July 1, 2015 was:

If you feel your assessment is too high, you have the right to seek a reduction in the future. For further information, please talk to your assessor or go to www.cattco.org/real\_property. Please note that the period for filing complaints on the above assessment has passed.

For more information, call your assessor at 716/307-3959

Value Tax Purpose Full Value Estimate Value Exemption Exemption Tax Purpose Full Value Estimate

PROPERTY TAXES			% Change From	Taxable Assessed Value or Units	Rates per \$1000			
Taxing Purpose		Total Tax Levy	Prior Year		or per Unit	Tax Amount		
County Tax - 2017		54,596,538	2.2	100,000.00	12.855235	1,285.52		
Town Tax - 2017		609,801	10.4	100,000.00	5.099040	509.90		
L.v. Fire Protection	TOTAL	21,500	0.0	100,000.00	.696210	69.62		
If 65 or over, and this is your primary residence, you may be								
eligible for a Sr. Citizen exemption. You must apply by 3/1.								

Property description(s): 60 04 07 Indian Village Sub Div

PENALTY SCHEDULE	Penalty/Interest	<u>Amount</u>	Total Due
Due By: 01/31/2017	0.00	1,865.04	1,865.04
02/28/2017	18.65	1,865.04	1,883.69
03/31/2017	37.30	1,865.04	1,902.34

TOTAL TAXES DUE

\$1,865.04

Apply For Third Party Notification By: 11/01/2017

#### CHECK BOX [ ] AND RETURN ENTIRE BILL FOR RECEIPT

Bill No. 000268 2017 TOWN & COUNTY TAXES 046000 RECEIVER'S STUB 45.018-1-8 Mansfield Town of: Pay By: 01/31/2017 **Bank Code** 0.00 1.865.04 1.865.04 School: Catt-LV Central 02/28/2017 18.65 1,865.04 1,883.69 Property Address: Toad Hollow Rd TOTAL TAXES DUE 03/31/2017 37.30 1,865.04 1,902.34 \$1,865.04

Ebersole James Corbett Daniel L. 10865 Keller Rd Clarence Center, NY 14031



\* For Fiscal Year 01/01/2017 to 12/31/2017

\* Warrant Date 01/01/2017

Bill No. Sequence No.

000269 246

Page No.

1 of 1

# MAKE CHECKS PAYABLE TO:

Betty Jane Horning, Collector Town of Mansfield 7691 Toad Hollow Rd Little Valley, NY 14755 716-938-9360 716-257-9288

#### TO PAY IN PERSON

Monday 9:30AM-3:30PM Thursday 5PM-8PM Saturday 9AM-1PM At Mansfield Town Hall 7691 Toad Hollow Rd

# SWIS S/B/L ADDRESS & LEGAL DESCRIPTION & CK DIGIT

45.001-2-27 046000

Address: 8753 Krager Hill Rd

Town of: Mansfield Catt-LV Central School:

NYS Tax & Finance School District Code:

312 - Vac w/imprv Roll Sect. 1

Parcel Acreage:

40.42

Account No.

**Bank Code** 

CNTY 21,300,484 **Estimated State Aid:** 

Tax Purpose

TOWN 143,891

Full Value Estimate

PROPERTY TAXPAYER'S BILL OF RIGHTS

Eckert Scott R

120 Rovner Pl

Wittmer Michael C Dale I Wittmer

Hamburg, NY 14075

The Total Assessed Value of this property is:

39,800 The Uniform Percentage of Value used to establish assessments in your municipality was: 100.00 The assessor estimates the Full Market Value of this property as of July 1, 2015 was: 39,800

If you feel your assessment is too high, you have the right to seek a reduction in the future. For further information, please talk to your assessor or go to www.cattco.org/real\_property. Please note that the period for filing complaints on the above assessment has passed.

Value Tax Purpose Full Value Estimate Value Exemption Exemption

PROPERTY TAXES  Taxing Purpose	Total Tax Levy	% Change From <u>Prior Year</u>	Taxable Assessed Value or Units	Rates per \$1000 or per Unit	Tax Amount
County Tax - 2017	54,596,538	2.2	39,800.00	12.855235	511.64
Town Tax - 2017	609,801	10.4	39,800.00	5.099040	202.94
L.v. Fire Protection TOTAL	21,500	0.0	39,800.00	.696210	27.71

If 65 or over, and this is your primary residence, you may be eligible for a Sr. Citizen exemption. You must apply by 3/1. For more information, call your assessor at 716/307-3959

Property description(s): 60/61 04 07

PENALTY SCHEDULE	Penalty/Interest	<u>Amount</u>	Total Due	r
Due By: 01/31/2017	0.00	742.29	742.29	-
02/28/2017	7.42	742.29	749.71	
03/31/2017	14.85	742.29	757.14	

TOTAL TAXES DUE

14.85

\$742.29

000269

\$742.29

45.001-2-27

Apply For Third Party Notification By: 11/01/2017

757.14

#### CHECK BOX [ ] AND RETURN ENTIRE BILL FOR RECEIPT

Bill No. 2017 TOWN & COUNTY TAXES 046000 RECEIVER'S STUB Mansfield Town of: Pay By: 01/31/2017 **Bank Code** 0.00 742.29 742.29 School: Catt-LV Central 02/28/2017 7.42 742.29 749.71 Property Address: 8753 Krager Hill Rd TOTAL TAXES DUE

03/31/2017

Eckert Scott R Wittmer Michael C. Dale I Wittmer 120 Rovner Pl Hamburg, NY 14075



742.29

\* For Fiscal Year 01/01/2017 to 12/31/2017

\* Warrant Date 01/01/2017

Bill No. Sequence No.

000270 247

Page No. 1 of 1

#### MAKE CHECKS PAYABLE TO:

Betty Jane Horning, Collector Town of Mansfield 7691 Toad Hollow Rd Little Valley, NY 14755 716-938-9360 716-257-9288

#### TO PAY IN PERSON

Monday 9:30AM-3:30PM Thursday 5PM-8PM Saturday 9AM-1PM At Mansfield Town Hall 7691 Toad Hollow Rd

# SWIS S/B/L ADDRESS & LEGAL DESCRIPTION & CK DIGIT

45.003-1-7.1 046000

Address: 7024 Toad Hollow Rd

Town of: Mansfield Catt-LV Central School:

NYS Tax & Finance School District Code:

270 - Mfg housing Roll Sect. 1

6.61

Parcel Acreage:

Account No.

**Bank Code** 

CNTY 21,300,484 **Estimated State Aid:** 35,600

100.00

35,600

TOWN 143,891

PROPERTY TAXPAYER'S BILL OF RIGHTS

Edwards Linda M

7024 Toad Hollow Rd Little Valley, NY 14755

The Total Assessed Value of this property is:

The Uniform Percentage of Value used to establish assessments in your municipality was: The assessor estimates the Full Market Value of this property as of July 1, 2015 was:

If you feel your assessment is too high, you have the right to seek a reduction in the future. For further information, please talk to your assessor or go to www.cattco.org/real\_property. Please note that the period for filing complaints

on the above assessment has passed.

Exemption	<u>Value</u> <u>Tax Purpose</u>	Full Value Estimate	<u>Exemption</u>	<u>Value</u> <u>Tax Purpose</u>	Full Value Estimate
Aged C/t/s	16,020 COUNTY	16,020	Aged C/t/s	16,020 TOWN	16,020

PROPERTY TAXES	<u>S</u>		% Change From	Taxable Assessed Value or Units	Rates per \$1000		
Taxing Purpose		Total Tax Levy	Prior Year	Tulium 1 1 1 1 1 1 1 1 1 1 1 1 1 1 1 1 1 1 1	or per Unit	Tax Amount	
County Tax - 2017		54,596,538	2.2	19,580.00	12.855235	251.71	
Town Tax - 2017		609,801	10.4	19,580.00	5.099040	99.84	
Fire	TOTAL	55,000	1.0	35,600.00	1.249200	44.47	
If 65 or over, and this is your primary residence, you may be							
eligible for a Sr. Citizen exemption. You must apply by 3/1.							

Property description(s): 52 04 07 L/u - Ruth Lasher

For more information, call your assessor at 716/307-3959

1 otal Due	
396.02	J
399.98	
403.94	
	399.98

TOTAL TAXES DUE

\$396.02

Apply For Third Party Notification By: 11/01/2017

CHECK BOX [ ] AND RETURN ENTIRE BILL FOR RECEIPT

Bill No. 000270 2017 TOWN & COUNTY TAXES 046000 45.003-1-7.1 RECEIVER'S STUB Mansfield Town of: 396.02 Bank Code Pay By: 01/31/2017 0.00 396.02 School: Catt-LV Central 02/28/2017 3.96 396.02 399.98 Property Address: 7024 Toad Hollow Rd TOTAL TAXES DUE 03/31/2017 7.92 396.02 403.94 \$396.02

Edwards Linda M 7024 Toad Hollow Rd Little Valley, NY 14755



\* For Fiscal Year 01/01/2017 to 12/31/2017

\* Warrant Date 01/01/2017

Bill No. Sequence No.

000271 248

Page No. 1 of 1

## MAKE CHECKS PAYABLE TO:

Betty Jane Horning, Collector Town of Mansfield 7691 Toad Hollow Rd Little Valley, NY 14755 716-938-9360 716-257-9288

#### TO PAY IN PERSON

Monday 9:30AM-3:30PM Thursday 5PM-8PM Saturday 9AM-1PM At Mansfield Town Hall 7691 Toad Hollow Rd

# SWIS S/B/L ADDRESS & LEGAL DESCRIPTION & CK DIGIT

45.001-2-18 046000

Address: 7025 Toad Hollow Rd

Town of: Mansfield Catt-LV Central School:

NYS Tax & Finance School District Code:

110,000

210 - 1 Family Res Roll Sect. 1

Parcel Acreage:

11.40

Account No.

**Bank Code** 

**Estimated State Aid:** 

CNTY 21,300,484

TOWN 143,891

PROPERTY TAXPAYER'S BILL OF RIGHTS

Eichmann Carole L

Hilton, NY 14468

Eichmann Raymond C 291 North Ave

The Total Assessed Value of this property is:

The Uniform Percentage of Value used to establish assessments in your municipality was: 100.00 The assessor estimates the Full Market Value of this property as of July 1, 2015 was: 110,000

If you feel your assessment is too high, you have the right to seek a reduction in the future. For further information, please talk to your assessor or go to www.cattco.org/real\_property. Please note that the period for filing complaints

on the above assessment has passed.

For more information, call your assessor at 716/307-3959

Value Tax Purpose Full Value Estimate Value Exemption Exemption Tax Purpose Full Value Estimate

PROPERTY TAXES	<u>S</u>		% Change From	Taxable Assessed Value or Units	Rates per \$1000		
Taxing Purpose		Total Tax Levy	Prior Year		or per Unit	Tax Amount	
County Tax - 2017		54,596,538	2.2	110,000.00	12.855235	1,414.08	
Town Tax - 2017		609,801	10.4	110,000.00	5.099040	560.89	
Fire	TOTAL	55,000	1.0	110,000.00	1.249200	137.41	
If 65 or over, and this is your primary residence, you may be							
eligible for a Sr. Citizen exemption. You must apply by 3/1.							

Property description(s): 53 04 07

Penaity/Interest	<u>Amount</u>	<u> 1 otai Due</u>
0.00	2,112.38	2,112.38
21.12	2,112.38	2,133.50
42.25	2,112.38	2,154.63
	<b>0.00</b> 21.12	0.00         2,112.38           21.12         2,112.38

TOTAL TAXES DUE

\$2,112.38

Apply For Third Party Notification By: 11/01/2017

## CHECK BOX [ ] AND RETURN ENTIRE BILL FOR RECEIPT

Bill No. 000271 2017 TOWN & COUNTY TAXES 046000 RECEIVER'S STUB 45.001-2-18 Mansfield Town of: Pay By: 01/31/2017 **Bank Code** 0.00 2.112.38 2.112.38 School: Catt-LV Central 02/28/2017 21.12 2,112.38 2,133.50 Property Address: 7025 Toad Hollow Rd TOTAL TAXES DUE 03/31/2017 42.25 2,154.63 2.112.38 \$2,112.38

Eichmann Carole L Eichmann Raymond C 291 North Ave Hilton, NY 14468



\* For Fiscal Year 01/01/2017 to 12/31/2017

MAKE CHECKS PAYABLE TO:

\* Warrant Date 01/01/2017

Bill No. Sequence No. Page No.

000273 249

1 of 1

#### SWIS S/B/L ADDRESS & LEGAL DESCRIPTION & CK DIGIT TO PAY IN PERSON

Betty Jane Horning, Collector Town of Mansfield 7691 Toad Hollow Rd Little Valley, NY 14755 716-938-9360 716-257-9288

Monday 9:30AM-3:30PM Thursday 5PM-8PM Saturday 9AM-1PM At Mansfield Town Hall 7691 Toad Hollow Rd

Elliott Clark E Elliott Janice L 7393 Maples Rd Little Valley, NY 14755

37.003-1-5.2 046000 Address: Crumb Hill Rd Town of: Mansfield Ellicottville Cent School:

NYS Tax & Finance School District Code:

311 - Res vac land

Roll Sect. 1

\$470.49

Parcel Acreage:

16.05

Account No.

**Bank Code** 

CNTY 21,300,484 **Estimated State Aid:** 24,500

TOWN 143,891

PROPERTY TAXPAYER'S BILL OF RIGHTS

The Total Assessed Value of this property is:

For more information, call your assessor at 716/307-3959

The Uniform Percentage of Value used to establish assessments in your municipality was: 100.00 The assessor estimates the Full Market Value of this property as of July 1, 2015 was: 24,500

If you feel your assessment is too high, you have the right to seek a reduction in the future. For further information, please talk to your assessor or go to www.cattco.org/real\_property. Please note that the period for filing complaints on the above assessment has passed.

Value Tax Purpose Full Value Estimate Value Exemption Exemption Tax Purpose Full Value Estimate

PROPERTY TAXING Purpos		Total Tax Levy	% Change From <u>Prior Year</u>	<b>Taxable Assessed Value or Units</b>	Rates per \$1000 or per Unit	Tax Amount		
County Tax - 20	17	54,596,538	2.2	24,500.00	12.855235	314.95		
Town Tax - 201	7	609,801	10.4	24,500.00	5.099040	124.93		
Fire	TOTAL	55,000	1.0	24,500.00	1.249200	30.61		
If 65 or over, and this is your primary residence, you may be								
eligible for a Sr.	eligible for a Sr. Citizen exemption. You must apply by 3/1.							

PENALTY SCHEDULE	Penalty/Interest	Amount	<b>Total Due</b>	TOTAL TAVES DIE
Due By: 01/31/2017	0.00	470.49	470.49	TOTAL TAXES DUE
02/28/2017	4.70	470.49	475.19	
03/31/2017	9.41	470.49	479.90	

Apply For Third Party Notification By: 11/01/2017

CHECK BOX [ ] AND RETURN ENTIRE BILL FOR RECEIPT

Bill No. 000273 2017 TOWN & COUNTY TAXES 046000 37.003-1-5.2 RECEIVER'S STUB Mansfield Town of: **Bank Code** Pay By: 01/31/2017 0.00 470.49 470.49 School: Ellicottville Cent 02/28/2017 4.70 470.49 475.19 Property Address: Crumb Hill Rd TOTAL TAXES DUE 03/31/2017 9.41 470.49 479.90 \$470.49

Elliott Clark E Elliott Janice L 7393 Maples Rd Little Valley, NY 14755



\* For Fiscal Year 01/01/2017 to 12/31/2017

\* Warrant Date 01/01/2017

Bill No. Sequence No.

000274 250

Page No.

1 of 1

## MAKE CHECKS PAYABLE TO:

Betty Jane Horning, Collector Town of Mansfield 7691 Toad Hollow Rd Little Valley, NY 14755 716-938-9360 716-257-9288

#### TO PAY IN PERSON

Monday 9:30AM-3:30PM Thursday 5PM-8PM Saturday 9AM-1PM At Mansfield Town Hall 7691 Toad Hollow Rd

Elliott Clark E Elliott Janice 7393-7389 E'ville-Maples Little Valley, NY 14755

# SWIS S/B/L ADDRESS & LEGAL DESCRIPTION & CK DIGIT

046000 46.001-1-31

Address: 7389-7393 Ellicottville-Maples Rd

Town of: Mansfield Ellicottville Cent School:

NYS Tax & Finance School District Code:

236,800

100.00

236,800

280 - Res Multiple Roll Sect. 1

28.30

Parcel Acreage:

Account No. 0226

**Bank Code** 

CNTY 21,300,484 **Estimated State Aid:** 

TOWN 143,891

## PROPERTY TAXPAYER'S BILL OF RIGHTS

The Total Assessed Value of this property is:

The Uniform Percentage of Value used to establish assessments in your municipality was: The assessor estimates the Full Market Value of this property as of July 1, 2015 was:

If you feel your assessment is too high, you have the right to seek a reduction in the future. For further information, please talk to your assessor or go to www.cattco.org/real\_property. Please note that the period for filing complaints on the above assessment has passed.

For more information, call your assessor at 716/307-3959

Value Tax Purpose Full Value Estimate Value Exemption Exemption Tax Purpose Full Value Estimate

PROPERTY TAXE	<u>S</u>		% Change From	Taxable Assessed Value or Units	Rates per \$1000		
Taxing Purpose		Total Tax Levy	Prior Year		or per Unit	Tax Amount	
County Tax - 2017		54,596,538	2.2	236,800.00	12.855235	3,044.12	
Town Tax - 2017		609,801	10.4	236,800.00	5.099040	1,207.45	
Fire	TOTAL	55,000	1.0	236,800.00	1.249200	295.81	
If 65 or over, and this is your primary residence, you may be							
eligible for a Sr. Citizen exemption. You must apply by 3/1.							

Property description(s): 22 04 07

Ff 175.00

PENALTY SCHEDULE	Penalty/Interest	<b>Amount</b>	<b>Total Due</b>	
Due By: 01/31/2017	0.00	4,547.38	4,547.38	
02/28/2017	45.47	4,547.38	4,592.85	
03/31/2017	90.95	4,547.38	4,638.33	

TOTAL TAXES DUE

\$4,547.38

Apply For Third Party Notification By: 11/01/2017

7389-7393 Ellicottville-Maples Rd

## CHECK BOX [ ] AND RETURN ENTIRE BILL FOR RECEIPT

2017 TOWN & COUNTY TAXES RECEIVER'S STUB

02/28/2017

03/31/2017

4.547.38 4,547.38

4,547.38

Bill No. 046000

46.001-1-31

000274

Pay By: 01/31/2017 **Bank Code** 0.00 4,547.38 45.47

90.95

4,592.85 4,638.33

TOTAL TAXES DUE \$4,547.38

Elliott Clark E Elliott Janice 7393-7389 E'ville-Maples Little Valley, NY 14755

Town of:

School:

Property Address:

Mansfield

Ellicottville Cent



\* For Fiscal Year 01/01/2017 to 12/31/2017

\* Warrant Date 01/01/2017

Bill No. Sequence No.

000275 251

Page No. 251 Page No. 1 of 1

MAKE CHECKS PAYABLE TO: TO PAY IN PERSON

Betty Jane Horning, Collector Town of Mansfield 7691 Toad Hollow Rd Little Valley, NY 14755 716-938-9360 716-257-9288 Monday 9:30AM-3:30PM Thursday 5PM-8PM Saturday 9AM-1PM At Mansfield Town Hall 7691 Toad Hollow Rd

Ellis Leslie L Ellis Aihme B 6062 Kahler Hill Rd Little Valley, NY 14755 SWIS S/B/L ADDRESS & LEGAL DESCRIPTION & CK DIGIT

046000 54.001-3-9.2

**Address:** 6062 Kahler Hill Rd

Town of: Mansfield School: Catt-LV Central

NYS Tax & Finance School District Code:

122,000

Tax Purpose

112 - Dairy farm Roll Sect. 1

Parcel Acreage: Account No. 0595

Account No. 0393

**Bank Code** 

**Estimated State Aid:** CNTY 21,300,484

57.02

TOWN 143,891

Full Value Estimate

PROPERTY TAXPAYER'S BILL OF RIGHTS

The Total Assessed Value of this property is:

For more information, call your assessor at 716/307-3959

The **Uniform Percentage of Value** used to establish assessments in your municipality was: 100.00
The assessor estimates the **Full Market Value** of this property **as of July 1, 2015 was:** 122,000

If you feel your assessment is too high, you have the right to seek a reduction in the future. For further information, please talk to your assessor or go to www.cattco.org/real\_property. Please note that the period for filing complaints on the above assessment has passed.

 Exemption
 Value
 Tax Purpose
 Full Value Estimate
 Exemption
 Value

PROPERTY TAXES			% Change From	Taxable Assessed Value or Units	Rates per \$1000	
Taxing Purpose		Total Tax Levy	Prior Year		or per Unit	Tax Amount
County Tax - 2017		54,596,538	2.2	122,000.00	12.855235	1,568.34
Town Tax - 2017		609,801	10.4	122,000.00	5.099040	622.08
L.v. Fire Protection	TOTAL	21,500	0.0	122,000.00	.696210	84.94
If 65 or over, and this is your primary residence, you may be						
eligible for a Sr. Citizen exemption. You must apply by 3/1.						

Property description(s): 49/50 04 07

<u>Total Due</u>
2,275.36
5.36 2,298.11
5.36 2,320.87

TOTAL TAXES DUE

\$2,275.36

Apply For Third Party Notification By: 11/01/2017

Taxes paid by \_\_\_\_\_CA CH

## CHECK BOX [ ] AND RETURN ENTIRE BILL FOR RECEIPT

Bill No. 000275 2017 TOWN & COUNTY TAXES 046000 54.001-3-9.2 RECEIVER'S STUB Mansfield Town of: **Bank Code** Pay By: 01/31/2017 0.00 2,275,36 2,275.36 School: Catt-LV Central 02/28/2017 22.75 2,275.36 2,298.11 Property Address: 6062 Kahler Hill Rd TOTAL TAXES DUE 03/31/2017 45.51 2,275.36 2,320.87 \$2,275.36

Ellis Leslie L Ellis Aihme B 6062 Kahler Hill Rd Little Valley, NY 14755



\* For Fiscal Year 01/01/2017 to 12/31/2017

\* Warrant Date 01/01/2017

Bill No. Sequence No.

000276 252

Page No.

1 of 1

# MAKE CHECKS PAYABLE TO:

Betty Jane Horning, Collector Town of Mansfield 7691 Toad Hollow Rd Little Valley, NY 14755 716-938-9360 716-257-9288

#### TO PAY IN PERSON

Monday 9:30AM-3:30PM Thursday 5PM-8PM Saturday 9AM-1PM At Mansfield Town Hall 7691 Toad Hollow Rd

Ellis Roy & Virginia Robertson Lee 100 Plains Rd W #801 Burlington, Ont, Canada L7T 0A5

# SWIS S/B/L ADDRESS & LEGAL DESCRIPTION & CK DIGIT

46.001-1-11 046000

Address: 7164 Ellicottville-Maples Rd

Town of: Mansfield Ellicottville Cent School:

NYS Tax & Finance School District Code:

29,000

270 - Mfg housing Roll Sect. 1 **Parcel Dimensions:** 

Account No.

229.26 X 165.00

**Bank Code** 

**Estimated State Aid:** 

CNTY 21,300,484

TOWN 143,891

PROPERTY TAXPAYER'S BILL OF RIGHTS

The Total Assessed Value of this property is:

For more information, call your assessor at 716/307-3959

The Uniform Percentage of Value used to establish assessments in your municipality was: 100.00 The assessor estimates the Full Market Value of this property as of July 1, 2015 was: 29,000

If you feel your assessment is too high, you have the right to seek a reduction in the future. For further information, please talk to your assessor or go to www.cattco.org/real\_property. Please note that the period for filing complaints on the above assessment has passed.

Value Tax Purpose Full Value Estimate Value Exemption Exemption Tax Purpose Full Value Estimate

PROPERTY TAX Taxing Purpose		Total Tax Levy	% Change From <u>Prior Year</u>	<b>Taxable Assessed Value or Units</b>	Rates per \$1000 or per Unit	Tax Amount
County Tax - 2017	7	54,596,538	2.2	29,000.00	12.855235	372.80
Town Tax - 2017		609,801	10.4	29,000.00	5.099040	147.87
Fire	TOTAL	55,000	1.0	29,000.00	1.249200	36.23
If 65 or over, and this is your primary residence, you may be						
eligible for a Sr. Citizen exemption. You must apply by 3/1.						

Property description(s): 13 04 07

PENALTY SCHEDULE	Penalty/Interest	<b>Amount</b>	<b>Total Due</b>	
Due By: 01/31/2017	0.00	556.90	556.90	
02/28/2017	5.57	556.90	562.47	
03/31/2017	11.14	556.90	568.04	

TOTAL TAXES DUE

\$556.90

Apply For Third Party Notification By: 11/01/2017

## CHECK BOX [ ] AND RETURN ENTIRE BILL FOR RECEIPT

Bill No. 000276 2017 TOWN & COUNTY TAXES 046000 RECEIVER'S STUB 46.001-1-11 Mansfield Town of: Pay By: 01/31/2017 **Bank Code** 0.00 556.90 556.90 School: Ellicottville Cent 02/28/2017 5.57 556.90 562.47 Property Address: 7164 Ellicottville-Maples Rd TOTAL TAXES DUE 03/31/2017 11.14 556.90 568.04 \$556.90

Ellis Roy & Virginia Robertson Lee 100 Plains Rd W #801 Burlington, Ont, Canada L7T 0Ă5



\* For Fiscal Year 01/01/2017 to 12/31/2017

\* Warrant Date 01/01/2017

Bill No. Sequence No.

000277 253

Page No. 253

# MAKE CHECKS PAYABLE TO:

Betty Jane Horning, Collector Town of Mansfield 7691 Toad Hollow Rd Little Valley, NY 14755 716-938-9360 716-257-9288

#### TO PAY IN PERSON

Monday 9:30AM-3:30PM Thursday 5PM-8PM Saturday 9AM-1PM At Mansfield Town Hall 7691 Toad Hollow Rd

Erdmann Robert Erdmann Antoinet 27 Dublin Meadows Rd

Salamanca, NY 14779

# SWIS S/B/L ADDRESS & LEGAL DESCRIPTION & CK DIGIT

046000 55.001-1-16.18

**Address:** 27 Dublin Meadows Rd

**Town of:** Mansfield **School:** Ellicottville Cent

**NYS Tax & Finance School District Code:** 

210 - 1 Family Res Roll Sect. 1

Parcel Acreage: 2.50

Account No. 0686

Bank Code

**Estimated State Aid:** CNTY 21,300,484

309,000

100.00

309,000

TOWN 143,891

PROPERTY TAXPAYER'S BILL OF RIGHTS

The Total Assessed Value of this property is:

The **Uniform Percentage of Value** used to establish assessments in your municipality was:

The assessor estimates the **Full Market Value** of this property **as of July 1, 2015 was:** 

If you feel your assessment is too high, you have the right to seek a reduction in the future. For further information, please talk to your assessor or go to www.cattco.org/real\_property. Please note that the period for filing complaints

on the above assessment has passed.

<b>Exemption</b>	<u>Value</u>	Tax Purpose	Full Value Estimate	<b>Exemption</b>	Value	Tax Purpose	Full Value Estimate
------------------	--------------	-------------	---------------------	------------------	-------	-------------	---------------------

PROPERTY TAXES		% Change From	Taxable Assessed Value or Units	Rates per \$1000		
Taxing Purpose	<b>Total Tax Levy</b>	Prior Year		or per Unit	Tax Amount	
County Tax - 2017	54,596,538	2.2	309,000.00	12.855235	3,972.27	
Town Tax - 2017	609,801	10.4	309,000.00	5.099040	1,575.60	
L.v. Fire Protection T	OTAL 21,500	0.0	309,000.00	.696210	215.13	
If 65 or over, and this is your primary residence, you may be						
eligible for a Sr. Citizen exemption. You must apply by 3/1.						
For more information, ca	ll your assessor at 716/307-3959					

Property description(s): 17 04 07

PENALTY SCHEDULE	renaity/interest	Amount	1 otai Due
Due By: 01/31/2017	0.00	5,763.00	5,763.00
02/28/2017	57.63	5,763.00	5,820.63
03/31/2017	115.26	5,763.00	5,878.26

TOTAL TAXES DUE

\$5,763.00

Apply For Third Party Notification By: 11/01/2017

Taxes paid by \_\_\_\_\_CA CH

## CHECK BOX [ ] AND RETURN ENTIRE BILL FOR RECEIPT

Bill No. 000277 2017 TOWN & COUNTY TAXES 046000 55.001-1-16.18 RECEIVER'S STUB Mansfield Town of: Pay By: 01/31/2017 **Bank Code** 0.00 5,763.00 5.763.00 School: Ellicottville Cent 02/28/2017 57.63 5,763.00 5,820.63 Property Address: 27 Dublin Meadows Rd TOTAL TAXES DUE 03/31/2017 115.26 5,763.00 5,878.26 \$5,763.00

Erdmann Robert Erdmann Antoinet 27 Dublin Meadows Rd Salamanca, NY 14779



\* For Fiscal Year 01/01/2017 to 12/31/2017

\* Warrant Date 01/01/2017

Bill No. Sequence No.

000278 254

Page No. 254

# MAKE CHECKS PAYABLE TO:

Betty Jane Horning, Collector Town of Mansfield 7691 Toad Hollow Rd Little Valley, NY 14755 716-938-9360 716-257-9288

#### TO PAY IN PERSON

Monday 9:30AM-3:30PM Thursday 5PM-8PM Saturday 9AM-1PM At Mansfield Town Hall 7691 Toad Hollow Rd 046000 46.003-1-13.1

Address: 7006 Ellicottville-Maples Rd
Town of: Mansfield
School: Ellicottville Cent

**NYS Tax & Finance School District Code:** 

232,500

100.00

232,500

SWIS S/B/L ADDRESS & LEGAL DESCRIPTION & CK DIGIT

210 - 1 Family Res Roll Sect. 1

6.23

Parcel Acreage:
Account No. 0150

Dowle Code

Bank Code

**Estimated State Aid:** 

CNTY 21,300,484

TOWN 143,891

PROPERTY TAXPAYER'S BILL OF RIGHTS

Erickson Brian F

Bemus Point, NY 14712

Erickson Carol PO Box 606

The Total Assessed Value of this property is:

The **Uniform Percentage of Value** used to establish assessments in your municipality was:

The assessor estimates the **Full Market Value** of this property **as of July 1, 2015 was:** 

If you feel your assessment is too high, you have the right to seek a reduction in the future. For further information, please talk to your assessor or go to www.cattco.org/real\_property. Please note that the period for filing complaints

on the above assessment has passed.

<u>Exemption</u> <u>Value Tax Purpose</u> <u>Full Value Estimate</u> <u>Exemption</u> <u>Value Tax Purpose</u> <u>Full Value Estimate</u>

PROPERTY TAXES <u>Taxing Purpose</u>		Total Tax Levy	% Change From <u>Prior Year</u>	Taxable Assessed Value or Units	Rates per \$1000 or per Unit	Tax Amount
County Tax - 2017		54,596,538	2.2	232,500.00	12.855235	2,988.84
Town Tax - 2017		609,801	10.4	232,500.00	5.099040	1,185.53
Evil Fire Protection	TOTAL	24,291	0.0	232,500.00	.525293	122.13
If 65 or over, and this is your primary residence, you may be						

eligible for a Sr. Citizen exemption. You must apply by 3/1. For more information, call your assessor at 716/307-3959

Property description(s): 04 04 07

PENALTY SCHEDULE	Penalty/Interest	<b>Amount</b>	<b>Total Due</b>	TOTAL TAYES DIE
Due By: 01/31/2017	0.00	4,296.50	4,296.50	TOTAL TAXES DUE
02/28/2017	42.97	4,296.50	4,339.47	
03/31/2017	85.93	4,296.50	4,382.43	

\$4,296.50

Apply For Third Party Notification By: 11/01/2017

Taxes paid by \_\_\_\_\_CA CH

## CHECK BOX [ ] AND RETURN ENTIRE BILL FOR RECEIPT

Bill No. 000278 2017 TOWN & COUNTY TAXES 046000 46.003-1-13.1 RECEIVER'S STUB Mansfield Town of: Pay By: 01/31/2017 **Bank Code** 0.00 4,296,50 4.296.50 School: Ellicottville Cent 02/28/2017 42.97 4,296.50 4,339.47 Property Address: 7006 Ellicottville-Maples Rd TOTAL TAXES DUE 03/31/2017 85.93 4,296.50 4,382.43 \$4,296.50

Erickson Brian F Erickson Carol PO Box 606 Bemus Point, NY 14712



\* For Fiscal Year 01/01/2017 to 12/31/2017

\* Warrant Date 01/01/2017

Bill No. Sequence No.

000279 255

Page No.

1 of 1

# MAKE CHECKS PAYABLE TO:

Betty Jane Horning, Collector Town of Mansfield 7691 Toad Hollow Rd Little Valley, NY 14755 716-938-9360 716-257-9288

#### TO PAY IN PERSON

Monday 9:30AM-3:30PM Thursday 5PM-8PM Saturday 9AM-1PM At Mansfield Town Hall 7691 Toad Hollow Rd

SWIS S/B/L ADDRESS & LEGAL DESCRIPTION & CK DIGIT

36.003-2-2.2 046000 Address: W Hill Rd Town of: Mansfield Catt-LV Central School:

NYS Tax & Finance School District Code:

8,200

8,200

100.00

314 - Rural vac<10 Roll Sect. 1 1.10

Parcel Acreage: Account No.

**Bank Code** 

CNTY 21,300,484 **Estimated State Aid:** 

TOWN 143,891

PROPERTY TAXPAYER'S BILL OF RIGHTS

Erskine Lynette

11416 197th. St Saint Albans, NY 11412

The Total Assessed Value of this property is:

The Uniform Percentage of Value used to establish assessments in your municipality was: The assessor estimates the Full Market Value of this property as of July 1, 2015 was:

If you feel your assessment is too high, you have the right to seek a reduction in the future. For further information, please talk to your assessor or go to www.cattco.org/real\_property. Please note that the period for filing complaints

on the above assessment has passed.

Value Tax Purpose Full Value Estimate Value Exemption Exemption Tax Purpose Full Value Estimate

PROPERTY TAXES <u>Taxing Purpose</u>		Total Tax Levy	% Change From <u>Prior Year</u>	<b>Taxable Assessed Value or Units</b>	Rates per \$1000 or per Unit	Tax Amount
County Tax - 2017		54,596,538	2.2	8,200.00	12.855235	105.41
Town Tax - 2017		609,801	10.4	8,200.00	5.099040	41.81
School Relevy						130.80
Fire	TOTAL	55,000	1.0	8,200.00	1.249200	10.24
If 65 or over, and this is your primary residence, you may be						

eligible for a Sr. Citizen exemption. You must apply by 3/1. For more information, call your assessor at 716/307-3959 Taxes from one or more prior levies remain due and owing. For payment information contact the County Treasurers

Office at 716/701-3296 or 716/938-2290.

CONTINUED FAILURE TO PAY ALL OF THE TAXES LEVIED AGAINST THE PROPERTY WILL RESULT IN THE LOSS OF YOUR PROPERTY.

Property description(s): 72 04 07

PENALTY SCHEDULE	Penaity/Interest	<u>Amount</u>	Total Due	,
Due By: 01/31/2017	0.00	288.26	288.26	
02/28/2017	2.88	288.26	291.14	
03/31/2017	5.77	288.26	294.03	

TOTAL TAXES DUE

\$288.26

Apply For Third Party Notification By: 11/01/2017

## CHECK BOX [ ] AND RETURN ENTIRE BILL FOR RECEIPT

Bill No. 2017 TOWN & COUNTY TAXES 046000 36.003-2-2.2 RECEIVER'S STUB Mansfield Town of: Pay By: 01/31/2017 **Bank Code** 0.00 288.26 288.26 School: Catt-LV Central 02/28/2017 2.88 288.26 291.14 Property Address: W Hill Rd 03/31/2017 5.77 288.26 294.03

Erskine Lynette 11416 197th. St Saint Albans, NY 11412

000279

TOTAL TAXES DUE \$288.26

\*\* Prior Taxes Due \*\*

\* For Fiscal Year 01/01/2017 to 12/31/2017

MAKE CHECKS PAYABLE TO:

\* Warrant Date 01/01/2017

Bill No. Sequence No. Page No.

000280 256

1 of 1

Roll Sect. 1

## TO PAY IN PERSON

Betty Jane Horning, Collector Town of Mansfield 7691 Toad Hollow Rd Little Valley, NY 14755 716-938-9360 716-257-9288

Monday 9:30AM-3:30PM Thursday 5PM-8PM Saturday 9AM-1PM At Mansfield Town Hall 7691 Toad Hollow Rd

**EVL Property Trust The** Dushnisky Lidia 35 Byron St Oakville, ONT, Canada L6J 6E6

SWIS S/B/L ADDRESS & LEGAL DESCRIPTION & CK DIGIT

55.001-2-29.22 046000 Address: 7311 Bibbs Rd Town of: Mansfield Ellicottville Cent School:

NYS Tax & Finance School District Code:

210 - 1 Family Res Parcel Acreage: 2.58

534.500

100.00

534.500

Account No.

**Estimated State Aid:** 

**Bank Code** 

CNTY 21,300,484

TOWN 143,891

PROPERTY TAXPAYER'S BILL OF RIGHTS The Total Assessed Value of this property is:

The Uniform Percentage of Value used to establish assessments in your municipality was:

The assessor estimates the Full Market Value of this property as of July 1, 2015 was:

If you feel your assessment is too high, you have the right to seek a reduction in the future. For further information, please talk to your assessor or go to www.cattco.org/real\_property. Please note that the period for filing complaints on the above assessment has passed.

For more information, call your assessor at 716/307-3959

Value Tax Purpose Full Value Estimate Value Exemption Exemption Tax Purpose Full Value Estimate

PROPERTY TAXES <u>Taxing Purpose</u>	Total Tax Levy	% Change From <u>Prior Year</u>	Taxable Assessed Value or Units	Rates per \$1000 or per Unit	Tax Amount	
County Tax - 2017	54,596,538	2.2	534,500.00	12.855235	6,871.12	
Town Tax - 2017	609,801	10.4	534,500.00	5.099040	2,725.44	
Evil Fire Protection TOTAL	24,291	0.0	534,500.00	.525293	280.77	
If 65 or over, and this is your primary residence, you may be						
eligible for a Sr. Citizen exemption.	You must apply by 3/1.					

Property description(s): 02 04 07

Ff 320.00

PENALTY SCHEDULE Penalty/Interest Amount **Total Due** Due By: 01/31/2017 0.00 9.877.33 9,877.33 02/28/2017 98.77 9,877.33 9,976.10 10,074.88 03/31/2017 197.55 9,877.33

TOTAL TAXES DUE

\$9,877.33

000280

\$9,877.33

Apply For Third Party Notification By: 11/01/2017

Mansfield

Ellicottville Cent

7311 Bibbs Rd

#### CHECK BOX [ ] AND RETURN ENTIRE BILL FOR RECEIPT

2017 TOWN & COUNTY TAXES RECEIVER'S STUB

Pay By: 01/31/2017 0.00 9.877.33 9.877.33 02/28/2017 98.77 9,877.33 9,976.10 197.55 03/31/2017 9,877.33 10,074.88

**Bank Code** TOTAL TAXES DUE

046000 55.001-2-29.22

Bill No.

**EVL Property Trust The** Dushnisky Lidia 35 Byron St Oakville, ONT, Canada L6J 6E6

Town of:

School:

Property Address:



\* For Fiscal Year 01/01/2017 to 12/31/2017

\* Warrant Date 01/01/2017

Bill No. Sequence No. Page No.

000281 257

1 of 1

#### SWIS S/B/L ADDRESS & LEGAL DESCRIPTION & CK DIGIT TO PAY IN PERSON 45.014-1-4

046000

Address:

Town of:

School:

MAKE CHECKS PAYABLE TO: Betty Jane Horning, Collector Town of Mansfield 7691 Toad Hollow Rd Little Valley, NY 14755

716-938-9360 716-257-9288

Monday 9:30AM-3:30PM Thursday 5PM-8PM Saturday 9AM-1PM At Mansfield Town Hall 7691 Toad Hollow Rd

Catt-LV Central NYS Tax & Finance School District Code:

3,100

314 - Rural vac<10 Roll Sect. 1 Parcel Acreage: 2.08

Toad Hollow Rd (Off)

Account No.

**Estimated State Aid:** 

Mansfield

**Bank Code** 

CNTY 21,300,484

TOWN 143,891

PROPERTY TAXPAYER'S BILL OF RIGHTS

Falcone Richard F

Lewiston, NY 14092

Falcone Jeane 532 Pletcher Rd

The Total Assessed Value of this property is:

The Uniform Percentage of Value used to establish assessments in your municipality was: 100.00 The assessor estimates the Full Market Value of this property as of July 1, 2015 was: 3,100

If you feel your assessment is too high, you have the right to seek a reduction in the future. For further information, please talk to your assessor or go to www.cattco.org/real\_property. Please note that the period for filing complaints on the above assessment has passed.

Value Tax Purpose Full Value Estimate Value Exemption Exemption Tax Purpose Full Value Estimate

Total Tax Levy	% Change From <u>Prior Year</u>	Taxable Assessed Value or Units	Rates per \$1000 or per Unit	Tax Amount		
54,596,538	2.2	3,100.00	12.855235	39.85		
609,801	10.4	3,100.00	5.099040	15.81		
21,500	0.0	3,100.00	.696210	2.16		
If 65 or over, and this is your primary residence, you may be eligible for a Sr. Citizen exemption. You must apply by 3/1.						
	54,596,538 609,801 21,500 ry residence, you may be	Total Tax Levy         Prior Year           54,596,538         2.2           609,801         10.4           21,500         0.0           ry residence, you may be	Total Tax Levy         Prior Year           54,596,538         2.2         3,100.00           609,801         10.4         3,100.00           21,500         0.0         3,100.00           ry residence, you may be	Total Tax Levy         Prior Year         or per Unit           54,596,538         2.2         3,100.00         12.855235           609,801         10.4         3,100.00         5.099040           21,500         0.0         3,100.00         .696210           ry residence, you may be		

Property description(s): 60 04 07 Indian Village Sub Div

For more information, call your assessor at 716/307-3959

PENALTY	SCHEDULE	Penalty/Interest	Amount	Total Due
Due By:	01/31/2017	0.00	57.82	57.82
	02/28/2017	0.58	57.82	58.40
	03/31/2017	1.16	57.82	58.98

TOTAL TAXES DUE

\$57.82

Apply For Third Party Notification By: 11/01/2017

## CHECK BOX [ ] AND RETURN ENTIRE BILL FOR RECEIPT

Bill No. 000281 2017 TOWN & COUNTY TAXES 046000 RECEIVER'S STUB 45.014-1-4 Mansfield Town of: Pay By: 01/31/2017 **Bank Code** 0.00 57.82 57.82 School: Catt-LV Central 02/28/2017 0.58 57.82 58.40 Property Address: Toad Hollow Rd (Off) TOTAL TAXES DUE 03/31/2017 57.82 58.98 1.16 \$57.82

Falcone Richard F Falcone Jeane 532 Pletcher Rd Lewiston, NY 14092



\* For Fiscal Year 01/01/2017 to 12/31/2017

\* Warrant Date 01/01/2017

Bill No. Sequence No.

000282 258

Page No.

1 of 1

#### MAKE CHECKS PAYABLE TO:

Betty Jane Horning, Collector Town of Mansfield 7691 Toad Hollow Rd Little Valley, NY 14755 716-938-9360 716-257-9288

#### TO PAY IN PERSON

Monday 9:30AM-3:30PM Thursday 5PM-8PM Saturday 9AM-1PM At Mansfield Town Hall 7691 Toad Hollow Rd

Falk Barbara Lee 600 Main St Unit 502

Buffalo, NY 14202

# SWIS S/B/L ADDRESS & LEGAL DESCRIPTION & CK DIGIT

46.003-1-25 046000

Address: 6434 Hencoop Hollow Rd

Town of: Mansfield Ellicottville Cent School:

NYS Tax & Finance School District Code:

255,000

100.00

255,000

210 - 1 Family Res Roll Sect. 1

**Parcel Dimensions:** 100.00 X 0.00

Account No.

**Bank Code** 

**Estimated State Aid:** 

CNTY 21,300,484

TOWN 143,891

PROPERTY TAXPAYER'S BILL OF RIGHTS

The Total Assessed Value of this property is:

The Uniform Percentage of Value used to establish assessments in your municipality was: The assessor estimates the Full Market Value of this property as of July 1, 2015 was:

If you feel your assessment is too high, you have the right to seek a reduction in the future. For further information, please talk to your assessor or go to www.cattco.org/real\_property. Please note that the period for filing complaints

on the above assessment has passed.

eligible for a Sr. Citizen exemption. You must apply by 3/1. For more information, call your assessor at 716/307-3959

Value Tax Purpose Full Value Estimate Value Exemption Exemption Tax Purpose Full Value Estimate

PROPERTY TAXES <u>Taxing Purpose</u>		Total Tax Levy	% Change From <u>Prior Year</u>	Taxable Assessed Value or Units	Rates per \$1000 or per Unit	Tax Amount
County Tax - 2017		54,596,538	2.2	255,000.00	12.855235	3,278.08
Town Tax - 2017		609,801	10.4	255,000.00	5.099040	1,300.26
<b>Evil Fire Protection</b>	TOTAL	24,291	0.0	255,000.00	.525293	133.95
If 65 or over, and this is your primary residence, you may be						

Property description(s): 03 04 07

Penalty/Interest	<u>Amount</u>	Total Due
0.00	4,712.29	4,712.29
47.12	4,712.29	4,759.41
94.25	4,712.29	4,806.54
	<b>0.00</b> 47.12	0.00     4,712.29       47.12     4,712.29

TOTAL TAXES DUE

\$4,712.29

000282

\$4,712.29

46.003-1-25

TOTAL TAXES DUE

Bill No.

046000

**Bank Code** 

Apply For Third Party Notification By: 11/01/2017

Mansfield

Ellicottville Cent

6434 Hencoop Hollow Rd

## CHECK BOX [ ] AND RETURN ENTIRE BILL FOR RECEIPT

2017 TOWN & COUNTY TAXES RECEIVER'S STUB

Pay By: 01/31/2017 0.00 4,712,29 4.712.29 02/28/2017 47.12 4,712.29 4,759.41 03/31/2017 94.25 4,712.29 4,806.54

Falk Barbara Lee 600 Main St Unit 502 Buffalo, NY 14202

Town of:

School:

Property Address:



\* For Fiscal Year 01/01/2017 to 12/31/2017

\* Warrant Date 01/01/2017

Bill No. Sequence No.

000283 259

Page No. 1 of 1

#### MAKE CHECKS PAYABLE TO:

Betty Jane Horning, Collector Town of Mansfield 7691 Toad Hollow Rd Little Valley, NY 14755 716-938-9360 716-257-9288

#### TO PAY IN PERSON

Monday 9:30AM-3:30PM Thursday 5PM-8PM Saturday 9AM-1PM At Mansfield Town Hall 7691 Toad Hollow Rd

SWIS S/B/L ADDRESS & LEGAL DESCRIPTION & CK DIGIT

46.001-1-9.2 046000

Address: 7228 Ellicottville-Maples Rd Town of: Mansfield

Ellicottville Cent School:

NYS Tax & Finance School District Code:

210 - 1 Family Res Roll Sect. 1

3.00

Parcel Acreage: Account No.

**Bank Code** 

CNTY 21,300,484 **Estimated State Aid:** 

101.500

TOWN 143,891

PROPERTY TAXPAYER'S BILL OF RIGHTS

Farrell Lenore

Ellicottville, NY 14731

PO Box 864

The Total Assessed Value of this property is:

The Uniform Percentage of Value used to establish assessments in your municipality was: 100.00 The assessor estimates the Full Market Value of this property as of July 1, 2015 was: 101.500

If you feel your assessment is too high, you have the right to seek a reduction in the future. For further information, please talk to your assessor or go to www.cattco.org/real\_property. Please note that the period for filing complaints

on the above assessment has passed.

Value Tax Purpose Full Value Estimate Value Exemption Exemption Tax Purpose Full Value Estimate

PROPERTY TAXES	<u>S</u>		% Change From	Taxable Assessed Value or Units	Rates per \$1000	
Taxing Purpose		Total Tax Levy	Prior Year		or per Unit	Tax Amount
County Tax - 2017		54,596,538	2.2	101,500.00	12.855235	1,304.81
Town Tax - 2017		609,801	10.4	101,500.00	5.099040	517.55
Fire	TOTAL	55,000	1.0	101,500.00	1.249200	126.79
If 65 or over, and this is your primary residence, you may be						
eligible for a Sr. Citizen exemption. You must apply by 3/1.						

Property description(s): 13/21 04 07

For more information, call your assessor at 716/307-3959

Ff 145.0

**Total Due** 

1.949.15 1,968.64 1,988.13

PENALTY SCHEDULE	Penalty/Interest	<u>Amount</u>
Due By: 01/31/2017	0.00	1,949.15
02/28/2017	19.49	1,949.15
03/31/2017	38.98	1,949.15

TOTAL TAXES DUE


\$1,949.15

Apply For Third Party Notification By: 11/01/2017

# CHECK BOX [ ] AND RETURN ENTIRE BILL FOR RECEIPT

Bill No. 000283 2017 TOWN & COUNTY TAXES 046000 46.001-1-9.2 RECEIVER'S STUB Mansfield Town of: Pay By: 01/31/2017 **Bank Code** 0.00 1,949.15 1.949.15 School: Ellicottville Cent 02/28/2017 19.49 1,949.15 1,968.64 Property Address: TOTAL TAXES DUE 7228 Ellicottville-Maples Rd 03/31/2017 38.98 1,949.15 1,988.13 \$1,949.15

Farrell Lenore PO Box 864 Ellicottville, NY 14731



\* For Fiscal Year 01/01/2017 to 12/31/2017

\* Warrant Date 01/01/2017

Bill No. Sequence No. Page No.

000284 260

1 of 1

## MAKE CHECKS PAYABLE TO:

Betty Jane Horning, Collector Town of Mansfield 7691 Toad Hollow Rd Little Valley, NY 14755 716-938-9360 716-257-9288

#### TO PAY IN PERSON

Monday 9:30AM-3:30PM Thursday 5PM-8PM Saturday 9AM-1PM At Mansfield Town Hall 7691 Toad Hollow Rd

Feldman Laura 7522 Windsor Rd Salamanca, NY 14779-9724

# SWIS S/B/L ADDRESS & LEGAL DESCRIPTION & CK DIGIT

54.002-1-18 046000 Address: Windsor Rd Town of: Mansfield Catt-LV Central School:

NYS Tax & Finance School District Code:

15.800

100.00

15.800

105 - Vac farmland Roll Sect. 1

39.60

Parcel Acreage:

Account No.

**Estimated State Aid:** 

**Bank Code** 

CNTY 21,300,484

TOWN 143,891

## PROPERTY TAXPAYER'S BILL OF RIGHTS

The Total Assessed Value of this property is:

For more information, call your assessor at 716/307-3959

The Uniform Percentage of Value used to establish assessments in your municipality was: The assessor estimates the Full Market Value of this property as of July 1, 2015 was:

If you feel your assessment is too high, you have the right to seek a reduction in the future. For further information, please talk to your assessor or go to www.cattco.org/real\_property. Please note that the period for filing complaints on the above assessment has passed.

Value Tax Purpose Full Value Estimate Value Exemption Exemption Tax Purpose Full Value Estimate

PROPERTY TAXES  Taxing Purpose	<u>Total Tax Levy</u>	% Change From <u>Prior Year</u>	Taxable Assessed Value or Units	Rates per \$1000 or per Unit	Tax Amount		
County Tax - 2017	54,596,538	2.2	15,800.00	12.855235	203.11		
Town Tax - 2017	609,801	10.4	15,800.00	5.099040	80.56		
L.v. Fire Protection TO	TAL 21,500	0.0	15,800.00	.696210	11.00		
If 65 or over, and this is your primary residence, you may be							
eligible for a Sr. Citizen exemption. You must apply by 3/1							

Property description(s): 26 04 07

CHEDULE <u>re</u>	nany/interest	Amount	Total Due
31/2017	0.00	294.67	294.67
28/2017	2.95	294.67	297.62
31/2017	5.89	294.67	300.56
	<b>31/2017</b> 28/2017	<b>31/2017 0.00</b> 28/2017 2.95	<b>31/2017 0.00 294.67</b> 28/2017 2.95 294.67

TOTAL TAXES DUE

\$294.67

Apply For Third Party Notification By: 11/01/2017

## CHECK BOX [ ] AND RETURN ENTIRE BILL FOR RECEIPT

Bill No. 000284 2017 TOWN & COUNTY TAXES 046000 RECEIVER'S STUB 54.002-1-18 Mansfield Town of: Pay By: 01/31/2017 **Bank Code** 0.00 294.67 294.67 School: Catt-LV Central 02/28/2017 2.95 294.67 297.62 Property Address: Windsor Rd TOTAL TAXES DUE 03/31/2017 5.89 294.67 300.56 \$294.67

Feldman Laura 7522 Windsor Rd Salamanca, NY 14779-9724



\* For Fiscal Year 01/01/2017 to 12/31/2017

\* Warrant Date 01/01/2017

Bill No. Sequence No.

000285

Page No.

261 1 of 1

MAKE CHECKS PAYABLE TO:

Betty Jane Horning, Collector

716-938-9360 716-257-9288

Town of Mansfield

7691 Toad Hollow Rd

Little Valley, NY 14755

TO PAY IN PERSON Monday 9:30AM-3:30PM Thursday 5PM-8PM

Saturday 9AM-1PM At Mansfield Town Hall 7691 Toad Hollow Rd

Feldman Laura 7522 Windsor Rd Salamanca, NY 14779 SWIS S/B/L ADDRESS & LEGAL DESCRIPTION & CK DIGIT

55.001-1-20 046000

Address: 7522 Windsor Rd

Town of: Mansfield Ellicottville Cent School:

NYS Tax & Finance School District Code:

113,300

100.00

112 - Dairy farm Roll Sect. 1

61.12

Parcel Acreage: Account No.

**Estimated State Aid:** 

**Bank Code** 

CNTY 21,300,484

TOWN 143,891

PROPERTY TAXPAYER'S BILL OF RIGHTS

The Total Assessed Value of this property is:

The Uniform Percentage of Value used to establish assessments in your municipality was:

The assessor estimates the Full Market Value of this property as of July 1, 2015 was:

113,300 If you feel your assessment is too high, you have the right to seek a reduction in the future. For further information, please talk to your assessor or go to www.cattco.org/real\_property. Please note that the period for filing complaints

on the above assessment has passed.

For more information, call your assessor at 716/307-3959

Exemption	Value Tax Purpose	Full Value Estimate	<u>Exemption</u>	Value	Tax Purpose	Full Value Estimate
Aged C/t/s	56,650 COUNTY	56,650	Aged C/t/s	56,650	) TOWN	56,650

PROPERTY TAXES  Taxing Purpose		Total Tax Levy	% Change From <u>Prior Year</u>	Taxable Assessed Value or Units	Rates per \$1000 or per Unit	Tax Amount
County Tax - 2017		54,596,538	2.2	56,650.00	12.855235	728.25
Town Tax - 2017		609,801	10.4	56,650.00	5.099040	288.86
L.v. Fire Protection	TOTAL	21,500	0.0	113,300.00	.696210	78.88
If 65 or over, and this is your primary residence, you may be eligible for a Sr. Citizen exemption. You must apply by 3/1.						

Property description(s): 18 04 07

PENALTY SCHEDULE	Penalty/Interest	<b>Amount</b>	Total Due	TOTAL T
Due By: 01/31/2017	0.00	1,095.99	1,095.99	TOTAL T
02/28/2017	10.96	1,095.99	1,106.95	
03/31/2017	21.92	1,095.99	1,117.91	

TAXES DUE \$1,095.99

Apply For Third Party Notification By: 11/01/2017

## CHECK BOX [ ] AND RETURN ENTIRE BILL FOR RECEIPT

Bill No. 000285 2017 TOWN & COUNTY TAXES 046000 RECEIVER'S STUB 55.001-1-20 Mansfield Town of: Pay By: 01/31/2017 **Bank Code** 0.00 1.095.99 1.095.99 School: Ellicottville Cent 02/28/2017 10.96 1,095.99 1,106.95 Property Address: 7522 Windsor Rd TOTAL TAXES DUE 03/31/2017 21.92 1,095.99 1,117.91 \$1,095.99

Feldman Laura 7522 Windsor Rd Salamanca, NY 14779



\* For Fiscal Year 01/01/2017 to 12/31/2017

\* Warrant Date 01/01/2017

Bill No. Sequence No.

000286 262

Page No.

1 of 1

#### MAKE CHECKS PAYABLE TO:

Betty Jane Horning, Collector Town of Mansfield 7691 Toad Hollow Rd Little Valley, NY 14755 716-938-9360 716-257-9288

#### TO PAY IN PERSON

Monday 9:30AM-3:30PM Thursday 5PM-8PM Saturday 9AM-1PM At Mansfield Town Hall 7691 Toad Hollow Rd

# SWIS S/B/L ADDRESS & LEGAL DESCRIPTION & CK DIGIT

45.014-1-14 046000 Address: 6935 Sodum Rd Town of: Mansfield Catt-LV Central School:

NYS Tax & Finance School District Code:

312 - Vac w/imprv Roll Sect. 1

2.58

Parcel Acreage:

Account No.

**Bank Code** 

CNTY 21,300,484 **Estimated State Aid:** 

12,400

100.00

12,400

TOWN 143,891

PROPERTY TAXPAYER'S BILL OF RIGHTS

Feldman Victoria

Cattaraugus, NY 14719

9373 Forty Rd

The Total Assessed Value of this property is:

The Uniform Percentage of Value used to establish assessments in your municipality was: The assessor estimates the Full Market Value of this property as of July 1, 2015 was:

If you feel your assessment is too high, you have the right to seek a reduction in the future. For further information, please talk to your assessor or go to www.cattco.org/real\_property. Please note that the period for filing complaints

on the above assessment has passed.

Value Tax Purpose Full Value Estimate Value Exemption Exemption Tax Purpose Full Value Estimate

PROPERTY TAXES <u>Taxing Purpose</u>	Total Tax Levy	% Change From <u>Prior Year</u>	Taxable Assessed Value or Units	Rates per \$1000 or per Unit	Tax Amount
County Tax - 2017	54,596,538	2.2	12,400.00	12.855235	159.40
Town Tax - 2017	609,801	10.4	12,400.00	5.099040	63.23
School Relevy					197.78
L.v. Fire Protection TOTAL	21,500	0.0	12,400.00	.696210	8.63
If 65 or over, and this is your pri	mary residence, you may be				
aligible for a Sr. Citizen exempt	ion. Vou must apply by 3/1				

eligible for a Sr. Citizen exemption. You must apply by 3/1. For more information, call your assessor at 716/307-3959 Taxes from one or more prior levies remain due and owing. For payment information contact the County Treasurers

Office at 716/701-3296 or 716/938-2290.

CONTINUED FAILURE TO PAY ALL OF THE TAXES LEVIED AGAINST THE

PROPERTY WILL RESULT IN THE LOSS OF YOUR PROPERTY.

Property description(s): 52 04 07 Indian Village Sub Div

Penalty/Interest	<u>Amount</u>	Total Due	
0.00	429.04	429.04	
4.29	429.04	433.33	
8.58	429.04	437.62	
	<b>0.00</b> 4.29	0.00         429.04           4.29         429.04	

# TOTAL TAXES DUE

\$429.04

\*\* Prior Taxes Due \*\*

Apply For Third Party Notification By: 11/01/2017

## CHECK BOX [ ] AND RETURN ENTIRE BILL FOR RECEIPT

Bill No. 000286 2017 TOWN & COUNTY TAXES 046000 RECEIVER'S STUB 45.014-1-14 Mansfield Town of: Pay By: 01/31/2017 Bank Code 0.00 429.04 429.04 School: Catt-LV Central 02/28/2017 4.29 429.04 433.33 TOTAL TAXES DUE Property Address: 6935 Sodum Rd 03/31/2017 429.04 437.62 8.58 \$429.04

Feldman Victoria 9373 Forty Rd Cattaraugus, NY 14719



\* For Fiscal Year 01/01/2017 to 12/31/2017

\* Warrant Date 01/01/2017

Bill No. Sequence No. Page No.

000287 263

1 of 1

## MAKE CHECKS PAYABLE TO:

Betty Jane Horning, Collector Town of Mansfield 7691 Toad Hollow Rd Little Valley, NY 14755 716-938-9360 716-257-9288

#### TO PAY IN PERSON

Monday 9:30AM-3:30PM Thursday 5PM-8PM Saturday 9AM-1PM At Mansfield Town Hall 7691 Toad Hollow Rd

# SWIS S/B/L ADDRESS & LEGAL DESCRIPTION & CK DIGIT

55.001-1-10.14 046000 Address: Woodard Rd Town of: Mansfield Ellicottville Cent School:

NYS Tax & Finance School District Code:

27,100

100.00

314 - Rural vac<10 Roll Sect. 1 Parcel Acreage: 4.84

Account No.

**Bank Code** 

**Estimated State Aid:** 

CNTY 21,300,484

TOWN 143,891

# PROPERTY TAXPAYER'S BILL OF RIGHTS

Fielding Frederick R

Buffalo, NY 14220

Fielding Pamela 620 Mckinley Pkwy

The Total Assessed Value of this property is:

The Uniform Percentage of Value used to establish assessments in your municipality was:

The assessor estimates the Full Market Value of this property as of July 1, 2015 was: 27,100 If you feel your assessment is too high, you have the right to seek a reduction in the future. For further information, please talk to your assessor or go to www.cattco.org/real\_property. Please note that the period for filing complaints

on the above assessment has passed.

Value Tax Purpose Full Value Estimate Value Exemption Exemption Tax Purpose Full Value Estimate

PROPERTY TAXES <u>Taxing Purpose</u>	Total Tax Levy	% Change From <u>Prior Year</u>	Taxable Assessed Value or Units	Rates per \$1000 or per Unit	Tax Amount		
County Tax - 2017	54,596,538	2.2	27,100.00	12.855235	348.38		
Town Tax - 2017	609,801	10.4	27,100.00	5.099040	138.18		
Evil Fire Protection TOTAL	24,291	0.0	27,100.00	.525293	14.24		
If 65 or over, and this is your primary residence, you may be							
eligible for a Sr. Citizen exemption. You must apply by 3/1.							

For more information, call your assessor at 716/307-3959

Property description(s): 10/18 04 07

PENALTY SCHEDULE	Penalty/Interest	<b>Amount</b>	Total Due	
Due By: 01/31/2017	0.00	500.80	500.80	
02/28/2017	5.01	500.80	505.81	
03/31/2017	10.02	500.80	510.82	

TOTAL TAXES DUE

\$500.80

000287

Apply For Third Party Notification By: 11/01/2017

Woodard Rd

## CHECK BOX [ ] AND RETURN ENTIRE BILL FOR RECEIPT

2017 TOWN & COUNTY TAXES RECEIVER'S STUB Mansfield Town of: Pay By: 01/31/2017 School: Ellicottville Cent

0.00 500.80 500.80 02/28/2017 5.01 500.80 505.81 03/31/2017

TOTAL TAXES DUE

046000 55.001-1-10.14

Bill No.

**Bank Code** 

10.02 500.80 510.82 \$500.80

Fielding Frederick R Fielding Pamela 620 Mckinlev Pkwv Buffalo, NY 14220

Property Address:



\* For Fiscal Year 01/01/2017 to 12/31/2017

MAKE CHECKS PAYABLE TO:

Betty Jane Horning, Collector

716-938-9360 716-257-9288

Town of Mansfield

7691 Toad Hollow Rd

Little Valley, NY 14755

\* Warrant Date 01/01/2017

Bill No. Sequence No. Page No.

000288 264

1 of 1

SWIS S/B/L ADDRESS & LEGAL DESCRIPTION & CK DIGIT

TO PAY IN PERSON Monday 9:30AM-3:30PM

Thursday 5PM-8PM Saturday 9AM-1PM At Mansfield Town Hall

7691 Toad Hollow Rd

Filipowicz Robert 277 Cairnscres

Fort Erie Ontario, Canada

L2A5M4

55.001-1-16.15 046000

Address: 17 Dublin Meadows Rd

Town of: Mansfield Ellicottville Cent School:

NYS Tax & Finance School District Code:

165,700

100.00

165,700

210 - 1 Family Res Roll Sect. 1

Parcel Acreage: Account No.

**Bank Code** 

CNTY 21,300,484 **Estimated State Aid:** 

1.55

TOWN 143,891

PROPERTY TAXPAYER'S BILL OF RIGHTS

The Total Assessed Value of this property is:

The Uniform Percentage of Value used to establish assessments in your municipality was:

The assessor estimates the Full Market Value of this property as of July 1, 2015 was:

If you feel your assessment is too high, you have the right to seek a reduction in the future. For further information, please talk to your assessor or go to www.cattco.org/real\_property. Please note that the period for filing complaints

on the above assessment has passed.

For more information, call your assessor at 716/307-3959

Value Tax Purpose Full Value Estimate Value Exemption Exemption Tax Purpose Full Value Estimate

PROPERTY TAXES		% Change From	Taxable Assessed Value or Units	Rates per \$1000		
Taxing Purpose	Total Tax Levy	Prior Year		or per Unit	Tax Amount	
County Tax - 2017	54,596,538	2.2	165,700.00	12.855235	2,130.11	
Town Tax - 2017	609,801	10.4	165,700.00	5.099040	844.91	
L.v. Fire Protection TOTAL	21,500	0.0	165,700.00	.696210	115.36	
If 65 or over, and this is your primary residence, you may be						
eligible for a Sr. Citizen exemption. You must apply by 3/1.						

Property description(s): 17 04 07

PENALTY SCHEI	DULE <u>Penalty/Interest</u>	<u>Amount</u>	Total Due
Due By: 01/31/2017	7 0.00	3,090.38	3,090.38
02/28/2017	7 30.90	3,090.38	3,121.28
03/31/2017	7 61.81	3,090.38	3,152.19

TOTAL TAXES DUE

\$3,090.38

Apply For Third Party Notification By: 11/01/2017

3,121.28

3,152.19

CHECK BOX [ ] AND RETURN ENTIRE BILL FOR RECEIPT

2017 TOWN & COUNTY TAXES

RECEIVER'S STUB

Pay By: 01/31/2017

02/28/2017

03/31/2017

0.00 3.090.38 30.90 3,090.38 61.81 3,090.38 Bill No. 046000 55.001-1-16.15

000288

**Bank Code** 3.090.38

TOTAL TAXES DUE

\$3,090.38

Filipowicz Robert 277 Cairnscres Fort Erie Ontario, Canada L2A5M4

Town of:

School:

Property Address:

Mansfield

Ellicottville Cent

17 Dublin Meadows Rd



\* For Fiscal Year 01/01/2017 to 12/31/2017

\* Warrant Date 01/01/2017

Bill No. Sequence No.

000289 265

1 of 1

Page No.

#### MAKE CHECKS PAYABLE TO:

Betty Jane Horning, Collector Town of Mansfield 7691 Toad Hollow Rd Little Valley, NY 14755 716-938-9360 716-257-9288

#### TO PAY IN PERSON

Monday 9:30AM-3:30PM Thursday 5PM-8PM Saturday 9AM-1PM At Mansfield Town Hall 7691 Toad Hollow Rd

Fischback David F Fischback Beverly M 20975 Avalon Dr Rocky River, OH 44116

# SWIS S/B/L ADDRESS & LEGAL DESCRIPTION & CK DIGIT

46.003-1-21.8 046000

Address: 6634 Plum Creek Rd

Town of: Mansfield Ellicottville Cent School:

NYS Tax & Finance School District Code:

495,000

100.00

210 - 1 Family Res Roll Sect. 1

Parcel Acreage:

**Estimated State Aid:** 

4.59 Account No.

**Bank Code** 

CNTY 21,300,484

TOWN 143,891

PROPERTY TAXPAYER'S BILL OF RIGHTS

The Total Assessed Value of this property is:

The Uniform Percentage of Value used to establish assessments in your municipality was:

The assessor estimates the Full Market Value of this property as of July 1, 2015 was:

495,000 If you feel your assessment is too high, you have the right to seek a reduction in the future. For further information, please talk to your assessor or go to www.cattco.org/real\_property. Please note that the period for filing complaints

on the above assessment has passed.

Value Tax Purpose Full Value Estimate Value Exemption Exemption Tax Purpose Full Value Estimate

PROPERTY TAXES		% Change From	Taxable Assessed Value or Units	Rates per \$1000	
Taxing Purpose	Total Tax Levy	Prior Year		or per Unit	Tax Amount
County Tax - 2017	54,596,538	2.2	495,000.00	12.855235	6,363.34
Town Tax - 2017	609,801	10.4	495,000.00	5.099040	2,524.02
Evil Fire Protection TOTAL	24,291	0.0	495,000.00	.525293	260.02
If 65 or over, and this is your primary residence, you may be					
eligible for a Sr. Citizen exemption. You must apply by 3/1.					
For more information, call your assessor at 716/307-3959					

Property description(s): 03 04 07 Lot 27 Plum Creek N

PENALTY SCHEDULE	Penalty/Interest	<b>Amount</b>	<b>Total Due</b>
Due By: 01/31/2017	0.00	9,147.38	9,147.38
02/28/2017	91.47	9,147.38	9,238.85
03/31/2017	182.95	9,147.38	9,330.33

TOTAL TAXES DUE

\$9,147.38

Apply For Third Party Notification By: 11/01/2017

## CHECK BOX [ ] AND RETURN ENTIRE BILL FOR RECEIPT

Bill No. 000289 2017 TOWN & COUNTY TAXES 046000 46.003-1-21.8 RECEIVER'S STUB Mansfield Town of: Pay By: 01/31/2017 **Bank Code** 0.00 9.147.38 9.147.38 School: Ellicottville Cent 02/28/2017 91.47 9,147.38 9,238.85 Property Address: 6634 Plum Creek Rd TOTAL TAXES DUE 03/31/2017 182.95 9,147.38 9,330.33 \$9,147.38

Fischback David F Fischback Beverly M 20975 Avalon Dr Rocky River, OH 44116



\* For Fiscal Year 01/01/2017 to 12/31/2017

\* Warrant Date 01/01/2017

Bill No. Sequence No.

000290

Roll Sect. 1

Page No.

266 1 of 1

## MAKE CHECKS PAYABLE TO:

Betty Jane Horning, Collector Town of Mansfield 7691 Toad Hollow Rd Little Valley, NY 14755 716-938-9360 716-257-9288

#### TO PAY IN PERSON

Monday 9:30AM-3:30PM Thursday 5PM-8PM Saturday 9AM-1PM At Mansfield Town Hall 7691 Toad Hollow Rd

Address: 7925 Erdman Hill Rd

36.004-1-12.2

Town of:

046000

Mansfield

SWIS S/B/L ADDRESS & LEGAL DESCRIPTION & CK DIGIT

Ellicottville Cent School:

NYS Tax & Finance School District Code:

210 - 1 Family Res Parcel Acreage:

8.69

Account No.

**Estimated State Aid:** 

**Bank Code** 

CNTY 21,300,484 TOWN 143,891

PROPERTY TAXPAYER'S BILL OF RIGHTS

Fisher Jeffrey

7925 Erdman Rd Little Valley, NY 14755

The Total Assessed Value of this property is:

85,000 The Uniform Percentage of Value used to establish assessments in your municipality was: 100.00 The assessor estimates the Full Market Value of this property as of July 1, 2015 was: 85,000

If you feel your assessment is too high, you have the right to seek a reduction in the future. For further information, please talk to your assessor or go to www.cattco.org/real\_property. Please note that the period for filing complaints

on the above assessment has passed.

For more information, call your assessor at 716/307-3959

Value Tax Purpose Full Value Estimate Value Exemption Exemption Tax Purpose Full Value Estimate

PROPERTY TAXES  Taxing Purpose	Total Tax Levy	% Change From <u>Prior Year</u>	<b>Taxable Assessed Value or Units</b>	Rates per \$1000 or per Unit	Tax Amount
County Tax - 2017	54,596,538	2.2	85,000.00	12.855235	1,092.69
Town Tax - 2017	609,801	10.4	85,000.00	5.099040	433.42
Fire TOTAL	L 55,000	1.0	85,000.00	1.249200	106.18
If 65 or over, and this is your primary residence, you may be					
eligible for a Sr. Citizen exemption. You must apply by 3/1.					

Property description(s): 24/32 04 07

PENALTY SCHEDULE	renaity/interest	Amount	Total Due
Due By: 01/31/2017	0.00	1,632.29	1,632.29
02/28/2017	16.32	1,632.29	1,648.61
03/31/2017	32.65	1,632.29	1,664.94

TOTAL TAXES DUE

\$1,632.29

Apply For Third Party Notification By: 11/01/2017

## CHECK BOX [ ] AND RETURN ENTIRE BILL FOR RECEIPT

Bill No. 000290 2017 TOWN & COUNTY TAXES 046000 36.004-1-12.2 RECEIVER'S STUB Mansfield Town of: Pay By: 01/31/2017 **Bank Code** 0.00 1,632,29 1,632,29 School: Ellicottville Cent 02/28/2017 16.32 1,632.29 1,648.61 Property Address: 7925 Erdman Hill Rd TOTAL TAXES DUE 03/31/2017 1,632.29 1,664.94 32.65 \$1,632.29

Fisher Jeffrey 7925 Erdman Rd Little Valley, NY 14755



\* For Fiscal Year 01/01/2017 to 12/31/2017

\* Warrant Date 01/01/2017

Bill No. Sequence No.

000291 267

Page No.

1 of 1

# MAKE CHECKS PAYABLE TO:

Betty Jane Horning, Collector Town of Mansfield 7691 Toad Hollow Rd Little Valley, NY 14755 716-938-9360 716-257-9288

#### TO PAY IN PERSON

Monday 9:30AM-3:30PM Thursday 5PM-8PM Saturday 9AM-1PM At Mansfield Town Hall 7691 Toad Hollow Rd

Fishkin Revocable Trust Darby 65 Nottingham Terrace Buffalo, NY 14216

# SWIS S/B/L ADDRESS & LEGAL DESCRIPTION & CK DIGIT

46.001-1-32.1 046000

Address: 7431 Ellicottville-Maples Rd

Town of: Mansfield Ellicottville Cent School:

NYS Tax & Finance School District Code:

210 - 1 Family Res Roll Sect. 1

Parcel Acreage: 85.60

Account No.

**Bank Code** 

CNTY 21,300,484 **Estimated State Aid:** 

800,000

100.00

800,000

TOWN 143,891

PROPERTY TAXPAYER'S BILL OF RIGHTS

The Total Assessed Value of this property is:

For more information, call your assessor at 716/307-3959

The Uniform Percentage of Value used to establish assessments in your municipality was: The assessor estimates the Full Market Value of this property as of July 1, 2015 was:

If you feel your assessment is too high, you have the right to seek a reduction in the future. For further information, please talk to your assessor or go to www.cattco.org/real\_property. Please note that the period for filing complaints on the above assessment has passed.

Value Tax Purpose Full Value Estimate Value Exemption Exemption Tax Purpose Full Value Estimate

PROPERTY TAXES  Taxing Purpose	Total Tax Levy	% Change From <u>Prior Year</u>	<b>Taxable Assessed Value or Units</b>	Rates per \$1000 or per Unit	Tax Amount
County Tax - 2017	54,596,538	2.2	800,000.00	12.855235	10,284.19
Town Tax - 2017	609,801	10.4	800,000.00	5.099040	4,079.23
Fire TO	TAL 55,000	1.0	800,000.00	1.249200	999.36
If 65 or over, and this is you	ur primary residence, you may be	:			
eligible for a Sr. Citizen exemption. You must apply by 3/1.					

Property description(s): 22/30 04 07

Ff 1031.40

PENALTY SCHEDULE	Penalty/Interest	<u>Amount</u>	Total Due
Due By: 01/31/2017	0.00	15,362.78	15,362.78
02/28/2017	153.63	15,362.78	15,516.41
03/31/2017	307.26	15,362.78	15,670.04

TOTAL TAXES DUE

\$15,362.78

Apply For Third Party Notification By: 11/01/2017

7431 Ellicottville-Maples Rd

## CHECK BOX [ ] AND RETURN ENTIRE BILL FOR RECEIPT

2017 TOWN & COUNTY TAXES RECEIVER'S STUB

03/31/2017

15,362,78

000291 046000 46.001-1-32.1

**Bank Code** 

Bill No.

Pay By: 01/31/2017 0.00 15,362,78 02/28/2017 153.63 15,362.78

307.26

15,516.41 15,362.78 15,670.04

TOTAL TAXES DUE \$15,362.78

Fishkin Revocable Trust Darby 65 Nottingham Terrace Buffalo, NY 14216

Town of:

School:

Property Address:

Mansfield

Ellicottville Cent



\* For Fiscal Year 01/01/2017 to 12/31/2017

Fitzpatrick Bernice S

Ellicottville, NY 14731

PO Box 865

PROPERTY TAXPAYER'S BILL OF RIGHTS

For more information, call your assessor at 716/307-3959

\* Warrant Date 01/01/2017

Bill No. Sequence No. Page No.

000292 268

1 of 1

SWIS S/B/L ADDRESS & LEGAL DESCRIPTION & CK DIGIT

046000

Address:

MAKE CHECKS PAYABLE TO: Betty Jane Horning, Collector Town of Mansfield 7691 Toad Hollow Rd Little Valley, NY 14755 716-938-9360 716-257-9288

TO PAY IN PERSON Monday 9:30AM-3:30PM Thursday 5PM-8PM Saturday 9AM-1PM At Mansfield Town Hall 7691 Toad Hollow Rd

Town of: Mansfield Ellicottville Cent School: NYS Tax & Finance School District Code:

Nys Rte 242

55.001-2-13

312 - Vac w/imprv Roll Sect. 1

10.76

Parcel Acreage: Account No.

**Bank Code** 

CNTY 21,300,484 **Estimated State Aid:** TOWN 143,891

The Total Assessed Value of this property is: 115.500 The Uniform Percentage of Value used to establish assessments in your municipality was: 100.00 The assessor estimates the Full Market Value of this property as of July 1, 2015 was: 115,500

If you feel your assessment is too high, you have the right to seek a reduction in the future. For further information, please talk to your assessor or go to www.cattco.org/real\_property. Please note that the period for filing complaints on the above assessment has passed.

Value Tax Purpose Full Value Estimate Value Exemption Exemption Tax Purpose Full Value Estimate

PROPERTY TAXES	Tatal Tana Laura	% Change From	Taxable Assessed Value or Units	Rates per \$1000	T A
Taxing Purpose	Total Tax Levy	<u>Prior Year</u>		<u>or per Unit</u>	Tax Amount
County Tax - 2017	54,596,538	2.2	115,500.00	12.855235	1,484.78
Town Tax - 2017	609,801	10.4	115,500.00	5.099040	588.94
Evil Fire Protection TOTA	AL 24,291	0.0	115,500.00	.525293	60.67
If 65 or over, and this is your primary residence, you may be					
eligible for a Sr. Citizen exemption. You must apply by 3/1.					

Property description(s): 02 04 07

PENALTY SCHEDULE	Penalty/Interest	Amount	Total Due	TO
Due By: 01/31/2017	0.00	2,134.39	2,134.39	TO
02/28/2017	21.34	2,134.39	2,155.73	
03/31/2017	42.69	2,134.39	2,177.08	

TAL TAXES DUE

\$2,134.39

Apply For Third Party Notification By: 11/01/2017

## CHECK BOX [ ] AND RETURN ENTIRE BILL FOR RECEIPT

Bill No. 000292 2017 TOWN & COUNTY TAXES 046000 RECEIVER'S STUB 55.001-2-13 Mansfield Town of: Pay By: 01/31/2017 **Bank Code** 0.00 2.134.39 2.134.39 School: Ellicottville Cent 02/28/2017 21.34 2,134.39 2,155.73 Property Address: TOTAL TAXES DUE Nys Rte 242 03/31/2017 42.69 2,134.39 2,177.08 \$2,134.39

Fitzpatrick Bernice S PO Box 865 Ellicottville, NY 14731



\* For Fiscal Year 01/01/2017 to 12/31/2017

\* Warrant Date 01/01/2017

Bill No. Sequence No.

000293

Page No.

269 1 of 1

## MAKE CHECKS PAYABLE TO:

Betty Jane Horning, Collector Town of Mansfield 7691 Toad Hollow Rd Little Valley, NY 14755 716-938-9360 716-257-9288

#### TO PAY IN PERSON

Monday 9:30AM-3:30PM Thursday 5PM-8PM Saturday 9AM-1PM At Mansfield Town Hall 7691 Toad Hollow Rd

# SWIS S/B/L ADDRESS & LEGAL DESCRIPTION & CK DIGIT

55.001-2-14 046000 Address: 7060 Nys Rte 242 Town of: Mansfield Ellicottville Cent School:

NYS Tax & Finance School District Code:

225,000

100.00

225,000

210 - 1 Family Res Roll Sect. 1 Parcel Acreage: 2.50

Account No. 0157

**Estimated State Aid:** 

**Bank Code** 

CNTY 21,300,484

TOWN 143,891

# PROPERTY TAXPAYER'S BILL OF RIGHTS

PO Box 865

Fitzpatrick Bernice S

Ellicottville, NY 14731

The Total Assessed Value of this property is:

The Uniform Percentage of Value used to establish assessments in your municipality was: The assessor estimates the Full Market Value of this property as of July 1, 2015 was:

If you feel your assessment is too high, you have the right to seek a reduction in the future. For further information,

please talk to your assessor or go to www.cattco.org/real\_property. Please note that the period for filing complaints on the above assessment has passed. PHVI PC

Exemption	<u>value</u> <u>lax Purpose</u> <u>Full v</u>	alue Estimate	<u>Exemption</u>	value	1ax Purpose	Full Value Estimate
Vet War Ct	12,000 COUNTY/TOWN	12,000				

PROPERTY TAXES	T.	. 100	% Change From	Taxable Assessed Value or Units	Rates per \$1000	T
Taxing Purpose	<u>T(</u>	otal Tax Levy	Prior Year		<u>or per Unit</u>	Tax Amount
County Tax - 2017		54,596,538	2.2	213,000.00	12.855235	2,738.17
Town Tax - 2017		609,801	10.4	213,000.00	5.099040	1,086.10
Evil Fire Protection T	ΓΟΤΑL	24,291	0.0	225,000.00	.525293	118.19
If 65 or over, and this is your primary residence, you may be						
eligible for a Sr. Citizen exemption. You must apply by 3/1.						
For more information, call your assessor at 716/307-3959						

Property description(s): 02 04 07

PENALTY SCHEDULE	Penalty/Interest	<u>Amount</u>	Total Due
Due By: 01/31/2017	0.00	3,942.46	3,942.46
02/28/2017	39.42	3,942.46	3,981.88
03/31/2017	78.85	3,942.46	4,021.31

TOTAL TAXES DUE

\$3,942.46

Apply For Third Party Notification By: 11/01/2017

## CHECK BOX [ ] AND RETURN ENTIRE BILL FOR RECEIPT

Bill No. 000293 2017 TOWN & COUNTY TAXES 046000 RECEIVER'S STUB 55.001-2-14 Mansfield Town of: Pay By: 01/31/2017 **Bank Code** 0.00 3,942,46 3,942,46 School: Ellicottville Cent 02/28/2017 39.42 3,942.46 3,981.88 Property Address: TOTAL TAXES DUE 7060 Nys Rte 242 03/31/2017 78.85 3,942.46 4,021.31 \$3,942.46

Fitzpatrick Bernice S PO Box 865 Ellicottville, NY 14731



\* For Fiscal Year 01/01/2017 to 12/31/2017

\* Warrant Date 01/01/2017

Bill No. Sequence No. Page No.

000294 270

1 of 1

SWIS S/B/L ADDRESS & LEGAL DESCRIPTION & CK DIGIT

MAKE CHECKS PAYABLE TO:

Betty Jane Horning, Collector Town of Mansfield 7691 Toad Hollow Rd Little Valley, NY 14755 716-938-9360 716-257-9288

TO PAY IN PERSON Monday 9:30AM-3:30PM Thursday 5PM-8PM Saturday 9AM-1PM At Mansfield Town Hall 7691 Toad Hollow Rd

Fitzpatrick Bernice S PO Box 865 Ellicottville, NY 14731

55.001-2-29.4 046000 Address: Nys Rte 242 Town of: Mansfield Ellicottville Cent School:

NYS Tax & Finance School District Code:

314 - Rural vac<10

Roll Sect. 1

Parcel Acreage: Account No.

4.79

104,300

100.00

**Bank Code** 

**Estimated State Aid:** 

CNTY 21,300,484

TOWN 143,891

PROPERTY TAXPAYER'S BILL OF RIGHTS

The Total Assessed Value of this property is:

The Uniform Percentage of Value used to establish assessments in your municipality was: The assessor estimates the Full Market Value of this property as of July 1, 2015 was:

104,300 If you feel your assessment is too high, you have the right to seek a reduction in the future. For further information, please talk to your assessor or go to www.cattco.org/real\_property. Please note that the period for filing complaints

on the above assessment has passed.

For more information, call your assessor at 716/307-3959

Value Tax Purpose Full Value Estimate Value Exemption Exemption Tax Purpose Full Value Estimate

PROPERTY TAXES			% Change From	Taxable Assessed Value or Units	Rates per \$1000	
Taxing Purpose		Total Tax Levy	Prior Year		or per Unit	Tax Amount
County Tax - 2017		54,596,538	2.2	104,300.00	12.855235	1,340.80
Town Tax - 2017		609,801	10.4	104,300.00	5.099040	531.83
Evil Fire Protection	TOTAL	24,291	0.0	104,300.00	.525293	54.79
If 65 or over, and this is your primary residence, you may be						
eligible for a Sr. Citize	n exemption.	You must apply by 3/1.				

Property description(s): 02 04 07

PENALTY SCHEDULE	Penaity/Interest	<u>Amount</u>	Total Due
Due By: 01/31/2017	0.00	1,927.42	1,927.42
02/28/2017	19.27	1,927.42	1,946.69
03/31/2017	38.55	1,927.42	1,965.97

TOTAL TAXES DUE

\$1,927.42

Apply For Third Party Notification By: 11/01/2017

CHECK BOX [ ] AND RETURN ENTIRE BILL FOR RECEIPT

Bill No. 000294 2017 TOWN & COUNTY TAXES 046000 55.001-2-29.4 RECEIVER'S STUB Mansfield Town of: Pay By: 01/31/2017 **Bank Code** 0.00 1.927.42 1.927.42 School: Ellicottville Cent 02/28/2017 19.27 1,927.42 1,946.69 Property Address: TOTAL TAXES DUE Nys Rte 242 03/31/2017 38.55 1,927.42 1,965.97 \$1,927.42

Fitzpatrick Bernice S PO Box 865 Ellicottville, NY 14731



\* For Fiscal Year 01/01/2017 to 12/31/2017

\* Warrant Date 01/01/2017

Bill No. Sequence No.

000295 271

Page No.

1 of 1

#### MAKE CHECKS PAYABLE TO:

Betty Jane Horning, Collector Town of Mansfield 7691 Toad Hollow Rd Little Valley, NY 14755 716-938-9360 716-257-9288

#### TO PAY IN PERSON

Monday 9:30AM-3:30PM Thursday 5PM-8PM Saturday 9AM-1PM At Mansfield Town Hall 7691 Toad Hollow Rd

Flanagan Martin T Flanagan Laura PO Box 811

Ellicottville, NY 14731

# SWIS S/B/L ADDRESS & LEGAL DESCRIPTION & CK DIGIT

46.003-1-43.6 046000 Address: 6654 Woodard Rd

Town of: Mansfield Ellicottville Cent School:

NYS Tax & Finance School District Code:

186,500

100.00

186,500

210 - 1 Family Res Roll Sect. 1

4.55

Parcel Acreage: Account No.

**Bank Code** 

**Estimated State Aid:** 

CNTY 21,300,484

TOWN 143,891

PROPERTY TAXPAYER'S BILL OF RIGHTS

The Total Assessed Value of this property is:

The Uniform Percentage of Value used to establish assessments in your municipality was: The assessor estimates the Full Market Value of this property as of July 1, 2015 was:

If you feel your assessment is too high, you have the right to seek a reduction in the future. For further information, please talk to your assessor or go to www.cattco.org/real\_property. Please note that the period for filing complaints on the above assessment has passed.

Value Tax Purpose Full Value Estimate Value Exemption Exemption Tax Purpose Full Value Estimate

PROPERTY TAXES <u>Taxing Purpose</u>		Total Tax Levy	% Change From <u>Prior Year</u>	<b>Taxable Assessed Value or Units</b>	Rates per \$1000 or per Unit	Tax Amount
County Tax - 2017		54,596,538	2.2	186,500.00	12.855235	2,397.50
Town Tax - 2017		609,801	10.4	186,500.00	5.099040	950.97
Evil Fire Protection If 65 or over, and this i	TOTAL s your primar	24,291 y residence, you may be	0.0	186,500.00	.525293	97.97

eligible for a Sr. Citizen exemption. You must apply by 3/1. For more information, call your assessor at 716/307-3959

Property description(s): 19 04 07 Ff 620.00

PENALTY SCHEDULE	Penalty/Interest	<b>Amount</b>	<b>Total Due</b>
Due By: 01/31/2017	0.00	3,446.44	3,446.44
02/28/2017	34.46	3,446.44	3,480.90
03/31/2017	68.93	3,446.44	3,515.37

TOTAL TAXES DUE

\$3,446.44

Apply For Third Party Notification By: 11/01/2017

6654 Woodard Rd

## CHECK BOX [ ] AND RETURN ENTIRE BILL FOR RECEIPT

2017 TOWN & COUNTY TAXES RECEIVER'S STUB Mansfield Town of: School: Ellicottville Cent

Pay By: 01/31/2017 0.00 3,446,44 3,446,44 02/28/2017 34.46 3,446.44 03/31/2017 68.93 3,446.44

3,480.90 3,515.37

Bill No. 000295 046000 46.003-1-43.6

**Bank Code** 

TOTAL TAXES DUE \$3,446.44

Flanagan Martin T Flanagan Laura PO Box 811 Ellicottville, NY 14731

Property Address:



\* For Fiscal Year 01/01/2017 to 12/31/2017

\* Warrant Date 01/01/2017

Bill No. Sequence No.

000296 272

Page No.

1 of 1

## MAKE CHECKS PAYABLE TO:

Betty Jane Horning, Collector Town of Mansfield 7691 Toad Hollow Rd Little Valley, NY 14755 716-938-9360 716-257-9288

#### TO PAY IN PERSON

Monday 9:30AM-3:30PM Thursday 5PM-8PM Saturday 9AM-1PM At Mansfield Town Hall 7691 Toad Hollow Rd

Flexman Stephen Greenfield Ryan 264 Lynn Valley Rd

Simcoe, Ont, Canada N34 4K2

# SWIS S/B/L ADDRESS & LEGAL DESCRIPTION & CK DIGIT

55.001-1-4.1 046000

Address: 6484 Watson Hill Rd

Town of: Mansfield Ellicottville Cent School:

NYS Tax & Finance School District Code:

510,000

100.00

510,000

210 - 1 Family Res Roll Sect. 1 3.46

Parcel Acreage: Account No.

**Bank Code** 

**Estimated State Aid:** 

CNTY 21,300,484

TOWN 143,891

PROPERTY TAXPAYER'S BILL OF RIGHTS

The Total Assessed Value of this property is:

For more information, call your assessor at 716/307-3959

The Uniform Percentage of Value used to establish assessments in your municipality was: The assessor estimates the Full Market Value of this property as of July 1, 2015 was:

If you feel your assessment is too high, you have the right to seek a reduction in the future. For further information, please talk to your assessor or go to www.cattco.org/real\_property. Please note that the period for filing complaints on the above assessment has passed.

Value Tax Purpose Full Value Estimate Value Exemption Exemption Tax Purpose Full Value Estimate

PROPERTY TAXES Taxing Purpose	Total Tax Levy	% Change From Prior Year	<b>Taxable Assessed Value or Units</b>	Rates per \$1000 or per Unit	Tax Amount
Taxing I ut pose	<u> 10tai 1ax Levy</u>	11101 Teat		or per cint	Tax Amount
County Tax - 2017	54,596,538	2.2	510,000.00	12.855235	6,556.17
Town Tax - 2017	609,801	10.4	510,000.00	5.099040	2,600.51
Evil Fire Protection TOT	TAL 24,291	0.0	510,000.00	.525293	267.90
If 65 or over, and this is your primary residence, you may be					
eligible for a Sr. Citizen exe	emption. You must apply by 3/1.				

Property description(s): 11 04 07

PENALTY SCHEDULE	Penalty/Interest	<b>Amount</b>	Total Due
Due By: 01/31/2017	0.00	9,424.58	9,424.58
02/28/2017	94.25	9,424.58	9,518.83
03/31/2017	188.49	9,424.58	9,613.07

TOTAL TAXES DUE

\$9,424.58

Apply For Third Party Notification By: 11/01/2017

## CHECK BOX [ ] AND RETURN ENTIRE BILL FOR RECEIPT

Bill No. 000296 2017 TOWN & COUNTY TAXES 046000 55.001-1-4.1 RECEIVER'S STUB Mansfield Town of: Pay By: 01/31/2017 **Bank Code** 0.00 9,424.58 9,424.58 School: Ellicottville Cent 02/28/2017 94.25 9,424.58 9,518.83 Property Address: 6484 Watson Hill Rd TOTAL TAXES DUE 03/31/2017 188.49 9,424.58 9,613.07 \$9,424.58

Flexman Stephen Greenfield Ryan 264 Lynn Valley Rd Simcoe, Ont, Canada N34 4K2



\* For Fiscal Year 01/01/2017 to 12/31/2017

\* Warrant Date 01/01/2017

Bill No. Sequence No.

000297 273

Page No. 1 of 1

#### MAKE CHECKS PAYABLE TO:

Betty Jane Horning, Collector Town of Mansfield 7691 Toad Hollow Rd Little Valley, NY 14755 716-938-9360 716-257-9288

#### TO PAY IN PERSON

Monday 9:30AM-3:30PM Thursday 5PM-8PM Saturday 9AM-1PM At Mansfield Town Hall 7691 Toad Hollow Rd

Town of: Mansfield Ellicottville Cent School:

046000

Address:

NYS Tax & Finance School District Code: Roll Sect. 1

210 - 1 Family Res

55.001-2-29.13

7176 Bibbs Rd

SWIS S/B/L ADDRESS & LEGAL DESCRIPTION & CK DIGIT

Parcel Acreage: 4.75

351.500

100.00

351.500

Account No.

**Estimated State Aid:** 

**Bank Code** 

CNTY 21,300,484

TOWN 143,891

PROPERTY TAXPAYER'S BILL OF RIGHTS

Foden Brenda

7176 Bibbs Rd Ellicottville, NY 14731

The Total Assessed Value of this property is:

The Uniform Percentage of Value used to establish assessments in your municipality was:

For more information, call your assessor at 716/307-3959

The assessor estimates the Full Market Value of this property as of July 1, 2015 was:

If you feel your assessment is too high, you have the right to seek a reduction in the future. For further information, please talk to your assessor or go to www.cattco.org/real\_property. Please note that the period for filing complaints on the above assessment has passed.

Value Tax Purpose Full Value Estimate Value Exemption Exemption Tax Purpose Full Value Estimate

PROPERTY TAXES			% Change From	Taxable Assessed Value or Units	Rates per \$1000	
<b>Taxing Purpose</b>		Total Tax Levy	Prior Year	14.14.70 125505504 V 4.140 02 C 12.145	or per Unit	Tax Amount
County Tax - 2017		54,596,538	2.2	351,500.00	12.855235	4,518.62
Town Tax - 2017		609,801	10.4	351,500.00	5.099040	1,792.31
Evil Fire Protection	TOTAL	24,291	0.0	351,500.00	.525293	184.64
If 65 or over, and this is your primary residence, you may be						
eligible for a Sr. Citize	n exemption.	You must apply by 3/1.				

Property description(s): 02 04 07

PENALTY SCHEDULE	Penaity/Interest	Amount	<u> 1 otal Due</u>
Due By: 01/31/2017	0.00	6,495.57	6,495.57
02/28/2017	64.96	6,495.57	6,560.53
03/31/2017	129.91	6,495.57	6,625.48

TOTAL TAXES DUE

\$6,495.57

000297

\$6,495.57

Bill No.

**Bank Code** 

046000 55.001-2-29.13

TOTAL TAXES DUE

Apply For Third Party Notification By: 11/01/2017

#### CHECK BOX [ ] AND RETURN ENTIRE BILL FOR RECEIPT

2017 TOWN & COUNTY TAXES RECEIVER'S STUB Mansfield Town of: Pay By: 01/31/2017 0.00 6,495.57 School: Ellicottville Cent Property Address: 7176 Bibbs Rd

6,495.57 02/28/2017 64.96 6,495.57 6,560.53 03/31/2017 129.91 6,495.57 6,625.48

Foden Brenda 7176 Bibbs Rd Ellicottville, NY 14731



\* For Fiscal Year 01/01/2017 to 12/31/2017

\* Warrant Date 01/01/2017

Bill No. Sequence No.

000298 274

nence No. 274
Page No. 1 of 1

# MAKE CHECKS PAYABLE TO:

Betty Jane Horning, Collector Town of Mansfield 7691 Toad Hollow Rd Little Valley, NY 14755 716-938-9360 716-257-9288

#### TO PAY IN PERSON

Monday 9:30AM-3:30PM Thursday 5PM-8PM Saturday 9AM-1PM At Mansfield Town Hall 7691 Toad Hollow Rd

# SWIS S/B/L ADDRESS & LEGAL DESCRIPTION & CK DIGIT

04600054.002-1-11.8Address:4 Dublin TerTown of:MansfieldSchool:Catt-LV Central

NYS Tax & Finance School District Code:

294,000

100.00

294,000

210 - 1 Family Res Roll Sect. 1 Parcel Acreage: 5.80

Account No. 0838

Bank Code

**Estimated State Aid:** 

CNTY 21,300,484

TOWN 143,891

PROPERTY TAXPAYER'S BILL OF RIGHTS

Ford Michael H

Toronto, Ont, Canada

Ford Anne D 601-55 Stewart St

The Total Assessed Value of this property is:

M5V 2V1

The **Uniform Percentage of Value** used to establish assessments in your municipality was:

The assessor estimates the **Full Market Value** of this property **as of July 1, 2015 was:** 

If you feel your assessment is too high, you have the right to seek a reduction in the future. For further information, please talk to your assessor or go to www.cattco.org/real\_property. Please note that the period for filing complaints

on the above assessment has passed.

For more information, call your assessor at 716/307-3959

<u>Exemption</u> <u>Value Tax Purpose</u> <u>Full Value Estimate</u> <u>Exemption</u> <u>Value Tax Purpose</u> <u>Full Value Estimate</u>

PROPERTY TAXES Taxing Purpose	Total Tax Levy	% Change From Prior Year	<b>Taxable Assessed Value or Units</b>	Rates per \$1000 or per Unit	Tax Amount	
Tuxing Turpose	Total Tax Ecty	THOI ICUI		or per cint	Tax // mount	
County Tax - 2017	54,596,538	2.2	294,000.00	12.855235	3,779.44	
Town Tax - 2017	609,801	10.4	294,000.00	5.099040	1,499.12	
L.v. Fire Protection TOTAL	21,500	0.0	294,000.00	.696210	204.69	
If 65 or over, and this is your prima	ry residence, you may be					
eligible for a Sr. Citizen exemption. You must apply by 3/1.						

Property description(s): 34 04 07

PENALTY SCHEDULE	Penaity/Interest	<u>Amount</u>	<u> 1 otai Due</u>
Due By: 01/31/2017	0.00	5,483.25	5,483.25
02/28/2017	54.83	5,483.25	5,538.08
03/31/2017	109.67	5,483.25	5,592.92

TOTAL TAXES DUE

\$5,483.25

Apply For Third Party Notification By: 11/01/2017

Taxes paid by \_\_\_\_\_CA CF

#### CHECK BOX [ ] AND RETURN ENTIRE BILL FOR RECEIPT

Bill No. 000298 2017 TOWN & COUNTY TAXES 046000 54.002-1-11.8 RECEIVER'S STUB Mansfield Town of: Pay By: 01/31/2017 **Bank Code** 0.00 5,483,25 5,483.25 School: Catt-LV Central 02/28/2017 54.83 5,483.25 5,538.08 Property Address: 4 Dublin Ter TOTAL TAXES DUE 03/31/2017 109.67 5,483.25 5,592.92 \$5,483.25

Ford Michael H Ford Anne D 601-55 Stewart St Toronto, Ont, Canada M5V 2V1



The Uniform Percentage of Value used to establish assessments in your municipality was:

\* For Fiscal Year 01/01/2017 to 12/31/2017

\* Warrant Date 01/01/2017

Bill No. Sequence No. Page No.

000299

1 of 1

275

TO PAY IN PERSON

## MAKE CHECKS PAYABLE TO:

Betty Jane Horning, Collector Town of Mansfield 7691 Toad Hollow Rd Little Valley, NY 14755 716-938-9360 716-257-9288

Monday 9:30AM-3:30PM Thursday 5PM-8PM Saturday 9AM-1PM At Mansfield Town Hall 7691 Toad Hollow Rd

Fortney Leander Fortney Teresa 9 Heather Ave

PROPERTY TAXPAYER'S BILL OF RIGHTS

The Total Assessed Value of this property is:

Guelph, Ont, Canada N1O 1P2

# SWIS S/B/L ADDRESS & LEGAL DESCRIPTION & CK DIGIT

46.003-1-21.2 046000

Address: 6690 Plum Creek Rd

Town of: Mansfield Ellicottville Cent School:

NYS Tax & Finance School District Code:

210 - 1 Family Res Roll Sect. 1

5.08

Parcel Acreage: Account No.

**Bank Code** 

**Estimated State Aid:** 

CNTY 21,300,484 TOWN 143,891

372,000

100.00 372,000

The assessor estimates the Full Market Value of this property as of July 1, 2015 was: If you feel your assessment is too high, you have the right to seek a reduction in the future. For further information, please talk to your assessor or go to www.cattco.org/real\_property. Please note that the period for filing complaints

on the above assessment has passed.

For more information, call your assessor at 716/307-3959

Value Tax Purpose Full Value Estimate Value Exemption Exemption Tax Purpose Full Value Estimate

PROPERTY TAXES <u>Taxing Purpose</u>	Total Tax Levy	% Change From <u>Prior Year</u>	Taxable Assessed Value or Units	Rates per \$1000 or per Unit	Tax Amount
County Tax - 2017	54,596,538	2.2	372,000.00	12.855235	4,782.15
Town Tax - 2017	609,801	10.4	372,000.00	5.099040	1,896.84
Evil Fire Protection TOTAL	24,291	0.0	372,000.00	.525293	195.41
If 65 or over, and this is your prin	nary residence, you may be				
eligible for a Sr. Citizen exemption	n You must apply by 3/1				

Property description(s): 03	04 07 L	ot 5 Plum Creek N	Ff 340.00
PENALTY SCHEDULE	Penalty/Interest	<u>Amount</u>	<b>Total Due</b>
Due By: 01/31/2017	0.00	6,874.40	6,874.40
02/28/2017	68.74	6,874.40	6,943.14
03/31/2017	137.49	6,874.40	7,011.89

TOTAL TAXES DUE

\$6,874.40

Apply For Third Party Notification By: 11/01/2017

6690 Plum Creek Rd

## CHECK BOX [ ] AND RETURN ENTIRE BILL FOR RECEIPT

2017 TOWN & COUNTY TAXES RECEIVER'S STUB Mansfield Town of: School: Ellicottville Cent

Pay By: 01/31/2017 0.00 6.874.40 02/28/2017 68.74

137.49

03/31/2017

6.874.40 6,874.40 6,943.14 6,874.40 7,011.89

Bill No. 000299 046000 46.003-1-21.2

**Bank Code** 

TOTAL TAXES DUE

\$6,874.40

Fortney Leander Fortney Teresa 9 Heather Ave Guelph, Ont, Canada N1O 1P2

Property Address:



\* For Fiscal Year 01/01/2017 to 12/31/2017

\* Warrant Date 01/01/2017

Bill No. Sequence No.

000302 276

Page No. 1 of 1

# MAKE CHECKS PAYABLE TO:

Betty Jane Horning, Collector Town of Mansfield 7691 Toad Hollow Rd Little Valley, NY 14755 716-938-9360 716-257-9288

#### TO PAY IN PERSON

Monday 9:30AM-3:30PM Thursday 5PM-8PM Saturday 9AM-1PM At Mansfield Town Hall 7691 Toad Hollow Rd

# SWIS S/B/L ADDRESS & LEGAL DESCRIPTION & CK DIGIT

54.001-3-10 046000 Address: 6179 Hart Rd Town of: Mansfield Catt-LV Central School:

NYS Tax & Finance School District Code:

210 - 1 Family Res Roll Sect. 1

Parcel Acreage: 5.88

Account No.

**Bank Code** 

CNTY 21,300,484 **Estimated State Aid:** 150,000

100.00

150,000

TOWN 143,891

PROPERTY TAXPAYER'S BILL OF RIGHTS

Frentz Daniel L

Little Valley, NY 14755

6179 Hart Rd

The Total Assessed Value of this property is:

The Uniform Percentage of Value used to establish assessments in your municipality was: The assessor estimates the Full Market Value of this property as of July 1, 2015 was:

If you feel your assessment is too high, you have the right to seek a reduction in the future. For further information, please talk to your assessor or go to www.cattco.org/real\_property. Please note that the period for filing complaints

on the above assessment has passed.

For more information, call your assessor at 716/307-3959

Value Tax Purpose Full Value Estimate Value Exemption Exemption Tax Purpose Full Value Estimate

PROPERTY TAXES			% Change From	Taxable Assessed Value or Units	Rates per \$1000		
Taxing Purpose		Total Tax Levy	Prior Year		or per Unit	Tax Amount	
County Tax - 2017		54,596,538	2.2	150,000.00	12.855235	1,928.29	
Town Tax - 2017		609,801	10.4	150,000.00	5.099040	764.86	
L.v. Fire Protection	TOTAL	21,500	0.0	150,000.00	.696210	104.43	
If 65 or over, and this is your primary residence, you may be							
eligible for a Sr. Citizen exemption. You must apply by 3/1.							

Property description(s): 57 04 07

Penalty/Interest	<u>Amount</u>	Total Due
0.00	2,797.58	2,797.58
27.98	2,797.58	2,825.56
55.95	2,797.58	2,853.53
	<b>0.00</b> 27.98	27.98 2,797.58

TOTAL TAXES DUE

\$2,797.58

Apply For Third Party Notification By: 11/01/2017

CHECK BOX [ ] AND RETURN ENTIRE BILL FOR RECEIPT

2017 TOWN & COUNTY TAXES RECEIVER'S STUB

2,797.58

000302 54.001-3-10

046000 **Bank Code** 

Bill No.

Pay By: 01/31/2017 0.00 2,797.58 02/28/2017 27.98 2,797.58 2,825.56 TOTAL TAXES DUE 2,853.53 03/31/2017 55.95 2,797.58

\$2,797.58

Frentz Daniel L 6179 Hart Rd Little Valley, NY 14755

Town of:

School:

Property Address:

Mansfield

Catt-LV Central

6179 Hart Rd



\* For Fiscal Year 01/01/2017 to 12/31/2017

\* Warrant Date 01/01/2017

Bill No. Sequence No.

000303 277

Page No. 1 of 1

Roll Sect. 1

#### MAKE CHECKS PAYABLE TO:

Betty Jane Horning, Collector Town of Mansfield 7691 Toad Hollow Rd Little Valley, NY 14755 716-938-9360 716-257-9288

#### TO PAY IN PERSON

Monday 9:30AM-3:30PM Thursday 5PM-8PM Saturday 9AM-1PM At Mansfield Town Hall 7691 Toad Hollow Rd

# SWIS S/B/L ADDRESS & LEGAL DESCRIPTION & CK DIGIT

54.001-2-11.5 046000 Address: Hart Rd (Off) Town of: Mansfield Catt-LV Central School:

NYS Tax & Finance School District Code:

260 - Seasonal res 16.39

69,000

100.00

69,000

Parcel Acreage: Account No.

**Bank Code** 

**Estimated State Aid:** 

CNTY 21,300,484

TOWN 143,891

# PROPERTY TAXPAYER'S BILL OF RIGHTS

Fronczak Maxwell

6 Crestwood Ct Tonawanda, NY 14150

The Total Assessed Value of this property is:

The Uniform Percentage of Value used to establish assessments in your municipality was: The assessor estimates the Full Market Value of this property as of July 1, 2015 was:

If you feel your assessment is too high, you have the right to seek a reduction in the future. For further information, please talk to your assessor or go to www.cattco.org/real\_property. Please note that the period for filing complaints

on the above assessment has passed.

Value Tax Purpose Full Value Estimate Value Exemption Exemption Tax Purpose Full Value Estimate

PROPERTY TAXES Taxing Purpose	Total Tax Levy	% Change From Prior Year	Taxable Assessed Value or Units	Rates per \$1000 or per Unit	Tax Amount		
				<u></u>			
County Tax - 2017	54,596,538	2.2	69,000.00	12.855235	887.01		
Town Tax - 2017	609,801	10.4	69,000.00	5.099040	351.83		
L.v. Fire Protection TOTA	AL 21,500	0.0	69,000.00	.696210	48.04		
If 65 or over, and this is your primary residence, you may be							
eligible for a Sr. Citizen exemption. You must apply by 3/1.							
For more information, call your assessor at 716/307-3959							

Property description(s): 57,58 04 07 High Meadows Sub Div #Pt2 1017/453

PENALTY SCHEDULE	Penalty/Interest	<b>Amount</b>	Total Due	
Due By: 01/31/2017	0.00	1,286.88	1,286.88	
02/28/2017	12.87	1,286.88	1,299.75	
03/31/2017	25.74	1,286.88	1,312.62	

# TOTAL TAXES DUE

\$1,286.88

Apply For Third Party Notification By: 11/01/2017

#### CHECK BOX [ ] AND RETURN ENTIRE BILL FOR RECEIPT

2017 TOWN & COUNTY TAXES RECEIVER'S STUB Mansfield Town of: Pay By: 01/31/2017 School: Catt-LV Central Property Address: Hart Rd (Off)

0.00 1.286.88 1.286.88 02/28/2017 12.87 1,286.88 1,299.75 03/31/2017 25.74 1,286.88 1,312.62

TOTAL TAXES DUE \$1,286.88

046000 54.001-2-11.5

000303

Bill No.

**Bank Code** 

Fronczak Maxwell 6 Crestwood Ct Tonawanda, NY 14150



\* For Fiscal Year 01/01/2017 to 12/31/2017

\* Warrant Date 01/01/2017

Bill No. Sequence No.

16.71

000304 278

Page No. 1 of 1

# MAKE CHECKS PAYABLE TO:

Betty Jane Horning, Collector Town of Mansfield 7691 Toad Hollow Rd Little Valley, NY 14755 716-938-9360 716-257-9288

#### TO PAY IN PERSON

Monday 9:30AM-3:30PM Thursday 5PM-8PM Saturday 9AM-1PM At Mansfield Town Hall 7691 Toad Hollow Rd

# SWIS S/B/L ADDRESS & LEGAL DESCRIPTION & CK DIGIT

046000 54.001-2-7 Address: 6487 Hart Rd Town of: Mansfield Catt-LV Central School:

NYS Tax & Finance School District Code:

35,000

100.00

35,000

260 - Seasonal res Roll Sect. 1

Parcel Acreage:

Account No. 0058

**Estimated State Aid:** 

**Bank Code** 

CNTY 21,300,484

TOWN 143,891

# PROPERTY TAXPAYER'S BILL OF RIGHTS

Fronczak Maxwell J Jr

Tonawanda, NY 14150

Fronczak Jo Ann 79 Hill St

The Total Assessed Value of this property is:

The Uniform Percentage of Value used to establish assessments in your municipality was: The assessor estimates the Full Market Value of this property as of July 1, 2015 was:

If you feel your assessment is too high, you have the right to seek a reduction in the future. For further information, please talk to your assessor or go to www.cattco.org/real\_property. Please note that the period for filing complaints

on the above assessment has passed.

For more information, call your assessor at 716/307-3959

<b>Exemption</b>	Value	Tax Purpose	Full Value Estimate	<b>Exemption</b>	<u>Value</u>	Tax Purpose	Full Value Estimate

PROPERTY TAXES  Taxing Purpose		Total Tax Levy	% Change From <u>Prior Year</u>	Taxable Assessed Value or Units	Rates per \$1000 or per Unit	Tax Amount
County Tax - 2017		54,596,538	2.2	35,000.00	12.855235	449.93
Town Tax - 2017		609,801	10.4	35,000.00	5.099040	178.47
L.v. Fire Protection	TOTAL	21,500	0.0	35,000.00	.696210	24.37
If 65 or over, and this is your primary residence, you may be eligible for a Sr. Citizen exemption. You must apply by 3/1.						

Property description(s): 57 04 07 Lot 7 High Meadows

PENALTY SCHEDULE	Penaity/Interest	<u>Amount</u>	Total Due
Due By: 01/31/2017	0.00	652.77	652.77
02/28/2017	6.53	652.77	659.30
03/31/2017	13.06	652.77	665.83

TOTAL TAXES DUE

\$652.77

Apply For Third Party Notification By: 11/01/2017

## CHECK BOX [ ] AND RETURN ENTIRE BILL FOR RECEIPT

Bill No. 000304 2017 TOWN & COUNTY TAXES 046000 54.001-2-7 RECEIVER'S STUB Mansfield Town of: Pay By: 01/31/2017 **Bank Code** 0.00 652.77 652.77 School: Catt-LV Central 02/28/2017 6.53 652.77 659.30 6487 Hart Rd Property Address: TOTAL TAXES DUE 665.83 03/31/2017 13.06 652.77 \$652.77

Fronczak Maxwell J Jr Fronczak Jo Ann 79 Hill St Tonawanda, NY 14150



\* For Fiscal Year 01/01/2017 to 12/31/2017

\* Warrant Date 01/01/2017

Bill No. Sequence No.

000306 279

Page No.

1 of 1

MAKE CHECKS PAYABLE TO:

Betty Jane Horning, Collector Town of Mansfield 7691 Toad Hollow Rd Little Valley, NY 14755 716-938-9360 716-257-9288

#### TO PAY IN PERSON

Monday 9:30AM-3:30PM Thursday 5PM-8PM Saturday 9AM-1PM At Mansfield Town Hall 7691 Toad Hollow Rd

Galati Robert Galati Tammy Niagara Pkwy PO Box 76

Queenston, Ont, Canada

LOS 1LO

PROPERTY TAXPAYER'S BILL OF RIGHTS

The Total Assessed Value of this property is:

For more information, call your assessor at 716/307-3959

# SWIS S/B/L ADDRESS & LEGAL DESCRIPTION & CK DIGIT

55.001-1-17.7 046000 Address: Dublin Hollow Rd Town of: Mansfield

Ellicottville Cent School:

NYS Tax & Finance School District Code:

311 - Res vac land Roll Sect. 1 Parcel Acreage: 5.25

Account No.

**Bank Code** 

CNTY 21,300,484 **Estimated State Aid:** 4,700

TOWN 143,891

The Uniform Percentage of Value used to establish assessments in your municipality was: 100.00 The assessor estimates the Full Market Value of this property as of July 1, 2015 was: 4,700

If you feel your assessment is too high, you have the right to seek a reduction in the future. For further information, please talk to your assessor or go to www.cattco.org/real\_property. Please note that the period for filing complaints on the above assessment has passed.

Value Tax Purpose Full Value Estimate Value Exemption Exemption Tax Purpose Full Value Estimate

PROPERTY TAXES		% Change From	Taxable Assessed Value or Units	Rates per \$1000				
Taxing Purpose	Total Tax Levy	Prior Year		or per Unit	Tax Amount			
County Tax - 2017	54,596,538	2.2	4,700.00	12.855235	60.42			
Town Tax - 2017	609,801	10.4	4,700.00	5.099040	23.97			
L.v. Fire Protection TOTAL	21,500	0.0	4,700.00	.696210	3.27			
If 65 or over, and this is your primary residence, you may be								
eligible for a Sr. Citizen exemption. You must apply by 3/1.								

PENALTY SCHEDULE	Penalty/Interest	<b>Amount</b>	<b>Total Due</b>	
Due By: 01/31/2017	0.00	87.66	87.66	J
02/28/2017	0.88	87.66	88.54	
03/31/2017	1.75	87.66	89.41	

TOTAL TAXES DUE

\$87.66

Apply For Third Party Notification By: 11/01/2017

## CHECK BOX [ ] AND RETURN ENTIRE BILL FOR RECEIPT

Bill No. 000306 2017 TOWN & COUNTY TAXES 046000 55.001-1-17.7 RECEIVER'S STUB Mansfield Town of: Pay By: 01/31/2017 **Bank Code** 0.00 87.66 87.66 School: Ellicottville Cent 02/28/2017 0.88 87.66 88.54 Property Address: Dublin Hollow Rd TOTAL TAXES DUE 03/31/2017 1.75 87.66 89.41 \$87.66

Galati Robert Galati Tammy Niagara Pkwy PO Box 76 Queenston, Ont, Canada LOS 1LO



\* For Fiscal Year 01/01/2017 to 12/31/2017

\* Warrant Date 01/01/2017

Bill No. Sequence No.

 $000307 \\ 280$ 

Page No.

280 1 of 1

# MAKE CHECKS PAYABLE TO:

Betty Jane Horning, Collector Town of Mansfield 7691 Toad Hollow Rd Little Valley, NY 14755 716-938-9360 716-257-9288

#### TO PAY IN PERSON

Monday 9:30AM-3:30PM Thursday 5PM-8PM Saturday 9AM-1PM At Mansfield Town Hall 7691 Toad Hollow Rd

Galmbacher Donald 6272 S Abbot Rd Orchard Park, NY 14127

# SWIS S/B/L ADDRESS & LEGAL DESCRIPTION & CK DIGIT

046000 36.004-1-8Address: Town Line RdTown of: MansfieldSchool: Ellicottville Cent

NYS Tax & Finance School District Code:

314 - Rural vac<10 **Roll Sect.** 1 **Parcel Acreage:** 7.20

Parcel Acreage: Account No. 0168

account No. 010

Bank Code

**Estimated State Aid:** CNTY 21,300,484

5,400

5,400

100.00

TOWN 143,891

PROPERTY TAXPAYER'S BILL OF RIGHTS

The Total Assessed Value of this property is:

The **Uniform Percentage of Value** used to establish assessments in your municipality was:

The assessor estimates the **Full Market Value** of this property **as of July 1, 2015 was:** 

If you feel your assessment is too high, you have the right to seek a reduction in the future. For further information, please talk to your assessor or go to www.cattco.org/real\_property. Please note that the period for filing complaints on the above assessment has passed.

Exemption Value Tax Purpose Full Value Estimate Exemption Value Tax Purpose Full Value Estimate

PROPERTY TAXI Taxing Purpose	<u>ΕS</u>	Total Tax Levy	% Change From <u>Prior Year</u>	Taxable Assessed Value or Units	Rates per \$1000 or per Unit	Tax Amount
County Tax - 2017		54,596,538	2.2	5,400.00	12.855235	69.42
Town Tax - 2017		609,801	10.4	5,400.00	5.099040	27.53
Fire	TOTAL	55,000	1.0	5,400.00	1.249200	6.75
If 65 or over, and this is your primary residence, you may be						
eligible for a Sr. Citizen exemption. You must apply by 3/1.						
For more information, call your assessor at 716/307-3959						

Property description(s): 32 04 07

renaity/interest	Amount	1 otal Due
0.00	103.70	103.70
1.04	103.70	104.74
2.07	103.70	105.77
	<b>0.00</b> 1.04	0.00 103.70 1.04 103.70

TOTAL TAXES DUE

\$103.70

Apply For Third Party Notification By: 11/01/2017

Taxes paid by \_\_\_\_\_CA CH

# CHECK BOX [ ] AND RETURN ENTIRE BILL FOR RECEIPT

Bill No. 000307 2017 TOWN & COUNTY TAXES 046000 RECEIVER'S STUB 36.004-1-8 Mansfield Town of: Pay By: 01/31/2017 **Bank Code** 0.00 103.70 103.70 School: Ellicottville Cent 02/28/2017 1.04 103.70 104.74 Town Line Rd Property Address: TOTAL TAXES DUE 03/31/2017 2.07 103.70 105.77 \$103.70

Galmbacher Donald 6272 S Abbot Rd Orchard Park, NY 14127



\* For Fiscal Year 01/01/2017 to 12/31/2017

Bill No. Sequence No. Page No.

000308 281

1 of 1

MAKE CHECKS PAYABLE TO:

\* Warrant Date 01/01/2017

Betty Jane Horning, Collector Town of Mansfield 7691 Toad Hollow Rd Little Valley, NY 14755 716-938-9360 716-257-9288

#### TO PAY IN PERSON

Monday 9:30AM-3:30PM Thursday 5PM-8PM Saturday 9AM-1PM At Mansfield Town Hall 7691 Toad Hollow Rd

# SWIS S/B/L ADDRESS & LEGAL DESCRIPTION & CK DIGIT

36.004-1-35 046000

Address: Erdman Hill Rd (Off)

Town of: Mansfield Ellicottville Cent School:

NYS Tax & Finance School District Code:

1,700

314 - Rural vac<10 Roll Sect. 1

2.29

Parcel Acreage:

Account No. 0864

**Estimated State Aid:** 

**Bank Code** 

CNTY 21,300,484

TOWN 143,891

# PROPERTY TAXPAYER'S BILL OF RIGHTS

Galmbacher Donald

6272 S Abbott Rd Orchard Park, NY 14127

The Total Assessed Value of this property is:

1,700 The Uniform Percentage of Value used to establish assessments in your municipality was: 100.00 The assessor estimates the Full Market Value of this property as of July 1, 2015 was:

If you feel your assessment is too high, you have the right to seek a reduction in the future. For further information, please talk to your assessor or go to www.cattco.org/real\_property. Please note that the period for filing complaints

on the above assessment has passed.

<b>Exemption</b>	Value	Tax Purpose	Full Value Estimate	<b>Exemption</b>	Value	Tax Purpose	Full Value Estimate

PROPERTY TAXE Taxing Purpose	<u>S</u>	Total Tax Levy	% Change From <u>Prior Year</u>	Taxable Assessed Value or Units	Rates per \$1000 or per Unit	Tax Amount		
County Tax - 2017		54,596,538	2.2	1,700.00	12.855235	21.85		
Town Tax - 2017		609,801	10.4	1,700.00	5.099040	8.67		
Fire	TOTAL	55,000	1.0	1,700.00	1.249200	2.12		
If 65 or over, and this is your primary residence, you may be								
eligible for a Sr. Citizen exemption. You must apply by 3/1.								
For more information	For more information, call your assessor at 716/307-3959							

Property description(s): 32 04 07

Amount	Total Due	$\mathbf{T}$
32.64	32.64	TO
0.33 32.64	32.97	
0.65 32.64	33.29	
)	<b>32.64</b> 0.33 32.64	0.33 32.64 32.97

TAL TAXES DUE

\$32.64

Apply For Third Party Notification By: 11/01/2017

## CHECK BOX [ ] AND RETURN ENTIRE BILL FOR RECEIPT

Bill No. 000308 2017 TOWN & COUNTY TAXES 046000 RECEIVER'S STUB 36.004-1-35 Mansfield Town of: 32.64 Bank Code Pay By: 01/31/2017 0.00 32.64 School: Ellicottville Cent 02/28/2017 0.33 32.64 32.97 Property Address: Erdman Hill Rd (Off) TOTAL TAXES DUE 03/31/2017 32.64 33.29 0.65 \$32.64

Galmbacher Donald 6272 S Abbott Rd Orchard Park, NY 14127



\* For Fiscal Year 01/01/2017 to 12/31/2017

\* Warrant Date 01/01/2017

Bill No. Sequence No.

000309 282

Page No. 1 of 1

MAKE CHECKS PAYABLE TO:

Betty Jane Horning, Collector

716-938-9360 716-257-9288

Town of Mansfield

7691 Toad Hollow Rd

Little Valley, NY 14755

TO PAY IN PERSON

Monday 9:30AM-3:30PM Thursday 5PM-8PM Saturday 9AM-1PM At Mansfield Town Hall 7691 Toad Hollow Rd

Town of: Ellicottville Cent School: NYS Tax & Finance School District Code:

Erdman Hill Rd

36.004-1-9

Mansfield

SWIS S/B/L ADDRESS & LEGAL DESCRIPTION & CK DIGIT

314 - Rural vac<10 Roll Sect. 1 Parcel Acreage: 3.15

2,000

2,000

100.00

Account No.

**Estimated State Aid:** 

**Bank Code** 

046000

Address:

CNTY 21,300,484

TOWN 143,891

PROPERTY TAXPAYER'S BILL OF RIGHTS

Galmbacher Donald F

6272 S Abbott Rd Orchard Park, NY 14127

The Total Assessed Value of this property is:

The Uniform Percentage of Value used to establish assessments in your municipality was: The assessor estimates the Full Market Value of this property as of July 1, 2015 was:

If you feel your assessment is too high, you have the right to seek a reduction in the future. For further information, please talk to your assessor or go to www.cattco.org/real\_property. Please note that the period for filing complaints

on the above assessment has passed.

For more information, call your assessor at 716/307-3959

Value Tax Purpose Full Value Estimate Value Exemption Exemption Tax Purpose Full Value Estimate

PROPERTY TAXES  Taxing Purpose	<u>Total</u>	l Tax Lev <u>y</u>	% Change From <u>Prior Year</u>	<b>Taxable Assessed Value or Units</b>	Rates per \$1000 or per Unit	Tax Amount
County Tax - 2017		54,596,538	2.2	2,000.00	12.855235	25.71
Town Tax - 2017		609,801	10.4	2,000.00	5.099040	10.20
Fire	TOTAL	55,000	1.0	2,000.00	1.249200	2.50
If 65 or over, and this is your primary residence, you may be						
eligible for a Sr. Citizen exemption. You must apply by 3/1.						

Property description(s): 32 04 07

PENALTY SCHEDULE	Penaity/Interest	<u>Amount</u>	Total Due
Due By: 01/31/2017	0.00	38.41	38.41
02/28/2017	0.38	38.41	38.79
03/31/2017	0.77	38.41	39.18

TOTAL TAXES DUE

\$38.41

Apply For Third Party Notification By: 11/01/2017

CHECK BOX [ ] AND RETURN ENTIRE BILL FOR RECEIPT

Bill No. 000309 2017 TOWN & COUNTY TAXES 046000 RECEIVER'S STUB 36.004-1-9 Mansfield Town of: Pay By: 01/31/2017 **Bank Code** 0.00 38.41 38.41 School: Ellicottville Cent 02/28/2017 0.38 38.41 38.79 Property Address: Erdman Hill Rd TOTAL TAXES DUE 03/31/2017 0.77 38.41 39.18 \$38.41

Galmbacher Donald F 6272 S Abbott Rd Orchard Park, NY 14127



\* For Fiscal Year 01/01/2017 to 12/31/2017

\* Warrant Date 01/01/2017

Bill No. Sequence No.

000310 283

Page No.

1 of 1

## MAKE CHECKS PAYABLE TO:

Betty Jane Horning, Collector Town of Mansfield 7691 Toad Hollow Rd Little Valley, NY 14755 716-938-9360 716-257-9288

#### TO PAY IN PERSON

Monday 9:30AM-3:30PM Thursday 5PM-8PM Saturday 9AM-1PM At Mansfield Town Hall 7691 Toad Hollow Rd

SWIS S/B/L ADDRESS & LEGAL DESCRIPTION & CK DIGIT

36.004-1-6.1 046000 Address: 7986 Reed Hill Rd

Town of: Mansfield Ellicottville Cent School:

NYS Tax & Finance School District Code:

312 - Vac w/imprv Roll Sect. 1

1.29

Parcel Acreage: Account No.

**Bank Code** 

CNTY 21,300,484 **Estimated State Aid:** 36,100

100.00

TOWN 143,891

PROPERTY TAXPAYER'S BILL OF RIGHTS

Galmbacher Paul

Galmbacher James 11 Burning Bush

Orchard Park, NY 14127

The Total Assessed Value of this property is:

The Uniform Percentage of Value used to establish assessments in your municipality was: The assessor estimates the Full Market Value of this property as of July 1, 2015 was:

36,100 If you feel your assessment is too high, you have the right to seek a reduction in the future. For further information, please talk to your assessor or go to www.cattco.org/real\_property. Please note that the period for filing complaints

on the above assessment has passed. Value Tax Purpose Full Value Estimate Value Exemption Exemption Tax Purpose Full Value Estimate

PROPERTY TAXE	<u>'S</u>		% Change From	Taxable Assessed Value or Units	Rates per \$1000	
Taxing Purpose		Total Tax Levy	Prior Year	Tunuse Tablessed Value of Chills	or per Unit	Tax Amount
County Tax - 2017		54,596,538	2.2	36,100.00	12.855235	464.07
Town Tax - 2017		609,801	10.4	36,100.00	5.099040	184.08
Fire	TOTAL	55,000	1.0	36,100.00	1.249200	45.10
If 65 or over, and this is your primary residence, you may be						
eligible for a Sr. Citizen exemption. You must apply by 3/1.						
For more information, call your assessor at 716/307-3959						

Property description(s): 40 04 07

Penalty/Interest	<u>Amount</u>	Total Due
0.00	693.25	693.25
6.93	693.25	700.18
13.87	693.25	707.12
	<b>0.00</b> 6.93	<b>0.00 693.25</b> 6.93 693.25

TOTAL TAXES DUE

\$693.25

Apply For Third Party Notification By: 11/01/2017

# CHECK BOX [ ] AND RETURN ENTIRE BILL FOR RECEIPT

Bill No. 000310 2017 TOWN & COUNTY TAXES 046000 36.004-1-6.1 RECEIVER'S STUB Mansfield Town of: Pay By: 01/31/2017 **Bank Code** 0.00 693.25 693.25 School: Ellicottville Cent 02/28/2017 6.93 693.25 700.18 Property Address: 7986 Reed Hill Rd TOTAL TAXES DUE 03/31/2017 13.87 693.25 707.12 \$693.25

Galmbacher Paul Galmbacher James 11 Burning Bush Orchard Park, NY 14127



\* For Fiscal Year 01/01/2017 to 12/31/2017

\* Warrant Date 01/01/2017

Bill No. Sequence No.

000311 284

Page No.

1 of 1

## MAKE CHECKS PAYABLE TO:

Betty Jane Horning, Collector Town of Mansfield 7691 Toad Hollow Rd Little Valley, NY 14755 716-938-9360 716-257-9288

#### TO PAY IN PERSON

Monday 9:30AM-3:30PM Thursday 5PM-8PM Saturday 9AM-1PM At Mansfield Town Hall 7691 Toad Hollow Rd

# SWIS S/B/L ADDRESS & LEGAL DESCRIPTION & CK DIGIT

45.018-1-20 046000

Address: Toad Hollow Rd (Off)

Town of: Mansfield Catt-LV Central School:

NYS Tax & Finance School District Code:

314 - Rural vac<10 Roll Sect. 1 2.42

Parcel Acreage: Account No.

**Bank Code** 

CNTY 21,300,484 **Estimated State Aid:** 

3,600

3,600

100.00

TOWN 143,891

PROPERTY TAXPAYER'S BILL OF RIGHTS

Yarmouthport, MA 02675

Ganshaw David W

Ganshaw Dieter W 73 Willow St

The Total Assessed Value of this property is:

The Uniform Percentage of Value used to establish assessments in your municipality was: The assessor estimates the Full Market Value of this property as of July 1, 2015 was:

If you feel your assessment is too high, you have the right to seek a reduction in the future. For further information, please talk to your assessor or go to www.cattco.org/real\_property. Please note that the period for filing complaints

on the above assessment has passed.

<b>Exemption</b>	Value	Tax Purpose	Full Value Estimate	<b>Exemption</b>	Value	Tax Purpose	Full Value Estimate

PROPERTY TAXES		% Change From	Taxable Assessed Value or Units	Rates per \$1000		
Taxing Purpose	Total Tax Levy	Prior Year		or per Unit	Tax Amount	
County Tax - 2017	54,596,538	2.2	3,600.00	12.855235	46.28	
Town Tax - 2017	609,801	10.4	3,600.00	5.099040	18.36	
L.v. Fire Protection TOTAL	21,500	0.0	3,600.00	.696210	2.51	
If 65 or over, and this is your primary residence, you may be						
eligible for a Sr. Citizen exemption. You must apply by 3/1.						
For more information, call your	assessor at 716/307-3959					

Property description(s): 59 04 07 Indian Village Sub Div

PENALTY SCHEDULE	Penaity/Interest	<u>Amount</u>	Total Due
Due By: 01/31/2017	0.00	67.15	67.15
02/28/2017	0.67	67.15	67.82
03/31/2017	1.34	67.15	68.49

TOTAL TAXES DUE

\$67.15

Apply For Third Party Notification By: 11/01/2017

#### CHECK BOX [ ] AND RETURN ENTIRE BILL FOR RECEIPT

Bill No. 000311 2017 TOWN & COUNTY TAXES 046000 RECEIVER'S STUB 45.018-1-20 Mansfield Town of: 67.15 Bank Code Pay By: 01/31/2017 0.00 67.15 School: Catt-LV Central 02/28/2017 0.67 67.15 67.82 Property Address: Toad Hollow Rd (Off) TOTAL TAXES DUE 03/31/2017 1.34 67.15 68.49 \$67.15

Ganshaw David W Ganshaw Dieter W 73 Willow St Yarmouthport, MA 02675



\* For Fiscal Year 01/01/2017 to 12/31/2017

\* Warrant Date 01/01/2017

Bill No. Sequence No.

000312 285

Page No.

1 of 1

#### MAKE CHECKS PAYABLE TO:

Betty Jane Horning, Collector Town of Mansfield 7691 Toad Hollow Rd Little Valley, NY 14755 716-938-9360 716-257-9288

#### TO PAY IN PERSON

Monday 9:30AM-3:30PM Thursday 5PM-8PM Saturday 9AM-1PM At Mansfield Town Hall 7691 Toad Hollow Rd

Ganshaw David W Ganshaw Dieter W 73 Willow St Yarmouthport, MA 02675

# SWIS S/B/L ADDRESS & LEGAL DESCRIPTION & CK DIGIT

45.018-1-34 046000

Address: 6658 Toad Hollow Rd

Town of: Mansfield Catt-LV Central School:

NYS Tax & Finance School District Code:

35,000

100.00

35,000

260 - Seasonal res Roll Sect. 1

Parcel Acreage: Account No.

2.93

**Bank Code** 

**Estimated State Aid:** 

CNTY 21,300,484

TOWN 143,891

# PROPERTY TAXPAYER'S BILL OF RIGHTS

The Total Assessed Value of this property is:

The Uniform Percentage of Value used to establish assessments in your municipality was: The assessor estimates the Full Market Value of this property as of July 1, 2015 was:

If you feel your assessment is too high, you have the right to seek a reduction in the future. For further information, please talk to your assessor or go to www.cattco.org/real\_property. Please note that the period for filing complaints on the above assessment has passed.

Value Tax Purpose Full Value Estimate Value Exemption Exemption Tax Purpose Full Value Estimate

PROPERTY TAXES <u>Taxing Purpose</u>	Total Tax Levy	% Change From <u>Prior Year</u>	Taxable Assessed Value or Units	Rates per \$1000 or per Unit	Tax Amount		
County Tax - 2017	54,596,538	2.2	35,000.00	12.855235	449.93		
Town Tax - 2017	609,801	10.4	35,000.00	5.099040	178.47		
L.v. Fire Protection TOTAL	21,500	0.0	35,000.00	.696210	24.37		
If 65 or over, and this is your primary residence, you may be							
eligible for a Sr. Citizen exemption.	You must apply by 3/1.						

Property description(s): 59 04 07 Indian Village Sub Div

For more information, call your assessor at 716/307-3959

Penalty/Interest	Amount	<u> 1 otai Due</u>
0.00	652.77	652.77
6.53	652.77	659.30
13.06	652.77	665.83
	<b>0.00</b> 6.53	0.00         652.77           6.53         652.77

TOTAL TAXES DUE

\$652.77

Apply For Third Party Notification By: 11/01/2017

## CHECK BOX [ ] AND RETURN ENTIRE BILL FOR RECEIPT

Bill No. 000312 2017 TOWN & COUNTY TAXES 046000 RECEIVER'S STUB 45.018-1-34 Mansfield Town of: Pay By: 01/31/2017 **Bank Code** 0.00 652.77 652.77 School: Catt-LV Central 02/28/2017 6.53 652.77 659.30 Property Address: 6658 Toad Hollow Rd TOTAL TAXES DUE 03/31/2017 665.83 13.06 652.77 \$652.77

Ganshaw David W Ganshaw Dieter W 73 Willow St Yarmouthport, MA 02675



\* For Fiscal Year 01/01/2017 to 12/31/2017

\* Warrant Date 01/01/2017

Bill No. Sequence No. Page No.

000313 286

1 of 1

# MAKE CHECKS PAYABLE TO:

Betty Jane Horning, Collector Town of Mansfield 7691 Toad Hollow Rd Little Valley, NY 14755 716-938-9360 716-257-9288

#### TO PAY IN PERSON

Monday 9:30AM-3:30PM Thursday 5PM-8PM Saturday 9AM-1PM At Mansfield Town Hall 7691 Toad Hollow Rd

Ganshaw David W Ganshaw Dieter W 73 Willow St Yarmouthport, MA 02675

# SWIS S/B/L ADDRESS & LEGAL DESCRIPTION & CK DIGIT

45.018-1-35 046000 Address: Toad Hollow Rd Town of: Mansfield Catt-LV Central School:

NYS Tax & Finance School District Code:

314 - Rural vac<10 Roll Sect. 1

Parcel Acreage: Account No.

3.00

**Bank Code** 

CNTY 21,300,484 **Estimated State Aid:** 4,500

TOWN 143,891

PROPERTY TAXPAYER'S BILL OF RIGHTS

The Total Assessed Value of this property is:

The Uniform Percentage of Value used to establish assessments in your municipality was: 100.00 The assessor estimates the Full Market Value of this property as of July 1, 2015 was: 4,500

If you feel your assessment is too high, you have the right to seek a reduction in the future. For further information, please talk to your assessor or go to www.cattco.org/real\_property. Please note that the period for filing complaints on the above assessment has passed.

For more information, call your assessor at 716/307-3959

Value Tax Purpose Full Value Estimate Value Exemption Exemption Tax Purpose Full Value Estimate

PROPERTY TAXES		% Change From	Taxable Assessed Value or Units	Rates per \$1000		
Taxing Purpose	Total Tax Levy	Prior Year	Tunuse Tablessed Value of Chills	or per Unit	Tax Amount	
County Tax - 2017	54,596,538	2.2	4,500.00	12.855235	57.85	
Town Tax - 2017	609,801	10.4	4,500.00	5.099040	22.95	
L.v. Fire Protection TOTAL	21,500	0.0	4,500.00	.696210	3.13	
If 65 or over, and this is your primary residence, you may be						
eligible for a Sr. Citizen exemption	n. You must apply by 3/1.					

Property description(s): 59 04 07 Indian Village Sub Div

PENALTY SCHEDULE	Penaity/Interest	<u>Amount</u>	Total Due
Due By: 01/31/2017	0.00	83.93	83.93
02/28/2017	0.84	83.93	84.77
03/31/2017	1.68	83.93	85.61

TOTAL TAXES DUE

\$83.93

Apply For Third Party Notification By: 11/01/2017

# CHECK BOX [ ] AND RETURN ENTIRE BILL FOR RECEIPT

Bill No. 000313 2017 TOWN & COUNTY TAXES 046000 RECEIVER'S STUB 45.018-1-35 Mansfield Town of: 83.93 Bank Code Pay By: 01/31/2017 0.00 83.93 School: Catt-LV Central 02/28/2017 0.84 83.93 84.77 Property Address: Toad Hollow Rd TOTAL TAXES DUE 03/31/2017 1.68 83.93 85.61 \$83.93

Ganshaw David W Ganshaw Dieter W 73 Willow St Yarmouthport, MA 02675



\* For Fiscal Year 01/01/2017 to 12/31/2017

\* Warrant Date 01/01/2017

Bill No. Sequence No.

000314 287

Page No. 1 of 1

SWIS S/B/L ADDRESS & LEGAL DESCRIPTION & CK DIGIT

#### MAKE CHECKS PAYABLE TO:

Betty Jane Horning, Collector Town of Mansfield 7691 Toad Hollow Rd Little Valley, NY 14755 716-938-9360 716-257-9288

#### TO PAY IN PERSON

Monday 9:30AM-3:30PM Thursday 5PM-8PM Saturday 9AM-1PM At Mansfield Town Hall 7691 Toad Hollow Rd

46.001-1-27.2 046000

Address: 7380 Ellicottville-Maples Rd

Town of: Mansfield Ellicottville Cent School:

NYS Tax & Finance School District Code:

270 - Mfg housing Roll Sect. 1 175.00 X 175.00

**Parcel Dimensions:** 

**Bank Code** 

Account No.

CNTY 21,300,484 **Estimated State Aid:** 29,000

100.00

29,000

TOWN 143,891

PROPERTY TAXPAYER'S BILL OF RIGHTS

Gebauer David

7380 Maples Rd Little Valley, NY 14755

The Total Assessed Value of this property is:

The Uniform Percentage of Value used to establish assessments in your municipality was:

The assessor estimates the Full Market Value of this property as of July 1, 2015 was:

If you feel your assessment is too high, you have the right to seek a reduction in the future. For further information, please talk to your assessor or go to www.cattco.org/real\_property. Please note that the period for filing complaints

on the above assessment has passed.

For more information, call your assessor at 716/307-3959

Value Tax Purpose Full Value Estimate Value Exemption Exemption Tax Purpose Full Value Estimate

PROPERTY TAXE Taxing Purpose	<u>S</u>	Total Tax Levy	% Change From <u>Prior Year</u>	Taxable Assessed Value or Units	Rates per \$1000 or per Unit	Tax Amount
County Tax - 2017		54,596,538	2.2	29,000.00	12.855235	372.80
Town Tax - 2017		609,801	10.4	29,000.00	5.099040	147.87
Fire	TOTAL	55,000	1.0	29,000.00	1.249200	36.23
If 65 or over, and this is your primary residence, you may be						
eligible for a Sr. Citiz	zen exemption	You must apply by 3/1.				

Property description(s): 22 04 07

PENALTY SCHEDULE	Penaity/Interest	<u>Amount</u>	Total Due	
Due By: 01/31/2017	0.00	556.90	556.90	
02/28/2017	5.57	556.90	562.47	
03/31/2017	11.14	556.90	568.04	

TOTAL TAXES DUE

\$556.90

Apply For Third Party Notification By: 11/01/2017

# CHECK BOX [ ] AND RETURN ENTIRE BILL FOR RECEIPT

Bill No. 000314 2017 TOWN & COUNTY TAXES 046000 46.001-1-27.2 RECEIVER'S STUB Mansfield Town of: Pay By: 01/31/2017 **Bank Code** 0.00 556.90 556.90 School: Ellicottville Cent 02/28/2017 5.57 556.90 562.47 Property Address: 7380 Ellicottville-Maples Rd TOTAL TAXES DUE 03/31/2017 11.14 556.90 568.04 \$556.90

Gebauer David 7380 Maples Rd Little Valley, NY 14755



\* For Fiscal Year 01/01/2017 to 12/31/2017

\* Warrant Date 01/01/2017

Bill No. Sequence No.

000315 288

Page No.

1 of 1

# MAKE CHECKS PAYABLE TO:

Betty Jane Horning, Collector Town of Mansfield 7691 Toad Hollow Rd Little Valley, NY 14755 716-938-9360 716-257-9288

#### TO PAY IN PERSON

Monday 9:30AM-3:30PM Thursday 5PM-8PM Saturday 9AM-1PM At Mansfield Town Hall 7691 Toad Hollow Rd

# SWIS S/B/L ADDRESS & LEGAL DESCRIPTION & CK DIGIT

36.003-2-4.1 046000

Address: 7829 Jersey Hollow Rd

Town of: Mansfield Catt-LV Central School:

NYS Tax & Finance School District Code:

82,000

100.00

82,000

120 - Field crops Roll Sect. 1

44.65

Parcel Acreage:

**Estimated State Aid:** 

Account No. 0175

**Bank Code** 

CNTY 21,300,484

TOWN 143,891

PROPERTY TAXPAYER'S BILL OF RIGHTS

The Total Assessed Value of this property is:

Geise Rov

7829 Jersey Hollow Rd Little Valley, NY 14755

The Uniform Percentage of Value used to establish assessments in your municipality was: The assessor estimates the Full Market Value of this property as of July 1, 2015 was:

If you feel your assessment is too high, you have the right to seek a reduction in the future. For further information, please talk to your assessor or go to www.cattco.org/real\_property. Please note that the period for filing complaints

on the above assessment has passed. Value Tax Purpose Exemption Value Tax Purpose Full Value Estimate Exemption Full Value Estimate Aged C/t/s 24,194 COUNTY 24,194 Aged C/t/s 24.194 TOWN 24,194

1,352 CO/TOWN/SCH 1,352 Silo T/c/s

eligible for a Sr. Citizen exemption. You must apply by 3/1. For more information, call your assessor at 716/307-3959

PROPERTY TAX Taxing Purpose	ŒS	Total Tax Levy	% Change From <u>Prior Year</u>	Taxable Assessed Value or Units	Rates per \$1000 or per Unit	Tax Amount
County Tax - 2017		54,596,538	2.2	56,454.00	12.855235	725.73
Town Tax - 2017		609,801	10.4	56,454.00	5.099040	287.86
Fire	TOTAL	55,000	1.0	82,000.00	1.249200	102.43
If 65 or over, and this is your primary residence, you may be						

Property description(s): 56/64 04 07

PENALTY SCHEDULE	Penaity/Interest	<u>Amount</u>	Total Due	
Due By: 01/31/2017	0.00	1,116.02	1,116.02	
02/28/2017	11.16	1,116.02	1,127.18	
03/31/2017	22.32	1,116.02	1,138.34	

TOTAL TAXES DUE

\$1,116.02

Apply For Third Party Notification By: 11/01/2017

CHECK BOX [ ] AND RETURN ENTIRE BILL FOR RECEIPT

Bill No. 000315 2017 TOWN & COUNTY TAXES 046000 36.003-2-4.1 RECEIVER'S STUB Mansfield Town of: Pay By: 01/31/2017 **Bank Code** 0.00 1.116.02 1.116.02 School: Catt-LV Central 02/28/2017 11.16 1,116.02 1,127.18 Property Address: TOTAL TAXES DUE 7829 Jersey Hollow Rd 03/31/2017 22.32 1,116.02 1,138.34 \$1,116.02

Geise Roy 7829 Jersey Hollow Rd Little Valley, NY 14755



\* For Fiscal Year 01/01/2017 to 12/31/2017

\* Warrant Date 01/01/2017

Bill No. Sequence No. Page No.

000316 289

1 of 1

SWIS S/B/L ADDRESS & LEGAL DESCRIPTION & CK DIGIT

46.003-1-43.8

Mansfield

MAKE CHECKS PAYABLE TO: Betty Jane Horning, Collector Town of Mansfield 7691 Toad Hollow Rd Little Valley, NY 14755

716-938-9360 716-257-9288

TO PAY IN PERSON Monday 9:30AM-3:30PM Thursday 5PM-8PM Saturday 9AM-1PM At Mansfield Town Hall 7691 Toad Hollow Rd

Ellicottville Cent School: NYS Tax & Finance School District Code:

6619 Woodard Rd

210 - 1 Family Res Roll Sect. 1 Parcel Acreage: 6.10

Account No.

**Estimated State Aid:** 

**Bank Code** 

046000

Address:

Town of:

CNTY 21,300,484

TOWN 143,891

PROPERTY TAXPAYER'S BILL OF RIGHTS The Total Assessed Value of this property is:

Gerlach Robert

476 Losson Rd

Cheektowaga, NY 14227

93,900 The Uniform Percentage of Value used to establish assessments in your municipality was: 100.00 The assessor estimates the Full Market Value of this property as of July 1, 2015 was: 93,900

If you feel your assessment is too high, you have the right to seek a reduction in the future. For further information, please talk to your assessor or go to www.cattco.org/real\_property. Please note that the period for filing complaints on the above assessment has passed.

For more information, call your assessor at 716/307-3959

Value Tax Purpose Full Value Estimate Value Exemption Exemption Tax Purpose Full Value Estimate

PROPERTY TAXES Taxing Purpose	Total Tax Levy	% Change From Prior Year	Taxable Assessed Value or Units	Rates per \$1000 or per Unit	Tax Amount
Tuning Turpose	Total Tax Devy	THOI TOUT		or per cine	Tun Timount
County Tax - 2017	54,596,538	2.2	93,900.00	12.855235	1,207.11
Town Tax - 2017	609,801	10.4	93,900.00	5.099040	478.80
Evil Fire Protection TOTA	L 24,291	0.0	93,900.00	.525293	49.33
If 65 or over, and this is your primary residence, you may be					
eligible for a Sr. Citizen exem	ption. You must apply by 3/1.				

Property description(s): 19 04 07

Ff 1100.00

PENALTY SCHEDULE Penalty/Interest Amount **Total Due** Due By: 01/31/2017 0.00 1.735.24 1,735.24 02/28/2017 1,735.24 1,752.59 17.35 03/31/2017 34.70 1,735.24 1,769.94

TOTAL TAXES DUE \$1,735.24

Apply For Third Party Notification By: 11/01/2017

CHECK BOX [ ] AND RETURN ENTIRE BILL FOR RECEIPT

2017 TOWN & COUNTY TAXES RECEIVER'S STUB

Bill No. 046000 46.003-1-43.8

000316

\$1,735.24

School: Property Address:

Town of:

Mansfield Ellicottville Cent 6619 Woodard Rd

Pay By: 01/31/2017 02/28/2017

03/31/2017

0.00 1.735.24 17.35 1,735.24 34.70 1,735.24

1.735.24 1,752.59 1,769.94

**Bank Code** TOTAL TAXES DUE

Gerlach Robert 476 Losson Rd

Cheektowaga, NY 14227



\* For Fiscal Year 01/01/2017 to 12/31/2017

\* Warrant Date 01/01/2017

Bill No. Sequence No.

000317 290

Page No.

1 of 1

# MAKE CHECKS PAYABLE TO:

Betty Jane Horning, Collector Town of Mansfield 7691 Toad Hollow Rd Little Valley, NY 14755 716-938-9360 716-257-9288

### TO PAY IN PERSON

Monday 9:30AM-3:30PM Thursday 5PM-8PM Saturday 9AM-1PM At Mansfield Town Hall 7691 Toad Hollow Rd

Germanow Ellicottville Prop. 38 Chelsea Park Pittsford, NY 14534

# SWIS S/B/L ADDRESS & LEGAL DESCRIPTION & CK DIGIT

55.001-2-3 046000

Address: 7145 Nys Rte 242

Town of: Mansfield Ellicottville Cent School:

NYS Tax & Finance School District Code:

272,900

100.00

272,900

210 - 1 Family Res Roll Sect. 1

Parcel Acreage: 9.15 Account No. 0178

**Estimated State Aid:** 

**Bank Code** 

CNTY 21,300,484

TOWN 143,891

## PROPERTY TAXPAYER'S BILL OF RIGHTS

The Total Assessed Value of this property is:

The Uniform Percentage of Value used to establish assessments in your municipality was: The assessor estimates the Full Market Value of this property as of July 1, 2015 was:

If you feel your assessment is too high, you have the right to seek a reduction in the future. For further information, please talk to your assessor or go to www.cattco.org/real\_property. Please note that the period for filing complaints

on the above assessment has passed.

For more information, call your assessor at 716/307-3959

<b>Exemption</b>	<u>Value</u>	Tax Purpose	Full Value Estimate	<b>Exemption</b>	Value	Tax Purpose	Full Value Estimate
------------------	--------------	-------------	---------------------	------------------	-------	-------------	---------------------

PROPERTY TAXES Taxing Purpose		Total Tax Levy	% Change From Prior Year	<b>Taxable Assessed Value or Units</b>	Rates per \$1000 or per Unit	Tax Amount
Turing Turpose		Total Tax Bery	11101 1011		or per cine	Tux Hinount
County Tax - 2017		54,596,538	2.2	272,900.00	12.855235	3,508.19
Town Tax - 2017		609,801	10.4	272,900.00	5.099040	1,391.53
Evil Fire Protection	TOTAL	24,291	0.0	272,900.00	.525293	143.35
If 65 or over, and this is your primary residence, you may be eligible for a Sr. Citizen exemption. You must apply by 3/1.						

Property description(s): 02 04 07

PENALTY SCHEDULE	renaity/interest	Amount	10tai Due
Due By: 01/31/2017	0.00	5,043.07	5,043.07
02/28/2017	50.43	5,043.07	5,093.50
03/31/2017	100.86	5,043.07	5,143.93

TOTAL TAXES DUE

\$5,043.07

Apply For Third Party Notification By: 11/01/2017

## CHECK BOX [ ] AND RETURN ENTIRE BILL FOR RECEIPT

Mansfield Town of: School: Ellicottville Cent Property Address: 7145 Nys Rte 242

RECEIVER'S STUB Pay By: 01/31/2017 02/28/2017 03/31/2017

2017 TOWN & COUNTY TAXES

0.00

50.43

100.86

5.043.07 5,043.07 5,043.07 5.043.07 5,093.50 5,143.93

Bill No. 000317 046000 55.001-2-3

**Bank Code** 

TOTAL TAXES DUE

\$5,043.07

Germanow Ellicottville Prop.

38 Chelsea Park Pittsford, NY 14534



\* For Fiscal Year 01/01/2017 to 12/31/2017

\* Warrant Date 01/01/2017

Bill No. Sequence No.

000318 291

Page No.

1 of 1

#### MAKE CHECKS PAYABLE TO: TO PAY IN PERSON

Betty Jane Horning, Collector Town of Mansfield 7691 Toad Hollow Rd Little Valley, NY 14755 716-938-9360 716-257-9288

Monday 9:30AM-3:30PM Thursday 5PM-8PM Saturday 9AM-1PM At Mansfield Town Hall 7691 Toad Hollow Rd

Germanow Ellicottville Prop. 38 Chelsea Park Pittsburg, NY 14534

SWIS S/B/L ADDRESS & LEGAL DESCRIPTION & CK DIGIT

55.001-2-30 046000

Address: Nys Rte 242 (Off)

Town of: Mansfield Ellicottville Cent School:

NYS Tax & Finance School District Code:

40,600

100.00

40,600

321 - Abandoned ag Roll Sect. 1

Parcel Acreage: Account No.

13.39

**Bank Code** 

**Estimated State Aid:** 

CNTY 21,300,484

TOWN 143,891

PROPERTY TAXPAYER'S BILL OF RIGHTS

The Total Assessed Value of this property is:

The Uniform Percentage of Value used to establish assessments in your municipality was: The assessor estimates the Full Market Value of this property as of July 1, 2015 was:

If you feel your assessment is too high, you have the right to seek a reduction in the future. For further information, please talk to your assessor or go to www.cattco.org/real\_property. Please note that the period for filing complaints

on the above assessment has passed.

For more information, call your assessor at 716/307-3959

Value Tax Purpose Full Value Estimate Value Exemption Exemption Tax Purpose Full Value Estimate

PROPERTY TAXES Taxing Purpose		Total Tax Levy	% Change From <u>Prior Year</u>	Taxable Assessed Value or Units	Rates per \$1000 or per Unit	Tax Amount
County Tax - 2017		54,596,538	2.2	40,600.00	12.855235	521.92
Town Tax - 2017		609,801	10.4	40,600.00	5.099040	207.02
<b>Evil Fire Protection</b>	TOTAL	24,291	0.0	40,600.00	.525293	21.33
If 65 or over, and this is your primary residence, you may be						
eligible for a Sr. Citizen exemption. You must apply by 3/1.						

Property description(s): 02 04 07

Penalty/Interest	<u>Amount</u>	Total Due
0.00	750.27	750.27
7.50	750.27	757.77
15.01	750.27	765.28
	<b>0.00</b> 7.50	<b>0.00 750.27</b> 7.50 750.27

TOTAL TAXES DUE

\$750.27

Apply For Third Party Notification By: 11/01/2017

# CHECK BOX [ ] AND RETURN ENTIRE BILL FOR RECEIPT

Bill No. 000318 2017 TOWN & COUNTY TAXES 046000 55.001-2-30 RECEIVER'S STUB Mansfield Town of: Pay By: 01/31/2017 **Bank Code** 0.00 750.27 750.27 School: Ellicottville Cent 02/28/2017 7.50 750.27 757.77 Property Address: TOTAL TAXES DUE Nys Rte 242 (Off) 03/31/2017 15.01 750.27 765.28 \$750.27

Germanow Ellicottville Prop. 38 Chelsea Park

Pittsburg, NY 14534



\* For Fiscal Year 01/01/2017 to 12/31/2017

\* Warrant Date 01/01/2017

Bill No. Sequence No.

000319 292

Page No. 1 of 1

# MAKE CHECKS PAYABLE TO:

Betty Jane Horning, Collector Town of Mansfield 7691 Toad Hollow Rd Little Valley, NY 14755 716-938-9360 716-257-9288

### TO PAY IN PERSON

Monday 9:30AM-3:30PM Thursday 5PM-8PM Saturday 9AM-1PM At Mansfield Town Hall 7691 Toad Hollow Rd

SWIS S/B/L ADDRESS & LEGAL DESCRIPTION & CK DIGIT

45.003-1-25.7 046000 Address: 6918 West Hill Rd Town of: Mansfield

Catt-LV Central School: NYS Tax & Finance School District Code:

> 112 - Dairy farm Roll Sect. 1 Parcel Acreage: 71.45

Account No. 1186

**Bank Code** 

CNTY 21,300,484 **Estimated State Aid:** 88,100

TOWN 143,891

PROPERTY TAXPAYER'S BILL OF RIGHTS The Total Assessed Value of this property is:

For more information, call your assessor at 716/307-3959

Gerwitz Christopher

Little Valley, NY 14755

Gerwitz Stephen 6918 West Hill Rd

The Uniform Percentage of Value used to establish assessments in your municipality was: 100.00 The assessor estimates the Full Market Value of this property as of July 1, 2015 was: 88,100

If you feel your assessment is too high, you have the right to seek a reduction in the future. For further information, please talk to your assessor or go to www.cattco.org/real\_property. Please note that the period for filing complaints on the above assessment has passed.

Value Tax Purpose Full Value Estimate Value Exemption Exemption Tax Purpose Full Value Estimate

PROPERTY TAXES Taxing Purpose	Total Tax Levy	% Change From <u>Prior Year</u>	<b>Taxable Assessed Value or Units</b>	Rates per \$1000 or per Unit	Tax Amount
County Tax - 2017	54,596,538	2.2	88,100.00	12.855235	1,132.55
Town Tax - 2017	609,801	10.4	88,100.00	5.099040	449.23
School Relevy					1,405.23
L.v. Fire Protection TOTAL	21,500	0.0	88,100.00	.696210	61.34
If 65 or over, and this is your pri	mary residence, you may be				
eligible for a Sr. Citizen exempti	on. You must apply by 3/1.				

PENALTY SCHEDULE	Penalty/Interest	Amount	<b>Total Due</b>	TOTAL TAVECDUE
Due By: 01/31/2017	0.00	3,048.35	3,048.35	TOTAL TAXES DUE
02/28/2017	30.48	3,048.35	3,078.83	
03/31/2017	60.97	3,048.35	3,109.32	

\$3,048.35

Apply For Third Party Notification By: 11/01/2017

## CHECK BOX [ ] AND RETURN ENTIRE BILL FOR RECEIPT

Bill No. 000319 2017 TOWN & COUNTY TAXES 046000 45.003-1-25.7 RECEIVER'S STUB Mansfield Town of: Pay By: 01/31/2017 **Bank Code** 0.00 3.048.35 3.048.35 School: Catt-LV Central 02/28/2017 30.48 3,048.35 3,078.83 Property Address: 6918 West Hill Rd TOTAL TAXES DUE 03/31/2017 60.97 3,048.35 3,109.32 \$3,048.35

Gerwitz Christopher Gerwitz Stephen 6918 West Hill Rd Little Valley, NY 14755



\* For Fiscal Year 01/01/2017 to 12/31/2017

\* Warrant Date 01/01/2017

Bill No. Sequence No.

000320 293

Page No. 1 of 1

# MAKE CHECKS PAYABLE TO:

Betty Jane Horning, Collector Town of Mansfield 7691 Toad Hollow Rd Little Valley, NY 14755 716-938-9360 716-257-9288

### TO PAY IN PERSON

Monday 9:30AM-3:30PM Thursday 5PM-8PM Saturday 9AM-1PM At Mansfield Town Hall 7691 Toad Hollow Rd

# SWIS S/B/L ADDRESS & LEGAL DESCRIPTION & CK DIGIT

45.003-1-25.1 046000 Address: 6800 W Hill Rd Town of: Mansfield Catt-LV Central School:

NYS Tax & Finance School District Code:

270 - Mfg housing Roll Sect. 1 9.55

Parcel Acreage: Account No.

**Bank Code** 

CNTY 21,300,484 **Estimated State Aid:** 24,600

TOWN 143,891

PROPERTY TAXPAYER'S BILL OF RIGHTS

Gerwitz Douglas O

6800 West Hill Road Little Valley, NY 14755

The Total Assessed Value of this property is:

The Uniform Percentage of Value used to establish assessments in your municipality was: 100.00 The assessor estimates the Full Market Value of this property as of July 1, 2015 was: 24,600

If you feel your assessment is too high, you have the right to seek a reduction in the future. For further information, please talk to your assessor or go to www.cattco.org/real\_property. Please note that the period for filing complaints

on the above assessment has passed.

Value Tax Purpose Full Value Estimate Value Exemption Exemption Tax Purpose Full Value Estimate

PROPERTY TAXES		% Change From	Taxable Assessed Value or Units	Rates per \$1000	
Taxing Purpose	Total Tax Levy	Prior Year		or per Unit	Tax Amount
County Tax - 2017	54,596,538	2.2	24,600.00	12.855235	316.24
Town Tax - 2017	609,801	10.4	24,600.00	5.099040	125.44
L.v. Fire Protection TOTAL	21,500	0.0	24,600.00	.696210	17.13
If 65 or over, and this is your pr	rimary residence, you may be				
eligible for a Sr. Citizen exemption. You must apply by 3/1.					
For more information, call your	assessor at 716/307-3959				

Property description(s): 60/67/68 04 07 Ff 2450.00 PENALTY SCHEDULE Penalty/Interest Amount **Total Due** Due By: 01/31/2017 0.00 458.81 458.81 02/28/2017 458.81 463.40 4.59 03/31/2017 9.18 458.81 467.99

TOTAL TAXES DUE

\$458.81

Apply For Third Party Notification By: 11/01/2017

# CHECK BOX [ ] AND RETURN ENTIRE BILL FOR RECEIPT

Bill No. 000320 2017 TOWN & COUNTY TAXES 046000 45.003-1-25.1 RECEIVER'S STUB Mansfield Town of: Pay By: 01/31/2017 **Bank Code** 0.00 458.81 458.81 School: Catt-LV Central 02/28/2017 4.59 458.81 463.40 Property Address: 6800 W Hill Rd TOTAL TAXES DUE 467.99 03/31/2017 9.18 458.81 \$458.81

Gerwitz Douglas O 6800 West Hill Road Little Valley, NY 14755



\* For Fiscal Year 01/01/2017 to 12/31/2017

\* Warrant Date 01/01/2017

Bill No. Sequence No.

000321

Page No.

294 1 of 1

# MAKE CHECKS PAYABLE TO:

Betty Jane Horning, Collector Town of Mansfield 7691 Toad Hollow Rd Little Valley, NY 14755 716-938-9360 716-257-9288

### TO PAY IN PERSON

Monday 9:30AM-3:30PM Thursday 5PM-8PM Saturday 9AM-1PM At Mansfield Town Hall 7691 Toad Hollow Rd

Gilbert H Clark Farm Inc

PO Box 365

Ellicottville, NY 14731

# SWIS S/B/L ADDRESS & LEGAL DESCRIPTION & CK DIGIT

46.003-1-29.1 046000

Address: 6558 Hencoop Hollow Rd

Town of: Mansfield Ellicottville Cent School:

NYS Tax & Finance School District Code:

259,000

100.00

259,000

114 - Sheep farm Roll Sect. 1

Parcel Acreage: 236.10

Account No. 0086

**Bank Code** 

CNTY 21,300,484 **Estimated State Aid:** 

TOWN 143,891

# PROPERTY TAXPAYER'S BILL OF RIGHTS

The Total Assessed Value of this property is:

The Uniform Percentage of Value used to establish assessments in your municipality was: The assessor estimates the Full Market Value of this property as of July 1, 2015 was:

If you feel your assessment is too high, you have the right to seek a reduction in the future. For further information, please talk to your assessor or go to www.cattco.org/real\_property. Please note that the period for filing complaints

on the above assessment has passed.

Value Tax Purpose Full Value Estimate Value Exemption Exemption Tax Purpose Full Value Estimate Ag Dist 24,606 CO/TOWN/SCH 24,606

PROPERTY TAXES Taxing Purpose	Total Tax Levy	% Change From Prior Year	<b>Taxable Assessed Value or Units</b>	Rates per \$1000 or per Unit	Tax Amount
County Tax - 2017	54.596.538	2.2	234.394.00	12.855235	3,013.19
County Tax - 2017	34,390,336	2.2	234,394.00	12.633233	3,013.19
Town Tax - 2017	609,801	10.4	234,394.00	5.099040	1,195.18
Evil Fire Protection TOTAL	24,291	0.0	259,000.00	.525293	136.05
If 65 or over, and this is your prima	ry residence, you may be				
eligible for a Sr. Citizen exemption.	You must apply by 3/1.				

MAY BE SUBJECT TO PAYMENT UNDER AG DIST LAW UNTIL 2020

For more information, call your assessor at 716/307-3959

Property description(s): 11 04 07

Penalty/Interest	<u>Amount</u>	Total Due
0.00	4,344.42	4,344.42
43.44	4,344.42	4,387.86
86.89	4,344.42	4,431.31
	<b>0.00</b> 43.44	0.00     4,344.42       43.44     4,344.42

TOTAL TAXES DUE

\$4,344.42

Apply For Third Party Notification By: 11/01/2017

## CHECK BOX [ ] AND RETURN ENTIRE BILL FOR RECEIPT

2017 TOWN & COUNTY TAXES RECEIVER'S STUB

Pay By: 01/31/2017 0.00 4.344.42 4,344,42 02/28/2017 43.44 4,344.42 4,387.86 4,344.42 03/31/2017 86.89 4,431.31

TOTAL TAXES DUE

046000 46.003-1-29.1

Bill No.

**Bank Code** 

\$4,344.42

000321

Gilbert H Clark Farm Inc PO Box 365 Ellicottville, NY 14731

Town of:

School:

Property Address:

Mansfield

Ellicottville Cent

6558 Hencoop Hollow Rd



\* For Fiscal Year 01/01/2017 to 12/31/2017

\* Warrant Date 01/01/2017

Bill No. Sequence No. Page No. 000322 295

295 1 of 1

## MAKE CHECKS PAYABLE TO:

Betty Jane Horning, Collector Town of Mansfield 7691 Toad Hollow Rd Little Valley, NY 14755 716-938-9360 716-257-9288

### TO PAY IN PERSON

Monday 9:30AM-3:30PM Thursday 5PM-8PM Saturday 9AM-1PM At Mansfield Town Hall 7691 Toad Hollow Rd SWIS S/B/L ADDRESS & LEGAL DESCRIPTION & CK DIGIT

**046000 36.004-1-6.2 Address:** 7984 Reed Hill Rd **Town of:** Mansfield

**Town of:** Mansfield **School:** Ellicottville Cent

**NYS Tax & Finance School District Code:** 

210 - 1 Family Res Roll Sect. 1
Parcel Acreage: 1.13

36,500

100.00

36,500

Account No. 0997

Bank Code

**Estimated State Aid:** 

CNTY 21,300,484

TOWN 143,891

PROPERTY TAXPAYER'S BILL OF RIGHTS

Gilbert John

7984 Reed Hill Rd Little Valley, NY 14755

The Total Assessed Value of this property is:

For more information, call your assessor at 716/307-3959

The Uniform Percentage of Value used to establish assessments in your municipality was:

The assessor estimates the Full Market Value of this property as of July 1, 2015 was:

If you feel your assessment is too high, you have the right to seek a reduction in the future. For further information, please talk to your assessor or go to www.cattco.org/real\_property. Please note that the period for filing complaints on the above assessment has passed.

**Exemption** Value Tax Purpose Full Value Estimate **Exemption** Value Tax Purpose Full Value Estimate

PROPERTY TAX	E <u>S</u>		% Change From	Taxable Assessed Value or Units	Rates per \$1000	
Taxing Purpose		Total Tax Levy	Prior Year		or per Unit	Tax Amount
County Tax - 2017		54,596,538	2.2	36,500.00	12.855235	469.22
Town Tax - 2017		609,801	10.4	36,500.00	5.099040	186.11
School Relevy						337.04
Fire	TOTAL	55,000	1.0	36,500.00	1.249200	45.60
If 65 or over, and th	is is your prima	ry residence, you may be				
eligible for a Sr. Citizen exemption. You must apply by 3/1.						

Property description(s): 40 04 07

1,037.97
1,048.35
1,058.73

TOTAL TAXES DUE

\$1,037.97

Apply For Third Party Notification By: 11/01/2017

Taxes paid by \_\_\_\_\_CA CH

# CHECK BOX [ ] AND RETURN ENTIRE BILL FOR RECEIPT

Bill No. 000322 2017 TOWN & COUNTY TAXES 046000 36.004-1-6.2 RECEIVER'S STUB Mansfield Town of: Pay By: 01/31/2017 **Bank Code** 0.00 1.037.97 1.037.97 School: Ellicottville Cent 02/28/2017 10.38 1,037.97 1,048.35 Property Address: 7984 Reed Hill Rd TOTAL TAXES DUE 03/31/2017 20.76 1,037.97 1,058.73 \$1,037.97

Gilbert John 7984 Reed Hill Rd Little Valley, NY 14755



\* For Fiscal Year 01/01/2017 to 12/31/2017

\* Warrant Date 01/01/2017

Bill No. Sequence No.

000323 296

Page No.

1 of 1

# MAKE CHECKS PAYABLE TO:

Betty Jane Horning, Collector Town of Mansfield 7691 Toad Hollow Rd Little Valley, NY 14755 716-938-9360 716-257-9288

### TO PAY IN PERSON

Monday 9:30AM-3:30PM Thursday 5PM-8PM Saturday 9AM-1PM At Mansfield Town Hall 7691 Toad Hollow Rd

Gill James H **Dubey Gerlind** PO Box 347

Ellicottville, NY 14731

# SWIS S/B/L ADDRESS & LEGAL DESCRIPTION & CK DIGIT

55.001-1-16.21 046000

Address: 12 Dublin Meadows Rd

Town of: Mansfield Ellicottville Cent School:

NYS Tax & Finance School District Code:

210 - 1 Family Res Roll Sect. 1

Parcel Acreage: 2.04

Account No.

**Bank Code** 

CNTY 21,300,484 **Estimated State Aid:** 190,000

TOWN 143,891

PROPERTY TAXPAYER'S BILL OF RIGHTS The Total Assessed Value of this property is:

For more information, call your assessor at 716/307-3959

The Uniform Percentage of Value used to establish assessments in your municipality was: 100.00 The assessor estimates the Full Market Value of this property as of July 1, 2015 was: 190,000

If you feel your assessment is too high, you have the right to seek a reduction in the future. For further information, please talk to your assessor or go to www.cattco.org/real\_property. Please note that the period for filing complaints on the above assessment has passed.

Value Tax Purpose Full Value Estimate Value Exemption Exemption Tax Purpose Full Value Estimate

PROPERTY TAXES <u>Taxing Purpose</u>	Total Tax Levy	% Change From <u>Prior Year</u>	<b>Taxable Assessed Value or Units</b>	Rates per \$1000 or per Unit	Tax Amount
County Tax - 2017	54,596,538	2.2	190,000.00	12.855235	2,442.49
Town Tax - 2017	609,801	10.4	190,000.00	5.099040	968.82
L.v. Fire Protection TOTAL	21,500	0.0	190,000.00	.696210	132.28
If 65 or over, and this is your prima	ry residence, you may be				
eligible for a Sr. Citizen exemption.	You must apply by 3/1.				

Property description(s): 17 04 07

Penaity/Interest	Amount	<u> 1 otai Due</u>
0.00	3,543.59	3,543.59
35.44	3,543.59	3,579.03
70.87	3,543.59	3,614.46
	<b>0.00</b> 35.44	0.00     3,543.59       35.44     3,543.59

TOTAL TAXES DUE

\$3,543.59

Apply For Third Party Notification By: 11/01/2017

## CHECK BOX [ ] AND RETURN ENTIRE BILL FOR RECEIPT

Bill No. 000323 2017 TOWN & COUNTY TAXES 046000 55.001-1-16.21 RECEIVER'S STUB Mansfield Town of: Pay By: 01/31/2017 **Bank Code** 0.00 3.543.59 3,543.59 School: Ellicottville Cent 02/28/2017 35.44 3,543.59 3,579.03 Property Address: 12 Dublin Meadows Rd TOTAL TAXES DUE 70.87 03/31/2017 3,543.59 3,614.46 \$3,543.59

Gill James H **Dubey Gerlind** PO Box 347 Ellicottville, NY 14731



\* For Fiscal Year 01/01/2017 to 12/31/2017

\* Warrant Date 01/01/2017

Bill No. Sequence No. Page No.

000324

297 1 of 1

# MAKE CHECKS PAYABLE TO:

Betty Jane Horning, Collector Town of Mansfield 7691 Toad Hollow Rd Little Valley, NY 14755 716-938-9360 716-257-9288

### TO PAY IN PERSON

Monday 9:30AM-3:30PM Thursday 5PM-8PM Saturday 9AM-1PM At Mansfield Town Hall 7691 Toad Hollow Rd

Gilman Alesia Gilman Dennis 8987 New Albion Rd Little Valley, NY 14755

# SWIS S/B/L ADDRESS & LEGAL DESCRIPTION & CK DIGIT

54.001-3-22 046000

Address: 8987 New Albion-Lv Rd

Town of: Mansfield Catt-LV Central School:

NYS Tax & Finance School District Code:

105,000

100.00

105,000

210 - 1 Family Res Roll Sect. 1

1.34

Parcel Acreage:

Account No.

**Estimated State Aid:** 

**Bank Code** 

CNTY 21,300,484

TOWN 143,891

## PROPERTY TAXPAYER'S BILL OF RIGHTS

The Total Assessed Value of this property is:

For more information, call your assessor at 716/307-3959

The Uniform Percentage of Value used to establish assessments in your municipality was:

The assessor estimates the Full Market Value of this property as of July 1, 2015 was:

If you feel your assessment is too high, you have the right to seek a reduction in the future. For further information, please talk to your assessor or go to www.cattco.org/real\_property. Please note that the period for filing complaints on the above assessment has passed.

Value Tax Purpose Full Value Estimate Value Exemption Exemption Tax Purpose Full Value Estimate

PROPERTY TAXES		% Change From	Taxable Assessed Value or Units	Rates per \$1000	
Taxing Purpose	Total Tax Levy	Prior Year	Tunuse Tablessed Value of Chills	or per Unit	Tax Amount
County Tax - 2017	54,596,538	2.2	105,000.00	12.855235	1,349.80
Town Tax - 2017	609,801	10.4	105,000.00	5.099040	535.40
L.v. Fire Protection TOTAL	21,500	0.0	105,000.00	.696210	73.10
If 65 or over, and this is your prir	nary residence, you may be				
eligible for a Sr. Citizen exemption	on. You must apply by 3/1.				

Property description(s): 65 04 07

PENALTY SCHEDULE	Penaity/Interest	<u>Amount</u>	<u> 1 otal Due</u>
Due By: 01/31/2017	0.00	1,958.30	1,958.30
02/28/2017	19.58	1,958.30	1,977.88
03/31/2017	39.17	1,958.30	1,997.47

TOTAL TAXES DUE

\$1,958.30

Apply For Third Party Notification By: 11/01/2017

Catt-LV Central

8987 New Albion-Lv Rd

## CHECK BOX [ ] AND RETURN ENTIRE BILL FOR RECEIPT

2017 TOWN & COUNTY TAXES RECEIVER'S STUB Mansfield Town of:

Pay By: 01/31/2017 0.00 1.958.30 02/28/2017

03/31/2017

1.958.30 19.58 1,958.30 1,977.88 39.17 1,958.30 1,997.47

Bill No. 000324 046000 54.001-3-22

**Bank Code** 

TOTAL TAXES DUE

\$1,958.30

Gilman Alesia Gilman Dennis 8987 New Albion Rd Little Valley, NY 14755

School:

Property Address:



\* For Fiscal Year 01/01/2017 to 12/31/2017

\* Warrant Date 01/01/2017

Bill No. Sequence No. Page No. 000325 298

298 1 of 1

## MAKE CHECKS PAYABLE TO:

Betty Jane Horning, Collector Town of Mansfield 7691 Toad Hollow Rd Little Valley, NY 14755 716-938-9360 716-257-9288

### TO PAY IN PERSON

Monday 9:30AM-3:30PM Thursday 5PM-8PM Saturday 9AM-1PM At Mansfield Town Hall 7691 Toad Hollow Rd

# SWIS S/B/L ADDRESS & LEGAL DESCRIPTION & CK DIGIT

04600045.002-1-40.3Address:Kidney RdTown of:MansfieldSchool:Catt-LV Central

NYS Tax & Finance School District Code:

321 - Abandoned ag Roll Sect. 1

Parcel Acreage: 35.40 Account No. 0963

Bank Code

**Estimated State Aid:** CNTY 21,300,484

29,200

TOWN 143,891

Little Valley, NY 14755

PROPERTY TAXPAYER'S BILL OF RIGHTS
The Total Assessed Value of this property is:

Gilman Dennis

Gilman Alesia 8987 New Albion Rd

The **Uniform Percentage of Value** used to establish assessments in your municipality was: 100.00
The assessor estimates the **Full Market Value** of this property **as of July 1, 2015 was:** 29,200

If you feel your assessment is too high, you have the right to seek a reduction in the future. For further information, please talk to your assessor or go to www.cattco.org/real\_property. Please note that the period for filing complaints

on the above assessment has passed.

<u>Exemption</u> <u>Value Tax Purpose</u> <u>Full Value Estimate</u> <u>Exemption</u> <u>Value Tax Purpose</u> <u>Full Value Estimate</u>

PROPERTY TAXE	<u>'S</u>		% Change From	Taxable Assessed Value or Units	Rates per \$1000	
Taxing Purpose		Total Tax Levy	Prior Year		or per Unit	Tax Amount
County Tax - 2017		54,596,538	2.2	29,200.00	12.855235	375.37
Town Tax - 2017		609,801	10.4	29,200.00	5.099040	148.89
Fire	TOTAL	55,000	1.0	29,200.00	1.249200	36.48
If 65 or over, and this is your primary residence, you may be						
eligible for a Sr. Citizen exemption. You must apply by 3/1.						
For more information	n, call your asso	essor at 716/307-3959				

Property description(s): 45 04 07

Ff 975.0

PENALTY SCHEDULE	Penalty/Interest	<u>Amount</u>	Total Due
Due By: 01/31/2017	0.00	560.74	560.74
02/28/2017	5.61	560.74	566.35
03/31/2017	11.21	560.74	571.95

TOTAL TAXES DUE

\$560.74

Apply For Third Party Notification By: 11/01/2017

Taxes paid by \_\_\_\_\_CA CH

# CHECK BOX [ ] AND RETURN ENTIRE BILL FOR RECEIPT

Bill No. 000325 2017 TOWN & COUNTY TAXES 046000 45.002-1-40.3 RECEIVER'S STUB Mansfield Town of: Pay By: 01/31/2017 **Bank Code** 0.00 560.74 560.74 School: Catt-LV Central 02/28/2017 5.61 560.74 566.35 Property Address: TOTAL TAXES DUE Kidney Rd 03/31/2017 11.21 560.74 571.95 \$560.74

Gilman Dennis Gilman Alesia 8987 New Albion Rd Little Valley, NY 14755



\* For Fiscal Year 01/01/2017 to 12/31/2017

\* Warrant Date 01/01/2017

Bill No. Sequence No.

000326 299

Page No. 1 of 1

# MAKE CHECKS PAYABLE TO:

Betty Jane Horning, Collector Town of Mansfield 7691 Toad Hollow Rd Little Valley, NY 14755 716-938-9360 716-257-9288

### TO PAY IN PERSON

Monday 9:30AM-3:30PM Thursday 5PM-8PM Saturday 9AM-1PM At Mansfield Town Hall 7691 Toad Hollow Rd

Giotis Margarita 66 N Woodside Ln Williamsville, NY 14221

# SWIS S/B/L ADDRESS & LEGAL DESCRIPTION & CK DIGIT

55.001-1-10.17 046000 Address: Nys Rte 242 Town of: Mansfield Ellicottville Cent School:

NYS Tax & Finance School District Code:

28,000

314 - Rural vac<10 Roll Sect. 1

7.10

Parcel Acreage: Account No.

**Bank Code** 

**Estimated State Aid:** 

CNTY 21,300,484

TOWN 143,891

PROPERTY TAXPAYER'S BILL OF RIGHTS

The Total Assessed Value of this property is:

For more information, call your assessor at 716/307-3959

The Uniform Percentage of Value used to establish assessments in your municipality was: 100.00 The assessor estimates the Full Market Value of this property as of July 1, 2015 was: 28,000

If you feel your assessment is too high, you have the right to seek a reduction in the future. For further information, please talk to your assessor or go to www.cattco.org/real\_property. Please note that the period for filing complaints on the above assessment has passed.

Value Tax Purpose Full Value Estimate Value Exemption Exemption Tax Purpose Full Value Estimate

PROPERTY TAXES			% Change From	Taxable Assessed Value or Units	Rates per \$1000	
Taxing Purpose		Total Tax Levy	Prior Year	Tunus Tabbesseu Vuide 62 Cinus	or per Unit	Tax Amount
County Tax - 2017		54,596,538	2.2	28,000.00	12.855235	359.95
Town Tax - 2017		609,801	10.4	28,000.00	5.099040	142.77
L.v. Fire Protection	TOTAL	21,500	0.0	28,000.00	.696210	19.49
If 65 or over, and this	is your prima	ry residence, you may be				
eligible for a Sr. Citize	en exemption.	You must apply by 3/1.				

Property description(s): 09/10 04 07

PENALTY SCHEDULE	renaity/interest	Amount	Total Due
Due By: 01/31/2017	0.00	522.21	522.21
02/28/2017	5.22	522.21	527.43
03/31/2017	10.44	522.21	532.65

TOTAL TAXES DUE

\$522.21

Apply For Third Party Notification By: 11/01/2017

## CHECK BOX [ ] AND RETURN ENTIRE BILL FOR RECEIPT

Bill No. 000326 2017 TOWN & COUNTY TAXES 046000 55.001-1-10.17 RECEIVER'S STUB Mansfield Town of: Pay By: 01/31/2017 **Bank Code** 0.00 522.21 522.21 School: Ellicottville Cent 02/28/2017 5.22 522.21 527.43 Property Address: TOTAL TAXES DUE Nys Rte 242 03/31/2017 10.44 522.21 532.65 \$522.21

Giotis Margarita 66 N Woodside Ln Williamsville, NY 14221



\* For Fiscal Year 01/01/2017 to 12/31/2017

MAKE CHECKS PAYABLE TO:

\* Warrant Date 01/01/2017

Bill No. Sequence No. Page No.

000327

300 1 of 1

### TO PAY IN PERSON

Betty Jane Horning, Collector Town of Mansfield 7691 Toad Hollow Rd Little Valley, NY 14755 716-938-9360 716-257-9288

Monday 9:30AM-3:30PM Thursday 5PM-8PM Saturday 9AM-1PM At Mansfield Town Hall 7691 Toad Hollow Rd

Giotis Margarita 66 N Woodside Ln Williamsville, NY 14221

# SWIS S/B/L ADDRESS & LEGAL DESCRIPTION & CK DIGIT

55.001-1-10.18 046000 Address: Nys Rte 242 Town of: Mansfield Ellicottville Cent School:

NYS Tax & Finance School District Code:

34,300

100.00

34,300

314 - Rural vac<10 Roll Sect. 1

Parcel Acreage: Account No.

**Bank Code** 

13.10

**Estimated State Aid:** 

CNTY 21,300,484

TOWN 143,891

PROPERTY TAXPAYER'S BILL OF RIGHTS

The Total Assessed Value of this property is:

For more information, call your assessor at 716/307-3959

The Uniform Percentage of Value used to establish assessments in your municipality was: The assessor estimates the Full Market Value of this property as of July 1, 2015 was:

If you feel your assessment is too high, you have the right to seek a reduction in the future. For further information, please talk to your assessor or go to www.cattco.org/real\_property. Please note that the period for filing complaints on the above assessment has passed.

Value Tax Purpose Full Value Estimate Value Exemption Exemption Tax Purpose Full Value Estimate

PROPERTY TAXES Taxing Purpose		Total Tax Levy	% Change From <u>Prior Year</u>	Taxable Assessed Value or Units	Rates per \$1000 or per Unit	Tax Amount
County Tax - 2017		54,596,538	2.2	34,300.00	12.855235	440.93
Town Tax - 2017		609,801	10.4	34,300.00	5.099040	174.90
L.v. Fire Protection	TOTAL	21,500	0.0	34,300.00	.696210	23.88
If 65 or over, and this is your primary residence, you may be						
eligible for a Sr. Citize	en exemption.	You must apply by 3/1.				

Property description(s): 09/10 04 07

Ff 240.00

PENALTY SCHEDULE	Penalty/Interest	<u>Amount</u>	Total Due
Due By: 01/31/2017	0.00	639.71	639.71
02/28/2017	6.40	639.71	646.11
03/31/2017	12.79	639.71	652.50

TOTAL TAXES DUE

\$639.71

000327

\$639.71

Apply For Third Party Notification By: 11/01/2017

12.79

652.50

## CHECK BOX [ ] AND RETURN ENTIRE BILL FOR RECEIPT

Bill No. 2017 TOWN & COUNTY TAXES 046000 55.001-1-10.18 RECEIVER'S STUB Mansfield Town of: Pay By: 01/31/2017 **Bank Code** 0.00 639.71 639.71 School: Ellicottville Cent 02/28/2017 6.40 639.71 646.11 Property Address: Nys Rte 242 TOTAL TAXES DUE

03/31/2017

Giotis Margarita 66 N Woodside Ln Williamsville, NY 14221



639.71

\* For Fiscal Year 01/01/2017 to 12/31/2017

\* Warrant Date 01/01/2017

Bill No. Sequence No. Page No.

# SWIS S/B/L ADDRESS & LEGAL DESCRIPTION & CK DIGIT

MAKE CHECKS PAYABLE TO: Betty Jane Horning, Collector Town of Mansfield 7691 Toad Hollow Rd Little Valley, NY 14755

716-938-9360 716-257-9288

TO PAY IN PERSON Monday 9:30AM-3:30PM Thursday 5PM-8PM Saturday 9AM-1PM At Mansfield Town Hall 7691 Toad Hollow Rd

Giotis Margarita 66 N Woodside Ln Buffalo, NY 14221-5953

55.001-2-29.5 046000 Address: 7134 Nys Rte 242 Town of: Mansfield Ellicottville Cent School:

NYS Tax & Finance School District Code:

210 - 1 Family Res Roll Sect. 1 5.10

Parcel Acreage: Account No.

**Bank Code** 

CNTY 21,300,484 **Estimated State Aid:** 289,900

TOWN 143,891

PROPERTY TAXPAYER'S BILL OF RIGHTS

The Total Assessed Value of this property is:

For more information, call your assessor at 716/307-3959

The Uniform Percentage of Value used to establish assessments in your municipality was: 100.00 The assessor estimates the Full Market Value of this property as of July 1, 2015 was: 289,900

If you feel your assessment is too high, you have the right to seek a reduction in the future. For further information, please talk to your assessor or go to www.cattco.org/real\_property. Please note that the period for filing complaints on the above assessment has passed.

Value Tax Purpose Full Value Estimate Value Exemption Exemption Tax Purpose Full Value Estimate

PROPERTY TAXES		% Change From	Taxable Assessed Value or Units	Rates per \$1000	
Taxing Purpose	Total Tax Levy	Prior Year		or per Unit	Tax Amount
County Tax - 2017	54,596,538	2.2	289,900.00	12.855235	3,726.73
Town Tax - 2017	609,801	10.4	289,900.00	5.099040	1,478.21
Evil Fire Protection TOT	TAL 24,291	0.0	289,900.00	.525293	152.28
If 65 or over, and this is you	ar primary residence, you may be				
eligible for a Sr. Citizen exe	emption. You must apply by 3/1.				

Property description(s): 02 04 07

PENALTY SCHEDULE	Penalty/Interest	Amount	Total Due
Due By: 01/31/2017	0.00	5,357.22	5,357.22
02/28/2017	53.57	5,357.22	5,410.79
03/31/2017	107.14	5,357.22	5,464.36

TOTAL TAXES DUE

\$5,357.22

Apply For Third Party Notification By: 11/01/2017

## CHECK BOX [ ] AND RETURN ENTIRE BILL FOR RECEIPT

Bill No. 000328 2017 TOWN & COUNTY TAXES 046000 55.001-2-29.5 RECEIVER'S STUB Mansfield Town of: Pay By: 01/31/2017 **Bank Code** 0.00 5,357,22 5,357.22 School: Ellicottville Cent 02/28/2017 53.57 5,357.22 5,410.79 Property Address: 7134 Nys Rte 242 TOTAL TAXES DUE 03/31/2017 107.14 5,357.22 5,464.36 \$5,357.22

Giotis Margarita 66 N Woodside Ln Buffalo, NY 14221-5953



\* For Fiscal Year 01/01/2017 to 12/31/2017

\* Warrant Date 01/01/2017

Bill No. Sequence No.

000330

Page No.

302 1 of 1

# MAKE CHECKS PAYABLE TO:

Betty Jane Horning, Collector Town of Mansfield 7691 Toad Hollow Rd Little Valley, NY 14755 716-938-9360 716-257-9288

### TO PAY IN PERSON

Monday 9:30AM-3:30PM Thursday 5PM-8PM Saturday 9AM-1PM At Mansfield Town Hall 7691 Toad Hollow Rd

# SWIS S/B/L ADDRESS & LEGAL DESCRIPTION & CK DIGIT

54.002-1-10 046000 Address: 7988 Dublin Rd Town of: Mansfield Catt-LV Central School:

NYS Tax & Finance School District Code:

210 - 1 Family Res Roll Sect. 1

Parcel Acreage: 68.20 Account No.

**Bank Code** 

**Estimated State Aid:** 

170,000

100.00

170,000

CNTY 21,300,484

TOWN 143,891

## PROPERTY TAXPAYER'S BILL OF RIGHTS

Goldfus Jerome

7988 Dublin Rd Salamanca, NY 14779

The Total Assessed Value of this property is:

The Uniform Percentage of Value used to establish assessments in your municipality was: The assessor estimates the Full Market Value of this property as of July 1, 2015 was:

If you feel your assessment is too high, you have the right to seek a reduction in the future. For further information, please talk to your assessor or go to www.cattco.org/real\_property. Please note that the period for filing complaints

on the above assessment has passed.

For more information, call your assessor at 716/307-3959

Value Tax Purpose Full Value Estimate Value Exemption Exemption Tax Purpose Full Value Estimate

PROPERTY TAXES			% Change From	Taxable Assessed Value or Units	Rates per \$1000	
Taxing Purpose		Total Tax Levy	<u>Prior Year</u>		<u>or per Unit</u>	Tax Amount
County Tax - 2017		54,596,538	2.2	170,000.00	12.855235	2,185.39
Town Tax - 2017		609,801	10.4	170,000.00	5.099040	866.84
L.v. Fire Protection	TOTAL	21,500	0.0	170,000.00	.696210	118.36
If 65 or over, and this i	is your prima	ry residence, you may be				
eligible for a Sr. Citize	n exemption.	You must apply by 3/1.				

Property description(s): 34 04 07

PENALTY SCHEDULE	renaity/interest	Amount	Total Due
Due By: 01/31/2017	0.00	3,170.59	3,170.59
02/28/2017	31.71	3,170.59	3,202.30
03/31/2017	63.41	3,170.59	3,234.00

TOTAL TAXES DUE

63.41

\$3,170.59

000330

\$3,170.59

54.002-1-10

046000

Apply For Third Party Notification By: 11/01/2017

3,234.00

## CHECK BOX [ ] AND RETURN ENTIRE BILL FOR RECEIPT

Bill No. 2017 TOWN & COUNTY TAXES RECEIVER'S STUB Mansfield Town of: Pay By: 01/31/2017 **Bank Code** 0.00 3.170.59 3.170.59 School: Catt-LV Central 02/28/2017 31.71 3,170.59 3,202.30 Property Address: 7988 Dublin Rd TOTAL TAXES DUE

03/31/2017

Goldfus Jerome 7988 Dublin Rd Salamanca, NY 14779



3,170.59

\* For Fiscal Year 01/01/2017 to 12/31/2017

\* Warrant Date 01/01/2017

Bill No. Sequence No.

000331 303

Page No. 1 of 1

## MAKE CHECKS PAYABLE TO:

Betty Jane Horning, Collector Town of Mansfield 7691 Toad Hollow Rd Little Valley, NY 14755 716-938-9360 716-257-9288

### TO PAY IN PERSON

Monday 9:30AM-3:30PM Thursday 5PM-8PM Saturday 9AM-1PM At Mansfield Town Hall 7691 Toad Hollow Rd

# SWIS S/B/L ADDRESS & LEGAL DESCRIPTION & CK DIGIT

54.002-1-6.1 046000 Address: 8155 Skinner Rd Town of: Mansfield Catt-LV Central School:

NYS Tax & Finance School District Code:

240 - Rural res Roll Sect. 1 Parcel Acreage: 35.45

Account No. 0449

**Estimated State Aid:** 

**Bank Code** 

CNTY 21,300,484

141.000

100.00

141.000

TOWN 143,891

PROPERTY TAXPAYER'S BILL OF RIGHTS

Gollev Judith

8155 Skinner Rd Salamanca, NY 14779

The Total Assessed Value of this property is:

For more information, call your assessor at 716/307-3959

The Uniform Percentage of Value used to establish assessments in your municipality was:

The assessor estimates the Full Market Value of this property as of July 1, 2015 was:

If you feel your assessment is too high, you have the right to seek a reduction in the future. For further information, please talk to your assessor or go to www.cattco.org/real\_property. Please note that the period for filing complaints on the above assessment has passed.

Value Tax Purpose Full Value Estimate Value Exemption Exemption Tax Purpose Full Value Estimate

PROPERTY TAXES			% Change From	Taxable Assessed Value or Units	Rates per \$1000	
Taxing Purpose		Total Tax Levy	Prior Year	Tunus 1255esseu Vuite 62 Cinus	or per Unit	Tax Amount
County Tax - 2017		54,596,538	2.2	141,000.00	12.855235	1,812.59
Town Tax - 2017		609,801	10.4	141,000.00	5.099040	718.96
L.v. Fire Protection	TOTAL	21,500	0.0	141,000.00	.696210	98.17
If 65 or over, and this i	s your prima	ry residence, you may be				
eligible for a Sr. Citizer	n exemption.	You must apply by 3/1.				

Property description(s): 42 04 07

Ff 1530.00

PENALTY SCHEDULE Penalty/Interest Amount **Total Due** Due By: 01/31/2017 2,629,72 0.002,629.72 02/28/2017 2,629.72 2,656.02 26.30 03/31/2017 52.59 2,629.72 2,682.31

TOTAL TAXES DUE

\$2,629.72

Apply For Third Party Notification By: 11/01/2017

8155 Skinner Rd

# CHECK BOX [ ] AND RETURN ENTIRE BILL FOR RECEIPT

2017 TOWN & COUNTY TAXES RECEIVER'S STUB Mansfield Town of: School: Catt-LV Central

Pay By: 01/31/2017 02/28/2017 03/31/2017

0.00 2,629,72 26.30 2,629.72 52.59 2,629.72 2,629,72 2,656.02

2,682.31

Bill No. 000331 046000 54.002-1-6.1

**Bank Code** 

TOTAL TAXES DUE

\$2,629.72

Golley Judith 8155 Skinner Rd Salamanca, NY 14779

Property Address:



\* For Fiscal Year 01/01/2017 to 12/31/2017

\* Warrant Date 01/01/2017

Bill No. Sequence No.

000332 304

Page No. 1 of 1

### MAKE CHECKS PAYABLE TO:

Betty Jane Horning, Collector Town of Mansfield 7691 Toad Hollow Rd Little Valley, NY 14755 716-938-9360 716-257-9288

### TO PAY IN PERSON

Monday 9:30AM-3:30PM Thursday 5PM-8PM Saturday 9AM-1PM At Mansfield Town Hall 7691 Toad Hollow Rd

# SWIS S/B/L ADDRESS & LEGAL DESCRIPTION & CK DIGIT

55.001-1-10.19 046000

Address: 7331 Nys Rte 242 (Off)

Town of: Mansfield Ellicottville Cent School:

NYS Tax & Finance School District Code:

210 - 1 Family Res Roll Sect. 1

Parcel Acreage: 4.20

Account No.

**Bank Code** 

CNTY 21,300,484 **Estimated State Aid:** 

185,000

100.00

185,000

TOWN 143,891

PROPERTY TAXPAYER'S BILL OF RIGHTS

Goodwin Kathy

97 Chatham Ave Buffalo, NY 14216

The Total Assessed Value of this property is:

The Uniform Percentage of Value used to establish assessments in your municipality was: The assessor estimates the Full Market Value of this property as of July 1, 2015 was:

If you feel your assessment is too high, you have the right to seek a reduction in the future. For further information, please talk to your assessor or go to www.cattco.org/real\_property. Please note that the period for filing complaints on the above assessment has passed.

For more information, call your assessor at 716/307-3959

Value Tax Purpose Full Value Estimate Value Exemption Exemption Tax Purpose Full Value Estimate

PROPERTY TAXES <u>Taxing Purpose</u>	Total Tax Levy	% Change From <u>Prior Year</u>	Taxable Assessed Value or Units	Rates per \$1000 or per Unit	Tax Amount
County Tax - 2017	54,596,538	2.2	185,000.00	12.855235	2,378.22
Town Tax - 2017	609,801	10.4	185,000.00	5.099040	943.32
L.v. Fire Protection TOTAL	21,500	0.0	185,000.00	.696210	128.80
If 65 or over, and this is your prima	ry residence, you may be				
eligible for a Sr. Citizen exemption.	You must apply by 3/1.				

Property description(s): 09 04 07

Penalty/Interest	<u>Amount</u>	Total Due
0.00	3,450.34	3,450.34
34.50	3,450.34	3,484.84
69.01	3,450.34	3,519.35
	<b>0.00</b> 34.50	0.00     3,450.34       34.50     3,450.34

TOTAL TAXES DUE

\$3,450.34

Apply For Third Party Notification By: 11/01/2017

# CHECK BOX [ ] AND RETURN ENTIRE BILL FOR RECEIPT

Bill No. 000332 2017 TOWN & COUNTY TAXES 046000 55.001-1-10.19 RECEIVER'S STUB Mansfield Town of: Pay By: 01/31/2017 **Bank Code** 0.00 3,450,34 3,450.34 School: Ellicottville Cent 02/28/2017 34.50 3,450.34 3,484.84 Property Address: 7331 Nys Rte 242 (Off) TOTAL TAXES DUE 03/31/2017 69.01 3,450.34 3,519.35 \$3,450.34

Goodwin Kathy 97 Chatham Ave Buffalo, NY 14216



\* For Fiscal Year 01/01/2017 to 12/31/2017

\* Warrant Date 01/01/2017

Bill No. Sequence No.

000333 305

Page No.

1 of 1

# MAKE CHECKS PAYABLE TO:

Betty Jane Horning, Collector Town of Mansfield 7691 Toad Hollow Rd Little Valley, NY 14755 716-938-9360 716-257-9288

### TO PAY IN PERSON

Monday 9:30AM-3:30PM Thursday 5PM-8PM Saturday 9AM-1PM At Mansfield Town Hall 7691 Toad Hollow Rd

Gorka-Winterland Jennifer Gorka Stephen 56 Maple Ave Chagrin Falls, OH 44022

# SWIS S/B/L ADDRESS & LEGAL DESCRIPTION & CK DIGIT

54.002-1-24.17 046000 Address: 6301 Dublin Hills Rd

Town of: Mansfield Catt-LV Central School:

NYS Tax & Finance School District Code:

210 - 1 Family Res Roll Sect. 1

6.34

Parcel Acreage: Account No.

**Bank Code** 

CNTY 21,300,484 **Estimated State Aid:** 91.500

TOWN 143,891

PROPERTY TAXPAYER'S BILL OF RIGHTS The Total Assessed Value of this property is:

For more information, call your assessor at 716/307-3959

The Uniform Percentage of Value used to establish assessments in your municipality was: 100.00 The assessor estimates the Full Market Value of this property as of July 1, 2015 was: 91,500

If you feel your assessment is too high, you have the right to seek a reduction in the future. For further information, please talk to your assessor or go to www.cattco.org/real\_property. Please note that the period for filing complaints on the above assessment has passed.

Value Tax Purpose Full Value Estimate Value Exemption Exemption Tax Purpose Full Value Estimate

PROPERTY TAXES  Taxing Purpose	Total Tax Levy	% Change From <u>Prior Year</u>	<b>Taxable Assessed Value or Units</b>	Rates per \$1000 or per Unit	Tax Amount
County Tax - 2017	54,596,538	2.2	91,500.00	12.855235	1,176.25
Town Tax - 2017	609,801	10.4	91,500.00	5.099040	466.56
School Relevy					1,459.48
L.v. Fire Protection TOTAL	21,500	0.0	91,500.00	.696210	63.70
If 65 or over, and this is your prin	mary residence, you may be				
eligible for a Sr. Citizen exemption	on. You must apply by 3/1.				

Property description(s): 25 04 07

PENALTY SCHEDULE	renaity/interest	Amount	Total Due
Due By: 01/31/2017	0.00	3,165.99	3,165.99
02/28/2017	31.66	3,165.99	3,197.65
03/31/2017	63.32	3,165.99	3,229.31

TOTAL TAXES DUE

\$3,165.99

Apply For Third Party Notification By: 11/01/2017

## CHECK BOX [ ] AND RETURN ENTIRE BILL FOR RECEIPT

Bill No. 000333 2017 TOWN & COUNTY TAXES 046000 54.002-1-24.17 RECEIVER'S STUB Mansfield Town of: Pay By: 01/31/2017 **Bank Code** 0.00 3.165.99 3.165.99 School: Catt-LV Central 02/28/2017 31.66 3,165.99 3,197.65 Property Address: 6301 Dublin Hills Rd TOTAL TAXES DUE 03/31/2017 3,165.99 3,229.31 63.32 \$3,165.99

Gorka-Winterland Jennifer Gorka Stephen 56 Maple Ave Chagrin Falls, OH 44022



\* For Fiscal Year 01/01/2017 to 12/31/2017

\* Warrant Date 01/01/2017

Bill No. Sequence No. Page No.

000334 306

1 of 1

MAKE CHECKS PAYABLE TO:

TO PAY IN PERSON

Betty Jane Horning, Collector Town of Mansfield 7691 Toad Hollow Rd Little Valley, NY 14755 716-938-9360 716-257-9288

Monday 9:30AM-3:30PM Thursday 5PM-8PM Saturday 9AM-1PM At Mansfield Town Hall 7691 Toad Hollow Rd

Gorman Stephen D Lenahan Lucas 3896 Brian Ct Hamburg, NY 14075 SWIS S/B/L ADDRESS & LEGAL DESCRIPTION & CK DIGIT

45.001-2-21.1 046000 Address: Jersey Hollow Rd

Town of: Mansfield Catt-LV Central School:

NYS Tax & Finance School District Code:

240 - Rural res Roll Sect. 1

18.80

Parcel Acreage: Account No. 0347

**Bank Code** 

CNTY 21,300,484 **Estimated State Aid:** 76,000

100.00

76,000

TOWN 143,891

PROPERTY TAXPAYER'S BILL OF RIGHTS

The Total Assessed Value of this property is:

The Uniform Percentage of Value used to establish assessments in your municipality was: The assessor estimates the Full Market Value of this property as of July 1, 2015 was:

If you feel your assessment is too high, you have the right to seek a reduction in the future. For further information, please talk to your assessor or go to www.cattco.org/real\_property. Please note that the period for filing complaints on the above assessment has passed.

Value Tax Purpose Full Value Estimate Value Exemption Exemption Tax Purpose Full Value Estimate

PROPERTY TAXE	<u>S</u>	T T.	% Change From	Taxable Assessed Value or Units	Rates per \$1000	
Taxing Purpose		Total Tax Levy	Prior Year		<u>or per Unit</u>	Tax Amount
County Tax - 2017		54,596,538	2.2	76,000.00	12.855235	977.00
Town Tax - 2017		609,801	10.4	76,000.00	5.099040	387.53
Fire	TOTAL	55,000	1.0	76,000.00	1.249200	94.94
If 65 or over, and this is your primary residence, you may be						
eligible for a Sr. Citiz	zen exemption	. You must apply by 3/1.				
For more information, call your assessor at 716/307-3959						

Property description(s): 61 04 07

PENALTY SCHEDULE	renaity/interest	Amount	Total Due
Due By: 01/31/2017	0.00	1,459.47	1,459.47
02/28/2017	14.59	1,459.47	1,474.06
03/31/2017	29.19	1,459.47	1,488.66

TOTAL TAXES DUE

\$1,459.47

Apply For Third Party Notification By: 11/01/2017

# CHECK BOX [ ] AND RETURN ENTIRE BILL FOR RECEIPT

Bill No. 000334 2017 TOWN & COUNTY TAXES 046000 45.001-2-21.1 RECEIVER'S STUB Mansfield Town of: Pay By: 01/31/2017 **Bank Code** 0.00 1,459,47 1,459,47 School: Catt-LV Central 02/28/2017 14.59 1,459.47 1,474.06 Property Address: Jersey Hollow Rd TOTAL TAXES DUE 03/31/2017 29.19 1,459.47 1,488.66 \$1,459.47

Gorman Stephen D Lenahan Lucas 3896 Brian Ct Hamburg, NY 14075



\* For Fiscal Year 01/01/2017 to 12/31/2017

\* Warrant Date 01/01/2017

Bill No. Sequence No.

000335 307

Page No. 307

### **MAKE CHECKS PAYABLE TO:**

Betty Jane Horning, Collector Town of Mansfield 7691 Toad Hollow Rd Little Valley, NY 14755 716-938-9360 716-257-9288

### TO PAY IN PERSON

Monday 9:30AM-3:30PM Thursday 5PM-8PM Saturday 9AM-1PM At Mansfield Town Hall 7691 Toad Hollow Rd

# SWIS S/B/L ADDRESS & LEGAL DESCRIPTION & CK DIGIT

04600045.014-1-17Address:6903 Sodum RdTown of:MansfieldSchool:Catt-LV Central

NYS Tax & Finance School District Code:

18,800

100.00

270 - Mfg housing Roll Sect. 1
Parcel Acreage: 2.50

Parcel Acreage: Account No. 0508

Bank Code

Estimated State Aid:

CNTY 21,300,484

TOWN 143,891

# PROPERTY TAXPAYER'S BILL OF RIGHTS

Goslinski Martin

163 Kentucky St Buffalo, NY 14204

The Total Assessed Value of this property is:

The **Uniform Percentage of Value** used to establish assessments in your municipality was:

The assessor estimates the **Full Market Value** of this property **as of July 1, 2015 was:** 

The assessor estimates the **Full Market Value** of this property **as of July 1, 2015 was:** 18,800

If you feel your assessment is too high, you have the right to seek a reduction in the future. For further information, please talk to your assessor or go to www.cattco.org/real\_property. Please note that the period for filing complaints

on the above assessment has passed.

For more information, call your assessor at 716/307-3959

<u>Exemption</u> <u>Value Tax Purpose</u> <u>Full Value Estimate</u> <u>Exemption</u> <u>Value Tax Purpose</u> <u>Full Value Estimate</u>

PROPERTY TAXES		% Change From	Taxable Assessed Value or Units	Rates per \$1000	
Taxing Purpose	Total Tax Levy	Prior Year	Tunus 1255esseu Vuite 62 Cinus	or per Unit	Tax Amount
County Tax - 2017	54,596,538	2.2	18,800.00	12.855235	241.68
Town Tax - 2017	609,801	10.4	18,800.00	5.099040	95.86
L.v. Fire Protection TOTA	L 21,500	0.0	18,800.00	.696210	13.09
If 65 or over, and this is your	primary residence, you may be				
eligible for a Sr. Citizen exem	ption. You must apply by 3/1.				

Property description(s): 52 04 07 Indian Village Sub Div

PENALTY SCHEDULE	Penalty/Interest	<u>Amount</u>	Total Due
Due By: 01/31/2017	0.00	350.63	350.63
02/28/2017	3.51	350.63	354.14
03/31/2017	7.01	350.63	357.64

TOTAL TAXES DUE

\$350.63

Apply For Third Party Notification By: 11/01/2017

Taxes paid by \_\_\_\_\_CA CH

### CHECK BOX [ ] AND RETURN ENTIRE BILL FOR RECEIPT

Bill No. 000335 2017 TOWN & COUNTY TAXES 046000 RECEIVER'S STUB 45.014-1-17 Mansfield Town of: Pay By: 01/31/2017 **Bank Code** 0.00 350.63 350.63 School: Catt-LV Central 02/28/2017 3.51 350.63 354.14 Property Address: 6903 Sodum Rd TOTAL TAXES DUE 03/31/2017 7.01 350.63 357.64 \$350.63

Goslinski Martin 163 Kentucky St Buffalo, NY 14204



\* For Fiscal Year 01/01/2017 to 12/31/2017

\* Warrant Date 01/01/2017

Bill No. Sequence No. Page No.

000336 308 1 of 1

### MAKE CHECKS PAYABLE TO:

Betty Jane Horning, Collector Town of Mansfield 7691 Toad Hollow Rd Little Valley, NY 14755 716-938-9360 716-257-9288

### TO PAY IN PERSON

Monday 9:30AM-3:30PM Thursday 5PM-8PM Saturday 9AM-1PM At Mansfield Town Hall 7691 Toad Hollow Rd

# SWIS S/B/L ADDRESS & LEGAL DESCRIPTION & CK DIGIT

046000 45.014-1-18 Address: Sodum Rd Town of: Mansfield Catt-LV Central School:

NYS Tax & Finance School District Code:

4,000

4,000

100.00

Roll Sect. 1 314 - Rural vac<10 2.65

Parcel Acreage:

Account No.

**Estimated State Aid:** 

**Bank Code** 

CNTY 21,300,484

TOWN 143,891

PROPERTY TAXPAYER'S BILL OF RIGHTS

Goslinski Martin

163 Kentucky St Buffalo, NY 14204

The Total Assessed Value of this property is:

For more information, call your assessor at 716/307-3959

The Uniform Percentage of Value used to establish assessments in your municipality was:

The assessor estimates the Full Market Value of this property as of July 1, 2015 was:

If you feel your assessment is too high, you have the right to seek a reduction in the future. For further information, please talk to your assessor or go to www.cattco.org/real\_property. Please note that the period for filing complaints on the above assessment has passed.

Value Tax Purpose Full Value Estimate Value Exemption Exemption Tax Purpose Full Value Estimate

PROPERTY TAXES			% Change From	Taxable Assessed Value or Units	Rates per \$1000	
<b>Taxing Purpose</b>		Total Tax Levy	Prior Year		or per Unit	Tax Amount
County Tax - 2017		54,596,538	2.2	4,000.00	12.855235	51.42
Town Tax - 2017		609,801	10.4	4,000.00	5.099040	20.40
L.v. Fire Protection	TOTAL	21,500	0.0	4,000.00	.696210	2.78
If 65 or over, and this is your primary residence, you may be						
eligible for a Sr. Citizen exemption. You must apply by 3/1.						

Property description(s): 52 04 07

PENALTY SCHEDULE	Penalty/Interest	<b>Amount</b>	Total Due	TOTAL TAXES
Due By: 01/31/2017	0.00	74.60	74.60	TOTAL TAXES
02/28/2017	0.75	74.60	75.35	
03/31/2017	1.49	74.60	76.09	

\$74.60

Apply For Third Party Notification By: 11/01/2017

DUE

### CHECK BOX [ ] AND RETURN ENTIRE BILL FOR RECEIPT

		2017 TOWN & 0	COUNTY TA	XES		Bill No. 000336
Town of:	Mansfield	RECEIVER'S	S STUB			046000 45.014-1-18
School:	Catt-LV Central	Pay By: 01/31/2017	0.00	74.60	74.60	Bank Code
Property Address:	Sodum Rd	02/28/2017	0.75	74.60	75.35	TOTAL TAXES DUE
Troperty reducess. Sodulii Ku	Boddin Ru	03/31/2017	1.49	74.60	76.09	\$74.60

Goslinski Martin 163 Kentucky St Buffalo, NY 14204



\* For Fiscal Year 01/01/2017 to 12/31/2017

\* Warrant Date 01/01/2017

Bill No. Sequence No. Page No. 000337 309

309 1 of 1

# MAKE CHECKS PAYABLE TO:

Betty Jane Horning, Collector Town of Mansfield 7691 Toad Hollow Rd Little Valley, NY 14755 716-938-9360 716-257-9288

### TO PAY IN PERSON

Monday 9:30AM-3:30PM Thursday 5PM-8PM Saturday 9AM-1PM At Mansfield Town Hall 7691 Toad Hollow Rd

# SWIS S/B/L ADDRESS & LEGAL DESCRIPTION & CK DIGIT

Address: Hart Rd
Town of: Mansfield
School: Catt-LV Central

NYS Tax & Finance School District Code:

18,300

100.00

18,300

270 - Mfg housing Roll Sect. 1
Parcel Acreage: 9.25

Parcel Acreage: Account No. 0914

**Estimated State Aid:** 

Bank Code

CNTY 21,300,484

TOWN 143,891

Derby, NY 14047

PROPERTY TAXPAYER'S BILL OF RIGHTS

Graber Donald J

6705 Prescott Dr

The Total Assessed Value of this property is:

The Uniform Percentage of Value used to establish assessments in your municipality was:

The assessor estimates the Full Market Value of this property as of July 1, 2015 was:

If you feel your assessment is too high, you have the right to seek a reduction in the future. For further information, please talk to your assessor or go to www.cattco.org/real\_property. Please note that the period for filing complaints on the above assessment has passed.

Exemption Value Tax Purpose Full Value Estimate Exemption Value Tax Purpose Full Value Estimate

PROPERTY TAXES Taxing Purpose	Total Tax Levy	% Change From Prior Year	Taxable Assessed Value or Units	Rates per \$1000	Tax Amount	
Taxing Furpose	Total Tax Levy	rrior rear		<u>or per Unit</u>	1 ax Amount	
County Tax - 2017	54,596,538	2.2	18,300.00	12.855235	235.25	
Town Tax - 2017	609,801	10.4	18,300.00	5.099040	93.31	
L.v. Fire Protection TOTAL	21,500	0.0	18,300.00	.696210	12.74	
If 65 or over, and this is your primary residence, you may be						
eligible for a Sr. Citizen exemption. You must apply by 3/1.						
For more information, call your assessor at 716/307-3959						

Property description(s): 57 04 07

PENALTY SCHEDUL	E <u>Penaity/Interest</u>	<u>Amount</u>	Total Due
Due By: 01/31/2017	0.00	341.30	341.30
02/28/2017	3.41	341.30	344.71
03/31/2017	6.83	341.30	348.13

TOTAL TAXES DUE

\$341.30

Apply For Third Party Notification By: 11/01/2017

Taxes paid by \_\_\_\_\_CA CH

# CHECK BOX [ ] AND RETURN ENTIRE BILL FOR RECEIPT

Bill No. 000337 2017 TOWN & COUNTY TAXES 046000 54.001-2-11.3 RECEIVER'S STUB Mansfield Town of: Pay By: 01/31/2017 **Bank Code** 0.00 341.30 341.30 School: Catt-LV Central 02/28/2017 3.41 341.30 344.71 Property Address: Hart Rd TOTAL TAXES DUE 03/31/2017 341.30 348.13 6.83 \$341.30

Graber Donald J 6705 Prescott Dr Derby, NY 14047



\* For Fiscal Year 01/01/2017 to 12/31/2017

\* Warrant Date 01/01/2017

Bill No. Sequence No.

000338 310

Page No.

1 of 1

## MAKE CHECKS PAYABLE TO:

Betty Jane Horning, Collector Town of Mansfield 7691 Toad Hollow Rd Little Valley, NY 14755 716-938-9360 716-257-9288

### TO PAY IN PERSON

Monday 9:30AM-3:30PM Thursday 5PM-8PM Saturday 9AM-1PM At Mansfield Town Hall 7691 Toad Hollow Rd

Graham Kathleen R 2585 Upper Mountain RD#2 Sanborn, NY 14132

# SWIS S/B/L ADDRESS & LEGAL DESCRIPTION & CK DIGIT

54.001-2-11.6 046000

Address: Hart Rd Town of: Mansfield Catt-LV Central School:

NYS Tax & Finance School District Code:

10.500

100.00

10.500

314 - Rural vac<10 Roll Sect. 1 3.50

Parcel Acreage: Account No.

**Bank Code** 

**Estimated State Aid:** 

CNTY 21,300,484

TOWN 143,891

PROPERTY TAXPAYER'S BILL OF RIGHTS The Total Assessed Value of this property is:

The Uniform Percentage of Value used to establish assessments in your municipality was: The assessor estimates the Full Market Value of this property as of July 1, 2015 was:

If you feel your assessment is too high, you have the right to seek a reduction in the future. For further information, please talk to your assessor or go to www.cattco.org/real\_property. Please note that the period for filing complaints on the above assessment has passed.

Value Tax Purpose Full Value Estimate Value Exemption Exemption Tax Purpose Full Value Estimate

PROPERTY TAXES <u>Taxing Purpose</u>	Total Tax Levy	% Change From <u>Prior Year</u>	Taxable Assessed Value or Units	Rates per \$1000 or per Unit	Tax Amount	
County Tax - 2017	54,596,538	2.2	10,500.00	12.855235	134.98	
Town Tax - 2017	609,801	10.4	10,500.00	5.099040	53.54	
School Relevy					167.48	
L.v. Fire Protection TOTAL	21,500	0.0	10,500.00	.696210	7.31	
If 65 or over, and this is your primary residence, you may be						

eligible for a Sr. Citizen exemption. You must apply by 3/1. For more information, call your assessor at 716/307-3959 Taxes from one or more prior levies remain due and owing. For payment information contact the County Treasurers

Office at 716/701-3296 or 716/938-2290.

CONTINUED FAILURE TO PAY ALL OF THE TAXES LEVIED AGAINST THE PROPERTY WILL RESULT IN THE LOSS OF YOUR PROPERTY.

Property description(s): 57/58 04 07

PENALTY SCHEDULE	Penalty/Interest	<b>Amount</b>	<b>Total Due</b>	
Due By: 01/31/2017	0.00	363.31	363.31	
02/28/2017	3.63	363.31	366.94	
03/31/2017	7.27	363.31	370.58	

TOTAL TAXES DUE

\$363.31

000338

Apply For Third Party Notification By: 11/01/2017

## CHECK BOX [ ] AND RETURN ENTIRE BILL FOR RECEIPT

2017 TOWN & COUNTY TAXES RECEIVER'S STUB Mansfield Town of: Pay By: 01/31/2017 0.00 363.31 School: Catt-LV Central 02/28/2017 3.63 363.31 Property Address: Hart Rd 7.27 363.31

Graham Kathleen R 2585 Upper Mountain RD#2 Sanborn, NY 14132

363.31 366.94 03/31/2017 370.58

TOTAL TAXES DUE \$363.31

046000 54.001-2-11.6

Bill No.

**Bank Code** 

\*\* Prior Taxes Due \*\*



\* For Fiscal Year 01/01/2017 to 12/31/2017

\* Warrant Date 01/01/2017

Bill No. Sequence No.

000340 311

Page No.

1 of 1

## MAKE CHECKS PAYABLE TO:

Betty Jane Horning, Collector Town of Mansfield 7691 Toad Hollow Rd Little Valley, NY 14755 716-938-9360 716-257-9288

### TO PAY IN PERSON

Monday 9:30AM-3:30PM Thursday 5PM-8PM Saturday 9AM-1PM At Mansfield Town Hall 7691 Toad Hollow Rd

# SWIS S/B/L ADDRESS & LEGAL DESCRIPTION & CK DIGIT

55.001-1-16.5 046000 Address: 7482 Dublin Rd Town of: Mansfield Ellicottville Cent School:

NYS Tax & Finance School District Code:

85,200

100.00

210 - 1 Family Res Roll Sect. 1 **Parcel Dimensions:** 210.00 X 185.25

Account No.

**Bank Code** 

**Estimated State Aid:** 

CNTY 21,300,484

TOWN 143,891

PROPERTY TAXPAYER'S BILL OF RIGHTS

Graml Shellev

Ellicottville, NY 14731

PO Box 83

The Total Assessed Value of this property is:

The Uniform Percentage of Value used to establish assessments in your municipality was:

The assessor estimates the Full Market Value of this property as of July 1, 2015 was: 85,200 If you feel your assessment is too high, you have the right to seek a reduction in the future. For further information, please talk to your assessor or go to www.cattco.org/real\_property. Please note that the period for filing complaints

on the above assessment has passed.

For more information, call your assessor at 716/307-3959

Value Tax Purpose Full Value Estimate Value Exemption Exemption Tax Purpose Full Value Estimate

PROPERTY TAXES	m 4.1m . T .	% Change From	Taxable Assessed Value or Units	Rates per \$1000	TD: A	
<u>Taxing Purpose</u>	Total Tax Levy	<u>Prior Year</u>		<u>or per Unit</u>	Tax Amount	
County Tax - 2017	54,596,538	2.2	85,200.00	12.855235	1,095.27	
Town Tax - 2017	609,801	10.4	85,200.00	5.099040	434.44	
L.v. Fire Protection TOTAL	21,500	0.0	85,200.00	.696210	59.32	
If 65 or over, and this is your primary residence, you may be						
eligible for a Sr. Citizen exemption. You must apply by 3/1.						

Property description(s): 17 04 07

Penaity/Interest	Amount	<u> 1 otal Due</u>
0.00	1,589.03	1,589.03
15.89	1,589.03	1,604.92
31.78	1,589.03	1,620.81
	<b>0.00</b> 15.89	<b>0.00 1,589.03</b> 15.89 1,589.03

TOTAL TAXES DUE

\$1,589.03

Apply For Third Party Notification By: 11/01/2017

## CHECK BOX [ ] AND RETURN ENTIRE BILL FOR RECEIPT

Bill No. 000340 2017 TOWN & COUNTY TAXES 046000 55.001-1-16.5 RECEIVER'S STUB Mansfield Town of: Pay By: 01/31/2017 **Bank Code** 0.00 1.589.03 1,589.03 School: Ellicottville Cent 02/28/2017 15.89 1,589.03 1,604.92 Property Address: 7482 Dublin Rd TOTAL TAXES DUE 03/31/2017 31.78 1,589.03 1,620.81 \$1,589.03

Graml Shelley PO Box 83 Ellicottville, NY 14731



\* For Fiscal Year 01/01/2017 to 12/31/2017

\* Warrant Date 01/01/2017

Bill No. Sequence No.

000341

Page No.

312 1 of 1

# MAKE CHECKS PAYABLE TO:

Betty Jane Horning, Collector Town of Mansfield 7691 Toad Hollow Rd Little Valley, NY 14755 716-938-9360 716-257-9288

### TO PAY IN PERSON

Monday 9:30AM-3:30PM Thursday 5PM-8PM Saturday 9AM-1PM At Mansfield Town Hall 7691 Toad Hollow Rd

SWIS S/B/L ADDRESS & LEGAL DESCRIPTION & CK DIGIT

46.003-1-43.10 046000 Address: Watson Rd Town of: Mansfield Ellicottville Cent School:

NYS Tax & Finance School District Code:

26,500

100.00

26,500

314 - Rural vac<10 Roll Sect. 1

4.40

Parcel Acreage:

**Estimated State Aid:** 

Account No.

**Bank Code** 

CNTY 21,300,484

TOWN 143,891

# PROPERTY TAXPAYER'S BILL OF RIGHTS

Grande Charles L

Williamsville, NY 14221

Grande Marya 42 Greencastle

The Total Assessed Value of this property is:

For more information, call your assessor at 716/307-3959

The Uniform Percentage of Value used to establish assessments in your municipality was: The assessor estimates the Full Market Value of this property as of July 1, 2015 was:

If you feel your assessment is too high, you have the right to seek a reduction in the future. For further information, please talk to your assessor or go to www.cattco.org/real\_property. Please note that the period for filing complaints on the above assessment has passed.

Value Tax Purpose Full Value Estimate Value Exemption Exemption Tax Purpose Full Value Estimate

PROPERTY TAXES	m . 1 m . x	% Change From	Taxable Assessed Value or Units	Rates per \$1000	TD	
Taxing Purpose	Total Tax Levy	Prior Year		<u>or per Unit</u>	Tax Amount	
County Tax - 2017	54,596,538	2.2	26,500.00	12.855235	340.66	
Town Tax - 2017	609,801	10.4	26,500.00	5.099040	135.12	
Evil Fire Protection TOTAL	24,291	0.0	26,500.00	.525293	13.92	
If 65 or over, and this is your primary residence, you may be						
eligible for a Sr. Citizen exemption. You must apply by 3/1.						

Property description(s): 11/19 04 07

Ff 470.30

PENALTY SCHEDULE	Penalty/Interest	<b>Amount</b>	<b>Total Due</b>	
Due By: 01/31/2017	0.00	489.70	489.70	
02/28/2017	4.90	489.70	494.60	
03/31/2017	9.79	489.70	499.49	

TOTAL TAXES DUE

\$489.70

Apply For Third Party Notification By: 11/01/2017

Ellicottville Cent

Watson Rd

## CHECK BOX [ ] AND RETURN ENTIRE BILL FOR RECEIPT

2017 TOWN & COUNTY TAXES RECEIVER'S STUB Mansfield Town of:

Pay By: 01/31/2017 0.00 489.70 02/28/2017 4.90 489.70 03/31/2017 9.79 489.70

489.70 494.60 499.49

Bill No. 000341 046000 46.003-1-43.10

**Bank Code** 

TOTAL TAXES DUE

\$489.70

Grande Charles L Grande Marva 42 Greencastle Williamsville, NY 14221

School:

Property Address:



\* For Fiscal Year 01/01/2017 to 12/31/2017

\* Warrant Date 01/01/2017

Bill No. Sequence No.

000342 313

Page No.

1 of 1

MAKE CHECKS PAYABLE TO:

Betty Jane Horning, Collector Town of Mansfield 7691 Toad Hollow Rd Little Valley, NY 14755 716-938-9360 716-257-9288

### TO PAY IN PERSON

Monday 9:30AM-3:30PM Thursday 5PM-8PM Saturday 9AM-1PM At Mansfield Town Hall 7691 Toad Hollow Rd

Grealex Mgmt Limited 3537 Sanderling Cres Mississauga Ontario, Canada L5I3P4

# SWIS S/B/L ADDRESS & LEGAL DESCRIPTION & CK DIGIT

54.002-1-11.25 046000 Address: **Dublin** Ter Town of: Mansfield Catt-LV Central School:

NYS Tax & Finance School District Code:

12,700

100.00

12,700

314 - Rural vac<10 Roll Sect. 1

Parcel Acreage: 1.43

Account No.

**Estimated State Aid:** 

**Bank Code** 

CNTY 21,300,484

TOWN 143,891

## PROPERTY TAXPAYER'S BILL OF RIGHTS

The Total Assessed Value of this property is:

The Uniform Percentage of Value used to establish assessments in your municipality was: The assessor estimates the Full Market Value of this property as of July 1, 2015 was:

If you feel your assessment is too high, you have the right to seek a reduction in the future. For further information, please talk to your assessor or go to www.cattco.org/real\_property. Please note that the period for filing complaints on the above assessment has passed.

Value Tax Purpose Full Value Estimate Value Exemption Exemption Tax Purpose Full Value Estimate

PROPERTY TAXES		% Change From	Taxable Assessed Value or Units	Rates per \$1000		
Taxing Purpose	Total Tax Lo	evy <u>Prior Year</u>		or per Unit	Tax Amount	
County Tax - 2017	54,596,	538 2.2	12,700.00	12.855235	163.26	
Town Tax - 2017	609,	801 10.4	12,700.00	5.099040	64.76	
L.v. Fire Protection T	OTAL 21,	500 0.0	12,700.00	.696210	8.84	
If 65 or over, and this is your primary residence, you may be						
eligible for a Sr. Citizen exemption. You must apply by 3/1.						
For more information, call your assessor at 716/307-3959						

Property description(s): 34 04 07

Penalty/Interest	Amount	Total Due
0.00	236.86	236.86
2.37	236.86	239.23
4.74	236.86	241.60
	<b>0.00</b> 2.37	2.37 236.86

TOTAL TAXES DUE

\$236.86

000342

\$236.86

Apply For Third Party Notification By: 11/01/2017

Bill No.

**Bank Code** 

046000 54.002-1-11.25

TOTAL TAXES DUE

## CHECK BOX [ ] AND RETURN ENTIRE BILL FOR RECEIPT

2017 TOWN & COUNTY TAXES RECEIVER'S STUB Mansfield Town of: Pay By: 01/31/2017 0.00 236.86 School: Catt-LV Central 02/28/2017 2.37 236.86 Property Address: Dublin Ter

236.86 239.23 03/31/2017 4.74 241.60 236.86

Grealex Mgmt Limited 3537 Sanderling Cres Mississauga Ontario, Canada L5I3P4



\* For Fiscal Year 01/01/2017 to 12/31/2017

\* Warrant Date 01/01/2017

Bill No. Sequence No.

000343 314

Page No.

1 of 1

# MAKE CHECKS PAYABLE TO:

Betty Jane Horning, Collector Town of Mansfield 7691 Toad Hollow Rd Little Valley, NY 14755 716-938-9360 716-257-9288

### TO PAY IN PERSON

Monday 9:30AM-3:30PM Thursday 5PM-8PM Saturday 9AM-1PM At Mansfield Town Hall 7691 Toad Hollow Rd

Grealex Mgmt Limited 3537 Sanderling Crescent 3537 Sanderling Cres Mississauga Ont, L5L3P4

# SWIS S/B/L ADDRESS & LEGAL DESCRIPTION & CK DIGIT

54.002-1-11.26 046000 Address: 5 Dublin Ter E Town of: Mansfield Catt-LV Central School:

NYS Tax & Finance School District Code:

210 - 1 Family Res Roll Sect. 1 1.55

Parcel Acreage: Account No.

**Bank Code** 

**Estimated State Aid:** 

239,900

100.00

239,900

CNTY 21,300,484

TOWN 143,891

PROPERTY TAXPAYER'S BILL OF RIGHTS

The Total Assessed Value of this property is:

For more information, call your assessor at 716/307-3959

The Uniform Percentage of Value used to establish assessments in your municipality was: The assessor estimates the Full Market Value of this property as of July 1, 2015 was:

If you feel your assessment is too high, you have the right to seek a reduction in the future. For further information, please talk to your assessor or go to www.cattco.org/real\_property. Please note that the period for filing complaints on the above assessment has passed.

Value Tax Purpose Full Value Estimate Value Exemption Exemption Tax Purpose Full Value Estimate

PROPERTY TAXES  Taxing Purpose	Total Tax Levy	% Change From <u>Prior Year</u>	Taxable Assessed Value or Units	Rates per \$1000 or per Unit	Tax Amount
County Tax - 2017	54,596,538	2.2	239,900.00	12.855235	3,083.97
Town Tax - 2017	609,801	10.4	239,900.00	5.099040	1,223.26
L.v. Fire Protection TO	OTAL 21,500	0.0	239,900.00	.696210	167.02
If 65 or over, and this is your primary residence, you may be					
eligible for a Sr. Citizen ex	remption. You must apply by 3/1				

Property description(s): 34 04 07

PENALTY SCHEDULE	Penaity/Interest	<u>Amount</u>	Total Due
Due By: 01/31/2017	0.00	4,474.25	4,474.25
02/28/2017	44.74	4,474.25	4,518.99
03/31/2017	89.49	4,474.25	4,563.74

TOTAL TAXES DUE

\$4,474.25

Apply For Third Party Notification By: 11/01/2017

### CHECK BOX [ ] AND RETURN ENTIRE BILL FOR RECEIPT

Bill No. 000343 2017 TOWN & COUNTY TAXES 046000 54.002-1-11.26 RECEIVER'S STUB Mansfield Town of: Pay By: 01/31/2017 **Bank Code** 0.00 4,474.25 4,474.25 School: Catt-LV Central 02/28/2017 44.74 4,474.25 4,518.99 Property Address: 5 Dublin Ter E TOTAL TAXES DUE 4,474.25 03/31/2017 89.49 4,563.74 \$4,474.25

Grealex Mgmt Limited 3537 Sanderling Crescent 3537 Sanderling Cres Mississauga Ont, L5L3P4



\* For Fiscal Year 01/01/2017 to 12/31/2017

\* Warrant Date 01/01/2017

Bill No. Sequence No.

000344

Page No.

315 1 of 1

# MAKE CHECKS PAYABLE TO:

Betty Jane Horning, Collector Town of Mansfield 7691 Toad Hollow Rd Little Valley, NY 14755 716-938-9360 716-257-9288

### TO PAY IN PERSON

Monday 9:30AM-3:30PM Thursday 5PM-8PM Saturday 9AM-1PM At Mansfield Town Hall 7691 Toad Hollow Rd

# SWIS S/B/L ADDRESS & LEGAL DESCRIPTION & CK DIGIT

45.001-2-3.2 046000

Address: 7369 Jersey Hollow Rd

Town of: Mansfield Catt-LV Central School:

NYS Tax & Finance School District Code:

50,800

100.00

50,800

210 - 1 Family Res Roll Sect. 1

2.00

Parcel Acreage:

Account No.

**Bank Code** 

**Estimated State Aid:** 

CNTY 21,300,484

TOWN 143,891

PROPERTY TAXPAYER'S BILL OF RIGHTS

Green Albert

Green Patricia

7369 Jersey Hollow Rd

Little Valley, NY 14755

The Total Assessed Value of this property is:

The Uniform Percentage of Value used to establish assessments in your municipality was:

The assessor estimates the Full Market Value of this property as of July 1, 2015 was:

If you feel your assessment is too high, you have the right to seek a reduction in the future. For further information, please talk to your assessor or go to www.cattco.org/real\_property. Please note that the period for filing complaints on the above assessment has passed.

For more information, call your assessor at 716/307-3959

Value Tax Purpose Full Value Estimate Value Exemption Exemption Tax Purpose Full Value Estimate

PROPERTY TAXES	<u>S</u>	m.4.1m. r.	% Change From	Taxable Assessed Value or Units	Rates per \$1000	TT: A 4
Taxing Purpose		Total Tax Levy	<u>Prior Year</u>		<u>or per Unit</u>	Tax Amount
County Tax - 2017		54,596,538	2.2	50,800.00	12.855235	653.05
Town Tax - 2017		609,801	10.4	50,800.00	5.099040	259.03
Fire	TOTAL	55,000	1.0	50,800.00	1.249200	63.46
If 65 or over, and this	is your primar	ry residence, you may be				
eligible for a Sr. Citizen exemption. You must apply by 3/1.						

Property description(s): 62 04 07

PENALTY SCHEDULE	renaity/interest	Amount	Total Due
Due By: 01/31/2017	0.00	975.54	975.54
02/28/2017	9.76	975.54	985.30
03/31/2017	19.51	975.54	995.05

TOTAL TAXES DUE

\$975.54

Apply For Third Party Notification By: 11/01/2017

## CHECK BOX [ ] AND RETURN ENTIRE BILL FOR RECEIPT

Bill No. 000344 2017 TOWN & COUNTY TAXES 046000 45.001-2-3.2 RECEIVER'S STUB Mansfield Town of: Pay By: 01/31/2017 **Bank Code** 0.00 975.54 975.54 School: Catt-LV Central 02/28/2017 9.76 975.54 985.30 Property Address: TOTAL TAXES DUE 7369 Jersey Hollow Rd 03/31/2017 19.51 975.54 995.05 \$975.54

Green Albert Green Patricia 7369 Jersey Hollow Rd Little Valley, NY 14755



\* For Fiscal Year 01/01/2017 to 12/31/2017

\* Warrant Date 01/01/2017

Bill No. Sequence No.

000345 316

Page No.

1 of 1

### MAKE CHECKS PAYABLE TO:

Betty Jane Horning, Collector Town of Mansfield 7691 Toad Hollow Rd Little Valley, NY 14755 716-938-9360 716-257-9288

### TO PAY IN PERSON

Monday 9:30AM-3:30PM Thursday 5PM-8PM Saturday 9AM-1PM At Mansfield Town Hall 7691 Toad Hollow Rd

Green Charles E III 7065 Hinman Hollow Rd Ellicottville, NY 14731

# SWIS S/B/L ADDRESS & LEGAL DESCRIPTION & CK DIGIT

37.003-1-32.1 046000 Address: Poverty Hill Rd Town of: Mansfield Ellicottville Cent School:

NYS Tax & Finance School District Code:

29,800

100.00

29,800

323 - Vacant rural Roll Sect. 1 26.50

Parcel Acreage: Account No.

**Estimated State Aid:** 

**Bank Code** 

CNTY 21,300,484

TOWN 143,891

## PROPERTY TAXPAYER'S BILL OF RIGHTS

The Total Assessed Value of this property is:

The Uniform Percentage of Value used to establish assessments in your municipality was:

The assessor estimates the Full Market Value of this property as of July 1, 2015 was:

If you feel your assessment is too high, you have the right to seek a reduction in the future. For further information, please talk to your assessor or go to www.cattco.org/real\_property. Please note that the period for filing complaints

on the above assessment has passed. Value Tax Purpose Full Value Estimate Value Exemption Exemption Tax Purpose Full Value Estimate

PROPERTY TAXES <u>Taxing Purpose</u>	Total Tax Levy	% Change From <u>Prior Year</u>	Taxable Assessed Value or Units	Rates per \$1000 or per Unit	Tax Amount	
County Tax - 2017	54,596,538	2.2	29,800.00	12.855235	383.09	
Town Tax - 2017	609,801	10.4	29,800.00	5.099040	151.95	
School Relevy					275.17	
Fire TO	TAL 55,000	1.0	29,800.00	1.249200	37.23	
If 65 or over, and this is your primary residence, you may be						

eligible for a Sr. Citizen exemption. You must apply by 3/1. For more information, call your assessor at 716/307-3959 Taxes from one or more prior levies remain due and owing. For payment information contact the County Treasurers Office at 716/701-3296 or 716/938-2290.

CONTINUED FAILURE TO PAY ALL OF THE TAXES LEVIED AGAINST THE PROPERTY WILL RESULT IN THE LOSS OF YOUR PROPERTY.

Property description(s): 06 04 07

PENALTY SCHEDULE	Penalty/Interest	<b>Amount</b>	<b>Total Due</b>
Due By: 01/31/2017	0.00	847.44	847.44
02/28/2017	8.47	847.44	855.91
03/31/2017	16.95	847.44	864.39

TOTAL TAXES DUE

\$847,44

Apply For Third Party Notification By: 11/01/2017

## CHECK BOX [ ] AND RETURN ENTIRE BILL FOR RECEIPT

Mansfield Town of: School: Ellicottville Cent Property Address:

Poverty Hill Rd

Green Charles E III 7065 Hinman Hollow Rd Ellicottville, NY 14731

2017 TOWN & COUNTY TAXES RECEIVER'S STUB Pay By: 01/31/2017 0.00

847.44 847.44 02/28/2017 8.47 847.44 855.91 03/31/2017 16.95 847.44 864.39

Bill No. 000345 046000 37.003-1-32.1

**Bank Code** 

TOTAL TAXES DUE \$847.44

\*\* Prior Taxes Due \*\*



\* For Fiscal Year 01/01/2017 to 12/31/2017

\* Warrant Date 01/01/2017

Bill No. Sequence No.

000346 317

Page No. 1 of 1

#### MAKE CHECKS PAYABLE TO: TO PAY IN PERSON

Betty Jane Horning, Collector Town of Mansfield 7691 Toad Hollow Rd Little Valley, NY 14755 716-938-9360 716-257-9288

Monday 9:30AM-3:30PM Thursday 5PM-8PM Saturday 9AM-1PM At Mansfield Town Hall 7691 Toad Hollow Rd

Green Charles E III 7065 Hinman Hollow Rd Ellicottville, NY 14731

# SWIS S/B/L ADDRESS & LEGAL DESCRIPTION & CK DIGIT

37.003-1-33 046000

Address: 7065 Hinman Hollow Rd

Town of: Mansfield Ellicottville Cent School:

NYS Tax & Finance School District Code:

270 - Mfg housing Roll Sect. 1

Parcel Acreage:

Account No.

2.00

**Bank Code** 

CNTY 21,300,484 **Estimated State Aid:** 104,000

TOWN 143,891

PROPERTY TAXPAYER'S BILL OF RIGHTS The Total Assessed Value of this property is:

The Uniform Percentage of Value used to establish assessments in your municipality was:

100.00

The assessor estimates the Full Market Value of this property as of July 1, 2015 was: 104,000 If you feel your assessment is too high, you have the right to seek a reduction in the future. For further information,

please talk to your assessor or go to www.cattco.org/real\_property. Please note that the period for filing complaints on the above assessment has passed.

Value Tax Purpose Full Value Estimate Value Exemption Exemption Tax Purpose Full Value Estimate

I	PROPERTY TAXES	<u>S</u>		% Change From	Taxable Assessed Value or Units	Rates per \$1000	
	Taxing Purpose		Total Tax Levy	Prior Year		or per Unit	Tax Amount
(	County Tax - 2017		54,596,538	2.2	104,000.00	12.855235	1,336.94
7	Town Tax - 2017		609,801	10.4	104,000.00	5.099040	530.30
I	Fire	TOTAL	55,000	1.0	104,000.00	1.249200	129.92
1	If 65 or over and this	ic vour primary	rasidanca vou may ha				

If 65 or over, and this is your primary residence, you may be eligible for a Sr. Citizen exemption. You must apply by 3/1. For more information, call your assessor at 716/307-3959 Taxes from one or more prior levies remain due and owing. For payment information contact the County Treasurers

Office at 716/701-3296 or 716/938-2290.

CONTINUED FAILURE TO PAY ALL OF THE TAXES LEVIED AGAINST THE PROPERTY WILL RESULT IN THE LOSS OF YOUR PROPERTY.

Property description(s): 06 04 07

Penaity/Interest	Amount	<u> 1 otai Due</u>
0.00	1,997.16	1,997.16
19.97	1,997.16	2,017.13
39.94	1,997.16	2,037.10
	<b>0.00</b> 19.97	0.00 1,997.16 19.97 1,997.16

TOTAL TAXES DUE

\$1,997.16

Apply For Third Party Notification By: 11/01/2017

Ellicottville Cent

7065 Hinman Hollow Rd

## CHECK BOX [ ] AND RETURN ENTIRE BILL FOR RECEIPT

2017 TOWN & COUNTY TAXES RECEIVER'S STUB Mansfield Town of:

Pay By: 01/31/2017 0.00 1.997.16 02/28/2017 19.97 1,997.16 03/31/2017 39.94 1.997.16

1.997.16 2,017.13 2,037.10

Bill No. 000346 046000 37.003-1-33

**Bank Code** 

TOTAL TAXES DUE \$1,997.16

\*\* Prior Taxes Due \*\*

Green Charles E III 7065 Hinman Hollow Rd Ellicottville, NY 14731

School:

Property Address:



\* For Fiscal Year 01/01/2017 to 12/31/2017

\* Warrant Date 01/01/2017

Bill No. Sequence No.

000348

Page No.

318 1 of 1

## MAKE CHECKS PAYABLE TO:

Betty Jane Horning, Collector Town of Mansfield 7691 Toad Hollow Rd Little Valley, NY 14755 716-938-9360 716-257-9288

### TO PAY IN PERSON

Monday 9:30AM-3:30PM Thursday 5PM-8PM Saturday 9AM-1PM At Mansfield Town Hall 7691 Toad Hollow Rd

Green Dwavne D 6860 Toad Hollow Rd Little Valley, NY 14755

# SWIS S/B/L ADDRESS & LEGAL DESCRIPTION & CK DIGIT

45.003-1-12.4 046000

Address: 6860 Toad Hollow Rd

Town of: Mansfield Catt-LV Central School:

NYS Tax & Finance School District Code:

270 - Mfg housing Roll Sect. 1

Parcel Acreage: Account No.

2.10

**Bank Code** 

CNTY 21,300,484 **Estimated State Aid:** 

19,000

100.00

19,000

TOWN 143,891

PROPERTY TAXPAYER'S BILL OF RIGHTS

The Total Assessed Value of this property is:

The Uniform Percentage of Value used to establish assessments in your municipality was: The assessor estimates the Full Market Value of this property as of July 1, 2015 was:

If you feel your assessment is too high, you have the right to seek a reduction in the future. For further information, please talk to your assessor or go to www.cattco.org/real\_property. Please note that the period for filing complaints

on the above assessment has passed.

For more information, call your assessor at 716/307-3959

Value Tax Purpose Full Value Estimate Value Exemption Exemption Tax Purpose Full Value Estimate

PROPERTY TAXES		% Change From	Taxable Assessed Value or Units	Rates per \$1000	
Taxing Purpose	Total Tax Levy	Prior Year	Tunuse Tablessed Value of Chills	or per Unit	Tax Amount
County Tax - 2017	54,596,538	2.2	19,000.00	12.855235	244.25
Town Tax - 2017	609,801	10.4	19,000.00	5.099040	96.88
L.v. Fire Protection TOTAL	21,500	0.0	19,000.00	.696210	13.23
If 65 or over, and this is your primary residence, you may be					
eligible for a Sr. Citizen exemption	on. You must apply by 3/1.				

Property description(s): 60 04 07

Penalty/Interest	<u>Amount</u>	Total Due
0.00	354.36	354.36
3.54	354.36	357.90
7.09	354.36	361.45
	<b>0.00</b> 3.54	0.00     354.36       3.54     354.36

TOTAL TAXES DUE

\$354.36

Apply For Third Party Notification By: 11/01/2017

# CHECK BOX [ ] AND RETURN ENTIRE BILL FOR RECEIPT

Bill No. 000348 2017 TOWN & COUNTY TAXES 046000 45.003-1-12.4 RECEIVER'S STUB Mansfield Town of: Pay By: 01/31/2017 **Bank Code** 0.00 354.36 354.36 School: Catt-LV Central 02/28/2017 3.54 354.36 357.90 Property Address: 6860 Toad Hollow Rd TOTAL TAXES DUE 03/31/2017 7.09 354.36 361.45 \$354.36

Green Dwayne D 6860 Toad Hollow Rd Little Valley, NY 14755



\* For Fiscal Year 01/01/2017 to 12/31/2017

MAKE CHECKS PAYABLE TO:

\* Warrant Date 01/01/2017

Bill No. Sequence No.

000349 319

Page No.

1 of 1

#### SWIS S/B/L ADDRESS & LEGAL DESCRIPTION & CK DIGIT TO PAY IN PERSON

Betty Jane Horning, Collector Town of Mansfield 7691 Toad Hollow Rd Little Valley, NY 14755 716-938-9360 716-257-9288

Monday 9:30AM-3:30PM Thursday 5PM-8PM Saturday 9AM-1PM At Mansfield Town Hall 7691 Toad Hollow Rd

Green Justin Green Deanndrea 7619 Burroughs Rd Little Valley, NY 14755

36.004-1-33.4 046000 Address: 7619 Burroughs Rd Town of: Mansfield Catt-LV Central School:

NYS Tax & Finance School District Code: Roll Sect. 1

112 - Dairy farm Parcel Acreage: 18.65

65,000

Account No. 0056

**Bank Code** 

CNTY 21,300,484 **Estimated State Aid:** 

TOWN 143,891

PROPERTY TAXPAYER'S BILL OF RIGHTS The Total Assessed Value of this property is:

The Uniform Percentage of Value used to establish assessments in your municipality was: 100.00 The assessor estimates the Full Market Value of this property as of July 1, 2015 was: 65,000

If you feel your assessment is too high, you have the right to seek a reduction in the future. For further information, please talk to your assessor or go to www.cattco.org/real\_property. Please note that the period for filing complaints on the above assessment has passed.

Value Tax Purpose Full Value Estimate Value Exemption Exemption Tax Purpose Full Value Estimate Ag Dist 821 CO/TOWN/SCH 821

PROPERTY TAXES <u>Taxing Purpose</u>		Total Tax Levy	% Change From <u>Prior Year</u>	Taxable Assessed Value or Units	Rates per \$1000 or per Unit	Tax Amount
County Tax - 2017		54,596,538	2.2	64,179.00	12.855235	825.04
Town Tax - 2017		609,801	10.4	64,179.00	5.099040	327.25
Fire	TOTAL	55,000	1.0	65,000.00	1.249200	81.20
If 65 or over, and this is	your primar	y residence, you may be				
eligible for a Sr. Citizen exemption. You must apply by 3/1.						

MAY BE SUBJECT TO PAYMENT UNDER AG DIST LAW UNTIL 2020

For more information, call your assessor at 716/307-3959

Property description(s): 39 04 07

PENALTY SCHEDULE	Penalty/Interest	Amount	Total Due	7
Due By: 01/31/2017	0.00	1,233.49	1,233.49	T
02/28/2017	12.33	1,233.49	1,245.82	
03/31/2017	24.67	1,233.49	1,258.16	

ΓΟΤΑL TAXES DUE

\$1,233.49

Apply For Third Party Notification By: 11/01/2017

## CHECK BOX [ ] AND RETURN ENTIRE BILL FOR RECEIPT

Bill No. 000349 2017 TOWN & COUNTY TAXES 046000 36.004-1-33.4 RECEIVER'S STUB Mansfield Town of: Pay By: 01/31/2017 **Bank Code** 0.00 1.233.49 1,233,49 School: Catt-LV Central 02/28/2017 12.33 1,233.49 1,245.82 Property Address: 7619 Burroughs Rd TOTAL TAXES DUE 03/31/2017 24.67 1,233.49 1,258.16 \$1,233.49

Green Justin Green Deanndrea 7619 Burroughs Rd Little Valley, NY 14755



\* For Fiscal Year 01/01/2017 to 12/31/2017

\* Warrant Date 01/01/2017

Bill No. Sequence No.

000350 320

Page No. 1 of 1

# MAKE CHECKS PAYABLE TO:

Betty Jane Horning, Collector Town of Mansfield 7691 Toad Hollow Rd Little Valley, NY 14755 716-938-9360 716-257-9288

### TO PAY IN PERSON

Monday 9:30AM-3:30PM Thursday 5PM-8PM Saturday 9AM-1PM At Mansfield Town Hall 7691 Toad Hollow Rd

# SWIS S/B/L ADDRESS & LEGAL DESCRIPTION & CK DIGIT

46.003-1-32 046000

Address: 6710 Hencoop Hollow Rd

Town of: Mansfield Ellicottville Cent School:

NYS Tax & Finance School District Code:

270 - Mfg housing Roll Sect. 1

1.00

Parcel Acreage: Account No.

**Bank Code** 

CNTY 21,300,484 **Estimated State Aid:** 43,400

TOWN 143,891

PROPERTY TAXPAYER'S BILL OF RIGHTS

Green Melvin

Green Virginia

6710 Hencoop Hollow Rd

Ellicottville, NY 14731

The Total Assessed Value of this property is:

The Uniform Percentage of Value used to establish assessments in your municipality was: 100.00 The assessor estimates the Full Market Value of this property as of July 1, 2015 was: 43,400

If you feel your assessment is too high, you have the right to seek a reduction in the future. For further information, please talk to your assessor or go to www.cattco.org/real\_property. Please note that the period for filing complaints on the above assessment has passed.

Value Tax Purpose Full Value Estimate Value Tax Purpose Exemption Exemption Full Value Estimate Aged C/t/s 8,680 COUNTY 8,680 Aged C/t/s 8.680 TOWN 8,680

PROPERTY TAXES			% Change From	Taxable Assessed Value or Units	Rates per \$1000	
Taxing Purpose	<u>Tota</u>	al Tax Levy	Prior Year		<u>or per Unit</u>	Tax Amount
County Tax - 2017		54,596,538	2.2	34,720.00	12.855235	446.33
Town Tax - 2017		609,801	10.4	34,720.00	5.099040	177.04
Evil Fire Protection T	TOTAL	24,291	0.0	43,400.00	.525293	22.80
If 65 or over, and this is	your primary reside	nce, you may be				
eligible for a Sr. Citizen	exemption. You m	ust apply by 3/1.				
For more information, ca	all your assessor at 7	716/307-3959				

Property description(s): 11 04 07

PENALTY SCHEDULE	renaity/interest	Amount	1 otal Due
Due By: 01/31/2017	0.00	646.17	646.17
02/28/2017	6.46	646.17	652.63
03/31/2017	12.92	646.17	659.09

TOTAL TAXES DUE

\$646.17

Apply For Third Party Notification By: 11/01/2017

## CHECK BOX [ ] AND RETURN ENTIRE BILL FOR RECEIPT

Bill No. 000350 2017 TOWN & COUNTY TAXES 046000 RECEIVER'S STUB 46.003-1-32 Mansfield Town of: Pay By: 01/31/2017 **Bank Code** 0.00 646.17 646.17 School: Ellicottville Cent 02/28/2017 6.46 646.17 652.63 Property Address: TOTAL TAXES DUE 6710 Hencoop Hollow Rd 03/31/2017 12.92 646.17 659.09 \$646.17

Green Melvin Green Virginia 6710 Hencoop Hollow Rd Ellicottville, NY 14731



\* For Fiscal Year 01/01/2017 to 12/31/2017

\* Warrant Date 01/01/2017

Bill No. Sequence No. Page No.

000351

321 1 of 1

### MAKE CHECKS PAYABLE TO:

Betty Jane Horning, Collector Town of Mansfield 7691 Toad Hollow Rd Little Valley, NY 14755 716-938-9360 716-257-9288

### TO PAY IN PERSON

Monday 9:30AM-3:30PM Thursday 5PM-8PM Saturday 9AM-1PM At Mansfield Town Hall 7691 Toad Hollow Rd

Grover Charles A Grover Beverly 4864 Rte 353

Salamanca, NY 14779-9709

# SWIS S/B/L ADDRESS & LEGAL DESCRIPTION & CK DIGIT

046000 37.003-1-54

Address: 7721 Otto-Maples Rd

Town of: Mansfield Ellicottville Cent School:

NYS Tax & Finance School District Code:

210 - 1 Family Res Roll Sect. 1 **Parcel Dimensions:** 68.00 X 165.00

Account No.

**Bank Code** 

CNTY 21,300,484 **Estimated State Aid:** 36,500

100.00

36,500

TOWN 143,891

PROPERTY TAXPAYER'S BILL OF RIGHTS

The Total Assessed Value of this property is:

The Uniform Percentage of Value used to establish assessments in your municipality was: The assessor estimates the Full Market Value of this property as of July 1, 2015 was:

If you feel your assessment is too high, you have the right to seek a reduction in the future. For further information, please talk to your assessor or go to www.cattco.org/real\_property. Please note that the period for filing complaints

on the above assessment has passed. Value Tax Purnose Exemption

on the above as	sessinent na	is passeu.					
<b>Exemption</b>	<u>Value</u>	Tax Purpose	Full Value Estimate	<u>Exemption</u>	<u>Value</u>	Tax Purpose	Full Value Estimate

PROPERTY TAXES <u>Taxing Purpose</u>	Total Tax Levy	% Change From <u>Prior Year</u>	Taxable Assessed Value or Units	Rates per \$1000 or per Unit	Tax Amount
County Tax - 2017	54,596,538	2.2	36,500.00	12.855235	469.22
Town Tax - 2017	609,801	10.4	36,500.00	5.099040	186.11
School Relevy					337.04
Fire TOTAL	55,000	1.0	36,500.00	1.249200	45.60
If 65 or over, and this is your prin	nary residence, you may be				

eligible for a Sr. Citizen exemption. You must apply by 3/1. For more information, call your assessor at 716/307-3959 Taxes from one or more prior levies remain due and owing. For payment information contact the County Treasurers

Office at 716/701-3296 or 716/938-2290.

CONTINUED FAILURE TO PAY ALL OF THE TAXES LEVIED AGAINST THE PROPERTY WILL RESULT IN THE LOSS OF YOUR PROPERTY.

Property description(s): 28 04 07

	<u> 1 otai Due</u>	Amount	Penaity/Interest	PENALTY SCHEDULE
57 T(	1,037.97	1,037.97	0.00	Due By: 01/31/2017
5	1,048.35	1,037.97	10.38	02/28/2017
3	1,058.73	1,037.97	20.76	03/31/2017
	,	,		

OTAL TAXES DUE

\$1,037.97

000351

\$1,037.97

37.003-1-54

Apply For Third Party Notification By: 11/01/2017

Ellicottville Cent

7721 Otto-Maples Rd

# CHECK BOX [ ] AND RETURN ENTIRE BILL FOR RECEIPT

2017 TOWN & COUNTY TAXES RECEIVER'S STUB Mansfield Town of:

Pay By: 01/31/2017 0.00 1.037.97 1.037.97 02/28/2017 10.38 1,037.97 1,048.35 03/31/2017 20.76 1.037.97 1,058.73

\*\* Prior Taxes Due \*\*

TOTAL TAXES DUE

Bill No.

046000

**Bank Code** 

Grover Beverly 4864 Rte 353

Grover Charles A Salamanca, NY 14779-9709

School:

Property Address:

\* For Fiscal Year 01/01/2017 to 12/31/2017

\* Warrant Date 01/01/2017

Bill No. Sequence No.

000352 322

Page No. 1 of 1

# MAKE CHECKS PAYABLE TO:

Betty Jane Horning, Collector Town of Mansfield 7691 Toad Hollow Rd Little Valley, NY 14755 716-938-9360 716-257-9288

### TO PAY IN PERSON

Monday 9:30AM-3:30PM Thursday 5PM-8PM Saturday 9AM-1PM At Mansfield Town Hall 7691 Toad Hollow Rd

# SWIS S/B/L ADDRESS & LEGAL DESCRIPTION & CK DIGIT

46.001-1-24.1 046000

Address: 7245 Ellicottville-Maples Rd

Town of: Mansfield Ellicottville Cent School:

NYS Tax & Finance School District Code:

314 - Rural vac<10 Roll Sect. 1

Parcel Acreage: 2.34 Account No.

**Bank Code** 

CNTY 21,300,484 **Estimated State Aid:** 

TOWN 143,891 12,000

PROPERTY TAXPAYER'S BILL OF RIGHTS

Grundy Judith Levin

730 Parkside Ave Buffalo, NY 14216

The Total Assessed Value of this property is:

For more information, call your assessor at 716/307-3959

The Uniform Percentage of Value used to establish assessments in your municipality was: 100.00 The assessor estimates the Full Market Value of this property as of July 1, 2015 was: 12,000

If you feel your assessment is too high, you have the right to seek a reduction in the future. For further information, please talk to your assessor or go to www.cattco.org/real\_property. Please note that the period for filing complaints on the above assessment has passed.

Value Tax Purpose Full Value Estimate Value Tax Purpose Full Value Estimate Exemption Exemption

PROPERTY TAXE	<u>S</u>		% Change From	Taxable Assessed Value or Units	Rates per \$1000	
Taxing Purpose		Total Tax Levy	Prior Year	Tunus Tabbesseu Vuide 62 Cinus	or per Unit	Tax Amount
County Tax - 2017		54,596,538	2.2	12,000.00	12.855235	154.26
Town Tax - 2017		609,801	10.4	12,000.00	5.099040	61.19
Fire	TOTAL	55,000	1.0	12,000.00	1.249200	14.99
If 65 or over, and this	s is your prima	ry residence, you may be				
eligible for a Sr. Citiz	zen exemption.	You must apply by 3/1.				

Property description(s): 21 04 07 Ff 650.0

PENALTY SCHEDULE	Penalty/Interest	<u>Amount</u>	Total Due
Due By: 01/31/2017	0.00	230.44	230.44
02/28/2017	2.30	230.44	232.74
03/31/2017	4.61	230.44	235.05

TOTAL TAXES DUE

\$230.44

Apply For Third Party Notification By: 11/01/2017

### CHECK BOX [ ] AND RETURN ENTIRE BILL FOR RECEIPT

		2017 TOWN & (	COUNTY TA	XES		Bill No.	000352
Town of:	Mansfield	RECEIVER'S	STUB			046000	46.001-1-24.1
School:	Ellicottville Cent	Pay By: 01/31/2017	0.00	230.44	230.44	Bank Cod	e
Property Address:	7245 Ellicottville-Maples Rd	02/28/2017	2.30	230.44	232.74	TOTAL	TAXES DUE
		03/31/2017	4.61	230.44	235.05		\$230.44

Grundy Judith Levin 730 Parkside Ave Buffalo, NY 14216



\* For Fiscal Year 01/01/2017 to 12/31/2017

\* Warrant Date 01/01/2017

Bill No. Sequence No.

000353 323

Page No. 323

### MAKE CHECKS PAYABLE TO:

Betty Jane Horning, Collector Town of Mansfield 7691 Toad Hollow Rd Little Valley, NY 14755 716-938-9360 716-257-9288

### TO PAY IN PERSON

Monday 9:30AM-3:30PM Thursday 5PM-8PM Saturday 9AM-1PM At Mansfield Town Hall 7691 Toad Hollow Rd

Gulczewski Anthony 165 Willowdale Dr

West Seneca, NY 14227-3572

# SWIS S/B/L ADDRESS & LEGAL DESCRIPTION & CK DIGIT

 046000
 36.004-1-28.1

 Address:
 7920 Cross Rd

 Town of:
 Mansfield

 School:
 Catt-LV Central

NYS Tax & Finance School District Code:

47,000

100.00

47,000

270 - Mfg housing Roll Sect. 1
Parcel Acreage: 31.65

Parcel Acreage: Account No. 0185

Account No. 0183

**Bank Code** 

**Estimated State Aid:** CNTY 21,300,484

TOWN 143,891

PROPERTY TAXPAYER'S BILL OF RIGHTS
The Total Assessed Value of this property is:

The **Uniform Percentage of Value** used to establish assessments in your municipality was:

The assessor estimates the **Full Market Value** of this property **as of July 1, 2015 was:** 

If you feel your assessment is too high, you have the right to seek a reduction in the future. For further information, please talk to your assessor or go to www.cattco.org/real\_property. Please note that the period for filing complaints

on the above assessment has passed.

<b>Exemption</b>	<u>Value</u>	Tax Purpose	Full Value Estimate	<u>Exemption</u>	<u>Value</u>	Tax Purpose	Full Value Estimate

PROPERTY TAXE Taxing Purpose	<u>S</u>	Total Tax Levy	% Change From <u>Prior Year</u>	Taxable Assessed Value or Units	Rates per \$1000 or per Unit	Tax Amount
County Tax - 2017		54,596,538	2.2	47,000.00	12.855235	604.20
Town Tax - 2017		609,801	10.4	47,000.00	5.099040	239.65
Fire	TOTAL	55,000	1.0	47,000.00	1.249200	58.71
If 65 or over, and thi	s is your prima	ry residence, you may be				
eligible for a Sr. Citi	zen exemption.	You must apply by 3/1.				
For more information	n, call your ass	essor at 716/307-3959				

Property description(s): 39 04 07 Barn, Metal Shed PENALTY SCHEDULE Penalty/Interest Amount **Total Due** Due By: 01/31/2017 0.00 902.56 902.56 02/28/2017 9.03 902.56 911.59 03/31/2017 18.05 902.56 920.61

TOTAL TAXES DUE

\$902.56

Apply For Third Party Notification By: 11/01/2017

Taxes paid by \_\_\_\_\_CA CH

## CHECK BOX [ ] AND RETURN ENTIRE BILL FOR RECEIPT

Bill No. 000353 2017 TOWN & COUNTY TAXES 046000 36.004-1-28.1 RECEIVER'S STUB Mansfield Town of: Pay By: 01/31/2017 **Bank Code** 0.00 902.56 902.56 School: Catt-LV Central 02/28/2017 9.03 902.56 911.59 Property Address: 7920 Cross Rd TOTAL TAXES DUE 03/31/2017 18.05 902.56 920.61 \$902.56

Gulczewski Anthony 165 Willowdale Dr West Seneca, NY 14227-3572



\* For Fiscal Year 01/01/2017 to 12/31/2017

\* Warrant Date 01/01/2017

Bill No. Sequence No.

000354 324

Page No. 1 of 1

## MAKE CHECKS PAYABLE TO:

Betty Jane Horning, Collector Town of Mansfield 7691 Toad Hollow Rd Little Valley, NY 14755 716-938-9360 716-257-9288

### TO PAY IN PERSON

Monday 9:30AM-3:30PM Thursday 5PM-8PM Saturday 9AM-1PM At Mansfield Town Hall 7691 Toad Hollow Rd

Gulczewski Anthony 165 Willowdale Dr

West Seneca, NY 14227-3572

# SWIS S/B/L ADDRESS & LEGAL DESCRIPTION & CK DIGIT

36.004-1-29.2 046000 Address: Cross Rd Town of: Mansfield Catt-LV Central School:

NYS Tax & Finance School District Code:

15.500

100.00

15.500

314 - Rural vac<10 Roll Sect. 1 6.49

Parcel Acreage:

Account No.

**Estimated State Aid:** 

**Bank Code** 

CNTY 21,300,484

TOWN 143,891

PROPERTY TAXPAYER'S BILL OF RIGHTS

The Total Assessed Value of this property is:

For more information, call your assessor at 716/307-3959

The Uniform Percentage of Value used to establish assessments in your municipality was: The assessor estimates the Full Market Value of this property as of July 1, 2015 was:

If you feel your assessment is too high, you have the right to seek a reduction in the future. For further information, please talk to your assessor or go to www.cattco.org/real\_property. Please note that the period for filing complaints on the above assessment has passed.

Value Tax Purpose Full Value Estimate Value Exemption Exemption Tax Purpose Full Value Estimate

PROPERTY TAXES	<u>S</u>		% Change From	Taxable Assessed Value or Units	Rates per \$1000	
Taxing Purpose		Total Tax Levy	Prior Year	14.14.70 125505504 V 4.140 02 C 12.145	or per Unit	Tax Amount
County Tax - 2017		54,596,538	2.2	15,500.00	12.855235	199.26
Town Tax - 2017		609,801	10.4	15,500.00	5.099040	79.04
Fire	TOTAL	55,000	1.0	15,500.00	1.249200	19.36
If 65 or over, and this	is your prima	ry residence, you may be				
eligible for a Sr. Citiz	en exemption.	You must apply by 3/1.				

Property description(s): 39 04 07

PENALTY SCHEDULE	Penaity/Interest	<u>Amount</u>	Total Due
Due By: 01/31/2017	0.00	297.66	297.66
02/28/2017	2.98	297.66	300.64
03/31/2017	5.95	297.66	303.61

TOTAL TAXES DUE

\$297.66

Apply For Third Party Notification By: 11/01/2017

### CHECK BOX [ ] AND RETURN ENTIRE BILL FOR RECEIPT

Bill No. 000354 2017 TOWN & COUNTY TAXES 046000 36.004-1-29.2 RECEIVER'S STUB Mansfield Town of: Pay By: 01/31/2017 **Bank Code** 0.00 297.66 297.66 Catt-LV Central School: 02/28/2017 2.98 297.66 300.64 Property Address: Cross Rd TOTAL TAXES DUE 03/31/2017 5.95 297.66 303.61 \$297.66

Gulczewski Anthony 165 Willowdale Dr West Seneca, NY 14227-3572



\* For Fiscal Year 01/01/2017 to 12/31/2017

\* Warrant Date 01/01/2017

Bill No. Sequence No. Page No.

000355

1 of 1

325

# MAKE CHECKS PAYABLE TO:

Betty Jane Horning, Collector Town of Mansfield 7691 Toad Hollow Rd Little Valley, NY 14755 716-938-9360 716-257-9288

### TO PAY IN PERSON

Monday 9:30AM-3:30PM Thursday 5PM-8PM Saturday 9AM-1PM At Mansfield Town Hall 7691 Toad Hollow Rd

Gulczewski Valerian J III 15404 N 15th St Lutz, FL 33549

## SWIS S/B/L ADDRESS & LEGAL DESCRIPTION & CK DIGIT

45.002-1-32 046000

Address: 7191 California Hill Rd

Town of: Mansfield Ellicottville Cent School:

NYS Tax & Finance School District Code:

271 - Mfg housings Roll Sect. 1

10.23

Parcel Acreage: Account No.

**Bank Code** 

CNTY 21,300,484 **Estimated State Aid:** 26,500

100.00

26,500

TOWN 143,891

PROPERTY TAXPAYER'S BILL OF RIGHTS

The Total Assessed Value of this property is:

For more information, call your assessor at 716/307-3959

The Uniform Percentage of Value used to establish assessments in your municipality was: The assessor estimates the Full Market Value of this property as of July 1, 2015 was:

If you feel your assessment is too high, you have the right to seek a reduction in the future. For further information, please talk to your assessor or go to www.cattco.org/real\_property. Please note that the period for filing complaints on the above assessment has passed.

Value Tax Purpose Full Value Estimate Value Exemption Exemption Tax Purpose Full Value Estimate

PROPERTY TAX Taxing Purpose	<u>ES</u>	<u>Total Tax Levy</u>	% Change From <u>Prior Year</u>	Taxable Assessed Value or Units	Rates per \$1000 or per Unit	Tax Amount	
County Tax - 2017		54,596,538	2.2	26,500.00	12.855235	340.66	
Town Tax - 2017		609,801	10.4	26,500.00	5.099040	135.12	
Fire	TOTAL	55,000	1.0	26,500.00	1.249200	33.10	
If 65 or over, and this is your primary residence, you may be							
eligible for a Sr. Citizen exemption. You must apply by 3/1.							

Property description(s): 37 04 07

Penalty/Interest	<u>Amount</u>	Total Due	
0.00	508.88	508.88	
5.09	508.88	513.97	
10.18	508.88	519.06	
	<b>0.00</b> 5.09	<b>0.00 508.88</b> 5.09 508.88	

TOTAL TAXES DUE

\$508.88

Apply For Third Party Notification By: 11/01/2017

### CHECK BOX [ ] AND RETURN ENTIRE BILL FOR RECEIPT

Bill No. 000355 2017 TOWN & COUNTY TAXES 046000 RECEIVER'S STUB 45.002-1-32 Mansfield Town of: Pay By: 01/31/2017 **Bank Code** 0.00 508.88 508.88 School: Ellicottville Cent 02/28/2017 5.09 508.88 513.97 Property Address: 7191 California Hill Rd TOTAL TAXES DUE 03/31/2017 10.18 508.88 519.06 \$508.88

Gulczewski Valerian J III 15404 N 15th St Lutz, FL 33549



\* For Fiscal Year 01/01/2017 to 12/31/2017

\* Warrant Date 01/01/2017

Bill No. Sequence No. Page No. 000356 326

326 1 of 1

SWIS S/B/L ADDRESS & LEGAL DESCRIPTION & CK DIGIT

**MAKE CHECKS PAYABLE TO:** 

Betty Jane Horning, Collector Town of Mansfield 7691 Toad Hollow Rd Little Valley, NY 14755 716-938-9360 716-257-9288 TO PAY IN PERSON

Monday 9:30AM-3:30PM
Thursday 5PM-8PM
Saturday 9AM-1PM
At Mansfield Town Hall
7691 Toad Hollow Rd

Hacker Timothy C Hacker Kelly M 5848 Ainslee Ln Lakeview, NY 14085 046000 46.003-1-43.1
Address: Watson Rd
Town of: Mansfield
School: Ellicottville Cent

NYS Tax & Finance School District Code: 322 - Rural vac>10 Roll Sect. 1

Parcel Acreage: 18.60

43,600

Account No. 0177

Account No. 01//

**Bank Code** 

**Estimated State Aid:** 

CNTY 21,300,484

TOWN 143,891

PROPERTY TAXPAYER'S BILL OF RIGHTS

The Total Assessed Value of this property is:

The **Uniform Percentage of Value** used to establish assessments in your municipality was: 100.00
The assessor estimates the **Full Market Value** of this property **as of July 1, 2015 was:** 43,600

If you feel your assessment is too high, you have the right to seek a reduction in the future. For further information, please talk to your assessor or go to www.cattco.org/real\_property. Please note that the period for filing complaints

on the above assessment has passed.

For more information, call your assessor at 716/307-3959

<u>Exemption</u> <u>Value Tax Purpose</u> <u>Full Value Estimate</u> <u>Exemption</u> <u>Value Tax Purpose</u> <u>Full Value Estimate</u>

PROPERTY TAXES			% Change From	Taxable Assessed Value or Units	Rates per_\$1000			
Taxing Purpose		Total Tax Levy	<u>Prior Year</u>		<u>or per Unit</u>	Tax Amount		
County Tax - 2017		54,596,538	2.2	43,600.00	12.855235	560.49		
Town Tax - 2017		609,801	10.4	43,600.00	5.099040	222.32		
Evil Fire Protection	TOTAL	24,291	0.0	43,600.00	.525293	22.90		
If 65 or over, and this is your primary residence, you may be								
eligible for a Sr. Citize	eligible for a Sr. Citizen exemption. You must apply by 3/1.							

Property description(s): 19/11 04 07

Penalty/Interest	<u>Amount</u>	Total Due
0.00	805.71	805.71
8.06	805.71	813.77
16.11	805.71	821.82
	<b>0.00</b> 8.06	<b>0.00 805.71</b> 8.06 805.71

TOTAL TAXES DUE

\$805.71

Apply For Third Party Notification By: 11/01/2017

Taxes paid by \_\_\_\_\_CA CH

### CHECK BOX [ ] AND RETURN ENTIRE BILL FOR RECEIPT

Bill No. 000356 2017 TOWN & COUNTY TAXES 046000 46.003-1-43.1 RECEIVER'S STUB Mansfield Town of: Pay By: 01/31/2017 **Bank Code** 0.00 805.71 805.71 School: Ellicottville Cent 02/28/2017 8.06 805.71 813.77 Property Address: Watson Rd TOTAL TAXES DUE 03/31/2017 821.82 16.11 805.71 \$805.71

Hacker Timothy C Hacker Kelly M 5848 Ainslee Ln Lakeview, NY 14085



\* For Fiscal Year 01/01/2017 to 12/31/2017

\* Warrant Date 01/01/2017

Bill No. Sequence No.

000357 327

Page No. 1 of 1

### MAKE CHECKS PAYABLE TO:

Betty Jane Horning, Collector Town of Mansfield 7691 Toad Hollow Rd Little Valley, NY 14755 716-938-9360 716-257-9288

### TO PAY IN PERSON

Monday 9:30AM-3:30PM Thursday 5PM-8PM Saturday 9AM-1PM At Mansfield Town Hall 7691 Toad Hollow Rd

# SWIS S/B/L ADDRESS & LEGAL DESCRIPTION & CK DIGIT

046000 46.003-1-43.5Address: Woodard RdTown of: MansfieldSchool: Ellicottville Cent

NYS Tax & Finance School District Code:

312 - Vac w/imprv Roll Sect. 1

Parcel Acreage: 4.95 Account No. 0975

Account No. 09/3

**Bank Code** 

Estimated State Aid: CNTY 21,300,484

TOWN 143,891

PROPERTY TAXPAYER'S BILL OF RIGHTS
The Total Assessed Value of this property is:

Hacker Timothy C

Lakeview, NY 14085

Hacker Kelly M 5848 Ainslee Ln

The Total Assessed Value of this property is:

The **Uniform Percentage of Value** used to establish assessments in your municipality was:

100.00

The assessor estimates the **Full Market Value** of this property **as of July 1, 2015 was:**37,600

If you feel your assessment is too high, you have the right to seek a reduction in the future. For further information, please talk to your assessor or go to www.cattco.org/real\_property. Please note that the period for filing complaints

on the above assessment has passed.

For more information, call your assessor at 716/307-3959

<u>Exemption</u> <u>Value Tax Purpose</u> <u>Full Value Estimate</u> <u>Exemption</u> <u>Value Tax Purpose</u> <u>Full Value Estimate</u>

PROPERTY TAXES <u>Taxing Purpose</u>	Total Tax Levy	% Change From <u>Prior Year</u>	Taxable Assessed Value or Units	Rates per \$1000 or per Unit	Tax Amount		
County Tax - 2017	54,596,538	2.2	37,600.00	12.855235	483.36		
Town Tax - 2017	609,801	10.4	37,600.00	5.099040	191.72		
Evil Fire Protection TOTAL	24,291	0.0	37,600.00	.525293	19.75		
If 65 or over, and this is your primary residence, you may be							
eligible for a Sr. Citizen exemption. You must apply by 3/1.							

Property description(s): 19 04 07 Ff 300.00

PENALTY SCHEDULE	Penalty/Interest	Amount	<b>Total Due</b>
Due By: 01/31/2017	0.00	694.83	694.83
02/28/2017	6.95	694.83	701.78
03/31/2017	13.90	694.83	708.73

TOTAL TAXES DUE

\$694.83

Apply For Third Party Notification By: 11/01/2017

Taxes paid by \_\_\_\_\_CA CH

### CHECK BOX [ ] AND RETURN ENTIRE BILL FOR RECEIPT

		2017 TOWN & 0	COUNTY TA	XES		Bill No.	000357
Town of:	Mansfield	RECEIVER'S	S STUB			046000	46.003-1-43.5
School:	Ellicottville Cent	Pay By: 01/31/2017	0.00	694.83	694.83	Bank Coo	de
Property Address:	Woodard Rd	02/28/2017	6.95	694.83	701.78	TOTAL	TAXES DUE
		03/31/2017	13.90	694.83	708.73		\$694.83

Hacker Timothy C Hacker Kelly M 5848 Ainslee Ln Lakeview, NY 14085



\* For Fiscal Year 01/01/2017 to 12/31/2017

\* Warrant Date 01/01/2017

Bill No. Sequence No. Page No. 000358 328

328 1 of 1

### **MAKE CHECKS PAYABLE TO:**

Betty Jane Horning, Collector Town of Mansfield 7691 Toad Hollow Rd Little Valley, NY 14755 716-938-9360 716-257-9288

### TO PAY IN PERSON

Monday 9:30AM-3:30PM Thursday 5PM-8PM Saturday 9AM-1PM At Mansfield Town Hall 7691 Toad Hollow Rd

# SWIS S/B/L ADDRESS & LEGAL DESCRIPTION & CK DIGIT

046000 55.001-1-4.14Address: Woodard RdTown of: MansfieldSchool: Ellicottville Cent

NYS Tax & Finance School District Code:

Account No. 1061

Bank Code

**Estimated State Aid:** CNTY 21,300,484

33,000

TOWN 143,891

Full Value Estimate

PROPERTY TAXPAYER'S BILL OF RIGHTS

Hadighi Mehrdad

State College, PA 16803

Nazarian Shadi 348 Arbor Way

The Total Assessed Value of this property is:

For more information, call your assessor at 716/307-3959

The **Uniform Percentage of Value** used to establish assessments in your municipality was: 100.00
The assessor estimates the **Full Market Value** of this property **as of July 1, 2015 was:** 33,000

If you feel your assessment is too high, you have the right to seek a reduction in the future. For further information, please talk to your assessor or go to www.cattco.org/real\_property. Please note that the period for filing complaints on the above assessment has passed.

Exemption Value Tax Purpose Full Value Estimate Exemption Value Tax Purpose

PROPERTY TAXES			% Change From	Taxable Assessed Value or Units	Rates per \$1000		
Taxing Purpose		Total Tax Levy	Prior Year		or per Unit	Tax Amount	
County Tax - 2017		54,596,538	2.2	33,000.00	12.855235	424.22	
Town Tax - 2017		609,801	10.4	33,000.00	5.099040	168.27	
<b>Evil Fire Protection</b>	TOTAL	24,291	0.0	33,000.00	.525293	17.33	
If 65 or over, and this is your primary residence, you may be							
eligible for a Sr. Citizen exemption. You must apply by 3/1.							

Property description(s): 11 04 07

Penaity/Interest	<u>Amount</u>	<u> 1 otal Due</u>
0.00	609.82	609.82
6.10	609.82	615.92
12.20	609.82	622.02
	<b>0.00</b> 6.10	0.00         609.82           6.10         609.82

TOTAL TAXES DUE

\$609.82

Apply For Third Party Notification By: 11/01/2017

Taxes paid by \_\_\_\_\_CA CI

## CHECK BOX [ ] AND RETURN ENTIRE BILL FOR RECEIPT

Bill No. 000358 2017 TOWN & COUNTY TAXES 046000 55.001-1-4.14 RECEIVER'S STUB Mansfield Town of: Pay By: 01/31/2017 **Bank Code** 0.00 609.82 609.82 School: Ellicottville Cent 02/28/2017 6.10 609.82 615.92 Property Address: TOTAL TAXES DUE Woodard Rd 03/31/2017 609.82 622.02 12.20 \$609.82

Hadighi Mehrdad Nazarian Shadi 348 Arbor Way State College, PA 16803



\* For Fiscal Year 01/01/2017 to 12/31/2017

\* Warrant Date 01/01/2017

Bill No. Sequence No. Page No.

000359 329

1 of 1

MAKE CHECKS PAYABLE TO:

Betty Jane Horning, Collector Town of Mansfield 7691 Toad Hollow Rd Little Valley, NY 14755 716-938-9360 716-257-9288

TO PAY IN PERSON

Monday 9:30AM-3:30PM Thursday 5PM-8PM Saturday 9AM-1PM At Mansfield Town Hall 7691 Toad Hollow Rd

SWIS S/B/L ADDRESS & LEGAL DESCRIPTION & CK DIGIT

37.003-1-15 046000 Address: 7301 Plato Rd Town of: Mansfield Ellicottville Cent School:

NYS Tax & Finance School District Code:

210 - 1 Family Res Roll Sect. 1 1.15

Parcel Acreage: Account No.

**Bank Code** 

CNTY 21,300,484 **Estimated State Aid:** 

144,700

100.00

144,700

TOWN 143,891

PROPERTY TAXPAYER'S BILL OF RIGHTS

Hadley Janet 7301 Plato Rd

Hadley Frederick G

East Otto, NY 14729

The Total Assessed Value of this property is:

The Uniform Percentage of Value used to establish assessments in your municipality was: The assessor estimates the Full Market Value of this property as of July 1, 2015 was:

If you feel your assessment is too high, you have the right to seek a reduction in the future. For further information, please talk to your assessor or go to www.cattco.org/real\_property. Please note that the period for filing complaints on the above assessment has passed.

Value Tax Purpose Full Value Estimate Exemption Exemption Value Tax Purpose Full Value Estimate Vet Com Ct 20,000 COUNTY/TOWN 20,000 Vet Dis Ct 14.470 COUNTY/TOWN 14,470

PROPERTY TAXES Taxing Purpose	Total Tax Levy	% Change From Prior Year	Taxable Assessed Value or Units	Rates per \$1000 or per Unit	Toy Amount
Taxing Purpose	Total Tax Levy	rrior rear		or per Omi	Tax Amount
County Tax - 2017	54,596,538	2.2	110,230.00	12.855235	1,417.03
Town Tax - 2017	609,801	10.4	110,230.00	5.099040	562.07
Fire TOTAL	55,000	1.0	144,700.00	1.249200	180.76
If 65 or over, and this is your primary residence, you may be					
eligible for a Sr. Citizen exemption. You must apply by 3/1.					
For more information, call your assessor at 716/307-3959					

Property description(s): 16 04 07

Penaity/Interest	<u>Amount</u>	<u> 1 otai Due</u>
0.00	2,159.86	2,159.86
21.60	2,159.86	2,181.46
43.20	2,159.86	2,203.06
	<b>0.00</b> 21.60	0.00     2,159.86       21.60     2,159.86

TOTAL TAXES DUE

\$2,159.86

Apply For Third Party Notification By: 11/01/2017

## CHECK BOX [ ] AND RETURN ENTIRE BILL FOR RECEIPT

Bill No. 000359 2017 TOWN & COUNTY TAXES 046000 RECEIVER'S STUB 37.003-1-15 Mansfield Town of: Pay By: 01/31/2017 **Bank Code** 0.00 2.159.86 2.159.86 School: Ellicottville Cent 02/28/2017 21.60 2,159.86 2,181.46 7301 Plato Rd Property Address: TOTAL TAXES DUE 03/31/2017 2,159.86 2,203.06 43.20 \$2,159.86

Hadley Frederick G Hadley Janet 7301 Plato Rd East Otto, NY 14729



\* For Fiscal Year 01/01/2017 to 12/31/2017

\* Warrant Date 01/01/2017

Bill No. Sequence No.

000361 330

Page No. 1 of 1

### **MAKE CHECKS PAYABLE TO:**

Betty Jane Horning, Collector Town of Mansfield 7691 Toad Hollow Rd Little Valley, NY 14755 716-938-9360 716-257-9288

### TO PAY IN PERSON

Monday 9:30AM-3:30PM Thursday 5PM-8PM Saturday 9AM-1PM At Mansfield Town Hall 7691 Toad Hollow Rd

Hahn Annabell 8105 Crandall Rd Salamanca, NY 14779

# SWIS S/B/L ADDRESS & LEGAL DESCRIPTION & CK DIGIT

 046000
 54.002-1-38.2

 Address:
 8105 Crandall Rd

 Town of:
 Mansfield

 School:
 Catt-LV Central

NYS Tax & Finance School District Code:

55.500

100.00

55.500

210 - 1 Family Res **Roll Sect.** 1 **Parcel Dimensions:** 161.00 X 111.00

Account No. 0717

**Bank Code** 

**Estimated State Aid:** 

CNTY 21,300,484

TOWN 143,891

PROPERTY TAXPAYER'S BILL OF RIGHTS

The Total Assessed Value of this property is:

The **Uniform Percentage of Value** used to establish assessments in your municipality was:

The assessor estimates the **Full Market Value** of this property **as of July 1, 2015 was:** 

If you feel your assessment is too high, you have the right to seek a reduction in the future. For further information, please talk to your assessor or go to www.cattco.org/real\_property. Please note that the period for filing complaints

on the above assessment has passed.

For more information, call your assessor at 716/307-3959

**Exemption** Value Tax Purpose Full Value Estimate **Exemption** Value Tax Purpose Full Value Estimate

PROPERTY TAXES		% Change From	Taxable Assessed Value or Units	Rates per \$1000			
Taxing Purpose	Total Tax Levy	Prior Year	Tunus 1255esseu Vuite 62 Cinus	or per Unit	Tax Amount		
County Tax - 2017	54,596,538	2.2	55,500.00	12.855235	713.47		
Town Tax - 2017	609,801	10.4	55,500.00	5.099040	283.00		
L.v. Fire Protection TOTA	L 21,500	0.0	55,500.00	.696210	38.64		
If 65 or over, and this is your primary residence, you may be							
eligible for a Sr. Citizen exemption. You must apply by 3/1.							

Property description(s): 33/34/41 04 07

renaity/interest	Amount	Total Due
0.00	1,035.11	1,035.11
10.35	1,035.11	1,045.46
20.70	1,035.11	1,055.81
	<b>0.00</b> 10.35	0.00 1,035.11 10.35 1,035.11

TOTAL TAXES DUE

\$1,035.11

Apply For Third Party Notification By: 11/01/2017

Taxes paid by \_\_\_\_\_CA CH

### CHECK BOX [ ] AND RETURN ENTIRE BILL FOR RECEIPT

Bill No. 000361 2017 TOWN & COUNTY TAXES 046000 54.002-1-38.2 RECEIVER'S STUB Mansfield Town of: Pay By: 01/31/2017 **Bank Code** 0.00 1.035.11 1.035.11 School: Catt-LV Central 02/28/2017 10.35 1,035.11 1,045.46 Property Address: 8105 Crandall Rd TOTAL TAXES DUE 03/31/2017 20.70 1,035.11 1,055.81 \$1,035.11

Hahn Annabell 8105 Crandall Rd Salamanca, NY 14779



\* For Fiscal Year 01/01/2017 to 12/31/2017

\* Warrant Date 01/01/2017

Bill No. Sequence No.

000362

331 Page No. 1 of 1

### MAKE CHECKS PAYABLE TO:

Betty Jane Horning, Collector Town of Mansfield 7691 Toad Hollow Rd Little Valley, NY 14755 716-938-9360 716-257-9288

### TO PAY IN PERSON

Monday 9:30AM-3:30PM Thursday 5PM-8PM Saturday 9AM-1PM At Mansfield Town Hall 7691 Toad Hollow Rd

Hahn Annabell L 8015 Crandall Rd Salamanca, NY 14779

## SWIS S/B/L ADDRESS & LEGAL DESCRIPTION & CK DIGIT

54.002-1-6.3 046000

Address: Crandall & Bedient Hl

Town of: Mansfield Catt-LV Central School:

NYS Tax & Finance School District Code:

312 - Vac w/imprv Roll Sect. 1

**Parcel Dimensions:** 175.00 X 175.00

Account No.

**Bank Code** 

**Estimated State Aid:** 

CNTY 21,300,484

TOWN 143,891

# PROPERTY TAXPAYER'S BILL OF RIGHTS

The Total Assessed Value of this property is:

For more information, call your assessor at 716/307-3959

19,200

The Uniform Percentage of Value used to establish assessments in your municipality was: 100.00 The assessor estimates the Full Market Value of this property as of July 1, 2015 was: 19,200

If you feel your assessment is too high, you have the right to seek a reduction in the future. For further information, please talk to your assessor or go to www.cattco.org/real\_property. Please note that the period for filing complaints on the above assessment has passed.

Value Tax Purpose Full Value Estimate Value Exemption Exemption Tax Purpose Full Value Estimate

PROPERTY TAXES		% Change From	Taxable Assessed Value or Units	Rates per \$1000		
Taxing Purpose	Total Tax Levy	Prior Year	Tunus 1255esseu Vuite 62 Cinus	or per Unit	Tax Amount	
County Tax - 2017	54,596,538	2.2	19,200.00	12.855235	246.82	
Town Tax - 2017	609,801	10.4	19,200.00	5.099040	97.90	
L.v. Fire Protection TOTA	AL 21,500	0.0	19,200.00	.696210	13.37	
If 65 or over, and this is your primary residence, you may be						
eligible for a Sr. Citizen exen	nption. You must apply by 3/1.					

Property description(s): 33 04 07

PENALTY SCHED	ULE <u>Penaity/Interest</u>	Amount	Total Due
Due By: 01/31/2017	0.00	358.09	358.09
02/28/2017	3.58	358.09	361.67
03/31/2017	7.16	358.09	365.25

TOTAL TAXES DUE

\$358.09

Apply For Third Party Notification By: 11/01/2017

## CHECK BOX [ ] AND RETURN ENTIRE BILL FOR RECEIPT

Bill No. 000362 2017 TOWN & COUNTY TAXES 046000 54.002-1-6.3 RECEIVER'S STUB Mansfield Town of: Pay By: 01/31/2017 **Bank Code** 0.00 358.09 358.09 School: Catt-LV Central 02/28/2017 3.58 358.09 361.67 Property Address: Crandall & Bedient Hl TOTAL TAXES DUE 03/31/2017 7.16 358.09 365.25 \$358.09

Hahn Annabell L 8015 Crandall Rd Salamanca, NY 14779



\* For Fiscal Year 01/01/2017 to 12/31/2017

\* Warrant Date 01/01/2017

Bill No. Sequence No.

000363 332

Page No. 332

# MAKE CHECKS PAYABLE TO:

Betty Jane Horning, Collector Town of Mansfield 7691 Toad Hollow Rd Little Valley, NY 14755 716-938-9360 716-257-9288

### TO PAY IN PERSON

Monday 9:30AM-3:30PM Thursday 5PM-8PM Saturday 9AM-1PM At Mansfield Town Hall 7691 Toad Hollow Rd SWIS S/B/L ADDRESS & LEGAL DESCRIPTION & CK DIGIT

046000 54.001-2-1

**Address:** Toad Hollow Rd (Off)

Town of: Mansfield School: Catt-LV Central

NYS Tax & Finance School District Code:

13,700

100.00

13,700

323 - Vacant rural Roll Sect. 1

Parcel Acreage: Account No. 0114

Deal Cal

**Bank Code** 

**Estimated State Aid:** CNTY 21,300,484

13.30

TOWN 143,891

PROPERTY TAXPAYER'S BILL OF RIGHTS

Haig Peter K

Haig Jeanne E 6384 Route 353

Cattaraugus, NY 14719

The Total Assessed Value of this property is:

The Uniform Percentage of Value used to establish assessments in your municipality was:
The assessor estimates the Full Market Value of this property as of July 1, 2015 was:

If you feel your assessment is too high, you have the right to seek a reduction in the future. For further information, please talk to your assessor or go to www.cattco.org/real\_property. Please note that the period for filing complaints

on the above assessment has passed.

For more information, call your assessor at 716/307-3959

<u>Exemption</u> <u>Value Tax Purpose</u> <u>Full Value Estimate</u> <u>Exemption</u> <u>Value Tax Purpose</u> <u>Full Value Estimate</u>

PROPERTY TAXES		% Change From	Taxable Assessed Value or Units	Rates per \$1000		
Taxing Purpose	Total Tax Levy	Prior Year		<u>or per Unit</u>	Tax Amount	
County Tax - 2017	54,596,538	2.2	13,700.00	12.855235	176.12	
Town Tax - 2017	609,801	10.4	13,700.00	5.099040	69.86	
L.v. Fire Protection TOTAL	21,500	0.0	13,700.00	.696210	9.54	
If 65 or over, and this is your primary residence, you may be						
eligible for a Sr. Citizen exempt	ion. You must apply by 3/1.					

Property description(s): 66 04 07

Penaity/Interest	<u>Amount</u>	<u> 1 otai Due</u>
0.00	255.52	255.52
2.56	255.52	258.08
5.11	255.52	260.63
	<b>0.00</b> 2.56	0.00         255.52           2.56         255.52

TOTAL TAXES DUE

\$255.52

Apply For Third Party Notification By: 11/01/2017

Taxes paid by \_\_\_\_\_CA CH

### CHECK BOX [ ] AND RETURN ENTIRE BILL FOR RECEIPT

Bill No. 000363 2017 TOWN & COUNTY TAXES 046000 RECEIVER'S STUB 54.001-2-1 Mansfield Town of: Pay By: 01/31/2017 **Bank Code** 0.00 255.52 255.52 School: Catt-LV Central 02/28/2017 2.56 255.52 258.08 Property Address: Toad Hollow Rd (Off) TOTAL TAXES DUE 03/31/2017 255.52 260.63 5.11 \$255.52

Haig Peter K Haig Jeanne E 6384 Route 353 Cattaraugus, NY 14719



\* For Fiscal Year 01/01/2017 to 12/31/2017

\* Warrant Date 01/01/2017

Bill No. Sequence No.

000364 333

Page No.

1 of 1

### MAKE CHECKS PAYABLE TO:

Betty Jane Horning, Collector Town of Mansfield 7691 Toad Hollow Rd Little Valley, NY 14755 716-938-9360 716-257-9288

### TO PAY IN PERSON

Monday 9:30AM-3:30PM Thursday 5PM-8PM Saturday 9AM-1PM At Mansfield Town Hall 7691 Toad Hollow Rd

Hall 2002 Trust for Descendant 435 N. 2nd St. Lewiston, NY 14092

## SWIS S/B/L ADDRESS & LEGAL DESCRIPTION & CK DIGIT

55.001-2-29.20 046000 Address: 7232 Bibbs Rd Town of: Mansfield Ellicottville Cent School:

NYS Tax & Finance School District Code:

325,000

100.00

325,000

210 - 1 Family Res Roll Sect. 1 1.06

Parcel Acreage: Account No.

**Bank Code** 

CNTY 21,300,484 **Estimated State Aid:** 

TOWN 143,891

## PROPERTY TAXPAYER'S BILL OF RIGHTS

The Total Assessed Value of this property is:

For more information, call your assessor at 716/307-3959

The Uniform Percentage of Value used to establish assessments in your municipality was: The assessor estimates the Full Market Value of this property as of July 1, 2015 was:

If you feel your assessment is too high, you have the right to seek a reduction in the future. For further information, please talk to your assessor or go to www.cattco.org/real\_property. Please note that the period for filing complaints on the above assessment has passed.

Value Tax Purpose Full Value Estimate Value Exemption Exemption Tax Purpose Full Value Estimate

PROPERTY TAXES		% Change From	Taxable Assessed Value or Units	Rates per \$1000			
Taxing Purpose	Total Tax Levy	Prior Year		or per Unit	Tax Amount		
County Tax - 2017	54,596,538	2.2	325,000.00	12.855235	4,177.95		
Town Tax - 2017	609,801	10.4	325,000.00	5.099040	1,657.19		
Evil Fire Protection TOTAL	24,291	0.0	325,000.00	.525293	170.72		
If 65 or over, and this is your primary residence, you may be							
eligible for a Sr. Citizen exemption.	eligible for a Sr. Citizen exemption. You must apply by 3/1.						

Property description(s): 02 04 07

PENALTY SCHEDULE	renaity/interest	Amount	Total Due
Due By: 01/31/2017	0.00	6,005.86	6,005.86
02/28/2017	60.06	6,005.86	6,065.92
03/31/2017	120.12	6,005.86	6,125.98

TOTAL TAXES DUE

\$6,005.86

000364

Apply For Third Party Notification By: 11/01/2017

### CHECK BOX [ ] AND RETURN ENTIRE BILL FOR RECEIPT

2017 TOWN & COUNTY TAXES RECEIVER'S STUB Mansfield Town of: Pay By: 01/31/2017 School: Ellicottville Cent

0.00 6.005.86 6.005.86 02/28/2017 60.06 6,005.86 6,065.92 03/31/2017 120.12 6,005.86 6,125.98

TOTAL TAXES DUE \$6,005.86

046000 55.001-2-29.20

Bill No.

**Bank Code** 

Hall 2002 Trust for Descendant 435 N. 2nd St.

7232 Bibbs Rd

Lewiston, NY 14092

Property Address:



\* For Fiscal Year 01/01/2017 to 12/31/2017

\* Warrant Date 01/01/2017

Bill No. Sequence No.

000365 334

Page No.

1 of 1

### MAKE CHECKS PAYABLE TO:

Betty Jane Horning, Collector Town of Mansfield 7691 Toad Hollow Rd Little Valley, NY 14755 716-938-9360 716-257-9288

### TO PAY IN PERSON

Monday 9:30AM-3:30PM Thursday 5PM-8PM Saturday 9AM-1PM At Mansfield Town Hall 7691 Toad Hollow Rd

Hall 2002 Trust for Descendant 435 N. 2nd St. Lewiston, NY 14092

# SWIS S/B/L ADDRESS & LEGAL DESCRIPTION & CK DIGIT

55.001-2-29.27 046000 Address: 7313 Bibbs Rd Town of: Mansfield Ellicottville Cent School:

NYS Tax & Finance School District Code:

210 - 1 Family Res Roll Sect. 1

Parcel Acreage: 2.95

Account No.

**Bank Code** 

CNTY 21,300,484 **Estimated State Aid:** 

485,000

TOWN 143,891

\$8,962.59

PROPERTY TAXPAYER'S BILL OF RIGHTS The Total Assessed Value of this property is:

For more information, call your assessor at 716/307-3959

The Uniform Percentage of Value used to establish assessments in your municipality was: 100.00 The assessor estimates the Full Market Value of this property as of July 1, 2015 was: 485,000

If you feel your assessment is too high, you have the right to seek a reduction in the future. For further information, please talk to your assessor or go to www.cattco.org/real\_property. Please note that the period for filing complaints on the above assessment has passed.

Value Tax Purpose Full Value Estimate Value Exemption Exemption Tax Purpose Full Value Estimate

PROPERTY TAXES <u>Taxing Purpose</u>	Total Tax Levy	% Change From <u>Prior Year</u>	<b>Taxable Assessed Value or Units</b>	Rates per \$1000 or per Unit	Tax Amount	
County Tax - 2017	54,596,538	2.2	485,000.00	12.855235	6,234.79	
Town Tax - 2017	609,801	10.4	485,000.00	5.099040	2,473.03	
Evil Fire Protection TOTAL	24,291	0.0	485,000.00	.525293	254.77	
If 65 or over, and this is your primary residence, you may be						
eligible for a Sr. Citizen exemption	You must apply by 3/1.					

PENALTY SCHEDULE	Penalty/Interest	Amount	<b>Total Due</b>	TOTAL TAXES DUE
Due By: 01/31/2017	0.00	8,962.59	8,962.59	IOIAL IAXES DUE
02/28/2017	89.63	8,962.59	9,052.22	
03/31/2017	179.25	8 962 59	9 141 84	

Apply For Third Party Notification By: 11/01/2017

### CHECK BOX [ ] AND RETURN ENTIRE BILL FOR RECEIPT

Bill No. 000365 2017 TOWN & COUNTY TAXES 046000 55.001-2-29.27 RECEIVER'S STUB Mansfield Town of: Pay By: 01/31/2017 **Bank Code** 0.00 8,962.59 8.962.59 School: Ellicottville Cent 02/28/2017 89.63 8,962.59 9,052.22 Property Address: 7313 Bibbs Rd TOTAL TAXES DUE 03/31/2017 179.25 8,962.59 9,141.84 \$8,962.59

Hall 2002 Trust for Descendant 435 N. 2nd St. Lewiston, NY 14092



\* For Fiscal Year 01/01/2017 to 12/31/2017

\* Warrant Date 01/01/2017

Bill No. Sequence No.

000366 335

Page No. 1 of 1

## MAKE CHECKS PAYABLE TO:

Betty Jane Horning, Collector Town of Mansfield 7691 Toad Hollow Rd Little Valley, NY 14755 716-938-9360 716-257-9288

### TO PAY IN PERSON

Monday 9:30AM-3:30PM Thursday 5PM-8PM Saturday 9AM-1PM At Mansfield Town Hall 7691 Toad Hollow Rd

Address: Kent Rd

046000

Town of: Mansfield Ellicottville Cent School:

NYS Tax & Finance School District Code:

27,900

100.00

27,900

SWIS S/B/L ADDRESS & LEGAL DESCRIPTION & CK DIGIT

46.001-1-10.2

314 - Rural vac<10 Roll Sect. 1

3.25

Parcel Acreage: Account No.

**Bank Code** 

**Estimated State Aid:** 

CNTY 21,300,484

TOWN 143,891

PROPERTY TAXPAYER'S BILL OF RIGHTS

Hallowell Charles W

36 Rockleigh Dr Cheektowaga, NY 14225

The Total Assessed Value of this property is:

The Uniform Percentage of Value used to establish assessments in your municipality was: The assessor estimates the Full Market Value of this property as of July 1, 2015 was:

If you feel your assessment is too high, you have the right to seek a reduction in the future. For further information, please talk to your assessor or go to www.cattco.org/real\_property. Please note that the period for filing complaints

on the above assessment has passed.

For more information, call your assessor at 716/307-3959

Value Tax Purpose Full Value Estimate Value Exemption Exemption Tax Purpose Full Value Estimate

PROPERTY TAXES Taxing Purpose	<u>S</u>	Total Tax Levy	% Change From <u>Prior Year</u>	Taxable Assessed Value or Units	Rates per \$1000 or per Unit	Tax Amount	
County Tax - 2017		54,596,538	2.2	27,900.00	12.855235	358.66	
Town Tax - 2017		609,801	10.4	27,900.00	5.099040	142.26	
Fire	TOTAL	55,000	1.0	27,900.00	1.249200	34.85	
If 65 or over, and this is your primary residence, you may be							
eligible for a Sr. Citiz	eligible for a Sr. Citizen exemption. You must apply by 3/1.						

Ff 830.0 Property description(s): 05 04 07

Penaity/Interest	Amount	<u> 1 otal Due</u>
0.00	535.77	535.77
5.36	535.77	541.13
10.72	535.77	546.49
	<b>0.00</b> 5.36	0.00         535.77           5.36         535.77

TOTAL TAXES DUE

\$535.77

Apply For Third Party Notification By: 11/01/2017

### CHECK BOX [ ] AND RETURN ENTIRE BILL FOR RECEIPT

Bill No. 000366 2017 TOWN & COUNTY TAXES 046000 46.001-1-10.2 RECEIVER'S STUB Mansfield Town of: Pay By: 01/31/2017 **Bank Code** 0.00 535.77 535.77 School: Ellicottville Cent 02/28/2017 5.36 535.77 541.13 Property Address: Kent Rd TOTAL TAXES DUE 03/31/2017 10.72 546.49 535.77 \$535.77

Hallowell Charles W 36 Rockleigh Dr Cheektowaga, NY 14225



\* For Fiscal Year 01/01/2017 to 12/31/2017

MAKE CHECKS PAYABLE TO:

\* Warrant Date 01/01/2017

Bill No. Sequence No. Page No.

000367 336

1 of 1

#### SWIS S/B/L ADDRESS & LEGAL DESCRIPTION & CK DIGIT TO PAY IN PERSON

046000

Address:

Town of:

School:

Betty Jane Horning, Collector Town of Mansfield 7691 Toad Hollow Rd Little Valley, NY 14755 716-938-9360 716-257-9288

Monday 9:30AM-3:30PM Thursday 5PM-8PM Saturday 9AM-1PM At Mansfield Town Hall 7691 Toad Hollow Rd

Ellicottville Cent NYS Tax & Finance School District Code:

7125 California Hill Rd

260 - Seasonal res Roll Sect. 1 14.80

Parcel Acreage: Account No. 0201

45.002-1-34

Mansfield

**Bank Code** 

CNTY 21,300,484 **Estimated State Aid:** 

TOWN 143,891

PROPERTY TAXPAYER'S BILL OF RIGHTS The Total Assessed Value of this property is:

Halt Family Trust

Buffalo, NY 14223

Halt Gregory T 226 Cleveland Dr

45,800 The Uniform Percentage of Value used to establish assessments in your municipality was: 100.00 The assessor estimates the Full Market Value of this property as of July 1, 2015 was: 45,800

If you feel your assessment is too high, you have the right to seek a reduction in the future. For further information, please talk to your assessor or go to www.cattco.org/real\_property. Please note that the period for filing complaints on the above assessment has passed.

Value Tax Purpose Full Value Estimate Value Exemption Exemption Tax Purpose Full Value Estimate

PROPERTY TA			% Change From	Taxable Assessed Value or Units	Rates per \$1000	
Taxing Purpose	<u>e</u>	Total Tax Levy	<u>Prior Year</u>		<u>or per Unit</u>	Tax Amount
County Tax - 201	17	54,596,538	2.2	45,800.00	12.855235	588.77
Town Tax - 2017	7	609,801	10.4	45,800.00	5.099040	233.54
Fire	TOTAL	55,000	1.0	45,800.00	1.249200	57.21
If 65 or over, and this is your primary residence, you may be						
eligible for a Sr. Citizen exemption. You must apply by 3/1.						
For more informa	ation, call your asso	essor at 716/307-3959				

Property description(s): 37 04 07

Penaity/Interest	<u>Amount</u>	<u> 1 otal Due</u>
0.00	879.52	879.52
8.80	879.52	888.32
17.59	879.52	897.11
	<b>0.00</b> 8.80	0.00         879.52           8.80         879.52

TOTAL TAXES DUE

\$879.52

Apply For Third Party Notification By: 11/01/2017

### CHECK BOX [ ] AND RETURN ENTIRE BILL FOR RECEIPT

Bill No. 000367 2017 TOWN & COUNTY TAXES 046000 RECEIVER'S STUB 45.002-1-34 Mansfield Town of: 879.52 Bank Code Pay By: 01/31/2017 0.00 879.52 School: Ellicottville Cent 02/28/2017 8.80 879.52 888.32 Property Address: 7125 California Hill Rd TOTAL TAXES DUE 03/31/2017 17.59 879.52 897.11 \$879.52

Halt Family Trust Halt Gregory T 226 Cleveland Dr Buffalo, NY 14223



\* For Fiscal Year 01/01/2017 to 12/31/2017

\* Warrant Date 01/01/2017

Bill No. Sequence No.

000368 337

Page No. 1 of 1

### MAKE CHECKS PAYABLE TO:

Betty Jane Horning, Collector Town of Mansfield 7691 Toad Hollow Rd Little Valley, NY 14755 716-938-9360 716-257-9288

### TO PAY IN PERSON

Monday 9:30AM-3:30PM Thursday 5PM-8PM Saturday 9AM-1PM At Mansfield Town Hall 7691 Toad Hollow Rd

# SWIS S/B/L ADDRESS & LEGAL DESCRIPTION & CK DIGIT

36.003-2-9.2 046000

Address: Wilson Rd & Eddy Rd

Town of: Mansfield Catt-LV Central School:

NYS Tax & Finance School District Code:

65,000

100.00

65,000

323 - Vacant rural Roll Sect. 1

Parcel Acreage: Account No. 0962

97.75

**Bank Code** 

**Estimated State Aid:** 

CNTY 21,300,484

TOWN 143,891

PROPERTY TAXPAYER'S BILL OF RIGHTS

Halterman John W

Little Valley, NY 14755

Halterman Liane 8348 Eddy Rd

The Total Assessed Value of this property is:

The Uniform Percentage of Value used to establish assessments in your municipality was:

The assessor estimates the Full Market Value of this property as of July 1, 2015 was:

If you feel your assessment is too high, you have the right to seek a reduction in the future. For further information, please talk to your assessor or go to www.cattco.org/real\_property. Please note that the period for filing complaints on the above assessment has passed.

Value Tax Purpose Full Value Estimate Value Exemption Exemption Tax Purpose Full Value Estimate

PROPERTY TAXE	<u>S</u>		% Change From	Taxable Assessed Value or Units	Rates per \$1000	
Taxing Purpose		Total Tax Levy	Prior Year		or per Unit	Tax Amount
County Tax - 2017		54,596,538	2.2	65,000.00	12.855235	835.59
Town Tax - 2017		609,801	10.4	65,000.00	5.099040	331.44
Fire	TOTAL	55,000	1.0	65,000.00	1.249200	81.20
If 65 or over, and this is your primary residence, you may be						
eligible for a Sr. Citizen exemption. You must apply by 3/1.						
For more information	n, call your asso	essor at 716/307-3959				

Property description(s): 54/55 05 07

Penaity/Interest	Amount	<u> 1 otal Due</u>
0.00	1,248.23	1,248.23
12.48	1,248.23	1,260.71
24.96	1,248.23	1,273.19
	<b>0.00</b> 12.48	0.00         1,248.23           12.48         1,248.23

TOTAL TAXES DUE

\$1,248.23

Apply For Third Party Notification By: 11/01/2017

## CHECK BOX [ ] AND RETURN ENTIRE BILL FOR RECEIPT

Bill No. 000368 2017 TOWN & COUNTY TAXES 046000 36.003-2-9.2 RECEIVER'S STUB Mansfield Town of: Pay By: 01/31/2017 **Bank Code** 0.00 1.248.23 1,248.23 School: Catt-LV Central 02/28/2017 12.48 1,248.23 1,260.71 Property Address: TOTAL TAXES DUE Wilson Rd & Eddy Rd 03/31/2017 24.96 1,248.23 1,273.19 \$1,248.23

Halterman John W Halterman Liane 8348 Eddy Rd Little Valley, NY 14755



\* For Fiscal Year 01/01/2017 to 12/31/2017

\* Warrant Date 01/01/2017

Bill No. Sequence No.

000371

Page No.

338 1 of 1

### MAKE CHECKS PAYABLE TO:

Betty Jane Horning, Collector Town of Mansfield 7691 Toad Hollow Rd Little Valley, NY 14755 716-938-9360 716-257-9288

### TO PAY IN PERSON

Monday 9:30AM-3:30PM Thursday 5PM-8PM Saturday 9AM-1PM At Mansfield Town Hall 7691 Toad Hollow Rd

# SWIS S/B/L ADDRESS & LEGAL DESCRIPTION & CK DIGIT

54.001-3-19.1 046000 Address: Nys Rte 353 Town of: Mansfield Catt-LV Central School:

NYS Tax & Finance School District Code:

9,000

9,000

100.00

971 - Wetlands Roll Sect. 1 45.00

Parcel Acreage: Account No. 0205

**Estimated State Aid:** 

**Bank Code** 

CNTY 21,300,484

TOWN 143,891

PROPERTY TAXPAYER'S BILL OF RIGHTS

5882 Rte 353

Hammond Donald R

Little Valley, NY 14755

The Total Assessed Value of this property is:

The Uniform Percentage of Value used to establish assessments in your municipality was:

The assessor estimates the Full Market Value of this property as of July 1, 2015 was:

If you feel your assessment is too high, you have the right to seek a reduction in the future. For further information, please talk to your assessor or go to www.cattco.org/real\_property. Please note that the period for filing complaints on the above assessment has passed.

Value Tax Purpose Full Value Estimate Value Exemption Exemption Tax Purpose Full Value Estimate

PROPERTY TAXES		% Change From	Taxable Assessed Value or Units	Rates per \$1000	
Taxing Purpose	Total Tax Levy	Prior Year		or per Unit	Tax Amount
County Tax - 2017	54,596,538	2.2	9,000.00	12.855235	115.70
Town Tax - 2017	609,801	10.4	9,000.00	5.099040	45.89
L.v. Fire Protection TO	TAL 21,500	0.0	9,000.00	.696210	6.27
If 65 or over, and this is you	ur primary residence, you may be				
eligible for a Sr. Citizen exc	emption. You must apply by 3/1.				
For more information, call	your assessor at 716/307-3959				

Property description(s): 57/65 04 07

Penalty/Interest	<u>Amount</u>	Total Due
0.00	167.86	167.86
1.68	167.86	169.54
3.36	167.86	171.22
	<b>0.00</b> 1.68	0.00         167.86           1.68         167.86

TOTAL TAXES DUE

\$167.86

Apply For Third Party Notification By: 11/01/2017

### CHECK BOX [ ] AND RETURN ENTIRE BILL FOR RECEIPT

Bill No. 000371 2017 TOWN & COUNTY TAXES 046000 54.001-3-19.1 RECEIVER'S STUB Mansfield Town of: Pay By: 01/31/2017 **Bank Code** 0.00 167.86 167.86 School: Catt-LV Central 02/28/2017 1.68 167.86 169.54 Property Address: TOTAL TAXES DUE Nys Rte 353 03/31/2017 167.86 171.22 3.36 \$167.86

Hammond Donald R 5882 Rte 353 Little Valley, NY 14755



\* For Fiscal Year 01/01/2017 to 12/31/2017

\* Warrant Date 01/01/2017

Bill No. Sequence No. Page No. 000372 339

339 1 of 1

# MAKE CHECKS PAYABLE TO:

Betty Jane Horning, Collector Town of Mansfield 7691 Toad Hollow Rd Little Valley, NY 14755 716-938-9360 716-257-9288

### TO PAY IN PERSON

Monday 9:30AM-3:30PM Thursday 5PM-8PM Saturday 9AM-1PM At Mansfield Town Hall 7691 Toad Hollow Rd

Hammond James Hammond Barbara 6007 Kahler Hill Rd Little Valley, NY 14755

## SWIS S/B/L ADDRESS & LEGAL DESCRIPTION & CK DIGIT

046000 54.001-3-4.1Address: Toad Hollow RdMansfieldSchool: Catt-LV Central

NYS Tax & Finance School District Code:

94,000

100.00

94,000

105 - Vac farmland Roll Sect. 1

Parcel Acreage: 187.70

Account No. 0207

**Estimated State Aid:** 

Bank Code

CNTY 21,300,484

TOWN 143,891

PROPERTY TAXPAYER'S BILL OF RIGHTS

The Total Assessed Value of this property is:

For more information, call your assessor at 716/307-3959

The Uniform Percentage of Value used to establish assessments in your municipality was:

The assessor estimates the Full Market Value of this property as of July 1, 2015 was:

If you feel your assessment is too high, you have the right to seek a reduction in the future. For further information, please talk to your assessor or go to www.cattco.org/real\_property. Please note that the period for filing complaints on the above assessment has passed.

Exemption Value Tax Purpose Full Value Estimate Exemption Value Tax Purpose Full Value Estimate

PROPERTY TAXES		% Change From	Taxable Assessed Value or Units	Rates per \$1000	
Taxing Purpose	<b>Total Tax Levy</b>	Prior Year	Tunuse Tassessed Value of Chills	or per Unit	Tax Amount
County Tax - 2017	54,596,538	2.2	94,000.00	12.855235	1,208.39
Town Tax - 2017	609,801	10.4	94,000.00	5.099040	479.31
L.v. Fire Protection TOTA	AL 21,500	0.0	94,000.00	.696210	65.44
If 65 or over, and this is your	primary residence, you may be				
eligible for a Sr. Citizen exer	nption. You must apply by 3/1.				

Property description(s): 57 04 07

Penaity/Interest	Amount	<u> 1 otai Due</u>
0.00	1,753.14	1,753.14
17.53	1,753.14	1,770.67
35.06	1,753.14	1,788.20
	<b>0.00</b> 17.53	0.00 1,753.14 17.53 1,753.14

TOTAL TAXES DUE

\$1,753.14

Apply For Third Party Notification By: 11/01/2017

Taxes paid by \_\_\_\_\_CA CH

### CHECK BOX [ ] AND RETURN ENTIRE BILL FOR RECEIPT

Bill No. 000372 2017 TOWN & COUNTY TAXES 046000 54.001-3-4.1 RECEIVER'S STUB Mansfield Town of: Pay By: 01/31/2017 **Bank Code** 0.00 1.753.14 1.753.14 School: Catt-LV Central 02/28/2017 17.53 1,753.14 1,770.67 Property Address: Toad Hollow Rd TOTAL TAXES DUE 03/31/2017 1,753.14 1,788.20 35.06 \$1,753.14

Hammond James Hammond Barbara 6007 Kahler Hill Rd Little Valley, NY 14755



\* For Fiscal Year 01/01/2017 to 12/31/2017

\* Warrant Date 01/01/2017

Bill No. Sequence No.

000373 340

Page No. 1 of 1

# MAKE CHECKS PAYABLE TO:

Betty Jane Horning, Collector Town of Mansfield 7691 Toad Hollow Rd Little Valley, NY 14755 716-938-9360 716-257-9288

### TO PAY IN PERSON

Monday 9:30AM-3:30PM Thursday 5PM-8PM Saturday 9AM-1PM At Mansfield Town Hall 7691 Toad Hollow Rd

Hammond James Hammond Barbara 6007 Kahler Hill Rd Little Valley, NY 14755

## SWIS S/B/L ADDRESS & LEGAL DESCRIPTION & CK DIGIT

54.001-3-13 046000

Address: 6007 Kahler Hill Rd

Town of: Mansfield Catt-LV Central School:

NYS Tax & Finance School District Code:

56,000

210 - 1 Family Res Roll Sect. 1 **Parcel Dimensions:** 120.00 X 175.00

Account No.

**Bank Code** 

**Estimated State Aid:** 

CNTY 21,300,484

TOWN 143,891

PROPERTY TAXPAYER'S BILL OF RIGHTS The Total Assessed Value of this property is:

For more information, call your assessor at 716/307-3959

The Uniform Percentage of Value used to establish assessments in your municipality was: 100.00 The assessor estimates the Full Market Value of this property as of July 1, 2015 was: 56,000

If you feel your assessment is too high, you have the right to seek a reduction in the future. For further information, please talk to your assessor or go to www.cattco.org/real\_property. Please note that the period for filing complaints on the above assessment has passed.

Value Tax Purpose Full Value Estimate Value Exemption Exemption Tax Purpose Full Value Estimate

PROPERTY TAXES		% Change From	Taxable Assessed Value or Units	Rates per \$1000	
Taxing Purpose	Total Tax Levy	Prior Year	Tunus 1255esseu Vuite 62 Cinus	or per Unit	Tax Amount
County Tax - 2017	54,596,538	2.2	56,000.00	12.855235	719.89
Town Tax - 2017	609,801	10.4	56,000.00	5.099040	285.55
L.v. Fire Protection TOTA	AL 21,500	0.0	56,000.00	.696210	38.99
If 65 or over, and this is your	primary residence, you may be				
eligible for a Sr. Citizen exer	nption. You must apply by 3/1.				

Property description(s): 57 04 07

Penalty/Interest	<u>Amount</u>	Total Due
0.00	1,044.43	1,044.43
10.44	1,044.43	1,054.87
20.89	1,044.43	1,065.32
	<b>0.00</b> 10.44	0.00         1,044.43           10.44         1,044.43

TOTAL TAXES DUE

\$1,044.43

Apply For Third Party Notification By: 11/01/2017

### CHECK BOX [ ] AND RETURN ENTIRE BILL FOR RECEIPT

Bill No. 000373 2017 TOWN & COUNTY TAXES 046000 RECEIVER'S STUB 54.001-3-13 Mansfield Town of: Pay By: 01/31/2017 **Bank Code** 0.00 1.044.43 1.044.43 School: Catt-LV Central 02/28/2017 10.44 1,044.43 1,054.87 Property Address: 6007 Kahler Hill Rd TOTAL TAXES DUE 20.89 03/31/2017 1,044.43 1,065.32 \$1,044.43

Hammond James Hammond Barbara 6007 Kahler Hill Rd Little Valley, NY 14755



\* For Fiscal Year 01/01/2017 to 12/31/2017

\* Warrant Date 01/01/2017

Bill No. Sequence No.

000374 341

Page No. 1 of 1

### **MAKE CHECKS PAYABLE TO:**

Betty Jane Horning, Collector Town of Mansfield 7691 Toad Hollow Rd Little Valley, NY 14755 716-938-9360 716-257-9288

### TO PAY IN PERSON

Monday 9:30AM-3:30PM Thursday 5PM-8PM Saturday 9AM-1PM At Mansfield Town Hall 7691 Toad Hollow Rd

Hammond James A 6007 Kahler Hill Rd Little Valley, NY 14755

## SWIS S/B/L ADDRESS & LEGAL DESCRIPTION & CK DIGIT

04600054.001-3-9.3Address:Kahler Hill RdTown of:MansfieldSchool:Catt-LV Central

NYS Tax & Finance School District Code:

323 - Vacant rural Roll Sect. 1

**Parcel Dimensions:** 450.00 X 178.00

2,700

100.00

Account No. 0600

Bank Code

**Estimated State Aid:** 

CNTY 21,300,484

TOWN 143,891

PROPERTY TAXPAYER'S BILL OF RIGHTS

The Total Assessed Value of this property is:

The Uniform Percentage of Value used to establish assessments in your municipality was:

The assessor estimates the **Full Market Value** of this property **as of July 1, 2015 was:** 2,700

If you feel your assessment is too high you have the right to seek a reduction in the future. For further inform

If you feel your assessment is too high, you have the right to seek a reduction in the future. For further information, please talk to your assessor or go to www.cattco.org/real\_property. Please note that the period for filing complaints on the above assessment has passed.

<u>Exemption</u> <u>Value</u> <u>Tax Purpose</u> <u>Full Value Estimate</u> <u>Exemption</u> <u>Value</u> <u>Tax Purpose</u> <u>Full Value Estimate</u>

PROPERTY TAXES			% Change From	Taxable Assessed Value or Units	Rates per \$1000	
Taxing Purpose	Tota	al Tax Levy	Prior Year		or per Unit	Tax Amount
County Tax - 2017		54,596,538	2.2	2,700.00	12.855235	34.71
Town Tax - 2017		609,801	10.4	2,700.00	5.099040	13.77
L.v. Fire Protection T	OTAL	21,500	0.0	2,700.00	.696210	1.88
If 65 or over, and this is	your primary reside	ence, you may be				
eligible for a Sr. Citizen	exemption. You m	ust apply by 3/1.				
For more information, ca	all your assessor at	716/307-3959				

Property description(s): 57 04 07

Penalty/Interest	<u>Amount</u>	Total Due
0.00	50.36	50.36
0.50	50.36	50.86
1.01	50.36	51.37
	<b>0.00</b> 0.50	<b>0.00 50.36</b> 0.50 50.36

TOTAL TAXES DUE

\$50.36

Apply For Third Party Notification By: 11/01/2017

Taxes paid by \_\_\_\_\_CA CH

### CHECK BOX [ ] AND RETURN ENTIRE BILL FOR RECEIPT

Bill No. 000374 2017 TOWN & COUNTY TAXES 046000 54.001-3-9.3 RECEIVER'S STUB Mansfield Town of: Pay By: 01/31/2017 **Bank Code** 0.00 50.36 50.36 School: Catt-LV Central 02/28/2017 0.50 50.36 50.86 Property Address: Kahler Hill Rd TOTAL TAXES DUE 03/31/2017 1.01 50.36 51.37 \$50.36

Hammond James A 6007 Kahler Hill Rd Little Valley, NY 14755



\* For Fiscal Year 01/01/2017 to 12/31/2017

\* Warrant Date 01/01/2017

Bill No. Sequence No. Page No.

000375 342

1 of 1

# MAKE CHECKS PAYABLE TO:

Betty Jane Horning, Collector Town of Mansfield 7691 Toad Hollow Rd Little Valley, NY 14755 716-938-9360 716-257-9288

### TO PAY IN PERSON

Monday 9:30AM-3:30PM Thursday 5PM-8PM Saturday 9AM-1PM At Mansfield Town Hall 7691 Toad Hollow Rd

Hammond James A Hammond Barbara L 6007 Kahler Hill Rd Little Valley, NY 14755

## SWIS S/B/L ADDRESS & LEGAL DESCRIPTION & CK DIGIT

54.001-3-15 046000

Address: 6020 Toad Hollow Rd

Town of: Mansfield Catt-LV Central School:

NYS Tax & Finance School District Code:

84,000

100.00

84,000

210 - 1 Family Res Roll Sect. 1

Parcel Acreage: Account No.

1.02

**Estimated State Aid:** 

**Bank Code** 

CNTY 21,300,484

TOWN 143,891

### PROPERTY TAXPAYER'S BILL OF RIGHTS

The Total Assessed Value of this property is:

The Uniform Percentage of Value used to establish assessments in your municipality was:

The assessor estimates the Full Market Value of this property as of July 1, 2015 was:

If you feel your assessment is too high, you have the right to seek a reduction in the future. For further information, please talk to your assessor or go to www.cattco.org/real\_property. Please note that the period for filing complaints on the above assessment has passed.

For more information, call your assessor at 716/307-3959

Value Tax Purpose Full Value Estimate Value Exemption Exemption Tax Purpose Full Value Estimate

PROPERTY TAXES <u>Taxing Purpose</u>	Total Tax Levy	% Change From <u>Prior Year</u>	<b>Taxable Assessed Value or Units</b>	Rates per \$1000 or per Unit	Tax Amount
County Tax - 2017	54,596,538	2.2	84,000.00	12.855235	1,079.84
Town Tax - 2017	609,801	10.4	84,000.00	5.099040	428.32
L.v. Fire Protection TOTAL	21,500	0.0	84,000.00	.696210	58.48
If 65 or over, and this is your prima	ry residence, you may be				
eligible for a Sr. Citizen exemption.	You must apply by 3/1.				

Property description(s): 57 04 07 Life Use - Margaret

Penalty/Interest	<b>Amount</b>	Total Due
0.00	1,566.64	1,566.64
15.67	1,566.64	1,582.31
31.33	1,566.64	1,597.97
	15.67	<b>0.00 1,566.64</b> 15.67 1,566.64

TOTAL TAXES DUE

\$1,566.64

Apply For Third Party Notification By: 11/01/2017

6020 Toad Hollow Rd

## CHECK BOX [ ] AND RETURN ENTIRE BILL FOR RECEIPT

2017 TOWN & COUNTY TAXES Mansfield Town of: School: Catt-LV Central

RECEIVER'S STUB Pay By: 01/31/2017 0.00 02/28/2017 15.67 03/31/2017

1,566,64 1,566.64 31.33 1,566.64 1,566.64 1,582.31 1,597.97

000375 54.001-3-15

046000 **Bank Code** 

Bill No.

TOTAL TAXES DUE

\$1,566.64

Hammond James A Hammond Barbara L 6007 Kahler Hill Rd Little Valley, NY 14755

Property Address:



\* For Fiscal Year 01/01/2017 to 12/31/2017

\* Warrant Date 01/01/2017

Bill No. Sequence No.

000376 343

Page No. 343

### **MAKE CHECKS PAYABLE TO:**

Betty Jane Horning, Collector Town of Mansfield 7691 Toad Hollow Rd Little Valley, NY 14755 716-938-9360 716-257-9288

### TO PAY IN PERSON

Monday 9:30AM-3:30PM Thursday 5PM-8PM Saturday 9AM-1PM At Mansfield Town Hall 7691 Toad Hollow Rd

# SWIS S/B/L ADDRESS & LEGAL DESCRIPTION & CK DIGIT

**046000 55.001-1-8 Address:** 7278 Windsor Rd **Town of:** Mansfield

School: Ellicottville Cent

NYS Tax & Finance School District Code:

190,000

100.00

190,000

210 - 1 Family Res **Roll Sect.** 1 **Parcel Dimensions:** 130.00 X 90.00

Account No. 0164

Bank Code

**Estimated State Aid:** 

CNTY 21,300,484

TOWN 143,891

PROPERTY TAXPAYER'S BILL OF RIGHTS

Knell T. Byrne

Hammond Lori Susan

Hamburg, NY 14075

4597 Hidden Hollow Rd

The Total Assessed Value of this property is:

For more information, call your assessor at 716/307-3959

The **Uniform Percentage of Value** used to establish assessments in your municipality was:

The assessor estimates the **Full Market Value** of this property **as of July 1, 2015 was:** 

If you feel your assessment is too high, you have the right to seek a reduction in the future. For further information, please talk to your assessor or go to www.cattco.org/real\_property. Please note that the period for filing complaints on the above assessment has passed.

Exemption Value Tax Purpose Full Value Estimate Exemption Value Tax Purpose Full Value Estimate

PROPERTY TAXES <u>Taxing Purpose</u>	Total Tax Levy	% Change From <u>Prior Year</u>	Taxable Assessed Value or Units	Rates per \$1000 or per Unit	Tax Amount
County Tax - 2017	54,596,538	2.2	190,000.00	12.855235	2,442.49
Town Tax - 2017	609,801	10.4	190,000.00	5.099040	968.82
Evil Fire Protection TOTAL	24,291	0.0	190,000.00	.525293	99.81
If 65 or over, and this is your prim	ary residence, you may be				
eligible for a Sr. Citizen exemption	n. You must apply by 3/1.				

Property description(s): 10 04 07

Penaity/Interest	<u>Amount</u>	<u> 1 otai Due</u>
0.00	3,511.12	3,511.12
35.11	3,511.12	3,546.23
70.22	3,511.12	3,581.34
	<b>0.00</b> 35.11	0.00     3,511.12       35.11     3,511.12

TOTAL TAXES DUE

\$3,511.12

Apply For Third Party Notification By: 11/01/2017

Taxes paid by \_\_\_\_\_CA CF

## CHECK BOX [ ] AND RETURN ENTIRE BILL FOR RECEIPT

Bill No. 000376 2017 TOWN & COUNTY TAXES 046000 RECEIVER'S STUB 55.001-1-8 Mansfield Town of: Pay By: 01/31/2017 **Bank Code** 0.00 3.511.12 3,511.12 School: Ellicottville Cent 02/28/2017 35.11 3,511.12 3,546.23 Property Address: 7278 Windsor Rd TOTAL TAXES DUE 70.22 03/31/2017 3,581.34 3.511.12 \$3,511.12

Hammond Lori Susan Knell T. Byrne 4597 Hidden Hollow Rd Hamburg, NY 14075



\* For Fiscal Year 01/01/2017 to 12/31/2017

\* Warrant Date 01/01/2017

Bill No. Sequence No.

000377 344

Page No. 1 of 1

### MAKE CHECKS PAYABLE TO:

Betty Jane Horning, Collector Town of Mansfield 7691 Toad Hollow Rd Little Valley, NY 14755 716-938-9360 716-257-9288

### TO PAY IN PERSON

Monday 9:30AM-3:30PM Thursday 5PM-8PM Saturday 9AM-1PM At Mansfield Town Hall 7691 Toad Hollow Rd

# SWIS S/B/L ADDRESS & LEGAL DESCRIPTION & CK DIGIT

54.001-3-4.2 046000

Address: 6054 Toad Hollow Rd

Town of: Mansfield Catt-LV Central School:

NYS Tax & Finance School District Code:

210 - 1 Family Res Roll Sect. 1

1.50

Parcel Acreage: Account No.

**Estimated State Aid:** 

**Bank Code** 

CNTY 21,300,484

TOWN 143,891

### PROPERTY TAXPAYER'S BILL OF RIGHTS

Hammond Nathan G

6054 Toad Hollow Rd Little Valley, NY 14755

The Total Assessed Value of this property is:

For more information, call your assessor at 716/307-3959

52,000 The Uniform Percentage of Value used to establish assessments in your municipality was: 100.00 The assessor estimates the Full Market Value of this property as of July 1, 2015 was: 52,000

If you feel your assessment is too high, you have the right to seek a reduction in the future. For further information, please talk to your assessor or go to www.cattco.org/real\_property. Please note that the period for filing complaints

on the above assessment has passed. Value Tax Purpose Full Value Estimate Value Exemption Exemption Tax Purpose Full Value Estimate

PROPERTY TAXES		% Change From	Taxable Assessed Value or Units	Rates per \$1000		
Taxing Purpose	Total Tax Levy	Prior Year	Tunus 1255esseu Vuite 62 Cinus	or per Unit	Tax Amount	
County Tax - 2017	54,596,538	2.2	52,000.00	12.855235	668.47	
Town Tax - 2017	609,801	10.4	52,000.00	5.099040	265.15	
L.v. Fire Protection TOTA	AL 21,500	0.0	52,000.00	.696210	36.20	
If 65 or over, and this is your primary residence, you may be						
eligible for a Sr. Citizen exen	nption. You must apply by 3/1.					

Property description(s): 57 04 07

Penalty/Interest	<u>Amount</u>	Total Due
0.00	969.82	969.82
9.70	969.82	979.52
19.40	969.82	989.22
	<b>0.00</b> 9.70	<b>0.00 969.82</b> 9.70 969.82

TOTAL TAXES DUE

\$969.82

Apply For Third Party Notification By: 11/01/2017

### CHECK BOX [ ] AND RETURN ENTIRE BILL FOR RECEIPT

Bill No. 000377 2017 TOWN & COUNTY TAXES 046000 54.001-3-4.2 RECEIVER'S STUB Mansfield Town of: 969.82 Bank Code Pay By: 01/31/2017 0.00 969.82 School: Catt-LV Central 02/28/2017 9.70 969.82 979.52 Property Address: 6054 Toad Hollow Rd TOTAL TAXES DUE 03/31/2017 19.40 969.82 989.22 \$969.82

Hammond Nathan G 6054 Toad Hollow Rd Little Valley, NY 14755



\* For Fiscal Year 01/01/2017 to 12/31/2017

\* Warrant Date 01/01/2017

Bill No. Sequence No. Page No. 000378 345

345 1 of 1

# MAKE CHECKS PAYABLE TO:

Betty Jane Horning, Collector Town of Mansfield 7691 Toad Hollow Rd Little Valley, NY 14755 716-938-9360 716-257-9288

### TO PAY IN PERSON

Monday 9:30AM-3:30PM Thursday 5PM-8PM Saturday 9AM-1PM At Mansfield Town Hall 7691 Toad Hollow Rd

# SWIS S/B/L ADDRESS & LEGAL DESCRIPTION & CK DIGIT

046000 54.002-1-11.21Address: Dublin TerTown of: MansfieldSchool: Catt-LV Central

NYS Tax & Finance School District Code:

13.800

100.00

13.800

314 - Rural vac<10 **Roll Sect.** 1

2.07

Parcel Acreage: Account No. 0859

Bank Code

**Estimated State Aid:** 

CNTY 21,300,484

TOWN 143,891

PROPERTY TAXPAYER'S BILL OF RIGHTS

205 The Hts

Hannaford Daniel

Little Valley, NY 14755

The Total Assessed Value of this property is:

The **Uniform Percentage of Value** used to establish assessments in your municipality was:

The assessor estimates the **Full Market Value** of this property **as of July 1, 2015 was:** 

If you feel your assessment is too high, you have the right to seek a reduction in the future. For further information, please talk to your assessor or go to www.cattco.org/real\_property. Please note that the period for filing complaints

on the above assessment has passed.

Exemption	Value	Tax Purpose	Full Value Estimate	Exemption	Value	Tax Purpose	Full Value Estimate
Exchiption	v aruc	Tux Turpose	I dii value Estillate	Excliption	v aruc	Tax Turpose	Tull value Estillate

PROPERTY TAXES		% Change From	Taxable Assessed Value or Units	Rates per \$1000		
Taxing Purpose	Total Tax Levy	Prior Year		or per Unit	Tax Amount	
County Tax - 2017	54,596,538	2.2	13,800.00	12.855235	177.40	
Town Tax - 2017	609,801	10.4	13,800.00	5.099040	70.37	
L.v. Fire Protection TOTAL	21,500	0.0	13,800.00	.696210	9.61	
If 65 or over, and this is your primary residence, you may be						
eligible for a Sr. Citizen exemption. You must apply by 3/1.						
For more information, call your asse	essor at 716/307-3959					

Property description(s): 34 04 07

Penaity/Interest	<u>Amount</u>	<u> 1 otai Due</u>
0.00	257.38	257.38
2.57	257.38	259.95
5.15	257.38	262.53
	2.57	0.00         257.38           2.57         257.38

TOTAL TAXES DUE

\$257.38

Apply For Third Party Notification By: 11/01/2017

Taxes paid by \_\_\_\_\_CA CH

### CHECK BOX [ ] AND RETURN ENTIRE BILL FOR RECEIPT

Bill No. 000378 2017 TOWN & COUNTY TAXES 046000 54.002-1-11.21 RECEIVER'S STUB Mansfield Town of: Pay By: 01/31/2017 **Bank Code** 0.00 257.38 257.38 School: Catt-LV Central 02/28/2017 2.57 257.38 259.95 Property Address: Dublin Ter TOTAL TAXES DUE 257.38 03/31/2017 262.53 5.15 \$257.38

Hannaford Daniel 205 The Hts Little Valley, NY 14755



\* For Fiscal Year 01/01/2017 to 12/31/2017

\* Warrant Date 01/01/2017

Bill No. Sequence No.

000379 346

Page No. 1 of 1

# MAKE CHECKS PAYABLE TO:

Betty Jane Horning, Collector Town of Mansfield 7691 Toad Hollow Rd Little Valley, NY 14755 716-938-9360 716-257-9288

### TO PAY IN PERSON

Monday 9:30AM-3:30PM Thursday 5PM-8PM Saturday 9AM-1PM At Mansfield Town Hall 7691 Toad Hollow Rd

# SWIS S/B/L ADDRESS & LEGAL DESCRIPTION & CK DIGIT

046000 54.001-3-9.1

**Address:** 6216 Kahler Hill Rd

Town of: Mansfield School: Catt-LV Central

NYS Tax & Finance School District Code:

95,600

100.00

95,600

270 - Mfg housing Roll Sect. 1

Parcel Acreage: Account No. 0203

17.43

Bank Code

Bank Code

**Estimated State Aid:** 

CNTY 21,300,484

TOWN 143,891

# PROPERTY TAXPAYER'S BILL OF RIGHTS

Hardin James E

6216 Kahler Hill Rd Little Valley, NY 14755

The Total Assessed Value of this property is:

The **Uniform Percentage of Value** used to establish assessments in your municipality was:

The assessor estimates the **Full Market Value** of this property **as of July 1, 2015 was:** 

If you feel your assessment is too high, you have the right to seek a reduction in the future. For further information, please talk to your assessor or go to www.cattco.org/real\_property. Please note that the period for filing complaints

on the above assessment has passed.

Exemption	<u>Value</u> <u>Tax Purpose</u>	Full Value Estimate	<u>Exemption</u>	<u>Value</u>	Tax Purpose	Full Value Estimate
Vet War Ct	12,000 COUNTY/TOW	N 12,000	Vet Dis Ct	40,000	O COUNTY/TOW	N 40,000

PROPERTY TAXES		% Change From	n Taxable Assessed Value or Unit	ts Rates per \$1000	
Taxing Purpose	<u>Total Tax</u>	<u>Levy</u> <u>Prior Year</u>		<u>or per Unit</u>	Tax Amount
County Tax - 2017	54,59	96,538 2.2	43,600.00	12.855235	560.49
Town Tax - 2017	60	09,801 10.4	43,600.00	5.099040	222.32
L.v. Fire Protection T	OTAL	21,500 0.0	95,600.00	.696210	66.56
If 65 or over, and this is your primary residence, you may be					
eligible for a Sr. Citizen exemption. You must apply by 3/1.					
For more information, ca	all your assessor at 716/30	07-3959			

Property description(s): 49/57 04 07

Also Deed 1012/529 Combin

PENALTY SCHEDULE	Penalty/Interest	<b>Amount</b>	Total Due	TOTAL TAVES DIE
Due By: 01/31/2017	0.00	849.37	849.37	TOTAL TAXES DUE
02/28/2017	8.49	849.37	857.86	
03/31/2017	16.99	849.37	866.36	

\$849.37

Apply For Third Party Notification By: 11/01/2017

Taxes paid by \_\_\_\_\_CA CH

### CHECK BOX [ ] AND RETURN ENTIRE BILL FOR RECEIPT

Bill No. 000379 2017 TOWN & COUNTY TAXES 046000 54.001-3-9.1 RECEIVER'S STUB Mansfield Town of: Pay By: 01/31/2017 **Bank Code** 0.00 849.37 849.37 School: Catt-LV Central 02/28/2017 8.49 849.37 857.86 Property Address: 6216 Kahler Hill Rd TOTAL TAXES DUE 03/31/2017 16.99 849.37 866.36 \$849.37

Hardin James E 6216 Kahler Hill Rd Little Valley, NY 14755



\* For Fiscal Year 01/01/2017 to 12/31/2017

\* Warrant Date 01/01/2017

Bill No. Sequence No.

000380 347

Page No. 1 of 1

### MAKE CHECKS PAYABLE TO:

Betty Jane Horning, Collector Town of Mansfield 7691 Toad Hollow Rd Little Valley, NY 14755 716-938-9360 716-257-9288

### TO PAY IN PERSON

Monday 9:30AM-3:30PM Thursday 5PM-8PM Saturday 9AM-1PM At Mansfield Town Hall 7691 Toad Hollow Rd

# SWIS S/B/L ADDRESS & LEGAL DESCRIPTION & CK DIGIT

046000 54.002-1-24.15Address: Dublin RdTown of: MansfieldSchool: Catt-LV Central

NYS Tax & Finance School District Code:

36,000

100.00

36,000

323 - Vacant rural Roll Sect. 1

Parcel Acreage: 14.72

Account No. 1062

**Estimated State Aid:** 

**Bank Code** 

CNTY 21,300,484

TOWN 143,891

# PROPERTY TAXPAYER'S BILL OF RIGHTS

Harig David

341 Woodside Rd Angola, NY 14006

The Total Assessed Value of this property is:

The Uniform Percentage of Value used to establish assessments in your municipality was:

The assessor estimates the Full Market Value of this property as of July 1, 2015 was:

If you feel your assessment is too high, you have the right to seek a reduction in the future. For further information, please talk to your assessor or go to www.cattco.org/real\_property. Please note that the period for filing complaints

on the above assessment has passed.

For more information, call your assessor at 716/307-3959

<u>Exemption</u> <u>Value Tax Purpose</u> <u>Full Value Estimate</u> <u>Exemption</u> <u>Value Tax Purpose</u> <u>Full Value Estimate</u>

PROPERTY TAXES		% Change From	Taxable Assessed Value or Units	Rates per \$1000		
Taxing Purpose	Total Tax Levy	Prior Year	Tunuse Tassessed Value of Chills	or per Unit	Tax Amount	
County Tax - 2017	54,596,538	2.2	36,000.00	12.855235	462.79	
Town Tax - 2017	609,801	10.4	36,000.00	5.099040	183.57	
L.v. Fire Protection TOT	AL 21,500	0.0	36,000.00	.696210	25.06	
If 65 or over, and this is your primary residence, you may be						
eligible for a Sr. Citizen exe	mption. You must apply by 3/1.					

Property description(s): 25 04 07

Penalty/Interest	<u>Amount</u>	Total Due
0.00	671.42	671.42
6.71	671.42	678.13
13.43	671.42	684.85
	<b>0.00</b> 6.71	<b>0.00 671.42</b> 6.71 671.42

TOTAL TAXES DUE

\$671.42

Apply For Third Party Notification By: 11/01/2017



Taxes paid by \_\_\_\_\_CA CH

## CHECK BOX [ ] AND RETURN ENTIRE BILL FOR RECEIPT

Bill No. 000380 2017 TOWN & COUNTY TAXES 046000 54.002-1-24.15 RECEIVER'S STUB Mansfield Town of: Pay By: 01/31/2017 **Bank Code** 0.00 671.42 671.42 School: Catt-LV Central 02/28/2017 6.71 671.42 678.13 Property Address: Dublin Rd TOTAL TAXES DUE 671.42 03/31/2017 684.85 13.43 \$671.42

Harig David 341 Woodside Rd Angola, NY 14006



\* For Fiscal Year 01/01/2017 to 12/31/2017

\* Warrant Date 01/01/2017

Bill No. Sequence No.

Page No.

000381 348

1 of 1

MAKE CHECKS PAYABLE TO:

Betty Jane Horning, Collector Town of Mansfield 7691 Toad Hollow Rd Little Valley, NY 14755 716-938-9360 716-257-9288

TO PAY IN PERSON

Monday 9:30AM-3:30PM Thursday 5PM-8PM Saturday 9AM-1PM At Mansfield Town Hall 7691 Toad Hollow Rd

SWIS S/B/L ADDRESS & LEGAL DESCRIPTION & CK DIGIT

54.001-3-5.3 046000 Address: 6278 Hart Rd Town of: Mansfield Catt-LV Central School:

NYS Tax & Finance School District Code:

110,900

100.00

110,900

260 - Seasonal res Roll Sect. 1

27.25

Parcel Acreage: Account No.

**Bank Code** 

**Estimated State Aid:** 

CNTY 21,300,484

TOWN 143,891

PROPERTY TAXPAYER'S BILL OF RIGHTS

Harris James M

Trainor Michael J 87 Highland Ave.

Buffalo, NY 14222

The Total Assessed Value of this property is:

The Uniform Percentage of Value used to establish assessments in your municipality was:

The assessor estimates the Full Market Value of this property as of July 1, 2015 was:

If you feel your assessment is too high, you have the right to seek a reduction in the future. For further information, please talk to your assessor or go to www.cattco.org/real\_property. Please note that the period for filing complaints

on the above assessment has passed.

For more information, call your assessor at 716/307-3959

Value Tax Purpose Full Value Estimate Value Exemption Exemption Tax Purpose Full Value Estimate

PROPERTY TAXES <u>Taxing Purpose</u>	Total Tax Levy	% Change From <u>Prior Year</u>	Taxable Assessed Value or Units	Rates per \$1000 or per Unit	Tax Amount	
County Tax - 2017	54,596,538	2.2	110,900.00	12.855235	1,425.65	
Town Tax - 2017	609,801	10.4	110,900.00	5.099040	565.48	
L.v. Fire Protection TOTAL	21,500	0.0	110,900.00	.696210	77.21	
If 65 or over, and this is your primary residence, you may be						
eligible for a Sr. Citizen exemption. You must apply by 3/1.						

Property description(s): 57 04 07

PENALI	Y SCHEDULE	Penalty/Interest	<u>Amount</u>	Total Due
Due By:	01/31/2017	0.00	2,068.34	2,068.34
	02/28/2017	20.68	2,068.34	2,089.02
	03/31/2017	41.37	2,068.34	2,109.71

TOTAL TAXES DUE

\$2,068.34

Apply For Third Party Notification By: 11/01/2017

### CHECK BOX [ ] AND RETURN ENTIRE BILL FOR RECEIPT

Bill No. 000381 2017 TOWN & COUNTY TAXES 046000 54.001-3-5.3 RECEIVER'S STUB Mansfield Town of: Pay By: 01/31/2017 **Bank Code** 0.00 2,068.34 2,068.34 School: Catt-LV Central 02/28/2017 20.68 2,068.34 2,089.02 Property Address: 6278 Hart Rd TOTAL TAXES DUE 03/31/2017 41.37 2,068.34 2,109.71 \$2,068.34

Harris James M Trainor Michael J 87 Highland Ave. Buffalo, NY 14222



\* For Fiscal Year 01/01/2017 to 12/31/2017

\* Warrant Date 01/01/2017

Bill No. Sequence No. Page No.

000382 349

1 of 1

### MAKE CHECKS PAYABLE TO:

Betty Jane Horning, Collector Town of Mansfield 7691 Toad Hollow Rd Little Valley, NY 14755 716-938-9360 716-257-9288

### TO PAY IN PERSON

Monday 9:30AM-3:30PM Thursday 5PM-8PM Saturday 9AM-1PM At Mansfield Town Hall 7691 Toad Hollow Rd

# SWIS S/B/L ADDRESS & LEGAL DESCRIPTION & CK DIGIT

36.004-1-29.7 046000 Cross Rd (Off) Address: Town of: Mansfield Catt-LV Central School:

NYS Tax & Finance School District Code:

314 - Rural vac<10 Roll Sect. 1

1.20

Parcel Acreage:

Account No.

**Estimated State Aid:** 

**Bank Code** 

CNTY 21,300,484

TOWN 143,891

# PROPERTY TAXPAYER'S BILL OF RIGHTS

Hart Danny R

Hart Geraldine 7668 Toad Hollow Rd

Little Valley, NY 14755

The Total Assessed Value of this property is:

2,900 The Uniform Percentage of Value used to establish assessments in your municipality was: 100.00 The assessor estimates the Full Market Value of this property as of July 1, 2015 was: 2,900

If you feel your assessment is too high, you have the right to seek a reduction in the future. For further information, please talk to your assessor or go to www.cattco.org/real\_property. Please note that the period for filing complaints on the above assessment has passed.

Value Tax Purpose Full Value Estimate Value Exemption Exemption Tax Purpose Full Value Estimate

PROPERTY TAXES  Taxing Purpose	<u>S</u>	Total Tax Levy	% Change From <u>Prior Year</u>	<b>Taxable Assessed Value or Units</b>	Rates per \$1000 or per Unit	Tax Amount
County Tax - 2017		54,596,538	2.2	2,900.00	12.855235	37.28
Town Tax - 2017		609,801	10.4	2,900.00	5.099040	14.79
Fire	TOTAL	55,000	1.0	2,900.00	1.249200	3.62
If 65 or over, and this is your primary residence, you may be						
eligible for a Sr. Citizen exemption. You must apply by 3/1.						
For more information, call your assessor at 716/307-3959						

Property description(s): 39 04 07

PENALTY SCHEDULE	Penalty/Interest	<u>Amount</u>	Total Due
Due By: 01/31/2017	0.00	55.69	55.69
02/28/2017	0.56	55.69	56.25
03/31/2017	1.11	55.69	56.80

TOTAL TAXES DUE

\$55.69

Apply For Third Party Notification By: 11/01/2017

### CHECK BOX [ ] AND RETURN ENTIRE BILL FOR RECEIPT

Bill No. 000382 2017 TOWN & COUNTY TAXES 046000 36.004-1-29.7 RECEIVER'S STUB Mansfield Town of: Pay By: 01/31/2017 **Bank Code** 0.00 55.69 55.69 School: Catt-LV Central 02/28/2017 0.56 55.69 56.25 Property Address: Cross Rd (Off) TOTAL TAXES DUE 03/31/2017 55.69 56.80 1.11 \$55.69

Hart Danny R Hart Geraldine 7668 Toad Hollow Rd Little Valley, NY 14755



\* For Fiscal Year 01/01/2017 to 12/31/2017

\* Warrant Date 01/01/2017

Bill No. Sequence No.

000383

Page No.

350 1 of 1

# MAKE CHECKS PAYABLE TO:

Betty Jane Horning, Collector Town of Mansfield 7691 Toad Hollow Rd Little Valley, NY 14755 716-938-9360 716-257-9288

### TO PAY IN PERSON

Monday 9:30AM-3:30PM Thursday 5PM-8PM Saturday 9AM-1PM At Mansfield Town Hall 7691 Toad Hollow Rd

Hart Danny R Hart Geraldine 7668 Toad Hollow Rd Little Valley, NY 14755-9773

## SWIS S/B/L ADDRESS & LEGAL DESCRIPTION & CK DIGIT

36.020-1-5.1 046000

Address: 7668 Toad Hollow Rd

Town of: Mansfield Catt-LV Central School:

NYS Tax & Finance School District Code:

210 - 1 Family Res Roll Sect. 1 **Parcel Dimensions:** 215.00 X 162.44

Account No.

**Bank Code** 

**Estimated State Aid:** 

108,000

100.00

CNTY 21,300,484

TOWN 143,891

PROPERTY TAXPAYER'S BILL OF RIGHTS The Total Assessed Value of this property is:

The Uniform Percentage of Value used to establish assessments in your municipality was:

The assessor estimates the Full Market Value of this property as of July 1, 2015 was: 108,000 If you feel your assessment is too high, you have the right to seek a reduction in the future. For further information, please talk to your assessor or go to www.cattco.org/real\_property. Please note that the period for filing complaints

on the above assessment has passed.

Value Tax Purpose Full Value Estimate Value Exemption Exemption Tax Purpose Full Value Estimate

PROPERTY TAXE Taxing Purpose	<u>ES</u>	Total Tax Levy	% Change From <u>Prior Year</u>	Taxable Assessed Value or Units	Rates per \$1000 or per Unit	Tax Amount
County Tax - 2017		54,596,538	2.2	108,000.00	12.855235	1,388.37
Town Tax - 2017		609,801	10.4	108,000.00	5.099040	550.70
Fire	TOTAL	55,000	1.0	108,000.00	1.249200	134.91
If 65 or over, and this is your primary residence, you may be						
eligible for a Sr. Citizen exemption. You must apply by 3/1.						

For more information, call your assessor at 716/307-3959

Property description(s): 39 04 07

Penalty/Interest	<u>Amount</u>	Total Due
0.00	2,073.98	2,073.98
20.74	2,073.98	2,094.72
41.48	2,073.98	2,115.46
	<b>0.00</b> 20.74	0.00         2,073.98           20.74         2,073.98

TOTAL TAXES DUE

41.48

\$2,073.98

000383

\$2,073.98

Apply For Third Party Notification By: 11/01/2017

2,115.46

### CHECK BOX [ ] AND RETURN ENTIRE BILL FOR RECEIPT

Bill No. 2017 TOWN & COUNTY TAXES 046000 36.020-1-5.1 RECEIVER'S STUB Mansfield Town of: Pay By: 01/31/2017 **Bank Code** 0.00 2.073.98 2.073.98 School: Catt-LV Central 02/28/2017 20.74 2,073.98 2,094.72 Property Address: 7668 Toad Hollow Rd TOTAL TAXES DUE

03/31/2017

Hart Danny R Hart Geraldine 7668 Toad Hollow Rd Little Valley, NY 14755-9773



2,073.98

\* For Fiscal Year 01/01/2017 to 12/31/2017

\* Warrant Date 01/01/2017

Bill No. Sequence No.

000384 351

Page No.

1 of 1

### MAKE CHECKS PAYABLE TO:

Betty Jane Horning, Collector Town of Mansfield 7691 Toad Hollow Rd Little Valley, NY 14755 716-938-9360 716-257-9288

### TO PAY IN PERSON

Monday 9:30AM-3:30PM Thursday 5PM-8PM Saturday 9AM-1PM At Mansfield Town Hall 7691 Toad Hollow Rd

# SWIS S/B/L ADDRESS & LEGAL DESCRIPTION & CK DIGIT

36.003-2-10.3 046000 Address: Jersey Hollow Rd Town of: Mansfield Catt-LV Central School:

NYS Tax & Finance School District Code:

28,900

311 - Res vac land Roll Sect. 1

Parcel Acreage: Account No. 0209

24.70

**Bank Code** 

**Estimated State Aid:** 

CNTY 21,300,484

TOWN 143,891

PROPERTY TAXPAYER'S BILL OF RIGHTS

Hart-Friedl Bonita K

Little Valley, NY 14755

Solsbee Sharyl A 7497 Jersey Hollow Rd

The Total Assessed Value of this property is:

The Uniform Percentage of Value used to establish assessments in your municipality was:

100.00 The assessor estimates the Full Market Value of this property as of July 1, 2015 was: 28,900

If you feel your assessment is too high, you have the right to seek a reduction in the future. For further information, please talk to your assessor or go to www.cattco.org/real\_property. Please note that the period for filing complaints on the above assessment has passed.

<b>Exemption</b>	<u>Value Tax Purpose Full V</u>	Value Estimate Exemption	on <u>Value</u> <u>Tax Purpose</u>	Full Value Estimate
Ag Dist	10.763 CO/TOWN/SCH	10.763		

PROPERTY TAXES		% Change From	Taxable Assessed Value or Units	Rates per \$1000		
Taxing Purpose	Total Tax Levy	Prior Year		or per Unit	Tax Amount	
County Tax - 2017	54,596,538	2.2	18,137.00	12.855235	233.16	
Town Tax - 2017	609,801	10.4	18,137.00	5.099040	92.48	
Fire TOTA	AL 55,000	1.0	28,900.00	1.249200	36.10	
If 65 or over, and this is your primary residence, you may be						
eligible for a Sr. Citizen exemption. You must apply by 3/1.						
For more information, call your assessor at 716/307-3959						

MAY BE SUBJECT TO PAYMENT UNDER AG DIST LAW UNTIL 2020

Property description(s): 63 04 07

Penalty/Interest	Amount	<u> 1 otal Due</u>
0.00	361.74	361.74
3.62	361.74	365.36
7.23	361.74	368.97
	<b>0.00</b> 3.62	0.00     361.74       3.62     361.74

TOTAL TAXES DUE

\$361.74

Apply For Third Party Notification By: 11/01/2017

### CHECK BOX [ ] AND RETURN ENTIRE BILL FOR RECEIPT

		20	)17 TOWN & (	COUNTY TA	XES		Bill No.	000384
Town of:	Mansfield		RECEIVER'S	S STUB			046000	36.003-2-10.3
School:	Catt-LV Central	Pay By:	01/31/2017	0.00	361.74	361.74	Bank Coo	le
Property Address:	Jersey Hollow Rd		02/28/2017	3.62	361.74	365.36	TOTAL	TAXES DUE
	•		03/31/2017	7.23	361.74	368.97		\$361.74

Hart-Friedl Bonita K Solsbee Sharvl A 7497 Jersey Hollow Rd Little Valley, NY 14755



\* For Fiscal Year 01/01/2017 to 12/31/2017

\* Warrant Date 01/01/2017

Bill No. Sequence No.

000385

Page No.

352 1 of 1

### MAKE CHECKS PAYABLE TO:

Betty Jane Horning, Collector Town of Mansfield 7691 Toad Hollow Rd Little Valley, NY 14755 716-938-9360 716-257-9288

### TO PAY IN PERSON

Monday 9:30AM-3:30PM Thursday 5PM-8PM Saturday 9AM-1PM At Mansfield Town Hall 7691 Toad Hollow Rd

Hart-Friedl Bonita K Solsbee Sharyl A 7497 Jersey Hollow Rd Little Valley, NY 14755

## SWIS S/B/L ADDRESS & LEGAL DESCRIPTION & CK DIGIT

45.001-2-6.1 046000

Address: 7497 Jersey Hollow Rd

Town of: Mansfield Catt-LV Central School:

NYS Tax & Finance School District Code:

240 - Rural res Roll Sect. 1 195.95

Parcel Acreage: Account No. 0210

**Bank Code** 

CNTY 21,300,484 **Estimated State Aid:** 

285,000

TOWN 143,891

The Total Assessed Value of this property is:

The Uniform Percentage of Value used to establish assessments in your municipality was: 100.00 The assessor estimates the Full Market Value of this property as of July 1, 2015 was: 285,000

If you feel your assessment is too high, you have the right to seek a reduction in the future. For further information, please talk to your assessor or go to www.cattco.org/real\_property. Please note that the period for filing complaints on the above assessment has passed.

For more information, call your assessor at 716/307-3959

PROPERTY TAXPAYER'S BILL OF RIGHTS

<b>Exemption</b>	<u>Value Tax Purpose</u> <u>Full Value Estimate</u>	<b>Exemption</b>	<u>Value</u> <u>Tax Purpose</u> <u>Full Value Estimate</u>
Vet Com Ct	20,000 COUNTY/TOWN 20,000	Ag Dist	17,079 CO/TOWN/SCH 17,079

PROPERTY TAXES	<u>S</u>		% Change From	Taxable Assessed Value or Units	Rates per \$1000	
Taxing Purpose		Total Tax Levy	Prior Year	Tunus Tabbesseu Vuide 62 Cinus	or per Unit	Tax Amount
County Tax - 2017		54,596,538	2.2	247,921.00	12.855235	3,187.08
Town Tax - 2017		609,801	10.4	247,921.00	5.099040	1,264.16
Fire	TOTAL	55,000	1.0	285,000.00	1.249200	356.02
If 65 or over, and this is your primary residence, you may be						
eligible for a Sr. Citizen exemption. You must apply by 3/1.						

MAY BE SUBJECT TO PAYMENT UNDER AG DIST LAW UNTIL 2020

Property description(s): 63 04 07 Trailer

Penalty/Interest	<u>Amount</u>	Total Due
0.00	4,807.26	4,807.26
48.07	4,807.26	4,855.33
96.15	4,807.26	4,903.41
	<b>0.00</b> 48.07	<b>0.00 4,807.26</b> 48.07 4,807.26

TOTAL TAXES DUE

\$4,807.26

Apply For Third Party Notification By: 11/01/2017

### CHECK BOX [ ] AND RETURN ENTIRE BILL FOR RECEIPT

Bill No. 000385 2017 TOWN & COUNTY TAXES 046000 45.001-2-6.1 RECEIVER'S STUB Mansfield Town of: **Bank Code** Pay By: 01/31/2017 0.00 4.807.26 4.807.26 School: Catt-LV Central 02/28/2017 48.07 4,807.26 4,855.33 Property Address: 7497 Jersey Hollow Rd TOTAL TAXES DUE 03/31/2017 4,807.26 96.15 4,903.41 \$4,807.26

Hart-Friedl Bonita K Solsbee Sharvl A 7497 Jersey Hollow Rd Little Valley, NY 14755



\* For Fiscal Year 01/01/2017 to 12/31/2017

\* Warrant Date 01/01/2017

Bill No. Sequence No.

5.85

000386

Page No.

353 1 of 1

#### MAKE CHECKS PAYABLE TO: TO PAY IN PERSON

Betty Jane Horning, Collector Town of Mansfield 7691 Toad Hollow Rd Little Valley, NY 14755 716-938-9360 716-257-9288 Monday 9:30AM-3:30PM Thursday 5PM-8PM Saturday 9AM-1PM At Mansfield Town Hall 7691 Toad Hollow Rd

Hartnett Thomas E Wilber Marsha J 3251 Five Mile Rd Allegany, NY 14706

# SWIS S/B/L ADDRESS & LEGAL DESCRIPTION & CK DIGIT

54.002-1-24.4 046000 Address: Dublin Rd Lot B Town of: Mansfield Catt-LV Central School:

NYS Tax & Finance School District Code:

314 - Rural vac<10 Roll Sect. 1

Parcel Acreage: Account No.

**Estimated State Aid:** 

**Bank Code** 

CNTY 21,300,484

TOWN 143,891

PROPERTY TAXPAYER'S BILL OF RIGHTS

The Total Assessed Value of this property is:

25,200

The Uniform Percentage of Value used to establish assessments in your municipality was:

100.00

The assessor estimates the Full Market Value of this property as of July 1, 2015 was: 25,200

If you feel your assessment is too high, you have the right to seek a reduction in the future. For further information, please talk to your assessor or go to www.cattco.org/real\_property. Please note that the period for filing complaints on the above assessment has passed.

Value Tax Purpose Full Value Estimate Value Exemption Exemption Tax Purpose Full Value Estimate

PROPERTY TAXES			% Change From	Taxable Assessed Value or Units	Rates per \$1000	
Taxing Purpose		Total Tax Levy	Prior Year		or per Unit	Tax Amount
County Tax - 2017		54,596,538	2.2	25,200.00	12.855235	323.95
Town Tax - 2017		609,801	10.4	25,200.00	5.099040	128.50
L.v. Fire Protection	TOTAL	21,500	0.0	25,200.00	.696210	17.54
If 65 or over, and this is your primary residence, you may be						
eligible for a Sr. Citizen exemption. You must apply by 3/1.						

Property description(s): 25 04 07

For more information, call your assessor at 716/307-3959

Ff 172.40

PENALTY SCHEDULE	Penalty/Interest	<b>Amount</b>	Total Due	
Due By: 01/31/2017	0.00	469.99	469.99	
02/28/2017	4.70	469.99	474.69	
03/31/2017	9.40	469.99	479.39	

TOTAL TAXES DUE

\$469.99

Apply For Third Party Notification By: 11/01/2017

### CHECK BOX [ ] AND RETURN ENTIRE BILL FOR RECEIPT

Bill No. 000386 2017 TOWN & COUNTY TAXES 046000 54.002-1-24.4 RECEIVER'S STUB Mansfield Town of: Pay By: 01/31/2017 **Bank Code** 0.00 469.99 469.99 School: Catt-LV Central 02/28/2017 4.70 469.99 474.69 Property Address: Dublin Rd Lot B TOTAL TAXES DUE 469.99 479.39 03/31/2017 9.40 \$469.99

Hartnett Thomas E Wilber Marsha J 3251 Five Mile Rd Allegany, NY 14706



\* For Fiscal Year 01/01/2017 to 12/31/2017

\* Warrant Date 01/01/2017

Bill No. Sequence No.

000387 354

Page No. 1 of 1

MAKE CHECKS PAYABLE TO:

Betty Jane Horning, Collector Town of Mansfield 7691 Toad Hollow Rd Little Valley, NY 14755 716-938-9360 716-257-9288

TO PAY IN PERSON

Monday 9:30AM-3:30PM Thursday 5PM-8PM Saturday 9AM-1PM At Mansfield Town Hall 7691 Toad Hollow Rd

SWIS S/B/L ADDRESS & LEGAL DESCRIPTION & CK DIGIT

54.002-1-24.5 046000

Address: Dublin Rd (Off) Lot 5

Town of: Mansfield Catt-LV Central School:

NYS Tax & Finance School District Code:

54,800

100.00

54,800

312 - Vac w/imprv Roll Sect. 1

20.85

Parcel Acreage: Account No.

**Estimated State Aid:** 

**Bank Code** 

CNTY 21,300,484

TOWN 143,891

PROPERTY TAXPAYER'S BILL OF RIGHTS

Hartnett Thomas E

Allegany, NY 14706

Wilber Marsha J 3251 Five Mile Rd

The Total Assessed Value of this property is:

The Uniform Percentage of Value used to establish assessments in your municipality was:

The assessor estimates the Full Market Value of this property as of July 1, 2015 was:

If you feel your assessment is too high, you have the right to seek a reduction in the future. For further information, please talk to your assessor or go to www.cattco.org/real\_property. Please note that the period for filing complaints

on the above assessment has passed.

Value Tax Purpose Full Value Estimate Value Exemption Exemption Tax Purpose Full Value Estimate

PROPERTY TAXES  Taxing Purpose		Total Tax Levy	% Change From <u>Prior Year</u>	Taxable Assessed Value or Units	Rates per \$1000 or per Unit	Tax Amount
County Tax - 2017		54,596,538	2.2	54,800.00	12.855235	704.47
Town Tax - 2017		609,801	10.4	54,800.00	5.099040	279.43
L.v. Fire Protection T	ΓΟΤΑL	21,500	0.0	54,800.00	.696210	38.15
If 65 or over, and this is your primary residence, you may be						
eligible for a Sr. Citizen exemption. You must apply by 3/1.						

For more information, call your assessor at 716/307-3959

Property description(s): 25 04 07

PENALTY SCHEDULE	Penalty/Interest	<b>Amount</b>	Total Due	TOTAL TAVECDIE
Due By: 01/31/2017	0.00	1,022.05	1,022.05	TOTAL TAXES DUE
02/28/2017	10.22	1,022.05	1,032.27	
03/31/2017	20.44	1,022.05	1,042.49	

\$1,022.05

Apply For Third Party Notification By: 11/01/2017

### CHECK BOX [ ] AND RETURN ENTIRE BILL FOR RECEIPT

Bill No. 000387 2017 TOWN & COUNTY TAXES 046000 54.002-1-24.5 RECEIVER'S STUB Mansfield Town of: Pay By: 01/31/2017 **Bank Code** 0.00 1.022.05 1.022.05 School: Catt-LV Central 02/28/2017 10.22 1,022.05 1,032.27 Property Address: Dublin Rd (Off) Lot 5 TOTAL TAXES DUE 03/31/2017 20.44 1,022.05 1,042.49 \$1,022.05

Hartnett Thomas E Wilber Marsha J 3251 Five Mile Rd Allegany, NY 14706



\* For Fiscal Year 01/01/2017 to 12/31/2017

\* Warrant Date 01/01/2017

Bill No. Sequence No.

000388 355

Page No.

1 of 1

### MAKE CHECKS PAYABLE TO:

Betty Jane Horning, Collector Town of Mansfield 7691 Toad Hollow Rd Little Valley, NY 14755 716-938-9360 716-257-9288

### TO PAY IN PERSON

Monday 9:30AM-3:30PM Thursday 5PM-8PM Saturday 9AM-1PM At Mansfield Town Hall 7691 Toad Hollow Rd

Haslett Kim Schrock Bill 372 Rensel Rd

New Bethleham, PA 16242

## SWIS S/B/L ADDRESS & LEGAL DESCRIPTION & CK DIGIT

55.001-2-15.3 046000

Address: 6448 Plum Creek Rd

Town of: Mansfield Ellicottville Cent School:

NYS Tax & Finance School District Code:

125,000

100.00

125,000

210 - 1 Family Res Roll Sect. 1

1.30

Parcel Acreage:

Account No.

**Estimated State Aid:** 

**Bank Code** 

CNTY 21,300,484

TOWN 143,891

## PROPERTY TAXPAYER'S BILL OF RIGHTS

The Total Assessed Value of this property is:

The Uniform Percentage of Value used to establish assessments in your municipality was: The assessor estimates the Full Market Value of this property as of July 1, 2015 was:

If you feel your assessment is too high, you have the right to seek a reduction in the future. For further information, please talk to your assessor or go to www.cattco.org/real\_property. Please note that the period for filing complaints

on the above assessment has passed.

For more information, call your assessor at 716/307-3959

Value Tax Purpose Full Value Estimate Value Exemption Exemption Tax Purpose Full Value Estimate

PROPERTY TAXES		% Change From	Taxable Assessed Value or Units	Rates per \$1000		
Taxing Purpose	Total Tax Levy	Prior Year		or per Unit	Tax Amount	
County Tax - 2017	54,596,538	2.2	125,000.00	12.855235	1,606.90	
Town Tax - 2017	609,801	10.4	125,000.00	5.099040	637.38	
Evil Fire Protection TO	TAL 24,291	0.0	125,000.00	.525293	65.66	
If 65 or over, and this is your primary residence, you may be						
eligible for a Sr. Citizen exemption. You must apply by 3/1.						

Property description(s): 02 04 07

PENALT	Y SCHEDULE	Penaity/Interest	<u>Amount</u>	Total Due
Due By:	01/31/2017	0.00	2,309.94	2,309.94
	02/28/2017	23.10	2,309.94	2,333.04
	03/31/2017	46.20	2,309.94	2,356.14

TOTAL TAXES DUE

\$2,309.94

Apply For Third Party Notification By: 11/01/2017

Ellicottville Cent

6448 Plum Creek Rd

### CHECK BOX [ ] AND RETURN ENTIRE BILL FOR RECEIPT

2017 TOWN & COUNTY TAXES RECEIVER'S STUB Mansfield

Pay By: 01/31/2017 0.00 2,309,94 02/28/2017 23.10 2,309.94

2,309,94 2,333.04 03/31/2017 46.20 2,309.94 2,356.14

Bill No. 000388 046000 55.001-2-15.3

**Bank Code** 

TOTAL TAXES DUE

\$2,309.94

Haslett Kim Schrock Bill 372 Rensel Rd New Bethleham, PA 16242

Town of:

School:

Property Address:



\* For Fiscal Year 01/01/2017 to 12/31/2017

\* Warrant Date 01/01/2017

Bill No. Sequence No.

000390 356

Page No. 356

### **MAKE CHECKS PAYABLE TO:**

Betty Jane Horning, Collector Town of Mansfield 7691 Toad Hollow Rd Little Valley, NY 14755 716-938-9360 716-257-9288

### TO PAY IN PERSON

Monday 9:30AM-3:30PM Thursday 5PM-8PM Saturday 9AM-1PM At Mansfield Town Hall 7691 Toad Hollow Rd SWIS S/B/L ADDRESS & LEGAL DESCRIPTION & CK DIGIT

046000 45.002-1-2.4

Address: 7216 Toad Hollow Rd

Town of: Mansfield School: Catt-LV Central

NYS Tax & Finance School District Code:

240 - Rural res Roll Sect. 1
Parcel Acreage: 7.85

Parcel Acreage: Account No. 0763

**Bank Code** 

**Estimated State Aid:** CNTY 21,300,484

110,000

100.00

110,000

TOWN 143,891

PROPERTY TAXPAYER'S BILL OF RIGHTS

Hebdon James L

7216 Toad Hollow Rd Little Valley, NY 14755

The Total Assessed Value of this property is:

The Uniform Percentage of Value used to establish assessments in your municipality was:

The assessor estimates the Full Market Value of this property as of July 1, 2015 was:

If you feel your assessment is too high, you have the right to seek a reduction in the future. For further information, please talk to your assessor or go to www.cattco.org/real\_property. Please note that the period for filing complaints

on the above assessment has passed.

For more information, call your assessor at 716/307-3959

ExemptionValueTax PurposeFull Value EstimateExemptionValueTax PurposeFull Value Estimate

PROPERTY TAXE Taxing Purpose	<u>s</u>	Total Tax Levy	% Change From <u>Prior Year</u>	Taxable Assessed Value or Units	Rates per \$1000 or per Unit	Tax Amount
County Tax - 2017		54,596,538	2.2	110,000.00	12.855235	1,414.08
Town Tax - 2017		609,801	10.4	110,000.00	5.099040	560.89
Fire	TOTAL	55,000	1.0	110,000.00	1.249200	137.41
If 65 or over, and this is your primary residence, you may be						
eligible for a Sr. Citizen exemption. You must apply by 3/1.						

Property description(s): 45 04 07

Penalty/Interest	<u>Amount</u>	Total Due
0.00	2,112.38	2,112.38
21.12	2,112.38	2,133.50
42.25	2,112.38	2,154.63
	<b>0.00</b> 21.12	0.00         2,112.38           21.12         2,112.38

TOTAL TAXES DUE

\$2,112.38

Apply For Third Party Notification By: 11/01/2017

Taxes paid by \_\_\_\_\_CA CH

### CHECK BOX [ ] AND RETURN ENTIRE BILL FOR RECEIPT

Bill No. 000390 2017 TOWN & COUNTY TAXES 046000 45.002-1-2.4 RECEIVER'S STUB Mansfield Town of: Pay By: 01/31/2017 **Bank Code** 0.00 2.112.38 2.112.38 School: Catt-LV Central 02/28/2017 21.12 2,112.38 2,133.50 Property Address: 7216 Toad Hollow Rd TOTAL TAXES DUE 03/31/2017 42.25 2,154.63 2.112.38 \$2,112.38

Hebdon James L 7216 Toad Hollow Rd Little Valley, NY 14755



\* For Fiscal Year 01/01/2017 to 12/31/2017

\* Warrant Date 01/01/2017

Bill No. Sequence No.

000391

Page No.

357 1 of 1

# MAKE CHECKS PAYABLE TO:

Betty Jane Horning, Collector Town of Mansfield 7691 Toad Hollow Rd Little Valley, NY 14755 716-938-9360 716-257-9288

### TO PAY IN PERSON

Monday 9:30AM-3:30PM Thursday 5PM-8PM Saturday 9AM-1PM At Mansfield Town Hall 7691 Toad Hollow Rd

SWIS S/B/L ADDRESS & LEGAL DESCRIPTION & CK DIGIT

54.001-3-16.1 046000

Address: 6090 Toad Hollow Rd

Town of: Mansfield Catt-LV Central School:

NYS Tax & Finance School District Code:

40,500

100.00

40,500

270 - Mfg housing Roll Sect. 1

3.84

Parcel Acreage:

Account No.

**Bank Code** 

**Estimated State Aid:** 

CNTY 21,300,484

TOWN 143,891

PROPERTY TAXPAYER'S BILL OF RIGHTS

Hebdon William J

6090 Toad Hollow Rd Little Valley, NY 14755

The Total Assessed Value of this property is:

The Uniform Percentage of Value used to establish assessments in your municipality was: The assessor estimates the Full Market Value of this property as of July 1, 2015 was:

If you feel your assessment is too high, you have the right to seek a reduction in the future. For further information, please talk to your assessor or go to www.cattco.org/real\_property. Please note that the period for filing complaints on the above assessment has passed.

Value Tax Purpose Full Value Estimate Value Exemption Exemption Tax Purpose Full Value Estimate

PROPERTY TAXES			% Change From	Taxable Assessed Value or Units	Rates per \$1000	
Taxing Purpose	Tota	al Tax Levy	Prior Year		or per Unit	Tax Amount
County Tax - 2017		54,596,538	2.2	40,500.00	12.855235	520.64
Town Tax - 2017		609,801	10.4	40,500.00	5.099040	206.51
L.v. Fire Protection T	TOTAL	21,500	0.0	40,500.00	.696210	28.20
If 65 or over, and this is your primary residence, you may be						
eligible for a Sr. Citizen exemption. You must apply by 3/1.						
For more information, call your assessor at 716/307-3959						

Property description(s): 57 04 07

PENALTY SCHEDULE	Penaity/Interest	<u>Amount</u>	Total Due
Due By: 01/31/2017	0.00	755.35	755.35
02/28/2017	7.55	755.35	762.90
03/31/2017	15.11	755.35	770.46

TOTAL TAXES DUE

\$755.35

Apply For Third Party Notification By: 11/01/2017

### CHECK BOX [ ] AND RETURN ENTIRE BILL FOR RECEIPT

Bill No. 000391 2017 TOWN & COUNTY TAXES 046000 54.001-3-16.1 RECEIVER'S STUB Mansfield Town of: Pay By: 01/31/2017 **Bank Code** 0.00 755.35 755.35 School: Catt-LV Central 02/28/2017 7.55 755.35 762.90 Property Address: 6090 Toad Hollow Rd TOTAL TAXES DUE 03/31/2017 755.35 770.46 15.11 \$755.35

Hebdon William J 6090 Toad Hollow Rd Little Valley, NY 14755



\* For Fiscal Year 01/01/2017 to 12/31/2017

\* Warrant Date 01/01/2017

Bill No. Sequence No.

000393

Page No.

358 1 of 1

# MAKE CHECKS PAYABLE TO:

Betty Jane Horning, Collector Town of Mansfield 7691 Toad Hollow Rd Little Valley, NY 14755 716-938-9360 716-257-9288

### TO PAY IN PERSON

Monday 9:30AM-3:30PM Thursday 5PM-8PM Saturday 9AM-1PM At Mansfield Town Hall 7691 Toad Hollow Rd

SWIS S/B/L ADDRESS & LEGAL DESCRIPTION & CK DIGIT

46.003-1-29.2 046000

Address: Hencoop Hollow Rd

Town of: Mansfield Ellicottville Cent **School:** 

NYS Tax & Finance School District Code:

311 - Res vac land Roll Sect. 1 **Parcel Dimensions:** 51.00 X 121.90

Account No.

**Bank Code** 

CNTY 21,300,484 **Estimated State Aid:** 

10,000

100.00

10,000

TOWN 143,891

PROPERTY TAXPAYER'S BILL OF RIGHTS

Heine Bruce

1230 Front St

Silver Creek, NY 14136

The Total Assessed Value of this property is:

The Uniform Percentage of Value used to establish assessments in your municipality was: The assessor estimates the Full Market Value of this property as of July 1, 2015 was:

If you feel your assessment is too high, you have the right to seek a reduction in the future. For further information, please talk to your assessor or go to www.cattco.org/real\_property. Please note that the period for filing complaints

on the above assessment has passed.

For more information, call your assessor at 716/307-3959

Value Tax Purpose Full Value Estimate Value Exemption Exemption Tax Purpose Full Value Estimate

PROPERTY TAXES		% Change From	Taxable Assessed Value or Units	Rates per \$1000	
Taxing Purpose	Total Tax Levy	Prior Year		or per Unit	Tax Amount
County Tax - 2017	54,596,538	2.2	10,000.00	12.855235	128.55
Town Tax - 2017	609,801	10.4	10,000.00	5.099040	50.99
Evil Fire Protection TOTAL	24,291	0.0	10,000.00	.525293	5.25
If 65 or over, and this is your primary residence, you may be					
eligible for a Sr. Citizen exemption. You must apply by 3/1.					

PENALTY SCHEDULE	Penalty/Interest	Amount	<b>Total Due</b>	TOTAL TAXES DUE	\$184.79
Due By: 01/31/2017	0.00	184.79	184.79	IOIAL TAXES DUE	\$104.79
02/28/2017	1.85	184.79	186.64		
03/31/2017	3.70	184 70	188.40		

Apply For Third Party Notification By: 11/01/2017

CHECK BOX [ ] AND RETURN ENTIRE BILL FOR RECEIPT

Bill No. 000393 2017 TOWN & COUNTY TAXES 046000 46.003-1-29.2 RECEIVER'S STUB Mansfield Town of: Pay By: 01/31/2017 **Bank Code** 0.00 184.79 184.79 School: Ellicottville Cent 02/28/2017 1.85 184.79 186.64 Property Address: TOTAL TAXES DUE Hencoop Hollow Rd 03/31/2017 3.70 184.79 188.49 \$184.79

Heine Bruce 1230 Front St Silver Creek, NY 14136



\* For Fiscal Year 01/01/2017 to 12/31/2017

\* Warrant Date 01/01/2017

Bill No. Sequence No.

000396 359

Page No.

1 of 1

### MAKE CHECKS PAYABLE TO:

Betty Jane Horning, Collector Town of Mansfield 7691 Toad Hollow Rd Little Valley, NY 14755 716-938-9360 716-257-9288

### TO PAY IN PERSON

Monday 9:30AM-3:30PM Thursday 5PM-8PM Saturday 9AM-1PM At Mansfield Town Hall 7691 Toad Hollow Rd

Helms Daniel J Roll Debra A PO Box 1432

Ellicottville, NY 14731

## SWIS S/B/L ADDRESS & LEGAL DESCRIPTION & CK DIGIT

37.003-1-48 046000

Address: 7641 Ellicottville-Maples Rd

Town of: Mansfield Ellicottville Cent School:

NYS Tax & Finance School District Code:

265,000

100.00

265,000

210 - 1 Family Res Roll Sect. 1

Parcel Acreage: 7.00

Account No.

**Bank Code** 

**Estimated State Aid:** 

CNTY 21,300,484

TOWN 143,891

PROPERTY TAXPAYER'S BILL OF RIGHTS

The Total Assessed Value of this property is:

The Uniform Percentage of Value used to establish assessments in your municipality was: The assessor estimates the Full Market Value of this property as of July 1, 2015 was:

If you feel your assessment is too high, you have the right to seek a reduction in the future. For further information, please talk to your assessor or go to www.cattco.org/real\_property. Please note that the period for filing complaints

on the above assessment has passed.

For more information, call your assessor at 716/307-3959

Value Tax Purpose Full Value Estimate Value Exemption Exemption Tax Purpose Full Value Estimate

PROPERTY TAXES	<u>S</u>		% Change From	Taxable Assessed Value or Units	Rates per \$1000	
Taxing Purpose		Total Tax Levy	Prior Year		or per Unit	Tax Amount
County Tax - 2017		54,596,538	2.2	265,000.00	12.855235	3,406.64
Town Tax - 2017		609,801	10.4	265,000.00	5.099040	1,351.25
Fire	TOTAL	55,000	1.0	265,000.00	1.249200	331.04
If 65 or over, and this is your primary residence, you may be						
eligible for a Sr. Citizen exemption. You must apply by 3/1.						

Property description(s): 23 04 07

Penaity/Interest	Amount	<u> 1 otai Due</u>
0.00	5,088.93	5,088.93
50.89	5,088.93	5,139.82
101.78	5,088.93	5,190.71
	<b>0.00</b> 50.89	0.00         5,088.93           50.89         5,088.93

TOTAL TAXES DUE

\$5,088.93

Apply For Third Party Notification By: 11/01/2017

### CHECK BOX [ ] AND RETURN ENTIRE BILL FOR RECEIPT

Bill No. 000396 2017 TOWN & COUNTY TAXES 046000 RECEIVER'S STUB 37.003-1-48 Mansfield Town of: Pay By: 01/31/2017 **Bank Code** 0.00 5.088.93 5.088.93 School: Ellicottville Cent 02/28/2017 50.89 5,088.93 5,139.82 Property Address: TOTAL TAXES DUE 7641 Ellicottville-Maples Rd 03/31/2017 101.78 5,088.93 5,190.71 \$5,088.93

Helms Daniel J Roll Debra A PO Box 1432 Ellicottville, NY 14731



\* For Fiscal Year 01/01/2017 to 12/31/2017

\* Warrant Date 01/01/2017

Bill No. Sequence No.

000397

Page No.

360 1 of 1

### MAKE CHECKS PAYABLE TO:

Betty Jane Horning, Collector Town of Mansfield 7691 Toad Hollow Rd Little Valley, NY 14755 716-938-9360 716-257-9288

### TO PAY IN PERSON

Monday 9:30AM-3:30PM Thursday 5PM-8PM Saturday 9AM-1PM At Mansfield Town Hall 7691 Toad Hollow Rd

# SWIS S/B/L ADDRESS & LEGAL DESCRIPTION & CK DIGIT

54.002-1-11.6 046000 Address: Dublin Ter Town of: Mansfield Catt-LV Central School:

NYS Tax & Finance School District Code:

314 - Rural vac<10 Roll Sect. 1

2.26

Parcel Acreage: Account No. 0836

**Bank Code** 

CNTY 21,300,484 **Estimated State Aid:** 10,000

100.00

10,000

TOWN 143,891

PROPERTY TAXPAYER'S BILL OF RIGHTS

The Total Assessed Value of this property is:

For more information, call your assessor at 716/307-3959

Helt Linda

L9G 4T7

The Uniform Percentage of Value used to establish assessments in your municipality was:

189 Sulphur Springs Rd Ancaster, Ont, Canada

The assessor estimates the Full Market Value of this property as of July 1, 2015 was:

If you feel your assessment is too high, you have the right to seek a reduction in the future. For further information, please talk to your assessor or go to www.cattco.org/real\_property. Please note that the period for filing complaints on the above assessment has passed.

Value Tax Purpose Full Value Estimate Value Exemption Exemption Tax Purpose Full Value Estimate

PROPERTY TAXES  Taxing Purpose		Total Tax Levy	% Change From <u>Prior Year</u>	Taxable Assessed Value or Units	Rates per \$1000 or per Unit	Tax Amount
County Tax - 2017		54,596,538	2.2	10,000.00	12.855235	128.55
Town Tax - 2017		609,801	10.4	10,000.00	5.099040	50.99
L.v. Fire Protection	TOTAL	21,500	0.0	10,000.00	.696210	6.96
If 65 or over, and this is your primary residence, you may be eligible for a Sr. Citizen exemption. You must apply by 3/1.						

Property description(s): 34 04 07

Penaity/Interest	<u>Amount</u>	<u> 1 otai Due</u>
0.00	186.50	186.50
1.87	186.50	188.37
3.73	186.50	190.23
	<b>0.00</b> 1.87	0.00         186.50           1.87         186.50

TOTAL TAXES DUE

\$186.50

Apply For Third Party Notification By: 11/01/2017

### CHECK BOX [ ] AND RETURN ENTIRE BILL FOR RECEIPT

Bill No. 000397 2017 TOWN & COUNTY TAXES 046000 54.002-1-11.6 RECEIVER'S STUB Mansfield Town of: Pay By: 01/31/2017 **Bank Code** 0.00 186.50 186.50 School: Catt-LV Central 02/28/2017 1.87 186.50 188.37 Property Address: Dublin Ter TOTAL TAXES DUE 03/31/2017 3.73 186.50 190.23 \$186.50

Helt Linda 189 Sulphur Springs Rd Ancaster, Ont, Canada L9G 4T7



\* For Fiscal Year 01/01/2017 to 12/31/2017

\* Warrant Date 01/01/2017

Bill No. Sequence No.

000398 361

Page No. 1 of 1

### MAKE CHECKS PAYABLE TO:

Betty Jane Horning, Collector Town of Mansfield 7691 Toad Hollow Rd Little Valley, NY 14755 716-938-9360 716-257-9288

#### TO PAY IN PERSON

Monday 9:30AM-3:30PM Thursday 5PM-8PM Saturday 9AM-1PM At Mansfield Town Hall 7691 Toad Hollow Rd

Hendricks Robert W Hendricks Jean 7006 Kidney Rd Little Valley, NY 14755

# SWIS S/B/L ADDRESS & LEGAL DESCRIPTION & CK DIGIT

45.003-1-15.2 046000 Address: 7006 Kidney Rd Town of: Mansfield Catt-LV Central School:

NYS Tax & Finance School District Code:

165,000

100.00

210 - 1 Family Res Roll Sect. 1 2.50

Parcel Acreage: Account No.

**Bank Code** 

**Estimated State Aid:** 

CNTY 21,300,484

TOWN 143,891

# PROPERTY TAXPAYER'S BILL OF RIGHTS

The Total Assessed Value of this property is:

The Uniform Percentage of Value used to establish assessments in your municipality was: The assessor estimates the Full Market Value of this property as of July 1, 2015 was:

165,000 If you feel your assessment is too high, you have the right to seek a reduction in the future. For further information, please talk to your assessor or go to www.cattco.org/real\_property. Please note that the period for filing complaints

on the above assessment has passed.

For more information, call your assessor at 716/307-3959

Value Tax Purpose Full Value Estimate Value Exemption Exemption Tax Purpose Full Value Estimate

PROPERTY TAXE	<u>S</u>		% Change From	Taxable Assessed Value or Units	Rates per \$1000			
Taxing Purpose		Total Tax Levy	Prior Year	Tunus 1255esseu Vuite 62 Cinus	or per Unit	Tax Amount		
County Tax - 2017		54,596,538	2.2	165,000.00	12.855235	2,121.11		
Town Tax - 2017		609,801	10.4	165,000.00	5.099040	841.34		
Fire	TOTAL	55,000	1.0	165,000.00	1.249200	206.12		
If 65 or over, and this is your primary residence, you may be								
eligible for a Sr. Citi	eligible for a Sr. Citizen exemption. You must apply by 3/1.							

Property description(s): 52 04 07

PENALTY SCHEDULE	Penaity/Interest	<u>Amount</u>	Total Due
Due By: 01/31/2017	0.00	3,168.57	3,168.57
02/28/2017	31.69	3,168.57	3,200.26
03/31/2017	63.37	3,168.57	3,231.94

TOTAL TAXES DUE

\$3,168.57

Apply For Third Party Notification By: 11/01/2017

### CHECK BOX [ ] AND RETURN ENTIRE BILL FOR RECEIPT

Mansfield Town of: School: Catt-LV Central Property Address:

7006 Kidney Rd

Hendricks Robert W Hendricks Jean 7006 Kidnev Rd Little Valley, NY 14755 2017 TOWN & COUNTY TAXES RECEIVER'S STUB

Pay By: 01/31/2017 0.00 02/28/2017 31.69 03/31/2017 63.37

3.168.57 3,168.57 3,168.57

3.168.57 3,200.26 3,231.94

Bill No. 000398 046000 45.003-1-15.2

**Bank Code** 

TOTAL TAXES DUE

\$3,168.57



\* For Fiscal Year 01/01/2017 to 12/31/2017

\* Warrant Date 01/01/2017

Bill No. Sequence No.

2.54

000399 362

Page No. 1 of 1

#### MAKE CHECKS PAYABLE TO:

Betty Jane Horning, Collector Town of Mansfield 7691 Toad Hollow Rd Little Valley, NY 14755 716-938-9360 716-257-9288

#### TO PAY IN PERSON

Monday 9:30AM-3:30PM Thursday 5PM-8PM Saturday 9AM-1PM At Mansfield Town Hall 7691 Toad Hollow Rd

Hensel Harold A Sr Hensel Debra S 7012 Toad Hollow Rd Little Valley, NY 14755

# SWIS S/B/L ADDRESS & LEGAL DESCRIPTION & CK DIGIT

45.003-1-7.2 046000

Address: 7012 Toad Hollow Rd

Town of: Mansfield Catt-LV Central School:

NYS Tax & Finance School District Code:

210 - 1 Family Res Roll Sect. 1

Parcel Acreage: Account No. 0566

**Estimated State Aid:** 

**Bank Code** 

CNTY 21,300,484

TOWN 143,891

## PROPERTY TAXPAYER'S BILL OF RIGHTS

The Total Assessed Value of this property is:

97,000 The Uniform Percentage of Value used to establish assessments in your municipality was: 100.00 The assessor estimates the Full Market Value of this property as of July 1, 2015 was: 97,000

If you feel your assessment is too high, you have the right to seek a reduction in the future. For further information, please talk to your assessor or go to www.cattco.org/real\_property. Please note that the period for filing complaints on the above assessment has passed.

<b>Exemption</b>	<u>Value</u>	Tax Purpose	Full Value Estimate	<b>Exemption</b>	Value	Tax Purpose	Full Value Estimate
------------------	--------------	-------------	---------------------	------------------	-------	-------------	---------------------

PROPERTY TAXE	<u>S</u>		% Change From	Taxable Assessed Value or Units	Rates per \$1000			
Taxing Purpose		Total Tax Levy	Prior Year		or per Unit	Tax Amount		
County Tax - 2017		54,596,538	2.2	97,000.00	12.855235	1,246.96		
Town Tax - 2017		609,801	10.4	97,000.00	5.099040	494.61		
Fire	TOTAL	55,000	1.0	97,000.00	1.249200	121.17		
If 65 or over, and this	If 65 or over, and this is your primary residence, you may be							
eligible for a Sr. Citizen exemption. You must apply by 3/1.								
For more information	For more information, call your assessor at 716/307-3959							

Property description(s): 53 04 07 L/p 945-874

PENALTY SCHEDULE	Penalty/Interest	<u>Amount</u>	Total Due
Due By: 01/31/2017	0.00	1,862.74	1,862.74
02/28/2017	18.63	1,862.74	1,881.37
03/31/2017	37.25	1,862.74	1,899.99

TOTAL TAXES DUE

\$1,862.74

Apply For Third Party Notification By: 11/01/2017

### CHECK BOX [ ] AND RETURN ENTIRE BILL FOR RECEIPT

Bill No. 000399 2017 TOWN & COUNTY TAXES 046000 45.003-1-7.2 RECEIVER'S STUB Mansfield Town of: Pay By: 01/31/2017 **Bank Code** 0.00 1.862.74 1.862.74 School: Catt-LV Central 02/28/2017 18.63 1,862.74 1,881.37 Property Address: 7012 Toad Hollow Rd TOTAL TAXES DUE 03/31/2017 37.25 1,862.74 1,899.99 \$1,862.74

Hensel Harold A Sr Hensel Debra S 7012 Toad Hollow Rd Little Valley, NY 14755



\* For Fiscal Year 01/01/2017 to 12/31/2017

\* Warrant Date 01/01/2017

Bill No. Sequence No.

000400 363

Page No.

1 of 1

# MAKE CHECKS PAYABLE TO:

Betty Jane Horning, Collector Town of Mansfield 7691 Toad Hollow Rd Little Valley, NY 14755 716-938-9360 716-257-9288

#### TO PAY IN PERSON

Monday 9:30AM-3:30PM Thursday 5PM-8PM Saturday 9AM-1PM At Mansfield Town Hall 7691 Toad Hollow Rd

# SWIS S/B/L ADDRESS & LEGAL DESCRIPTION & CK DIGIT

54.002-1-11.3 046000 Address: Dublin Ter Town of: Mansfield Catt-LV Central School:

NYS Tax & Finance School District Code:

30,600

321 - Abandoned ag Roll Sect. 1

Parcel Acreage:

10.12

Account No.

**Bank Code** 

**Estimated State Aid:** 

CNTY 21,300,484

TOWN 143,891

PROPERTY TAXPAYER'S BILL OF RIGHTS

Herniak Michael John

Lakeview, NY 14085

Herniak Lorraine 5835 Elmhurst Rd

The Total Assessed Value of this property is:

For more information, call your assessor at 716/307-3959

The Uniform Percentage of Value used to establish assessments in your municipality was: The assessor estimates the Full Market Value of this property as of July 1, 2015 was:

100.00 30,600

If you feel your assessment is too high, you have the right to seek a reduction in the future. For further information, please talk to your assessor or go to www.cattco.org/real\_property. Please note that the period for filing complaints on the above assessment has passed.

Value Tax Purpose Full Value Estimate Value Exemption Exemption Tax Purpose Full Value Estimate

PROPERTY TAXES		% Change From	Taxable Assessed Value or Units	Rates per \$1000			
Taxing Purpose	Total Tax Levy	Prior Year		or per Unit	Tax Amount		
County Tax - 2017	54,596,538	2.2	30,600.00	12.855235	393.37		
Town Tax - 2017	609,801	10.4	30,600.00	5.099040	156.03		
L.v. Fire Protection TOTAL	21,500	0.0	30,600.00	.696210	21.30		
If 65 or over, and this is your primary residence, you may be							
eligible for a Sr. Citizen exemption	n. You must apply by 3/1.						

Property description(s): 34 04 07

PENALTY SCHEDULE	Penaity/Interest	<u>Amount</u>	Total Due
Due By: 01/31/2017	0.00	570.70	570.70
02/28/2017	5.71	570.70	576.41
03/31/2017	11.41	570.70	582.11

TOTAL TAXES DUE

\$570.70

Apply For Third Party Notification By: 11/01/2017

### CHECK BOX [ ] AND RETURN ENTIRE BILL FOR RECEIPT

Bill No. 000400 2017 TOWN & COUNTY TAXES 046000 54.002-1-11.3 RECEIVER'S STUB Mansfield Town of: Pay By: 01/31/2017 **Bank Code** 0.00 570.70 570.70 School: Catt-LV Central 02/28/2017 5.71 570.70 576.41 Property Address: Dublin Ter TOTAL TAXES DUE 03/31/2017 11.41 570.70 582.11 \$570.70

Herniak Michael John Herniak Lorraine 5835 Elmhurst Rd Lakeview, NY 14085



\* For Fiscal Year 01/01/2017 to 12/31/2017

\* Warrant Date 01/01/2017

Bill No. Sequence No.

000402 364

Page No. 1 of 1

#### MAKE CHECKS PAYABLE TO:

Betty Jane Horning, Collector Town of Mansfield 7691 Toad Hollow Rd Little Valley, NY 14755 716-938-9360 716-257-9288

#### TO PAY IN PERSON

Monday 9:30AM-3:30PM Thursday 5PM-8PM Saturday 9AM-1PM At Mansfield Town Hall 7691 Toad Hollow Rd

# SWIS S/B/L ADDRESS & LEGAL DESCRIPTION & CK DIGIT

36.003-2-19.4 046000 Address: 7594 W Hill Rd Town of: Mansfield Catt-LV Central School:

NYS Tax & Finance School District Code:

76,000

210 - 1 Family Res Roll Sect. 1

Parcel Acreage: 50.00 Account No. 1139

**Bank Code** 

**Estimated State Aid:** 

CNTY 21,300,484

TOWN 143,891

# PROPERTY TAXPAYER'S BILL OF RIGHTS

Hertzler Aaron A

Hertzler Katieann B 7594 West Hill Rd

Cattaraugus, NY 14719

The Total Assessed Value of this property is:

The Uniform Percentage of Value used to establish assessments in your municipality was:

100.00 The assessor estimates the Full Market Value of this property as of July 1, 2015 was: 76,000

If you feel your assessment is too high, you have the right to seek a reduction in the future. For further information, please talk to your assessor or go to www.cattco.org/real\_property. Please note that the period for filing complaints on the above assessment has passed.

Exemption	<u>Value Tax Purpose Ful</u>	l Value Estimate	<b>Exemption</b>	Value	Tax Purpose	Full Value Estimate
Ag Bldg	12,700 CO/TOWN/SCH	12,700				

PROPERTY TAXES		% Change From	Taxable Assessed Value or Units	Rates per \$1000			
Taxing Purpose	Total Tax Levy	Prior Year		or per Unit	Tax Amount		
County Tax - 2017	54,596,538	2.2	63,300.00	12.855235	813.74		
Town Tax - 2017	609,801	10.4	63,300.00	5.099040	322.77		
Fire TO	TAL 55,000	1.0	76,000.00	1.249200	94.94		
If 65 or over, and this is yo	our primary residence, you may be						
eligible for a Sr. Citizen exemption. You must apply by 3/1.							
For more information, call your assessor at 716/307-3959							

MAY BE SUBJECT TO PAYMENT UNDER RPTL 483 UNTIL 2017

PENALTY SCHEDULE	Penalty/Interest	<b>Amount</b>	Total Due	TOTAL TAXES DUE	\$1,231.45
Due By: 01/31/2017	0.00	1,231.45	1,231.45	IOIAL TAXES DUE	\$1,231.45
02/28/2017	12.31	1,231.45	1,243.76		
03/31/2017	24 63	1 231 45	1 256 08		

Apply For Third Party Notification By: 11/01/2017

#### CHECK BOX [ ] AND RETURN ENTIRE BILL FOR RECEIPT

Bill No. 000402 2017 TOWN & COUNTY TAXES 046000 36.003-2-19.4 RECEIVER'S STUB Mansfield Town of: Pay By: 01/31/2017 **Bank Code** 0.00 1.231.45 1.231.45 School: Catt-LV Central 02/28/2017 12.31 1,231.45 1,243.76 Property Address: 7594 W Hill Rd TOTAL TAXES DUE 1,231.45 1,256.08 03/31/2017 24.63 \$1,231.45

Hertzler Aaron A Hertzler Katieann B 7594 West Hill Rd Cattaraugus, NY 14719



\* For Fiscal Year 01/01/2017 to 12/31/2017

\* Warrant Date 01/01/2017

Bill No. Sequence No.

000403

Page No.

365 1 of 1

# MAKE CHECKS PAYABLE TO:

Betty Jane Horning, Collector Town of Mansfield 7691 Toad Hollow Rd Little Valley, NY 14755 716-938-9360 716-257-9288

#### TO PAY IN PERSON

Monday 9:30AM-3:30PM Thursday 5PM-8PM Saturday 9AM-1PM At Mansfield Town Hall 7691 Toad Hollow Rd

# SWIS S/B/L ADDRESS & LEGAL DESCRIPTION & CK DIGIT

36.003-2-19.3 046000 Address: 7623 W Hill Rd Town of: Mansfield Catt-LV Central School:

NYS Tax & Finance School District Code:

112 - Dairy farm Roll Sect. 1

Parcel Acreage: 153.25

Account No.

**Bank Code** 

**Estimated State Aid:** TOWN 143,891 288,900

100.00

288,900

CNTY 21,300,484

PROPERTY TAXPAYER'S BILL OF RIGHTS

Hertzler Amos J

Hertzler Rebecca N 7636 W Hill Rd

Cattaraugus, NY 14719

The Total Assessed Value of this property is:

The Uniform Percentage of Value used to establish assessments in your municipality was:

The assessor estimates the Full Market Value of this property as of July 1, 2015 was:

If you feel your assessment is too high, you have the right to seek a reduction in the future. For further information, please talk to your assessor or go to www.cattco.org/real\_property. Please note that the period for filing complaints on the above assessment has passed.

Value Tax Purpose Value Tax Purpose Exemption Full Value Estimate Exemption Full Value Estimate Ag Dist 49,730 CO/TOWN/SCH 49,730 Aged C/t/s 119.585 COUNTY 119,585 119,585 TOWN 119,585 Aged C/t/s

PROPERTY TAXE Taxing Purpose	E <u>S</u>	Total Tax Levy	% Change From <u>Prior Year</u>	<b>Taxable Assessed Value or Units</b>	Rates per \$1000 or per Unit	Tax Amount	
County Tax - 2017		54,596,538	2.2	119,585.00	12.855235	1,537.29	
Town Tax - 2017		609,801	10.4	119,585.00	5.099040	609.77	
Fire	TOTAL	55,000	1.0	288,900.00	1.249200	360.89	
If 65 or over, and this is your primary residence, you may be							

eligible for a Sr. Citizen exemption. You must apply by 3/1. For more information, call your assessor at 716/307-3959

MAY BE SUBJECT TO PAYMENT UNDER AG DIST LAW UNTIL 2020

Property description(s): 71 04 07

Penalty/Interest	<u>Amount</u>	Total Due
0.00	2,507.95	2,507.95
25.08	2,507.95	2,533.03
50.16	2,507.95	2,558.11
	<b>0.00</b> 25.08	25.08 2,507.95

TOTAL TAXES DUE

50.16

\$2,507.95

000403

\$2,507.95

Apply For Third Party Notification By: 11/01/2017

2,558.11

### CHECK BOX [ ] AND RETURN ENTIRE BILL FOR RECEIPT

Bill No. 2017 TOWN & COUNTY TAXES 046000 36.003-2-19.3 RECEIVER'S STUB Mansfield Town of: Pay By: 01/31/2017 **Bank Code** 0.00 2,507.95 2,507.95 School: Catt-LV Central 02/28/2017 25.08 2,507.95 2,533.03 Property Address: 7623 W Hill Rd TOTAL TAXES DUE

03/31/2017

Hertzler Amos J Hertzler Rebecca N 7636 W Hill Rd Cattaraugus, NY 14719



2,507.95

\* For Fiscal Year 01/01/2017 to 12/31/2017

MAKE CHECKS PAYABLE TO:

\* Warrant Date 01/01/2017

Bill No. Sequence No. Page No.

000404 366

1 of 1

#### SWIS S/B/L ADDRESS & LEGAL DESCRIPTION & CK DIGIT TO PAY IN PERSON

Betty Jane Horning, Collector Town of Mansfield 7691 Toad Hollow Rd Little Valley, NY 14755 716-938-9360 716-257-9288

Monday 9:30AM-3:30PM Thursday 5PM-8PM Saturday 9AM-1PM At Mansfield Town Hall 7691 Toad Hollow Rd

Hertzler David A Hertzler Annie A 7636 West Hill Road Otto, NY 14766

36.003-2-19.1 046000 Address: W Hill Rd Town of: Mansfield Catt-LV Central School:

NYS Tax & Finance School District Code:

323 - Vacant rural

Roll Sect. 1

Parcel Acreage: Account No. 0219

55.60

**Bank Code** 

**Estimated State Aid:** 

CNTY 21,300,484

TOWN 143,891

PROPERTY TAXPAYER'S BILL OF RIGHTS

The Total Assessed Value of this property is:

For more information, call your assessor at 716/307-3959

32,400

The Uniform Percentage of Value used to establish assessments in your municipality was: 100.00 The assessor estimates the Full Market Value of this property as of July 1, 2015 was: 32,400

If you feel your assessment is too high, you have the right to seek a reduction in the future. For further information, please talk to your assessor or go to www.cattco.org/real\_property. Please note that the period for filing complaints on the above assessment has passed.

Value Tax Purpose Full Value Estimate Value Exemption Exemption Tax Purpose Full Value Estimate

PROPERTY TAX Taxing Purpose	<u>ES</u>	Total Tax Levy	% Change From <u>Prior Year</u>	Taxable Assessed Value or Units	Rates per \$1000 or per Unit	Tax Amount
County Tax - 2017		54,596,538	2.2	32,400.00	12.855235	416.51
Town Tax - 2017		609,801	10.4	32,400.00	5.099040	165.21
Fire	TOTAL	55,000	1.0	32,400.00	1.249200	40.47
If 65 or over, and this is your primary residence, you may be						
eligible for a Sr. Ci	tizen exemption	. You must apply by 3/1.				

Property description(s): 71 04 07

Penalty/Interest	<u>Amount</u>	Total Due
0.00	622.19	622.19
6.22	622.19	628.41
12.44	622.19	634.63
	<b>0.00</b> 6.22	0.00     622.19       6.22     622.19

TOTAL TAXES DUE

\$622.19

Apply For Third Party Notification By: 11/01/2017

CHECK BOX [ ] AND RETURN ENTIRE BILL FOR RECEIPT

Bill No. 000404 2017 TOWN & COUNTY TAXES 046000 36.003-2-19.1 RECEIVER'S STUB Mansfield Town of: Pay By: 01/31/2017 **Bank Code** 0.00 622.19 622.19 School: Catt-LV Central 02/28/2017 6.22 622.19 628.41 Property Address: W Hill Rd TOTAL TAXES DUE 03/31/2017 12.44 622.19 634.63 \$622.19

Hertzler David A Hertzler Annie A 7636 West Hill Road Otto, NY 14766



\* For Fiscal Year 01/01/2017 to 12/31/2017

\* Warrant Date 01/01/2017

Bill No. Sequence No.

000405 367

Page No.

367 1 of 1

# MAKE CHECKS PAYABLE TO:

Betty Jane Horning, Collector Town of Mansfield 7691 Toad Hollow Rd Little Valley, NY 14755 716-938-9360 716-257-9288

#### TO PAY IN PERSON

Monday 9:30AM-3:30PM Thursday 5PM-8PM Saturday 9AM-1PM At Mansfield Town Hall 7691 Toad Hollow Rd

Hertzler Noah A Hertzler Lovina D 7124 Jersey Hollow Rd Little Valley, NY 14755

# SWIS S/B/L ADDRESS & LEGAL DESCRIPTION & CK DIGIT

046000 45.001-2-13.1

Address: 7124 Jersey Hollow Rd

**Town of:** Mansfield **School:** Catt-LV Central

NYS Tax & Finance School District Code:

112 - Dairy farm Roll Sect. 1

Parcel Acreage: 107.40 Account No. 0096

Bank Code

**Estimated State Aid:** 

CNTY 21,300,484

TOWN 143,891

### PROPERTY TAXPAYER'S BILL OF RIGHTS

The Total Assessed Value of this property is:

156,000

The **Uniform Percentage of Value** used to establish assessments in your municipality was: 100.00

The assessor estimates the **Full Market Value** of this property **as of July 1, 2015 was:** 156,000

If you feel your assessment is too high, you have the right to seek a reduction in the future. For further information, please talk to your assessor or go to www.cattco.org/real\_property. Please note that the period for filing complaints on the above assessment has passed.

ExemptionValueTax PurposeFull Value EstimateExemptionValueTax PurposeFull Value EstimateAg Dist26,707CO/TOWN/SCH26,707

PROPERTY TAXES Taxing Purpose	<u>S</u>	Total Tax Levy	% Change From <u>Prior Year</u>	Taxable Assessed Value or Units	Rates per \$1000 or per Unit	Tax Amount
County Tax - 2017		54,596,538	2.2	129,293.00	12.855235	1,662.09
Town Tax - 2017		609,801	10.4	129,293.00	5.099040	659.27
Fire	TOTAL	55,000	1.0	156,000.00	1.249200	194.88
If 65 or over, and this is your primary residence, you may be						
eligible for a Sr. Citizen exemption. You must apply by 3/1.						

MAY BE SUBJECT TO PAYMENT UNDER AG DIST LAW UNTIL 2020

For more information, call your assessor at 716/307-3959

Property description(s): 53 04 07

TOTAL	Total Due	<b>Amount</b>	Penalty/Interest	PENALTY SCHEDULE
TOTAL	2,516.24	2,516.24	0.00	Due By: 01/31/2017
	2,541.40	2,516.24	25.16	02/28/2017
	2,566,56	2.516.24	50.32	03/31/2017

TOTAL TAXES DUE

\$2,516.24

Apply For Third Party Notification By: 11/01/2017

Taxes paid by \_\_\_\_\_CA CH

### CHECK BOX [ ] AND RETURN ENTIRE BILL FOR RECEIPT

Bill No. 000405 2017 TOWN & COUNTY TAXES 046000 45.001-2-13.1 RECEIVER'S STUB Mansfield Town of: Pay By: 01/31/2017 **Bank Code** 0.00 2,516,24 2,516.24 School: Catt-LV Central 02/28/2017 25.16 2,516.24 2,541.40 Property Address: 7124 Jersey Hollow Rd TOTAL TAXES DUE 2,516.24 03/31/2017 50.32 2,566.56 \$2,516.24

Hertzler Noah A Hertzler Lovina D 7124 Jersey Hollow Rd Little Valley, NY 14755



\* For Fiscal Year 01/01/2017 to 12/31/2017

\* Warrant Date 01/01/2017

Bill No. Sequence No.

000406 368

Page No.

1 of 1

### MAKE CHECKS PAYABLE TO:

Betty Jane Horning, Collector Town of Mansfield 7691 Toad Hollow Rd Little Valley, NY 14755 716-938-9360 716-257-9288

#### TO PAY IN PERSON

Monday 9:30AM-3:30PM Thursday 5PM-8PM Saturday 9AM-1PM At Mansfield Town Hall 7691 Toad Hollow Rd

Hess Mark Hess Gail 5361 E River Rd

Grand Island, NY 14072

# SWIS S/B/L ADDRESS & LEGAL DESCRIPTION & CK DIGIT

46.003-1-8.8 046000

Address: 7311 Mountaingate Rd

Town of: Mansfield Ellicottville Cent School:

NYS Tax & Finance School District Code:

210 - 1 Family Res Roll Sect. 1 **Parcel Dimensions:** 120.00 X 350.00

Account No.

**Bank Code** 

CNTY 21,300,484 **Estimated State Aid:** 

180,000

100.00

180,000

TOWN 143,891

PROPERTY TAXPAYER'S BILL OF RIGHTS

The Total Assessed Value of this property is:

The Uniform Percentage of Value used to establish assessments in your municipality was: The assessor estimates the Full Market Value of this property as of July 1, 2015 was:

If you feel your assessment is too high, you have the right to seek a reduction in the future. For further information, please talk to your assessor or go to www.cattco.org/real\_property. Please note that the period for filing complaints

on the above assessment has passed.

For more information, call your assessor at 716/307-3959

Value Tax Purpose Full Value Estimate Value Exemption Exemption Tax Purpose Full Value Estimate

PROPERTY TAXES		% Change From	Taxable Assessed Value or Units	Rates per \$1000			
Taxing Purpose	Total Tax Levy	Prior Year		or per Unit	Tax Amount		
County Tax - 2017	54,596,538	2.2	180,000.00	12.855235	2,313.94		
Town Tax - 2017	609,801	10.4	180,000.00	5.099040	917.83		
Evil Fire Protection TOTAL	24,291	0.0	180,000.00	.525293	94.55		
If 65 or over, and this is your primary residence, you may be							
eligible for a Sr. Citizen exemption. You must apply by 3/1.							

Property description(s): 12 04 07 Lot 4 Mountain Gate Est

PENALTY SCHEDULE	Penaity/Interest	Amount	<u> 1 otai Due</u>
Due By: 01/31/2017	0.00	3,326.32	3,326.32
02/28/2017	33.26	3,326.32	3,359.58
03/31/2017	66.53	3,326.32	3,392.85

TOTAL TAXES DUE

\$3,326.32

Apply For Third Party Notification By: 11/01/2017

### CHECK BOX [ ] AND RETURN ENTIRE BILL FOR RECEIPT

Bill No. 000406 2017 TOWN & COUNTY TAXES 046000 46.003-1-8.8 RECEIVER'S STUB Mansfield Town of: Pay By: 01/31/2017 **Bank Code** 0.00 3,326,32 3,326,32 School: Ellicottville Cent 02/28/2017 33.26 3,326.32 3,359.58 Property Address: TOTAL TAXES DUE 7311 Mountaingate Rd 03/31/2017 66.53 3,392.85 3.326.32 \$3,326.32

Hess Mark Hess Gail 5361 E River Rd Grand Island, NY 14072



\* For Fiscal Year 01/01/2017 to 12/31/2017

\* Warrant Date 01/01/2017

Bill No. Sequence No. Page No.

000407 369

1 of 1

# MAKE CHECKS PAYABLE TO:

Betty Jane Horning, Collector Town of Mansfield 7691 Toad Hollow Rd Little Valley, NY 14755 716-938-9360 716-257-9288

#### TO PAY IN PERSON

Monday 9:30AM-3:30PM Thursday 5PM-8PM Saturday 9AM-1PM At Mansfield Town Hall 7691 Toad Hollow Rd

# SWIS S/B/L ADDRESS & LEGAL DESCRIPTION & CK DIGIT

55.001-1-4.3 046000 Address: Woodard Rd Town of: Mansfield Ellicottville Cent School:

NYS Tax & Finance School District Code:

95,000

100.00

95,000

323 - Vacant rural Roll Sect. 1

22.55

Parcel Acreage:

Account No. 0694

**Bank Code** 

**Estimated State Aid:** 

CNTY 21,300,484

TOWN 143,891

PROPERTY TAXPAYER'S BILL OF RIGHTS

Hettrick John Jr

Buffalo, NY 14216

Hettrick Jane 115 Meadow Rd

The Total Assessed Value of this property is:

The Uniform Percentage of Value used to establish assessments in your municipality was: The assessor estimates the Full Market Value of this property as of July 1, 2015 was:

If you feel your assessment is too high, you have the right to seek a reduction in the future. For further information, please talk to your assessor or go to www.cattco.org/real\_property. Please note that the period for filing complaints

on the above assessment has passed.

For more information, call your assessor at 716/307-3959

Value Tax Purpose Full Value Estimate Value Exemption Exemption Tax Purpose Full Value Estimate

PROPERTY TAXES Taxing Purpose	<u> </u>	Total Tax Levy	% Change From <u>Prior Year</u>	<b>Taxable Assessed Value or Units</b>	Rates per \$1000 or per Unit	Tax Amount		
County Tax - 2017		54,596,538	2.2	95,000.00	12.855235	1,221.25		
Town Tax - 2017		609,801	10.4	95,000.00	5.099040	484.41		
Evil Fire Protection	TOTAL	24,291	0.0	95,000.00	.525293	49.90		
If 65 or over, and this is your primary residence, you may be								
eligible for a Sr. Citize	eligible for a Sr. Citizen exemption. You must apply by 3/1.							

description(s): 10/	Ff 375.00		
Y SCHEDULE	Penalty/Interest	<b>Amount</b>	<b>Total Due</b>
01/31/2017	0.00	1,755.56	1,755.56
02/28/2017	17.56	1,755.56	1,773.12
03/31/2017	35.11	1,755.56	1,790.67
	Y SCHEDULE 01/31/2017 02/28/2017	<b>01/31/2017 0.00</b> 02/28/2017 17.56	Y SCHEDULE         Penalty/Interest         Amount           01/31/2017         0.00         1,755.56           02/28/2017         17.56         1,755.56

TOTAL TAXES DUE

\$1,755.56

Apply For Third Party Notification By: 11/01/2017

### CHECK BOX [ ] AND RETURN ENTIRE BILL FOR RECEIPT

Bill No. 000407 2017 TOWN & COUNTY TAXES 046000 55.001-1-4.3 RECEIVER'S STUB Mansfield Town of: Pay By: 01/31/2017 **Bank Code** 0.00 1.755.56 1.755.56 School: Ellicottville Cent 02/28/2017 17.56 1,755.56 1,773.12 Property Address: Woodard Rd TOTAL TAXES DUE 03/31/2017 35.11 1,755.56 1,790.67 \$1,755.56

Hettrick John Jr Hettrick Jane 115 Meadow Rd Buffalo, NY 14216



\* For Fiscal Year 01/01/2017 to 12/31/2017

\* Warrant Date 01/01/2017

Bill No. Sequence No.

000408

Page No.

370 1 of 1

#### MAKE CHECKS PAYABLE TO:

Betty Jane Horning, Collector Town of Mansfield 7691 Toad Hollow Rd Little Valley, NY 14755 716-938-9360 716-257-9288

#### TO PAY IN PERSON

Monday 9:30AM-3:30PM Thursday 5PM-8PM Saturday 9AM-1PM At Mansfield Town Hall 7691 Toad Hollow Rd

Hicks Paul Hicks Natalie A 7017 Hencoop Hollow Rd Ellicottville, NY 14731

# SWIS S/B/L ADDRESS & LEGAL DESCRIPTION & CK DIGIT

46.003-1-4.1 046000

Address: 7017 Hencoop Hollow Rd

Town of: Mansfield Ellicottville Cent **School:** 

NYS Tax & Finance School District Code:

138,000

210 - 1 Family Res Roll Sect. 1

Parcel Acreage: 0256

3.35

Account No.

**Bank Code** 

CNTY 21,300,484 **Estimated State Aid:** 

TOWN 143,891

PROPERTY TAXPAYER'S BILL OF RIGHTS

The Total Assessed Value of this property is:

The Uniform Percentage of Value used to establish assessments in your municipality was: 100.00 The assessor estimates the Full Market Value of this property as of July 1, 2015 was: 138,000

If you feel your assessment is too high, you have the right to seek a reduction in the future. For further information, please talk to your assessor or go to www.cattco.org/real\_property. Please note that the period for filing complaints on the above assessment has passed.

For more information, call your assessor at 716/307-3959

Full Value Estimate Value Exemption Value Tax Purpose Exemption Tax Purpose Full Value Estimate Vet Com Ct 20,000 COUNTY/TOWN 20,000

PROPERTY TAXES			% Change From	Taxable Assessed Value or Units	Rates per \$1000			
<b>Taxing Purpose</b>		<b>Total Tax Levy</b>	Prior Year		or per Unit	Tax Amount		
County Tax - 2017		54,596,538	2.2	118,000.00	12.855235	1,516.92		
Town Tax - 2017		609,801	10.4	118,000.00	5.099040	601.69		
Evil Fire Protection 7	TOTAL	24,291	0.0	138,000.00	.525293	72.49		
If 65 or over, and this is your primary residence, you may be								
eligible for a Sr. Citizen	eligible for a Sr. Citizen exemption. You must apply by 3/1.							

Property description(s): 12,20 04 07 Trailers (2) PENALTY SCHEDULE Penalty/Interest Amount **Total Due** Due By: 01/31/2017 0.00 2,191,10 2.191.10 02/28/2017 21.91 2,191.10 2.213.01 03/31/2017 43.82 2,191.10 2,234.92

TOTAL TAXES DUE

\$2,191.10

Apply For Third Party Notification By: 11/01/2017

### CHECK BOX [ ] AND RETURN ENTIRE BILL FOR RECEIPT

Bill No. 000408 2017 TOWN & COUNTY TAXES 046000 46.003-1-4.1 RECEIVER'S STUB Mansfield Town of: Pay By: 01/31/2017 **Bank Code** 0.00 2.191.10 2.191.10 School: Ellicottville Cent 02/28/2017 21.91 2,191.10 2,213.01 Property Address: TOTAL TAXES DUE 7017 Hencoop Hollow Rd 03/31/2017 2,191.10 2,234.92 43.82 \$2,191.10

Hicks Paul Hicks Natalie A 7017 Hencoop Hollow Rd Ellicottville, NY 14731



\* For Fiscal Year 01/01/2017 to 12/31/2017

\* Warrant Date 01/01/2017

Bill No. Sequence No.

000409 371

Page No.

1 of 1

#### MAKE CHECKS PAYABLE TO:

Betty Jane Horning, Collector Town of Mansfield 7691 Toad Hollow Rd Little Valley, NY 14755 716-938-9360 716-257-9288

#### TO PAY IN PERSON

Monday 9:30AM-3:30PM Thursday 5PM-8PM Saturday 9AM-1PM At Mansfield Town Hall 7691 Toad Hollow Rd

Hicks Paul D Hicks Natalie A 7018 Hencoop Rd Ellicottville, NY 14731

# SWIS S/B/L ADDRESS & LEGAL DESCRIPTION & CK DIGIT

46.003-1-4.7 046000 Address: Boyce Hill Rd Town of: Mansfield Ellicottville Cent **School:** 

NYS Tax & Finance School District Code:

1.000

1.000

100.00

311 - Res vac land Roll Sect. 1 **Parcel Dimensions:** 49.00 X 252.00

Account No.

**Bank Code** 

CNTY 21,300,484 **Estimated State Aid:** 

TOWN 143,891

PROPERTY TAXPAYER'S BILL OF RIGHTS

The Total Assessed Value of this property is:

The Uniform Percentage of Value used to establish assessments in your municipality was: The assessor estimates the Full Market Value of this property as of July 1, 2015 was:

If you feel your assessment is too high, you have the right to seek a reduction in the future. For further information, please talk to your assessor or go to www.cattco.org/real\_property. Please note that the period for filing complaints on the above assessment has passed.

Value Tax Purpose Full Value Estimate Value Exemption Exemption Tax Purpose Full Value Estimate

PROPERTY TAXE	<u>S</u>		% Change From	Taxable Assessed Value or Units	Rates per \$1000		
<b>Taxing Purpose</b>		Total Tax Levy	Prior Year		or per Unit	Tax Amount	
County Tax - 2017		54,596,538	2.2	1,000.00	12.855235	12.86	
Town Tax - 2017		609,801	10.4	1,000.00	5.099040	5.10	
Fire	TOTAL	55,000	1.0	1,000.00	1.249200	1.25	
If 65 or over, and this is your primary residence, you may be							
eligible for a Sr. Citizen exemption. You must apply by 3/1.							
For more information, call your assessor at 716/307-3959							

PENALTY SCHEDULE	Penalty/Interest	Amount	<b>Total Due</b>	TOTAL TAXES DUE	\$19.21
Due By: 01/31/2017	0.00	19.21	19.21	TOTAL TAXES DUE	\$19.21
02/28/2017	0.19	19.21	19.40		
03/31/2017	0.38	19.21	19.59		

Apply For Third Party Notification By: 11/01/2017

#### CHECK BOX [ ] AND RETURN ENTIRE BILL FOR RECEIPT

Bill No. 000409 2017 TOWN & COUNTY TAXES 046000 46.003-1-4.7 RECEIVER'S STUB Mansfield Town of: Pay By: 01/31/2017 **Bank Code** 0.00 19.21 19.21 School: Ellicottville Cent 02/28/2017 0.19 19.21 19.40 Property Address: TOTAL TAXES DUE Boyce Hill Rd 03/31/2017 19.21 19.59 0.38 \$19.21

Hicks Paul D Hicks Natalie A 7018 Hencoop Rd Ellicottville, NY 14731



\* For Fiscal Year 01/01/2017 to 12/31/2017

\* Warrant Date 01/01/2017

Bill No. Sequence No.

000410 372

Page No. 1 of 1

# MAKE CHECKS PAYABLE TO:

Betty Jane Horning, Collector Town of Mansfield 7691 Toad Hollow Rd Little Valley, NY 14755 716-938-9360 716-257-9288

#### TO PAY IN PERSON

Monday 9:30AM-3:30PM Thursday 5PM-8PM Saturday 9AM-1PM At Mansfield Town Hall 7691 Toad Hollow Rd

SWIS S/B/L ADDRESS & LEGAL DESCRIPTION & CK DIGIT

55.001-1-3.10 046000 Address: 7435 Windsor Rd Town of: Mansfield Ellicottville Cent School:

NYS Tax & Finance School District Code:

278,000

210 - 1 Family Res Roll Sect. 1 Parcel Acreage: 1.75

Account No.

**Bank Code** 

**Estimated State Aid:** 

CNTY 21,300,484

TOWN 143,891

PROPERTY TAXPAYER'S BILL OF RIGHTS

Hildred Barry D

3077 Woodland Park Dr

Burlington, Ont, Canada

The Total Assessed Value of this property is:

For more information, call your assessor at 716/307-3959

L7N 1K8

The Uniform Percentage of Value used to establish assessments in your municipality was:

100.00 The assessor estimates the Full Market Value of this property as of July 1, 2015 was: 278,000

If you feel your assessment is too high, you have the right to seek a reduction in the future. For further information, please talk to your assessor or go to www.cattco.org/real\_property. Please note that the period for filing complaints on the above assessment has passed.

Value Tax Purpose Full Value Estimate Value Exemption Exemption Tax Purpose Full Value Estimate

PROPERTY TAXES		% Change From	Taxable Assessed Value or Units	Rates per \$1000				
Taxing Purpose	Total Tax Levy	Prior Year		or per Unit	Tax Amount			
County Tax - 2017	54,596,538	2.2	278,000.00	12.855235	3,573.76			
Town Tax - 2017	609,801	10.4	278,000.00	5.099040	1,417.53			
L.v. Fire Protection TOTAL	21,500	0.0	278,000.00	.696210	193.55			
If 65 or over, and this is your primary residence, you may be								
eligible for a Sr. Citizen exempt	eligible for a Sr. Citizen exemption. You must apply by 3/1.							

PENALTY SCHEDULE	Penalty/Interest	Amount	<b>Total Due</b>	TOTAL TAYES DIE
Due By: 01/31/2017	0.00	5,184.84	5,184.84	TOTAL TAXES DUE
02/28/2017	51.85	5,184.84	5,236.69	
03/31/2017	103.70	5 18/1 8/1	5 288 54	

\$5,184.84

Apply For Third Party Notification By: 11/01/2017

### CHECK BOX [ ] AND RETURN ENTIRE BILL FOR RECEIPT

Mansfield Town of: School: Ellicottville Cent Property Address: 7435 Windsor Rd

Hildred Barry D 3077 Woodland Park Dr Burlington, Ont, Canada L7N 1K8

Bill No. 000410 2017 TOWN & COUNTY TAXES 046000 55.001-1-3.10 RECEIVER'S STUB Pay By: 01/31/2017 **Bank Code** 0.00 5.184.84 5.184.84 02/28/2017 51.85 5,184.84 5,236.69 TOTAL TAXES DUE 03/31/2017 103.70 5,184.84 5,288.54 \$5,184.84



\* For Fiscal Year 01/01/2017 to 12/31/2017

\* Warrant Date 01/01/2017

Bill No. Sequence No. Page No. 000411 373

.46

373 1 of 1

# MAKE CHECKS PAYABLE TO:

Betty Jane Horning, Collector Town of Mansfield 7691 Toad Hollow Rd Little Valley, NY 14755 716-938-9360 716-257-9288

#### TO PAY IN PERSON

Monday 9:30AM-3:30PM Thursday 5PM-8PM Saturday 9AM-1PM At Mansfield Town Hall 7691 Toad Hollow Rd

# SWIS S/B/L ADDRESS & LEGAL DESCRIPTION & CK DIGIT

046000 55.001-2-32.9Address: Westmont RidgeTown of: MansfieldSchool: Ellicottville Cent

NYS Tax & Finance School District Code:

136,500

100.00

136,500

311 - Res vac land Roll Sect. 1
Parcel Acreage: 0.55

Parcel Acreage: Account No. 1199

**Estimated State Aid:** 

Bank Code

CNTY 21,300,484

TOWN 143,891

# PROPERTY TAXPAYER'S BILL OF RIGHTS

L7N 1L8

Hildred David B

3077 Woodland Park Dr Burlington, Ont, Canada

The Total Assessed Value of this property is:

The **Uniform Percentage of Value** used to establish assessments in your municipality was:

The assessor estimates the **Full Market Value** of this property **as of July 1, 2015 was:** 

If you feel your assessment is too high, you have the right to seek a reduction in the future. For further information, please talk to your assessor or go to www.cattco.org/real\_property. Please note that the period for filing complaints on the above assessment has passed.

Exemption Value Tax Purpose Full Value Estimate Exemption Value Tax Purpose Full Value Estimate

PROPERTY TAXES			% Change From	Taxable Assessed Value or Units	Rates per \$1000	
Taxing Purpose	<u>Tota</u>	<u>ll Tax Levy</u>	<u>Prior Year</u>		or per Unit	Tax Amount
County Tax - 2017		54,596,538	2.2	136,500.00	12.855235	1,754.74
Town Tax - 2017		609,801	10.4	136,500.00	5.099040	696.02
Evil Fire Protection T	TOTAL	24,291	0.0	136,500.00	.525293	71.70
If 65 or over, and this is	your primary reside	nce, you may be				
eligible for a Sr. Citizen	exemption. You m	ust apply by 3/1.				
For more information, ca	all your assessor at 7	16/307-3959				

PENALTY SCHEDULE	Penalty/Interest	<b>Amount</b>	<b>Total Due</b>	TOTAL TAYES DIE	<b>\$2.522</b>
Due By: 01/31/2017	0.00	2,522.46	2,522.46	TOTAL TAXES DUE	\$2,522.
02/28/2017	25.22	2,522.46	2,547.68		
03/31/2017	50.45	2,522.46	2,572.91		

Apply For Third Party Notification By: 11/01/2017

Taxes paid by\_\_\_\_\_\_CA\_CH

#### CHECK BOX [ ] AND RETURN ENTIRE BILL FOR RECEIPT

Bill No. 000411 2017 TOWN & COUNTY TAXES 046000 55.001-2-32.9 RECEIVER'S STUB Mansfield Town of: Pay By: 01/31/2017 **Bank Code** 0.00 2,522,46 2,522,46 School: Ellicottville Cent 02/28/2017 25.22 2,522.46 2,547.68 Property Address: TOTAL TAXES DUE Westmont Ridge 03/31/2017 50.45 2,522.46 2,572.91 \$2,522.46

Hildred David B 3077 Woodland Park Dr Burlington, Ont, Canada L7N 1L8



\* For Fiscal Year 01/01/2017 to 12/31/2017

\* Warrant Date 01/01/2017

Bill No. Sequence No.

000412 374

Page No.

374 1 of 1

# MAKE CHECKS PAYABLE TO:

Betty Jane Horning, Collector Town of Mansfield 7691 Toad Hollow Rd Little Valley, NY 14755 716-938-9360 716-257-9288

#### TO PAY IN PERSON

Monday 9:30AM-3:30PM Thursday 5PM-8PM Saturday 9AM-1PM At Mansfield Town Hall 7691 Toad Hollow Rd

Hill Joint Revocable Trust I Hill Thomas & Cath 7658 Wilson Rd Little Valley, NY 14755

# SWIS S/B/L ADDRESS & LEGAL DESCRIPTION & CK DIGIT

**046000 36.003-2-4.4 Address:** Jersey Hollow Rd

**Town of:** Mansfield **School:** Catt-LV Central

NYS Tax & Finance School District Code:

40,000

100.00

40,000

311 - Res vac land Roll Sect. 1

59.39

Parcel Acreage: Account No. 1157

Bank Code

**Estimated State Aid:** 

CNTY 21,300,484

TOWN 143,891

PROPERTY TAXPAYER'S BILL OF RIGHTS

The Total Assessed Value of this property is:

The **Uniform Percentage of Value** used to establish assessments in your municipality was:

The assessor estimates the **Full Market Value** of this property **as of July 1, 2015 was:** 

If you feel your assessment is too high, you have the right to seek a reduction in the future. For further information, please talk to your assessor or go to www.cattco.org/real\_property. Please note that the period for filing complaints

on the above assessment has passed.

For more information, call your assessor at 716/307-3959

<u>Exemption</u> <u>Value Tax Purpose</u> <u>Full Value Estimate</u> <u>Exemption</u> <u>Value Tax Purpose</u> <u>Full Value Estimate</u>

PROPERTY TAXE Taxing Purpose	<u>S</u>	Total Tax Levy	% Change From <u>Prior Year</u>	<b>Taxable Assessed Value or Units</b>	Rates per \$1000 or per Unit	Tax Amount
County Tax - 2017		54,596,538	2.2	40,000.00	12.855235	514.21
Town Tax - 2017		609,801	10.4	40,000.00	5.099040	203.96
Fire	TOTAL	55,000	1.0	40,000.00	1.249200	49.97
If 65 or over, and this	s is your prima	ry residence, you may be				
eligible for a Sr. Citiz	zen exemption	You must apply by 3/1.				

PENALTY SCHEDULE	Penalty/Interest	Amount	<b>Total Due</b>	TOTAL TAYES DIE
Due By: 01/31/2017	0.00	768.14	768.14	TOTAL TAXES DUE
02/28/2017	7.68	768.14	775.82	
03/31/2017	15 36	768 14	783 50	

\$768.14

Apply For Third Party Notification By: 11/01/2017

Taxes paid by \_\_\_\_\_CA CH

# CHECK BOX [ ] AND RETURN ENTIRE BILL FOR RECEIPT

Bill No. 000412 2017 TOWN & COUNTY TAXES 046000 36.003-2-4.4 RECEIVER'S STUB Mansfield Town of: Pay By: 01/31/2017 **Bank Code** 0.00 768.14 768.14 School: Catt-LV Central 02/28/2017 7.68 768.14 775.82 Property Address: Jersey Hollow Rd TOTAL TAXES DUE 03/31/2017 768.14 783.50 15.36 \$768.14

Hill Joint Revocable Trust I Hill Thomas & Cath 7658 Wilson Rd Little Valley, NY 14755



\* For Fiscal Year 01/01/2017 to 12/31/2017

\* Warrant Date 01/01/2017

Bill No. Sequence No.

000413 375

Page No.

1 of 1

### MAKE CHECKS PAYABLE TO:

Betty Jane Horning, Collector Town of Mansfield 7691 Toad Hollow Rd Little Valley, NY 14755 716-938-9360 716-257-9288

#### TO PAY IN PERSON

Monday 9:30AM-3:30PM Thursday 5PM-8PM Saturday 9AM-1PM At Mansfield Town Hall 7691 Toad Hollow Rd

Hill Revocable Trust I Thomas Hill Revocable Trust I Cathy A 7658 Wilson Rd Little Valley, NY 14755

# SWIS S/B/L ADDRESS & LEGAL DESCRIPTION & CK DIGIT

36.003-2-10.4 046000 Address: 7658 Wilson Rd Town of: Mansfield Catt-LV Central School:

NYS Tax & Finance School District Code:

280 - Res Multiple Roll Sect. 1

185,300

100.00

185,300

Parcel Acreage: 94.25

Account No.

**Estimated State Aid:** 

**Bank Code** 

CNTY 21,300,484

TOWN 143,891

## PROPERTY TAXPAYER'S BILL OF RIGHTS

The Total Assessed Value of this property is:

For more information, call your assessor at 716/307-3959

The Uniform Percentage of Value used to establish assessments in your municipality was: The assessor estimates the Full Market Value of this property as of July 1, 2015 was:

If you feel your assessment is too high, you have the right to seek a reduction in the future. For further information, please talk to your assessor or go to www.cattco.org/real\_property. Please note that the period for filing complaints on the above assessment has passed.

Value Tax Purpose Full Value Estimate Value Exemption Exemption Tax Purpose Full Value Estimate

PROPERTY TAXES Taxing Purpose		Total Tax Levy	% Change From <u>Prior Year</u>	Taxable Assessed Value or Units	Rates per \$1000 or per Unit	Tax Amount
County Tax - 2017		54,596,538	2.2	185,300.00	12.855235	2,382.08
Town Tax - 2017		609,801	10.4	185,300.00	5.099040	944.85
Fire	TOTAL	55,000	1.0	185,300.00	1.249200	231.48
If 65 or over, and this is	s your primary	residence, you may be				
eligible for a Sr. Citizer	n exemption.	You must apply by 3/1.				

Property description(s): 63	04 07	Trailer		Ff 1330.00	
PENALTY SCHEDULE	Penalty/	<u>Interest</u>	<b>Amount</b>	To	tal Due
Due By: 01/31/2017		0.00	3,558.41	1	3,558.41
02/28/2017	3	5.58	3,558.41	1	3,593.99
03/31/2017	7	1.17	3,558.41	1	3,629.58

TOTAL TAXES DUE

\$3,558.41

Apply For Third Party Notification By: 11/01/2017

### CHECK BOX [ ] AND RETURN ENTIRE BILL FOR RECEIPT

2017 TOWN & COUNTY TAXES RECEIVER'S STUB Mansfield Town of: Pay By: 01/31/2017 School: Catt-LV Central Property Address: 7658 Wilson Rd

0.00 3.558.41 3,558.41 02/28/2017 35.58 3,558.41 3,593.99 03/31/2017 71.17 3,558.41 3,629.58

TOTAL TAXES DUE \$3,558.41

046000 36.003-2-10.4

000413

Bill No.

**Bank Code** 

Hill Revocable Trust I Thomas Hill Revocable Trust I Cathy A 7658 Wilson Rd Little Valley, NY 14755



\* For Fiscal Year 01/01/2017 to 12/31/2017

\* Warrant Date 01/01/2017

Bill No. Sequence No. Page No.

000414 376

1 of 1

# MAKE CHECKS PAYABLE TO:

Betty Jane Horning, Collector Town of Mansfield 7691 Toad Hollow Rd Little Valley, NY 14755 716-938-9360 716-257-9288

#### TO PAY IN PERSON

Monday 9:30AM-3:30PM Thursday 5PM-8PM Saturday 9AM-1PM At Mansfield Town Hall 7691 Toad Hollow Rd

SWIS S/B/L ADDRESS & LEGAL DESCRIPTION & CK DIGIT

36.004-1-16.1 046000

Address: 7743 Otto-Maples Rd

Town of: Mansfield Ellicottville Cent School:

NYS Tax & Finance School District Code:

312 - Vac w/imprv Roll Sect. 1 **Parcel Dimensions:** 

Account No.

84.00 X 158.00

**Bank Code** 

**Estimated State Aid:** 

CNTY 21,300,484

TOWN 143,891

PROPERTY TAXPAYER'S BILL OF RIGHTS

Hiller Douglas J Jr

7745 Otto-Maple Rd Little Valley, NY 14755

The Total Assessed Value of this property is:

For more information, call your assessor at 716/307-3959

7,000 The Uniform Percentage of Value used to establish assessments in your municipality was: 100.00

The assessor estimates the Full Market Value of this property as of July 1, 2015 was: 7,000

If you feel your assessment is too high, you have the right to seek a reduction in the future. For further information, please talk to your assessor or go to www.cattco.org/real\_property. Please note that the period for filing complaints on the above assessment has passed.

Value Tax Purpose Full Value Estimate Value Exemption Exemption Tax Purpose Full Value Estimate

PROPERTY TAXES	<u>S</u>		% Change From	Taxable Assessed Value or Units	Rates per \$1000	
Taxing Purpose		Total Tax Levy	Prior Year		or per Unit	Tax Amount
County Tax - 2017		54,596,538	2.2	7,000.00	12.855235	89.99
Town Tax - 2017		609,801	10.4	7,000.00	5.099040	35.69
Fire	TOTAL	55,000	1.0	7,000.00	1.249200	8.74
If 65 or over, and this	is your prima	ry residence, you may be				
eligible for a Sr. Citiz	en exemption.	You must apply by 3/1.				

Property description(s): 31 04 07

PENALT	Y SCHEDULE	Penaity/Interest	Amount	Total Due
Due By:	01/31/2017	0.00	134.42	134.42
	02/28/2017	1.34	134.42	135.76
	03/31/2017	2.69	134.42	137.11

TOTAL TAXES DUE

\$134.42

Apply For Third Party Notification By: 11/01/2017

# CHECK BOX [ ] AND RETURN ENTIRE BILL FOR RECEIPT

Bill No. 000414 2017 TOWN & COUNTY TAXES 046000 36.004-1-16.1 RECEIVER'S STUB Mansfield Town of: 134.42 Bank Code Pay By: 01/31/2017 0.00 134.42 School: Ellicottville Cent 02/28/2017 1.34 134.42 135.76 Property Address: TOTAL TAXES DUE 7743 Otto-Maples Rd 03/31/2017 134.42 137.11 2.69 \$134.42

Hiller Douglas J Jr 7745 Otto-Maple Rd Little Valley, NY 14755



\* For Fiscal Year 01/01/2017 to 12/31/2017

\* Warrant Date 01/01/2017

Bill No. Sequence No.

000415 377

Page No.

1 of 1

### MAKE CHECKS PAYABLE TO:

Betty Jane Horning, Collector Town of Mansfield 7691 Toad Hollow Rd Little Valley, NY 14755 716-938-9360 716-257-9288

#### TO PAY IN PERSON

Monday 9:30AM-3:30PM Thursday 5PM-8PM Saturday 9AM-1PM At Mansfield Town Hall 7691 Toad Hollow Rd

SWIS S/B/L ADDRESS & LEGAL DESCRIPTION & CK DIGIT

36.004-1-16.3 046000

Address: 7745 Otto-Maples Rd

Town of: Mansfield Ellicottville Cent School:

NYS Tax & Finance School District Code:

55,000

100.00

210 - 1 Family Res Roll Sect. 1

2.31

Parcel Acreage: Account No.

**Bank Code** 

**Estimated State Aid:** 

CNTY 21,300,484

TOWN 143,891

PROPERTY TAXPAYER'S BILL OF RIGHTS

Hiller Douglas J Jr

7745 Maples Rd Little Valley, NY 14755

The Total Assessed Value of this property is:

The Uniform Percentage of Value used to establish assessments in your municipality was: The assessor estimates the Full Market Value of this property as of July 1, 2015 was:

55,000 If you feel your assessment is too high, you have the right to seek a reduction in the future. For further information, please talk to your assessor or go to www.cattco.org/real\_property. Please note that the period for filing complaints

on the above assessment has passed. Value Tax Purpose Full Value Estimate Value Exemption Exemption Tax Purpose Full Value Estimate

PROPERTY TAXE	<u>s</u>		% Change From	Taxable Assessed Value or Units	Rates per \$1000	
Taxing Purpose		Total Tax Levy	Prior Year		or per Unit	Tax Amount
County Tax - 2017		54,596,538	2.2	55,000.00	12.855235	707.04
Town Tax - 2017		609,801	10.4	55,000.00	5.099040	280.45
Fire	TOTAL	55,000	1.0	55,000.00	1.249200	68.71
If 65 or over, and this	s is your prima	ry residence, you may be				

eligible for a Sr. Citizen exemption. You must apply by 3/1. For more information, call your assessor at 716/307-3959

Property description(s): 31 04 07

PENALTY SCHEDULE	Penalty/Interest	<b>Amount</b>	<b>Total Due</b>	TOTAL TAYED DIE
Due By: 01/31/2017	0.00	1,056.20	1,056.20	TOTAL TAXES DUE
02/28/2017	10.56	1,056.20	1,066.76	
03/31/2017	21.12	1,056.20	1,077.32	

\$1,056.20

Apply For Third Party Notification By: 11/01/2017

CHECK BOX [ ] AND RETURN ENTIRE BILL FOR RECEIPT

Bill No. 000415 2017 TOWN & COUNTY TAXES 046000 36.004-1-16.3 RECEIVER'S STUB Mansfield Town of: Pay By: 01/31/2017 **Bank Code** 0.00 1.056.20 1.056.20 School: Ellicottville Cent 02/28/2017 10.56 1,056.20 1,066.76 Property Address: 7745 Otto-Maples Rd TOTAL TAXES DUE 03/31/2017 21.12 1,056.20 1,077.32 \$1,056.20

Hiller Douglas J Jr 7745 Maples Rd Little Valley, NY 14755



\* For Fiscal Year 01/01/2017 to 12/31/2017

\* Warrant Date 01/01/2017

Bill No. Sequence No.

000416 378 1 of 1

Page No.

#### **MAKE CHECKS PAYABLE TO:**

Betty Jane Horning, Collector Town of Mansfield 7691 Toad Hollow Rd Little Valley, NY 14755 716-938-9360 716-257-9288

#### TO PAY IN PERSON

Monday 9:30AM-3:30PM Thursday 5PM-8PM Saturday 9AM-1PM At Mansfield Town Hall 7691 Toad Hollow Rd

# SWIS S/B/L ADDRESS & LEGAL DESCRIPTION & CK DIGIT

046000 45.002-1-40.2

Address: 7150 Toad Hollow Rd

Town of: Mansfield School: Catt-LV Central

**NYS Tax & Finance School District Code:** 

210 - 1 Family Res Roll Sect. 1

Parcel Acreage: 7.15

Account No. 0930

Bank Code

**Estimated State Aid:** CNTY 21,300,484

152,100

TOWN 143,891

PROPERTY TAXPAYER'S BILL OF RIGHTS

Hillman Ronald D

Hillman Sharon R 7273 Woodhaven Dr

Lockport, NY 14094

The Total Assessed Value of this property is:

The **Uniform Percentage of Value** used to establish assessments in your municipality was: 100.00

The assessor estimates the **Full Market Value** of this property **as of July 1, 2015 was:** 152,100

If you feel your assessment is too high, you have the right to seek a reduction in the future. For further information, please talk to your assessor or go to www.cattco.org/real\_property. Please note that the period for filing complaints

on the above assessment has passed.

<b>Exemption</b>	<u>Value</u>	Tax Purpose	Full Value Estimate	<b>Exemption</b>	Value	Tax Purpose	Full Value Estimate
------------------	--------------	-------------	---------------------	------------------	-------	-------------	---------------------

PROPERTY TAXE Taxing Purpose	<u>s</u>	Total Tax Levy	% Change From Prior Year	Taxable Assessed Value or Units	Rates per \$1000 or per Unit	Tax Amount
Taxing Ful pose		Total Tax Levy	riidi i eai		or per cint	1 ax Amount
County Tax - 2017		54,596,538	2.2	152,100.00	12.855235	1,955.28
Town Tax - 2017		609,801	10.4	152,100.00	5.099040	775.56
Fire	TOTAL	55,000	1.0	152,100.00	1.249200	190.00
If 65 or over, and this is your primary residence, you may be						
eligible for a Sr. Citizen exemption. You must apply by 3/1.						
For more information, call your assessor at 716/307-3959						

Property description(s): 45 04 07

renaity/interest	Amount	1 otal Due
0.00	2,920.84	2,920.84
29.21	2,920.84	2,950.05
58.42	2,920.84	2,979.26
	<b>0.00</b> 29.21	0.00         2,920.84           29.21         2,920.84

TOTAL TAXES DUE

\$2,920.84

Apply For Third Party Notification By: 11/01/2017

Taxes paid by \_\_\_\_\_CA CH

#### CHECK BOX [ ] AND RETURN ENTIRE BILL FOR RECEIPT

Bill No. 000416 2017 TOWN & COUNTY TAXES 046000 45.002-1-40.2 RECEIVER'S STUB Mansfield Town of: Pay By: 01/31/2017 **Bank Code** 0.00 2,920.84 2,920.84 School: Catt-LV Central 02/28/2017 29.21 2,920.84 2,950.05 Property Address: 7150 Toad Hollow Rd TOTAL TAXES DUE 03/31/2017 58.42 2,920.84 2,979.26 \$2,920.84

Hillman Ronald D Hillman Sharon R 7273 Woodhaven Dr Lockport, NY 14094



\* For Fiscal Year 01/01/2017 to 12/31/2017

\* Warrant Date 01/01/2017

Bill No. Sequence No.

000417 379

Page No. 1 of 1

MAKE CHECKS PAYABLE TO:

Betty Jane Horning, Collector Town of Mansfield 7691 Toad Hollow Rd Little Valley, NY 14755 716-938-9360 716-257-9288

### TO PAY IN PERSON

Monday 9:30AM-3:30PM Thursday 5PM-8PM Saturday 9AM-1PM At Mansfield Town Hall 7691 Toad Hollow Rd

# SWIS S/B/L ADDRESS & LEGAL DESCRIPTION & CK DIGIT

37.003-1-16 046000 Address: Plato Rd Town of: Mansfield Ellicottville Cent School:

NYS Tax & Finance School District Code:

105 - Vac farmland Roll Sect. 1 60.30

Parcel Acreage: Account No.

**Bank Code** 

**Estimated State Aid:** 

CNTY 21,300,484

TOWN 143,891

# PROPERTY TAXPAYER'S BILL OF RIGHTS

Hintz Alan C

7171 Plato Rd East Otto, NY 14729

The Total Assessed Value of this property is:

30,100 The Uniform Percentage of Value used to establish assessments in your municipality was: 100.00 The assessor estimates the Full Market Value of this property as of July 1, 2015 was: 30,100

If you feel your assessment is too high, you have the right to seek a reduction in the future. For further information, please talk to your assessor or go to www.cattco.org/real\_property. Please note that the period for filing complaints

on the above assessment has passed. Value Tax Purpose Full Value Estimate Value Exemption Exemption Tax Purpose Full Value Estimate Ag Dist CO/TOWN/SCH

PROPERTY TAX Taxing Purpose	KES	Total Tax Levy	% Change From <u>Prior Year</u>	Taxable Assessed Value or Units	Rates per \$1000 or per Unit	<u>Tax Amount</u>
County Tax - 2017	7	54,596,538	2.2	30,100.00	12.855235	386.94
Town Tax - 2017		609,801	10.4	30,100.00	5.099040	153.48
Fire	TOTAL	55,000	1.0	30,100.00	1.249200	37.60
If 65 or over, and this is your primary residence, you may be						
eligible for a Sr. Citizen exemption. You must apply by 3/1.						

MAY BE SUBJECT TO PAYMENT UNDER AG DIST LAW UNTIL 2020

For more information, call your assessor at 716/307-3959

Property description(s): 16 04 07

enanty/interest	Amount	<u> 1 otal Due</u>	T
0.00	578.02	578.02	TC
5.78	578.02	583.80	
11.56	578.02	589.58	
	<b>0.00</b> 5.78	5.78 578.02	0.00         578.02         578.02           5.78         578.02         583.80

OTAL TAXES DUE

\$578.02

Apply For Third Party Notification By: 11/01/2017

### CHECK BOX [ ] AND RETURN ENTIRE BILL FOR RECEIPT

Bill No. 000417 2017 TOWN & COUNTY TAXES 046000 RECEIVER'S STUB 37.003-1-16 Mansfield Town of: Pay By: 01/31/2017 Bank Code 0.00 578.02 578.02 School: Ellicottville Cent 02/28/2017 5.78 578.02 583.80 Property Address: Plato Rd TOTAL TAXES DUE 03/31/2017 11.56 578.02 589.58 \$578.02

Hintz Alan C 7171 Plato Rd East Otto, NY 14729



\* For Fiscal Year 01/01/2017 to 12/31/2017

\* Warrant Date 01/01/2017

Bill No. Sequence No.

000418

Page No.

380 1 of 1

### MAKE CHECKS PAYABLE TO:

Betty Jane Horning, Collector Town of Mansfield 7691 Toad Hollow Rd Little Valley, NY 14755 716-938-9360 716-257-9288

#### TO PAY IN PERSON

Monday 9:30AM-3:30PM Thursday 5PM-8PM Saturday 9AM-1PM At Mansfield Town Hall 7691 Toad Hollow Rd

SWIS S/B/L ADDRESS & LEGAL DESCRIPTION & CK DIGIT

37.003-1-18 046000 Address: 7171 Plato Rd Town of: Mansfield Ellicottville Cent School:

NYS Tax & Finance School District Code:

107,000

112 - Dairy farm Roll Sect. 1

Parcel Acreage: 97.20 Account No. 0227

**Bank Code** 

**Estimated State Aid:** 

CNTY 21,300,484

TOWN 143,891

PROPERTY TAXPAYER'S BILL OF RIGHTS

Hintz Alan C

7171 Plato Rd East Otto, NY 14729

The Total Assessed Value of this property is:

The Uniform Percentage of Value used to establish assessments in your municipality was:

100.00 The assessor estimates the Full Market Value of this property as of July 1, 2015 was: 107,000

If you feel your assessment is too high, you have the right to seek a reduction in the future. For further information, please talk to your assessor or go to www.cattco.org/real\_property. Please note that the period for filing complaints on the above assessment has passed.

Value Tax Purpose Full Value Estimate Value Exemption Exemption Tax Purpose Full Value Estimate Ag Dist 5,304 CO/TOWN/SCH 5,304

PROPERTY TAXE	<u>S</u>		% Change From	Taxable Assessed Value or Units	Rates per \$1000	
Taxing Purpose		Total Tax Levy	Prior Year		or per Unit	Tax Amount
County Tax - 2017		54,596,538	2.2	101,696.00	12.855235	1,307.33
Town Tax - 2017		609,801	10.4	101,696.00	5.099040	518.55
Fire	TOTAL	55,000	1.0	107,000.00	1.249200	133.66
If 65 or over, and this is your primary residence, you may be						
eligible for a Sr. Citizen exemption. You must apply by 3/1.						

MAY BE SUBJECT TO PAYMENT UNDER AG DIST LAW UNTIL 2020

For more information, call your assessor at 716/307-3959

Property description(s): 08 04 07

PENALTY SCHEDULE		Penaity/Interest	<u>Amount</u>	Total Due
Due By: 0	1/31/2017	0.00	1,959.54	1,959.54
0	2/28/2017	19.60	1,959.54	1,979.14
0	3/31/2017	39.19	1,959.54	1,998.73

TOTAL TAXES DUE

\$1,959.54

Apply For Third Party Notification By: 11/01/2017

### CHECK BOX [ ] AND RETURN ENTIRE BILL FOR RECEIPT

Bill No. 000418 2017 TOWN & COUNTY TAXES 046000 RECEIVER'S STUB 37.003-1-18 Mansfield Town of: Pay By: 01/31/2017 **Bank Code** 0.00 1,959,54 1.959.54 School: Ellicottville Cent 02/28/2017 19.60 1,959.54 1,979.14 7171 Plato Rd Property Address: TOTAL TAXES DUE 1,959.54 03/31/2017 39.19 1,998.73 \$1,959.54

Hintz Alan C 7171 Plato Rd East Otto, NY 14729



\* For Fiscal Year 01/01/2017 to 12/31/2017

\* Warrant Date 01/01/2017

Bill No. Sequence No.

000419 381

nence No. 381 Page No. 1 of 1

#### **MAKE CHECKS PAYABLE TO:**

Betty Jane Horning, Collector Town of Mansfield 7691 Toad Hollow Rd Little Valley, NY 14755 716-938-9360 716-257-9288

#### TO PAY IN PERSON

Monday 9:30AM-3:30PM Thursday 5PM-8PM Saturday 9AM-1PM At Mansfield Town Hall 7691 Toad Hollow Rd

Hintz Kevin R Hintz Deborah A 7612 Rte 219 N Ellicottville, NY 14731

# SWIS S/B/L ADDRESS & LEGAL DESCRIPTION & CK DIGIT

046000 36.004-1-24Address: Cross RdTown of: MansfieldSchool: Ellicottville Cent

NYS Tax & Finance School District Code:

34,600

100.00

34,600

323 - Vacant rural Roll Sect. 1

40.15

Parcel Acreage: Account No. 0099

account No. 0099

**Estimated State Aid:** 

Bank Code

CNTY 21,300,484

TOWN 143,891

## PROPERTY TAXPAYER'S BILL OF RIGHTS

The Total Assessed Value of this property is:

For more information, call your assessor at 716/307-3959

The **Uniform Percentage of Value** used to establish assessments in your municipality was:

The assessor estimates the **Full Market Value** of this property **as of July 1, 2015 was:** 

If you feel your assessment is too high, you have the right to seek a reduction in the future. For further information, please talk to your assessor or go to www.cattco.org/real\_property. Please note that the period for filing complaints on the above assessment has passed.

Exemption Value Tax Purpose Full Value Estimate Exemption Value Tax Purpose Full Value Estimate

PROPERTY TAXES  Taxing Purpose		Total Tax Levy	% Change From <u>Prior Year</u>	Taxable Assessed Value or Units	Rates per \$1000 or per Unit	Tax Amount
County Tax - 2017		54,596,538	2.2	34,600.00	12.855235	444.79
Town Tax - 2017		609,801	10.4	34,600.00	5.099040	176.43
Fire	TOTAL	55,000	1.0	34,600.00	1.249200	43.22
If 65 or over, and this is your primary residence, you may be						
eligible for a Sr. Citizen exemption. You must apply by 3/1.						

Property description(s): 31 04 07

PENALTY SCHEDULE	Penaity/Interest	Amount	Total Due
Due By: 01/31/2017	0.00	664.44	664.44
02/28/2017	6.64	664.44	671.08
03/31/2017	13.29	664.44	677.73

TOTAL TAXES DUE

\$664.44

Apply For Third Party Notification By: 11/01/2017

Taxes paid by \_\_\_\_\_CA CI

# CHECK BOX [ ] AND RETURN ENTIRE BILL FOR RECEIPT

Bill No. 000419 2017 TOWN & COUNTY TAXES 046000 RECEIVER'S STUB 36.004-1-24 Mansfield Town of: Pay By: 01/31/2017 **Bank Code** 0.00 664.44 664.44 School: Ellicottville Cent 02/28/2017 6.64 664.44 671.08 Property Address: TOTAL TAXES DUE Cross Rd 03/31/2017 664.44 677.73 13.29 \$664.44

Hintz Kevin R Hintz Deborah A 7612 Rte 219 N Ellicottville, NY 14731



\* For Fiscal Year 01/01/2017 to 12/31/2017

\* Warrant Date 01/01/2017

Bill No. Sequence No.

000420 382

Page No.

1 of 1

# MAKE CHECKS PAYABLE TO:

Betty Jane Horning, Collector Town of Mansfield 7691 Toad Hollow Rd Little Valley, NY 14755 716-938-9360 716-257-9288

#### TO PAY IN PERSON

Monday 9:30AM-3:30PM Thursday 5PM-8PM Saturday 9AM-1PM At Mansfield Town Hall 7691 Toad Hollow Rd

Hintz Marilvn B 7688 Harson Rd Little Valley, NY 14755

# SWIS S/B/L ADDRESS & LEGAL DESCRIPTION & CK DIGIT

37.003-1-41.3 046000

Address: 7688 Hinman Rd & Harson Rd

Town of: Mansfield Ellicottville Cent **School:** 

NYS Tax & Finance School District Code:

140,000

100.00

140,000

210 - 1 Family Res Roll Sect. 1

6.40

Parcel Acreage: Account No.

**Estimated State Aid:** 

**Bank Code** 

CNTY 21,300,484

TOWN 143,891

## PROPERTY TAXPAYER'S BILL OF RIGHTS

The Total Assessed Value of this property is:

The Uniform Percentage of Value used to establish assessments in your municipality was:

The assessor estimates the Full Market Value of this property as of July 1, 2015 was:

If you feel your assessment is too high, you have the right to seek a reduction in the future. For further information, please talk to your assessor or go to www.cattco.org/real\_property. Please note that the period for filing complaints on the above assessment has passed.

Value Tax Purpose Full Value Estimate Value Exemption Exemption Tax Purpose Full Value Estimate

PROPERTY TAXE	E <u>S</u>		% Change From	Taxable Assessed Value or Units	Rates per \$1000	
Taxing Purpose		Total Tax Levy	Prior Year		or per Unit	Tax Amount
County Tax - 2017		54,596,538	2.2	140,000.00	12.855235	1,799.73
Town Tax - 2017		609,801	10.4	140,000.00	5.099040	713.87
Fire	TOTAL	55,000	1.0	140,000.00	1.249200	174.89
If 65 or over, and this is your primary residence, you may be						
eligible for a Sr. Citizen exemption. You must apply by 3/1.						
For more information, call your assessor at 716/307-3959						

04 07 L/p944-1110		Ff 150.00	
Penalty/Interest	<b>Amount</b>	<b>Total Due</b>	
0.00	2,688.49	2,688.49	
26.88	2,688.49	2,715.37	
53.77	2,688.49	2,742.26	
	Penalty/Interest 0.00 26.88	Penalty/Interest         Amount           0.00         2,688.49           26.88         2,688.49	

# TOTAL TAXES DUE

\$2,688.49

000420

Apply For Third Party Notification By: 11/01/2017

7688 Hinman Rd & Harson Rd

# CHECK BOX [ ] AND RETURN ENTIRE BILL FOR RECEIPT

2017 TOWN & COUNTY TAXES RECEIVER'S STUB

Pay By: 01/31/2017 0.00 2,688,49

2,688,49 02/28/2017 26.88 2,688.49 2,715.37 03/31/2017 2,688.49 2,742.26 53.77

TOTAL TAXES DUE \$2,688.49

046000 37.003-1-41.3

Bill No.

**Bank Code** 

Hintz Marilyn B 7688 Harson Rd Little Valley, NY 14755

Town of:

School:

Property Address:

Mansfield

Ellicottville Cent



\* For Fiscal Year 01/01/2017 to 12/31/2017

Hintz Richard

Olean, NY 14760-1244

Hintz Chris 207 Brookview Ave

PROPERTY TAXPAYER'S BILL OF RIGHTS

\* Warrant Date 01/01/2017

Bill No. Sequence No.

000421 383

Page No.

1 of 1

# MAKE CHECKS PAYABLE TO:

Betty Jane Horning, Collector Town of Mansfield 7691 Toad Hollow Rd Little Valley, NY 14755 716-938-9360 716-257-9288

#### TO PAY IN PERSON

Monday 9:30AM-3:30PM Thursday 5PM-8PM Saturday 9AM-1PM At Mansfield Town Hall 7691 Toad Hollow Rd

SWIS S/B/L ADDRESS & LEGAL DESCRIPTION & CK DIGIT

46.001-1-33 046000

Address: 7490 Ellicottville-Maples Rd

Town of: Mansfield Ellicottville Cent School:

NYS Tax & Finance School District Code:

210 - 1 Family Res Roll Sect. 1 **Parcel Dimensions:** 220.00 X 175.00

Account No.

**Bank Code** 

CNTY 21,300,484 **Estimated State Aid:** TOWN 143,891

90,500

The Total Assessed Value of this property is: The Uniform Percentage of Value used to establish assessments in your municipality was: 100.00 The assessor estimates the Full Market Value of this property as of July 1, 2015 was: 90,500

If you feel your assessment is too high, you have the right to seek a reduction in the future. For further information, please talk to your assessor or go to www.cattco.org/real\_property. Please note that the period for filing complaints on the above assessment has passed.

For more information, call your assessor at 716/307-3959

Value Tax Purpose Full Value Estimate Value Exemption Exemption Tax Purpose Full Value Estimate

PROPERTY TAXE	<u>S</u>		% Change From	Taxable Assessed Value or Units	Rates per \$1000	
<b>Taxing Purpose</b>		Total Tax Levy	Prior Year	Tunus Tabbesseu Vuide 62 Cinus	or per Unit	Tax Amount
County Tax - 2017		54,596,538	2.2	90,500.00	12.855235	1,163.40
Town Tax - 2017		609,801	10.4	90,500.00	5.099040	461.46
Fire	TOTAL	55,000	1.0	90,500.00	1.249200	113.05
If 65 or over, and this is your primary residence, you may be						
eligible for a Sr. Citizen exemption. You must apply by 3/1.						

Property description(s): 22 04 07 L/u-Richard-Marguerita

PENALTY SCHEDULE	Penalty/Interest	Amount	<b>Total Due</b>	
Due By: 01/31/2017	0.00	1,737.91	1,737.91	
02/28/2017	17.38	1,737.91	1,755.29	
03/31/2017	34.76	1,737.91	1,772.67	

TOTAL TAXES DUE

\$1,737.91

Apply For Third Party Notification By: 11/01/2017

### CHECK BOX [ ] AND RETURN ENTIRE BILL FOR RECEIPT

Bill No. 000421 2017 TOWN & COUNTY TAXES 046000 RECEIVER'S STUB 46.001-1-33 Mansfield Town of: Pay By: 01/31/2017 **Bank Code** 0.00 1.737.91 1.737.91 School: Ellicottville Cent 02/28/2017 17.38 1,737.91 1,755.29 Property Address: TOTAL TAXES DUE 7490 Ellicottville-Maples Rd 03/31/2017 34.76 1.737.91 1,772.67 \$1,737.91

Hintz Richard Hintz Chris 207 Brookview Ave Olean, NY 14760-1244



\* For Fiscal Year 01/01/2017 to 12/31/2017

\* Warrant Date 01/01/2017

Bill No. Sequence No.

000422 384

Page No. 1 of 1

Roll Sect. 1

TO PAY IN PERSON

#### MAKE CHECKS PAYABLE TO:

Betty Jane Horning, Collector Town of Mansfield 7691 Toad Hollow Rd Little Valley, NY 14755 716-938-9360 716-257-9288

Monday 9:30AM-3:30PM Thursday 5PM-8PM Saturday 9AM-1PM At Mansfield Town Hall 7691 Toad Hollow Rd

Ellicottville Cent School: NYS Tax & Finance School District Code:

37.003-1-19

Mansfield

7131 Plato Rd

046000

Address:

Town of:

SWIS S/B/L ADDRESS & LEGAL DESCRIPTION & CK DIGIT

210 - 1 Family Res **Parcel Dimensions:** 265.00 X 130.00

Account No.

**Bank Code** 

CNTY 21,300,484 **Estimated State Aid:** 

80,100

100.00

80,100

TOWN 143,891

PROPERTY TAXPAYER'S BILL OF RIGHTS

Hintz Robert

Hintz Barbara 7131 Plato Rd

East Otto, NY 14729

The Total Assessed Value of this property is:

The Uniform Percentage of Value used to establish assessments in your municipality was: The assessor estimates the Full Market Value of this property as of July 1, 2015 was:

If you feel your assessment is too high, you have the right to seek a reduction in the future. For further information, please talk to your assessor or go to www.cattco.org/real\_property. Please note that the period for filing complaints

on the above assessment has passed.

For more information, call your assessor at 716/307-3959

Value Tax Purpose Full Value Estimate Value Exemption Exemption Tax Purpose Full Value Estimate

PROPERTY TAXES	<u>S</u>		% Change From	Taxable Assessed Value or Units	Rates per \$1000		
Taxing Purpose		Total Tax Levy	Prior Year		or per Unit	Tax Amount	
County Tax - 2017		54,596,538	2.2	80,100.00	12.855235	1,029.70	
Town Tax - 2017		609,801	10.4	80,100.00	5.099040	408.43	
Fire	TOTAL	55,000	1.0	80,100.00	1.249200	100.06	
If 65 or over, and this is your primary residence, you may be							
eligible for a Sr. Citiz	eligible for a Sr. Citizen exemption. You must apply by 3/1.						

Property description(s): 08 04 07

Penaity/Interest	<u>Amount</u>	<u> 1 otai Due</u>
0.00	1,538.19	1,538.19
15.38	1,538.19	1,553.57
30.76	1,538.19	1,568.95
	<b>0.00</b> 15.38	0.00 1,538.19 15.38 1,538.19

TOTAL TAXES DUE

\$1,538.19

Apply For Third Party Notification By: 11/01/2017

### CHECK BOX [ ] AND RETURN ENTIRE BILL FOR RECEIPT

Bill No. 000422 2017 TOWN & COUNTY TAXES 046000 RECEIVER'S STUB 37.003-1-19 Mansfield Town of: Pay By: 01/31/2017 **Bank Code** 0.00 1.538.19 1,538.19 School: Ellicottville Cent 02/28/2017 15.38 1,538.19 1,553.57 7131 Plato Rd Property Address: TOTAL TAXES DUE 03/31/2017 30.76 1,538.19 1,568.95 \$1,538.19

Hintz Robert Hintz Barbara 7131 Plato Rd East Otto, NY 14729



\* For Fiscal Year 01/01/2017 to 12/31/2017

\* Warrant Date 01/01/2017

Bill No. Sequence No.

000423 385

385 1 of 1

Page No.

#### **MAKE CHECKS PAYABLE TO:**

Betty Jane Horning, Collector Town of Mansfield 7691 Toad Hollow Rd Little Valley, NY 14755 716-938-9360 716-257-9288

#### TO PAY IN PERSON

Monday 9:30AM-3:30PM Thursday 5PM-8PM Saturday 9AM-1PM At Mansfield Town Hall 7691 Toad Hollow Rd

Hoare John T 5006 Bayview Rd Hamburg, NY 14075

# SWIS S/B/L ADDRESS & LEGAL DESCRIPTION & CK DIGIT

046000 45.004-1-16.1Address: 7645 Watson RdTown of: MansfieldSchool: Ellicottville Cent

NYS Tax & Finance School District Code:

240 - Rural res Roll Sect. 1 Parcel Acreage: 112.93

Parcel Acreage: 1
Account No. 0232

Bank Code

**Estimated State Aid:** CNTY 21,300,484

206,000

100.00

206,000

TOWN 143,891

PROPERTY TAXPAYER'S BILL OF RIGHTS

The Total Assessed Value of this property is:

The **Uniform Percentage of Value** used to establish assessments in your municipality was:

The assessor estimates the **Full Market Value** of this property **as of July 1, 2015 was:** 

If you feel your assessment is too high, you have the right to seek a reduction in the future. For further information, please talk to your assessor or go to www.cattco.org/real\_property. Please note that the period for filing complaints

on the above assessment has passed.

For more information, call your assessor at 716/307-3959

<u>Exemption</u> <u>Value Tax Purpose</u> <u>Full Value Estimate</u> <u>Exemption</u> <u>Value Tax Purpose</u> <u>Full Value Estimate</u>

PROPERTY TAXE Taxing Purpose	<u>S</u>	Total Tax Levy	% Change From <u>Prior Year</u>	<b>Taxable Assessed Value or Units</b>	Rates per \$1000 or per Unit	Tax Amount
County Tax - 2017		54,596,538	2.2	206,000.00	12.855235	2,648.18
Town Tax - 2017		609,801	10.4	206,000.00	5.099040	1,050.40
Fire	TOTAL	55,000	1.0	206,000.00	1.249200	257.34
If 65 or over, and this	s is your prima	ry residence, you may be				
eligible for a Sr. Citizen exemption. You must apply by 3/1.						

Property description(s): 27 04 07

Penalty/Interest	<u>Amount</u>	Total Due
0.00	3,955.92	3,955.92
39.56	3,955.92	3,995.48
79.12	3,955.92	4,035.04
	<b>0.00</b> 39.56	0.00     3,955.92       39.56     3,955.92

TOTAL TAXES DUE

\$3,955.92

Apply For Third Party Notification By: 11/01/2017

Taxes paid by \_\_\_\_\_CA CF

#### CHECK BOX [ ] AND RETURN ENTIRE BILL FOR RECEIPT

Bill No. 000423 2017 TOWN & COUNTY TAXES 046000 45.004-1-16.1 RECEIVER'S STUB Mansfield Town of: Pay By: 01/31/2017 **Bank Code** 0.00 3,955,92 3,955,92 School: Ellicottville Cent 02/28/2017 39.56 3,955.92 3,995.48 7645 Watson Rd Property Address: TOTAL TAXES DUE 03/31/2017 79.12 3,955.92 4,035.04 \$3,955.92

Hoare John T 5006 Bayview Rd Hamburg, NY 14075



\* For Fiscal Year 01/01/2017 to 12/31/2017

\* Warrant Date 01/01/2017

Bill No. Sequence No.

000424 386

Page No. 1 of 1

#### MAKE CHECKS PAYABLE TO:

Betty Jane Horning, Collector Town of Mansfield 7691 Toad Hollow Rd Little Valley, NY 14755 716-938-9360 716-257-9288

#### TO PAY IN PERSON

Monday 9:30AM-3:30PM Thursday 5PM-8PM Saturday 9AM-1PM At Mansfield Town Hall 7691 Toad Hollow Rd

# SWIS S/B/L ADDRESS & LEGAL DESCRIPTION & CK DIGIT

45.002-1-41 046000 Address: 7186 Kidney Rd Town of: Mansfield Catt-LV Central School:

NYS Tax & Finance School District Code:

195,400

240 - Rural res Roll Sect. 1 137.07

Parcel Acreage: Account No. 0097

**Estimated State Aid:** 

**Bank Code** 

CNTY 21,300,484

TOWN 143,891

# PROPERTY TAXPAYER'S BILL OF RIGHTS

Hochstetler Urie M

Hochstetler Ella D

7186 Kidney Rd Little Valley, NY 14755

The Total Assessed Value of this property is:

The Uniform Percentage of Value used to establish assessments in your municipality was:

100.00 The assessor estimates the Full Market Value of this property as of July 1, 2015 was: 195,400

If you feel your assessment is too high, you have the right to seek a reduction in the future. For further information, please talk to your assessor or go to www.cattco.org/real\_property. Please note that the period for filing complaints on the above assessment has passed.

<b>Exemption</b>	<u>Value  Tax Purpose  Full Value Estimate</u>	<b>Exemption</b>	<u>Value</u> <u>Tax Purpose</u> <u>Full Value Estimate</u>
Ag Dist	19,106 CO/TOWN/SCH 19,106	Silo T/c/s	9,929 CO/TOWN/SCH 9,929

PROPERTY T Taxing Purpos		Total Tax Levy	% Change From <u>Prior Year</u>	Taxable Assessed Value or Units	Rates per \$1000 or per Unit	Tax Amount
County Tax - 20	017	54,596,538	2.2	166,365.00	12.855235	2,138.66
Town Tax - 201	7	609,801	10.4	166,365.00	5.099040	848.30
Fire	TOTAL	55,000	1.0	195,400.00	1.249200	244.09
If 65 or over, an	d this is your prima	ry residence, you may be				
eligible for a Sr	Citizen exemption	You must apply by 3/1				

MAY BE SUBJECT TO PAYMENT UNDER AG DIST LAW UNTIL 2020

For more information, call your assessor at 716/307-3959

Property description(s): 45 04 07

PENALTY SCHEDULE	renaity/interest	Amount	Total Due
Due By: 01/31/2017	0.00	3,231.05	3,231.05
02/28/2017	32.31	3,231.05	3,263.36
03/31/2017	64.62	3,231.05	3,295.67

TOTAL TAXES DUE

\$3,231.05

Apply For Third Party Notification By: 11/01/2017

### CHECK BOX [ ] AND RETURN ENTIRE BILL FOR RECEIPT

Bill No. 000424 2017 TOWN & COUNTY TAXES 046000 RECEIVER'S STUB 45.002-1-41 Mansfield Town of: Pay By: 01/31/2017 Bank Code 0.00 3.231.05 3.231.05 School: Catt-LV Central 02/28/2017 32.31 3,231.05 3,263.36 Property Address: TOTAL TAXES DUE 7186 Kidney Rd 64.62 03/31/2017 3.231.05 3,295.67 \$3,231.05

Hochstetler Urie M Hochstetler Ella D 7186 Kidnev Rd Little Valley, NY 14755



\* For Fiscal Year 01/01/2017 to 12/31/2017

\* Warrant Date 01/01/2017

Bill No. Sequence No.

000425 387

Page No. 1 of 1

#### **MAKE CHECKS PAYABLE TO:**

Betty Jane Horning, Collector Town of Mansfield 7691 Toad Hollow Rd Little Valley, NY 14755 716-938-9360 716-257-9288

#### TO PAY IN PERSON

Monday 9:30AM-3:30PM Thursday 5PM-8PM Saturday 9AM-1PM At Mansfield Town Hall 7691 Toad Hollow Rd SWIS S/B/L ADDRESS & LEGAL DESCRIPTION & CK DIGIT

046000 45.004-1-25.8

Address: 6677 Schuppenhouer Rd

Town of: Mansfield School: Catt-LV Central

NYS Tax & Finance School District Code:

152,000

100.00

152,000

210 - 1 Family Res Roll Sect. 1

Parcel Acreage: 10.20 Account No. 1084

**Estimated State Aid:** 

Bank Code

CNTY 21,300,484 TOWN 143,891

Hoffmann Jerrold D

Hoffmann Janice L 6677 Schuppenhouer Rd

Salamanca, NY 14779

PROPERTY TAXPAYER'S BILL OF RIGHTS

The Total Assessed Value of this property is:

The Uniform Percentage of Value used to establish assessments in your municipality was:

For more information, call your assessor at 716/307-3959

The assessor estimates the Full Market Value of this property as of July 1, 2015 was:

If you feel your assessment is too high, you have the right to seek a reduction in the future. For further information, please talk to your assessor or go to www.cattco.org/real\_property. Please note that the period for filing complaints on the above assessment has passed.

Exemption Value Tax Purpose Full Value Estimate Exemption Value Tax Purpose Full Value Estimate

PROPERTY TAXES	<u>S</u>		% Change From	Taxable Assessed Value or Units	Rates per \$1000		
<b>Taxing Purpose</b>		Total Tax Levy	Prior Year		or per Unit	Tax Amount	
County Tax - 2017		54,596,538	2.2	152,000.00	12.855235	1,954.00	
Town Tax - 2017		609,801	10.4	152,000.00	5.099040	775.05	
Fire	TOTAL	55,000	1.0	152,000.00	1.249200	189.88	
If 65 or over, and this	is your prima	ry residence, you may be					
eligible for a Sr. Citiz	eligible for a Sr. Citizen exemption. You must apply by 3/1.						

Property description(s): 43 04 07

Penalty/Interest	<u>Amount</u>	Total Due
0.00	2,918.93	2,918.93
29.19	2,918.93	2,948.12
58.38	2,918.93	2,977.31
	<b>0.00</b> 29.19	0.00         2,918.93           29.19         2,918.93

TOTAL TAXES DUE

\$2,918.93

Apply For Third Party Notification By: 11/01/2017

Taxes paid by \_\_\_\_\_CA CI

### CHECK BOX [ ] AND RETURN ENTIRE BILL FOR RECEIPT

Bill No. 000425 2017 TOWN & COUNTY TAXES 046000 45.004-1-25.8 RECEIVER'S STUB Mansfield Town of: Pay By: 01/31/2017 **Bank Code** 0.00 2,918.93 2,918.93 School: Catt-LV Central 02/28/2017 29.19 2,918.93 2,948.12 Property Address: TOTAL TAXES DUE 6677 Schuppenhouer Rd 03/31/2017 58.38 2,918.93 2,977.31 \$2,918.93

Hoffmann Jerrold D Hoffmann Janice L 6677 Schuppenhouer Rd Salamanca, NY 14779



\* For Fiscal Year 01/01/2017 to 12/31/2017

\* Warrant Date 01/01/2017

Bill No. Sequence No.

000426

Page No.

388 1 of 1

#### MAKE CHECKS PAYABLE TO:

Betty Jane Horning, Collector Town of Mansfield 7691 Toad Hollow Rd Little Valley, NY 14755 716-938-9360 716-257-9288

#### TO PAY IN PERSON

Monday 9:30AM-3:30PM Thursday 5PM-8PM Saturday 9AM-1PM At Mansfield Town Hall 7691 Toad Hollow Rd

55.001-2-27 046000

Address: 6325 Ridge Way W Town of: Mansfield Ellicottville Cent School:

NYS Tax & Finance School District Code:

SWIS S/B/L ADDRESS & LEGAL DESCRIPTION & CK DIGIT

242 - Rurl res&rec Roll Sect. 1

Parcel Acreage: 126.35 Account No. 0322

**Bank Code** 

CNTY 21,300,484 **Estimated State Aid:** 516,900

TOWN 143,891

PROPERTY TAXPAYER'S BILL OF RIGHTS

Holimont Inc

PO Box 279

Ellicottville, NY 14731

The Total Assessed Value of this property is:

The Uniform Percentage of Value used to establish assessments in your municipality was: 100.00 The assessor estimates the Full Market Value of this property as of July 1, 2015 was: 516,900

If you feel your assessment is too high, you have the right to seek a reduction in the future. For further information, please talk to your assessor or go to www.cattco.org/real\_property. Please note that the period for filing complaints

on the above assessment has passed.

Value Tax Purpose Full Value Estimate Value Exemption Exemption Tax Purpose Full Value Estimate

PROPERTY TAXES <u>Taxing Purpose</u>	Total Tax Levy	% Change From <u>Prior Year</u>	<b>Taxable Assessed Value or Units</b>	Rates per \$1000 or per Unit	Tax Amount		
County Tax - 2017	54,596,538	2.2	516,900.00	12.855235	6,644.87		
Town Tax - 2017	609,801	10.4	516,900.00	5.099040	2,635.69		
Evil Fire Protection TOTAL	24,291	0.0	516,900.00	.525293	271.52		
If 65 or over, and this is your primary residence, you may be							
eligible for a Sr. Citizen exemption.	eligible for a Sr. Citizen exemption. You must apply by 3/1.						

Property description(s): 02 04 07 849-183 & 954-231

For more information, call your assessor at 716/307-3959

E Penalty/Interest	Amount	<b>Total Due</b>
0.00	9,552.08	9,552.08
95.52	9,552.08	9,647.60
191.04	9,552.08	9,743.12
	<b>0.00</b> 95.52	0.00         9,552.08           95.52         9,552.08

TOTAL TAXES DUE

191.04

\$9,552.08

000426

\$9,552.08

Apply For Third Party Notification By: 11/01/2017

9,743.12

### CHECK BOX [ ] AND RETURN ENTIRE BILL FOR RECEIPT

Bill No. 2017 TOWN & COUNTY TAXES 046000 55.001-2-27 RECEIVER'S STUB Mansfield Town of: Pay By: 01/31/2017 **Bank Code** 0.00 9,552.08 9,552.08 School: Ellicottville Cent 02/28/2017 95.52 9,552.08 9,647.60 Property Address: 6325 Ridge Way W TOTAL TAXES DUE

03/31/2017

Holimont Inc PO Box 279 Ellicottville, NY 14731

9,552.08

\* For Fiscal Year 01/01/2017 to 12/31/2017

\* Warrant Date 01/01/2017

Bill No. Sequence No. Page No. 000427 389

389 1 of 1

#### **MAKE CHECKS PAYABLE TO:**

Betty Jane Horning, Collector Town of Mansfield 7691 Toad Hollow Rd Little Valley, NY 14755 716-938-9360 716-257-9288

#### TO PAY IN PERSON

Monday 9:30AM-3:30PM Thursday 5PM-8PM Saturday 9AM-1PM At Mansfield Town Hall 7691 Toad Hollow Rd SWIS S/B/L ADDRESS & LEGAL DESCRIPTION & CK DIGIT

046000 55.001-2-32.1Address: Canfield Hill Rd MansfieldSchool: Ellicottville Cent

NYS Tax & Finance School District Code:

551 - Ski area **Roll Sect.** 1 **Parcel Acreage:** 59.69

Account No. 0032

Bank Code

**Estimated State Aid:** 

1,724,400

1,724,400

100.00

CNTY 21,300,484

TOWN 143,891

PROPERTY TAXPAYER'S BILL OF RIGHTS

Holimont Inc

PO Box 279

Ellicottville, NY 14731

The Total Assessed Value of this property is:

The Uniform Percentage of Value used to establish assessments in your municipality was:

The assessor estimates the Full Market Value of this property as of July 1, 2015 was:

If you feel your assessment is too high, you have the right to seek a reduction in the future. For further information, please talk to your assessor or go to www.cattco.org/real\_property. Please note that the period for filing complaints

on the above assessment has passed.

For more information, call your assessor at 716/307-3959

Exemption Value Tax Purpose Full Value Estimate Exemption Value Tax Purpose Full Value Estimate

PROPERTY TAXES			% Change From	Taxable Assessed Value or Units	Rates per \$1000			
Taxing Purpose		Total Tax Levy	Prior Year		or per Unit	Tax Amount		
County Tax - 2017		54,596,538	2.2	1724,400.00	12.855235	22,167.57		
Town Tax - 2017		609,801	10.4	1724,400.00	5.099040	8,792.78		
Evil Fire Protection	TOTAL	24,291	0.0	1724,400.00	.525293	905.82		
If 65 or over, and this is your primary residence, you may be								
eligible for a Sr. Citize	eligible for a Sr. Citizen exemption. You must apply by 3/1.							

Property of	description(s): 01/0	02 04 07 Ski	Tow	Ski Patrol Bldg
PENALT	Y SCHEDULE	Penalty/Interest	<b>Amount</b>	<b>Total Due</b>
Due By:	01/31/2017	0.00	31,866.17	31,866.17
	02/28/2017	318.66	31,866.17	32,184.83
	03/31/2017	637.32	31,866.17	32,503.49

TOTAL TAXES DUE

\$31,866.17

Apply For Third Party Notification By: 11/01/2017

Canfield Hill Rd

Taxes paid by \_\_\_\_\_CA CH

#### CHECK BOX [ ] AND RETURN ENTIRE BILL FOR RECEIPT

Town of: Mansfield RECEIVER'S STUB
School: Ellicottville Cent Pay By: 01/31/2017 0.00 31,8

Pay By: 01/31/2017 02/28/2017 03/31/2017 
 0.00
 31,866.17

 318.66
 31,866.17

 637.32
 31,866.17

**31,866.17** 32,184.83 32,503.49

Bill No. 000427 046000 55.001-2-32.1

Bank Code

TOTAL TAXES DUE

\$31,866.17

Holimont Inc PO Box 279 Ellicottville, NY 14731

Property Address:



\* For Fiscal Year 01/01/2017 to 12/31/2017

\* Warrant Date 01/01/2017

Bill No. Sequence No.

000428

Page No.

390 1 of 1

# MAKE CHECKS PAYABLE TO:

Betty Jane Horning, Collector Town of Mansfield 7691 Toad Hollow Rd Little Valley, NY 14755 716-938-9360 716-257-9288

#### TO PAY IN PERSON

Monday 9:30AM-3:30PM Thursday 5PM-8PM Saturday 9AM-1PM At Mansfield Town Hall 7691 Toad Hollow Rd

Ellicottville Cent School: NYS Tax & Finance School District Code:

55.001-2-33.2

Mansfield

330 - Vacant comm Roll Sect. 1 38.06

Mutton Hollow Rd (Off)

SWIS S/B/L ADDRESS & LEGAL DESCRIPTION & CK DIGIT

Parcel Acreage: Account No.

43,300

100.00

43,300

**Bank Code** 

046000

Address:

Town of:

CNTY 21,300,484 **Estimated State Aid:** 

TOWN 143,891

PROPERTY TAXPAYER'S BILL OF RIGHTS

Holimont Inc

PO Box 279

Ellicottville, NY 14731

The Total Assessed Value of this property is:

For more information, call your assessor at 716/307-3959

The Uniform Percentage of Value used to establish assessments in your municipality was: The assessor estimates the Full Market Value of this property as of July 1, 2015 was:

If you feel your assessment is too high, you have the right to seek a reduction in the future. For further information, please talk to your assessor or go to www.cattco.org/real\_property. Please note that the period for filing complaints on the above assessment has passed.

Value Tax Purpose Full Value Estimate Value Exemption Exemption Tax Purpose Full Value Estimate

PROPERTY TAXES			% Change From	Taxable Assessed Value or Units	Rates per \$1000		
<b>Taxing Purpose</b>		Total Tax Levy	Prior Year		or per Unit	Tax Amount	
County Tax - 2017		54,596,538	2.2	43,300.00	12.855235	556.63	
Town Tax - 2017		609,801	10.4	43,300.00	5.099040	220.79	
Evil Fire Protection 7	TOTAL	24,291	0.0	43,300.00	.525293	22.75	
If 65 or over, and this is your primary residence, you may be							
eligible for a Sr. Citizen exemption. You must apply by 3/1.							

Property description(s): 01 04 07

300.17
308.17
316.17

TOTAL TAXES DUE

\$800.17

Apply For Third Party Notification By: 11/01/2017

#### CHECK BOX [ ] AND RETURN ENTIRE BILL FOR RECEIPT

Bill No. 000428 2017 TOWN & COUNTY TAXES 046000 55.001-2-33.2 RECEIVER'S STUB Mansfield Town of: Pay By: 01/31/2017 **Bank Code** 0.00 800.17 800.17 School: Ellicottville Cent 02/28/2017 8.00 800.17 808.17 Property Address: Mutton Hollow Rd (Off) TOTAL TAXES DUE 03/31/2017 800.17 816.17 16.00 \$800.17

Holimont Inc PO Box 279 Ellicottville, NY 14731



\* For Fiscal Year 01/01/2017 to 12/31/2017

\* Warrant Date 01/01/2017

Bill No. Sequence No.

000429 391

Page No.

1 of 1

#### MAKE CHECKS PAYABLE TO:

Betty Jane Horning, Collector Town of Mansfield 7691 Toad Hollow Rd Little Valley, NY 14755 716-938-9360 716-257-9288

#### TO PAY IN PERSON

Monday 9:30AM-3:30PM Thursday 5PM-8PM Saturday 9AM-1PM At Mansfield Town Hall 7691 Toad Hollow Rd

Holimont, Inc. 6921 Rte 242 W Ellicottville, NY 14731

# SWIS S/B/L ADDRESS & LEGAL DESCRIPTION & CK DIGIT

55.001-2-28.1 046000

Address: 7051 Nys Rte 242 W

Town of: Mansfield Ellicottville Cent School:

NYS Tax & Finance School District Code:

267,200

100.00

267,200

210 - 1 Family Res Roll Sect. 1 176.00 X 171.40

**Parcel Dimensions:** Account No.

**Bank Code** 

**Estimated State Aid:** 

CNTY 21,300,484

TOWN 143,891

PROPERTY TAXPAYER'S BILL OF RIGHTS

The Total Assessed Value of this property is:

The Uniform Percentage of Value used to establish assessments in your municipality was: The assessor estimates the Full Market Value of this property as of July 1, 2015 was:

If you feel your assessment is too high, you have the right to seek a reduction in the future. For further information, please talk to your assessor or go to www.cattco.org/real\_property. Please note that the period for filing complaints

on the above assessment has passed.

For more information, call your assessor at 716/307-3959

Value Tax Purpose Full Value Estimate Value Exemption Exemption Tax Purpose Full Value Estimate

PROPERTY TAXES	W-4.1W- T	% Change From	Taxable Assessed Value or Units	Rates per \$1000	TF: 4		
Taxing Purpose	Total Tax Levy	<u>Prior Year</u>		<u>or per Unit</u>	Tax Amount		
County Tax - 2017	54,596,538	2.2	267,200.00	12.855235	3,434.92		
Town Tax - 2017	609,801	10.4	267,200.00	5.099040	1,362.46		
Evil Fire Protection TO	ΓAL 24,291	0.0	267,200.00	.525293	140.36		
If 65 or over, and this is your primary residence, you may be							
eligible for a Sr. Citizen exemption. You must apply by 3/1.							

Property description(s): 02 04 07

PENALTY SCHEDULE	Penaity/Interest	<u>Amount</u>	Total Due
Due By: 01/31/2017	0.00	4,937.74	4,937.74
02/28/2017	49.38	4,937.74	4,987.12
03/31/2017	98.75	4,937.74	5,036.49

TOTAL TAXES DUE

\$4,937.74

Apply For Third Party Notification By: 11/01/2017

### CHECK BOX [ ] AND RETURN ENTIRE BILL FOR RECEIPT

Bill No. 000429 2017 TOWN & COUNTY TAXES 046000 55.001-2-28.1 RECEIVER'S STUB Mansfield Town of: Pay By: 01/31/2017 **Bank Code** 0.00 4,937.74 4.937.74 School: Ellicottville Cent 02/28/2017 49.38 4,937.74 4,987.12 Property Address: 7051 Nys Rte 242 W TOTAL TAXES DUE 03/31/2017 98.75 4,937.74 5,036.49 \$4,937.74

Holimont, Inc. 6921 Rte 242 W Ellicottville, NY 14731



\* For Fiscal Year 01/01/2017 to 12/31/2017

\* Warrant Date 01/01/2017

Bill No. Sequence No.

000430 392

.24

Page No. 1 of 1

# MAKE CHECKS PAYABLE TO:

Betty Jane Horning, Collector Town of Mansfield 7691 Toad Hollow Rd Little Valley, NY 14755 716-938-9360 716-257-9288

#### TO PAY IN PERSON

Monday 9:30AM-3:30PM Thursday 5PM-8PM Saturday 9AM-1PM At Mansfield Town Hall 7691 Toad Hollow Rd

# SWIS S/B/L ADDRESS & LEGAL DESCRIPTION & CK DIGIT

046000 55.001-2-28.2Address: Nys Rte 242Town of: MansfieldSchool: Ellicottville Cent

NYS Tax & Finance School District Code:

81,400

311 - Res vac land **Roll Sect.** 1 **Parcel Dimensions:** 86.40 X 363.70

Account No. 1117

**Bank Code** 

**Estimated State Aid:** 

CNTY 21,300,484

TOWN 143,891

PROPERTY TAXPAYER'S BILL OF RIGHTS

Holimont, Inc.

Ellicottville, NY 14731

PO Box 279

The Total Assessed Value of this property is:

The **Uniform Percentage of Value** used to establish assessments in your municipality was: 100.00

The assessor estimates the **Full Market Value** of this property **as of July 1, 2015 was:** 81,400

If you feel your assessment is too high, you have the right to seek a reduction in the future. For further information, please talk to your assessor or go to www.cattco.org/real\_property. Please note that the period for filing complaints on the above assessment has passed.

**Exemption** Value Tax Purpose Full Value Estimate **Exemption** Value Tax Purpose Full Value Estimate

PROPERTY TAXES			% Change From	Taxable Assessed Value or Units	Rates per \$1000	
Taxing Purpose	<u>Total T</u>	Tax Levy	Prior Year		or per Unit	Tax Amount
County Tax - 2017	54	4,596,538	2.2	81,400.00	12.855235	1,046.42
Town Tax - 2017		609,801	10.4	81,400.00	5.099040	415.06
Evil Fire Protection 7	ΓΟΤΑL	24,291	0.0	81,400.00	.525293	42.76
If 65 or over, and this is your primary residence, you may be						
eligible for a Sr. Citizen exemption. You must apply by 3/1.						
For more information, call your assessor at 716/307-3959						

PENALTY SCHEDULE	Penalty/Interest	Amount	<b>Total Due</b>	TOTAL TAXES DUE	¢1 504 /
Due By: 01/31/2017	0.00	1,504.24	1,504.24	IOIAL IAXES DUE	<b>\$1,504.</b>
02/28/2017	15.04	1,504.24	1,519.28		
03/31/2017	30.08	1 504 24	1 534 32		

Apply For Third Party Notification By: 11/01/2017

Taxes paid by\_\_\_\_\_CA\_CH

### CHECK BOX [ ] AND RETURN ENTIRE BILL FOR RECEIPT

Bill No. 000430 2017 TOWN & COUNTY TAXES 046000 55.001-2-28.2 RECEIVER'S STUB Mansfield Town of: Pay By: 01/31/2017 **Bank Code** 0.00 1,504.24 1,504,24 School: Ellicottville Cent 02/28/2017 15.04 1,504.24 1,519.28 Property Address: TOTAL TAXES DUE Nys Rte 242 1,504.24 03/31/2017 30.08 1,534.32 \$1,504.24

Holimont, Inc. PO Box 279 Ellicottville, NY 14731



\* For Fiscal Year 01/01/2017 to 12/31/2017

Bill No. Sequence No. Page No.

000431 393

1 of 1

MAKE CHECKS PAYABLE TO:

\* Warrant Date 01/01/2017

Betty Jane Horning, Collector Town of Mansfield 7691 Toad Hollow Rd Little Valley, NY 14755 716-938-9360 716-257-9288

#### TO PAY IN PERSON

Monday 9:30AM-3:30PM Thursday 5PM-8PM Saturday 9AM-1PM At Mansfield Town Hall 7691 Toad Hollow Rd

Ellicottville Cent NYS Tax & Finance School District Code:

10,200

100.00

10,200

55.001-2-33.3

Mansfield

910 - Priv forest Roll Sect. 1 Parcel Acreage: 2.20

SWIS S/B/L ADDRESS & LEGAL DESCRIPTION & CK DIGIT

540 Mutton Hollow Rd (Off)

Account No. 1127

**Bank Code** 

046000

Address:

Town of:

**School:** 

**Estimated State Aid:** 

CNTY 21,300,484

TOWN 143,891

PROPERTY TAXPAYER'S BILL OF RIGHTS

Holimont, Inc.

NYS Route 242 Ellicottville, NY 14731

The Total Assessed Value of this property is:

The Uniform Percentage of Value used to establish assessments in your municipality was:

The assessor estimates the Full Market Value of this property as of July 1, 2015 was:

If you feel your assessment is too high, you have the right to seek a reduction in the future. For further information, please talk to your assessor or go to www.cattco.org/real\_property. Please note that the period for filing complaints

on the above assessment has passed.

For more information, call your assessor at 716/307-3959

Value Tax Purpose Full Value Estimate Value Exemption Exemption Tax Purpose Full Value Estimate

PROPERTY TAXES			% Change From	Taxable Assessed Value or Units	Rates per \$1000		
Taxing Purpose		Total Tax Levy	Prior Year		or per Unit	Tax Amount	
County Tax - 2017		54,596,538	2.2	10,200.00	12.855235	131.12	
Town Tax - 2017		609,801	10.4	10,200.00	5.099040	52.01	
<b>Evil Fire Protection</b>	TOTAL	24,291	0.0	10,200.00	.525293	5.36	
If 65 or over, and this is your primary residence, you may be							
eligible for a Sr. Citizen exemption. You must apply by 3/1.							

Property description(s): 01 04 07 Prop F Penalty/Interest PENALTY SCHEDULE Amount **Total Due** Due By: 01/31/2017 0.00 188.49 02/28/2017 1.88 188.49

3.77

Mansfield

Ellicottville Cent

188.49

188.49 190.37 192.26

TOTAL TAXES DUE \$188,49

Bill No.

**Bank Code** 

000431

046000 55.001-2-33.3

Apply For Third Party Notification By: 11/01/2017

CHECK BOX [ ] AND RETURN ENTIRE BILL FOR RECEIPT

2017 TOWN & COUNTY TAXES RECEIVER'S STUB

Pay By: 01/31/2017 0.00 188.49

188.49 02/28/2017 1.88 188.49 190.37 03/31/2017 3.77 188.49

Property Address: 540 Mutton Hollow Rd (Off) TOTAL TAXES DUE 192.26 \$188.49

Holimont, Inc. NYS Route 242 Ellicottville, NY 14731

Town of:

School:

03/31/2017

\* For Fiscal Year 01/01/2017 to 12/31/2017

\* Warrant Date 01/01/2017

Bill No. Sequence No.

000432 394

Page No.

1 of 1

MAKE CHECKS PAYABLE TO:

Betty Jane Horning, Collector

716-938-9360 716-257-9288

Town of Mansfield

7691 Toad Hollow Rd

Little Valley, NY 14755

TO PAY IN PERSON Monday 9:30AM-3:30PM Thursday 5PM-8PM Saturday 9AM-1PM

At Mansfield Town Hall

7691 Toad Hollow Rd

NYS Tax & Finance School District Code:

046000

Address:

Town of:

School:

Roll Sect. 1

311 - Res vac land

Parcel Acreage:

**Estimated State Aid:** 

1.38

Account No.

0062

55.001-1-3.1

Mansfield

Windsor Rd

Ellicottville Cent

8,000

8,000

100.00

SWIS S/B/L ADDRESS & LEGAL DESCRIPTION & CK DIGIT

**Bank Code** 

CNTY 21,300,484

TOWN 143,891

PROPERTY TAXPAYER'S BILL OF RIGHTS

Holland Rvan D

11170 Pratham Rd East Concord, NY 14055

The Total Assessed Value of this property is:

The Uniform Percentage of Value used to establish assessments in your municipality was: The assessor estimates the Full Market Value of this property as of July 1, 2015 was:

If you feel your assessment is too high, you have the right to seek a reduction in the future. For further information, please talk to your assessor or go to www.cattco.org/real\_property. Please note that the period for filing complaints on the above assessment has passed.

For more information, call your assessor at 716/307-3959

Value Tax Purpose Full Value Estimate Value Exemption Exemption Tax Purpose Full Value Estimate

PROPERTY TAXES <u>Taxing Purpose</u>	Total Tax Levy	% Change From <u>Prior Year</u>	<b>Taxable Assessed Value or Units</b>	Rates per \$1000 or per Unit	Tax Amount	
County Tax - 2017	54,596,538	2.2	8,000.00	12.855235	102.84	
Town Tax - 2017	609,801	10.4	8,000.00	5.099040	40.79	
L.v. Fire Protection TOTAL	21,500	0.0	8,000.00	.696210	5.57	
If 65 or over, and this is your primary residence, you may be						
eligible for a Sr. Citizen exemption. You must apply by 3/1.						

Property description(s): 18 04 07

PENALTY SCHEDULE	Penaity/Interest	<u>Amount</u>	Total Due
Due By: 01/31/2017	0.00	149.20	149.20
02/28/2017	1.49	149.20	150.69
03/31/2017	2.98	149.20	152.18

TOTAL TAXES DUE

\$149.20

Apply For Third Party Notification By: 11/01/2017

# CHECK BOX [ ] AND RETURN ENTIRE BILL FOR RECEIPT

Bill No. 000432 2017 TOWN & COUNTY TAXES 046000 55.001-1-3.1 RECEIVER'S STUB Mansfield Town of: Pay By: 01/31/2017 **Bank Code** 0.00 149.20 149.20 School: Ellicottville Cent 02/28/2017 1.49 149.20 150.69 Property Address: Windsor Rd TOTAL TAXES DUE 03/31/2017 2.98 149.20 152.18 \$149.20

Holland Ryan D 11170 Pratham Rd East Concord, NY 14055



\* For Fiscal Year 01/01/2017 to 12/31/2017

\* Warrant Date 01/01/2017

Bill No. Sequence No. Page No.

1.70

000433

395 1 of 1

#### MAKE CHECKS PAYABLE TO:

Betty Jane Horning, Collector Town of Mansfield 7691 Toad Hollow Rd Little Valley, NY 14755 716-938-9360 716-257-9288

#### TO PAY IN PERSON

Monday 9:30AM-3:30PM Thursday 5PM-8PM Saturday 9AM-1PM At Mansfield Town Hall 7691 Toad Hollow Rd

Holland Rvan D Holland Glenn D 11170 Pratham Rd East Concord, NY 14055

# SWIS S/B/L ADDRESS & LEGAL DESCRIPTION & CK DIGIT

55.001-1-3.11 046000 Address: 7405 Windsor Rd Town of: Mansfield Ellicottville Cent School:

NYS Tax & Finance School District Code:

169,900

100.00

169,900

210 - 1 Family Res Roll Sect. 1

Parcel Acreage: Account No.

**Bank Code** 

**Estimated State Aid:** 

CNTY 21,300,484

TOWN 143,891

PROPERTY TAXPAYER'S BILL OF RIGHTS

The Total Assessed Value of this property is:

The Uniform Percentage of Value used to establish assessments in your municipality was: The assessor estimates the Full Market Value of this property as of July 1, 2015 was:

If you feel your assessment is too high, you have the right to seek a reduction in the future. For further information, please talk to your assessor or go to www.cattco.org/real\_property. Please note that the period for filing complaints

on the above assessment has passed.

For more information, call your assessor at 716/307-3959

Value Tax Purpose Full Value Estimate Value Exemption Exemption Tax Purpose Full Value Estimate

PROPERTY TAXES <u>Taxing Purpose</u>	Total Tax Levy	% Change From <u>Prior Year</u>	<b>Taxable Assessed Value or Units</b>	Rates per \$1000 or per Unit	Tax Amount
County Tax - 2017	54,596,538	2.2	169,900.00	12.855235	2,184.10
Town Tax - 2017	609,801	10.4	169,900.00	5.099040	866.33
L.v. Fire Protection TOTAL	21,500	0.0	169,900.00	.696210	118.29
If 65 or over, and this is your primary residence, you may be					
eligible for a Sr. Citizen exemption	You must apply by 3/1.				

PENALTY SCHEDULE	Penalty/Interest	Amount	<b>Total Due</b>	TOTAL TAXES DUE
Due By: 01/31/2017	0.00	3,168.72	3,168.72	TOTAL TAXES DUE
02/28/2017	31.69	3,168.72	3,200.41	
03/31/2017	63 37	3 168 72	3 232 09	

\$3,168.72

Apply For Third Party Notification By: 11/01/2017

### CHECK BOX [ ] AND RETURN ENTIRE BILL FOR RECEIPT

Bill No. 000433 2017 TOWN & COUNTY TAXES 046000 55.001-1-3.11 RECEIVER'S STUB Mansfield Town of: Pay By: 01/31/2017 **Bank Code** 0.00 3.168.72 3.168.72 School: Ellicottville Cent 02/28/2017 31.69 3,168.72 3,200.41 Property Address: 7405 Windsor Rd TOTAL TAXES DUE 03/31/2017 3,168.72 3,232.09 63.37 \$3,168.72

Holland Ryan D Holland Glenn D 11170 Pratham Rd East Concord, NY 14055



\* For Fiscal Year 01/01/2017 to 12/31/2017

\* Warrant Date 01/01/2017

Bill No. Sequence No.

000434 396

Page No. 1

396 1 of 1

# MAKE CHECKS PAYABLE TO:

Betty Jane Horning, Collector Town of Mansfield 7691 Toad Hollow Rd Little Valley, NY 14755 716-938-9360 716-257-9288

#### TO PAY IN PERSON

Monday 9:30AM-3:30PM Thursday 5PM-8PM Saturday 9AM-1PM At Mansfield Town Hall 7691 Toad Hollow Rd

# SWIS S/B/L ADDRESS & LEGAL DESCRIPTION & CK DIGIT

046000 45.002-1-7

Address: 7388 California Hill Rd

Town of: Mansfield School: Catt-LV Central

NYS Tax & Finance School District Code:

85,000

100.00

85,000

210 - 1 Family Res Roll Sect. 1

Parcel Acreage: 2.60

Account No. 0235

**Estimated State Aid:** 

Bank Code

CNTY 21,300,484

TOWN 143,891

PROPERTY TAXPAYER'S BILL OF RIGHTS

Horning Leonard

Horning Betty J 7388 California Hill Rd

The Total Assessed Value of this property is:

For more information, call your assessor at 716/307-3959

The Uniform Percentage of Value used to establish assessments in your municipality was:

Little Valley, NY 14755

The assessor estimates the Full Market Value of this property as of July 1, 2015 was:

If you feel your assessment is too high, you have the right to seek a reduction in the future. For further information, please talk to your assessor or go to www.cattco.org/real\_property. Please note that the period for filing complaints on the above assessment has passed.

 Exemption
 Value
 Tax Purpose
 Full Value Estimate
 Exemption
 Value
 Tax Purpose
 Full Value Estimate

 Vet War Ct
 12,000 COUNTY/TOWN
 12,000
 Full Value
 Tax Purpose
 Full Value
 Ful

PROPERTY TAXES		% Change From	Taxable Assessed Value or Units	Rates per \$1000			
Taxing Purpose		Total Tax Levy	Prior Year	Tulium 1 1 1 1 1 1 1 1 1 1 1 1 1 1 1 1 1 1 1	or per Unit	Tax Amount	
County Tax - 2017		54,596,538	2.2	73,000.00	12.855235	938.43	
Town Tax - 2017		609,801	10.4	73,000.00	5.099040	372.23	
Fire	TOTAL	55,000	1.0	85,000.00	1.249200	106.18	
If 65 or over, and this is your primary residence, you may be							
eligible for a Sr. Citizen exemption. You must apply by 3/1.							

Property description(s): 38 04 07

PENALTY SCHEDULE	Penalty/Interest	<u>Amount</u>	Total Due
Due By: 01/31/2017	0.00	1,416.84	1,416.84
02/28/2017	14.17	1,416.84	1,431.01
03/31/2017	28.34	1,416.84	1,445.18

TOTAL TAXES DUE

\$1,416.84

Apply For Third Party Notification By: 11/01/2017

Taxes paid by \_\_\_\_\_CA CF

### CHECK BOX [ ] AND RETURN ENTIRE BILL FOR RECEIPT

Bill No. 000434 2017 TOWN & COUNTY TAXES 046000 RECEIVER'S STUB 45.002-1-7 Mansfield Town of: Pay By: 01/31/2017 **Bank Code** 0.00 1,416.84 1,416.84 School: Catt-LV Central 02/28/2017 14.17 1,416.84 1,431.01 Property Address: 7388 California Hill Rd TOTAL TAXES DUE 03/31/2017 28.34 1,416.84 1,445.18 \$1,416.84

Horning Leonard Horning Betty J 7388 California Hill Rd Little Valley, NY 14755



\* For Fiscal Year 01/01/2017 to 12/31/2017

\* Warrant Date 01/01/2017

Bill No. Sequence No.

000435 397

Page No. 1 of 1

## MAKE CHECKS PAYABLE TO:

Betty Jane Horning, Collector Town of Mansfield 7691 Toad Hollow Rd Little Valley, NY 14755 716-938-9360 716-257-9288

#### TO PAY IN PERSON

Monday 9:30AM-3:30PM Thursday 5PM-8PM Saturday 9AM-1PM At Mansfield Town Hall 7691 Toad Hollow Rd

## SWIS S/B/L ADDRESS & LEGAL DESCRIPTION & CK DIGIT

046000 45.004-1-25.10

**Address:** 6713 Schuppenhauer Rd

Town of: Mansfield School: Catt-LV Central

NYS Tax & Finance School District Code:

198,000

100.00

210 - 1 Family Res Roll Sect. 1

6.35

Parcel Acreage: Account No. 1091

Account No. 1091

**Estimated State Aid:** 

Bank Code

CNTY 21,300,484

TOWN 143,891

### PROPERTY TAXPAYER'S BILL OF RIGHTS

Horrigan Scott

Horrigan Hadley 152 St. James Place

Buffalo, NY 14222

The Total Assessed Value of this property is:

The Uniform Percentage of Value used to establish assessments in your municipality was:
The assessor estimates the Full Market Value of this property as of July 1, 2015 was:

The assessor estimates the **Full Market Value** of this property **as of July 1, 2015 was:** 198,000

If you feel your assessment is too high, you have the right to seek a reduction in the future. For further information, please talk to your assessor or go to www.cattco.org/real\_property. Please note that the period for filing complaints

on the above assessment has passed.

For more information, call your assessor at 716/307-3959

<u>Exemption</u> <u>Value Tax Purpose Full Value Estimate</u> <u>Exemption</u> <u>Value Tax Purpose Full Value Estimate</u>

Solr C/t/s 53,000 CO/TOWN/SCH 53,000

PROPERTY TAXES	<u>S</u>		% Change From	Taxable Assessed Value or Units	Rates per \$1000		
Taxing Purpose		Total Tax Levy	Prior Year	Tullunio I appendica y unue o a culto	or per Unit	Tax Amount	
County Tax - 2017		54,596,538	2.2	145,000.00	12.855235	1,864.01	
Town Tax - 2017		609,801	10.4	145,000.00	5.099040	739.36	
Fire	TOTAL	55,000	1.0	198,000.00	1.249200	247.34	
If 65 or over, and this is your primary residence, you may be							
eligible for a Sr. Citizen exemption. You must apply by 3/1.							

Property description(s): 51 04 07

PENALT	Y SCHEDULE	Penaity/Interest	<u>Amount</u>	Total Due
Due By:	01/31/2017	0.00	2,850.71	2,850.71
	02/28/2017	28.51	2,850.71	2,879.22
	03/31/2017	57.01	2,850.71	2,907.72

TOTAL TAXES DUE

\$2,850.71

000435

\$2,850.71

Apply For Third Party Notification By: 11/01/2017

Mansfield

Catt-LV Central

6713 Schuppenhauer Rd

Taxes paid by \_\_\_\_\_CA CI

### CHECK BOX [ ] AND RETURN ENTIRE BILL FOR RECEIPT

2017 TOWN & COUNTY TAXES RECEIVER'S STUB

 Pay By:
 01/31/2017
 0.00
 2,850.71
 2,850.71

 02/28/2017
 28.51
 2,850.71
 2,879.22

 03/31/2017
 57.01
 2,850.71
 2,907.72

Horrigan Scott Horrigan Hadley 152 St. James Place Buffalo, NY 14222

Town of:

School:

Property Address:



046000 45.004-1-25.10

TOTAL TAXES DUE

Bill No.

**Bank Code** 

\* For Fiscal Year 01/01/2017 to 12/31/2017

\* Warrant Date 01/01/2017

Bill No. Sequence No.

000436 398

1 of 1

Page No.

#### MAKE CHECKS PAYABLE TO:

Betty Jane Horning, Collector Town of Mansfield 7691 Toad Hollow Rd Little Valley, NY 14755 716-938-9360 716-257-9288

#### TO PAY IN PERSON

Monday 9:30AM-3:30PM Thursday 5PM-8PM Saturday 9AM-1PM At Mansfield Town Hall 7691 Toad Hollow Rd

Houck Theodore Houck Mary Ann 2014 Holland Ave Ste 264 Port Huron, MI 48060

## SWIS S/B/L ADDRESS & LEGAL DESCRIPTION & CK DIGIT

54.002-1-11.14 046000 Address: **Dublin** Ter Town of: Mansfield Catt-LV Central School:

NYS Tax & Finance School District Code:

13.800

100.00

13.800

314 - Rural vac<10 Roll Sect. 1

Parcel Acreage: 2.07

Account No.

**Bank Code** 

**Estimated State Aid:** 

CNTY 21,300,484

TOWN 143,891

PROPERTY TAXPAYER'S BILL OF RIGHTS

The Total Assessed Value of this property is:

The Uniform Percentage of Value used to establish assessments in your municipality was: The assessor estimates the Full Market Value of this property as of July 1, 2015 was:

If you feel your assessment is too high, you have the right to seek a reduction in the future. For further information, please talk to your assessor or go to www.cattco.org/real\_property. Please note that the period for filing complaints on the above assessment has passed.

Value Tax Purpose Full Value Estimate Value Exemption Exemption Tax Purpose Full Value Estimate

PROPERTY TAXES			% Change From	<b>Taxable Assessed Value or Units</b>	Rates per_\$1000		
Taxing Purpose	<u>Total Ta</u>	ax Levy	Prior Year		<u>or per Unit</u>	Tax Amount	
County Tax - 2017	54,	596,538	2.2	13,800.00	12.855235	177.40	
Town Tax - 2017		609,801	10.4	13,800.00	5.099040	70.37	
L.v. Fire Protection T	OTAL	21,500	0.0	13,800.00	.696210	9.61	
If 65 or over, and this is your primary residence, you may be							
eligible for a Sr. Citizen exemption. You must apply by 3/1.							
For more information, ca	all your assessor at 716/	307-3959					

Property description(s): 34 04 07

Penaity/Interest	<u>Amount</u>	<u> 1 otai Due</u>
0.00	257.38	257.38
2.57	257.38	259.95
5.15	257.38	262.53
	<b>0.00</b> 2.57	0.00         257.38           2.57         257.38

TOTAL TAXES DUE

\$257.38

Apply For Third Party Notification By: 11/01/2017

## CHECK BOX [ ] AND RETURN ENTIRE BILL FOR RECEIPT

Bill No. 000436 2017 TOWN & COUNTY TAXES 046000 54.002-1-11.14 RECEIVER'S STUB Mansfield Town of: Pay By: 01/31/2017 **Bank Code** 0.00 257.38 257.38 School: Catt-LV Central 02/28/2017 2.57 257.38 259.95 Property Address: Dublin Ter TOTAL TAXES DUE 03/31/2017 257.38 262.53 5.15 \$257.38

Houck Theodore Houck Mary Ann 2014 Holland Ave Ste 264 Port Huron, MI 48060



\* For Fiscal Year 01/01/2017 to 12/31/2017

\* Warrant Date 01/01/2017

Bill No. Sequence No.

000437 399

Page No. 1 of 1

#### MAKE CHECKS PAYABLE TO:

Betty Jane Horning, Collector Town of Mansfield 7691 Toad Hollow Rd Little Valley, NY 14755 716-938-9360 716-257-9288

#### TO PAY IN PERSON

Monday 9:30AM-3:30PM Thursday 5PM-8PM Saturday 9AM-1PM At Mansfield Town Hall 7691 Toad Hollow Rd

Howard James W 3998 Bucktooth Run Rd Little Valley, NY 14755

## SWIS S/B/L ADDRESS & LEGAL DESCRIPTION & CK DIGIT

55.001-1-1 046000

Address: Rod & Gun Club Rd

Town of: Mansfield Catt-LV Central School:

NYS Tax & Finance School District Code:

800

800

100.00

314 - Rural vac<10 Roll Sect. 1 **Parcel Dimensions:** 

Account No.

100.00 X 106.00

**Bank Code** 

CNTY 21,300,484 **Estimated State Aid:** 

TOWN 143,891

PROPERTY TAXPAYER'S BILL OF RIGHTS

The Total Assessed Value of this property is:

The Uniform Percentage of Value used to establish assessments in your municipality was:

The assessor estimates the Full Market Value of this property as of July 1, 2015 was:

If you feel your assessment is too high, you have the right to seek a reduction in the future. For further information, please talk to your assessor or go to www.cattco.org/real\_property. Please note that the period for filing complaints on the above assessment has passed.

Value Tax Purpose Full Value Estimate Value Exemption Exemption Tax Purpose Full Value Estimate

PROPERTY TAXES		% Change From	Taxable Assessed Value or Units	Rates per \$1000			
Taxing Purpose	<b>Total Tax Levy</b>	Prior Year		or per Unit	Tax Amount		
County Tax - 2017	54,596,538	2.2	800.00	12.855235	10.28		
Town Tax - 2017	609,801	10.4	800.00	5.099040	4.08		
L.v. Fire Protection TO	OTAL 21,500	0.0	800.00	.696210	0.56		
If 65 or over, and this is your primary residence, you may be							
eligible for a Sr. Citizen exemption. You must apply by 3/1.							
For more information, call	l your assessor at 716/307-3959						

Property description(s): 18 04 07

PENALTY SCHEDULE	Penaity/Interest	<u>Amount</u>	Total Due	,
Due By: 01/31/2017	0.00	14.92	14.92	
02/28/2017	0.15	14.92	15.07	
03/31/2017	0.30	14.92	15.22	

TOTAL TAXES DUE

\$14.92

Apply For Third Party Notification By: 11/01/2017

## CHECK BOX [ ] AND RETURN ENTIRE BILL FOR RECEIPT

Bill No. 000437 2017 TOWN & COUNTY TAXES 046000 RECEIVER'S STUB 55.001-1-1 Mansfield Town of: Pay By: 01/31/2017 **Bank Code** 0.00 14.92 14.92 School: Catt-LV Central 02/28/2017 0.15 14.92 15.07 Property Address: Rod & Gun Club Rd TOTAL TAXES DUE 03/31/2017 0.30 14.92 15.22 \$14.92

Howard James W 3998 Bucktooth Run Rd Little Valley, NY 14755



\* For Fiscal Year 01/01/2017 to 12/31/2017

\* Warrant Date 01/01/2017

Bill No. Sequence No.

000438 400

Page No.

1 of 1

### MAKE CHECKS PAYABLE TO:

Betty Jane Horning, Collector Town of Mansfield 7691 Toad Hollow Rd Little Valley, NY 14755 716-938-9360 716-257-9288

#### TO PAY IN PERSON

Monday 9:30AM-3:30PM Thursday 5PM-8PM Saturday 9AM-1PM At Mansfield Town Hall 7691 Toad Hollow Rd

Hromchak Felix Hromchak Samuel V

1320 Southwestern Blvd Apt 216 West Senca, NY 14224-5102

## SWIS S/B/L ADDRESS & LEGAL DESCRIPTION & CK DIGIT

45.002-1-3.2 046000

Address: 7385 Toad Hollow Rd

Town of: Mansfield Catt-LV Central School:

NYS Tax & Finance School District Code:

44,900

323 - Vacant rural Roll Sect. 1

Parcel Acreage: 69.20 Account No.

**Bank Code** 

CNTY 21,300,484 **Estimated State Aid:** 

TOWN 143,891

PROPERTY TAXPAYER'S BILL OF RIGHTS The Total Assessed Value of this property is:

For more information, call your assessor at 716/307-3959

The Uniform Percentage of Value used to establish assessments in your municipality was: 100.00 The assessor estimates the Full Market Value of this property as of July 1, 2015 was: 44,900

If you feel your assessment is too high, you have the right to seek a reduction in the future. For further information, please talk to your assessor or go to www.cattco.org/real\_property. Please note that the period for filing complaints on the above assessment has passed.

Value Tax Purpose Full Value Estimate Value Exemption Exemption Tax Purpose Full Value Estimate

PROPERTY TAXE	<u>S</u>		% Change From	Taxable Assessed Value or Units	Rates per \$1000			
Taxing Purpose		Total Tax Levy	Prior Year		or per Unit	Tax Amount		
County Tax - 2017		54,596,538	2.2	44,900.00	12.855235	577.20		
Town Tax - 2017		609,801	10.4	44,900.00	5.099040	228.95		
Fire	TOTAL	55,000	1.0	44,900.00	1.249200	56.09		
If 65 or over, and this is your primary residence, you may be								
eligible for a Sr. Citi	eligible for a Sr. Citizen exemption. You must apply by 3/1.							

Property description(s): 46 04 07

Penaity/Interest	<u>Amount</u>	<u> 1 otai Due</u>
0.00	862.24	862.24
8.62	862.24	870.86
17.24	862.24	879.48
	<b>0.00</b> 8.62	0.00         862.24           8.62         862.24

TOTAL TAXES DUE

\$862.24

Apply For Third Party Notification By: 11/01/2017

### CHECK BOX [ ] AND RETURN ENTIRE BILL FOR RECEIPT

Bill No. 000438 2017 TOWN & COUNTY TAXES 046000 45.002-1-3.2 RECEIVER'S STUB Mansfield Town of: Pay By: 01/31/2017 **Bank Code** 0.00 862.24 862.24 School: Catt-LV Central 02/28/2017 8.62 862.24 870.86 Property Address: 7385 Toad Hollow Rd TOTAL TAXES DUE 03/31/2017 862.24 879.48 17.24 \$862.24

Hromchak Felix Hromchak Samuel V 1320 Southwestern Blvd Apt 216 West Senca, NY 14224-5102



\* For Fiscal Year 01/01/2017 to 12/31/2017

\* Warrant Date 01/01/2017

Bill No. Sequence No.

000439 401

Page No.

1 of 1

## MAKE CHECKS PAYABLE TO:

Betty Jane Horning, Collector Town of Mansfield 7691 Toad Hollow Rd Little Valley, NY 14755 716-938-9360 716-257-9288

#### TO PAY IN PERSON

Monday 9:30AM-3:30PM Thursday 5PM-8PM Saturday 9AM-1PM At Mansfield Town Hall 7691 Toad Hollow Rd

## SWIS S/B/L ADDRESS & LEGAL DESCRIPTION & CK DIGIT

55.001-1-16.8 046000

Address: 1 Dublin Meadows Rd

Town of: Mansfield Ellicottville Cent School:

NYS Tax & Finance School District Code:

210 - 1 Family Res Roll Sect. 1

Parcel Acreage: Account No.

**Estimated State Aid:** 

2.00

163,900

100.00

163,900

**Bank Code** 

CNTY 21,300,484 TOWN 143,891

PROPERTY TAXPAYER'S BILL OF RIGHTS

Hueber Richard K

Ellicottville, NY 14731

PO Box 1186

The Total Assessed Value of this property is:

For more information, call your assessor at 716/307-3959

The Uniform Percentage of Value used to establish assessments in your municipality was:

The assessor estimates the Full Market Value of this property as of July 1, 2015 was:

If you feel your assessment is too high, you have the right to seek a reduction in the future. For further information, please talk to your assessor or go to www.cattco.org/real\_property. Please note that the period for filing complaints on the above assessment has passed.

Value Tax Purpose Full Value Estimate Value Exemption Exemption Tax Purpose Full Value Estimate

PROPERTY TAXES	<u>.</u>		% Change From	Taxable Assessed Value or Units	Rates per \$1000			
Taxing Purpose		Total Tax Levy	Prior Year	Tunus Tabbesseu Vuide 62 Cinus	or per Unit	Tax Amount		
County Tax - 2017		54,596,538	2.2	163,900.00	12.855235	2,106.97		
Town Tax - 2017		609,801	10.4	163,900.00	5.099040	835.73		
L.v. Fire Protection	TOTAL	21,500	0.0	163,900.00	.696210	114.11		
If 65 or over, and this is your primary residence, you may be								
eligible for a Sr. Citizen exemption. You must apply by 3/1.								

Property description(s): 17 04 07

renaity/interest	Amount	Total Due
0.00	3,056.81	3,056.81
30.57	3,056.81	3,087.38
61.14	3,056.81	3,117.95
	<b>0.00</b> 30.57	0.00     3,056.81       30.57     3,056.81

TOTAL TAXES DUE

\$3,056.81

000439

\$3,056.81

046000 55.001-1-16.8

TOTAL TAXES DUE

Bill No.

**Bank Code** 

Apply For Third Party Notification By: 11/01/2017

### CHECK BOX [ ] AND RETURN ENTIRE BILL FOR RECEIPT

2017 TOWN & COUNTY TAXES RECEIVER'S STUB Mansfield Town of: Pay By: 01/31/2017 0.00 3.056.81 School: Ellicottville Cent Property Address: 1 Dublin Meadows Rd

3.056.81 02/28/2017 30.57 3,056.81 3,087.38 03/31/2017 61.14 3,056.81 3,117.95

Hueber Richard K PO Box 1186 Ellicottville, NY 14731



\* For Fiscal Year 01/01/2017 to 12/31/2017

\* Warrant Date 01/01/2017

Bill No. Sequence No.

000441 402

Page No.

1 of 1

### MAKE CHECKS PAYABLE TO:

Betty Jane Horning, Collector Town of Mansfield 7691 Toad Hollow Rd Little Valley, NY 14755 716-938-9360 716-257-9288

#### TO PAY IN PERSON

Monday 9:30AM-3:30PM Thursday 5PM-8PM Saturday 9AM-1PM At Mansfield Town Hall 7691 Toad Hollow Rd

Iafallo John 275 Colton Ave Lackawanna, NY 14218

## SWIS S/B/L ADDRESS & LEGAL DESCRIPTION & CK DIGIT

45.003-1-1 046000 Address: 6937 W Hill Rd Town of: Mansfield Catt-LV Central School:

NYS Tax & Finance School District Code:

260 - Seasonal res Roll Sect. 1

60,000

100.00

Parcel Acreage: Account No. 0238

52.96

**Bank Code** 

**Estimated State Aid:** 

CNTY 21,300,484

TOWN 143,891

## PROPERTY TAXPAYER'S BILL OF RIGHTS

The Total Assessed Value of this property is:

The Uniform Percentage of Value used to establish assessments in your municipality was: The assessor estimates the Full Market Value of this property as of July 1, 2015 was:

60,000 If you feel your assessment is too high, you have the right to seek a reduction in the future. For further information, please talk to your assessor or go to www.cattco.org/real\_property. Please note that the period for filing complaints

on the above assessment has passed.

<b>Exemption</b>	<u>Value</u>	Tax Purpose	Full Value Estimate	<u>Exemption</u>	<u>Value</u>	Tax Purpose	Full Value Estimate

PROPERTY TAXES			% Change From	Taxable Assessed Value or Units	Rates per \$1000		
Taxing Purpose	<u>To</u>	tal Tax Levy	<u>Prior Year</u>		<u>or per Unit</u>	Tax Amount	
County Tax - 2017		54,596,538	2.2	60,000.00	12.855235	771.31	
Town Tax - 2017		609,801	10.4	60,000.00	5.099040	305.94	
L.v. Fire Protection T	OTAL	21,500	0.0	60,000.00	.696210	41.77	
If 65 or over, and this is your primary residence, you may be							
eligible for a Sr. Citizen exemption. You must apply by 3/1.							
For more information, ca	all your assessor a	t 716/307-3959					

Property description(s): 68 04 07

Penaity/Interest	Amount	<u> 1 otai Due</u>
0.00	1,119.02	1,119.02
11.19	1,119.02	1,130.21
22.38	1,119.02	1,141.40
	<b>0.00</b> 11.19	0.00         1,119.02           11.19         1,119.02

TOTAL TAXES DUE

\$1,119.02

Apply For Third Party Notification By: 11/01/2017

### CHECK BOX [ ] AND RETURN ENTIRE BILL FOR RECEIPT

Bill No. 000441 2017 TOWN & COUNTY TAXES 046000 RECEIVER'S STUB 45.003-1-1 Mansfield Town of: Pay By: 01/31/2017 **Bank Code** 0.00 1.119.02 1.119.02 School: Catt-LV Central 02/28/2017 11.19 1,119.02 1,130.21 Property Address: 6937 W Hill Rd TOTAL TAXES DUE 03/31/2017 22.38 1,119.02 1,141.40 \$1,119.02

Iafallo John 275 Colton Ave Lackawanna, NY 14218



\* For Fiscal Year 01/01/2017 to 12/31/2017

\* Warrant Date 01/01/2017

Bill No. Sequence No.

000442 403 1 of 1

Page No.

#### MAKE CHECKS PAYABLE TO:

Betty Jane Horning, Collector Town of Mansfield 7691 Toad Hollow Rd Little Valley, NY 14755 716-938-9360 716-257-9288

#### TO PAY IN PERSON

Monday 9:30AM-3:30PM Thursday 5PM-8PM Saturday 9AM-1PM At Mansfield Town Hall 7691 Toad Hollow Rd

## SWIS S/B/L ADDRESS & LEGAL DESCRIPTION & CK DIGIT

55.001-2-21 046000

Address: 6334 Hencoop Hollow Rd

Town of: Mansfield Ellicottville Cent School:

NYS Tax & Finance School District Code:

210 - 1 Family Res Roll Sect. 1 145.00 X 263.00

**Parcel Dimensions:** 

508,000

100.00

508,000

Account No. 0239

**Bank Code** 

**Estimated State Aid:** 

CNTY 21,300,484

TOWN 143,891

## PROPERTY TAXPAYER'S BILL OF RIGHTS

Illig Kathleen A

6334 Hencoop Rd PO Box 717

Ellicottville, NY 14731

The Total Assessed Value of this property is:

The Uniform Percentage of Value used to establish assessments in your municipality was: The assessor estimates the Full Market Value of this property as of July 1, 2015 was:

If you feel your assessment is too high, you have the right to seek a reduction in the future. For further information, please talk to your assessor or go to www.cattco.org/real\_property. Please note that the period for filing complaints

on the above assessment has passed.

Exemption	Value	Tax Purpose	Full Value Estimate	Exemption	Value	Tax Purpose	Full Value Estimate
Exchiption	v aruc	Tux Turpose	I dii value Estillate	Excliption	v aruc	Tax Turpose	Tull value Estillate

PROPERTY TAXES		% Change From	Taxable Assessed Value or Units	Rates per \$1000	
Taxing Purpose	Total Tax Levy	Prior Year		or per Unit	Tax Amount
County Tax - 2017	54,596,538	2.2	508,000.00	12.855235	6,530.46
Town Tax - 2017	609,801	10.4	508,000.00	5.099040	2,590.31
Evil Fire Protection TOT	TAL 24,291	0.0	508,000.00	.525293	266.85
If 65 or over, and this is you	ir primary residence, you may be				
eligible for a Sr. Citizen exe	emption. You must apply by 3/1.				
For more information, call y	our assessor at 716/307-3959				

Property description(s): 02 04 07

PENALTY SCHEDULE	renaity/interest	Amount	1 otai Due
Due By: 01/31/2017	0.00	9,387.62	9,387.62
02/28/2017	93.88	9,387.62	9,481.50
03/31/2017	187.75	9,387.62	9,575.37

TOTAL TAXES DUE

\$9,387.62

Apply For Third Party Notification By: 11/01/2017

#### CHECK BOX [ ] AND RETURN ENTIRE BILL FOR RECEIPT

Bill No. 000442 2017 TOWN & COUNTY TAXES 046000 RECEIVER'S STUB 55.001-2-21 Mansfield Town of: 9,387.62 Bank Code Pay By: 01/31/2017 0.00 9.387.62 School: Ellicottville Cent 02/28/2017 93.88 9,387.62 9,481.50 Property Address: TOTAL TAXES DUE 6334 Hencoop Hollow Rd 03/31/2017 187.75 9,387.62 9,575.37 \$9,387.62

Illig Kathleen A 6334 Hencoop Rd PO Box 717 Ellicottville, NY 14731



\* For Fiscal Year 01/01/2017 to 12/31/2017

\* Warrant Date 01/01/2017

Bill No. Sequence No. Page No.

000443 404 1 of 1

MAKE CHECKS PAYABLE TO:

Town of Mansfield

7691 Toad Hollow Rd

Little Valley, NY 14755

716-938-9360 716-257-9288

Betty Jane Horning, Collector

Ince Christopher

Fairport, NY 14450

Ince Anne F 42 Misty Pine Rd TO PAY IN PERSON

Monday 9:30AM-3:30PM Thursday 5PM-8PM Saturday 9AM-1PM At Mansfield Town Hall 7691 Toad Hollow Rd

Ellicottville Cent School: NYS Tax & Finance School District Code:

7590 Dublin Rd

55.001-1-17.6

Mansfield

SWIS S/B/L ADDRESS & LEGAL DESCRIPTION & CK DIGIT

Roll Sect. 1

210 - 1 Family Res Parcel Acreage: 4.95

235,000

100.00

235,000

Account No.

**Bank Code** 

046000

Address:

Town of:

**Estimated State Aid:** 

CNTY 21,300,484

TOWN 143,891

PROPERTY TAXPAYER'S BILL OF RIGHTS

The Total Assessed Value of this property is:

The Uniform Percentage of Value used to establish assessments in your municipality was:

The assessor estimates the Full Market Value of this property as of July 1, 2015 was:

If you feel your assessment is too high, you have the right to seek a reduction in the future. For further information, please talk to your assessor or go to www.cattco.org/real\_property. Please note that the period for filing complaints on the above assessment has passed.

For more information, call your assessor at 716/307-3959

Value Tax Purpose Full Value Estimate Value Exemption Exemption Tax Purpose Full Value Estimate

PROPERTY TAXES <u>Taxing Purpose</u>	Total Tax Levy	% Change From <u>Prior Year</u>	<b>Taxable Assessed Value or Units</b>	Rates per \$1000 or per Unit	Tax Amount	
County Tax - 2017	54,596,538	2.2	235,000.00	12.855235	3,020.98	
Town Tax - 2017	609,801	10.4	235,000.00	5.099040	1,198.27	
L.v. Fire Protection TOTAL	21,500	0.0	235,000.00	.696210	163.61	
If 65 or over, and this is your pri	mary residence, you may be					
eligible for a Sr. Citizen exemption. You must apply by 3/1.						

Property description(s): 17 04 07

Penalty/Interest	<u>Amount</u>	Total Due
0.00	4,382.86	4,382.86
43.83	4,382.86	4,426.69
87.66	4,382.86	4,470.52
	<b>0.00</b> 43.83	0.00     4,382.86       43.83     4,382.86

TOTAL TAXES DUE

\$4,382.86

Apply For Third Party Notification By: 11/01/2017

### CHECK BOX [ ] AND RETURN ENTIRE BILL FOR RECEIPT

Bill No. 000443 2017 TOWN & COUNTY TAXES 046000 55.001-1-17.6 RECEIVER'S STUB Mansfield Town of: Pay By: 01/31/2017 **Bank Code** 0.00 4.382.86 4.382.86 School: Ellicottville Cent 02/28/2017 43.83 4,382.86 4,426.69 Property Address: 7590 Dublin Rd TOTAL TAXES DUE 03/31/2017 87.66 4,382.86 4,470.52 \$4,382.86

Ince Christopher Ince Anne F 42 Misty Pine Rd Fairport, NY 14450



\* For Fiscal Year 01/01/2017 to 12/31/2017

\* Warrant Date 01/01/2017

Bill No. Sequence No. Page No.

000444 405

1 of 1

#### MAKE CHECKS PAYABLE TO:

Betty Jane Horning, Collector Town of Mansfield 7691 Toad Hollow Rd Little Valley, NY 14755 716-938-9360 716-257-9288

#### TO PAY IN PERSON

Monday 9:30AM-3:30PM Thursday 5PM-8PM Saturday 9AM-1PM At Mansfield Town Hall 7691 Toad Hollow Rd

## SWIS S/B/L ADDRESS & LEGAL DESCRIPTION & CK DIGIT

45.018-1-11.1 046000

Address: 6737 Toad Hollow Rd

Town of: Mansfield Catt-LV Central School:

NYS Tax & Finance School District Code:

12,900

100.00

12,900

312 - Vac w/imprv Roll Sect. 1

2.34

Parcel Acreage: Account No.

**Estimated State Aid:** 

**Bank Code** 

CNTY 21,300,484

TOWN 143,891

8491 N Main St Angola, NY 14006

Inglut Andrew J

PROPERTY TAXPAYER'S BILL OF RIGHTS

The Total Assessed Value of this property is:

The Uniform Percentage of Value used to establish assessments in your municipality was:

The assessor estimates the Full Market Value of this property as of July 1, 2015 was:

If you feel your assessment is too high, you have the right to seek a reduction in the future. For further information, please talk to your assessor or go to www.cattco.org/real\_property. Please note that the period for filing complaints on the above assessment has passed.

Value Tax Purpose Full Value Estimate Value Exemption Exemption Tax Purpose Full Value Estimate

PROPERTY TAXES			% Change From	Taxable Assessed Value or Units	Rates per \$1000	
Taxing Purpose		Total Tax Levy	Prior Year	14.14.70 125505504 V 4.140 02 C 12.145	or per Unit	Tax Amount
County Tax - 2017		54,596,538	2.2	12,900.00	12.855235	165.83
Town Tax - 2017		609,801	10.4	12,900.00	5.099040	65.78
L.v. Fire Protection	TOTAL	21,500	0.0	12,900.00	.696210	8.98
If 65 or over, and this is your primary residence, you may be						
eligible for a Sr. Citizen exemption. You must apply by 3/1.						
For more information, ca	all your assesso	r at 716/307-3959				

Property description(s): 59/60 04 07 Indian Village Sub Div

40.59
43.00
45.40
4

TOTAL TAXES DUE

\$240.59

Apply For Third Party Notification By: 11/01/2017

### CHECK BOX [ ] AND RETURN ENTIRE BILL FOR RECEIPT

Bill No. 000444 2017 TOWN & COUNTY TAXES 046000 45.018-1-11.1 RECEIVER'S STUB Mansfield Town of: Pay By: 01/31/2017 **Bank Code** 0.00 240.59 240.59 School: Catt-LV Central 02/28/2017 2.41 240.59 243.00 Property Address: 6737 Toad Hollow Rd TOTAL TAXES DUE 03/31/2017 4.81 240.59 245.40 \$240.59

Inglut Andrew J 8491 N Main St Angola, NY 14006



\* For Fiscal Year 01/01/2017 to 12/31/2017

\* Warrant Date 01/01/2017

Bill No. Sequence No.

000446

Page No.

406 1 of 1

## MAKE CHECKS PAYABLE TO:

Betty Jane Horning, Collector Town of Mansfield 7691 Toad Hollow Rd Little Valley, NY 14755 716-938-9360 716-257-9288

#### TO PAY IN PERSON

Monday 9:30AM-3:30PM Thursday 5PM-8PM Saturday 9AM-1PM At Mansfield Town Hall 7691 Toad Hollow Rd

SWIS S/B/L ADDRESS & LEGAL DESCRIPTION & CK DIGIT

45.018-1-42 046000 Address: Toad Hollow Rd

Town of: Mansfield Catt-LV Central School:

NYS Tax & Finance School District Code:

10,400

100.00

10,400

314 - Rural vac<10 Roll Sect. 1

5.31

Parcel Acreage: Account No.

**Bank Code** 

**Estimated State Aid:** 

CNTY 21,300,484

TOWN 143,891

PROPERTY TAXPAYER'S BILL OF RIGHTS

The Total Assessed Value of this property is:

Javorski Matthew

4543 Camp Rd Unit 124

Hamburg, NY 14075

Javorski Theres

The Uniform Percentage of Value used to establish assessments in your municipality was: The assessor estimates the Full Market Value of this property as of July 1, 2015 was:

If you feel your assessment is too high, you have the right to seek a reduction in the future. For further information, please talk to your assessor or go to www.cattco.org/real\_property. Please note that the period for filing complaints on the above assessment has passed.

Value Tax Purpose Full Value Estimate Value Exemption Exemption Tax Purpose Full Value Estimate

PROPERTY TAXES	 		% Change From	Taxable Assessed Value or Units	Rates per \$1000	
Taxing Purpose		Total Tax Levy	Prior Year	Tunusci i zisesseu Vuitue or einius	or per Unit	Tax Amount
County Tax - 2017		54,596,538	2.2	10,400.00	12.855235	133.69
Town Tax - 2017		609,801	10.4	10,400.00	5.099040	53.03
L.v. Fire Protection	TOTAL	21,500	0.0	10,400.00	.696210	7.24
If 65 or over, and this	is your prima	ry residence, you may be				
eligible for a Sr. Citize	en exemption	You must apply by 3/1.				

Property description(s): 59 04 07 Indian Village Sub Div

For more information, call your assessor at 716/307-3959

PENALT	Y SCHEDULE	Penalty/Interest	Amount	Total Due
Due By:	01/31/2017	0.00	193.96	193.96
	02/28/2017	1.94	193.96	195.90
	03/31/2017	3.88	193.96	197.84

TOTAL TAXES DUE

\$193.96

Apply For Third Party Notification By: 11/01/2017

### CHECK BOX [ ] AND RETURN ENTIRE BILL FOR RECEIPT

Bill No. 000446 2017 TOWN & COUNTY TAXES 046000 RECEIVER'S STUB 45.018-1-42 Mansfield Town of: **Bank Code** Pay By: 01/31/2017 0.00 193.96 193.96 School: Catt-LV Central 02/28/2017 1.94 193.96 195.90 Property Address: Toad Hollow Rd TOTAL TAXES DUE 193.96 197.84 03/31/2017 3.88 \$193.96

Javorski Matthew Javorski Theres 4543 Camp Rd Unit 124 Hamburg, NY 14075



\* For Fiscal Year 01/01/2017 to 12/31/2017

\* Warrant Date 01/01/2017

Bill No. Sequence No.

000448 407

Page No. 1 of 1

## MAKE CHECKS PAYABLE TO:

Betty Jane Horning, Collector Town of Mansfield 7691 Toad Hollow Rd Little Valley, NY 14755 716-938-9360 716-257-9288

#### **TO PAY IN PERSON**

Monday 9:30AM-3:30PM Thursday 5PM-8PM Saturday 9AM-1PM At Mansfield Town Hall 7691 Toad Hollow Rd

# SWIS S/B/L ADDRESS & LEGAL DESCRIPTION & CK DIGIT

04600045.003-1-16.2Address:6692 Sodum RdTown of:MansfieldSchool:Catt-LV Central

NYS Tax & Finance School District Code:

89,800

100.00

89,800

210 - 1 Family Res Roll Sect. 1

4.80

Parcel Acreage: Account No. 0558

Account No. 033

**Bank Code** 

**Estimated State Aid:** 

CNTY 21,300,484

TOWN 143,891

PROPERTY TAXPAYER'S BILL OF RIGHTS

JKLMN, LLC

3754 Dayton Rd Madison, OH 44057

The Total Assessed Value of this property is:

The **Uniform Percentage of Value** used to establish assessments in your municipality was:

The assessor estimates the **Full Market Value** of this property **as of July 1, 2015 was:** 

If you feel your assessment is too high, you have the right to seek a reduction in the future. For further information, please talk to your assessor or go to www.cattco.org/real\_property. Please note that the period for filing complaints

on the above assessment has passed.

For more information, call your assessor at 716/307-3959

**Exemption** Value Tax Purpose Full Value Estimate **Exemption** Value Tax Purpose Full Value Estimate

PROPERTY TAXES			% Change From	Taxable Assessed Value or Units	Rates per \$1000	
Taxing Purpose		Total Tax Levy	Prior Year	Tunus Tabbesseu Vuide 62 Cinus	or per Unit	Tax Amount
County Tax - 2017		54,596,538	2.2	89,800.00	12.855235	1,154.40
Town Tax - 2017		609,801	10.4	89,800.00	5.099040	457.89
L.v. Fire Protection	TOTAL	21,500	0.0	89,800.00	.696210	62.52
If 65 or over, and this i	is your prima	ry residence, you may be				
eligible for a Sr. Citizer	n exemption.	You must apply by 3/1.				

Property description(s): 51 04 07

PENALTY SCHEDULE	Penalty/Interest	<b>Amount</b>	<b>Total Due</b>
Due By: 01/31/2017	0.00	1,674.81	1,674.81
02/28/2017	16.75	1,674.81	1,691.56
03/31/2017	33.50	1,674.81	1,708.31

TOTAL TAXES DUE

\$1,674.81

Apply For Third Party Notification By: 11/01/2017

Taxes paid by \_\_\_\_\_CA CH

#### CHECK BOX [ ] AND RETURN ENTIRE BILL FOR RECEIPT

Bill No. 000448 2017 TOWN & COUNTY TAXES 046000 45.003-1-16.2 RECEIVER'S STUB Mansfield Town of: Pay By: 01/31/2017 **Bank Code** 0.00 1.674.81 1.674.81 School: Catt-LV Central 02/28/2017 16.75 1,674.81 1,691.56 Property Address: 6692 Sodum Rd TOTAL TAXES DUE 03/31/2017 1,674.81 1,708.31 33.50 \$1,674.81

JKLMN, LLC 3754 Dayton Rd Madison, OH 44057



\* For Fiscal Year 01/01/2017 to 12/31/2017

\* Warrant Date 01/01/2017

Bill No. Sequence No.

000449 408

Page No.

1 of 1

### MAKE CHECKS PAYABLE TO:

Betty Jane Horning, Collector Town of Mansfield 7691 Toad Hollow Rd Little Valley, NY 14755 716-938-9360 716-257-9288

#### TO PAY IN PERSON

Monday 9:30AM-3:30PM Thursday 5PM-8PM Saturday 9AM-1PM At Mansfield Town Hall 7691 Toad Hollow Rd

Johnson Donna 6992 Toad Hollow Rd Little Valley, NY 14755

## SWIS S/B/L ADDRESS & LEGAL DESCRIPTION & CK DIGIT

45.003-1-6.1 046000

Address: 6992 Toad Hollow Rd

Town of: Mansfield Catt-LV Central School:

NYS Tax & Finance School District Code:

270 - Mfg housing Roll Sect. 1

2.44

Parcel Acreage:

Account No.

**Bank Code** 

CNTY 21,300,484 **Estimated State Aid:** 

19,500

TOWN 143,891

PROPERTY TAXPAYER'S BILL OF RIGHTS

The Total Assessed Value of this property is:

For more information, call your assessor at 716/307-3959

The Uniform Percentage of Value used to establish assessments in your municipality was: 100.00 The assessor estimates the Full Market Value of this property as of July 1, 2015 was: 19,500

If you feel your assessment is too high, you have the right to seek a reduction in the future. For further information, please talk to your assessor or go to www.cattco.org/real\_property. Please note that the period for filing complaints on the above assessment has passed.

Value Tax Purpose Full Value Estimate Value Exemption Exemption Tax Purpose Full Value Estimate

PROPERTY TAXES			% Change From	Taxable Assessed Value or Units	Rates per \$1000	
Taxing Purpose		Total Tax Levy	Prior Year		or per Unit	Tax Amount
County Tax - 2017		54,596,538	2.2	19,500.00	12.855235	250.68
Town Tax - 2017		609,801	10.4	19,500.00	5.099040	99.43
Fire	TOTAL	55,000	1.0	19,500.00	1.249200	24.36
If 65 or over, and this is	your primary	residence, you may be				
eligible for a Sr. Citizen	exemption.	You must apply by 3/1.				

Property description(s): 53 04 07

renaity/interest	Amount	1 otal Due
0.00	374.47	374.47
3.74	374.47	378.21
7.49	374.47	381.96
	<b>0.00</b> 3.74	0.00     374.47       3.74     374.47

TOTAL TAXES DUE

\$374.47

Apply For Third Party Notification By: 11/01/2017

## CHECK BOX [ ] AND RETURN ENTIRE BILL FOR RECEIPT

Bill No. 000449 2017 TOWN & COUNTY TAXES 046000 45.003-1-6.1 RECEIVER'S STUB Mansfield Town of: Pay By: 01/31/2017 **Bank Code** 0.00 374.47 374.47 School: Catt-LV Central 02/28/2017 3.74 374.47 378.21 Property Address: 6992 Toad Hollow Rd TOTAL TAXES DUE 03/31/2017 7.49 374.47 381.96 \$374.47

Johnson Donna 6992 Toad Hollow Rd Little Valley, NY 14755



\* For Fiscal Year 01/01/2017 to 12/31/2017

\* Warrant Date 01/01/2017

Bill No. Sequence No.

000450 409

Page No.

1 of 1

#### MAKE CHECKS PAYABLE TO:

Betty Jane Horning, Collector Town of Mansfield 7691 Toad Hollow Rd Little Valley, NY 14755 716-938-9360 716-257-9288

#### TO PAY IN PERSON

Monday 9:30AM-3:30PM Thursday 5PM-8PM Saturday 9AM-1PM At Mansfield Town Hall 7691 Toad Hollow Rd

Johnson Kenneth Johnson Challis A 7652 Ellicottville-Maples Rd Little Valley, NY 14755

## SWIS S/B/L ADDRESS & LEGAL DESCRIPTION & CK DIGIT

37.003-1-50.2 046000

Address: 7652 Ellicottville-Maples Rd

Town of: Mansfield Ellicottville Cent School:

NYS Tax & Finance School District Code:

85,400

100.00

85,400

210 - 1 Family Res Roll Sect. 1 **Parcel Dimensions:** 205.00 X 183.00

Account No.

**Bank Code** 

**Estimated State Aid:** 

CNTY 21,300,484

TOWN 143,891

PROPERTY TAXPAYER'S BILL OF RIGHTS

The Total Assessed Value of this property is:

For more information, call your assessor at 716/307-3959

The Uniform Percentage of Value used to establish assessments in your municipality was: The assessor estimates the Full Market Value of this property as of July 1, 2015 was:

If you feel your assessment is too high, you have the right to seek a reduction in the future. For further information, please talk to your assessor or go to www.cattco.org/real\_property. Please note that the period for filing complaints on the above assessment has passed.

Value Tax Purpose Full Value Estimate Value Exemption Exemption Tax Purpose Full Value Estimate

PROPERTY TAX Taxing Purpose	<u>ES</u>	Total Tax Levy	% Change From <u>Prior Year</u>	Taxable Assessed Value or Units	Rates per \$1000 or per Unit	Tax Amount
County Tax - 2017		54,596,538	2.2	85,400.00	12.855235	1,097.84
Town Tax - 2017		609,801	10.4	85,400.00	5.099040	435.46
Fire	TOTAL	55,000	1.0	85,400.00	1.249200	106.68
If 65 or over, and th	nis is your prima	ry residence, you may be				
eligible for a Sr. Cit	tizen exemption	You must apply by 3/1				

Property description(s): 23 04 07

Penalty/Interest	<u>Amount</u>	Total Due
0.00	1,639.98	1,639.98
16.40	1,639.98	1,656.38
32.80	1,639.98	1,672.78
	<b>0.00</b> 16.40	0.00     1,639.98       16.40     1,639.98

TOTAL TAXES DUE

\$1,639.98

Apply For Third Party Notification By: 11/01/2017

### CHECK BOX [ ] AND RETURN ENTIRE BILL FOR RECEIPT

Bill No. 000450 2017 TOWN & COUNTY TAXES 046000 37.003-1-50.2 RECEIVER'S STUB Mansfield Town of: Pay By: 01/31/2017 **Bank Code** 0.00 1,639,98 1,639,98 School: Ellicottville Cent 02/28/2017 16.40 1,639.98 1,656.38 Property Address: TOTAL TAXES DUE 7652 Ellicottville-Maples Rd 32.80 1,639.98 1,672.78 03/31/2017 \$1,639.98

Johnson Kenneth Johnson Challis A 7652 Ellicottville-Maples Rd Little Valley, NY 14755



\* For Fiscal Year 01/01/2017 to 12/31/2017

\* Warrant Date 01/01/2017

Bill No. Sequence No.

000451 410

Page No. 1 of 1

#### MAKE CHECKS PAYABLE TO:

Betty Jane Horning, Collector Town of Mansfield 7691 Toad Hollow Rd Little Valley, NY 14755 716-938-9360 716-257-9288

#### TO PAY IN PERSON

Monday 9:30AM-3:30PM Thursday 5PM-8PM Saturday 9AM-1PM At Mansfield Town Hall 7691 Toad Hollow Rd

Johnson Larry A Johnson Phyllis 7689 Ellicottville-Maples Little Valley, NY 14755-9720

## SWIS S/B/L ADDRESS & LEGAL DESCRIPTION & CK DIGIT

37.003-1-57 046000

Address: 7689 Ellicottville-Maples Rd

Town of: Mansfield Ellicottville Cent School:

NYS Tax & Finance School District Code:

95,000

95,000

210 - 1 Family Res Roll Sect. 1 **Parcel Dimensions:** 198.00 X 140.00

Account No.

**Bank Code** 

**Estimated State Aid:** 

CNTY 21,300,484

TOWN 143,891

PROPERTY TAXPAYER'S BILL OF RIGHTS

The Total Assessed Value of this property is:

For more information, call your assessor at 716/307-3959

The Uniform Percentage of Value used to establish assessments in your municipality was: 100.00 The assessor estimates the Full Market Value of this property as of July 1, 2015 was:

If you feel your assessment is too high, you have the right to seek a reduction in the future. For further information, please talk to your assessor or go to www.cattco.org/real\_property. Please note that the period for filing complaints on the above assessment has passed.

Value Tax Purpose Full Value Estimate Value Exemption Exemption Tax Purpose Full Value Estimate

PROPERTY TAXE	<u>S</u>		% Change From	Taxable Assessed Value or Units	Rates per \$1000	
Taxing Purpose		Total Tax Levy	Prior Year		or per Unit	Tax Amount
County Tax - 2017		54,596,538	2.2	95,000.00	12.855235	1,221.25
Town Tax - 2017		609,801	10.4	95,000.00	5.099040	484.41
Fire	TOTAL	55,000	1.0	95,000.00	1.249200	118.67
If 65 or over, and this	s is your prima	ry residence, you may be				
eligible for a Sr. Citiz	zen exemption.	You must apply by 3/1.				

Property description(s): 23 04 07

PENALTY SCHEDULE	Penaity/Interest	<u>Amount</u>	Total Due
Due By: 01/31/2017	0.00	1,824.33	1,824.33
02/28/2017	18.24	1,824.33	1,842.57
03/31/2017	36.49	1,824.33	1,860.82

TOTAL TAXES DUE

\$1,824.33

Apply For Third Party Notification By: 11/01/2017

### CHECK BOX [ ] AND RETURN ENTIRE BILL FOR RECEIPT

Bill No. 000451 2017 TOWN & COUNTY TAXES 046000 RECEIVER'S STUB 37.003-1-57 Mansfield Town of: Pay By: 01/31/2017 **Bank Code** 0.00 1.824.33 1.824.33 School: Ellicottville Cent 02/28/2017 18.24 1,824.33 1,842.57 Property Address: 7689 Ellicottville-Maples Rd TOTAL TAXES DUE 03/31/2017 36.49 1,824.33 1,860.82 \$1,824.33

Johnson Larry A Johnson Phyllis 7689 Ellicottville-Maples Little Valley, NY 14755-9720



\* For Fiscal Year 01/01/2017 to 12/31/2017

\* Warrant Date 01/01/2017

Bill No. Sequence No.

000452 411

Page No. 1 of 1

#### MAKE CHECKS PAYABLE TO:

Betty Jane Horning, Collector Town of Mansfield 7691 Toad Hollow Rd Little Valley, NY 14755 716-938-9360 716-257-9288

#### TO PAY IN PERSON

Monday 9:30AM-3:30PM Thursday 5PM-8PM Saturday 9AM-1PM At Mansfield Town Hall 7691 Toad Hollow Rd

Catt-LV Central School:

NYS Tax & Finance School District Code:

14.000

100.00

14.000

Hart Rd (Off)

54.001-2-8

Mansfield

323 - Vacant rural Roll Sect. 1

SWIS S/B/L ADDRESS & LEGAL DESCRIPTION & CK DIGIT

Parcel Acreage: 14.01 Account No.

**Estimated State Aid:** 

**Bank Code** 

046000

Address:

Town of:

CNTY 21,300,484

TOWN 143,891

PROPERTY TAXPAYER'S BILL OF RIGHTS

Johnson Larry A

Johnson Phyllis 7689 Maples Rd

Little Valley, NY 14755

The Total Assessed Value of this property is:

The Uniform Percentage of Value used to establish assessments in your municipality was:

The assessor estimates the Full Market Value of this property as of July 1, 2015 was:

If you feel your assessment is too high, you have the right to seek a reduction in the future. For further information, please talk to your assessor or go to www.cattco.org/real\_property. Please note that the period for filing complaints on the above assessment has passed.

Value Tax Purpose Full Value Estimate Value Exemption Exemption Tax Purpose Full Value Estimate

PROPERTY TAXES Taxing Purpose		Total Tax Levy	% Change From <u>Prior Year</u>	Taxable Assessed Value or Units	Rates per \$1000 or per Unit	Tax Amount
County Tax - 2017		54,596,538	2.2	14,000.00	12.855235	179.97
Town Tax - 2017		609,801	10.4	14,000.00	5.099040	71.39
L.v. Fire Protection	TOTAL	21,500	0.0	14,000.00	.696210	9.75
If 65 or over, and this i	is your prima	ry residence, you may be				
eligible for a Sr. Citizer	n exemption.	You must apply by 3/1.				

Property description(s): 58 04 07 Lot 8 High Meadows

For more information, call your assessor at 716/307-3959

Penalty/Interest	<u>Amount</u>	Total Due
0.00	261.11	261.11
2.61	261.11	263.72
5.22	261.11	266.33
	<b>0.00</b> 2.61	0.00         261.11           2.61         261.11

TOTAL TAXES DUE

\$261.11

Apply For Third Party Notification By: 11/01/2017

### CHECK BOX [ ] AND RETURN ENTIRE BILL FOR RECEIPT

Bill No. 000452 2017 TOWN & COUNTY TAXES 046000 RECEIVER'S STUB 54.001-2-8 Mansfield Town of: Pay By: 01/31/2017 **Bank Code** 0.00 261.11 261.11 School: Catt-LV Central 02/28/2017 2.61 261.11 263.72 Property Address: Hart Rd (Off) TOTAL TAXES DUE 03/31/2017 261.11 266.33 5.22 \$261.11

Johnson Larry A Johnson Phyllis 7689 Maples Rd Little Valley, NY 14755



\* For Fiscal Year 01/01/2017 to 12/31/2017

MAKE CHECKS PAYABLE TO:

\* Warrant Date 01/01/2017

Bill No. Sequence No.

000453 412

Page No. 412

TO PAY IN PERSON

Betty Jane Horning, Collector Town of Mansfield 7691 Toad Hollow Rd Little Valley, NY 14755

716-938-9360 716-257-9288

Monday 9:30AM-3:30PM Thursday 5PM-8PM Saturday 9AM-1PM At Mansfield Town Hall 7691 Toad Hollow Rd

Johnston Kevin W Johnston Kathleen 130 Sausalito Dr E. Amherst, NY 14051 SWIS S/B/L ADDRESS & LEGAL DESCRIPTION & CK DIGIT

**046000 54.002-1-24.10 Address:** 6198 Dublin Hills Rd

Town of: Mansfield School: Catt-LV Central

**NYS Tax & Finance School District Code:** 

210 - 1 Family Res Roll Sect. 1

Parcel Acreage: 5.59 Account No. 1052

Bank Code

**Estimated State Aid:** CNTY 21,300,484

272,500

100.00

272,500

TOWN 143,891

PROPERTY TAXPAYER'S BILL OF RIGHTS

The Total Assessed Value of this property is:

For more information, call your assessor at 716/307-3959

The **Uniform Percentage of Value** used to establish assessments in your municipality was:

The assessor estimates the **Full Market Value** of this property **as of July 1, 2015 was:** 

If you feel your assessment is too high, you have the right to seek a reduction in the future. For further information, please talk to your assessor or go to www.cattco.org/real\_property. Please note that the period for filing complaints on the above assessment has passed.

Exemption Value Tax Purpose Full Value Estimate Exemption Value Tax Purpose Full Value Estimate

PROPERTY TAXES <u>Taxing Purpose</u>	Total Tax Levy	% Change From <u>Prior Year</u>	Taxable Assessed Value or Units	Rates per \$1000 or per Unit	Tax Amount
County Tax - 2017	54,596,538	2.2	272,500.00	12.855235	3,503.05
Town Tax - 2017	609,801	10.4	272,500.00	5.099040	1,389.49
L.v. Fire Protection TOTAL	21,500	0.0	272,500.00	.696210	189.72
If 65 or over, and this is your prima	ry residence, you may be				
eligible for a Sr. Citizen exemption.	You must apply by 3/1.				

Property description(s): 25 04 07

Penaity/Interest	<u>Amount</u>	<u> 1 otal Due</u>
0.00	5,082.26	5,082.26
50.82	5,082.26	5,133.08
101.65	5,082.26	5,183.91
	<b>0.00</b> 50.82	0.00         5,082.26           50.82         5,082.26

TOTAL TAXES DUE

\$5,082.26

Apply For Third Party Notification By: 11/01/2017

Taxes paid by \_\_\_\_\_CA CH

#### CHECK BOX [ ] AND RETURN ENTIRE BILL FOR RECEIPT

Bill No. 000453 2017 TOWN & COUNTY TAXES 046000 54.002-1-24.10 RECEIVER'S STUB Mansfield Town of: Pay By: 01/31/2017 **Bank Code** 0.00 5.082.26 5.082.26 School: Catt-LV Central 02/28/2017 50.82 5,082.26 5,133.08 Property Address: 6198 Dublin Hills Rd TOTAL TAXES DUE 03/31/2017 101.65 5,082.26 5,183.91 \$5,082.26

Johnston Kevin W Johnston Kathleen 130 Sausalito Dr E. Amherst, NY 14051



\* For Fiscal Year 01/01/2017 to 12/31/2017

\* Warrant Date 01/01/2017

Bill No. Sequence No.

000454 413

Page No. 1 of 1

#### MAKE CHECKS PAYABLE TO:

Betty Jane Horning, Collector Town of Mansfield 7691 Toad Hollow Rd Little Valley, NY 14755 716-938-9360 716-257-9288

#### TO PAY IN PERSON

Monday 9:30AM-3:30PM Thursday 5PM-8PM Saturday 9AM-1PM At Mansfield Town Hall 7691 Toad Hollow Rd

SWIS S/B/L ADDRESS & LEGAL DESCRIPTION & CK DIGIT

55.001-1-15.2 046000 Address: Dublin Rd Town of: Mansfield Ellicottville Cent School:

NYS Tax & Finance School District Code:

311 - Res vac land Roll Sect. 1 13.00

Parcel Acreage: Account No.

**Bank Code** 

CNTY 21,300,484 **Estimated State Aid:** 

TOWN 143,891

## PROPERTY TAXPAYER'S BILL OF RIGHTS

Jordan Michael

129 Shire Dr N

East Amherst, NY 14051

The Total Assessed Value of this property is:

38,000 The Uniform Percentage of Value used to establish assessments in your municipality was: 100.00 The assessor estimates the Full Market Value of this property as of July 1, 2015 was: 38,000

If you feel your assessment is too high, you have the right to seek a reduction in the future. For further information, please talk to your assessor or go to www.cattco.org/real\_property. Please note that the period for filing complaints

on the above assessment has passed.

Value Tax Purpose Full Value Estimate Value Exemption Exemption Tax Purpose Full Value Estimate

PROPERTY TAXES  Taxing Purpose	Total Tax Levy	% Change From Prior Year	Taxable Assessed Value or Units	Rates per \$1000 or per Unit	Tax Amount
County Tax - 2017	54,596,538	2.2	38,000.00	12.855235	488.50
Town Tax - 2017	609,801	10.4	38,000.00	5.099040	193.76
L.v. Fire Protection TO	TAL 21,500	0.0	38,000.00	.696210	26.46
If 65 or over, and this is yo	our primary residence, you may be				
eligible for a Sr. Citizen exemption. You must apply by 3/1.					
For more information, call	your assessor at 716/307-3959				

Property description(s): 17 04 07

Penalty/Interest	<u>Amount</u>	<u> 1 otal Due</u>
0.00	708.72	708.72
7.09	708.72	715.81
14.17	708.72	722.89
	<b>0.00</b> 7.09	0.00         708.72           7.09         708.72

TOTAL TAXES DUE

\$708.72

Apply For Third Party Notification By: 11/01/2017

### CHECK BOX [ ] AND RETURN ENTIRE BILL FOR RECEIPT

Bill No. 000454 2017 TOWN & COUNTY TAXES 046000 55.001-1-15.2 RECEIVER'S STUB Mansfield Town of: 708.72 Bank Code Pay By: 01/31/2017 0.00 708.72 School: Ellicottville Cent 02/28/2017 7.09 708.72 715.81 Property Address: Dublin Rd TOTAL TAXES DUE 03/31/2017 708.72 722.89 14.17 \$708.72

Jordan Michael 129 Shire Dr N East Amherst, NY 14051



\* For Fiscal Year 01/01/2017 to 12/31/2017

\* Warrant Date 01/01/2017

Bill No. Sequence No.

000456 414

Page No.

1 of 1

#### MAKE CHECKS PAYABLE TO:

Betty Jane Horning, Collector Town of Mansfield 7691 Toad Hollow Rd Little Valley, NY 14755 716-938-9360 716-257-9288

#### TO PAY IN PERSON

Monday 9:30AM-3:30PM Thursday 5PM-8PM Saturday 9AM-1PM At Mansfield Town Hall 7691 Toad Hollow Rd

SWIS S/B/L ADDRESS & LEGAL DESCRIPTION & CK DIGIT

46.001-1-22.1 046000

Address: Ellicottville-Maples Rd

Town of: Mansfield Ellicottville Cent School:

NYS Tax & Finance School District Code:

27,000

100.00

27,000

323 - Vacant rural Roll Sect. 1

21.25

Parcel Acreage:

Account No. 0112

**Bank Code** 

CNTY 21,300,484 **Estimated State Aid:** 

TOWN 143,891

PROPERTY TAXPAYER'S BILL OF RIGHTS

Karamanski Henry

Karamanski Marie 5584 Hidden Lake Dr

Lockport, NY 14094

The Total Assessed Value of this property is:

The Uniform Percentage of Value used to establish assessments in your municipality was:

The assessor estimates the Full Market Value of this property as of July 1, 2015 was:

If you feel your assessment is too high, you have the right to seek a reduction in the future. For further information, please talk to your assessor or go to www.cattco.org/real\_property. Please note that the period for filing complaints on the above assessment has passed.

For more information, call your assessor at 716/307-3959

Value Tax Purpose Full Value Estimate Value Exemption Exemption Tax Purpose Full Value Estimate

PROPERTY TAXES	<u>S</u>		% Change From	Taxable Assessed Value or Units	Rates per \$1000		
Taxing Purpose		Total Tax Levy	Prior Year	Tunus Tabbesseu Vuide 62 Cinus	or per Unit	Tax Amount	
County Tax - 2017		54,596,538	2.2	27,000.00	12.855235	347.09	
Town Tax - 2017		609,801	10.4	27,000.00	5.099040	137.67	
Fire	TOTAL	55,000	1.0	27,000.00	1.249200	33.73	
If 65 or over, and this is your primary residence, you may be							
eligible for a Sr. Citizen exemption. You must apply by 3/1.							

Property description(s): 13/21 04 07

PENALTY SCHEDULE	Penaity/Interest	<u>Amount</u>	Total Due
Due By: 01/31/2017	0.00	518.49	518.49
02/28/2017	5.18	518.49	523.67
03/31/2017	10.37	518.49	528.86

TOTAL TAXES DUE

\$518.49

Apply For Third Party Notification By: 11/01/2017

### CHECK BOX [ ] AND RETURN ENTIRE BILL FOR RECEIPT

Bill No. 000456 2017 TOWN & COUNTY TAXES 046000 46.001-1-22.1 RECEIVER'S STUB Mansfield Town of: Pay By: 01/31/2017 **Bank Code** 0.00 518.49 518.49 School: Ellicottville Cent 02/28/2017 5.18 518.49 523.67 Property Address: Ellicottville-Maples Rd TOTAL TAXES DUE 03/31/2017 10.37 518.49 528.86 \$518.49

Karamanski Henry Karamanski Marie 5584 Hidden Lake Dr Lockport, NY 14094



\* For Fiscal Year 01/01/2017 to 12/31/2017

\* Warrant Date 01/01/2017

Bill No. Sequence No.

000458 415

Page No. 1 of 1

#### MAKE CHECKS PAYABLE TO:

Betty Jane Horning, Collector Town of Mansfield 7691 Toad Hollow Rd Little Valley, NY 14755 716-938-9360 716-257-9288

#### TO PAY IN PERSON

Monday 9:30AM-3:30PM Thursday 5PM-8PM Saturday 9AM-1PM At Mansfield Town Hall 7691 Toad Hollow Rd

36.004-1-4.2 046000

SWIS S/B/L ADDRESS & LEGAL DESCRIPTION & CK DIGIT

Address: Toad Hollow Rd Town of: Mansfield Catt-LV Central School:

NYS Tax & Finance School District Code:

38,500

323 - Vacant rural Roll Sect. 1 83.35

Parcel Acreage: Account No. 1002

**Estimated State Aid:** 

**Bank Code** 

CNTY 21,300,484

TOWN 143,891

## PROPERTY TAXPAYER'S BILL OF RIGHTS

Keis Robert C Sr

7621 California Hill Rd Little Valley, NY 14755

The Total Assessed Value of this property is:

For more information, call your assessor at 716/307-3959

The Uniform Percentage of Value used to establish assessments in your municipality was:

100.00 The assessor estimates the Full Market Value of this property as of July 1, 2015 was: 38,500

If you feel your assessment is too high, you have the right to seek a reduction in the future. For further information, please talk to your assessor or go to www.cattco.org/real\_property. Please note that the period for filing complaints on the above assessment has passed.

Value Tax Purpose Full Value Estimate Value Exemption Exemption Tax Purpose Full Value Estimate

PROPERTY TAX Taxing Purpose	<u>KES</u>	Total Tax Levy	% Change From <u>Prior Year</u>	Taxable Assessed Value or Units	Rates per \$1000 or per Unit	Tax Amount		
County Tax - 2017	7	54,596,538	2.2	38,500.00	12.855235	494.93		
Town Tax - 2017		609,801	10.4	38,500.00	5.099040	196.31		
Fire	TOTAL	55,000	1.0	38,500.00	1.249200	48.09		
If 65 or over, and this is your primary residence, you may be								
eligible for a Sr. Citizen exemption. You must apply by 3/1.								

Property description(s): 39/47 04 07

PENALTY SCHEDULE	Penalty/Interest	<u>Amount</u>	<u>Total Due</u>
Due By: 01/31/2017	0.00	739.33	739.33
02/28/2017	7.39	739.33	746.72
03/31/2017	14.79	739.33	754.12

TOTAL TAXES DUE

\$739.33

Apply For Third Party Notification By: 11/01/2017

### CHECK BOX [ ] AND RETURN ENTIRE BILL FOR RECEIPT

Bill No. 000458 2017 TOWN & COUNTY TAXES 046000 36.004-1-4.2 RECEIVER'S STUB Mansfield Town of: 739.33 Bank Code Pay By: 01/31/2017 0.00 739.33 School: Catt-LV Central 02/28/2017 7.39 739.33 746.72 Property Address: Toad Hollow Rd TOTAL TAXES DUE 03/31/2017 14.79 739.33 754.12 \$739.33

Keis Robert C Sr 7621 California Hill Rd Little Valley, NY 14755



\* For Fiscal Year 01/01/2017 to 12/31/2017

\* Warrant Date 01/01/2017

Bill No. Sequence No.

000459 416

Page No. 1 of 1

#### MAKE CHECKS PAYABLE TO:

Betty Jane Horning, Collector Town of Mansfield 7691 Toad Hollow Rd Little Valley, NY 14755 716-938-9360 716-257-9288

#### TO PAY IN PERSON

Monday 9:30AM-3:30PM Thursday 5PM-8PM Saturday 9AM-1PM At Mansfield Town Hall 7691 Toad Hollow Rd

Keis Robert C Sr 7621 California Hill Rd Little Valley, NY 14755

## SWIS S/B/L ADDRESS & LEGAL DESCRIPTION & CK DIGIT

36.004-1-29.1 046000

Address: 7621 California Hill Rd

Town of: Mansfield Catt-LV Central School:

NYS Tax & Finance School District Code:

240 - Rural res Roll Sect. 1 4.85

Parcel Acreage:

Account No. 0130

**Bank Code** 

CNTY 21,300,484 **Estimated State Aid:** 154,400

100.00

154,400

TOWN 143,891

PROPERTY TAXPAYER'S BILL OF RIGHTS

The Total Assessed Value of this property is:

The Uniform Percentage of Value used to establish assessments in your municipality was: The assessor estimates the Full Market Value of this property as of July 1, 2015 was:

If you feel your assessment is too high, you have the right to seek a reduction in the future. For further information, please talk to your assessor or go to www.cattco.org/real\_property. Please note that the period for filing complaints on the above assessment has passed.

Value Tax Purpose Full Value Estimate Value Exemption Exemption Tax Purpose Full Value Estimate

PROPERTY TAXE	E <u>S</u>		% Change From	Taxable Assessed Value or Units	Rates per \$1000		
<b>Taxing Purpose</b>		Total Tax Levy	Prior Year		or per Unit	Tax Amount	
County Tax - 2017		54,596,538	2.2	154,400.00	12.855235	1,984.85	
Town Tax - 2017		609,801	10.4	154,400.00	5.099040	787.29	
Fire	TOTAL	55,000	1.0	154,400.00	1.249200	192.88	
If 65 or over, and this is your primary residence, you may be							
eligible for a Sr. Citizen exemption. You must apply by 3/1.							
For more information, call your assessor at 716/307-3959							

Property description(s): 38,39 04 07

PENALTY SCH	EDULE <u>Pena</u>	<u>lty/Interest</u>	<u>Amount</u>	<u>Total Due</u>
Due By: 01/31/20	017	0.00	2,965.02	2,965.02
02/28/20	017	29.65	2,965.02	2,994.67
03/31/20	017	59.30	2,965.02	3,024.32

TOTAL TAXES DUE

\$2,965.02

Apply For Third Party Notification By: 11/01/2017

### CHECK BOX [ ] AND RETURN ENTIRE BILL FOR RECEIPT

Bill No. 000459 2017 TOWN & COUNTY TAXES 046000 36.004-1-29.1 RECEIVER'S STUB Mansfield Town of: **Bank Code** Pay By: 01/31/2017 0.00 2,965.02 2,965.02 School: Catt-LV Central 02/28/2017 29.65 2,965.02 2,994.67 Property Address: 7621 California Hill Rd TOTAL TAXES DUE 03/31/2017 59.30 2,965.02 3,024.32 \$2,965.02

Keis Robert C Sr 7621 California Hill Rd Little Valley, NY 14755



\* For Fiscal Year 01/01/2017 to 12/31/2017

\* Warrant Date 01/01/2017

Bill No. Sequence No.

000460 417

Page No.

1 of 1

## MAKE CHECKS PAYABLE TO:

Betty Jane Horning, Collector Town of Mansfield 7691 Toad Hollow Rd Little Valley, NY 14755 716-938-9360 716-257-9288

#### TO PAY IN PERSON

Monday 9:30AM-3:30PM Thursday 5PM-8PM Saturday 9AM-1PM At Mansfield Town Hall 7691 Toad Hollow Rd

Kellem Family Trust Kellem Craig C/O Midwest Trust Company of Missouri Trustee 101 S Hanley Ste 1075

## SWIS S/B/L ADDRESS & LEGAL DESCRIPTION & CK DIGIT

46.003-1-21.5 046000

Address: Hencoop Hollow Rd

Town of: Mansfield Ellicottville Cent School:

NYS Tax & Finance School District Code:

210 - 1 Family Res Roll Sect. 1 **Parcel Dimensions:** 610.00 X 0.00

Account No.

**Bank Code** 

CNTY 21,300,484 **Estimated State Aid:** 165,000

TOWN 143,891

PROPERTY TAXPAYER'S BILL OF RIGHTS

St Louis, MÖ 63105

The Total Assessed Value of this property is:

For more information, call your assessor at 716/307-3959

The Uniform Percentage of Value used to establish assessments in your municipality was: 100.00 The assessor estimates the Full Market Value of this property as of July 1, 2015 was: 165,000

If you feel your assessment is too high, you have the right to seek a reduction in the future. For further information, please talk to your assessor or go to www.cattco.org/real\_property. Please note that the period for filing complaints on the above assessment has passed.

Value Tax Purpose Full Value Estimate Value Exemption Exemption Tax Purpose Full Value Estimate

PROPERTY TAXES Taxing Purpose	Total Tax Levy	% Change From Prior Year	<b>Taxable Assessed Value or Units</b>	Rates per \$1000 or per Unit	Tax Amount		
Taxing Turpose	Total Tax Ecty	THUI Tear		or per eme	1 da miliount		
County Tax - 2017	54,596,538	2.2	165,000.00	12.855235	2,121.11		
Town Tax - 2017	609,801	10.4	165,000.00	5.099040	841.34		
School Relevy					1,523.56		
Evil Fire Protection TOTAL	24,291	0.0	165,000.00	.525293	86.67		
If 65 or over, and this is your primary residence, you may be							
eligible for a Sr. Citizen exemption. You must apply by 3/1.							

Property description(s): 03 04 07

Penalty/Interest	<u>Amount</u>	Total Due
0.00	4,572.68	4,572.68
45.73	4,572.68	4,618.41
91.45	4,572.68	4,664.13
	<b>0.00</b> 45.73	0.00     4,572.68       45.73     4,572.68

TOTAL TAXES DUE

\$4,572.68

Apply For Third Party Notification By: 11/01/2017

### CHECK BOX [ ] AND RETURN ENTIRE BILL FOR RECEIPT

Bill No. 000460 2017 TOWN & COUNTY TAXES 046000 46.003-1-21.5 RECEIVER'S STUB Mansfield Town of: Pay By: 01/31/2017 **Bank Code** 0.00 4.572.68 4,572.68 School: Ellicottville Cent 02/28/2017 45.73 4,572.68 4,618.41 Property Address: Hencoop Hollow Rd TOTAL TAXES DUE 03/31/2017 91.45 4,572.68 4,664.13 \$4,572.68

Kellem Family Trust Kellem Craig C/O Midwest Trust Company of Missouri Trustee 101 S Hanley Ste 1075 St Louis, MO 63105



\* For Fiscal Year 01/01/2017 to 12/31/2017

\* Warrant Date 01/01/2017

Bill No. Sequence No.

5.15

000461

Page No.

418 1 of 1

### MAKE CHECKS PAYABLE TO:

Betty Jane Horning, Collector Town of Mansfield 7691 Toad Hollow Rd Little Valley, NY 14755 716-938-9360 716-257-9288

#### TO PAY IN PERSON

Monday 9:30AM-3:30PM Thursday 5PM-8PM Saturday 9AM-1PM At Mansfield Town Hall 7691 Toad Hollow Rd

SWIS S/B/L ADDRESS & LEGAL DESCRIPTION & CK DIGIT

37.003-1-25 046000 Address: Town Line Rd Town of: Mansfield Ellicottville Cent School:

NYS Tax & Finance School District Code:

314 - Rural vac<10 Roll Sect. 1

Parcel Acreage: Account No.

**Bank Code** 

CNTY 21,300,484 **Estimated State Aid:** 

14.000

100.00

14,000

TOWN 143,891

PROPERTY TAXPAYER'S BILL OF RIGHTS

Kempisty Brian

Ellicottville, NY 14731

PO Box 512

The Total Assessed Value of this property is:

The Uniform Percentage of Value used to establish assessments in your municipality was:

The assessor estimates the Full Market Value of this property as of July 1, 2015 was:

If you feel your assessment is too high, you have the right to seek a reduction in the future. For further information, please talk to your assessor or go to www.cattco.org/real\_property. Please note that the period for filing complaints on the above assessment has passed.

Value Tax Purpose Full Value Estimate Value Exemption Exemption Tax Purpose Full Value Estimate

PROPERTY TAXES		% Change From	Taxable Assessed Value or Units	Rates per \$1000		
Taxing Purpose	Total Tax Levy	Prior Year		or per Unit	Tax Amount	
County Tax - 2017	54,596,538	2.2	14,000.00	12.855235	179.97	
Town Tax - 2017	609,801	10.4	14,000.00	5.099040	71.39	
Fire TO	TAL 55,000	1.0	14,000.00	1.249200	17.49	
If 65 or over, and this is your primary residence, you may be						
eligible for a Sr. Citizen exemption. You must apply by 3/1.						
For more information, call your assessor at 716/307-3959						

Property description(s): 08 04 07

Penalty/Interest	<u>Amount</u>	Total Due
0.00	268.85	268.85
2.69	268.85	271.54
5.38	268.85	274.23
	<b>0.00</b> 2.69	0.00         268.85           2.69         268.85

TOTAL TAXES DUE

\$268.85

Apply For Third Party Notification By: 11/01/2017

## CHECK BOX [ ] AND RETURN ENTIRE BILL FOR RECEIPT

Bill No. 000461 2017 TOWN & COUNTY TAXES 046000 RECEIVER'S STUB 37.003-1-25 Mansfield Town of: Pay By: 01/31/2017 **Bank Code** 0.00 268.85 268.85 School: Ellicottville Cent 02/28/2017 2.69 268.85 271.54 Property Address: Town Line Rd TOTAL TAXES DUE 03/31/2017 268.85 274.23 5.38 \$268.85

Kempisty Brian PO Box 512 Ellicottville, NY 14731



\* For Fiscal Year 01/01/2017 to 12/31/2017

\* Warrant Date 01/01/2017

Bill No. Sequence No.

13.80

000462 419

Page No.

1 of 1

## MAKE CHECKS PAYABLE TO:

Betty Jane Horning, Collector Town of Mansfield 7691 Toad Hollow Rd Little Valley, NY 14755 716-938-9360 716-257-9288

#### TO PAY IN PERSON

Monday 9:30AM-3:30PM Thursday 5PM-8PM Saturday 9AM-1PM At Mansfield Town Hall 7691 Toad Hollow Rd

Kempisty Frank S Jr Goodrum Brook M 8076 Dublin Rd Salamanca, NY 14779

## SWIS S/B/L ADDRESS & LEGAL DESCRIPTION & CK DIGIT

54.002-1-31 046000 Address: 8076 Dublin Rd Town of: Mansfield Catt-LV Central School:

NYS Tax & Finance School District Code:

170,800

100.00

170,800

240 - Rural res Roll Sect. 1

Parcel Acreage: Account No. 0298

**Estimated State Aid:** 

**Bank Code** 

CNTY 21,300,484

TOWN 143,891

## PROPERTY TAXPAYER'S BILL OF RIGHTS

The Total Assessed Value of this property is:

The Uniform Percentage of Value used to establish assessments in your municipality was:

The assessor estimates the Full Market Value of this property as of July 1, 2015 was:

If you feel your assessment is too high, you have the right to seek a reduction in the future. For further information, please talk to your assessor or go to www.cattco.org/real\_property. Please note that the period for filing complaints

on the above assessment has passed.

<b>Exemption</b>	<u>Value</u> <u>Tax Purpose</u>	Full Value Estimate	Exemption	Value	Tax Purpose	Full Value Estimate
Vet War Ct	12,000 COUNTY/TOV	VN 12,000				

PROPERTY TAXES			% Change From	Taxable Assessed Value or Units	Rates per \$1000		
Taxing Purpose		Total Tax Levy	Prior Year		or per Unit	Tax Amount	
County Tax - 2017		54,596,538	2.2	158,800.00	12.855235	2,041.41	
Town Tax - 2017		609,801	10.4	158,800.00	5.099040	809.73	
L.v. Fire Protection	TOTAL	21,500	0.0	170,800.00	.696210	118.91	
If 65 or over, and this is your primary residence, you may be							
eligible for a Sr. Citizen exemption. You must apply by 3/1.							
For more information, call your assessor at 716/307-3959							

Property description(s): 33/34 04 07

Ff 580.00

Penalty/Interest	<u>Amount</u>	Total Due
0.00	2,970.05	2,970.05
29.70	2,970.05	2,999.75
59.40	2,970.05	3,029.45
	29.70	0.00         2,970.05           29.70         2,970.05

TOTAL TAXES DUE

\$2,970.05

Apply For Third Party Notification By: 11/01/2017

### CHECK BOX [ ] AND RETURN ENTIRE BILL FOR RECEIPT

Mansfield Town of: School: Catt-LV Central

8076 Dublin Rd

Pay By: 01/31/2017 02/28/2017 03/31/2017

0.00 2,970.05 29.70 2,970.05 59.40 2,970.05

2017 TOWN & COUNTY TAXES

RECEIVER'S STUB

2,970.05 2,999.75 3,029.45

Bill No. 000462 046000 54.002-1-31

Bank Code

TOTAL TAXES DUE

\$2,970.05

Kempisty Frank S Jr Goodrum Brook M 8076 Dublin Rd Salamanca, NY 14779

Property Address:



\* For Fiscal Year 01/01/2017 to 12/31/2017

\* Warrant Date 01/01/2017

Bill No. Sequence No.

000464 421

uence No. 421 Page No. 1 of 1

## MAKE CHECKS PAYABLE TO:

Betty Jane Horning, Collector Town of Mansfield 7691 Toad Hollow Rd Little Valley, NY 14755 716-938-9360 716-257-9288

#### **TO PAY IN PERSON**

Monday 9:30AM-3:30PM Thursday 5PM-8PM Saturday 9AM-1PM At Mansfield Town Hall 7691 Toad Hollow Rd

## SWIS S/B/L ADDRESS & LEGAL DESCRIPTION & CK DIGIT

046000 46.001-1-9.3Address: 7233 Kent RdTown of: MansfieldSchool: Ellicottville Cent

NYS Tax & Finance School District Code:

210 - 1 Family Res Roll Sect. 1

1.40

Parcel Acreage:

Account No. 0880

**Bank Code** 

**Estimated State Aid:** CNTY 21,300,484

310,000

100.00

310,000

TOWN 143,891

PROPERTY TAXPAYER'S BILL OF RIGHTS

Kenny Jacqueline

850 Parkside Ave Buffalo, NY 14216

The Total Assessed Value of this property is:

The Uniform Percentage of Value used to establish assessments in your municipality was:

The assessor estimates the Full Market Value of this property as of July 1, 2015 was:

If you feel your assessment is too high, you have the right to seek a reduction in the future. For further information, please talk to your assessor or go to www.cattco.org/real\_property. Please note that the period for filing complaints on the above assessment has passed.

Exemption Value Tax Purpose Full Value Estimate Exemption Value Tax Purpose Full Value Estimate

PROPERTY TAXE	<u>S</u>		% Change From	Taxable Assessed Value or Units	Rates per \$1000	
Taxing Purpose		Total Tax Levy	Prior Year	Tunusci i zisesseu Vuitue or einius	or per Unit	Tax Amount
County Tax - 2017		54,596,538	2.2	310,000.00	12.855235	3,985.12
Town Tax - 2017		609,801	10.4	310,000.00	5.099040	1,580.70
Fire	TOTAL	55,000	1.0	310,000.00	1.249200	387.25
If 65 or over, and this	If 65 or over, and this is your primary residence, you may be					
eligible for a Sr. Citizen exemption. You must apply by 3/1.						
For more information	For more information, call your assessor at 716/307-3959					

Property description(s): 13 04 07

Penalty/Interest	<u>Amount</u>	<u> 1 otal Due</u>
0.00	5,953.07	5,953.07
59.53	5,953.07	6,012.60
119.06	5,953.07	6,072.13
	<b>0.00</b> 59.53	59.53 5,953.07

TOTAL TAXES DUE

\$5,953.07

Apply For Third Party Notification By: 11/01/2017

Taxes paid by \_\_\_\_\_CA CH

### CHECK BOX [ ] AND RETURN ENTIRE BILL FOR RECEIPT

Bill No. 000464 2017 TOWN & COUNTY TAXES 046000 46.001-1-9.3 RECEIVER'S STUB Mansfield Town of: Pay By: 01/31/2017 **Bank Code** 0.00 5,953.07 5,953.07 School: Ellicottville Cent 02/28/2017 59.53 5,953.07 6,012.60 Property Address: 7233 Kent Rd TOTAL TAXES DUE 03/31/2017 119.06 5,953.07 6,072.13 \$5,953.07

Kenny Jacqueline 850 Parkside Ave Buffalo, NY 14216



\* For Fiscal Year 01/01/2017 to 12/31/2017

\* Warrant Date 01/01/2017

Bill No. Sequence No.

000465 422

Page No.

1 of 1

## MAKE CHECKS PAYABLE TO:

Betty Jane Horning, Collector Town of Mansfield 7691 Toad Hollow Rd Little Valley, NY 14755 716-938-9360 716-257-9288

#### TO PAY IN PERSON

Monday 9:30AM-3:30PM Thursday 5PM-8PM Saturday 9AM-1PM At Mansfield Town Hall 7691 Toad Hollow Rd

Kent Dean R II Kent Theresa

7120 Ellicottville-Maples Little Valley, NY 14755

## SWIS S/B/L ADDRESS & LEGAL DESCRIPTION & CK DIGIT

46.001-1-19 046000

Address: 7120 Ellicottville-Maples Rd

Town of: Mansfield Ellicottville Cent School:

NYS Tax & Finance School District Code:

270 - Mfg housing Roll Sect. 1 **Parcel Dimensions:** 126.30 X 285.00

Account No.

**Bank Code** 

CNTY 21,300,484 **Estimated State Aid:** 42,500

100.00

42,500

TOWN 143,891

PROPERTY TAXPAYER'S BILL OF RIGHTS

The Total Assessed Value of this property is:

The Uniform Percentage of Value used to establish assessments in your municipality was: The assessor estimates the Full Market Value of this property as of July 1, 2015 was:

If you feel your assessment is too high, you have the right to seek a reduction in the future. For further information, please talk to your assessor or go to www.cattco.org/real\_property. Please note that the period for filing complaints

on the above assessment has passed.

Exemption	Value	Tax Purpose	Full Value Estimate	Exemption	Value	Tax Purpose	Full Value Estimate
Exchiption	v aruc	Tux Turpose	I dii value Estillate	Excliption	v aruc	Tax Turpose	Tull value Estillate

PROPERTY TAXE	<u>S</u>		% Change From	Taxable Assessed Value or Units	Rates per \$1000	
Taxing Purpose		Total Tax Levy	Prior Year	Tunus Tabbesseu Vuide 62 Cinus	or per Unit	Tax Amount
County Tax - 2017		54,596,538	2.2	42,500.00	12.855235	546.35
Town Tax - 2017		609,801	10.4	42,500.00	5.099040	216.71
Fire	TOTAL	55,000	1.0	42,500.00	1.249200	53.09
If 65 or over, and this is your primary residence, you may be						
eligible for a Sr. Citizen exemption. You must apply by 3/1.						
For more information	For more information, call your assessor at 716/307-3959					

Property description(s): 13 04 07

PENALTY SCHEDULE	Penalty/Interest	Amount	<u> 1 otal Due</u>
Due By: 01/31/2017	0.00	816.15	816.15
02/28/2017	8.16	816.15	824.31
03/31/2017	16.32	816.15	832.47

TOTAL TAXES DUE

\$816.15

Apply For Third Party Notification By: 11/01/2017

### CHECK BOX [ ] AND RETURN ENTIRE BILL FOR RECEIPT

Bill No. 000465 2017 TOWN & COUNTY TAXES 046000 RECEIVER'S STUB 46.001-1-19 Mansfield Town of: Pay By: 01/31/2017 Bank Code 0.00 816.15 816.15 School: Ellicottville Cent 02/28/2017 8.16 816.15 824.31 Property Address: TOTAL TAXES DUE 7120 Ellicottville-Maples Rd 03/31/2017 832.47 16.32 816.15 \$816.15

Kent Dean R II Kent Theresa 7120 Ellicottville-Maples Little Valley, NY 14755



\* For Fiscal Year 01/01/2017 to 12/31/2017

\* Warrant Date 01/01/2017

Bill No. Sequence No. Page No.

000466 423

1 of 1

#### MAKE CHECKS PAYABLE TO:

Betty Jane Horning, Collector Town of Mansfield 7691 Toad Hollow Rd Little Valley, NY 14755 716-938-9360 716-257-9288

#### TO PAY IN PERSON

Monday 9:30AM-3:30PM Thursday 5PM-8PM Saturday 9AM-1PM At Mansfield Town Hall 7691 Toad Hollow Rd

Kent Larry 7013 Maples Rd Ellicottville, NY 14731

## SWIS S/B/L ADDRESS & LEGAL DESCRIPTION & CK DIGIT

46.003-1-4.6 046000 Address: Boyce Hill Rd Town of: Mansfield Ellicottville Cent **School:** 

NYS Tax & Finance School District Code:

56,200

100.00

56,200

311 - Res vac land Roll Sect. 1

Parcel Acreage: Account No.

**Estimated State Aid:** 

24.65 5022

**Bank Code** 

CNTY 21,300,484

TOWN 143,891

## PROPERTY TAXPAYER'S BILL OF RIGHTS

The Total Assessed Value of this property is:

The Uniform Percentage of Value used to establish assessments in your municipality was: The assessor estimates the Full Market Value of this property as of July 1, 2015 was:

If you feel your assessment is too high, you have the right to seek a reduction in the future. For further information, please talk to your assessor or go to www.cattco.org/real\_property. Please note that the period for filing complaints on the above assessment has passed.

Value Tax Purpose Full Value Estimate Value Exemption Exemption Tax Purpose Full Value Estimate Ag Dist 46,537 CO/TOWN/SCH 46,537

PROPERTY TAX Taxing Purpose	ŒS	Total Tax Levy	% Change From <u>Prior Year</u>	Taxable Assessed Value or Units	Rates per \$1000 or per Unit	Tax Amount
County Tax - 2017		54,596,538	2.2	9,663.00	12.855235	124.22
Town Tax - 2017		609,801	10.4	9,663.00	5.099040	49.27
Fire	TOTAL	55,000	1.0	56,200.00	1.249200	70.21
If 65 or over, and this is your primary residence, you may be						
eligible for a Sr. Ci	tizen exemption	You must apply by 3/1				

MAY BE SUBJECT TO PAYMENT UNDER AG DIST LAW UNTIL 2020

For more information, call your assessor at 716/307-3959

PENALTY SCHEDULE	Penalty/Interest	<b>Amount</b>	Total Due	TOTAL TAXES DUE	\$243.70
Due By: 01/31/2017	0.00	243.70	243.70	IOIAL TAXES DUE	\$243.70
02/28/2017	2.44	243.70	246.14		
03/31/2017	4 87	243.70	248 57		

Apply For Third Party Notification By: 11/01/2017

#### CHECK BOX [ ] AND RETURN ENTIRE BILL FOR RECEIPT

Bill No. 000466 2017 TOWN & COUNTY TAXES 046000 46.003-1-4.6 RECEIVER'S STUB Mansfield Town of: Pay By: 01/31/2017 **Bank Code** 0.00 243.70 243.70 School: Ellicottville Cent 02/28/2017 2.44 243.70 246.14 Property Address: TOTAL TAXES DUE Boyce Hill Rd 03/31/2017 4.87 243.70 248.57 \$243.70

Kent Larry 7013 Maples Rd Ellicottville, NY 14731



\* For Fiscal Year 01/01/2017 to 12/31/2017

\* Warrant Date 01/01/2017

Bill No. Sequence No.

000467 424

Page No.

424 1 of 1

#### **MAKE CHECKS PAYABLE TO:**

Betty Jane Horning, Collector Town of Mansfield 7691 Toad Hollow Rd Little Valley, NY 14755 716-938-9360 716-257-9288

#### TO PAY IN PERSON

Monday 9:30AM-3:30PM Thursday 5PM-8PM Saturday 9AM-1PM At Mansfield Town Hall 7691 Toad Hollow Rd

Kent Larry 7013 Maples Rd Ellicottville, NY 14731

## SWIS S/B/L ADDRESS & LEGAL DESCRIPTION & CK DIGIT

046000 46.003-1-11Address: 7013 Maples RdTown of: MansfieldSchool: Ellicottville Cent

NYS Tax & Finance School District Code:

140,000

100.00

140,000

270 - Mfg housing Roll Sect. 1
Parcel Acreage: 33.79

Parcel Acreage: Account No. 0257

Bank Code

**Estimated State Aid:** 

CNTY 21,300,484

TOWN 143,891

## PROPERTY TAXPAYER'S BILL OF RIGHTS

The Total Assessed Value of this property is:

The **Uniform Percentage of Value** used to establish assessments in your municipality was:

The assessor estimates the **Full Market Value** of this property **as of July 1, 2015 was:** 

If you feel your assessment is too high, you have the right to seek a reduction in the future. For further information, please talk to your assessor or go to www.cattco.org/real\_property. Please note that the period for filing complaints

on the above assessment has passed.

For more information, call your assessor at 716/307-3959

 Exemption
 Value
 Tax Purpose
 Full Value Estimate
 Exemption
 Value
 Tax Purpose
 Full Value Estimate

 Ag Dist
 155 CO/TOWN/SCH
 155

PROPERTY TAXES			% Change From	Taxable Assessed Value or Units	Rates per \$1000		
Taxing Purpose		Total Tax Levy	Prior Year		or per Unit	Tax Amount	
County Tax - 2017		54,596,538	2.2	139,845.00	12.855235	1,797.74	
Town Tax - 2017		609,801	10.4	139,845.00	5.099040	713.08	
<b>Evil Fire Protection</b>	TOTAL	24,291	0.0	140,000.00	.525293	73.54	
If 65 or over, and this is your primary residence, you may be							
eligible for a Sr. Citize	eligible for a Sr. Citizen exemption. You must apply by 3/1.						

MAY BE SUBJECT TO PAYMENT UNDER AG DIST LAW UNTIL 2020

Property description(s): 04 04 07

PENALTY SCHEDULE	Penalty/Interest	Amount	Total Due	TOT
Due By: 01/31/2017	0.00	2,584.36	2,584.36	TOTA
02/28/2017	25.84	2,584.36	2,610.20	
03/31/2017	51.69	2,584.36	2,636.05	

**FOTAL TAXES DUE** 

\$2,584.36

\$2,584.36

Apply For Third Party Notification By: 11/01/2017

Taxes paid by \_\_\_\_\_CA CH

### CHECK BOX [ ] AND RETURN ENTIRE BILL FOR RECEIPT

Bill No. 000467 2017 TOWN & COUNTY TAXES 046000 RECEIVER'S STUB 46.003-1-11 Mansfield Town of: Pay By: 01/31/2017 **Bank Code** 0.00 2,584,36 2,584.36 School: Ellicottville Cent 02/28/2017 25.84 2,584.36 2,610.20 Property Address: TOTAL TAXES DUE 7013 Maples Rd 03/31/2017 51.69 2,584.36 2.636.05

Kent Larry 7013 Maples Rd Ellicottville, NY 14731



\* For Fiscal Year 01/01/2017 to 12/31/2017

\* Warrant Date 01/01/2017

Bill No. Sequence No.

000468 425

Page No.

1 of 1

## MAKE CHECKS PAYABLE TO:

Betty Jane Horning, Collector Town of Mansfield 7691 Toad Hollow Rd Little Valley, NY 14755 716-938-9360 716-257-9288

#### TO PAY IN PERSON

Monday 9:30AM-3:30PM Thursday 5PM-8PM Saturday 9AM-1PM At Mansfield Town Hall 7691 Toad Hollow Rd

Kent Michael 7445 Boyce Hill Rd Ellicottville, NY 14731

## SWIS S/B/L ADDRESS & LEGAL DESCRIPTION & CK DIGIT

46.003-1-4.5 046000 Address: Boyce Hill Rd Town of: Mansfield Ellicottville Cent School:

NYS Tax & Finance School District Code:

88,220

100.00

88,220

112 - Dairy farm Roll Sect. 1 31.30

Parcel Acreage: Account No. 5021

**Estimated State Aid:** 

**Bank Code** 

CNTY 21,300,484

TOWN 143,891

### PROPERTY TAXPAYER'S BILL OF RIGHTS

The Total Assessed Value of this property is:

For more information, call your assessor at 716/307-3959

The Uniform Percentage of Value used to establish assessments in your municipality was:

The assessor estimates the Full Market Value of this property as of July 1, 2015 was:

If you feel your assessment is too high, you have the right to seek a reduction in the future. For further information, please talk to your assessor or go to www.cattco.org/real\_property. Please note that the period for filing complaints on the above assessment has passed.

Value Tax Purpose Full Value Estimate Value Exemption Exemption Tax Purpose Full Value Estimate Silo T/c/s 5,443 CO/TOWN/SCH 5,443

PROPERTY TAXES  Taxing Purpose	Total Tax Levy	% Change From <u>Prior Year</u>	<b>Taxable Assessed Value or Units</b>	Rates per \$1000 or per Unit	Tax Amount	
County Tax - 2017	54,596,538	2.2	82,777.00	12.855235	1,064.12	
Town Tax - 2017	609,801	10.4	82,777.00	5.099040	422.08	
Evil Fire Protection TOTAL	24,291	0.0	88,220.00	.525293	46.34	
If 65 or over, and this is your primary residence, you may be						
eligible for a Sr. Citizen exemption. You must apply by 3/1.						

PENALTY SCHEDULE	Penalty/Interest	Amount	<b>Total Due</b>	TOTAL TAVES DUE	¢1 522 54
Due By: 01/31/2017	0.00	1,532.54	1,532.54	TOTAL TAXES DUE	\$1,532.54
02/28/2017	15.33	1,532.54	1,547.87		
03/31/2017	30.65	1 532 54	1 563 10		

Apply For Third Party Notification By: 11/01/2017

#### CHECK BOX [ ] AND RETURN ENTIRE BILL FOR RECEIPT

Bill No. 000468 2017 TOWN & COUNTY TAXES 046000 46.003-1-4.5 RECEIVER'S STUB Mansfield Town of: Pay By: 01/31/2017 **Bank Code** 0.00 1.532.54 1,532.54 School: Ellicottville Cent 02/28/2017 15.33 1,532.54 1,547.87 Property Address: TOTAL TAXES DUE Boyce Hill Rd 03/31/2017 30.65 1,532.54 1,563.19 \$1,532.54

Kent Michael 7445 Boyce Hill Rd Ellicottville, NY 14731



\* For Fiscal Year 01/01/2017 to 12/31/2017

\* Warrant Date 01/01/2017

Bill No. Sequence No.

000469 426

Page No.

1 of 1

## MAKE CHECKS PAYABLE TO:

Betty Jane Horning, Collector Town of Mansfield 7691 Toad Hollow Rd Little Valley, NY 14755 716-938-9360 716-257-9288

#### TO PAY IN PERSON

Monday 9:30AM-3:30PM Thursday 5PM-8PM Saturday 9AM-1PM At Mansfield Town Hall 7691 Toad Hollow Rd

Kent Michael 7445 Boyce Hill Rd Ellicottville, NY 14731

## SWIS S/B/L ADDRESS & LEGAL DESCRIPTION & CK DIGIT

46.003-1-4.8 046000 Address: Boyce Hill Rd Town of: Mansfield Ellicottville Cent **School:** 

NYS Tax & Finance School District Code:

500

500

100.00

311 - Res vac land Roll Sect. 1 **Parcel Dimensions:** 145.00 X 69.00

Account No.

**Estimated State Aid:** 

**Bank Code** 

CNTY 21,300,484

TOWN 143,891

## PROPERTY TAXPAYER'S BILL OF RIGHTS

The Total Assessed Value of this property is:

The Uniform Percentage of Value used to establish assessments in your municipality was:

The assessor estimates the Full Market Value of this property as of July 1, 2015 was:

If you feel your assessment is too high, you have the right to seek a reduction in the future. For further information, please talk to your assessor or go to www.cattco.org/real\_property. Please note that the period for filing complaints on the above assessment has passed.

Value Tax Purpose Full Value Estimate Value Exemption Exemption Tax Purpose Full Value Estimate

PROPERTY T	<u>AXES</u>		% Change From	Taxable Assessed Value or Units	Rates per \$1000	
Taxing Purpos	<u>se</u>	Total Tax Levy	Prior Year		or per Unit	Tax Amount
County Tax - 20	)17	54,596,538	2.2	500.00	12.855235	6.43
Town Tax - 201	7	609,801	10.4	500.00	5.099040	2.55
Fire	TOTAL	55,000	1.0	500.00	1.249200	0.62
If 65 or over, an	d this is your prima	ry residence, you may be				
eligible for a Sr.	Citizen exemption.	You must apply by 3/1.				
For more inform	nation call your asse	essor at 716/307-3959				


PENALTY SCHEDULE	Penalty/Interest	<b>Amount</b>	Total Due	TOTAL TAXES DUE	\$9.60
Due By: 01/31/2017	0.00	9.60	9.60	TOTAL TAXES DUE	\$9.00
02/28/2017	0.10	9.60	9.70		
03/31/2017	0.19	9.60	9.79		

Apply For Third Party Notification By: 11/01/2017

#### CHECK BOX [ ] AND RETURN ENTIRE BILL FOR RECEIPT

Bill No. 000469 2017 TOWN & COUNTY TAXES 046000 46.003-1-4.8 RECEIVER'S STUB Mansfield Town of: Pay By: 01/31/2017 **Bank Code** 0.00 9.60 9.60 School: Ellicottville Cent 02/28/2017 0.10 9.60 9.70 Property Address: TOTAL TAXES DUE Boyce Hill Rd 03/31/2017 0.19 9.60 9.79 \$9.60

Kent Michael 7445 Boyce Hill Rd Ellicottville, NY 14731



\* For Fiscal Year 01/01/2017 to 12/31/2017

\* Warrant Date 01/01/2017

Bill No. Sequence No.

000471 427

Page No. 1 of 1

## MAKE CHECKS PAYABLE TO:

Betty Jane Horning, Collector Town of Mansfield 7691 Toad Hollow Rd Little Valley, NY 14755 716-938-9360 716-257-9288

#### TO PAY IN PERSON

Monday 9:30AM-3:30PM Thursday 5PM-8PM Saturday 9AM-1PM At Mansfield Town Hall 7691 Toad Hollow Rd

Town of: Ellicottville Cent School:

7414 Kent Rd

SWIS S/B/L ADDRESS & LEGAL DESCRIPTION & CK DIGIT

NYS Tax & Finance School District Code: 112 - Dairy farm Roll Sect. 1

Parcel Acreage: 235.43

46.001-1-5

Mansfield

Account No. 0259

**Bank Code** 

046000

Address:

CNTY 21,300,484 **Estimated State Aid:** 

244,900

TOWN 143,891

PROPERTY TAXPAYER'S BILL OF RIGHTS The Total Assessed Value of this property is:

Kent Wavne H

Kent Marilyn J 7414 Kent Rd

Little Valley, NY 14755

The Uniform Percentage of Value used to establish assessments in your municipality was: 100.00 The assessor estimates the Full Market Value of this property as of July 1, 2015 was: 244,900

If you feel your assessment is too high, you have the right to seek a reduction in the future. For further information, please talk to your assessor or go to www.cattco.org/real\_property. Please note that the period for filing complaints

on the above assessment has passed.

For more information, call your assessor at 716/307-3959

Value Tax Purpose Full Value Estimate Value Exemption Exemption Tax Purpose Full Value Estimate Silo T/c/s 5,301 CO/TOWN/SCH 5,301

PROPERTY TAXES		% Change From	Taxable Assessed Value or Units	Rates per \$1000		
Taxing Purpose		Total Tax Levy	Prior Year	Tunus Tabbesseu Vuide 62 Cinus	or per Unit	Tax Amount
County Tax - 2017		54,596,538	2.2	239,599.00	12.855235	3,080.10
Town Tax - 2017		609,801	10.4	239,599.00	5.099040	1,221.72
Fire	TOTAL	55,000	1.0	244,900.00	1.249200	305.93
If 65 or over, and this	is your prima	ry residence, you may be				
eligible for a Sr. Citiz	en exemption.	You must apply by 3/1.				

Property description(s): 14 04 07

PENALTY SCHEDULE	renaity/interest	Amount	Total Due
Due By: 01/31/2017	0.00	4,607.75	4,607.75
02/28/2017	46.08	4,607.75	4,653.83
03/31/2017	92.16	4,607.75	4,699.91

TOTAL TAXES DUE

\$4,607.75

Apply For Third Party Notification By: 11/01/2017

### CHECK BOX [ ] AND RETURN ENTIRE BILL FOR RECEIPT

Bill No. 000471 2017 TOWN & COUNTY TAXES 046000 RECEIVER'S STUB 46.001-1-5 Mansfield Town of: Pay By: 01/31/2017 **Bank Code** 0.00 4,607.75 4.607.75 School: Ellicottville Cent 02/28/2017 46.08 4,607.75 4,653.83 Property Address: 7414 Kent Rd TOTAL TAXES DUE 03/31/2017 92.16 4,607.75 4,699.91 \$4,607.75

Kent Wayne H Kent Marilvn J 7414 Kent Rd Little Valley, NY 14755



\* For Fiscal Year 01/01/2017 to 12/31/2017

\* Warrant Date 01/01/2017

Bill No. Sequence No.

000472 428

Page No. 1 of 1

### MAKE CHECKS PAYABLE TO:

Betty Jane Horning, Collector Town of Mansfield 7691 Toad Hollow Rd Little Valley, NY 14755 716-938-9360 716-257-9288

#### TO PAY IN PERSON

Monday 9:30AM-3:30PM Thursday 5PM-8PM Saturday 9AM-1PM At Mansfield Town Hall 7691 Toad Hollow Rd

## SWIS S/B/L ADDRESS & LEGAL DESCRIPTION & CK DIGIT

46.001-1-27.1 046000

Address: Ellicottville-Maples Rd

Town of: Mansfield Ellicottville Cent School:

NYS Tax & Finance School District Code:

105 - Vac farmland Roll Sect. 1

31.99

Parcel Acreage:

Account No. 0260

**Bank Code** 

CNTY 21,300,484 **Estimated State Aid:** 16,900

TOWN 143,891

PROPERTY TAXPAYER'S BILL OF RIGHTS The Total Assessed Value of this property is:

Kent Wavne H

Kent Marilyn J 7414 Kent Rd

Little Valley, NY 14755

The Uniform Percentage of Value used to establish assessments in your municipality was: 100.00 The assessor estimates the Full Market Value of this property as of July 1, 2015 was: 16,900

If you feel your assessment is too high, you have the right to seek a reduction in the future. For further information, please talk to your assessor or go to www.cattco.org/real\_property. Please note that the period for filing complaints

on the above assessment has passed.

Value Tax Purpose Full Value Estimate Value Exemption Exemption Tax Purpose Full Value Estimate

PROPERTY TAXES			% Change From	Taxable Assessed Value or Units	Rates per \$1000	
Taxing Purpose		Total Tax Levy	Prior Year		or per Unit	Tax Amount
County Tax - 2017		54,596,538	2.2	16,900.00	12.855235	217.25
Town Tax - 2017		609,801	10.4	16,900.00	5.099040	86.17
Fire	TOTAL	55,000	1.0	16,900.00	1.249200	21.11
If 65 or over, and this is	s your primar	y residence, you may be				
eligible for a Sr. Citizer	n exemption.	You must apply by 3/1.				

Property description(s): 22 04 07 L/p 726-608

For more information, call your assessor at 716/307-3959

PENALTY SCHEDULE	Penalty/Interest	<u>Amount</u>	Total Due
Due By: 01/31/2017	0.00	324.53	324.53
02/28/2017	3.25	324.53	327.78
03/31/2017	6.49	324.53	331.02

TOTAL TAXES DUE

\$324.53

Apply For Third Party Notification By: 11/01/2017

## CHECK BOX [ ] AND RETURN ENTIRE BILL FOR RECEIPT

Bill No. 000472 2017 TOWN & COUNTY TAXES 046000 46.001-1-27.1 RECEIVER'S STUB Mansfield Town of: Pay By: 01/31/2017 **Bank Code** 0.00 324.53 324.53 School: Ellicottville Cent 02/28/2017 3.25 324.53 327.78 Property Address: TOTAL TAXES DUE Ellicottville-Maples Rd 03/31/2017 6.49 324.53 331.02 \$324.53

Kent Wayne H Kent Marilvn J 7414 Kent Rd Little Valley, NY 14755



\* For Fiscal Year 01/01/2017 to 12/31/2017

\* Warrant Date 01/01/2017

Bill No. Sequence No.

000473 429

Page No. 1 of 1

#### MAKE CHECKS PAYABLE TO:

Betty Jane Horning, Collector Town of Mansfield 7691 Toad Hollow Rd Little Valley, NY 14755 716-938-9360 716-257-9288

#### TO PAY IN PERSON

Monday 9:30AM-3:30PM Thursday 5PM-8PM Saturday 9AM-1PM At Mansfield Town Hall 7691 Toad Hollow Rd

Keros Corp 10250 Route 240 West Valley, NY 14171

## SWIS S/B/L ADDRESS & LEGAL DESCRIPTION & CK DIGIT

55.001-2-32.11 046000 Address: Westmont Ridge Town of: Mansfield Ellicottville Cent School:

NYS Tax & Finance School District Code:

311 - Res vac land Roll Sect. 1 0.57

Parcel Acreage: Account No.

**Bank Code** 

CNTY 21,300,484 **Estimated State Aid:** 136,500

100.00

136,500

TOWN 143,891

PROPERTY TAXPAYER'S BILL OF RIGHTS

The Total Assessed Value of this property is:

For more information, call your assessor at 716/307-3959

The Uniform Percentage of Value used to establish assessments in your municipality was: The assessor estimates the Full Market Value of this property as of July 1, 2015 was:

If you feel your assessment is too high, you have the right to seek a reduction in the future. For further information, please talk to your assessor or go to www.cattco.org/real\_property. Please note that the period for filing complaints on the above assessment has passed.

Value Tax Purpose Full Value Estimate Value Exemption Exemption Tax Purpose Full Value Estimate

PROPERTY TAXES  Taxing Purpose	Total Tax Levy	% Change From <u>Prior Year</u>	<b>Taxable Assessed Value or Units</b>	Rates per \$1000 or per Unit	Tax Amount
County Tax - 2017	54,596,538	2.2	136,500.00	12.855235	1,754.74
Town Tax - 2017	609,801	10.4	136,500.00	5.099040	696.02
School Relevy					1,260.41
Evil Fire Protection TOTAL	24,291	0.0	136,500.00	.525293	71.70
If 65 or over, and this is your pr	rimary residence, you may be				
eligible for a Sr. Citizen exempt	tion. You must apply by 3/1.				

PENALTY SCHEDULE	Penalty/Interest	Amount	<b>Total Due</b>	TOTAL TAYES DIE
Due By: 01/31/2017	0.00	3,782.87	3,782.87	TOTAL TAXES DUE
02/28/2017	37.83	3,782.87	3,820.70	
03/31/2017	75.66	3 782 87	3 858 53	

\$3,782.87

Apply For Third Party Notification By: 11/01/2017

#### CHECK BOX [ ] AND RETURN ENTIRE BILL FOR RECEIPT

Bill No. 000473 2017 TOWN & COUNTY TAXES 046000 55.001-2-32.11 RECEIVER'S STUB Mansfield Town of: Pay By: 01/31/2017 **Bank Code** 0.00 3,782.87 3,782,87 School: Ellicottville Cent 02/28/2017 37.83 3,782.87 3,820.70 Property Address: TOTAL TAXES DUE Westmont Ridge 03/31/2017 3,782.87 3,858.53 75.66 \$3,782.87

Keros Corp 10250 Route 240 West Valley, NY 14171



\* For Fiscal Year 01/01/2017 to 12/31/2017

\* Warrant Date 01/01/2017

Bill No. Sequence No.

000474 430

Page No.

1 of 1

#### MAKE CHECKS PAYABLE TO:

Betty Jane Horning, Collector Town of Mansfield 7691 Toad Hollow Rd Little Valley, NY 14755 716-938-9360 716-257-9288

#### TO PAY IN PERSON

Monday 9:30AM-3:30PM Thursday 5PM-8PM Saturday 9AM-1PM At Mansfield Town Hall 7691 Toad Hollow Rd

SWIS S/B/L ADDRESS & LEGAL DESCRIPTION & CK DIGIT

46.003-1-2 046000

Address: Boyce Hill Rd (Off)

Town of: Mansfield Ellicottville Cent School:

NYS Tax & Finance School District Code:

26,776

100.00

26,776

910 - Priv forest Roll Sect. 1

Parcel Acreage:

Account No.

**Bank Code** 

CNTY 21,300,484 **Estimated State Aid:** 

40.00

TOWN 143,891

PROPERTY TAXPAYER'S BILL OF RIGHTS

**Keystone Forest** 

Investments Llc

Atlanta, GA 30305

15 Piedmont Ctr Ste 1250

The Total Assessed Value of this property is:

The Uniform Percentage of Value used to establish assessments in your municipality was: The assessor estimates the Full Market Value of this property as of July 1, 2015 was:

If you feel your assessment is too high, you have the right to seek a reduction in the future. For further information, please talk to your assessor or go to www.cattco.org/real\_property. Please note that the period for filing complaints

on the above assessment has passed.

For more information, call your assessor at 716/307-3959

<b>Exemption</b>	<u>Value</u>	Tax Purpose	Full Value Estimate	<b>Exemption</b>	Value	Tax Purpose	Full Value Estimate
------------------	--------------	-------------	---------------------	------------------	-------	-------------	---------------------

PROPERTY TAXES	<u>S</u>		% Change From	Taxable Assessed Value or Units	Rates per \$1000	
Taxing Purpose		Total Tax Levy	Prior Year	Tunus Tabbesseu Vuide 62 Cinus	or per Unit	Tax Amount
County Tax - 2017		54,596,538	2.2	26,776.00	12.855235	344.21
Town Tax - 2017		609,801	10.4	26,776.00	5.099040	136.53
Fire	TOTAL	55,000	1.0	26,776.00	1.249200	33.45
If 65 or over, and this	s is your prima	ry residence, you may be				
eligible for a Sr. Citiz	zen exemption.	You must apply by 3/1.				

Property description(s): 20 04 07

PENALTY SCHEDULE	Penaity/Interest	<u>Amount</u>	<u> 1 otai Due</u>
Due By: 01/31/2017	0.00	514.19	514.19
02/28/2017	5.14	514.19	519.33
03/31/2017	10.28	514.19	524.47

TOTAL TAXES DUE

\$514.19

Apply For Third Party Notification By: 11/01/2017

### CHECK BOX [ ] AND RETURN ENTIRE BILL FOR RECEIPT

Bill No. 000474 2017 TOWN & COUNTY TAXES 046000 RECEIVER'S STUB 46.003-1-2 Mansfield Town of: Pay By: 01/31/2017 **Bank Code** 0.00 514.19 514.19 School: Ellicottville Cent 02/28/2017 5.14 514.19 519.33 Property Address: Boyce Hill Rd (Off) TOTAL TAXES DUE 03/31/2017 10.28 514.19 524.47 \$514.19

**Keystone Forest** Investments Llc 15 Piedmont Ctr Ste 1250 Atlanta, GA 30305



\* For Fiscal Year 01/01/2017 to 12/31/2017

\* Warrant Date 01/01/2017

Bill No. Sequence No.

000475 431

Page No. 1 of 1

## MAKE CHECKS PAYABLE TO:

Betty Jane Horning, Collector Town of Mansfield 7691 Toad Hollow Rd Little Valley, NY 14755 716-938-9360 716-257-9288

#### TO PAY IN PERSON

Monday 9:30AM-3:30PM Thursday 5PM-8PM Saturday 9AM-1PM At Mansfield Town Hall 7691 Toad Hollow Rd

Kilburn Thomas M Kilburn Robert D 63 Hastings Rd Fredericktown, PA 15333

## SWIS S/B/L ADDRESS & LEGAL DESCRIPTION & CK DIGIT

54.001-2-6.1 046000

Address: 6385 Kahler Hill Rd

Town of: Mansfield Catt-LV Central School:

NYS Tax & Finance School District Code:

46,500

100.00

46,500

323 - Vacant rural Roll Sect. 1

Parcel Acreage:

60.00

Account No.

**Bank Code** 

**Estimated State Aid:** 

CNTY 21,300,484

TOWN 143,891

PROPERTY TAXPAYER'S BILL OF RIGHTS

The Total Assessed Value of this property is:

For more information, call your assessor at 716/307-3959

The Uniform Percentage of Value used to establish assessments in your municipality was: The assessor estimates the Full Market Value of this property as of July 1, 2015 was:

If you feel your assessment is too high, you have the right to seek a reduction in the future. For further information, please talk to your assessor or go to www.cattco.org/real\_property. Please note that the period for filing complaints on the above assessment has passed.

Value Tax Purpose Full Value Estimate Value Exemption Exemption Tax Purpose Full Value Estimate

PROPERTY TAXES  Taxing Purpose	Total Tax Levy	% Change From <u>Prior Year</u>	<b>Taxable Assessed Value or Units</b>	Rates per \$1000 or per Unit	Tax Amount
County Tax - 2017	54,596,538	2.2	46,500.00	12.855235	597.77
Town Tax - 2017	609,801	10.4	46,500.00	5.099040	237.11
L.v. Fire Protection TOTAL	21,500	0.0	46,500.00	.696210	32.37
If 65 or over, and this is your prine eligible for a Sr. Citizen exemption					

Property description(s): 50 04 07

Ff 1910.0

PENALTY SCHEDULE	Penalty/Interest	<b>Amount</b>	<b>Total Due</b>	
Due By: 01/31/2017	0.00	867.25	867.25	
02/28/2017	8.67	867.25	875.92	
03/31/2017	17.35	867.25	884.60	

TOTAL TAXES DUE

17.35

\$867.25

Apply For Third Party Notification By: 11/01/2017

884.60

#### CHECK BOX [ ] AND RETURN ENTIRE BILL FOR RECEIPT

2017 TOWN & COUNTY TAXES RECEIVER'S STUB Mansfield Town of: Pay By: 01/31/2017 0.00 867.25 867.25 School: Catt-LV Central 02/28/2017 8.67 867.25 875.92 Property Address: 6385 Kahler Hill Rd

03/31/2017

Kilburn Thomas M Kilburn Robert D 63 Hastings Rd Fredericktown, PA 15333

867.25

Bill No. 000475 046000 54.001-2-6.1

**Bank Code** 

TOTAL TAXES DUE

\$867.25

\* For Fiscal Year 01/01/2017 to 12/31/2017

\* Warrant Date 01/01/2017

Bill No. Sequence No.

000476 432

Page No.

432 1 of 1

## TO PAY IN PERSON SWIS S/B/L ADDRESS & LEGAL DESCRIPTION & CK DIGIT

046000

Address:

Betty Jane Horning, Collector Town of Mansfield 7691 Toad Hollow Rd Little Valley, NY 14755 716-938-9360 716-257-9288

MAKE CHECKS PAYABLE TO:

Monday 9:30AM-3:30PM Thursday 5PM-8PM Saturday 9AM-1PM At Mansfield Town Hall 7691 Toad Hollow Rd

Town of: Mansfield
School: Catt-LV Central
NYS Tax & Finance School District Code:

45.003-1-13

Sodum Rd

323 - Vacant rural Roll Sect. 1
Parcel Acreage: 64.33

48,500

Account No. 0265

**Estimated State Aid:** 

Bank Code

CNTY 21,300,484

TOWN 143,891

PROPERTY TAXPAYER'S BILL OF RIGHTS

For more information, call your assessor at 716/307-3959

The Inform Percentage of Value used to establish assessments

Kinchelow Anguillara

Ridgewood, NJ 07450

Attn: Kinchelow Schmid 471 E Saddle River Rd

The **Uniform Percentage of Value** used to establish assessments in your municipality was: 100.00

The assessor estimates the **Full Market Value** of this property **as of July 1, 2015 was:** 48,500

If you feel your assessment is too high, you have the right to seek a reduction in the future. For further information, please talk to your assessor or go to www.cattco.org/real\_property. Please note that the period for filing complaints on the above assessment has passed.

Exemption Value Tax Purpose Full Value Estimate Exemption Value Tax Purpose Full Value Estimate

PROPERTY TAXES <u>Taxing Purpose</u>	Total Tax Levy	% Change From <u>Prior Year</u>	<b>Taxable Assessed Value or Units</b>	Rates per \$1000 or per Unit	Tax Amount
County Tax - 2017	54,596,538	2.2	48,500.00	12.855235	623.48
Town Tax - 2017	609,801	10.4	48,500.00	5.099040	247.30
School Relevy					773.61
L.v. Fire Protection TOTAL	21,500	0.0	48,500.00	.696210	33.77
If 65 or over, and this is your primary residence, you may be					
eligible for a Sr. Citizen exemption. You must apply by 3/1.					

Property description(s): 52 04 07

EDULE <u>Penalty/Inte</u>	erest Amount	Total Due
17 0.00	0 1,678.16	1,678.16
17 16.78	8 1,678.16	1,694.94
17 33.56	6 1,678.16	1,711.72
	<b>17 0.00</b> 17 16.78	<b>17 0.00 1,678.16</b> 17 16.78 1,678.16

TOTAL TAXES DUE

\$1,678.16

Apply For Third Party Notification By: 11/01/2017

Taxes paid by \_\_\_\_\_CA CI

### CHECK BOX [ ] AND RETURN ENTIRE BILL FOR RECEIPT

Bill No. 000476 2017 TOWN & COUNTY TAXES 046000 RECEIVER'S STUB 45.003-1-13 Mansfield Town of: Pay By: 01/31/2017 **Bank Code** 0.00 1.678.16 1,678.16 School: Catt-LV Central 02/28/2017 16.78 1,678.16 1,694.94 Property Address: Sodum Rd TOTAL TAXES DUE 03/31/2017 1,678.16 1,711.72 33.56 \$1,678.16

Kinchelow Anguillara Attn: Kinchelow Schmid 471 E Saddle River Rd Ridgewood, NJ 07450



\* For Fiscal Year 01/01/2017 to 12/31/2017

Bill No. Sequence No.

000477 433

Page No. 1 of 1

MAKE CHECKS PAYABLE TO:

\* Warrant Date 01/01/2017

Betty Jane Horning, Collector Town of Mansfield 7691 Toad Hollow Rd Little Valley, NY 14755 716-938-9360 716-257-9288

#### TO PAY IN PERSON

Monday 9:30AM-3:30PM Thursday 5PM-8PM Saturday 9AM-1PM At Mansfield Town Hall 7691 Toad Hollow Rd

# SWIS S/B/L ADDRESS & LEGAL DESCRIPTION & CK DIGIT

45.004-1-4.2 046000

Address: 8274 Meacham Hill Rd

Town of: Mansfield Catt-LV Central School:

NYS Tax & Finance School District Code:

240 - Rural res Roll Sect. 1

Parcel Acreage:

32.84 Account No. 0660

**Bank Code** 

CNTY 21,300,484 **Estimated State Aid:** 

120,000

100.00

120,000

TOWN 143,891

PROPERTY TAXPAYER'S BILL OF RIGHTS

King Joseph P

King Avis A PO Box 808

The Total Assessed Value of this property is:

The Uniform Percentage of Value used to establish assessments in your municipality was:

Ellicottville, NY 14731

The assessor estimates the Full Market Value of this property as of July 1, 2015 was:

If you feel your assessment is too high, you have the right to seek a reduction in the future. For further information, please talk to your assessor or go to www.cattco.org/real\_property. Please note that the period for filing complaints on the above assessment has passed.

For more information, call your assessor at 716/307-3959

Value Tax Purpose Full Value Estimate Value Exemption Exemption Tax Purpose Full Value Estimate

PROPERTY TAXES <u>Taxing Purpose</u>	<u>S</u>	Total Tax Levy	% Change From <u>Prior Year</u>	Taxable Assessed Value or Units	Rates per \$1000 or per Unit	Tax Amount
County Tax - 2017		54,596,538	2.2	120,000.00	12.855235	1,542.63
Town Tax - 2017		609,801	10.4	120,000.00	5.099040	611.88
Fire	TOTAL	55,000	1.0	120,000.00	1.249200	149.90
If 65 or over, and this is your primary residence, you may be						
eligible for a Sr. Citizen exemption. You must apply by 3/1.						

Property description(s): 44 04 07

renaity/interest	Amount	Total Due
0.00	2,304.41	2,304.41
23.04	2,304.41	2,327.45
46.09	2,304.41	2,350.50
	<b>0.00</b> 23.04	0.00         2,304.41           23.04         2,304.41

TOTAL TAXES DUE

\$2,304.41

Apply For Third Party Notification By: 11/01/2017

Mansfield

Catt-LV Central

8274 Meacham Hill Rd

CHECK BOX [ ] AND RETURN ENTIRE BILL FOR RECEIPT

2017 TOWN & COUNTY TAXES RECEIVER'S STUB

03/31/2017

Pay By: 01/31/2017 0.00 2.304.41 02/28/2017

23.04

46.09

2,304,41 2,304.41 2,327.45 2,304.41 2,350.50

Bill No. 000477 046000 45.004-1-4.2

**Bank Code** 

TOTAL TAXES DUE

\$2,304.41

King Joseph P King Avis A PO Box 808 Ellicottville, NY 14731

Town of:

School:

Property Address:



\* For Fiscal Year 01/01/2017 to 12/31/2017

\* Warrant Date 01/01/2017

Bill No. Sequence No.

000478 434

Page No. 1 of 1

#### MAKE CHECKS PAYABLE TO:

Betty Jane Horning, Collector Town of Mansfield 7691 Toad Hollow Rd Little Valley, NY 14755 716-938-9360 716-257-9288

#### TO PAY IN PERSON

Monday 9:30AM-3:30PM Thursday 5PM-8PM Saturday 9AM-1PM At Mansfield Town Hall 7691 Toad Hollow Rd

SWIS S/B/L ADDRESS & LEGAL DESCRIPTION & CK DIGIT

45.004-1-5.3 046000 Address: Meacham Hill Rd

Town of: Mansfield Ellicottville Cent School:

NYS Tax & Finance School District Code:

323 - Vacant rural Roll Sect. 1

31.90

Parcel Acreage: Account No. 0936

**Bank Code** 

**Estimated State Aid:** 

30.500

CNTY 21,300,484

TOWN 143,891

PROPERTY TAXPAYER'S BILL OF RIGHTS

King Joseph P

Ellicottville, NY 14731

King Avis A PO Box 808

The Total Assessed Value of this property is:

The Uniform Percentage of Value used to establish assessments in your municipality was: 100.00 The assessor estimates the Full Market Value of this property as of July 1, 2015 was: 30.500

If you feel your assessment is too high, you have the right to seek a reduction in the future. For further information, please talk to your assessor or go to www.cattco.org/real\_property. Please note that the period for filing complaints

on the above assessment has passed.

For more information, call your assessor at 716/307-3959

Value Tax Purpose Full Value Estimate Value Exemption Exemption Tax Purpose Full Value Estimate

PROPERTY TAXE Taxing Purpose	<u>s</u>	<u>Total Tax Levy</u>	% Change From <u>Prior Year</u>	Taxable Assessed Value or Units	Rates per \$1000 or per Unit	Tax Amount
County Tax - 2017		54,596,538	2.2	30,500.00	12.855235	392.08
Town Tax - 2017		609,801	10.4	30,500.00	5.099040	155.52
Fire	TOTAL	55,000	1.0	30,500.00	1.249200	38.10
If 65 or over, and this is your primary residence, you may be						
eligible for a Sr. Citizen exemption. You must apply by 3/1.						

Property description(s): 44 04 07

Penalty/Interest	Amount	<u> 1 otal Due</u>
0.00	585.70	585.70
5.86	585.70	591.56
11.71	585.70	597.41
	<b>0.00</b> 5.86	5.86 585.70

TOTAL TAXES DUE

\$585.70

Apply For Third Party Notification By: 11/01/2017

#### CHECK BOX [ ] AND RETURN ENTIRE BILL FOR RECEIPT

Bill No. 000478 2017 TOWN & COUNTY TAXES 046000 45.004-1-5.3 RECEIVER'S STUB Mansfield Town of: Pay By: 01/31/2017 **Bank Code** 0.00 585.70 585.70 School: Ellicottville Cent 02/28/2017 5.86 585.70 591.56 Property Address: Meacham Hill Rd TOTAL TAXES DUE 03/31/2017 585.70 597.41 11.71 \$585.70

King Joseph P King Avis A PO Box 808 Ellicottville, NY 14731



\* For Fiscal Year 01/01/2017 to 12/31/2017

King Keith

King Irene PO Box 53

PROPERTY TAXPAYER'S BILL OF RIGHTS

Salamanca, Ny 14779

\* Warrant Date 01/01/2017

Bill No. Sequence No. Page No.

000479 435

1 of 1

SWIS S/B/L ADDRESS & LEGAL DESCRIPTION & CK DIGIT

6006 Dublin Hollow Rd

MAKE CHECKS PAYABLE TO:

Betty Jane Horning, Collector Town of Mansfield 7691 Toad Hollow Rd Little Valley, NY 14755 716-938-9360 716-257-9288

TO PAY IN PERSON Monday 9:30AM-3:30PM Thursday 5PM-8PM Saturday 9AM-1PM At Mansfield Town Hall 7691 Toad Hollow Rd

Catt-LV Central School: NYS Tax & Finance School District Code:

54.002-1-36.2

Mansfield

311 - Res vac land Roll Sect. 1 Parcel Acreage: 1.86

Account No.

**Bank Code** 

046000

Address:

Town of:

CNTY 21,300,484 **Estimated State Aid:** 

100.00

7,500

TOWN 143,891 7,500

The Total Assessed Value of this property is: The Uniform Percentage of Value used to establish assessments in your municipality was: The assessor estimates the Full Market Value of this property as of July 1, 2015 was:

If you feel your assessment is too high, you have the right to seek a reduction in the future. For further information, please talk to your assessor or go to www.cattco.org/real\_property. Please note that the period for filing complaints on the above assessment has passed.

Value Tax Purpose Full Value Estimate Value Exemption Exemption Tax Purpose Full Value Estimate

PROPERTY TAXES		% Change From	Taxable Assessed Value or Units	Rates per \$1000		
Taxing Purpose	Total Tax Levy	Prior Year	Tunuse Tassessed Value of Chills	or per Unit	Tax Amount	
County Tax - 2017	54,596,538	2.2	7,500.00	12.855235	96.41	
Town Tax - 2017	609,801	10.4	7,500.00	5.099040	38.24	
L.v. Fire Protection TOTAL	21,500	0.0	7,500.00	.696210	5.22	
If 65 or over, and this is your primary residence, you may be						
eligible for a Sr. Citizen exempti	on. You must apply by 3/1.					

Ff 228.00 Property description(s): 33 04 07

For more information, call your assessor at 716/307-3959

PENALTY SCHEDULE	Penaity/Interest	Amount	<u> 1 otal Due</u>
Due By: 01/31/2017	0.00	139.87	139.87
02/28/2017	1.40	139.87	141.27
03/31/2017	2.80	139.87	142.67

TOTAL TAXES DUE

\$139.87

Apply For Third Party Notification By: 11/01/2017

#### CHECK BOX [ ] AND RETURN ENTIRE BILL FOR RECEIPT

Bill No. 000479 2017 TOWN & COUNTY TAXES 046000 54.002-1-36.2 RECEIVER'S STUB Mansfield Town of: Pay By: 01/31/2017 **Bank Code** 0.00 139.87 139.87 School: Catt-LV Central 02/28/2017 1.40 139.87 141.27 Property Address: 6006 Dublin Hollow Rd TOTAL TAXES DUE 03/31/2017 2.80 139.87 142.67 \$139.87

King Keith King Irene PO Box 53 Salamanca, Ny 14779



\* For Fiscal Year 01/01/2017 to 12/31/2017

\* Warrant Date 01/01/2017

Bill No. Sequence No.

000480 436

Page No.

1 of 1

## MAKE CHECKS PAYABLE TO:

Betty Jane Horning, Collector Town of Mansfield 7691 Toad Hollow Rd Little Valley, NY 14755 716-938-9360 716-257-9288

#### TO PAY IN PERSON

Monday 9:30AM-3:30PM Thursday 5PM-8PM Saturday 9AM-1PM At Mansfield Town Hall 7691 Toad Hollow Rd

SWIS S/B/L ADDRESS & LEGAL DESCRIPTION & CK DIGIT

45.014-1-12 046000

Address: 6930 Toad Hollow Rd

Town of: Mansfield Catt-LV Central School:

NYS Tax & Finance School District Code:

9,100

9,100

100.00

311 - Res vac land Roll Sect. 1

Parcel Acreage: Account No.

3.00

**Bank Code** 

**Estimated State Aid:** 

CNTY 21,300,484

TOWN 143,891

PROPERTY TAXPAYER'S BILL OF RIGHTS

Kinney James

Kinney Kathleen 2 Walpole Pl

Tonawanda, NY 14150

The Total Assessed Value of this property is:

The Uniform Percentage of Value used to establish assessments in your municipality was:

The assessor estimates the Full Market Value of this property as of July 1, 2015 was:

If you feel your assessment is too high, you have the right to seek a reduction in the future. For further information, please talk to your assessor or go to www.cattco.org/real\_property. Please note that the period for filing complaints

on the above assessment has passed.

For more information, call your assessor at 716/307-3959

Value Tax Purpose Full Value Estimate Value Exemption Exemption Tax Purpose Full Value Estimate

PROPERTY TAXES Taxing Purpose	Total Tax Levy	% Change From Prior Year	<b>Taxable Assessed Value or Units</b>	Rates per \$1000 or per Unit	Tax Amount	
	<del></del>			<del></del>		
County Tax - 2017	54,596,538	2.2	9,100.00	12.855235	116.98	
Town Tax - 2017	609,801	10.4	9,100.00	5.099040	46.40	
L.v. Fire Protection TOTAL	21,500	0.0	9,100.00	.696210	6.34	
If 65 or over, and this is your primary residence, you may be						
eligible for a Sr. Citizen exemp	tion. You must apply by 3/1.					

Property description(s): 52 04 07 Indian Village Sub Div

PENALTY SCHEDULE	Penaity/Interest	<u>Amount</u>	Total Due
Due By: 01/31/2017	0.00	169.72	169.72
02/28/2017	1.70	169.72	171.42
03/31/2017	3.39	169.72	173.11

TOTAL TAXES DUE

\$169.72

Apply For Third Party Notification By: 11/01/2017

#### CHECK BOX [ ] AND RETURN ENTIRE BILL FOR RECEIPT

Bill No. 000480 2017 TOWN & COUNTY TAXES 046000 RECEIVER'S STUB 45.014-1-12 Mansfield Town of: 169.72 Bank Code Pay By: 01/31/2017 0.00 169.72 School: Catt-LV Central 02/28/2017 1.70 169.72 171.42 Property Address: 6930 Toad Hollow Rd TOTAL TAXES DUE 03/31/2017 169.72 173.11 3.39 \$169.72

Kinney James Kinney Kathleen 2 Walpole Pl Tonawanda, NY 14150



\* For Fiscal Year 01/01/2017 to 12/31/2017

\* Warrant Date 01/01/2017

Bill No. Sequence No.

000481 437

Page No. 1 of 1

## MAKE CHECKS PAYABLE TO:

Betty Jane Horning, Collector Town of Mansfield 7691 Toad Hollow Rd Little Valley, NY 14755 716-938-9360 716-257-9288

#### TO PAY IN PERSON

Monday 9:30AM-3:30PM Thursday 5PM-8PM Saturday 9AM-1PM At Mansfield Town Hall 7691 Toad Hollow Rd

Kipin Richard Kipin Tracey PO Box 454

Erin, Ont, Canada N0B 1TO

#### SWIS S/B/L ADDRESS & LEGAL DESCRIPTION & CK DIGIT

55.001-1-4.6 046000

Address: 6549 Woodard Rd

Town of: Mansfield Ellicottville Cent School:

NYS Tax & Finance School District Code:

103,100

100.00

103,100

210 - 1 Family Res Roll Sect. 1 5.31

Parcel Acreage: Account No.

**Estimated State Aid:** 

**Bank Code** 

CNTY 21,300,484

TOWN 143,891

#### PROPERTY TAXPAYER'S BILL OF RIGHTS

The Total Assessed Value of this property is:

The Uniform Percentage of Value used to establish assessments in your municipality was: The assessor estimates the Full Market Value of this property as of July 1, 2015 was:

If you feel your assessment is too high, you have the right to seek a reduction in the future. For further information, please talk to your assessor or go to www.cattco.org/real\_property. Please note that the period for filing complaints

on the above assessment has passed.

Exemption	Value	Tax Purpose	Full Value Estimate	Exemption	Value	Tax Purpose	Full Value Estimate
Exchiption	v aruc	Tux Turpose	I dii value Estillate	Excliption	v aruc	Tax Turpose	Tull value Estillate

PROPERTY TAXES <u>Taxing Purpose</u>	Total Tax Levy	% Change From <u>Prior Year</u>	<b>Taxable Assessed Value or Units</b>	Rates per \$1000 or per Unit	Tax Amount		
County Tax - 2017	54,596,538	2.2	103,100.00	12.855235	1,325.37		
Town Tax - 2017	609,801	10.4	103,100.00	5.099040	525.71		
School Relevy					952.00		
Evil Fire Protection TOTAL	24,291	0.0	103,100.00	.525293	54.16		
If 65 or over, and this is your primary residence, you may be							
eligible for a Sr. Citizen exemption. You must apply by 3/1.							
For more information, call your assessor at 716/307-3959							

Property description(s): 11 04 07

Penaity/Interest	Amount	<u> 1 otal Due</u>
0.00	2,857.24	2,857.24
28.57	2,857.24	2,885.81
57.14	2,857.24	2,914.38
	<b>0.00</b> 28.57	0.00         2,857.24           28.57         2,857.24

TOTAL TAXES DUE

\$2,857.24

Apply For Third Party Notification By: 11/01/2017

6549 Woodard Rd

2,857,24

2,885.81

2,914.38

#### CHECK BOX [ ] AND RETURN ENTIRE BILL FOR RECEIPT

2017 TOWN & COUNTY TAXES RECEIVER'S STUB Mansfield Town of: School: Ellicottville Cent

Pay By: 01/31/2017 0.00 02/28/2017 28.57

03/31/2017

2,857,24 2,857.24 57.14 2,857.24

Bill No. 000481 046000 55.001-1-4.6

**Bank Code** 

TOTAL TAXES DUE

\$2,857.24

Kipin Richard Kipin Tracey PO Box 454 Erin, Ont, Canada N0B 1TO

Property Address:



\* For Fiscal Year 01/01/2017 to 12/31/2017

Bill No. Sequence No.

000482 438

Page No. 1 of 1

MAKE CHECKS PAYABLE TO:

\* Warrant Date 01/01/2017

Betty Jane Horning, Collector Town of Mansfield 7691 Toad Hollow Rd Little Valley, NY 14755 716-938-9360 716-257-9288

#### TO PAY IN PERSON

Monday 9:30AM-3:30PM Thursday 5PM-8PM Saturday 9AM-1PM At Mansfield Town Hall 7691 Toad Hollow Rd

Kipin Richard Kipin Tracey PO Box 454

Erin, Ont. Canada N0B 1TO

#### SWIS S/B/L ADDRESS & LEGAL DESCRIPTION & CK DIGIT

046000 55.001-1-4.10

Address: Woodard Rd (Off)

Town of: Mansfield Ellicottville Cent School:

NYS Tax & Finance School District Code:

2,100

2,100

100.00

314 - Rural vac<10 Roll Sect. 1 **Parcel Dimensions:** 49.50 X 364.10

**Estimated State Aid:** 

Account No.

**Bank Code** 

CNTY 21,300,484

TOWN 143,891

#### PROPERTY TAXPAYER'S BILL OF RIGHTS

The Total Assessed Value of this property is:

The Uniform Percentage of Value used to establish assessments in your municipality was: The assessor estimates the Full Market Value of this property as of July 1, 2015 was:

If you feel your assessment is too high, you have the right to seek a reduction in the future. For further information, please talk to your assessor or go to www.cattco.org/real\_property. Please note that the period for filing complaints on the above assessment has passed.

Exemption	Value	Tax Purpose	Full Value Estimate	Exemption	Value	Tax Purpose	Full Value Estimate
Exchiption	v aruc	Tux Turpose	I dii value Estillate	Excliption	v aruc	Tax Turpose	Tull value Estillate

PROPERTY TAXES		% Change From	Taxable Assessed Value or Units	Rates per \$1000			
Taxing Purpose	Total Tax Levy	Prior Year		or per Unit	Tax Amount		
County Tax - 2017	54,596,538	2.2	2,100.00	12.855235	27.00		
Town Tax - 2017	609,801	10.4	2,100.00	5.099040	10.71		
School Relevy					19.40		
Evil Fire Protection TOTAL	24,291	0.0	2,100.00	.525293	1.10		
If 65 or over, and this is your primary residence, you may be							
eligible for a Sr. Citizen exemption. You must apply by 3/1.							
For more information, call your assessor at 716/307-3959							

Taxes from one or more prior levies remain due and owing. For payment information contact the County Treasurers

Office at 716/701-3296 or 716/938-2290.

CONTINUED FAILURE TO PAY ALL OF THE TAXES LEVIED AGAINST THE PROPERTY WILL RESULT IN THE LOSS OF YOUR PROPERTY.

Property description(s): 11 04 07

PENALTY SCHEDULE	Penalty/Interest	<u>Amount</u>	Total Due	TOTAL
Due By: 01/31/2017	0.00	58.21	58.21	TOTAL '
02/28/2017	0.58	58.21	58.79	
03/31/2017	1.16	58.21	59.37	

TAXES DUE

\$58.21

\*\* Prior Taxes Due \*\*

Apply For Third Party Notification By: 11/01/2017

#### CHECK BOX [ ] AND RETURN ENTIRE BILL FOR RECEIPT

Bill No. 000482 2017 TOWN & COUNTY TAXES 046000 55.001-1-4.10 RECEIVER'S STUB Mansfield Town of: Pay By: 01/31/2017 **Bank Code** 0.00 58.21 58.21 School: Ellicottville Cent 02/28/2017 0.58 58.21 58.79 TOTAL TAXES DUE Property Address: Woodard Rd (Off) 03/31/2017 58.21 59.37 1.16 \$58.21

Kipin Richard Kipin Tracey PO Box 454

Erin, Ont, Canada N0B 1TO



The assessor estimates the Full Market Value of this property as of July 1, 2015 was:

\* For Fiscal Year 01/01/2017 to 12/31/2017

MAKE CHECKS PAYABLE TO:

\* Warrant Date 01/01/2017

Bill No. Sequence No.

000483 439

Page No. 1 of 1

#### TO PAY IN PERSON

Betty Jane Horning, Collector Town of Mansfield 7691 Toad Hollow Rd Little Valley, NY 14755 716-938-9360 716-257-9288

Monday 9:30AM-3:30PM Thursday 5PM-8PM Saturday 9AM-1PM At Mansfield Town Hall 7691 Toad Hollow Rd

Kirst Karen A Kirst Donald D 4840 McKinley Pkwy Lot #9 Hamburg, NY 14075

SWIS S/B/L ADDRESS & LEGAL DESCRIPTION & CK DIGIT

55.001-1-16.24 046000

Address: 23 Dublin Meadows Rd

Town of: Mansfield Ellicottville Cent School:

NYS Tax & Finance School District Code:

210 - 1 Family Res Roll Sect. 1

Parcel Acreage: 2.00

Account No.

**Bank Code** 

CNTY 21,300,484 **Estimated State Aid:** 

TOWN 143,891

165,000 The Uniform Percentage of Value used to establish assessments in your municipality was:

100.00 165,000

If you feel your assessment is too high, you have the right to seek a reduction in the future. For further information, please talk to your assessor or go to www.cattco.org/real\_property. Please note that the period for filing complaints

on the above assessment has passed.

For more information, call your assessor at 716/307-3959

PROPERTY TAXPAYER'S BILL OF RIGHTS

The Total Assessed Value of this property is:

Value Tax Purpose Full Value Estimate Value Exemption Exemption Tax Purpose Full Value Estimate

PROPERTY TAXES		% Change From	Taxable Assessed Value or Units	Rates per \$1000		
Taxing Purpose	Total Tax Levy	Prior Year		or per Unit	Tax Amount	
County Tax - 2017	54,596,538	2.2	165,000.00	12.855235	2,121.11	
Town Tax - 2017	609,801	10.4	165,000.00	5.099040	841.34	
L.v. Fire Protection TO	TAL 21,500	0.0	165,000.00	.696210	114.87	
If 65 or over, and this is your primary residence, you may be						
eligible for a Sr. Citizen exemption. You must apply by 3/1.						

Property description(s): 17 04 07

PENALTY SCHEDULE	Penalty/Interest	<u>Amount</u>	<u> 1 otal Due</u>
Due By: 01/31/2017	0.00	3,077.32	3,077.32
02/28/2017	30.77	3,077.32	3,108.09
03/31/2017	61.55	3,077.32	3,138.87

TOTAL TAXES DUE

\$3,077.32

Apply For Third Party Notification By: 11/01/2017

CHECK BOX [ ] AND RETURN ENTIRE BILL FOR RECEIPT

Bill No. 000483 2017 TOWN & COUNTY TAXES 046000 55.001-1-16.24 RECEIVER'S STUB Mansfield Town of: Pay By: 01/31/2017 **Bank Code** 0.00 3,077,32 3.077.32 School: Ellicottville Cent 02/28/2017 30.77 3,077.32 3,108.09 Property Address: 23 Dublin Meadows Rd TOTAL TAXES DUE 03/31/2017 3,077.32 3,138.87 61.55 \$3,077.32

Kirst Karen A Kirst Donald D 4840 McKinley Pkwy Lot #9 Hamburg, NY 14075



\* For Fiscal Year 01/01/2017 to 12/31/2017

\* Warrant Date 01/01/2017

Bill No. Sequence No. Page No. 000484 440

440 1 of 1

## MAKE CHECKS PAYABLE TO:

Betty Jane Horning, Collector Town of Mansfield 7691 Toad Hollow Rd Little Valley, NY 14755 716-938-9360 716-257-9288

#### TO PAY IN PERSON

Monday 9:30AM-3:30PM Thursday 5PM-8PM Saturday 9AM-1PM At Mansfield Town Hall 7691 Toad Hollow Rd

## SWIS S/B/L ADDRESS & LEGAL DESCRIPTION & CK DIGIT

046000 55.001-1-4.2Address: Woodard RdTown of: MansfieldSchool: Ellicottville Cent

NYS Tax & Finance School District Code:

311 - Res vac land Roll Sect. 1

12.10

Parcel Acreage:

Account No. 0693

Bank Code

**Estimated State Aid:** CN1

12,100

100.00

12,100

CNTY 21,300,484 TOWN 143,891

PROPERTY TAXPAYER'S BILL OF RIGHTS

Klahn Jesse L

Little Valley, NY 14755

PO Box 11

The Total Assessed Value of this property is:

The Uniform Percentage of Value used to establish assessments in your municipality was:

The assessor estimates the Full Market Value of this property as of July 1, 2015 was:

If you feel your assessment is too high, you have the right to seek a reduction in the future. For further information, please talk to your assessor or go to www.cattco.org/real\_property. Please note that the period for filing complaints on the above assessment has passed.

Exemption Value Tax Purpose Full Value Estimate Exemption Value Tax Purpose Full Value Estimate

PROPERTY TAXES	_		% Change From	Taxable Assessed Value or Units	Rates per_\$1000	
Taxing Purpose	<u>To</u>	otal Tax Levy	<u>Prior Year</u>		<u>or per Unit</u>	Tax Amount
County Tax - 2017		54,596,538	2.2	12,100.00	12.855235	155.55
Town Tax - 2017		609,801	10.4	12,100.00	5.099040	61.70
Evil Fire Protection T	ΓΟΤΑL	24,291	0.0	12,100.00	.525293	6.36
If 65 or over, and this is your primary residence, you may be						
eligible for a Sr. Citizen exemption. You must apply by 3/1.						
For more information, call your assessor at 716/307-3959						

Ff 1040.00 Property description(s): 10/18 04 07 PENALTY SCHEDULE Penalty/Interest Amount **Total Due** Due By: 01/31/2017 0.00 223.61 223.61 02/28/2017 223.61 225.85 2.24 03/31/2017 4.47 223.61 228.08

TOTAL TAXES DUE

\$223.61

Apply For Third Party Notification By: 11/01/2017

Taxes paid by \_\_\_\_\_CA CF

#### CHECK BOX [ ] AND RETURN ENTIRE BILL FOR RECEIPT

Bill No. 000484 2017 TOWN & COUNTY TAXES 046000 55.001-1-4.2 RECEIVER'S STUB Mansfield Town of: Pay By: 01/31/2017 **Bank Code** 0.00 223.61 223.61 School: Ellicottville Cent 02/28/2017 2.24 223.61 225.85 Property Address: Woodard Rd TOTAL TAXES DUE 03/31/2017 4.47 223.61 228.08 \$223.61

Klahn Jesse L PO Box 11

Little Valley, NY 14755



\* For Fiscal Year 01/01/2017 to 12/31/2017

\* Warrant Date 01/01/2017

Bill No. Sequence No. Page No. 000485 441

441 1 of 1

SWIS S/B/L ADDRESS & LEGAL DESCRIPTION & CK DIGIT

**MAKE CHECKS PAYABLE TO:** 

Betty Jane Horning, Collector Town of Mansfield 7691 Toad Hollow Rd Little Valley, NY 14755 716-938-9360 716-257-9288 TO PAY IN PERSON
Monday 9:30AM-3:30PM

Thursday 5PM-8PM Saturday 9AM-1PM At Mansfield Town Hall 7691 Toad Hollow Rd

Klahn Reggie R klahn Mary J 6503 Woodard Rd PO Box 167 Ellicottville, NY 14731 046000 46.003-1-41.2

Address: 6503 Woodard Rd
Town of: Mansfield
School: Ellicottville Cent

NYS Tax & Finance School District Code:

190,000

240 - Rural res Roll Sect. 1

Parcel Acreage: Account No. 0716

account No. 0/10

Bank Code

**Estimated State Aid:** CNTY 21,300,484

61.70

TOWN 143,891

PROPERTY TAXPAYER'S BILL OF RIGHTS
The Total Assessed Value of this property is:

For more information, call your assessor at 716/307-3959

The **Uniform Percentage of Value** used to establish assessments in your municipality was: 100.00
The assessor estimates the **Full Market Value** of this property **as of July 1, 2015 was:** 190,000

If you feel your assessment is too high, you have the right to seek a reduction in the future. For further information, please talk to your assessor or go to www.cattco.org/real\_property. Please note that the period for filing complaints on the above assessment has passed.

Exemption Value Tax Purpose Full Value Estimate Exemption Value Tax Purpose Full Value Estimate

PROPERTY TAXES <u>Taxing Purpose</u>	Total Tax Levy	% Change From <u>Prior Year</u>	Taxable Assessed Value or Units	Rates per \$1000 or per Unit	Tax Amount		
County Tax - 2017	54,596,538	2.2	190,000.00	12.855235	2,442.49		
Town Tax - 2017	609,801	10.4	190,000.00	5.099040	968.82		
Evil Fire Protection TOTAL	24,291	0.0	190,000.00	.525293	99.81		
If 65 or over, and this is your primary residence, you may be							
eligible for a Sr. Citizen exemption. You must apply by 3/1							

Property of	description(s): 18/	19 04 07 L/p	978-91	Ff 1113.00
PENALT	Y SCHEDULE	Penalty/Interest	<b>Amount</b>	<b>Total Due</b>
Due By:	01/31/2017	0.00	3,511.12	3,511.12
	02/28/2017	35.11	3,511.12	3,546.23
	03/31/2017	70.22	3.511.12	3,581,34

TOTAL TAXES DUE

\$3,511.12

Apply For Third Party Notification By: 11/01/2017

Taxes paid by \_\_\_\_\_CA CH

#### CHECK BOX [ ] AND RETURN ENTIRE BILL FOR RECEIPT

Bill No. 000485 2017 TOWN & COUNTY TAXES 046000 46.003-1-41.2 RECEIVER'S STUB Mansfield Town of: Pay By: 01/31/2017 **Bank Code** 0.00 3.511.12 3,511.12 School: Ellicottville Cent 02/28/2017 35.11 3,511.12 3,546.23 Property Address: 6503 Woodard Rd TOTAL TAXES DUE 03/31/2017 70.22 3,511.12 3,581.34 \$3,511.12

Klahn Reggie R klahn Mary J 6503 Woodard Rd PO Box 167 Ellicottville, NY 14731



\* For Fiscal Year 01/01/2017 to 12/31/2017

\* Warrant Date 01/01/2017

Bill No. Sequence No.

000486 442

Page No. 1 of 1

## MAKE CHECKS PAYABLE TO:

Betty Jane Horning, Collector Town of Mansfield 7691 Toad Hollow Rd Little Valley, NY 14755 716-938-9360 716-257-9288

#### TO PAY IN PERSON

Monday 9:30AM-3:30PM Thursday 5PM-8PM Saturday 9AM-1PM At Mansfield Town Hall 7691 Toad Hollow Rd

## SWIS S/B/L ADDRESS & LEGAL DESCRIPTION & CK DIGIT

46.003-1-20.2 046000

Address: Ellicottville-Maples Rd

Town of: Mansfield Ellicottville Cent School:

NYS Tax & Finance School District Code:

323 - Vacant rural Roll Sect. 1

43.10

Parcel Acreage:

Account No.

**Bank Code** 

CNTY 21,300,484 **Estimated State Aid:** 68,500

100.00

68,500

TOWN 143,891

PROPERTY TAXPAYER'S BILL OF RIGHTS

Klenk Alvin H

403 Gull Lndg Buffalo, NY 14202

The Total Assessed Value of this property is:

For more information, call your assessor at 716/307-3959

The Uniform Percentage of Value used to establish assessments in your municipality was: The assessor estimates the Full Market Value of this property as of July 1, 2015 was:

If you feel your assessment is too high, you have the right to seek a reduction in the future. For further information, please talk to your assessor or go to www.cattco.org/real\_property. Please note that the period for filing complaints on the above assessment has passed.

Value Tax Purpose Full Value Estimate Value Exemption Exemption Tax Purpose Full Value Estimate

PROPERTY TAXES			% Change From	Taxable Assessed Value or Units	Rates per \$1000	
Taxing Purpose		Total Tax Levy	Prior Year		or per Unit	Tax Amount
County Tax - 2017		54,596,538	2.2	68,500.00	12.855235	880.58
Town Tax - 2017		609,801	10.4	68,500.00	5.099040	349.28
<b>Evil Fire Protection</b>	TOTAL	24,291	0.0	68,500.00	.525293	35.98
If 65 or over, and this is your primary residence, you may be						
eligible for a Sr. Citizen exemption. You must apply by 3/1.						

Property description(s): 04 04 07

Penalty/Interest	<u>Amount</u>	Total Due
0.00	1,265.84	1,265.84
12.66	1,265.84	1,278.50
25.32	1,265.84	1,291.16
	<b>0.00</b> 12.66	0.00         1,265.84           12.66         1,265.84

TOTAL TAXES DUE

\$1,265.84

Apply For Third Party Notification By: 11/01/2017

#### CHECK BOX [ ] AND RETURN ENTIRE BILL FOR RECEIPT

Bill No. 000486 2017 TOWN & COUNTY TAXES 046000 46.003-1-20.2 RECEIVER'S STUB Mansfield Town of: Pay By: 01/31/2017 **Bank Code** 0.00 1.265.84 1,265.84 School: Ellicottville Cent 02/28/2017 12.66 1,265.84 1,278.50 Property Address: TOTAL TAXES DUE Ellicottville-Maples Rd 03/31/2017 25.32 1,265.84 1,291.16 \$1,265.84

Klenk Alvin H 403 Gull Lndg Buffalo, NY 14202



\* For Fiscal Year 01/01/2017 to 12/31/2017

\* Warrant Date 01/01/2017

Bill No. Sequence No. Page No.

000487 443

1 of 1

#### MAKE CHECKS PAYABLE TO:

Betty Jane Horning, Collector Town of Mansfield 7691 Toad Hollow Rd Little Valley, NY 14755 716-938-9360 716-257-9288

#### TO PAY IN PERSON

Monday 9:30AM-3:30PM Thursday 5PM-8PM Saturday 9AM-1PM At Mansfield Town Hall 7691 Toad Hollow Rd

## SWIS S/B/L ADDRESS & LEGAL DESCRIPTION & CK DIGIT

46.003-1-10.2 046000

Address: Hencoop Hollow Rd

Town of: Mansfield Ellicottville Cent School:

NYS Tax & Finance School District Code:

210 - 1 Family Res Roll Sect. 1

Parcel Acreage: 4.84

Account No.

**Bank Code** 

CNTY 21,300,484 **Estimated State Aid:** 

TOWN 143,891

#### PROPERTY TAXPAYER'S BILL OF RIGHTS

Kloc Joseph

Kloc Karen

40 Buffalo Creek Rd

Elma, NY 14059

The Total Assessed Value of this property is:

206,400 The Uniform Percentage of Value used to establish assessments in your municipality was: 100.00 The assessor estimates the Full Market Value of this property as of July 1, 2015 was: 206,400

If you feel your assessment is too high, you have the right to seek a reduction in the future. For further information, please talk to your assessor or go to www.cattco.org/real\_property. Please note that the period for filing complaints

on the above assessment has passed.

For more information, call your assessor at 716/307-3959

Value Tax Purpose Full Value Estimate Value Exemption Exemption Tax Purpose Full Value Estimate

PROPERTY TAXES		% Change From Taxable Assessed Value or Units	Rates per \$1000			
Taxing Purpose	Total Tax Levy	Prior Year		or per Unit	Tax Amount	
County Tax - 2017	54,596,538	2.2	206,400.00	12.855235	2,653.32	
Town Tax - 2017	609,801	10.4	206,400.00	5.099040	1,052.44	
Evil Fire Protection TOTAL	24,291	0.0	206,400.00	.525293	108.42	
If 65 or over, and this is your primary residence, you may be						
eligible for a Sr. Citizen exemption. You must apply by 3/1.						

Property description(s): 12 04 07

Penaity/Interest	Amount	<u> 1 otai Due</u>
0.00	3,814.18	3,814.18
38.14	3,814.18	3,852.32
76.28	3,814.18	3,890.46
	<b>0.00</b> 38.14	0.00     3,814.18       38.14     3,814.18

TOTAL TAXES DUE

\$3,814.18

Apply For Third Party Notification By: 11/01/2017

#### CHECK BOX [ ] AND RETURN ENTIRE BILL FOR RECEIPT

Bill No. 000487 2017 TOWN & COUNTY TAXES 046000 46.003-1-10.2 RECEIVER'S STUB Mansfield Town of: Pay By: 01/31/2017 **Bank Code** 0.00 3.814.18 3.814.18 School: Ellicottville Cent 02/28/2017 38.14 3,814.18 3,852.32 Property Address: TOTAL TAXES DUE Hencoop Hollow Rd 03/31/2017 76.28 3,814.18 3,890.46 \$3,814.18

Kloc Joseph Kloc Karen 40 Buffalo Creek Rd Elma, NY 14059



\* For Fiscal Year 01/01/2017 to 12/31/2017

\* Warrant Date 01/01/2017

Bill No. Sequence No.

000488 444

Page No. 444

#### **MAKE CHECKS PAYABLE TO:**

Betty Jane Horning, Collector Town of Mansfield 7691 Toad Hollow Rd Little Valley, NY 14755 716-938-9360 716-257-9288

#### TO PAY IN PERSON

Monday 9:30AM-3:30PM Thursday 5PM-8PM Saturday 9AM-1PM At Mansfield Town Hall 7691 Toad Hollow Rd

#### SWIS S/B/L ADDRESS & LEGAL DESCRIPTION & CK DIGIT

046000 46.001-1-21.1

Address: Ellicottville-Maples Rd

**Town of:** Mansfield **School:** Ellicottville Cent

NYS Tax & Finance School District Code:

23,000

100.00

23,000

314 - Rural vac<10 **Roll Sect.** 1

2.15

Parcel Acreage:

Account No. 0147

**Estimated State Aid:** 

Bank Code

CNTY 21,300,484

TOWN 143,891

PROPERTY TAXPAYER'S BILL OF RIGHTS

**Knapp Living Trust** 

Knapp Frederick H 2925 Estey Road

Manlius, NY 13104

The Total Assessed Value of this property is:

The **Uniform Percentage of Value** used to establish assessments in your municipality was:

The assessor estimates the **Full Market Value** of this property **as of July 1, 2015 was:** 

If you feel your assessment is too high, you have the right to seek a reduction in the future. For further information, please talk to your assessor or go to www.cattco.org/real\_property. Please note that the period for filing complaints

on the above assessment has passed.

For more information, call your assessor at 716/307-3959

<u>Exemption</u> <u>Value Tax Purpose</u> <u>Full Value Estimate</u> <u>Exemption</u> <u>Value Tax Purpose</u> <u>Full Value Estimate</u>

PROPERTY TAXES <u>Taxing Purpose</u>		Total Tax Levy	% Change From <u>Prior Year</u>	Taxable Assessed Value or Units	Rates per \$1000 or per Unit	Tax Amount
County Tax - 2017		54,596,538	2.2	23,000.00	12.855235	295.67
Town Tax - 2017		609,801	10.4	23,000.00	5.099040	117.28
Fire	TOTAL	55,000	1.0	23,000.00	1.249200	28.73
If 65 or over, and this is your primary residence, you may be						
eligible for a Sr. Citizen exemption. You must apply by 3/1.						

Property description(s): 21 04 07

PENALTY SCHEDULE	Penaity/Interest	<u>Amount</u>	Total Due
Due By: 01/31/2017	0.00	441.68	441.68
02/28/2017	4.42	441.68	446.10
03/31/2017	8.83	441.68	450.51

TOTAL TAXES DUE

\$441.68

Apply For Third Party Notification By: 11/01/2017

Taxes paid by \_\_\_\_\_CA CH

#### CHECK BOX [ ] AND RETURN ENTIRE BILL FOR RECEIPT

Bill No. 000488 2017 TOWN & COUNTY TAXES 046000 46.001-1-21.1 RECEIVER'S STUB Mansfield Town of: Pay By: 01/31/2017 **Bank Code** 0.00 441.68 441.68 School: Ellicottville Cent 02/28/2017 4.42 441.68 446.10 Property Address: Ellicottville-Maples Rd TOTAL TAXES DUE 450.51 03/31/2017 8.83 441.68 \$441.68

Knapp Living Trust Knapp Frederick H 2925 Estey Road Manlius, NY 13104



\* For Fiscal Year 01/01/2017 to 12/31/2017

\* Warrant Date 01/01/2017

Bill No. Sequence No.

000489 445

Page No. 1 of 1

MAKE CHECKS PAYABLE TO:

Betty Jane Horning, Collector Town of Mansfield 7691 Toad Hollow Rd Little Valley, NY 14755 716-938-9360 716-257-9288

TO PAY IN PERSON

Monday 9:30AM-3:30PM Thursday 5PM-8PM Saturday 9AM-1PM At Mansfield Town Hall 7691 Toad Hollow Rd

SWIS S/B/L ADDRESS & LEGAL DESCRIPTION & CK DIGIT

37.003-1-7 046000

Address: 7825 Crumb Hill Rd

Town of: Mansfield Ellicottville Cent School:

NYS Tax & Finance School District Code:

210 - 1 Family Res Roll Sect. 1

8.38

Parcel Acreage:

Account No.

**Bank Code** 

CNTY 21,300,484 **Estimated State Aid:** 

167,000

100.00

TOWN 143,891

PROPERTY TAXPAYER'S BILL OF RIGHTS

Knauss Marty

Knauss Kristine 174 Highland Ave

Buffalo, NY 14222

The Total Assessed Value of this property is:

The Uniform Percentage of Value used to establish assessments in your municipality was: The assessor estimates the Full Market Value of this property as of July 1, 2015 was: 167,000

If you feel your assessment is too high, you have the right to seek a reduction in the future. For further information, please talk to your assessor or go to www.cattco.org/real\_property. Please note that the period for filing complaints

on the above assessment has passed.

For more information, call your assessor at 716/307-3959

Value Tax Purpose Full Value Estimate Value Exemption Exemption Tax Purpose Full Value Estimate

PROPERTY TAXE	<u>S</u>		% Change From	Taxable Assessed Value or Units	Rates per \$1000	
Taxing Purpose		Total Tax Levy	Prior Year	Tunuse Tassessed Value of Chills	or per Unit	Tax Amount
County Tax - 2017		54,596,538	2.2	167,000.00	12.855235	2,146.82
Town Tax - 2017		609,801	10.4	167,000.00	5.099040	851.54
Fire	TOTAL	55,000	1.0	167,000.00	1.249200	208.62
If 65 or over, and this is your primary residence, you may be						
eligible for a Sr. Citizen exemption. You must apply by 3/1.						

Property description(s): 16/24 04 07

Penalty/Interest	<u>Amount</u>	Total Due
0.00	3,206.98	3,206.98
32.07	3,206.98	3,239.05
64.14	3,206.98	3,271.12
	<b>0.00</b> 32.07	0.00         3,206.98           32.07         3,206.98

TOTAL TAXES DUE

\$3,206.98

Apply For Third Party Notification By: 11/01/2017

Mansfield

Ellicottville Cent

7825 Crumb Hill Rd

CHECK BOX [ ] AND RETURN ENTIRE BILL FOR RECEIPT

2017 TOWN & COUNTY TAXES RECEIVER'S STUB

Pay By: 01/31/2017 0.00 3,206,98 3,206,98 02/28/2017 32.07 3,206.98 03/31/2017 64.14 3,206.98

3,239.05 3,271.12

Bill No. 000489 046000 37.003-1-7

**Bank Code** 

TOTAL TAXES DUE

\$3,206.98

**Knauss Marty** Knauss Kristine 174 Highland Ave Buffalo, NY 14222

Town of:

School:

Property Address:



\* For Fiscal Year 01/01/2017 to 12/31/2017

\* Warrant Date 01/01/2017

Bill No. Sequence No.

000490 446

Page No.

1 of 1

#### MAKE CHECKS PAYABLE TO:

Betty Jane Horning, Collector Town of Mansfield 7691 Toad Hollow Rd Little Valley, NY 14755 716-938-9360 716-257-9288

#### TO PAY IN PERSON

Monday 9:30AM-3:30PM Thursday 5PM-8PM Saturday 9AM-1PM At Mansfield Town Hall 7691 Toad Hollow Rd

## SWIS S/B/L ADDRESS & LEGAL DESCRIPTION & CK DIGIT

36.020-1-9 046000

Address: 7642 California Hill Rd

Town of: Mansfield Catt-LV Central School:

NYS Tax & Finance School District Code:

280 - Res Multiple Roll Sect. 1

Parcel Acreage: Account No.

14.15

**Bank Code** 

CNTY 21,300,484 **Estimated State Aid:** 

57,800

TOWN 143,891

PROPERTY TAXPAYER'S BILL OF RIGHTS

Kocian Jeffrev L

Westlake, OH 44145

Kocian Jean A 25360 Westwood Rd

The Total Assessed Value of this property is:

For more information, call your assessor at 716/307-3959

The Uniform Percentage of Value used to establish assessments in your municipality was:

100.00 The assessor estimates the Full Market Value of this property as of July 1, 2015 was: 57,800

If you feel your assessment is too high, you have the right to seek a reduction in the future. For further information, please talk to your assessor or go to www.cattco.org/real\_property. Please note that the period for filing complaints on the above assessment has passed.

Value Tax Purpose Full Value Estimate Value Exemption Exemption Tax Purpose Full Value Estimate

PROPERTY T Taxing Purpos		Total Tax Levy	% Change From <u>Prior Year</u>	Taxable Assessed Value or Units	Rates per \$1000 or per Unit	Tax Amount
County Tax - 20	)17	54,596,538	2.2	57,800.00	12.855235	743.03
Town Tax - 201	7	609,801	10.4	57,800.00	5.099040	294.72
Fire	TOTAL	55,000	1.0	57,800.00	1.249200	72.20
If 65 or over, and this is your primary residence, you may be						
eligible for a Sr	Citizen exemption	You must apply by 3/1				

Property description(s): 39 04 07

Penalty/Interest	<u>Amount</u>	Total Due
0.00	1,109.95	1,109.95
11.10	1,109.95	1,121.05
22.20	1,109.95	1,132.15
	<b>0.00</b> 11.10	0.00         1,109.95           11.10         1,109.95

TOTAL TAXES DUE

\$1,109.95

Apply For Third Party Notification By: 11/01/2017

#### CHECK BOX [ ] AND RETURN ENTIRE BILL FOR RECEIPT

Bill No. 000490 2017 TOWN & COUNTY TAXES 046000 RECEIVER'S STUB 36.020-1-9 Mansfield Town of: Pay By: 01/31/2017 **Bank Code** 0.00 1.109.95 1.109.95 School: Catt-LV Central 02/28/2017 11.10 1,109.95 1,121.05 Property Address: 7642 California Hill Rd TOTAL TAXES DUE 1,109.95 03/31/2017 22.20 1,132.15 \$1,109.95

Kocian Jeffrey L Kocian Jean A 25360 Westwood Rd Westlake, OH 44145



\* For Fiscal Year 01/01/2017 to 12/31/2017

\* Warrant Date 01/01/2017

Bill No. Sequence No.

000491 447

Page No.

1 of 1

#### MAKE CHECKS PAYABLE TO:

Betty Jane Horning, Collector Town of Mansfield 7691 Toad Hollow Rd Little Valley, NY 14755 716-938-9360 716-257-9288

#### TO PAY IN PERSON

Monday 9:30AM-3:30PM Thursday 5PM-8PM Saturday 9AM-1PM At Mansfield Town Hall 7691 Toad Hollow Rd

## SWIS S/B/L ADDRESS & LEGAL DESCRIPTION & CK DIGIT

046000 45.002-1-40.1 Address: 7179 Kidney Rd Mansfield Town of: Catt-LV Central School:

NYS Tax & Finance School District Code:

270 - Mfg housing Roll Sect. 1

22.80

Parcel Acreage: Account No.

**Bank Code** 

CNTY 21,300,484 **Estimated State Aid:** 142,000

100.00

142,000

TOWN 143,891

PROPERTY TAXPAYER'S BILL OF RIGHTS

Koller Carol G

7179 Kidney Rd Little Valley, NY 14755

The Total Assessed Value of this property is:

The Uniform Percentage of Value used to establish assessments in your municipality was:

The assessor estimates the Full Market Value of this property as of July 1, 2015 was:

If you feel your assessment is too high, you have the right to seek a reduction in the future. For further information, please talk to your assessor or go to www.cattco.org/real\_property. Please note that the period for filing complaints

on the above assessment has passed.

For more information, call your assessor at 716/307-3959

Exemption Exemption	<u>Value Tax Purpose</u> <u>Full Value Estimate</u>	Exemption Value	<u>Tax Purpose</u> <u>Full Value Estimate</u>
Ag Bldg	36,000 CO/TOWN/SCH 36,000	Ag Dist 9,01	2 CO/TOWN/SCH 9,012

PROPERTY TAX Taxing Purpose	<u>ES</u>	Total Tax Levy	% Change From <u>Prior Year</u>	Taxable Assessed Value or Units	Rates per \$1000 or per Unit	Tax Amount
County Tax - 2017		54,596,538	2.2	96,988.00	12.855235	1,246.80
Town Tax - 2017		609,801	10.4	96,988.00	5.099040	494.55
Fire	TOTAL	55,000	1.0	142,000.00	1.249200	177.39
If 65 or over, and the	nis is your prima	ry residence, you may be				
eligible for a Sr. Ci	tizen exemption	. You must apply by 3/1.				

MAY BE SUBJECT TO PAYMENT UNDER AG DIST LAW UNTIL 2020

Property description(s): 45 04 07 Ff 1055.0

Penaity/Interest	Amount	<u> 1 otal Due</u>
0.00	1,918.74	1,918.74
19.19	1,918.74	1,937.93
38.37	1,918.74	1,957.11
	<b>0.00</b> 19.19	0.00 1,918.74 19.19 1,918.74

TOTAL TAXES DUE

\$1,918.74

Apply For Third Party Notification By: 11/01/2017

#### CHECK BOX [ ] AND RETURN ENTIRE BILL FOR RECEIPT

			N & COUNTY T	AXES		Bill No.	000491
Town of:	Mansfield	RECEIV	ER'S STUB			046000	45.002-1-40.1
School:	Catt-LV Central	Pay By: 01/31/2017	0.00	1,918.74	1,918.74	Bank Coo	de
Property Address:	7179 Kidney Rd	02/28/2017	19.19	1,918.74	1,937.93	TOTAL	TAXES DUE
		03/31/2017	38.37	1,918.74	1,957.11		\$1 018 74

Koller Carol G 7179 Kidney Rd Little Valley, NY 14755



\* For Fiscal Year 01/01/2017 to 12/31/2017

\* Warrant Date 01/01/2017

Bill No. Sequence No.

 $000492 \\ 448$ 

Page No. 448

#### **MAKE CHECKS PAYABLE TO:**

Betty Jane Horning, Collector Town of Mansfield 7691 Toad Hollow Rd Little Valley, NY 14755 716-938-9360 716-257-9288

#### TO PAY IN PERSON

Monday 9:30AM-3:30PM Thursday 5PM-8PM Saturday 9AM-1PM At Mansfield Town Hall 7691 Toad Hollow Rd

Kosha Richard Kosha Pamela 211 N Central Ave Springville, NY 14141

#### SWIS S/B/L ADDRESS & LEGAL DESCRIPTION & CK DIGIT

04600045.002-1-14Address:7460 Barse RdTown of:MansfieldSchool:Catt-LV Central

**NYS Tax & Finance School District Code:** 

48,000

100.00

48,000

260 - Seasonal res Roll Sect. 1

Parcel Acreage: 26.00 Account No. 0152

Bank Code

**Estimated State Aid:** 

CNTY 21,300,484

TOWN 143,891

PROPERTY TAXPAYER'S BILL OF RIGHTS

The Total Assessed Value of this property is:

For more information, call your assessor at 716/307-3959

The Uniform Percentage of Value used to establish assessments in your municipality was:

The assessor estimates the Full Market Value of this property as of July 1, 2015 was:

The assessor estimates the Full Market Value of this property as of July 1, 2015 was:

If you feel your assessment is too high you have the right to each a reduction in the five

If you feel your assessment is too high, you have the right to seek a reduction in the future. For further information, please talk to your assessor or go to www.cattco.org/real\_property. Please note that the period for filing complaints on the above assessment has passed.

Exemption Value Tax Purpose Full Value Estimate Exemption Value Tax Purpose Full Value Estimate

PROPERTY TAXES Taxing Purpose		Total Tax Levy	% Change From Prior Year	<b>Taxable Assessed Value or Units</b>	Rates per \$1000 or per Unit	Tax Amount
			<u> </u>		<del></del> _	<del> </del>
County Tax - 2017		54,596,538	2.2	48,000.00	12.855235	617.05
Town Tax - 2017		609,801	10.4	48,000.00	5.099040	244.75
Fire T	OTAL	55,000	1.0	48,000.00	1.249200	59.96
If 65 or over, and this is your primary residence, you may be						
eligible for a Sr. Citizen exemption. You must apply by 3/1.						

Property description(s): 30 04 07

PENALTY SCHEDULE	renaity/interest	Amount	Total Due
Due By: 01/31/2017	0.00	921.76	921.76
02/28/2017	9.22	921.76	930.98
03/31/2017	18.44	921.76	940.20

TOTAL TAXES DUE

\$921.76

Apply For Third Party Notification By: 11/01/2017

Taxes paid by \_\_\_\_\_CA CH

#### CHECK BOX [ ] AND RETURN ENTIRE BILL FOR RECEIPT

Bill No. 000492 2017 TOWN & COUNTY TAXES 046000 RECEIVER'S STUB 45.002-1-14 Mansfield Town of: Pay By: 01/31/2017 **Bank Code** 0.00 921.76 921.76 School: Catt-LV Central 02/28/2017 9.22 921.76 930.98 Property Address: 7460 Barse Rd TOTAL TAXES DUE 03/31/2017 18.44 921.76 940.20 \$921.76

Kosha Richard Kosha Pamela 211 N Central Ave Springville, NY 14141



\* For Fiscal Year 01/01/2017 to 12/31/2017

\* Warrant Date 01/01/2017

Bill No. Sequence No.

000493

Page No. 449

## MAKE CHECKS PAYABLE TO:

Betty Jane Horning, Collector Town of Mansfield 7691 Toad Hollow Rd Little Valley, NY 14755 716-938-9360 716-257-9288

#### TO PAY IN PERSON

Monday 9:30AM-3:30PM Thursday 5PM-8PM Saturday 9AM-1PM At Mansfield Town Hall 7691 Toad Hollow Rd SWIS S/B/L ADDRESS & LEGAL DESCRIPTION & CK DIGIT

046000 54.001-3-9.5

Address: 6206 Kahler Hill Rd

Town of: Mansfield School: Catt-LV Central

NYS Tax & Finance School District Code:

280,000

100.00

280,000

240 - Rural res Roll Sect. 1

Parcel Acreage: 161.07 Account No. 0898

Count No. 002

**Bank Code** 

**Estimated State Aid:** 

CNTY 21,300,484

TOWN 143,891

PROPERTY TAXPAYER'S BILL OF RIGHTS
The Total Assessed Value of this property is:

Kowalski Paul D

Kowalski Bonnie Lou 6206 Kahler Hill Rd

Little Valley, NY 14755

The Total Assessed Value of this property is:

The **Uniform Percentage of Value** used to establish assessments in your municipality was:

The assessor estimates the **Full Market Value** of this property **as of July 1, 2015 was:** 

If you feel your assessment is too high, you have the right to seek a reduction in the future. For further information, please talk to your assessor or go to www.cattco.org/real\_property. Please note that the period for filing complaints

on the above assessment has passed.

For more information, call your assessor at 716/307-3959

**Exemption** Value Tax Purpose Full Value Estimate **Exemption** Value Tax Purpose Full Value Estimate

PROPERTY TAXES Taxing Purpose	Total Tax Levy	% Change From Prior Year	Taxable Assessed Value or Units	Rates per \$1000 or per Unit	Tax Amount
				<u></u>	<del></del>
County Tax - 2017	54,596,538	2.2	280,000.00	12.855235	3,599.47
Town Tax - 2017	609,801	10.4	280,000.00	5.099040	1,427.73
L.v. Fire Protection TOTAL	21,500	0.0	280,000.00	.696210	194.94
If 65 or over, and this is your primary residence, you may be					
eligible for a Sr. Citizen exemption. You must apply by 3/1.					

Property description(s): 49/57 04 07

PENALTY SCHEDULE	renaity/interest	Amount	Total Due
Due By: 01/31/2017	0.00	5,222.14	5,222.14
02/28/2017	52.22	5,222.14	5,274.36
03/31/2017	104.44	5,222.14	5,326.58

TOTAL TAXES DUE

\$5,222.14

Apply For Third Party Notification By: 11/01/2017

Taxes paid by \_\_\_\_\_CA CH

#### CHECK BOX [ ] AND RETURN ENTIRE BILL FOR RECEIPT

Bill No. 000493 2017 TOWN & COUNTY TAXES 046000 54.001-3-9.5 RECEIVER'S STUB Mansfield Town of: Pay By: 01/31/2017 **Bank Code** 0.00 5,222,14 5,222,14 School: Catt-LV Central 02/28/2017 52.22 5,222.14 5,274.36 Property Address: 6206 Kahler Hill Rd TOTAL TAXES DUE 104.44 5.222.14 03/31/2017 5,326.58 \$5,222.14

Kowalski Paul D Kowalski Bonnie Lou 6206 Kahler Hill Rd Little Valley, NY 14755



\* For Fiscal Year 01/01/2017 to 12/31/2017

\* Warrant Date 01/01/2017

Bill No. Sequence No.

000494 450

Page No.

1 of 1

#### MAKE CHECKS PAYABLE TO:

Betty Jane Horning, Collector Town of Mansfield 7691 Toad Hollow Rd Little Valley, NY 14755 716-938-9360 716-257-9288

#### TO PAY IN PERSON

Monday 9:30AM-3:30PM Thursday 5PM-8PM Saturday 9AM-1PM At Mansfield Town Hall 7691 Toad Hollow Rd

Kramer David B Kramer Nancy W 7517 Creek View Trl Chagrin Falls, OH 44023

#### SWIS S/B/L ADDRESS & LEGAL DESCRIPTION & CK DIGIT

46.003-1-21.9 046000

Address: 6604 Plum Creek Rd

Town of: Mansfield Ellicottville Cent School:

NYS Tax & Finance School District Code:

342,900

100.00

210 - 1 Family Res Roll Sect. 1

**Parcel Dimensions:** 390.00 X 0.00

Account No.

**Bank Code** 

**Estimated State Aid:** 

CNTY 21,300,484

TOWN 143,891

PROPERTY TAXPAYER'S BILL OF RIGHTS

The Total Assessed Value of this property is:

The Uniform Percentage of Value used to establish assessments in your municipality was: The assessor estimates the Full Market Value of this property as of July 1, 2015 was:

342,900 If you feel your assessment is too high, you have the right to seek a reduction in the future. For further information, please talk to your assessor or go to www.cattco.org/real\_property. Please note that the period for filing complaints

on the above assessment has passed.

For more information, call your assessor at 716/307-3959

Value Tax Purpose Full Value Estimate Value Exemption Exemption Tax Purpose Full Value Estimate

PROPERTY TAXES <u>Taxing Purpose</u>	Total Tax Levy	% Change From <u>Prior Year</u>	Taxable Assessed Value or Units	Rates per \$1000 or per Unit	Tax Amount
County Tax - 2017	54,596,538	2.2	342,900.00	12.855235	4,408.06
Town Tax - 2017	609,801	10.4	342,900.00	5.099040	1,748.46
Evil Fire Protection TOTAL	24,291	0.0	342,900.00	.525293	180.12
If 65 or over, and this is your primary residence, you may be					
eligible for a Sr. Citizen exemption. You must apply by 3/1.					

Property description(s): 03 04 07 Lot 26 Plum Creek N

PENALTY SCHEDULE		Penalty/Interest	<b>Amount</b>
Due By:	01/31/2017	0.00	6,336.64
	02/28/2017	63.37	6,336.64
	03/31/2017	126.73	6,336.64

TOTAL TAXES DUE

\$6,336.64

000494

\$6,336.64

Apply For Third Party Notification By: 11/01/2017

#### CHECK BOX [ ] AND RETURN ENTIRE BILL FOR RECEIPT

Bill No. 2017 TOWN & COUNTY TAXES 046000 46.003-1-21.9 RECEIVER'S STUB Mansfield Town of: Pay By: 01/31/2017 **Bank Code** 0.00 6,336,64 6,336,64 School: Ellicottville Cent 02/28/2017 63.37 6,336.64 6,400.01 Property Address: 6604 Plum Creek Rd TOTAL TAXES DUE 03/31/2017 126.73 6,336.64 6,463.37

**Total Due** 

6.336.64 6,400.01 6,463.37

Kramer David B Kramer Nancy W 7517 Creek View Trl Chagrin Falls, OH 44023



\* For Fiscal Year 01/01/2017 to 12/31/2017

\* Warrant Date 01/01/2017

Bill No. Sequence No.

000495 451

Page No.

451 1 of 1

## MAKE CHECKS PAYABLE TO:

Betty Jane Horning, Collector Town of Mansfield 7691 Toad Hollow Rd Little Valley, NY 14755 716-938-9360 716-257-9288

#### TO PAY IN PERSON

Monday 9:30AM-3:30PM Thursday 5PM-8PM Saturday 9AM-1PM At Mansfield Town Hall 7691 Toad Hollow Rd

Krawczyk Judith C 6169 Webster Rd Orchard Park, NY 14127

#### SWIS S/B/L ADDRESS & LEGAL DESCRIPTION & CK DIGIT

046000 46.003-1-20.1

Address: 6947 Ellicottville-Maples Rd

**Town of:** Mansfield **School:** Ellicottville Cent

NYS Tax & Finance School District Code:

240 - Rural res Roll Sect. 1

66.00

Parcel Acreage: Account No. 0263

Bank Code

**Estimated State Aid:** CNTY 21,300,484

159,500

TOWN 143,891

PROPERTY TAXPAYER'S BILL OF RIGHTS

The Total Assessed Value of this property is:

For more information, call your assessor at 716/307-3959

The **Uniform Percentage of Value** used to establish assessments in your municipality was: 100.00

The assessor estimates the **Full Market Value** of this property **as of July 1, 2015 was:** 159,500

If you feel your assessment is too high, you have the right to seek a reduction in the future. For further information, please talk to your assessor or go to www.cattco.org/real\_property. Please note that the period for filing complaints on the above assessment has passed.

Exemption Value Tax Purpose Full Value Estimate Exemption Value Tax Purpose Full Value Estimate

PROPERTY TAXES		% Change From	Taxable Assessed Value or Units	Rates per \$1000	
Taxing Purpose	Total Tax Levy	Prior Year	Tunus Tabbesseu Vuide 62 Cinus	or per Unit	Tax Amount
County Tax - 2017	54,596,538	2.2	159,500.00	12.855235	2,050.41
Town Tax - 2017	609,801	10.4	159,500.00	5.099040	813.30
Evil Fire Protection TOTAL	24,291	0.0	159,500.00	.525293	83.78
If 65 or over, and this is your primary residence, you may be					
eligible for a Sr. Citizen exemption	n. You must apply by 3/1.				

Property description(s): 04 04 07

renaity/interest	Amount	1 otai Due
0.00	2,947.49	2,947.49
29.47	2,947.49	2,976.96
58.95	2,947.49	3,006.44
	<b>0.00</b> 29.47	0.00     2,947.49       29.47     2,947.49

TOTAL TAXES DUE

\$2,947.49

Apply For Third Party Notification By: 11/01/2017

Taxes paid by \_\_\_\_\_CA CI

#### CHECK BOX [ ] AND RETURN ENTIRE BILL FOR RECEIPT

Bill No. 000495 2017 TOWN & COUNTY TAXES 046000 46.003-1-20.1 RECEIVER'S STUB Mansfield Town of: Pay By: 01/31/2017 **Bank Code** 0.00 2,947,49 2,947,49 School: Ellicottville Cent 02/28/2017 29.47 2,947.49 2,976.96 Property Address: 6947 Ellicottville-Maples Rd TOTAL TAXES DUE 03/31/2017 58.95 2,947.49 3,006.44 \$2,947.49

Krawczyk Judith C 6169 Webster Rd Orchard Park, NY 14127



\* For Fiscal Year 01/01/2017 to 12/31/2017

\* Warrant Date 01/01/2017

Bill No. Sequence No.

000496 452

Page No.

1 of 1

#### MAKE CHECKS PAYABLE TO:

Betty Jane Horning, Collector Town of Mansfield 7691 Toad Hollow Rd Little Valley, NY 14755 716-938-9360 716-257-9288

#### TO PAY IN PERSON

Monday 9:30AM-3:30PM Thursday 5PM-8PM Saturday 9AM-1PM At Mansfield Town Hall 7691 Toad Hollow Rd

## SWIS S/B/L ADDRESS & LEGAL DESCRIPTION & CK DIGIT

45.002-1-30 046000

Address: 7211 California Hill Rd

Town of: Mansfield Ellicottville Cent School:

NYS Tax & Finance School District Code:

260 - Seasonal res Roll Sect. 1

Parcel Acreage: 2.00

Account No. 0272

**Bank Code** 

CNTY 21,300,484

Kress Melvin R Kress Dolores 1236 William Holt Blvd

Sebierville, TN 37862

PROPERTY TAXPAYER'S BILL OF RIGHTS

The Total Assessed Value of this property is:

The Uniform Percentage of Value used to establish assessments in your municipality was: The assessor estimates the Full Market Value of this property as of July 1, 2015 was:

If you feel your assessment is too high, you have the right to seek a reduction in the future. For further information, please talk to your assessor or go to www.cattco.org/real\_property. Please note that the period for filing complaints

on the above assessment has passed. Value Tay Purnose **Estimated State Aid:** 

100.00

32,000

TOWN 143,891 32,000

on the above ass		is passeu.					
Exemption	Value	Tax Purpose	Full Value Estimate	<u>Exemption</u>	Value	Tax Purpose	Full Value Estimate

PROPERTY TAXES		% Change From	Taxable Assessed Value or Units	Rates per \$1000	
Taxing Purpose	Total Tax Levy	Prior Year		or per Unit	Tax Amount
County Tax - 2017	54,596,538	2.2	32,000.00	12.855235	411.37
Town Tax - 2017	609,801	10.4	32,000.00	5.099040	163.17
Fire TOTAL	55,000	1.0	32,000.00	1.249200	39.97
If 65 or over, and this is your primary residence, you may be					
eligible for a Sr. Citizen exemption. You must apply by 3/1.					
For more information, call your ass	sessor at 716/307-3959				

Property description(s): 38 04 07

PENALTY SCHEDULE	Penalty/Interest	<b>Amount</b>	<b>Total Due</b>
Due By: 01/31/2017	0.00	614.51	614.51
02/28/2017	6.15	614.51	620.66
03/31/2017	12.29	614.51	626.80

TOTAL TAXES DUE

\$614.51

Apply For Third Party Notification By: 11/01/2017

#### CHECK BOX [ ] AND RETURN ENTIRE BILL FOR RECEIPT

Bill No. 000496 2017 TOWN & COUNTY TAXES 046000 RECEIVER'S STUB 45.002-1-30 Mansfield Town of: Pay By: 01/31/2017 **Bank Code** 0.00 614.51 614.51 School: Ellicottville Cent 02/28/2017 6.15 614.51 620.66 Property Address: 7211 California Hill Rd TOTAL TAXES DUE 12.29 614.51 03/31/2017 626.80 \$614.51

Kress Melvin R Kress Dolores 1236 William Holt Blvd Sebierville, TN 37862



\* For Fiscal Year 01/01/2017 to 12/31/2017

\* Warrant Date 01/01/2017

Bill No. Sequence No.

000497 453

Page No.

1 of 1

#### MAKE CHECKS PAYABLE TO:

Betty Jane Horning, Collector Town of Mansfield 7691 Toad Hollow Rd Little Valley, NY 14755 716-938-9360 716-257-9288

#### TO PAY IN PERSON

Monday 9:30AM-3:30PM Thursday 5PM-8PM Saturday 9AM-1PM At Mansfield Town Hall 7691 Toad Hollow Rd

SWIS S/B/L ADDRESS & LEGAL DESCRIPTION & CK DIGIT

54.001-3-21 046000

Address: 8975 New Albion-Lv Rd

Town of: Mansfield Catt-LV Central School:

NYS Tax & Finance School District Code:

100,000

210 - 1 Family Res Roll Sect. 1

1.93

Parcel Acreage:

Account No.

**Bank Code** 

**Estimated State Aid:** 

CNTY 21,300,484

TOWN 143,891

PROPERTY TAXPAYER'S BILL OF RIGHTS

Krug Laurie A

PO Box 332

8975 New Albion-Lv Rd

Little Valley, NY 14755

The Total Assessed Value of this property is:

The Uniform Percentage of Value used to establish assessments in your municipality was: 100.00 The assessor estimates the Full Market Value of this property as of July 1, 2015 was: 100,000

If you feel your assessment is too high, you have the right to seek a reduction in the future. For further information, please talk to your assessor or go to www.cattco.org/real\_property. Please note that the period for filing complaints

on the above assessment has passed.

For more information, call your assessor at 716/307-3959

Value Tax Purpose Full Value Estimate Value Exemption Exemption Tax Purpose Full Value Estimate

PROPERTY TAXES		% Change From	Taxable Assessed Value or Units	Rates per \$1000		
Taxing Purpose	Total Tax Levy	Prior Year		<u>or per Unit</u>	Tax Amount	
County Tax - 2017	54,596,538	2.2	100,000.00	12.855235	1,285.52	
Town Tax - 2017	609,801	10.4	100,000.00	5.099040	509.90	
School Relevy					1,118.78	
L.v. Fire Protection TOTAL	21,500	0.0	100,000.00	.696210	69.62	
If 65 or over, and this is your primary residence, you may be						
eligible for a Sr. Citizen exempti	ion. You must apply by 3/1.					

Property description(s): 65 04 07

Penalty/Interest	Amount	<u> 1 otal Due</u>
0.00	2,983.82	2,983.82
29.84	2,983.82	3,013.66
59.68	2,983.82	3,043.50
	<b>0.00</b> 29.84	0.00     2,983.82       29.84     2,983.82

TOTAL TAXES DUE

\$2,983.82

Apply For Third Party Notification By: 11/01/2017

#### CHECK BOX [ ] AND RETURN ENTIRE BILL FOR RECEIPT

Bill No. 000497 2017 TOWN & COUNTY TAXES 046000 RECEIVER'S STUB 54.001-3-21 Mansfield Town of: Pay By: 01/31/2017 **Bank Code** 0.00 2,983.82 2,983.82 School: Catt-LV Central 02/28/2017 29.84 2,983.82 3,013.66 Property Address: TOTAL TAXES DUE 8975 New Albion-Lv Rd 03/31/2017 59.68 2,983.82 3,043.50 \$2,983.82

Krug Laurie A 8975 New Albion-Lv Rd PO Box 332 Little Valley, NY 14755



\* For Fiscal Year 01/01/2017 to 12/31/2017

\* Warrant Date 01/01/2017

Bill No. Sequence No.

000498 454

Page No.

454 1 of 1

## MAKE CHECKS PAYABLE TO:

Betty Jane Horning, Collector Town of Mansfield 7691 Toad Hollow Rd Little Valley, NY 14755 716-938-9360 716-257-9288

#### TO PAY IN PERSON

Monday 9:30AM-3:30PM Thursday 5PM-8PM Saturday 9AM-1PM At Mansfield Town Hall 7691 Toad Hollow Rd

#### SWIS S/B/L ADDRESS & LEGAL DESCRIPTION & CK DIGIT

046000 54.001-3-20

Address: New Albion-Lv Rd

Town of: Mansfield School: Catt-LV Central

NYS Tax & Finance School District Code:

314 - Rural vac<10 **Roll Sect.** 1 **Parcel Dimensions:** 60.00 X 100.00

Account No. 5014

Bank Code

**Estimated State Aid:** 

CNTY 21,300,484

TOWN 143,891

#### PROPERTY TAXPAYER'S BILL OF RIGHTS

Krug Phyllis

Krug Family Trust P.C. 8995 New Albion Rd

Little Valley, NY 14755

The Total Assessed Value of this property is:

For more information, call your assessor at 716/307-3959

200

The **Uniform Percentage of Value** used to establish assessments in your municipality was: 100.00

The assessor estimates the **Full Market Value** of this property **as of July 1, 2015 was:** 200

If you feel your assessment is too high, you have the right to seek a reduction in the future. For further information, please talk to your assessor or go to www.cattco.org/real\_property. Please note that the period for filing complaints on the above assessment has passed.

**Exemption** Value Tax Purpose Full Value Estimate **Exemption** Value Tax Purpose Full Value Estimate

PROPERTY TAXES	<u>.</u>		% Change From	Taxable Assessed Value or Units	Rates per \$1000	
Taxing Purpose		Total Tax Levy	Prior Year	Tunus Tabbesseu Vuide 62 Cinus	or per Unit	Tax Amount
County Tax - 2017		54,596,538	2.2	200.00	12.855235	2.57
Town Tax - 2017		609,801	10.4	200.00	5.099040	1.02
L.v. Fire Protection	TOTAL	21,500	0.0	200.00	.696210	0.14
If 65 or over, and this is your primary residence, you may be						
eligible for a Sr. Citize	en exemption.	You must apply by 3/1.				

Property description(s): 65 04 07

PENALTY SCHEDULE	Penaity/Interest	<u>Amount</u>	Total Due
Due By: 01/31/2017	0.00	3.73	3.73
02/28/2017	0.04	3.73	3.77
03/31/2017	0.07	3.73	3.80

TOTAL TAXES DUE

\$3.73

Apply For Third Party Notification By: 11/01/2017

Taxes paid by \_\_\_\_\_CA CF

#### CHECK BOX [ ] AND RETURN ENTIRE BILL FOR RECEIPT

Bill No. 000498 2017 TOWN & COUNTY TAXES 046000 RECEIVER'S STUB 54.001-3-20 Mansfield Town of: Pay By: 01/31/2017 **Bank Code** 0.00 3.73 3.73 School: Catt-LV Central 02/28/2017 0.04 3.73 3.77 Property Address: TOTAL TAXES DUE New Albion-Lv Rd 03/31/2017 0.07 3.73 3.80 \$3.73

Krug Phyllis Krug Family Trust P.C. 8995 New Albion Rd Little Valley, NY 14755



\* For Fiscal Year 01/01/2017 to 12/31/2017

\* Warrant Date 01/01/2017

Bill No. Sequence No.

000499 455

Page No.

# 1 of 1

#### MAKE CHECKS PAYABLE TO:

Betty Jane Horning, Collector Town of Mansfield 7691 Toad Hollow Rd Little Valley, NY 14755 716-938-9360 716-257-9288

#### TO PAY IN PERSON

Monday 9:30AM-3:30PM Thursday 5PM-8PM Saturday 9AM-1PM At Mansfield Town Hall 7691 Toad Hollow Rd

#### SWIS S/B/L ADDRESS & LEGAL DESCRIPTION & CK DIGIT

54.001-3-23 046000

Address: 8995 New Albion-Lv Rd

Town of: Mansfield Catt-LV Central School:

NYS Tax & Finance School District Code:

210 - 1 Family Res Roll Sect. 1

Parcel Acreage: 1.80 Account No.

**Bank Code** 

CNTY 21,300,484 **Estimated State Aid:** 

126,000

TOWN 143,891

PROPERTY TAXPAYER'S BILL OF RIGHTS

Krug Phyllis

Krug Family Trust P.C. 8995 New Albion Rd

Little Valley, NY 14755

The Total Assessed Value of this property is:

For more information, call your assessor at 716/307-3959

The Uniform Percentage of Value used to establish assessments in your municipality was:

100.00 The assessor estimates the Full Market Value of this property as of July 1, 2015 was: 126,000

If you feel your assessment is too high, you have the right to seek a reduction in the future. For further information, please talk to your assessor or go to www.cattco.org/real\_property. Please note that the period for filing complaints on the above assessment has passed.

Full Value Estimate Value Exemption <u>Value</u> <u>Tax Purpose</u> Exemption Tax Purpose Full Value Estimate Vet War Ct 12,000 COUNTY/TOWN 12,000

PROPERTY TAXES			% Change From	Taxable Assessed Value or Units	Rates per \$1000	
Taxing Purpose		Total Tax Levy	Prior Year	Tunus Tabbesseu Vuide 62 Cinus	or per Unit	Tax Amount
County Tax - 2017		54,596,538	2.2	114,000.00	12.855235	1,465.50
Town Tax - 2017		609,801	10.4	114,000.00	5.099040	581.29
L.v. Fire Protection	TOTAL	21,500	0.0	126,000.00	.696210	87.72
If 65 or over, and this is your primary residence, you may be						
eligible for a Sr. Citizer	n exemption.	You must apply by 3/1.				

Property description(s): 65 04 07

renaity/interest	Amount	1 otal Due	T
0.00	2,134.51	2,134.51	T
21.35	2,134.51	2,155.86	
42.69	2,134.51	2,177.20	
	<b>0.00</b> 21.35	0.00     2,134.51       21.35     2,134.51	0.00         2,134.51         2,134.51           21.35         2,134.51         2,155.86

OTAL TAXES DUE

\$2,134.51

Apply For Third Party Notification By: 11/01/2017

#### CHECK BOX [ ] AND RETURN ENTIRE BILL FOR RECEIPT

Bill No. 000499 2017 TOWN & COUNTY TAXES 046000 RECEIVER'S STUB 54.001-3-23 Mansfield Town of: Pay By: 01/31/2017 **Bank Code** 0.00 2.134.51 2.134.51 School: Catt-LV Central 02/28/2017 21.35 2,134.51 2,155.86 Property Address: TOTAL TAXES DUE 8995 New Albion-Lv Rd 2,177.20 03/31/2017 2,134.51 42.69 \$2,134.51

Krug Phyllis Krug Family Trust P.C. 8995 New Albion Rd Little Valley, NY 14755



\* For Fiscal Year 01/01/2017 to 12/31/2017

\* Warrant Date 01/01/2017

Bill No. Sequence No.

000501

Page No.

456 1 of 1

#### MAKE CHECKS PAYABLE TO:

Betty Jane Horning, Collector Town of Mansfield 7691 Toad Hollow Rd Little Valley, NY 14755 716-938-9360 716-257-9288

TO PAY IN PERSON

Monday 9:30AM-3:30PM Thursday 5PM-8PM Saturday 9AM-1PM At Mansfield Town Hall 7691 Toad Hollow Rd

#### SWIS S/B/L ADDRESS & LEGAL DESCRIPTION & CK DIGIT

37.003-1-2 046000 Address: Erdman Hill Rd Town of: Mansfield Ellicottville Cent School:

NYS Tax & Finance School District Code:

314 - Rural vac<10 Roll Sect. 1 Parcel Acreage: 8.90

Account No.

**Bank Code** 

CNTY 21,300,484 **Estimated State Aid:** 

19,900

100.00

19,900

TOWN 143,891

PROPERTY TAXPAYER'S BILL OF RIGHTS

Kudzy Dennis M

6212 Mildred Ave Edina, MN 55436

The Total Assessed Value of this property is:

The Uniform Percentage of Value used to establish assessments in your municipality was: The assessor estimates the Full Market Value of this property as of July 1, 2015 was:

If you feel your assessment is too high, you have the right to seek a reduction in the future. For further information, please talk to your assessor or go to www.cattco.org/real\_property. Please note that the period for filing complaints

on the above assessment has passed. Value Tax Purpose Full Value Estimate Value Exemption Exemption Tax Purpose Full Value Estimate

PROPERTY TAXE <u>Taxing Purpose</u>	E <u>S</u>	Total Tax Levy	% Change From <u>Prior Year</u>	Taxable Assessed Value or Units	Rates per \$1000 or per Unit	Tax Amount
County Tax - 2017		54,596,538	2.2	19,900.00	12.855235	255.82
Town Tax - 2017		609,801	10.4	19,900.00	5.099040	101.47
Fire	TOTAL	55,000	1.0	19,900.00	1.249200	24.86
If 65 or over, and this is your primary residence, you may be						
eligible for a Sr. Citi	zen exemption	. You must apply by 3/1.				
For more informatio	n, call your ass	essor at 716/307-3959				

Property description(s): 24 04 07

renaity/interest	Amount	1 otal Due
0.00	382.15	382.15
3.82	382.15	385.97
7.64	382.15	389.79
	<b>0.00</b> 3.82	0.00     382.15       3.82     382.15

TOTAL TAXES DUE

\$382.15

Apply For Third Party Notification By: 11/01/2017

#### CHECK BOX [ ] AND RETURN ENTIRE BILL FOR RECEIPT

Bill No. 000501 2017 TOWN & COUNTY TAXES 046000 RECEIVER'S STUB 37.003-1-2 Mansfield Town of: Pay By: 01/31/2017 **Bank Code** 0.00 382.15 382.15 School: Ellicottville Cent 02/28/2017 3.82 382.15 385.97 Property Address: Erdman Hill Rd TOTAL TAXES DUE 03/31/2017 382.15 389.79 7.64 \$382.15

Kudzy Dennis M 6212 Mildred Ave Edina, MN 55436



\* For Fiscal Year 01/01/2017 to 12/31/2017

\* Warrant Date 01/01/2017

Bill No. Sequence No.

000502 457

Page No.

457 1 of 1

#### MAKE CHECKS PAYABLE TO:

Betty Jane Horning, Collector Town of Mansfield 7691 Toad Hollow Rd Little Valley, NY 14755 716-938-9360 716-257-9288

#### TO PAY IN PERSON

Monday 9:30AM-3:30PM Thursday 5PM-8PM Saturday 9AM-1PM At Mansfield Town Hall 7691 Toad Hollow Rd

## SWIS S/B/L ADDRESS & LEGAL DESCRIPTION & CK DIGIT

046000 45.004-1-23

Address: 6800 Schuppenhauer Rd

Town of: Mansfield School: Catt-LV Central

NYS Tax & Finance School District Code:

210 - 1 Family Res Roll Sect. 1

20.79

Parcel Acreage:

Account No. 0169

Bank Code

**Estimated State Aid:** CNT

135.000

100.00

CNTY 21,300,484

TOWN 143,891

PROPERTY TAXPAYER'S BILL OF RIGHTS

Kuentz Kenneth R

Fairview Park, OH 44126

Kuentz Charle 19360 S Sagamore Rd

The Total Assessed Value of this property is:

The **Uniform Percentage of Value** used to establish assessments in your municipality was:

The assessor estimates the **Full Market Value** of this property **as of July 1, 2015 was:** 

The assessor estimates the **Full Market Value** of this property **as of July 1, 2015 was:** 135,000

If you feel your assessment is too high, you have the right to seek a reduction in the future. For further information, please talk to your assessor or go to www.cattco.org/real\_property. Please note that the period for filing complaints

on the above assessment has passed.

For more information, call your assessor at 716/307-3959

<u>Exemption</u> <u>Value Tax Purpose</u> <u>Full Value Estimate</u> <u>Exemption</u> <u>Value Tax Purpose</u> <u>Full Value Estimate</u>

PROPERTY TAXES <u>Taxing Purpose</u>	<u>Total Tax Levy</u>	% Change From <u>Prior Year</u>	<b>Taxable Assessed Value or Units</b>	Rates per \$1000 or per Unit	Tax Amount
County Tax - 2017	54,596,538	2.2	135,000.00	12.855235	1,735.46
Town Tax - 2017	609,801	10.4	135,000.00	5.099040	688.37
School Relevy					2,153.32
Fire TOTAL	55,000	1.0	135,000.00	1.249200	168.64
If 65 or over, and this is your prima	ary residence, you may be				
eligible for a Sr. Citizen exemption	. You must apply by 3/1.				

Property description(s): 44 04 07

Penalty/Interest	Amount	<u> 1 otai Due</u>
0.00	4,745.79	4,745.79
47.46	4,745.79	4,793.25
94.92	4,745.79	4,840.71
	<b>0.00</b> 47.46	<b>0.00 4,745.79</b> 47.46 4,745.79

TOTAL TAXES DUE

\$4,745.79

Apply For Third Party Notification By: 11/01/2017

Taxes paid by \_\_\_\_\_CA CI

#### CHECK BOX [ ] AND RETURN ENTIRE BILL FOR RECEIPT

Bill No. 000502 2017 TOWN & COUNTY TAXES 046000 RECEIVER'S STUB 45.004-1-23 Mansfield Town of: Pay By: 01/31/2017 **Bank Code** 0.00 4,745.79 4,745,79 School: Catt-LV Central 02/28/2017 47.46 4,745.79 4,793.25 Property Address: TOTAL TAXES DUE 6800 Schuppenhauer Rd 03/31/2017 94.92 4,745.79 4,840.71 \$4,745.79

Kuentz Kenneth R Kuentz Charle 19360 S Sagamore Rd Fairview Park, OH 44126



\* For Fiscal Year 01/01/2017 to 12/31/2017

\* Warrant Date 01/01/2017

Bill No. Sequence No. Page No.

000503

Roll Sect. 1

458 1 of 1

SWIS S/B/L ADDRESS & LEGAL DESCRIPTION & CK DIGIT

MAKE CHECKS PAYABLE TO:

Betty Jane Horning, Collector Town of Mansfield 7691 Toad Hollow Rd Little Valley, NY 14755 716-938-9360 716-257-9288

TO PAY IN PERSON

Monday 9:30AM-3:30PM Thursday 5PM-8PM Saturday 9AM-1PM At Mansfield Town Hall 7691 Toad Hollow Rd

Kugler George E Kugler Suzanne 44 Gaffney Rd Lockport, NY 14094

54.001-2-9 046000 Address: Hart Rd (Off) Town of: Mansfield

Catt-LV Central School:

NYS Tax & Finance School District Code:

14.500

323 - Vacant rural

Account No.

Parcel Acreage:

**Bank Code** 

CNTY 21,300,484 **Estimated State Aid:** 

15.28

TOWN 143,891

PROPERTY TAXPAYER'S BILL OF RIGHTS

The Total Assessed Value of this property is:

The Uniform Percentage of Value used to establish assessments in your municipality was: 100.00 The assessor estimates the Full Market Value of this property as of July 1, 2015 was: 14.500

If you feel your assessment is too high, you have the right to seek a reduction in the future. For further information, please talk to your assessor or go to www.cattco.org/real\_property. Please note that the period for filing complaints

on the above assessment has passed.

For more information, call your assessor at 716/307-3959

Value Tax Purpose Full Value Estimate Value Exemption Exemption Tax Purpose Full Value Estimate

PROPERTY TAXES		% Change From	Taxable Assessed Value or Units	Rates per \$1000	
Taxing Purpose	Total Tax Levy	Prior Year		or per Unit	Tax Amount
County Tax - 2017	54,596,538	2.2	14,500.00	12.855235	186.40
Town Tax - 2017	609,801	10.4	14,500.00	5.099040	73.94
L.v. Fire Protection TO	OTAL 21,500	0.0	14,500.00	.696210	10.10
If 65 or over, and this is y	our primary residence, you may	y be			
eligible for a Sr. Citizen e	exemption. You must apply by	3/1.			

Property description(s): 58 04 07 Lot 9 High Meadows

Penalty/Interest	<u>Amount</u>	Total Due
0.00	270.44	270.44
2.70	270.44	273.14
5.41	270.44	275.85
	<b>0.00</b> 2.70	0.00         270.44           2.70         270.44

TOTAL TAXES DUE

\$270.44

Apply For Third Party Notification By: 11/01/2017

#### CHECK BOX [ ] AND RETURN ENTIRE BILL FOR RECEIPT

Bill No. 000503 2017 TOWN & COUNTY TAXES 046000 RECEIVER'S STUB 54.001-2-9 Mansfield Town of: Pay By: 01/31/2017 **Bank Code** 0.00 270.44 270.44 School: Catt-LV Central 02/28/2017 2.70 270.44 273.14 Property Address: Hart Rd (Off) TOTAL TAXES DUE 270.44 03/31/2017 5.41 275.85 \$270.44

Kugler George E Kugler Suzanne 44 Gaffnev Rd Lockport, NY 14094



\* For Fiscal Year 01/01/2017 to 12/31/2017

\* Warrant Date 01/01/2017

Bill No. Sequence No.

000504 459

Page No. 1 of 1

#### MAKE CHECKS PAYABLE TO:

Betty Jane Horning, Collector Town of Mansfield 7691 Toad Hollow Rd Little Valley, NY 14755 716-938-9360 716-257-9288

#### TO PAY IN PERSON

Monday 9:30AM-3:30PM Thursday 5PM-8PM Saturday 9AM-1PM At Mansfield Town Hall 7691 Toad Hollow Rd

#### SWIS S/B/L ADDRESS & LEGAL DESCRIPTION & CK DIGIT

54.002-1-11.18 046000 Address: **Dublin** Ter Town of: Mansfield Catt-LV Central School:

NYS Tax & Finance School District Code:

14.000

314 - Rural vac<10 Roll Sect. 1

2.17

Parcel Acreage: Account No.

**Bank Code** 

**Estimated State Aid:** 

CNTY 21,300,484

TOWN 143,891

PROPERTY TAXPAYER'S BILL OF RIGHTS

The Total Assessed Value of this property is:

For more information, call your assessor at 716/307-3959

The Uniform Percentage of Value used to establish assessments in your municipality was: 100.00 The assessor estimates the Full Market Value of this property as of July 1, 2015 was: 14,000

If you feel your assessment is too high, you have the right to seek a reduction in the future. For further information, please talk to your assessor or go to www.cattco.org/real\_property. Please note that the period for filing complaints on the above assessment has passed.

Kuhaneck Harold W Jr

Little Valley, NY 14755

Hannaford Daniel PO Box 94

Value Tax Purpose Full Value Estimate Value Exemption Exemption Tax Purpose Full Value Estimate

PROPERTY TAXES		% Change From	Taxable Assessed Value or Units	Rates per \$1000	
Taxing Purpose	Total Tax Levy	Prior Year		or per Unit	Tax Amount
County Tax - 2017	54,596,538	2.2	14,000.00	12.855235	179.97
Town Tax - 2017	609,801	10.4	14,000.00	5.099040	71.39
L.v. Fire Protection TOTA	AL 21,500	0.0	14,000.00	.696210	9.75
If 65 or over, and this is your	primary residence, you may be				
eligible for a Sr. Citizen exer	nption. You must apply by 3/1.				

Property description(s): 34 04 07

Penalty/Interest	Amount	<u> 1 otal Due</u>
0.00	261.11	261.11
2.61	261.11	263.72
5.22	261.11	266.33
	<b>0.00</b> 2.61	2.61 261.11

TOTAL TAXES DUE

\$261.11

Apply For Third Party Notification By: 11/01/2017

#### CHECK BOX [ ] AND RETURN ENTIRE BILL FOR RECEIPT

Bill No. 000504 2017 TOWN & COUNTY TAXES 046000 54.002-1-11.18 RECEIVER'S STUB Mansfield Town of: Pay By: 01/31/2017 **Bank Code** 0.00 261.11 261.11 School: Catt-LV Central 02/28/2017 2.61 261.11 263.72 Property Address: Dublin Ter TOTAL TAXES DUE 03/31/2017 261.11 266.33 5.22 \$261.11

Kuhaneck Harold W Jr Hannaford Daniel PO Box 94 Little Valley, NY 14755



\* For Fiscal Year 01/01/2017 to 12/31/2017

L5I5A9

PROPERTY TAXPAYER'S BILL OF RIGHTS

For more information, call your assessor at 716/307-3959

MAKE CHECKS PAYABLE TO:

\* Warrant Date 01/01/2017

Bill No. Sequence No. Page No. 000505 460

460 1 of 1

#### TO PAY IN PERSON

Betty Jane Horning, Collector Town of Mansfield 7691 Toad Hollow Rd Little Valley, NY 14755 716-938-9360 716-257-9288 Monday 9:30AM-3:30PM Thursday 5PM-8PM Saturday 9AM-1PM At Mansfield Town Hall 7691 Toad Hollow Rd

Kulchyk Robert Aj Kulchyk Donna 3395 Mulcaster Rd Mississauga Ontario, Canada

## SWIS S/B/L ADDRESS & LEGAL DESCRIPTION & CK DIGIT

046000 55.001-1-10.23Address: 7293 Windsor RdTown of: MansfieldSchool: Ellicottville Cent

NYS Tax & Finance School District Code:

210 - 1 Family Res Roll Sect. 1
Parcel Acreage: 1.05

Account No. 0966

Bank Code

**Estimated State Aid:** 

CNTY 21,300,484

TOWN 143,891

The Total Assessed Value of this property is:

The **Uniform Percentage of Value** used to establish assessments in your municipality was:

100.00

The assessor estimates the **Full Market Value** of this property **as of July 1, 2015 was:**279,500

If you feel your assessment is too high, you have the right to seek a reduction in the future. For further information, please talk to your assessor or go to www.cattco.org/real\_property. Please note that the period for filing complaints on the above assessment has passed.

**Exemption** Value Tax Purpose Full Value Estimate **Exemption** Value Tax Purpose Full Value Estimate

PROPERTY TAXES <u>Taxing Purpose</u>	Total Tax Levy	% Change From <u>Prior Year</u>	Taxable Assessed Value or Units	Rates per \$1000 or per Unit	Tax Amount
County Tax - 2017	54,596,538	2.2	279,500.00	12.855235	3,593.04
Town Tax - 2017	609,801	10.4	279,500.00	5.099040	1,425.18
L.v. Fire Protection TOTAL	21,500	0.0	279,500.00	.696210	194.59
If 65 or over, and this is your primar	ry residence, you may be				
eligible for a Sr. Citizen exemption.	You must apply by 3/1.				

Property description(s): 10 04 07

PENALTY SCHEDULE	renaity/interest	Amount	Total Due
Due By: 01/31/2017	0.00	5,212.81	5,212.81
02/28/2017	52.13	5,212.81	5,264.94
03/31/2017	104.26	5,212.81	5,317.07

TOTAL TAXES DUE

\$5,212.81

Apply For Third Party Notification By: 11/01/2017

Taxes paid by \_\_\_\_\_CA CF

#### CHECK BOX [ ] AND RETURN ENTIRE BILL FOR RECEIPT

Bill No. 000505 2017 TOWN & COUNTY TAXES 046000 55.001-1-10.23 RECEIVER'S STUB Mansfield Town of: Pay By: 01/31/2017 **Bank Code** 0.00 5.212.81 5.212.81 School: Ellicottville Cent 02/28/2017 52.13 5,212.81 5,264.94 Property Address: 7293 Windsor Rd TOTAL TAXES DUE 03/31/2017 104.26 5,317.07 5,212.81 \$5,212.81

Kulchyk Robert Aj Kulchyk Donna 3395 Mulcaster Rd Mississauga Ontario, Canada L515A9



\* For Fiscal Year 01/01/2017 to 12/31/2017

\* Warrant Date 01/01/2017

Bill No. Sequence No.

35.70

000506 461 1 of 1

Page No.

## MAKE CHECKS PAYABLE TO:

Betty Jane Horning, Collector Town of Mansfield 7691 Toad Hollow Rd Little Valley, NY 14755 716-938-9360 716-257-9288

#### TO PAY IN PERSON

Monday 9:30AM-3:30PM Thursday 5PM-8PM Saturday 9AM-1PM At Mansfield Town Hall 7691 Toad Hollow Rd

Kunkel Guv J Kunkel Mary N 4226 Tonawanda Creek Rd Pendleton, NY 14120

#### SWIS S/B/L ADDRESS & LEGAL DESCRIPTION & CK DIGIT

54.001-2-20 046000 Address: Toad Hollow Rd Town of: Mansfield Catt-LV Central School:

NYS Tax & Finance School District Code:

34,400

100.00

34,400

323 - Vacant rural Roll Sect. 1

Parcel Acreage:

**Estimated State Aid:** 

Account No. 0048

**Bank Code** 

CNTY 21,300,484

TOWN 143,891

#### PROPERTY TAXPAYER'S BILL OF RIGHTS

The Total Assessed Value of this property is:

The Uniform Percentage of Value used to establish assessments in your municipality was: The assessor estimates the Full Market Value of this property as of July 1, 2015 was:

If you feel your assessment is too high, you have the right to seek a reduction in the future. For further information, please talk to your assessor or go to www.cattco.org/real\_property. Please note that the period for filing complaints on the above assessment has passed.

Value Tax Purpose Full Value Estimate Value Exemption Exemption Tax Purpose Full Value Estimate

PROPERTY TAXES	T-4-1 T I	% Change From	Taxable Assessed Value or Units	Rates per \$1000	T A
Taxing Purpose	Total Tax Levy	<u>Prior Year</u>		<u>or per Unit</u>	Tax Amount
County Tax - 2017	54,596,538	2.2	34,400.00	12.855235	442.22
Town Tax - 2017	609,801	10.4	34,400.00	5.099040	175.41
L.v. Fire Protection TOTAL	21,500	0.0	34,400.00	.696210	23.95
If 65 or over, and this is your pri	mary residence, you may be				
-1:-:1-1- f C C'+:					

eligible for a Sr. Citizen exemption. You must apply by 3/1. For more information, call your assessor at 716/307-3959

Property description(s): 58/66 04 07

Penalty/Interest	<u>Amount</u>	Total Due
0.00	641.58	641.58
6.42	641.58	648.00
12.83	641.58	654.41
	<b>0.00</b> 6.42	<b>0.00 641.58</b> 6.42 641.58

TOTAL TAXES DUE

\$641.58

000506

\$641.58

54.001-2-20

Apply For Third Party Notification By: 11/01/2017

#### CHECK BOX [ ] AND RETURN ENTIRE BILL FOR RECEIPT

Bill No. 2017 TOWN & COUNTY TAXES 046000 RECEIVER'S STUB Mansfield Town of: Pay By: 01/31/2017 **Bank Code** 0.00 641.58 641.58 School: Catt-LV Central 02/28/2017 6.42 641.58 648.00 Property Address: Toad Hollow Rd TOTAL TAXES DUE 03/31/2017 641.58 654.41 12.83

Kunkel Guy J Kunkel Mary N 4226 Tonawanda Creek Rd Pendleton, NY 14120



\* For Fiscal Year 01/01/2017 to 12/31/2017

Bill No. Sequence No.

45.05

000507

Page No.

462 1 of 1

MAKE CHECKS PAYABLE TO:

\* Warrant Date 01/01/2017

Betty Jane Horning, Collector Town of Mansfield 7691 Toad Hollow Rd Little Valley, NY 14755 716-938-9360 716-257-9288

#### TO PAY IN PERSON

Monday 9:30AM-3:30PM Thursday 5PM-8PM Saturday 9AM-1PM At Mansfield Town Hall 7691 Toad Hollow Rd

#### SWIS S/B/L ADDRESS & LEGAL DESCRIPTION & CK DIGIT

45.001-2-4.4 046000

Address: Jersey Hollow Rd

Town of: Mansfield Catt-LV Central School:

NYS Tax & Finance School District Code:

69,500

100.00

270 - Mfg housing Roll Sect. 1

Parcel Acreage:

Account No.

**Estimated State Aid:** 

**Bank Code** 

CNTY 21,300,484

TOWN 143,891

#### PROPERTY TAXPAYER'S BILL OF RIGHTS

Kwiatkowski David

Kwiatkowski Kathl 5100 Elmcroft Ct

Clarence, NY 14031

The Total Assessed Value of this property is:

The Uniform Percentage of Value used to establish assessments in your municipality was: The assessor estimates the Full Market Value of this property as of July 1, 2015 was:

69,500 If you feel your assessment is too high, you have the right to seek a reduction in the future. For further information, please talk to your assessor or go to www.cattco.org/real\_property. Please note that the period for filing complaints

on the above assessment has passed.

For more information, call your assessor at 716/307-3959

Value Tax Purpose Full Value Estimate Value Exemption Exemption Tax Purpose Full Value Estimate

PROPERTY TAXE	<u>S</u>		% Change From	Taxable Assessed Value or Units	Rates per \$1000	
Taxing Purpose		Total Tax Levy	Prior Year	Tunus Tabbesseu Vuide 62 Cinus	or per Unit	Tax Amount
County Tax - 2017		54,596,538	2.2	69,500.00	12.855235	893.44
Town Tax - 2017		609,801	10.4	69,500.00	5.099040	354.38
Fire	TOTAL	55,000	1.0	69,500.00	1.249200	86.82
If 65 or over, and this is your primary residence, you may be						
eligible for a Sr. Citizen exemption. You must apply by 3/1.						

Property of	description(s): 62	04 07	L/p	896-415		Ff 795	.00
PENALT	Y SCHEDULE	Penalty/	<u>Interest</u>	Amo	unt	<u>T</u>	otal Due
Due By:	01/31/2017		0.00	1,	334.64		1,334.64
	02/28/2017	1	3.35	1,	334.64		1,347.99
	03/31/2017	2	6.69	1,	334.64		1,361.33

TOTAL TAXES DUE

\$1,334.64

Apply For Third Party Notification By: 11/01/2017

#### CHECK BOX [ ] AND RETURN ENTIRE BILL FOR RECEIPT

Bill No. 000507 2017 TOWN & COUNTY TAXES 046000 45.001-2-4.4 RECEIVER'S STUB Mansfield Town of: Pay By: 01/31/2017 **Bank Code** 0.00 1.334.64 1,334.64 School: Catt-LV Central 02/28/2017 13.35 1,334.64 1,347.99 Property Address: Jersey Hollow Rd TOTAL TAXES DUE 03/31/2017 26.69 1,334.64 1,361.33 \$1,334.64

Kwiatkowski David Kwiatkowski Kathl 5100 Elmcroft Ct Clarence, NY 14031



\* For Fiscal Year 01/01/2017 to 12/31/2017

\* Warrant Date 01/01/2017

Bill No. Sequence No. Page No. 000508 463

463 1 of 1

## MAKE CHECKS PAYABLE TO:

Betty Jane Horning, Collector Town of Mansfield 7691 Toad Hollow Rd Little Valley, NY 14755 716-938-9360 716-257-9288

#### TO PAY IN PERSON

Monday 9:30AM-3:30PM Thursday 5PM-8PM Saturday 9AM-1PM At Mansfield Town Hall 7691 Toad Hollow Rd

## SWIS S/B/L ADDRESS & LEGAL DESCRIPTION & CK DIGIT

**046000 55.001-2-29.29 Address:** Bibbs Rd

**Town of:** Mansfield **School:** Ellicottville Cent

**NYS Tax & Finance School District Code:** 

92,500

100.00

92,500

311 - Res vac land Roll Sect. 1

Parcel Acreage: 1.50 Account No. 1136

**Bank Code** 

**Estimated State Aid:** 

CNTY 21,300,484

\$1,709.36

TOWN 143,891

PROPERTY TAXPAYER'S BILL OF RIGHTS

Kvte Russell

Russell Bridget 103 Newton St

Fredonia, NY 14063

The Total Assessed Value of this property is:

For more information, call your assessor at 716/307-3959

The **Uniform Percentage of Value** used to establish assessments in your municipality was:

The assessor estimates the **Full Market Value** of this property **as of July 1, 2015 was:** 

If you feel your assessment is too high, you have the right to seek a reduction in the future. For further information, please talk to your assessor or go to www.cattco.org/real\_property. Please note that the period for filing complaints on the above assessment has passed.

Exemption Value Tax Purpose Full Value Estimate Exemption Value Tax Purpose Full Value Estimate

PROPERTY TAXES		% Change From	Taxable Assessed Value or Units	Rates per \$1000		
Taxing Purpose	<b>Total Tax Levy</b>	Prior Year		or per Unit	Tax Amount	
County Tax - 2017	54,596,538	2.2	92,500.00	12.855235	1,189.11	
Town Tax - 2017	609,801	10.4	92,500.00	5.099040	471.66	
Evil Fire Protection TOTA	AL 24,291	0.0	92,500.00	.525293	48.59	
If 65 or over, and this is your primary residence, you may be						
eligible for a Sr. Citizen exemption. You must apply by 3/1.						

PENALTY SCHEDULE	Penalty/Interest	<b>Amount</b>	Total Due	TOTAL TAXES DUE
Due By: 01/31/2017	0.00	1,709.36	1,709.36	TOTAL TAXES DUE
02/28/2017	17.09	1,709.36	1,726.45	
03/31/2017	34 19	1 709 36	1 743 55	

Apply For Third Party Notification By: 11/01/2017

Taxes paid by\_\_\_\_\_CA CH

#### CHECK BOX [ ] AND RETURN ENTIRE BILL FOR RECEIPT

Bill No. 000508 2017 TOWN & COUNTY TAXES 046000 55.001-2-29.29 RECEIVER'S STUB Mansfield Town of: Pay By: 01/31/2017 **Bank Code** 0.00 1,709.36 1,709.36 School: Ellicottville Cent 02/28/2017 17.09 1,709.36 1,726.45 Property Address: Bibbs Rd TOTAL TAXES DUE 03/31/2017 34.19 1,709.36 1,743.55 \$1,709.36

Kyte Russell Russell Bridget 103 Newton St Fredonia, NY 14063



\* For Fiscal Year 01/01/2017 to 12/31/2017

Bill No. Sequence No.

Page No.

\* Warrant Date 01/01/2017

#### MAKE CHECKS PAYABLE TO:

Betty Jane Horning, Collector Town of Mansfield 7691 Toad Hollow Rd Little Valley, NY 14755 716-938-9360 716-257-9288

#### TO PAY IN PERSON

Monday 9:30AM-3:30PM Thursday 5PM-8PM Saturday 9AM-1PM At Mansfield Town Hall 7691 Toad Hollow Rd

L & S Ceroni Family Trust 518 N Shore Blvd Burlington, Ont., Canada L7T 1X2

#### SWIS S/B/L ADDRESS & LEGAL DESCRIPTION & CK DIGIT

55.001-2-29.11 046000 Address: 7234 Bibbs Rd Town of: Mansfield Ellicottville Cent School:

NYS Tax & Finance School District Code:

210 - 1 Family Res Roll Sect. 1 3.20

Parcel Acreage:

Account No.

**Bank Code** 

CNTY 21,300,484 **Estimated State Aid:** 

333,700

100.00

333,700

TOWN 143,891

PROPERTY TAXPAYER'S BILL OF RIGHTS

The Total Assessed Value of this property is:

For more information, call your assessor at 716/307-3959

The Uniform Percentage of Value used to establish assessments in your municipality was: The assessor estimates the Full Market Value of this property as of July 1, 2015 was:

If you feel your assessment is too high, you have the right to seek a reduction in the future. For further information, please talk to your assessor or go to www.cattco.org/real\_property. Please note that the period for filing complaints on the above assessment has passed.

Value Tax Purpose Full Value Estimate Value Exemption Exemption Tax Purpose Full Value Estimate

PROPERTY TAXES		% Change From	Taxable Assessed Value or Units	Rates per \$1000	
Taxing Purpose	Total Tax Levy	Prior Year	Tulius i i i i i i i i i i i i i i i i i i	or per Unit	Tax Amount
County Tax - 2017	54,596,538	2.2	333,700.00	12.855235	4,289.79
Town Tax - 2017	609,801	10.4	333,700.00	5.099040	1,701.55
Evil Fire Protection TC	OTAL 24,291	0.0	333,700.00	.525293	175.29
If 65 or over, and this is your primary residence, you may be					
eligible for a Sr. Citizen ex	xemption. You must apply by 3/1.				

Property description(s): 02 04 07

Penaity/Interest	<u>Amount</u>	<u> 1 otai Due</u>
0.00	6,166.63	6,166.63
61.67	6,166.63	6,228.30
123.33	6,166.63	6,289.96
	<b>0.00</b> 61.67	0.00     6,166.63       61.67     6,166.63

TOTAL TAXES DUE

\$6,166.63

Apply For Third Party Notification By: 11/01/2017

#### CHECK BOX [ ] AND RETURN ENTIRE BILL FOR RECEIPT

Mansfield Town of: School: Ellicottville Cent Property Address: 7234 Bibbs Rd

L & S Ceroni Family Trust 518 N Shore Blvd Burlington, Ont., Canada

L7T 1X2

2017 TOWN & COUNTY TAXES RECEIVER'S STUB

Pay By: 01/31/2017 02/28/2017 03/31/2017

0.00 61.67 123.33

6.166.63 6.166.63 6,166.63 6,228.30 6,166.63 6,289.96

Bill No. 000509 046000 55.001-2-29.11

**Bank Code** 

TOTAL TAXES DUE

\$6,166.63



\* For Fiscal Year 01/01/2017 to 12/31/2017

\* Warrant Date 01/01/2017

Bill No. Sequence No.

000510 465

Page No.

1 of 1

#### MAKE CHECKS PAYABLE TO:

Betty Jane Horning, Collector Town of Mansfield 7691 Toad Hollow Rd Little Valley, NY 14755 716-938-9360 716-257-9288

#### TO PAY IN PERSON

Monday 9:30AM-3:30PM Thursday 5PM-8PM Saturday 9AM-1PM At Mansfield Town Hall 7691 Toad Hollow Rd

45.002-1-1 046000 Address: 8243 Eddy Rd Town of: Mansfield Catt-LV Central School:

NYS Tax & Finance School District Code:

45,000

100.00

45,000

SWIS S/B/L ADDRESS & LEGAL DESCRIPTION & CK DIGIT

260 - Seasonal res Roll Sect. 1

Parcel Acreage: 62.60 Account No.

**Bank Code** 

**Estimated State Aid:** 

CNTY 21,300,484

TOWN 143,891

PROPERTY TAXPAYER'S BILL OF RIGHTS

Laan Terri L

L8H 627

975 Beach Blvd Hamilton, Ont, Canada

The Total Assessed Value of this property is:

The Uniform Percentage of Value used to establish assessments in your municipality was: The assessor estimates the Full Market Value of this property as of July 1, 2015 was:

If you feel your assessment is too high, you have the right to seek a reduction in the future. For further information, please talk to your assessor or go to www.cattco.org/real\_property. Please note that the period for filing complaints

on the above assessment has passed.

For more information, call your assessor at 716/307-3959

Value Tax Purpose Full Value Estimate Value Exemption Exemption Tax Purpose Full Value Estimate

PROPERTY TAXE	<u>S</u>		% Change From	Taxable Assessed Value or Units	Rates per \$1000	
Taxing Purpose		Total Tax Levy	Prior Year		or per Unit	Tax Amount
County Tax - 2017		54,596,538	2.2	45,000.00	12.855235	578.49
Town Tax - 2017		609,801	10.4	45,000.00	5.099040	229.46
Fire	TOTAL	55,000	1.0	45,000.00	1.249200	56.21
If 65 or over, and this is your primary residence, you may be						
eligible for a Sr. Citizen exemption. You must apply by 3/1.						

Property description(s): 46 04 07

Ff 1420.00

PENALTY SCHEDULE	Penalty/Interest	Amount	Total Due	
Due By: 01/31/2017	0.00	864.16	864.16	
02/28/2017	8.64	864.16	872.80	
03/31/2017	17.28	864.16	881.44	

TOTAL TAXES DUE

17.28

\$864.16

000510

\$864.16

45.002-1-1

046000

Apply For Third Party Notification By: 11/01/2017

881.44

#### CHECK BOX [ ] AND RETURN ENTIRE BILL FOR RECEIPT

Bill No. 2017 TOWN & COUNTY TAXES RECEIVER'S STUB Mansfield Town of: Pay By: 01/31/2017 **Bank Code** 0.00 864.16 864.16 School: Catt-LV Central 02/28/2017 8.64 864.16 872.80 Property Address: 8243 Eddy Rd TOTAL TAXES DUE

03/31/2017

Laan Terri L 975 Beach Blvd Hamilton, Ont, Canada L8H 627



864.16

\* For Fiscal Year 01/01/2017 to 12/31/2017

Bill No. Sequence No.

000511 466

Page No.

1 of 1

\* Warrant Date 01/01/2017

#### MAKE CHECKS PAYABLE TO:

Betty Jane Horning, Collector Town of Mansfield 7691 Toad Hollow Rd Little Valley, NY 14755 716-938-9360 716-257-9288

#### TO PAY IN PERSON

Monday 9:30AM-3:30PM Thursday 5PM-8PM Saturday 9AM-1PM At Mansfield Town Hall 7691 Toad Hollow Rd

## SWIS S/B/L ADDRESS & LEGAL DESCRIPTION & CK DIGIT

46.001-1-9.1 046000 Address: 7244 Kent Rd Town of: Mansfield Ellicottville Cent School:

NYS Tax & Finance School District Code:

240 - Rural res Roll Sect. 1

35.75

Parcel Acreage: 0302

Account No.

**Bank Code** 

CNTY 21,300,484 **Estimated State Aid:** 

154,000

TOWN 143,891

PROPERTY TAXPAYER'S BILL OF RIGHTS The Total Assessed Value of this property is:

Labelle Rudolph J

Little Valley, NY 14755

Labelle Ruth 7244 Kent Rd

The Uniform Percentage of Value used to establish assessments in your municipality was: 100.00 The assessor estimates the Full Market Value of this property as of July 1, 2015 was: 154,000

If you feel your assessment is too high, you have the right to seek a reduction in the future. For further information, please talk to your assessor or go to www.cattco.org/real\_property. Please note that the period for filing complaints

on the above assessment has passed.

For more information, call your assessor at 716/307-3959

Full Value Estimate Value Exemption Value Tax Purpose Exemption Tax Purpose Full Value Estimate Vet Com Ct 20,000 COUNTY/TOWN 20,000

PROPERTY TAXES	<u>S</u>		% Change From	Taxable Assessed Value or Units	Rates per \$1000	
Taxing Purpose		Total Tax Levy	Prior Year		or per Unit	Tax Amount
County Tax - 2017		54,596,538	2.2	134,000.00	12.855235	1,722.60
Town Tax - 2017		609,801	10.4	134,000.00	5.099040	683.27
Fire	TOTAL	55,000	1.0	154,000.00	1.249200	192.38
If 65 or over, and this is your primary residence, you may be						
eligible for a Sr. Citizen exemption. You must apply by 3/1.						

Property description(s): 13 04 07

Penalty/Interest	<u>Amount</u>	Total Due
0.00	2,598.25	2,598.25
25.98	2,598.25	2,624.23
51.97	2,598.25	2,650.22
	<b>0.00</b> 25.98	0.00         2,598.25           25.98         2,598.25

TOTAL TAXES DUE

\$2,598.25

Apply For Third Party Notification By: 11/01/2017

#### CHECK BOX [ ] AND RETURN ENTIRE BILL FOR RECEIPT

Bill No. 000511 2017 TOWN & COUNTY TAXES 046000 46.001-1-9.1 RECEIVER'S STUB Mansfield Town of: Pay By: 01/31/2017 **Bank Code** 0.00 2.598.25 2,598.25 School: Ellicottville Cent 02/28/2017 25.98 2,598.25 2,624.23 Property Address: 7244 Kent Rd TOTAL TAXES DUE 03/31/2017 51.97 2,598.25 2,650.22 \$2,598.25

Labelle Rudolph J Labelle Ruth 7244 Kent Rd Little Valley, NY 14755



\* For Fiscal Year 01/01/2017 to 12/31/2017

\* Warrant Date 01/01/2017

Bill No. Sequence No. Page No.

000512 467

1 of 1

MAKE CHECKS PAYABLE TO: TO PAY IN PERSON

Betty Jane Horning, Collector Town of Mansfield 7691 Toad Hollow Rd Little Valley, NY 14755 716-938-9360 716-257-9288

Monday 9:30AM-3:30PM Thursday 5PM-8PM Saturday 9AM-1PM At Mansfield Town Hall

7691 Toad Hollow Rd

Lackawanna Rod Gun Club PO Box 1974 Blasdell, NY 14219

## SWIS S/B/L ADDRESS & LEGAL DESCRIPTION & CK DIGIT

54.002-1-16 046000 Address: 7602 Windsor Rd Town of: Mansfield Catt-LV Central

NYS Tax & Finance School District Code:

321 - Abandoned ag Roll Sect. 1

Parcel Acreage: Account No.

103.80

**Bank Code** 

School:

**Estimated State Aid:** 

CNTY 21,300,484

TOWN 143,891

PROPERTY TAXPAYER'S BILL OF RIGHTS

The Total Assessed Value of this property is:

For more information, call your assessor at 716/307-3959

48,800 The Uniform Percentage of Value used to establish assessments in your municipality was: 100.00 The assessor estimates the Full Market Value of this property as of July 1, 2015 was: 48,800

If you feel your assessment is too high, you have the right to seek a reduction in the future. For further information, please talk to your assessor or go to www.cattco.org/real\_property. Please note that the period for filing complaints on the above assessment has passed.

Value Tax Purpose Full Value Estimate Value Exemption Exemption Tax Purpose Full Value Estimate

PROPERTY TAXES  Taxing Purpose	<u>Total Tax Levy</u>	% Change From <u>Prior Year</u>	Taxable Assessed Value or Units	Rates per \$1000 or per Unit	Tax Amount
County Tax - 2017	54,596,538	2.2	48,800.00	12.855235	627.34
Town Tax - 2017	609,801	10.4	48,800.00	5.099040	248.83
L.v. Fire Protection TO	TAL 21,500	0.0	48,800.00	.696210	33.98
If 65 or over, and this is your primary residence, you may be					
eligible for a Sr. Citizen ex	emption You must apply by 3/1				

Property description(s): 26 04 07

Penalty/Interest	<u>Amount</u>	Total Due
0.00	910.15	910.15
9.10	910.15	919.25
18.20	910.15	928.35
	<b>0.00</b> 9.10	<b>0.00 910.15</b> 9.10 910.15

TOTAL TAXES DUE

\$910.15

Apply For Third Party Notification By: 11/01/2017

#### CHECK BOX [ ] AND RETURN ENTIRE BILL FOR RECEIPT

Bill No. 000512 2017 TOWN & COUNTY TAXES 046000 RECEIVER'S STUB 54.002-1-16 Mansfield Town of: 910.15 Bank Code Pay By: 01/31/2017 0.00 910.15 School: Catt-LV Central 02/28/2017 9.10 910.15 919.25 Property Address: 7602 Windsor Rd TOTAL TAXES DUE 03/31/2017 18.20 910.15 928.35 \$910.15

Lackawanna Rod Gun Club PO Box 1974 Blasdell, NY 14219



\* For Fiscal Year 01/01/2017 to 12/31/2017

\* Warrant Date 01/01/2017

Bill No. Sequence No.

000513 468

Page No. 1 of 1

#### MAKE CHECKS PAYABLE TO:

Betty Jane Horning, Collector Town of Mansfield 7691 Toad Hollow Rd Little Valley, NY 14755 716-938-9360 716-257-9288

#### TO PAY IN PERSON

Monday 9:30AM-3:30PM Thursday 5PM-8PM Saturday 9AM-1PM At Mansfield Town Hall 7691 Toad Hollow Rd

Lackawanna Rod & Gun Club PO Box 1974 Blasdell, NY 14219

#### SWIS S/B/L ADDRESS & LEGAL DESCRIPTION & CK DIGIT

55.001-1-2 046000

Address: 6301 Rod & Gun Club Rd

Town of: Mansfield Catt-LV Central School:

NYS Tax & Finance School District Code:

534 - Social org. Roll Sect. 1

Parcel Acreage: 113.00

Account No. 0276

**Bank Code** 

CNTY 21,300,484 **Estimated State Aid:** 

141.900

100.00

141.900

TOWN 143,891

PROPERTY TAXPAYER'S BILL OF RIGHTS

The Total Assessed Value of this property is:

For more information, call your assessor at 716/307-3959

The Uniform Percentage of Value used to establish assessments in your municipality was: The assessor estimates the Full Market Value of this property as of July 1, 2015 was:

If you feel your assessment is too high, you have the right to seek a reduction in the future. For further information, please talk to your assessor or go to www.cattco.org/real\_property. Please note that the period for filing complaints on the above assessment has passed.

Value Tax Purpose Full Value Estimate Value Exemption Exemption Tax Purpose Full Value Estimate

PROPERTY TAXES		% Change From	Taxable Assessed Value or Units	Rates per \$1000	
Taxing Purpose	Total Tax Levy	Prior Year		or per Unit	Tax Amount
County Tax - 2017	54,596,538	2.2	141,900.00	12.855235	1,824.16
Town Tax - 2017	609,801	10.4	141,900.00	5.099040	723.55
L.v. Fire Protection TOTAL	21,500	0.0	141,900.00	.696210	98.79
If 65 or over, and this is your primary residence, you may be					
eligible for a Sr. Citizen exemption. You must apply by 3/1.					

Property description(s): 18 04 07

PENALTY SCHEDULE	Penaity/Interest	<u>Amount</u>	Total Due
Due By: 01/31/2017	0.00	2,646.50	2,646.50
02/28/2017	26.47	2,646.50	2,672.97
03/31/2017	52.93	2,646.50	2,699.43

TOTAL TAXES DUE

\$2,646.50

Apply For Third Party Notification By: 11/01/2017

#### CHECK BOX [ ] AND RETURN ENTIRE BILL FOR RECEIPT

Bill No. 000513 2017 TOWN & COUNTY TAXES 046000 RECEIVER'S STUB 55.001-1-2 Mansfield Town of: Pay By: 01/31/2017 **Bank Code** 0.00 2,646.50 2,646.50 School: Catt-LV Central 02/28/2017 26.47 2,646.50 2,672.97 Property Address: 6301 Rod & Gun Club Rd TOTAL TAXES DUE 03/31/2017 52.93 2,646.50 2,699.43 \$2,646.50

Lackawanna Rod & Gun Club PO Box 1974 Blasdell, NY 14219



\* For Fiscal Year 01/01/2017 to 12/31/2017

MAKE CHECKS PAYABLE TO:

Betty Jane Horning, Collector

716-938-9360 716-257-9288

Town of Mansfield

7691 Toad Hollow Rd

Little Valley, NY 14755

\* Warrant Date 01/01/2017

Bill No. Sequence No. Page No.

000515 469

1 of 1

SWIS S/B/L ADDRESS & LEGAL DESCRIPTION & CK DIGIT TO PAY IN PERSON

Monday 9:30AM-3:30PM

Thursday 5PM-8PM Saturday 9AM-1PM At Mansfield Town Hall

7691 Toad Hollow Rd

Laing Family Properties, LLC 8727 Jennings Road

Eden, NY 14057

36.004-1-7.7 046000

Address: Reed Hill Rd (Off)

Town of: Mansfield Ellicottville Cent School:

NYS Tax & Finance School District Code:

45,900

100.00

323 - Vacant rural Roll Sect. 1

Parcel Acreage: Account No. 1000

93.80

**Bank Code** 

**Estimated State Aid:** 

CNTY 21,300,484

TOWN 143,891

PROPERTY TAXPAYER'S BILL OF RIGHTS

The Total Assessed Value of this property is:

For more information, call your assessor at 716/307-3959

The Uniform Percentage of Value used to establish assessments in your municipality was:

The assessor estimates the Full Market Value of this property as of July 1, 2015 was: 45,900 If you feel your assessment is too high, you have the right to seek a reduction in the future. For further information,

please talk to your assessor or go to www.cattco.org/real\_property. Please note that the period for filing complaints on the above assessment has passed.

Value Tax Purpose Full Value Estimate Value Exemption Exemption Tax Purpose Full Value Estimate

PROPERTY TAXES  Taxing Purpose	<u>r</u>	<b>Fotal Tax Levy</b>	% Change From <u>Prior Year</u>	<b>Taxable Assessed Value or Units</b>	Rates per \$1000 or per Unit	Tax Amount
County Tax - 2017		54,596,538	2.2	45,900.00	12.855235	590.06
Town Tax - 2017		609,801	10.4	45,900.00	5.099040	234.05
Fire To	OTAL	55,000	1.0	45,900.00	1.249200	57.34
If 65 or over, and this is your primary residence, you may be						
eligible for a Sr. Citizen e	exemption Yo	u must apply by 3/1.				

Property description(s): 32/40 04 07

Penalty/Interest	<u>Amount</u>	Total Due	
0.00	881.45	881.45	
8.81	881.45	890.26	
17.63	881.45	899.08	
	<b>0.00</b> 8.81	0.00 881.45 8.81 881.45	

TOTAL TAXES DUE

\$881.45

Apply For Third Party Notification By: 11/01/2017

#### CHECK BOX [ ] AND RETURN ENTIRE BILL FOR RECEIPT

Bill No. 000515 2017 TOWN & COUNTY TAXES 046000 36.004-1-7.7 RECEIVER'S STUB Mansfield Town of: Pay By: 01/31/2017 Bank Code 0.00 881.45 881.45 School: Ellicottville Cent 02/28/2017 8.81 881.45 890.26 Property Address: Reed Hill Rd (Off) TOTAL TAXES DUE 03/31/2017 881.45 899.08 17.63 \$881.45

Laing Family Properties, LLC 8727 Jennings Road Eden, NY 14057



\* For Fiscal Year 01/01/2017 to 12/31/2017

\* Warrant Date 01/01/2017

Bill No. Sequence No.

000516 470

Page No.

1 of 1

MAKE CHECKS PAYABLE TO:

Betty Jane Horning, Collector Town of Mansfield 7691 Toad Hollow Rd Little Valley, NY 14755 716-938-9360 716-257-9288

#### TO PAY IN PERSON

Monday 9:30AM-3:30PM Thursday 5PM-8PM Saturday 9AM-1PM At Mansfield Town Hall 7691 Toad Hollow Rd

Laing Family Properties, LLC 8727 Jennings Road Eden, NY 14057

## SWIS S/B/L ADDRESS & LEGAL DESCRIPTION & CK DIGIT

36.004-1-36.2 046000 Address: Erdmann Rd Town of: Mansfield Ellicottville Cent **School:** 

NYS Tax & Finance School District Code:

14,200

100.00

14,200

311 - Res vac land Roll Sect. 1 3.80

Parcel Acreage: Account No.

**Bank Code** 

**Estimated State Aid:** 

CNTY 21,300,484

TOWN 143,891

PROPERTY TAXPAYER'S BILL OF RIGHTS

The Total Assessed Value of this property is:

The Uniform Percentage of Value used to establish assessments in your municipality was: The assessor estimates the Full Market Value of this property as of July 1, 2015 was:

If you feel your assessment is too high, you have the right to seek a reduction in the future. For further information, please talk to your assessor or go to www.cattco.org/real\_property. Please note that the period for filing complaints on the above assessment has passed.

Value Tax Purpose Full Value Estimate Value Exemption Exemption Tax Purpose Full Value Estimate

PROPERTY TAXES		% Change From	Taxable Assessed Value or Units	Rates per \$1000		
Taxing Purpose	Total Tax Levy	Prior Year		or per Unit	Tax Amount	
County Tax - 2017	54,596,538	2.2	14,200.00	12.855235	182.54	
Town Tax - 2017	609,801	10.4	14,200.00	5.099040	72.41	
Fire TOTA	AL 55,000	1.0	14,200.00	1.249200	17.74	
If 65 or over, and this is your primary residence, you may be						
eligible for a Sr. Citizen exemption. You must apply by 3/1.						
For more information, call your assessor at 716/307-3959						

PENALTY SCHEDULE	Penalty/Interest	Amount	<b>Total Due</b>	TOTAL TAXES DUE	\$272.69
Due By: 01/31/2017	0.00	272.69	272.69	TOTAL TAXES DUE	\$414.09
02/28/2017	2.73	272.69	275.42		
03/31/2017	5.45	272.69	278 14		

Apply For Third Party Notification By: 11/01/2017

CHECK BOX [ ] AND RETURN ENTIRE BILL FOR RECEIPT

Bill No. 000516 2017 TOWN & COUNTY TAXES 046000 36.004-1-36.2 RECEIVER'S STUB Mansfield Town of: Pay By: 01/31/2017 **Bank Code** 0.00 272.69 272.69 School: Ellicottville Cent 02/28/2017 2.73 272.69 275.42 Property Address: Erdmann Rd TOTAL TAXES DUE 03/31/2017 272.69 278.14 5.45 \$272.69

Laing Family Properties, LLC 8727 Jennings Road Eden, NY 14057



\* For Fiscal Year 01/01/2017 to 12/31/2017

\* Warrant Date 01/01/2017

Bill No. Sequence No.

000517 471

Page No.

1 of 1

# MAKE CHECKS PAYABLE TO:

Betty Jane Horning, Collector Town of Mansfield 7691 Toad Hollow Rd Little Valley, NY 14755 716-938-9360 716-257-9288

#### TO PAY IN PERSON

Monday 9:30AM-3:30PM Thursday 5PM-8PM Saturday 9AM-1PM At Mansfield Town Hall 7691 Toad Hollow Rd

SWIS S/B/L ADDRESS & LEGAL DESCRIPTION & CK DIGIT

55.001-2-7.4 046000

Address: 6487 Plum Creek Rd

Town of: Mansfield Ellicottville Cent School:

NYS Tax & Finance School District Code:

270,000

100.00

270,000

210 - 1 Family Res Roll Sect. 1

Parcel Acreage: Account No.

**Bank Code** 

CNTY 21,300,484 **Estimated State Aid:** 

4.71

TOWN 143,891

PROPERTY TAXPAYER'S BILL OF RIGHTS

The Total Assessed Value of this property is:

The Uniform Percentage of Value used to establish assessments in your municipality was:

Lamantia Robert S

Amherst, NY 14226

Swan Jeanette Y 65 Elmhurst Rd

The assessor estimates the Full Market Value of this property as of July 1, 2015 was:

If you feel your assessment is too high, you have the right to seek a reduction in the future. For further information, please talk to your assessor or go to www.cattco.org/real\_property. Please note that the period for filing complaints on the above assessment has passed.

Value Tax Purpose Full Value Estimate Value Exemption Exemption Tax Purpose Full Value Estimate

PROPERTY TAXES		% Change From	Taxable Assessed Value or Units	Rates per \$1000		
Taxing Purpose	Total Tax Levy	Prior Year		<u>or per Unit</u>	Tax Amount	
County Tax - 2017	54,596,538	2.2	270,000.00	12.855235	3,470.91	
Town Tax - 2017	609,801	10.4	270,000.00	5.099040	1,376.74	
Evil Fire Protection TOTA	L 24,291	0.0	270,000.00	.525293	141.83	
If 65 or over, and this is your primary residence, you may be						
eligible for a Sr. Citizen exem	option. You must apply by 3/1.					

Property description(s): 02 04 07 Lot 15 Plum Creek N

For more information, call your assessor at 716/307-3959

PENALTY SCHEDULE Penalty/Interest Amount **Total Due** Due By: 01/31/2017 4,989,48 4,989,48 0.00 02/28/2017 49.89 4,989.48 5,039.37 03/31/2017 99.79 4,989.48 5,089.27

TOTAL TAXES DUE

99.79

\$4,989.48

000517

\$4,989.48

Apply For Third Party Notification By: 11/01/2017

5,089.27

#### CHECK BOX [ ] AND RETURN ENTIRE BILL FOR RECEIPT

2017 TOWN & COUNTY TAXES RECEIVER'S STUB Mansfield Town of: Pay By: 01/31/2017 0.00 4,989,48 4.989.48 School: Ellicottville Cent 02/28/2017 49.89 4,989.48 5,039.37 Property Address: 6487 Plum Creek Rd

03/31/2017

Lamantia Robert S Swan Jeanette Y 65 Elmhurst Rd

Amherst, NY 14226

**Bank Code** TOTAL TAXES DUE

046000 55.001-2-7.4

Bill No.

4,989.48

\* For Fiscal Year 01/01/2017 to 12/31/2017

\* Warrant Date 01/01/2017

Bill No. Sequence No.

000518 472

Page No.

1 of 1

#### MAKE CHECKS PAYABLE TO:

Betty Jane Horning, Collector Town of Mansfield 7691 Toad Hollow Rd Little Valley, NY 14755 716-938-9360 716-257-9288

#### TO PAY IN PERSON

Monday 9:30AM-3:30PM Thursday 5PM-8PM Saturday 9AM-1PM At Mansfield Town Hall 7691 Toad Hollow Rd

## SWIS S/B/L ADDRESS & LEGAL DESCRIPTION & CK DIGIT

45.018-1-49 046000 Address: 6676 W Hill Rd Town of: Mansfield Catt-LV Central School:

NYS Tax & Finance School District Code:

30,000

100.00

30,000

210 - 1 Family Res Roll Sect. 1

Parcel Acreage:

Account No.

**Bank Code** 

CNTY 21,300,484 **Estimated State Aid:** 

5.40

TOWN 143,891

PROPERTY TAXPAYER'S BILL OF RIGHTS

Lamphier Kenneth D

6676 W Hill Rd Little Valley, NY 14755

The Total Assessed Value of this property is:

The Uniform Percentage of Value used to establish assessments in your municipality was:

The assessor estimates the Full Market Value of this property as of July 1, 2015 was:

If you feel your assessment is too high, you have the right to seek a reduction in the future. For further information, please talk to your assessor or go to www.cattco.org/real\_property. Please note that the period for filing complaints on the above assessment has passed.

Value Tax Purpose Full Value Estimate Value Exemption Exemption Tax Purpose Full Value Estimate

PROPERTY TAXES  Taxing Purpose	Total Tax Levy	% Change From <u>Prior Year</u>	Taxable Assessed Value or Units	Rates per \$1000 or per Unit	Tax Amount
County Tax - 2017	54,596,538	2.2	30,000.00	12.855235	385.66
Town Tax - 2017	609,801	10.4	30,000.00	5.099040	152.97
L.v. Fire Protection TO	TAL 21,500	0.0	30,000.00	.696210	20.89
If 65 or over, and this is your primary residence, you may be					
eligible for a Sr. Citizen ex	emption You must apply by 3/1				

Property description(s): 59 04 07 Indian Village Sub Div

For more information, call your assessor at 716/307-3959

PENALTY SCHEDULE	Penalty/Interest	<u>Amount</u>	Total Due
Due By: 01/31/2017	0.00	559.52	559.52
02/28/2017	5.60	559.52	565.12
03/31/2017	11.19	559.52	570.71

TOTAL TAXES DUE

\$559.52

Apply For Third Party Notification By: 11/01/2017

## CHECK BOX [ ] AND RETURN ENTIRE BILL FOR RECEIPT

Bill No. 000518 2017 TOWN & COUNTY TAXES 046000 RECEIVER'S STUB 45.018-1-49 Mansfield Town of: Pay By: 01/31/2017 **Bank Code** 0.00 559.52 559.52 School: Catt-LV Central 02/28/2017 5.60 559.52 565.12 Property Address: 6676 W Hill Rd TOTAL TAXES DUE 03/31/2017 11.19 559.52 570.71 \$559.52

Lamphier Kenneth D 6676 W Hill Rd Little Valley, NY 14755



\* For Fiscal Year 01/01/2017 to 12/31/2017

\* Warrant Date 01/01/2017

Bill No. Sequence No.

000519 473

Page No.

1 of 1

#### MAKE CHECKS PAYABLE TO:

Betty Jane Horning, Collector Town of Mansfield 7691 Toad Hollow Rd Little Valley, NY 14755 716-938-9360 716-257-9288

#### TO PAY IN PERSON

Monday 9:30AM-3:30PM Thursday 5PM-8PM Saturday 9AM-1PM At Mansfield Town Hall 7691 Toad Hollow Rd

Langehennig Melinda S Langehennig Christopher 6859 Toad Hollow Rd Little Valley, NY 14755

## SWIS S/B/L ADDRESS & LEGAL DESCRIPTION & CK DIGIT

45.014-1-6 046000

Address: 6859 Toad Hollow Rd

Town of: Mansfield Catt-LV Central School:

NYS Tax & Finance School District Code:

210 - 1 Family Res Roll Sect. 1

Parcel Acreage: 2.96

Account No.

**Bank Code** 

CNTY 21,300,484 **Estimated State Aid:** 

11.000

TOWN 143,891

PROPERTY TAXPAYER'S BILL OF RIGHTS The Total Assessed Value of this property is:

The Uniform Percentage of Value used to establish assessments in your municipality was: 100.00 The assessor estimates the Full Market Value of this property as of July 1, 2015 was: 11.000

If you feel your assessment is too high, you have the right to seek a reduction in the future. For further information, please talk to your assessor or go to www.cattco.org/real\_property. Please note that the period for filing complaints on the above assessment has passed.

For more information, call your assessor at 716/307-3959

Value Tax Purpose Full Value Estimate Value Exemption Exemption Tax Purpose Full Value Estimate

PROPERTY TAXES		% Change From	Taxable Assessed Value or Units	Rates per \$1000		
Taxing Purpose	Total Tax Levy	Prior Year		or per Unit	Tax Amount	
County Tax - 2017	54,596,538	2.2	11,000.00	12.855235	141.41	
Town Tax - 2017	609,801	10.4	11,000.00	5.099040	56.09	
School Relevy					175.46	
L.v. Fire Protection TOTAL	21,500	0.0	11,000.00	.696210	7.66	
If 65 or over, and this is your primary residence, you may be						
eligible for a Sr. Citizen exemption. You must apply by 3/1.						

Property description(s): 60 04 07 Indian Village Sub Div

Penalty/Interest	<u>Amount</u>	Total Due
0.00	380.62	380.62
3.81	380.62	384.43
7.61	380.62	388.23
	<b>0.00</b> 3.81	0.00     380.62       3.81     380.62

TOTAL TAXES DUE

\$380.62

Apply For Third Party Notification By: 11/01/2017

#### CHECK BOX [ ] AND RETURN ENTIRE BILL FOR RECEIPT

Bill No. 000519 2017 TOWN & COUNTY TAXES 046000 RECEIVER'S STUB 45.014-1-6 Mansfield Town of: Pay By: 01/31/2017 **Bank Code** 0.00 380.62 380.62 School: Catt-LV Central 02/28/2017 3.81 380.62 384.43 Property Address: 6859 Toad Hollow Rd TOTAL TAXES DUE 03/31/2017 380.62 388.23 7.61 \$380.62

Langehennig Melinda S Langehennig Christopher 6859 Toad Hollow Rd Little Valley, NY 14755



\* For Fiscal Year 01/01/2017 to 12/31/2017

\* Warrant Date 01/01/2017

Bill No. Sequence No.

000520 474 1 of 1

Page No.

### MAKE CHECKS PAYABLE TO:

Betty Jane Horning, Collector Town of Mansfield 7691 Toad Hollow Rd Little Valley, NY 14755 716-938-9360 716-257-9288

#### TO PAY IN PERSON

Monday 9:30AM-3:30PM Thursday 5PM-8PM Saturday 9AM-1PM At Mansfield Town Hall 7691 Toad Hollow Rd

Lanighan Kevin W Lanighan Kelly A 5527 Pine Loch Ln Williamsville. NY 14221

## SWIS S/B/L ADDRESS & LEGAL DESCRIPTION & CK DIGIT

046000 46.003-1-1.1

Address: 7560 Boyce Hill Rd

**Town of:** Mansfield **School:** Ellicottville Cent

**NYS Tax & Finance School District Code:** 

310.500

100.00

310.500

210 - 1 Family Res Roll Sect. 1

5.20

Parcel Acreage: Account No. 0452

Bank Code

Estimated State Aid:

CNTY 21,300,484

TOWN 143,891

PROPERTY TAXPAYER'S BILL OF RIGHTS

The Uniform Percentage of Volve weed to se

The Uniform Percentage of Value used to establish assessments in your municipality was:

The assessor estimates the Full Market Value of this property as of July 1, 2015 was:

If you feel your assessment is too high, you have the right to seek a reduction in the future. For further information, please talk to your assessor or go to www.cattco.org/real\_property. Please note that the period for filing complaints on the charge agreement has pessed.

on the above assessment has passed.

For more information, call your assessor at 716/307-3959

**Exemption** Value Tax Purpose Full Value Estimate **Exemption** Value Tax Purpose Full Value Estimate

PROPERTY TAXES <u>Taxing Purpose</u>		Total Tax Levy	% Change From <u>Prior Year</u>	Taxable Assessed Value or Units	Rates per \$1000 or per Unit	Tax Amount
County Tax - 2017		54,596,538	2.2	310,500.00	12.855235	3,991.55
Town Tax - 2017		609,801	10.4	310,500.00	5.099040	1,583.25
Fire	TOTAL	55,000	1.0	310,500.00	1.249200	387.88
If 65 or over, and this is your primary residence, you may be						
eligible for a Sr. Citizen exemption. You must apply by 3/1.						

Property description(s): 20/21 04 07

Penalty/Interest	<u>Amount</u>	Total Due
0.00	5,962.68	5,962.68
59.63	5,962.68	6,022.31
119.25	5,962.68	6,081.93
	<b>0.00</b> 59.63	0.00         5,962.68           59.63         5,962.68

TOTAL TAXES DUE

\$5,962.68

Apply For Third Party Notification By: 11/01/2017

Taxes paid by \_\_\_\_\_CA CI

#### CHECK BOX [ ] AND RETURN ENTIRE BILL FOR RECEIPT

Bill No. 000520 2017 TOWN & COUNTY TAXES 046000 46.003-1-1.1 RECEIVER'S STUB Mansfield Town of: Pay By: 01/31/2017 **Bank Code** 0.00 5,962.68 5.962.68 School: Ellicottville Cent 02/28/2017 59.63 5,962.68 6,022.31 Property Address: TOTAL TAXES DUE 7560 Boyce Hill Rd 03/31/2017 119.25 5,962.68 6,081.93 \$5,962.68

Lanighan Kevin W Lanighan Kelly A 5527 Pine Loch Ln Williamsville, NY 14221



\* For Fiscal Year 01/01/2017 to 12/31/2017

\* Warrant Date 01/01/2017

Bill No. Sequence No.

000521

Page No.

475 1 of 1

## MAKE CHECKS PAYABLE TO:

Betty Jane Horning, Collector Town of Mansfield 7691 Toad Hollow Rd Little Valley, NY 14755 716-938-9360 716-257-9288

#### TO PAY IN PERSON

Monday 9:30AM-3:30PM Thursday 5PM-8PM Saturday 9AM-1PM At Mansfield Town Hall 7691 Toad Hollow Rd

Address: Town of:

046000

Mansfield Ellicottville Cent School:

NYS Tax & Finance School District Code:

96,000

100.00

96,000

46.003-1-1.2

Boyce Hill Rd

323 - Vacant rural Roll Sect. 1

SWIS S/B/L ADDRESS & LEGAL DESCRIPTION & CK DIGIT

Parcel Acreage: Account No.

98.05

**Bank Code** 

**Estimated State Aid:** 

CNTY 21,300,484

TOWN 143,891

PROPERTY TAXPAYER'S BILL OF RIGHTS

Lanighan Kevin W

Lanighan Kelly A 5527 Pine Loch Ln

Williamsville, NY 14221

The Total Assessed Value of this property is:

The Uniform Percentage of Value used to establish assessments in your municipality was:

The assessor estimates the Full Market Value of this property as of July 1, 2015 was:

If you feel your assessment is too high, you have the right to seek a reduction in the future. For further information, please talk to your assessor or go to www.cattco.org/real\_property. Please note that the period for filing complaints

on the above assessment has passed.

For more information, call your assessor at 716/307-3959

Value Tax Purpose Full Value Estimate Value Exemption Exemption Tax Purpose Full Value Estimate

PROPERTY TAXE	<u>S</u>		% Change From	Taxable Assessed Value or Units	Rates per \$1000	
Taxing Purpose		Total Tax Levy	Prior Year		or per Unit	Tax Amount
County Tax - 2017		54,596,538	2.2	96,000.00	12.855235	1,234.10
Town Tax - 2017		609,801	10.4	96,000.00	5.099040	489.51
Fire	TOTAL	55,000	1.0	96,000.00	1.249200	119.92
If 65 or over, and this is your primary residence, you may be						
eligible for a Sr. Citizen exemption. You must apply by 3/1.						

Property description(s): 20/21 04 07

PENALTY SCHEDULE	Penaity/Interest	<u>Amount</u>	Total Due
Due By: 01/31/2017	0.00	1,843.53	1,843.53
02/28/2017	18.44	1,843.53	1,861.97
03/31/2017	36.87	1,843.53	1,880.40

TOTAL TAXES DUE

\$1,843.53

Apply For Third Party Notification By: 11/01/2017

## CHECK BOX [ ] AND RETURN ENTIRE BILL FOR RECEIPT

Bill No. 000521 2017 TOWN & COUNTY TAXES 046000 46.003-1-1.2 RECEIVER'S STUB Mansfield Town of: Pay By: 01/31/2017 **Bank Code** 0.00 1.843.53 1.843.53 School: Ellicottville Cent 02/28/2017 18.44 1,843.53 1,861.97 Property Address: Boyce Hill Rd TOTAL TAXES DUE 03/31/2017 1,843.53 1,880.40 36.87 \$1,843.53

Lanighan Kevin W Lanighan Kelly A 5527 Pine Loch Ln Williamsville, NY 14221



\* For Fiscal Year 01/01/2017 to 12/31/2017

\* Warrant Date 01/01/2017

Bill No. Sequence No.

000522 476

Page No.

476 1 of 1

### MAKE CHECKS PAYABLE TO:

Betty Jane Horning, Collector Town of Mansfield 7691 Toad Hollow Rd Little Valley, NY 14755 716-938-9360 716-257-9288

#### TO PAY IN PERSON

Monday 9:30AM-3:30PM Thursday 5PM-8PM Saturday 9AM-1PM At Mansfield Town Hall 7691 Toad Hollow Rd

Lanza Robert J 6860 Hencoop Hollow Rd PO Box 310 Ellicottville, NY 14731

## SWIS S/B/L ADDRESS & LEGAL DESCRIPTION & CK DIGIT

046000 46.003-1-8.1

Address: 6860 Hencoop Hollow Rd

**Town of:** Mansfield **School:** Ellicottville Cent

NYS Tax & Finance School District Code:

280 - Res Multiple Roll Sect. 1
Parcel Acreage: 104.15

Parcel Acreage: Account No. 0306

Bank Code

**Estimated State Aid:** CNTY 21,300,484

274,800

100.00

274,800

TOWN 143,891

PROPERTY TAXPAYER'S BILL OF RIGHTS

The Total Assessed Value of this property is:

For more information, call your assessor at 716/307-3959

The **Uniform Percentage of Value** used to establish assessments in your municipality was:

The assessor estimates the **Full Market Value** of this property **as of July 1, 2015 was:** 

If you feel your assessment is too high, you have the right to seek a reduction in the future. For further information, please talk to your assessor or go to www.cattco.org/real\_property. Please note that the period for filing complaints on the above assessment has passed.

Exemption Value Tax Purpose Full Value Estimate Exemption Value Tax Purpose Full Value Estimate

PROPERTY TAXES			% Change From	Taxable Assessed Value or Units	Rates per \$1000	
<b>Taxing Purpose</b>		Total Tax Levy	Prior Year	Tulium 12 125505500 Vulue 02 Claus	or per Unit	Tax Amount
County Tax - 2017		54,596,538	2.2	274,800.00	12.855235	3,532.62
Town Tax - 2017		609,801	10.4	274,800.00	5.099040	1,401.22
<b>Evil Fire Protection</b>	TOTAL	24,291	0.0	274,800.00	.525293	144.35
If 65 or over, and this is your primary residence, you may be						
eligible for a Sr. Citizen exemption. You must apply by 3/1.						

Property description(s): 04/11/12 04 07

PENALTY SCH	EDULE <u>Penalty/Inte</u>	erest Amount	Total Due
Due By: 01/31/20	0.00	0 5,078.19	5,078.19
02/28/20	017 50.78	5,078.19	5,128.97
03/31/20	017 101.50	6 5,078.19	5,179.75

TOTAL TAXES DUE

\$5,078.19

Apply For Third Party Notification By: 11/01/2017

Taxes paid by \_\_\_\_\_CA CH

#### CHECK BOX [ ] AND RETURN ENTIRE BILL FOR RECEIPT

Bill No. 000522 2017 TOWN & COUNTY TAXES 046000 46.003-1-8.1 RECEIVER'S STUB Mansfield Town of: Pay By: 01/31/2017 **Bank Code** 0.00 5.078.19 5.078.19 School: Ellicottville Cent 02/28/2017 50.78 5,078.19 5,128.97 Property Address: TOTAL TAXES DUE 6860 Hencoop Hollow Rd 5,078.19 03/31/2017 101.56 5,179.75 \$5,078.19

Lanza Robert J 6860 Hencoop Hollow Rd PO Box 310 Ellicottville, NY 14731



\* For Fiscal Year 01/01/2017 to 12/31/2017

\* Warrant Date 01/01/2017

Bill No. Sequence No.

000523 477

Page No. 1 of 1

### MAKE CHECKS PAYABLE TO:

Betty Jane Horning, Collector Town of Mansfield 7691 Toad Hollow Rd Little Valley, NY 14755 716-938-9360 716-257-9288

#### TO PAY IN PERSON

Monday 9:30AM-3:30PM Thursday 5PM-8PM Saturday 9AM-1PM At Mansfield Town Hall 7691 Toad Hollow Rd

# SWIS S/B/L ADDRESS & LEGAL DESCRIPTION & CK DIGIT

55.001-1-16.2 046000

Address: 7502 Dublin Hollow Rd

Town of: Mansfield Ellicottville Cent School:

NYS Tax & Finance School District Code:

210 - 1 Family Res Roll Sect. 1

Parcel Acreage: 23.81 Account No.

**Bank Code** 

CNTY 21,300,484 **Estimated State Aid:** 148,500

100.00

148,500

TOWN 143,891

PROPERTY TAXPAYER'S BILL OF RIGHTS

Lapi Alan J

Lapi Mollie

7502 Dublin Hollow Rd

Salamanca, NY 14779

The Total Assessed Value of this property is:

The Uniform Percentage of Value used to establish assessments in your municipality was: The assessor estimates the Full Market Value of this property as of July 1, 2015 was:

If you feel your assessment is too high, you have the right to seek a reduction in the future. For further information, please talk to your assessor or go to www.cattco.org/real\_property. Please note that the period for filing complaints

on the above assessment has passed.

For more information, call your assessor at 716/307-3959

Value Tax Purpose Full Value Estimate Value Exemption Exemption Tax Purpose Full Value Estimate

PROPERTY TAXES			% Change From	Taxable Assessed Value or Units	Rates per \$1000		
Taxing Purpose		Total Tax Levy	Prior Year		or per Unit	Tax Amount	
County Tax - 2017		54,596,538	2.2	148,500.00	12.855235	1,909.00	
Town Tax - 2017		609,801	10.4	148,500.00	5.099040	757.21	
L.v. Fire Protection	TOTAL	21,500	0.0	148,500.00	.696210	103.39	
If 65 or over, and this is your primary residence, you may be							
eligible for a Sr. Citizen	eligible for a Sr. Citizen exemption. You must apply by 3/1.						

Property description(s): 17 04 07

Penaity/Interest	Amount	<u> 1 otal Due</u>
0.00	2,769.60	2,769.60
27.70	2,769.60	2,797.30
55.39	2,769.60	2,824.99
	<b>0.00</b> 27.70	0.00     2,769.60       27.70     2,769.60

TOTAL TAXES DUE

\$2,769.60

Apply For Third Party Notification By: 11/01/2017

#### CHECK BOX [ ] AND RETURN ENTIRE BILL FOR RECEIPT

Bill No. 000523 2017 TOWN & COUNTY TAXES 046000 55.001-1-16.2 RECEIVER'S STUB Mansfield Town of: Pay By: 01/31/2017 **Bank Code** 0.00 2,769.60 2,769.60 School: Ellicottville Cent 02/28/2017 27.70 2,769.60 2,797.30 Property Address: 7502 Dublin Hollow Rd TOTAL TAXES DUE 03/31/2017 55.39 2,769.60 2,824.99 \$2,769.60

Lapi Alan J Lapi Mollie 7502 Dublin Hollow Rd Salamanca, NY 14779



\* For Fiscal Year 01/01/2017 to 12/31/2017

\* Warrant Date 01/01/2017

Bill No. Sequence No. Page No.

000524 478

1 of 1

#### MAKE CHECKS PAYABLE TO:

Betty Jane Horning, Collector Town of Mansfield 7691 Toad Hollow Rd Little Valley, NY 14755 716-938-9360 716-257-9288

#### TO PAY IN PERSON

Monday 9:30AM-3:30PM Thursday 5PM-8PM Saturday 9AM-1PM At Mansfield Town Hall 7691 Toad Hollow Rd

LaPoint Paul J LaPoint Cathy M 50 Blue Heron Ct East Amherst, NY 14051

## SWIS S/B/L ADDRESS & LEGAL DESCRIPTION & CK DIGIT

46.003-1-41.1 046000 Address: 6545 Woodard Rd Town of: Mansfield

Ellicottville Cent School: NYS Tax & Finance School District Code:

240 - Rural res Roll Sect. 1

450,000

100.00

450,000

Parcel Acreage: 68.25 Account No. 0061

**Bank Code** 

**Estimated State Aid:** 

CNTY 21,300,484

TOWN 143,891

# PROPERTY TAXPAYER'S BILL OF RIGHTS

The Total Assessed Value of this property is:

For more information, call your assessor at 716/307-3959

The Uniform Percentage of Value used to establish assessments in your municipality was: The assessor estimates the Full Market Value of this property as of July 1, 2015 was:

If you feel your assessment is too high, you have the right to seek a reduction in the future. For further information, please talk to your assessor or go to www.cattco.org/real\_property. Please note that the period for filing complaints on the above assessment has passed.

Value Tax Purpose Full Value Estimate Value Exemption Exemption Tax Purpose Full Value Estimate

PROPERTY TAXES			% Change From	Taxable Assessed Value or Units	Rates per \$1000	
<b>Taxing Purpose</b>		Total Tax Levy	Prior Year		or per Unit	Tax Amount
County Tax - 2017		54,596,538	2.2	450,000.00	12.855235	5,784.86
Town Tax - 2017		609,801	10.4	450,000.00	5.099040	2,294.57
Evil Fire Protection	TOTAL	24,291	0.0	450,000.00	.525293	236.38
If 65 or over, and this is your primary residence, you may be						
eligible for a Sr. Citize	n exemption.	You must apply by 3/1.				

Property description(s): 19 04 07

PENALTY SCHEDULE	Penalty/Interest	Amount	Total Due
Due By: 01/31/2017	0.00	8,315.81	8,315.81
02/28/2017	83.16	8,315.81	8,398.97
03/31/2017	166.32	8,315.81	8,482.13

TOTAL TAXES DUE

\$8,315.81

Apply For Third Party Notification By: 11/01/2017

#### CHECK BOX [ ] AND RETURN ENTIRE BILL FOR RECEIPT

Bill No. 000524 2017 TOWN & COUNTY TAXES 046000 46.003-1-41.1 RECEIVER'S STUB Mansfield Town of: Pay By: 01/31/2017 **Bank Code** 0.00 8.315.81 8.315.81 School: Ellicottville Cent 02/28/2017 83.16 8,315.81 8,398.97 Property Address: 6545 Woodard Rd TOTAL TAXES DUE 03/31/2017 166.32 8,315.81 8,482.13 \$8,315.81

LaPoint Paul J LaPoint Cathy M 50 Blue Heron Ct East Amherst, NY 14051



\* For Fiscal Year 01/01/2017 to 12/31/2017

\* Warrant Date 01/01/2017

Bill No. Sequence No.

000525

Page No.

479 1 of 1

# MAKE CHECKS PAYABLE TO:

Betty Jane Horning, Collector Town of Mansfield 7691 Toad Hollow Rd Little Valley, NY 14755 716-938-9360 716-257-9288

#### TO PAY IN PERSON

Monday 9:30AM-3:30PM Thursday 5PM-8PM Saturday 9AM-1PM At Mansfield Town Hall 7691 Toad Hollow Rd

# SWIS S/B/L ADDRESS & LEGAL DESCRIPTION & CK DIGIT

54.002-1-24.14 046000 Address: Dublin Rd Town of: Mansfield Catt-LV Central School:

NYS Tax & Finance School District Code:

314 - Rural vac<10 Roll Sect. 1

Parcel Acreage: 7.22 Account No. 1064

**Bank Code** 

CNTY 21,300,484 **Estimated State Aid:** 

26,400

TOWN 143,891

PROPERTY TAXPAYER'S BILL OF RIGHTS

LaPoint Paul J

LaPoint Cathy M 50 Blue Heron Ct

East Amherst, NY 14051

The Total Assessed Value of this property is:

The Uniform Percentage of Value used to establish assessments in your municipality was: 100.00 The assessor estimates the Full Market Value of this property as of July 1, 2015 was: 26,400

If you feel your assessment is too high, you have the right to seek a reduction in the future. For further information, please talk to your assessor or go to www.cattco.org/real\_property. Please note that the period for filing complaints

on the above assessment has passed.

For more information, call your assessor at 716/307-3959

Value Tax Purpose Full Value Estimate Value Exemption Exemption Tax Purpose Full Value Estimate

PROPERTY TAXES  Taxing Purpose	Total Tax Levy	% Change From <u>Prior Year</u>	Taxable Assessed Value or Units	Rates per \$1000 or per Unit	Tax Amount
County Tax - 2017	54,596,538	2.2	26,400.00	12.855235	339.38
Town Tax - 2017	609,801	10.4	26,400.00	5.099040	134.61
L.v. Fire Protection TO	OTAL 21,500	0.0	26,400.00	.696210	18.38
If 65 or over, and this is your primary residence, you may be					
eligible for a Sr. Citizen e	xemption You must apply by 3/1				

Property description(s): 25 04 07

Penalty/Interest	<u>Amount</u>	Total Due
0.00	492.37	492.37
4.92	492.37	497.29
9.85	492.37	502.22
	<b>0.00</b> 4.92	4.92 492.37

TOTAL TAXES DUE

\$492.37

Apply For Third Party Notification By: 11/01/2017

#### CHECK BOX [ ] AND RETURN ENTIRE BILL FOR RECEIPT

Bill No. 000525 2017 TOWN & COUNTY TAXES 046000 54.002-1-24.14 RECEIVER'S STUB Mansfield Town of: Pay By: 01/31/2017 **Bank Code** 0.00 492.37 492.37 School: Catt-LV Central 02/28/2017 4.92 492.37 497.29 Property Address: Dublin Rd TOTAL TAXES DUE 502.22 03/31/2017 9.85 492.37 \$492.37

LaPoint Paul J LaPoint Cathy M 50 Blue Heron Ct East Amherst, NY 14051



\* For Fiscal Year 01/01/2017 to 12/31/2017

\* Warrant Date 01/01/2017

Bill No. Sequence No.

000526 480

Page No. 1 of 1

# MAKE CHECKS PAYABLE TO:

Betty Jane Horning, Collector Town of Mansfield 7691 Toad Hollow Rd Little Valley, NY 14755 716-938-9360 716-257-9288

#### TO PAY IN PERSON

Monday 9:30AM-3:30PM Thursday 5PM-8PM Saturday 9AM-1PM At Mansfield Town Hall 7691 Toad Hollow Rd

Laraba Ronald W Laraba Jane W 57 Old Falls Blvd

North Tonawanda, NY 14120

## SWIS S/B/L ADDRESS & LEGAL DESCRIPTION & CK DIGIT

046000 54.002-1-24.8
Address: 8 Dublin Hills Rd
Mansfield
School: Catt-LV Central

NYS Tax & Finance School District Code:

198,100

100.00

198,100

210 - 1 Family Res Roll Sect. 1
Parcel Acreage: 5.01

Parcel Acreage: Account No. 0985

Bank Code

**Estimated State Aid:** 

CNTY 21,300,484

TOWN 143,891

PROPERTY TAXPAYER'S BILL OF RIGHTS

The Total Assessed Value of this property is:

For more information, call your assessor at 716/307-3959

The **Uniform Percentage of Value** used to establish assessments in your municipality was:

The assessor estimates the **Full Market Value** of this property **as of July 1, 2015 was:** 

If you feel your assessment is too high, you have the right to seek a reduction in the future. For further information, please talk to your assessor or go to www.cattco.org/real\_property. Please note that the period for filing complaints on the above assessment has passed.

Exemption Value Tax Purpose Full Value Estimate Exemption Value Tax Purpose Full Value Estimate

PROPERTY TAXES			% Change From	Taxable Assessed Value or Units	Rates per \$1000	
Taxing Purpose		Total Tax Levy	Prior Year		or per Unit	Tax Amount
County Tax - 2017		54,596,538	2.2	198,100.00	12.855235	2,546.62
Town Tax - 2017		609,801	10.4	198,100.00	5.099040	1,010.12
L.v. Fire Protection	TOTAL	21,500	0.0	198,100.00	.696210	137.92
If 65 or over, and this is your primary residence, you may be						
eligible for a Sr. Citize	en exemption.	You must apply by 3/1.				

Property description(s): 25 4 7

PENALTY SCHEDULE		Penaity/Interest	<u>Amount</u>	Total Due	
Due By: 0	1/31/2017	0.00	3,694.66	3,694.66	
0	2/28/2017	36.95	3,694.66	3,731.61	
0	3/31/2017	73.89	3,694.66	3,768.55	

TOTAL TAXES DUE

\$3,694.66

Apply For Third Party Notification By: 11/01/2017

Taxes paid by \_\_\_\_\_CA CH

#### CHECK BOX [ ] AND RETURN ENTIRE BILL FOR RECEIPT

Bill No. 000526 2017 TOWN & COUNTY TAXES 046000 54.002-1-24.8 RECEIVER'S STUB Mansfield Town of: **Bank Code** Pay By: 01/31/2017 0.00 3,694,66 3,694.66 School: Catt-LV Central 02/28/2017 36.95 3,694.66 3,731.61 Property Address: TOTAL TAXES DUE 8 Dublin Hills Rd 03/31/2017 3,694.66 3,768.55 73.89 \$3,694.66

Laraba Ronald W Laraba Jane W 57 Old Falls Blvd North Tonawanda, NY 14120



\* For Fiscal Year 01/01/2017 to 12/31/2017

\* Warrant Date 01/01/2017

Bill No. Sequence No.

000527 481

Page No.

1 of 1

#### MAKE CHECKS PAYABLE TO:

Betty Jane Horning, Collector Town of Mansfield 7691 Toad Hollow Rd Little Valley, NY 14755 716-938-9360 716-257-9288

#### TO PAY IN PERSON

Monday 9:30AM-3:30PM Thursday 5PM-8PM Saturday 9AM-1PM At Mansfield Town Hall 7691 Toad Hollow Rd

Larimi, LLC PO Box 1264

Ellicottville, NY 14731

## SWIS S/B/L ADDRESS & LEGAL DESCRIPTION & CK DIGIT

55.001-2-5.2 046000

Address: 6415 Hencoop Hollow Rd

Town of: Mansfield Ellicottville Cent School:

NYS Tax & Finance School District Code:

210 - 1 Family Res Roll Sect. 1 200.00 X 140.00

**Parcel Dimensions:** 

209,000

100.00

Account No.

**Bank Code** 

**Estimated State Aid:** 

CNTY 21,300,484

TOWN 143,891

PROPERTY TAXPAYER'S BILL OF RIGHTS

The Total Assessed Value of this property is:

The Uniform Percentage of Value used to establish assessments in your municipality was: The assessor estimates the Full Market Value of this property as of July 1, 2015 was:

209,000 If you feel your assessment is too high, you have the right to seek a reduction in the future. For further information, please talk to your assessor or go to www.cattco.org/real\_property. Please note that the period for filing complaints

on the above assessment has passed.

For more information, call your assessor at 716/307-3959

Value Tax Purpose Full Value Estimate Value Exemption Exemption Tax Purpose Full Value Estimate

PROPERTY TAXES			% Change From	Taxable Assessed Value or Units	Rates per \$1000		
Taxing Purpose		Total Tax Levy	Prior Year		or per Unit	Tax Amount	
County Tax - 2017		54,596,538	2.2	209,000.00	12.855235	2,686.74	
Town Tax - 2017		609,801	10.4	209,000.00	5.099040	1,065.70	
Evil Fire Protection	TOTAL	24,291	0.0	209,000.00	.525293	109.79	
If 65 or over, and this is your primary residence, you may be							
eligible for a Sr. Citize	eligible for a Sr. Citizen exemption. You must apply by 3/1.						

Property description(s): 02 04 07

PENALTY SCHEDULE	Penaity/Interest	<u>Amount</u>	Total Due
Due By: 01/31/2017	0.00	3,862.23	3,862.23
02/28/2017	38.62	3,862.23	3,900.85
03/31/2017	77.24	3,862.23	3,939.47

TOTAL TAXES DUE

\$3,862.23

000527

046000 55.001-2-5.2

Bill No.

Apply For Third Party Notification By: 11/01/2017

Mansfield

Ellicottville Cent

6415 Hencoop Hollow Rd

#### CHECK BOX [ ] AND RETURN ENTIRE BILL FOR RECEIPT

2017 TOWN & COUNTY TAXES RECEIVER'S STUB

Pay By: 01/31/2017 **Bank Code** 0.00 3,862,23 3.862.23 02/28/2017 38.62 3,862.23 3,900.85

TOTAL TAXES DUE 03/31/2017 77.24 3,862.23 3,939.47 \$3,862.23

Larimi, LLC PO Box 1264 Ellicottville, NY 14731

Town of:

School:

Property Address:



\* For Fiscal Year 01/01/2017 to 12/31/2017

\* Warrant Date 01/01/2017

Bill No. Sequence No.

000528

Page No.

482 1 of 1

## MAKE CHECKS PAYABLE TO:

Betty Jane Horning, Collector Town of Mansfield 7691 Toad Hollow Rd Little Valley, NY 14755 716-938-9360 716-257-9288

#### TO PAY IN PERSON

Monday 9:30AM-3:30PM Thursday 5PM-8PM Saturday 9AM-1PM At Mansfield Town Hall 7691 Toad Hollow Rd

Larson Paul A 28639 Ravens Prairie Dr Katy, TX 77494

## SWIS S/B/L ADDRESS & LEGAL DESCRIPTION & CK DIGIT

36.004-1-34 046000 Address: Eddy Rd Town of: Mansfield Catt-LV Central School:

NYS Tax & Finance School District Code:

66,900

100.00

66,900

323 - Vacant rural Roll Sect. 1

Parcel Acreage: 100.78

Account No. 0043

**Estimated State Aid:** 

**Bank Code** 

CNTY 21,300,484

TOWN 143,891

## PROPERTY TAXPAYER'S BILL OF RIGHTS

The Total Assessed Value of this property is:

For more information, call your assessor at 716/307-3959

The Uniform Percentage of Value used to establish assessments in your municipality was: The assessor estimates the Full Market Value of this property as of July 1, 2015 was:

If you feel your assessment is too high, you have the right to seek a reduction in the future. For further information, please talk to your assessor or go to www.cattco.org/real\_property. Please note that the period for filing complaints on the above assessment has passed.

Value Tax Purpose Full Value Estimate Value Exemption Exemption Tax Purpose Full Value Estimate

PROPERTY TAXE	<u>S</u>		% Change From	Taxable Assessed Value or Units	Rates per \$1000		
Taxing Purpose		Total Tax Levy	Prior Year	Tunus Tabbesseu Vuide 62 Cinus	or per Unit	Tax Amount	
County Tax - 2017		54,596,538	2.2	66,900.00	12.855235	860.02	
Town Tax - 2017		609,801	10.4	66,900.00	5.099040	341.13	
Fire	TOTAL	55,000	1.0	66,900.00	1.249200	83.57	
If 65 or over, and this is your primary residence, you may be							
eligible for a Sr. Citiz	eligible for a Sr. Citizen exemption. You must apply by 3/1.						

Ff 2110.00 Property description(s): 47/55/59 04 07 Amount 0.00 1,284.72 02/28/2017

PENALTY SCHEDULE Penalty/Interest **Total Due** Due By: 01/31/2017 1.284.72 1,284.72 1,297.57 12.85 03/31/2017 25.69 1,284.72 1,310.41

TOTAL TAXES DUE

\$1,284.72

000528

36.004-1-34

Apply For Third Party Notification By: 11/01/2017

#### CHECK BOX [ ] AND RETURN ENTIRE BILL FOR RECEIPT

2017 TOWN & COUNTY TAXES RECEIVER'S STUB Mansfield Town of: Pay By: 01/31/2017 School: Catt-LV Central Property Address: Eddy Rd

0.00 1,284,72 1,284,72 02/28/2017 12.85 1,284.72 1,297.57 03/31/2017 25.69 1,284.72 1,310.41

TOTAL TAXES DUE \$1,284.72

Bill No.

046000

**Bank Code** 

Larson Paul A 28639 Ravens Prairie Dr Katy, TX 77494



\* For Fiscal Year 01/01/2017 to 12/31/2017

\* Warrant Date 01/01/2017

Bill No. Sequence No.

000529 483

Page No.

1 of 1

#### MAKE CHECKS PAYABLE TO:

Betty Jane Horning, Collector Town of Mansfield 7691 Toad Hollow Rd Little Valley, NY 14755 716-938-9360 716-257-9288

#### TO PAY IN PERSON

Monday 9:30AM-3:30PM Thursday 5PM-8PM Saturday 9AM-1PM At Mansfield Town Hall 7691 Toad Hollow Rd

Laski Ronald Laski Margaret 12910 Sanders Hill Rd Strykersville, NY 14145

## SWIS S/B/L ADDRESS & LEGAL DESCRIPTION & CK DIGIT

37.003-1-44 046000

Address: 7543 Ellicottville-Maples Rd

Town of: Mansfield Ellicottville Cent School:

NYS Tax & Finance School District Code:

270 - Mfg housing Roll Sect. 1

Parcel Acreage: 2.84

Account No.

**Bank Code** 

CNTY 21,300,484 **Estimated State Aid:** 

TOWN 143,891

PROPERTY TAXPAYER'S BILL OF RIGHTS The Total Assessed Value of this property is:

For more information, call your assessor at 716/307-3959

27,500 The Uniform Percentage of Value used to establish assessments in your municipality was: 100.00 The assessor estimates the Full Market Value of this property as of July 1, 2015 was: 27,500

If you feel your assessment is too high, you have the right to seek a reduction in the future. For further information, please talk to your assessor or go to www.cattco.org/real\_property. Please note that the period for filing complaints on the above assessment has passed.

Value Tax Purpose Full Value Estimate Value Exemption Exemption Tax Purpose Full Value Estimate

PROPERTY TA Taxing Purpose		Total Tax Levy	% Change From <u>Prior Year</u>	Taxable Assessed Value or Units	Rates per \$1000 or per Unit	Tax Amount
County Tax - 20	17	54,596,538	2.2	27,500.00	12.855235	353.52
Town Tax - 2017	7	609,801	10.4	27,500.00	5.099040	140.22
Fire	TOTAL	55,000	1.0	27,500.00	1.249200	34.35
If 65 or over, and	d this is your prima	ry residence, you may be				
eligible for a Sr	Citizen exemption	You must apply by 3/1				

Property description(s): 23 04 07

Penalty/Interest	<u>Amount</u>	Total Due
0.00	528.09	528.09
5.28	528.09	533.37
10.56	528.09	538.65
	<b>0.00</b> 5.28	0.00         528.09           5.28         528.09

TOTAL TAXES DUE

\$528.09

Apply For Third Party Notification By: 11/01/2017

## CHECK BOX [ ] AND RETURN ENTIRE BILL FOR RECEIPT

Bill No. 000529 2017 TOWN & COUNTY TAXES 046000 RECEIVER'S STUB 37.003-1-44 Mansfield Town of: Pay By: 01/31/2017 **Bank Code** 0.00 528.09 528.09 School: Ellicottville Cent 02/28/2017 5.28 528.09 533.37 Property Address: TOTAL TAXES DUE 7543 Ellicottville-Maples Rd 03/31/2017 10.56 528.09 538.65 \$528.09

Laski Ronald Laski Margaret 12910 Sanders Hill Rd Strykersville, NY 14145



\* For Fiscal Year 01/01/2017 to 12/31/2017

\* Warrant Date 01/01/2017

Bill No. Sequence No.

000530 484

Page No.

1 of 1

# MAKE CHECKS PAYABLE TO:

Betty Jane Horning, Collector Town of Mansfield 7691 Toad Hollow Rd Little Valley, NY 14755 716-938-9360 716-257-9288

#### TO PAY IN PERSON

Monday 9:30AM-3:30PM Thursday 5PM-8PM Saturday 9AM-1PM At Mansfield Town Hall 7691 Toad Hollow Rd

Lazareth Donald F Lazareth Shirl 2 Timmsdale Cres Fonthill Ontario, Canada L0S1E5

## SWIS S/B/L ADDRESS & LEGAL DESCRIPTION & CK DIGIT

55.001-1-18 046000

Address: 7442 Windsor Rd

Town of: Mansfield Ellicottville Cent School:

NYS Tax & Finance School District Code:

145,000

210 - 1 Family Res Roll Sect. 1

Parcel Acreage: 3.84

Account No.

**Bank Code** 

**Estimated State Aid:** 

CNTY 21,300,484

TOWN 143,891

PROPERTY TAXPAYER'S BILL OF RIGHTS

The Total Assessed Value of this property is:

The Uniform Percentage of Value used to establish assessments in your municipality was: 100.00 The assessor estimates the Full Market Value of this property as of July 1, 2015 was: 145,000

If you feel your assessment is too high, you have the right to seek a reduction in the future. For further information, please talk to your assessor or go to www.cattco.org/real\_property. Please note that the period for filing complaints

on the above assessment has passed.

For more information, call your assessor at 716/307-3959

Value Tax Purpose Full Value Estimate Value Exemption Exemption Tax Purpose Full Value Estimate

PROPERTY TAXES			% Change From	Taxable Assessed Value or Units	Rates per \$1000	
Taxing Purpose		Total Tax Levy	<u>Prior Year</u>		<u>or per Unit</u>	Tax Amount
County Tax - 2017		54,596,538	2.2	145,000.00	12.855235	1,864.01
Town Tax - 2017		609,801	10.4	145,000.00	5.099040	739.36
L.v. Fire Protection	TOTAL	21,500	0.0	145,000.00	.696210	100.95
If 65 or over, and this is your primary residence, you may be						
eligible for a Sr. Citize	n exemption.	You must apply by 3/1.				

Property description(s): 18 04 07

renaity/interest	Amount	Total Due
0.00	2,704.32	2,704.32
27.04	2,704.32	2,731.36
54.09	2,704.32	2,758.41
	<b>0.00</b> 27.04	0.00         2,704.32           27.04         2,704.32

TOTAL TAXES DUE

\$2,704.32

Apply For Third Party Notification By: 11/01/2017

#### CHECK BOX [ ] AND RETURN ENTIRE BILL FOR RECEIPT

Bill No. 000530 2017 TOWN & COUNTY TAXES 046000 RECEIVER'S STUB 55.001-1-18 Mansfield Town of: Pay By: 01/31/2017 **Bank Code** 0.00 2,704.32 2,704.32 School: Ellicottville Cent 02/28/2017 27.04 2,704.32 2,731.36 Property Address: 7442 Windsor Rd TOTAL TAXES DUE 2,758.41 03/31/2017 54.09 2,704.32 \$2,704.32

Lazareth Donald F Lazareth Shirl 2 Timmsdale Cres Fonthill Ontario, Canada L0S1E5



\* For Fiscal Year 01/01/2017 to 12/31/2017

\* Warrant Date 01/01/2017

Bill No. Sequence No. Page No.

000531

485 1 of 1

# MAKE CHECKS PAYABLE TO:

Betty Jane Horning, Collector Town of Mansfield 7691 Toad Hollow Rd Little Valley, NY 14755 716-938-9360 716-257-9288

#### TO PAY IN PERSON

Monday 9:30AM-3:30PM Thursday 5PM-8PM Saturday 9AM-1PM At Mansfield Town Hall 7691 Toad Hollow Rd

# SWIS S/B/L ADDRESS & LEGAL DESCRIPTION & CK DIGIT

45.002-1-39 046000 Address: 7129 Kidney Rd Town of: Mansfield Catt-LV Central School:

NYS Tax & Finance School District Code:

25,600

270 - Mfg housing Roll Sect. 1

21.81

Parcel Acreage: Account No. 0284

**Estimated State Aid:** 

**Bank Code** 

CNTY 21,300,484 TOWN 143,891

Leavell Kathryn A 35 White St Springville, NY 14141

PROPERTY TAXPAYER'S BILL OF RIGHTS

Leavell Jeffrev W

The Total Assessed Value of this property is:

For more information, call your assessor at 716/307-3959

The Uniform Percentage of Value used to establish assessments in your municipality was:

100.00 The assessor estimates the Full Market Value of this property as of July 1, 2015 was: 25,600 If you feel your assessment is too high, you have the right to seek a reduction in the future. For further information,

please talk to your assessor or go to www.cattco.org/real\_property. Please note that the period for filing complaints on the above assessment has passed.

Value Tax Purpose Full Value Estimate Value Exemption Exemption Tax Purpose Full Value Estimate

PROPERTY TAXES Taxing Purpose	Total Tax Levy	% Change From <u>Prior Year</u>	<b>Taxable Assessed Value or Units</b>	Rates per \$1000 or per Unit	Tax Amount	
County Tax - 2017	54,596,538	2.2	25,600.00	12.855235	329.09	
Town Tax - 2017	609,801	10.4	25,600.00	5.099040	130.54	
School Relevy					408.33	
Fire TOT	AL 55,000	1.0	25,600.00	1.249200	31.98	
If 65 or over, and this is you	r primary residence, you may be					
eligible for a Sr. Citizen exemption. You must apply by 3/1.						

Property description(s): 45 04 07

Penalty/Interest	<u>Amount</u>	Total Due
0.00	899.94	899.94
9.00	899.94	908.94
18.00	899.94	917.94
	<b>0.00</b> 9.00	<b>0.00 899.94</b> 9.00 899.94

TOTAL TAXES DUE

\$899.94

Apply For Third Party Notification By: 11/01/2017

## CHECK BOX [ ] AND RETURN ENTIRE BILL FOR RECEIPT

Bill No. 000531 2017 TOWN & COUNTY TAXES 046000 RECEIVER'S STUB 45.002-1-39 Mansfield Town of: Pay By: 01/31/2017 **Bank Code** 0.00 899.94 899.94 School: Catt-LV Central 02/28/2017 9.00 899.94 908.94 Property Address: TOTAL TAXES DUE 7129 Kidney Rd 899.94 03/31/2017 18.00 917.94 \$899.94

Leavell Jeffrey W Leavell Kathryn A 35 White St Springville, NY 14141



\* For Fiscal Year 01/01/2017 to 12/31/2017

\* Warrant Date 01/01/2017

Bill No. Sequence No. Page No.  $\begin{array}{c} 000532 \\ 486 \end{array}$ 

486 1 of 1

#### **MAKE CHECKS PAYABLE TO:**

Betty Jane Horning, Collector Town of Mansfield 7691 Toad Hollow Rd Little Valley, NY 14755 716-938-9360 716-257-9288

#### TO PAY IN PERSON

Monday 9:30AM-3:30PM Thursday 5PM-8PM Saturday 9AM-1PM At Mansfield Town Hall 7691 Toad Hollow Rd

Leek William Phelan Ryan 58 Victory Ave

Lackawanna, NY 14218

## SWIS S/B/L ADDRESS & LEGAL DESCRIPTION & CK DIGIT

04600036.020-1-12Address:8015 Cross RdTown of:MansfieldSchool:Catt-LV Central

NYS Tax & Finance School District Code:

25,000

100.00

25,000

210 - 1 Family Res Roll Sect. 1
Parcel Acreage: 1.50

Parcel Acreage:
Account No. 0364

**Estimated State Aid:** 

Bank Code

CNTY 21,300,484

TOWN 143,891

## PROPERTY TAXPAYER'S BILL OF RIGHTS

The Total Assessed Value of this property is:

For more information, call your assessor at 716/307-3959

The Uniform Percentage of Value used to establish assessments in your municipality was:

The assessor estimates the Full Market Value of this property as of July 1, 2015 was:

If you feel your assessment is too high, you have the right to seek a reduction in the future. For further information, please talk to your assessor or go to www.cattco.org/real\_property. Please note that the period for filing complaints on the above assessment has passed.

Exemption Value Tax Purpose Full Value Estimate Exemption Value Tax Purpose Full Value Estimate

PROPERTY TAXES <u>Taxing Purpose</u>	Total Tax Levy	% Change From <u>Prior Year</u>	<b>Taxable Assessed Value or Units</b>	Rates per \$1000 or per Unit	Tax Amount
County Tax - 2017	54,596,538	2.2	25,000.00	12.855235	321.38
Town Tax - 2017	609,801	10.4	25,000.00	5.099040	127.48
School Relevy					398.76
Fire TOTAL	55,000	1.0	25,000.00	1.249200	31.23
If 65 or over, and this is your pri	mary residence, you may be				
eligible for a Sr. Citizen exempti	on. You must apply by 3/1.				

Property description(s): 39 04 07

Penalty/Interest	<u>Amount</u>	Total Due
0.00	878.85	878.85
8.79	878.85	887.64
17.58	878.85	896.43
	<b>0.00</b> 8.79	0.00         878.85           8.79         878.85

TOTAL TAXES DUE

\$878.85

Apply For Third Party Notification By: 11/01/2017

Taxes paid by \_\_\_\_\_CA CH

## CHECK BOX [ ] AND RETURN ENTIRE BILL FOR RECEIPT

Bill No. 000532 2017 TOWN & COUNTY TAXES 046000 RECEIVER'S STUB 36.020-1-12 Mansfield Town of: Pay By: 01/31/2017 **Bank Code** 0.00 878.85 878.85 School: Catt-LV Central 02/28/2017 8.79 878.85 887.64 Property Address: 8015 Cross Rd TOTAL TAXES DUE 03/31/2017 17.58 878.85 896.43 \$878.85

Leek William Phelan Ryan 58 Victory Ave Lackawanna, NY 14218



\* For Fiscal Year 01/01/2017 to 12/31/2017

\* Warrant Date 01/01/2017

Bill No. Sequence No.

000533 487

Page No.

1 of 1

# MAKE CHECKS PAYABLE TO:

Betty Jane Horning, Collector Town of Mansfield 7691 Toad Hollow Rd Little Valley, NY 14755 716-938-9360 716-257-9288

#### TO PAY IN PERSON

Monday 9:30AM-3:30PM Thursday 5PM-8PM Saturday 9AM-1PM At Mansfield Town Hall 7691 Toad Hollow Rd

SWIS S/B/L ADDRESS & LEGAL DESCRIPTION & CK DIGIT

45.004-1-25.9 046000 Address: 6668 Sodum Rd Town of: Mansfield Catt-LV Central School:

NYS Tax & Finance School District Code:

145,000

210 - 1 Family Res Roll Sect. 1 Parcel Acreage: 5.30

Account No.

**Bank Code** 

**Estimated State Aid:** 

CNTY 21,300,484

TOWN 143,891

PROPERTY TAXPAYER'S BILL OF RIGHTS

Lewis Mark E

Lewis Steven A 6668 Sodum Rd

Little Valley, NY 14755

The Total Assessed Value of this property is:

The Uniform Percentage of Value used to establish assessments in your municipality was: 100.00 The assessor estimates the Full Market Value of this property as of July 1, 2015 was: 145,000

If you feel your assessment is too high, you have the right to seek a reduction in the future. For further information, please talk to your assessor or go to www.cattco.org/real\_property. Please note that the period for filing complaints

on the above assessment has passed.

Value Tax Purpose Full Value Estimate Value Exemption Exemption Tax Purpose Full Value Estimate

PROPERTY TAXES			% Change From	Taxable Assessed Value or Units	Rates per \$1000	
Taxing Purpose		Total Tax Levy	Prior Year		or per Unit	Tax Amount
County Tax - 2017		54,596,538	2.2	145,000.00	12.855235	1,864.01
Town Tax - 2017		609,801	10.4	145,000.00	5.099040	739.36
School Relevy						2,312.82
L.v. Fire Protection	TOTAL	21,500	0.0	145,000.00	.696210	100.95
If 65 or over, and this is your primary residence, you may be						

eligible for a Sr. Citizen exemption. You must apply by 3/1. For more information, call your assessor at 716/307-3959 Taxes from one or more prior levies remain due and owing. For payment information contact the County Treasurers

Office at 716/701-3296 or 716/938-2290.

CONTINUED FAILURE TO PAY ALL OF THE TAXES LEVIED AGAINST THE PROPERTY WILL RESULT IN THE LOSS OF YOUR PROPERTY.

Property description(s): 51 04 07

PENALTY SCHEDULE	Penaity/Interest	<u>Amount</u>	Total Due
Due By: 01/31/2017	0.00	5,017.14	5,017.14
02/28/2017	50.17	5,017.14	5,067.31
03/31/2017	100.34	5,017.14	5,117.48

TOTAL TAXES DUE

2017 TOWN & COUNTY TAXES

\$5,017.14

000533

Apply For Third Party Notification By: 11/01/2017

#### CHECK BOX [ ] AND RETURN ENTIRE BILL FOR RECEIPT

RECEIVER'S STUB Mansfield Town of: Pay By: 01/31/2017 0.00 5.017.14 5.017.14 School: Catt-LV Central 02/28/2017 50.17 5,017.14 5,067.31 Property Address: 6668 Sodum Rd 5,017.14 5,117.48 03/31/2017 100.34

\$5,017.14 \*\* Prior Taxes Due \*\*

046000 45.004-1-25.9

TOTAL TAXES DUE

Bill No.

**Bank Code** 

Lewis Mark E Lewis Steven A 6668 Sodum Rd Little Valley, NY 14755



\* For Fiscal Year 01/01/2017 to 12/31/2017

\* Warrant Date 01/01/2017

Bill No. Sequence No.

000534 488

Page No. 1 of 1

#### **MAKE CHECKS PAYABLE TO:**

Betty Jane Horning, Collector Town of Mansfield 7691 Toad Hollow Rd Little Valley, NY 14755 716-938-9360 716-257-9288

#### TO PAY IN PERSON

Monday 9:30AM-3:30PM Thursday 5PM-8PM Saturday 9AM-1PM At Mansfield Town Hall 7691 Toad Hollow Rd 046000 55.001-2-29.14

Address: 7197 Bibbs Rd
Town of: Mansfield
School: Ellicottville Cent

**NYS Tax & Finance School District Code:** 

260,000

100.00

260,000

SWIS S/B/L ADDRESS & LEGAL DESCRIPTION & CK DIGIT

210 - 1 Family Res Roll Sect. 1

Parcel Acreage: 5.65

Account No. 0745

**Bank Code** 

Estimated State Aid:

CNTY 21,300,484

TOWN 143,891

PROPERTY TAXPAYER'S BILL OF RIGHTS

Lewis Robert W

Ellicottville, NY 14731

PO Box 624

The Total Assessed Value of this property is:

The Uniform Percentage of Value used to establish assessments in your municipality was:

The assessor estimates the Full Market Value of this property as of July 1, 2015 was:

If you feel your assessment is too high, you have the right to seek a reduction in the future. For further information, please talk to your assessor or go to www.cattco.org/real\_property. Please note that the period for filing complaints

on the above assessment has passed.

For more information, call your assessor at 716/307-3959

**Exemption** Value Tax Purpose Full Value Estimate **Exemption** Value Tax Purpose Full Value Estimate

PROPERTY TAXES		% Change From	Taxable Assessed Value or Units	Rates per \$1000			
Taxing Purpose	Total Tax Levy	Prior Year		or per Unit	Tax Amount		
County Tax - 2017	54,596,538	2.2	260,000.00	12.855235	3,342.36		
Town Tax - 2017	609,801	10.4	260,000.00	5.099040	1,325.75		
Evil Fire Protection TOT	TAL 24,291	0.0	260,000.00	.525293	136.58		
If 65 or over, and this is your primary residence, you may be							
eligible for a Sr. Citizen exe	eligible for a Sr. Citizen exemption. You must apply by 3/1.						

Property description(s): 02 04 07

Penalty/Interest	<u>Amount</u>	Total Due
0.00	4,804.69	4,804.69
48.05	4,804.69	4,852.74
96.09	4,804.69	4,900.78
	<b>0.00</b> 48.05	<b>0.00 4,804.69</b> 48.05 4,804.69

TOTAL TAXES DUE

\$4,804.69

Apply For Third Party Notification By: 11/01/2017

Taxes paid by \_\_\_\_\_CA CH

#### CHECK BOX [ ] AND RETURN ENTIRE BILL FOR RECEIPT

Bill No. 000534 2017 TOWN & COUNTY TAXES 046000 55.001-2-29.14 RECEIVER'S STUB Mansfield Town of: Pay By: 01/31/2017 **Bank Code** 0.00 4.804.69 4.804.69 School: Ellicottville Cent 02/28/2017 48.05 4,804.69 4,852.74 Property Address: 7197 Bibbs Rd TOTAL TAXES DUE 03/31/2017 96.09 4,804.69 4,900.78 \$4,804.69

Lewis Robert W PO Box 624 Ellicottville, NY 14731



\* For Fiscal Year 01/01/2017 to 12/31/2017

\* Warrant Date 01/01/2017

Bill No. Sequence No.

000535 489

Page No. 1 of 1

### MAKE CHECKS PAYABLE TO:

Betty Jane Horning, Collector Town of Mansfield 7691 Toad Hollow Rd Little Valley, NY 14755 716-938-9360 716-257-9288

#### TO PAY IN PERSON

Monday 9:30AM-3:30PM Thursday 5PM-8PM Saturday 9AM-1PM At Mansfield Town Hall 7691 Toad Hollow Rd

SWIS S/B/L ADDRESS & LEGAL DESCRIPTION & CK DIGIT

55.001-2-29.31 046000

Address: Bibbs Rd Town of: Mansfield Ellicottville Cent School:

NYS Tax & Finance School District Code:

90,000

311 - Res vac land Roll Sect. 1

Parcel Acreage: 1.00

Account No.

**Bank Code** 

CNTY 21,300,484 **Estimated State Aid:** 

TOWN 143,891

PROPERTY TAXPAYER'S BILL OF RIGHTS The Total Assessed Value of this property is:

Lewis Robert W

Ellicottville, NY 14731

PO Box 624

The Uniform Percentage of Value used to establish assessments in your municipality was: 100.00 The assessor estimates the Full Market Value of this property as of July 1, 2015 was: 90,000

If you feel your assessment is too high, you have the right to seek a reduction in the future. For further information, please talk to your assessor or go to www.cattco.org/real\_property. Please note that the period for filing complaints

on the above assessment has passed.

For more information, call your assessor at 716/307-3959

Value Tax Purpose Full Value Estimate Value Exemption Exemption Tax Purpose Full Value Estimate

PROPERTY TAXES		% Change From	Taxable Assessed Value or Units	Rates per \$1000		
Taxing Purpose	Total Tax Levy	Prior Year		or per Unit	Tax Amount	
County Tax - 2017	54,596,538	2.2	90,000.00	12.855235	1,156.97	
Town Tax - 2017	609,801	10.4	90,000.00	5.099040	458.91	
Evil Fire Protection TOTAL	24,291	0.0	90,000.00	.525293	47.28	
If 65 or over, and this is your primary residence, you may be						
eligible for a Sr. Citizen exemption. You must apply by 3/1.						

PENALTY SCHEDULE		Penalty/Interest	<b>Amount</b>	<b>Total Due</b>
Due By:	01/31/2017	0.00	1,663.16	1,663.16
	02/28/2017	16.63	1,663.16	1,679.79
	03/31/2017	33.26	1,663.16	1,696.42

TOTAL TAXES DUE

\$1,663.16

Apply For Third Party Notification By: 11/01/2017

#### CHECK BOX [ ] AND RETURN ENTIRE BILL FOR RECEIPT

2017 TOWN & COUNTY TAXES RECEIVER'S STUB Mansfield Town of: Pay By: 01/31/2017 0.00 School: Ellicottville Cent

1.663.16 1,663.16 02/28/2017 16.63 1,663.16 1,679.79 03/31/2017 1,663.16 1,696.42 33.26

TOTAL TAXES DUE \$1,663.16

046000 55.001-2-29.31

000535

Bill No.

**Bank Code** 

Lewis Robert W PO Box 624 Ellicottville, NY 14731

Bibbs Rd

Property Address:



\* For Fiscal Year 01/01/2017 to 12/31/2017

\* Warrant Date 01/01/2017

Bill No. Sequence No.

000536 490

Page No.

1 of 1

#### MAKE CHECKS PAYABLE TO:

Betty Jane Horning, Collector Town of Mansfield 7691 Toad Hollow Rd Little Valley, NY 14755 716-938-9360 716-257-9288

#### TO PAY IN PERSON

Monday 9:30AM-3:30PM Thursday 5PM-8PM Saturday 9AM-1PM At Mansfield Town Hall 7691 Toad Hollow Rd

SWIS S/B/L ADDRESS & LEGAL DESCRIPTION & CK DIGIT

37.003-1-59 046000 Address: 7696 Maples Rd Town of: Mansfield Ellicottville Cent School:

NYS Tax & Finance School District Code:

220 - 2 Family Res Roll Sect. 1 **Parcel Dimensions:** 115.00 X 146.00

Account No. 0120

**Bank Code** 

CNTY 21,300,484 **Estimated State Aid:** 

85,000

100.00

85,000

TOWN 143,891

PROPERTY TAXPAYER'S BILL OF RIGHTS

PO Box 548 Olean, NY 14760

Liddy Properties, LLC

The Total Assessed Value of this property is:

The Uniform Percentage of Value used to establish assessments in your municipality was:

The assessor estimates the Full Market Value of this property as of July 1, 2015 was:

If you feel your assessment is too high, you have the right to seek a reduction in the future. For further information, please talk to your assessor or go to www.cattco.org/real\_property. Please note that the period for filing complaints

on the above assessment has passed.

Value Tax Purpose Full Value Estimate Value Exemption Exemption Tax Purpose Full Value Estimate

PROPERTY TAXES <u>Taxing Purpose</u>	Total Tax Levy	% Change From <u>Prior Year</u>	Taxable Assessed Value or Units	Rates per \$1000 or per Unit	Tax Amount	
County Tax - 2017	54,596,538	2.2	85,000.00	12.855235	1,092.69	
Town Tax - 2017	609,801	10.4	85,000.00	5.099040	433.42	
School Relevy					517.47	
Fire TOTA	L 55,000	1.0	85,000.00	1.249200	106.18	
If 65 or over, and this is your primary residence, you may be						
eligible for a Sr. Citizen exem	otion. You must apply by 3/1.					

Property description(s): 23 04 07 Cp-450-432

For more information, call your assessor at 716/307-3959

PENALTY SCHEDULE	Penalty/Interest	<u>Amount</u>	<u>Total Due</u>
Due By: 01/31/2017	0.00	2,149.76	2,149.76
02/28/2017	21.50	2,149.76	2,171.26
03/31/2017	43.00	2,149.76	2,192.76

TOTAL TAXES DUE

\$2,149.76

Apply For Third Party Notification By: 11/01/2017

#### CHECK BOX [ ] AND RETURN ENTIRE BILL FOR RECEIPT

Bill No. 000536 2017 TOWN & COUNTY TAXES 046000 RECEIVER'S STUB 37.003-1-59 Mansfield Town of: Pay By: 01/31/2017 **Bank Code** 0.00 2.149.76 2.149.76 School: Ellicottville Cent 02/28/2017 21.50 2,149.76 2,171.26 Property Address: TOTAL TAXES DUE 7696 Maples Rd 03/31/2017 2,149.76 2,192.76 43.00 \$2,149.76

Liddy Properties, LLC PO Box 548 Olean, NY 14760



\* For Fiscal Year 01/01/2017 to 12/31/2017

\* Warrant Date 01/01/2017

Bill No. Sequence No.

000537 491

Page No.

491 1 of 1

# MAKE CHECKS PAYABLE TO:

Betty Jane Horning, Collector Town of Mansfield 7691 Toad Hollow Rd Little Valley, NY 14755 716-938-9360 716-257-9288

Ag Dist

#### **TO PAY IN PERSON**

Monday 9:30AM-3:30PM Thursday 5PM-8PM Saturday 9AM-1PM At Mansfield Town Hall 7691 Toad Hollow Rd

## SWIS S/B/L ADDRESS & LEGAL DESCRIPTION & CK DIGIT

046000 36.004-1-1.1

**Address:** 8229 Otto-Maples Rd

Town of: Mansfield School: Catt-LV Central

NYS Tax & Finance School District Code:

120 - Field crops Roll Sect. 1

Parcel Acreage: 76.65 Account No. 0277

Bank Code

Estimated State Aid: CNTY 21,300,484

62,400

100.00

62,400

TOWN 143,891

PROPERTY TAXPAYER'S BILL OF RIGHTS

Lindhurst Jeffrey

Crofton, MD 21114

Lindhurst Mark 1603 Petes Ct

The Total Assessed Value of this property is:

The **Uniform Percentage of Value** used to establish assessments in your municipality was:

CO/TOWN/SCH

The assessor estimates the Full Market Value of this property as of July 1, 2015 was:

If you feel your assessment is too high, you have the right to seek a reduction in the future. For further information, please talk to your assessor or go to www.cattco.org/real\_property. Please note that the period for filing complaints

on the above assessment has passed.

Exemption Value Tax Purpose Full Value Estimate Exemption Value Tax Purpose Full Value Estimate

PROPERTY TAXES Taxing Purpose	Total Tax Levy	% Change From Prior Year	<b>Taxable Assessed Value or Units</b>	Rates per \$1000 or per Unit	Tax Amount	
C	£4.50¢.539	2.2	62 400 00	12.055225	902.17	
County Tax - 2017	54,596,538	2.2	62,400.00	12.855235	802.17	
Town Tax - 2017	609,801	10.4	62,400.00	5.099040	318.18	
Fire TOTAL	L 55,000	1.0	62,400.00	1.249200	77.95	
If 65 or over, and this is your primary residence, you may be						
eligible for a Sr. Citizen exemption. You must apply by 3/1.						

MAY BE SUBJECT TO PAYMENT UNDER AG DIST LAW UNTIL 2020

For more information, call your assessor at 716/307-3959

Property description(s): 48 04 07

PENALTY SCHEDULE	Penalty/Interest	<b>Amount</b>	<b>Total Due</b>	TOTAL TAVECDIE
Due By: 01/31/2017	0.00	1,198.30	1,198.30	TOTAL TAXES DUE
02/28/2017	11.98	1,198.30	1,210.28	
03/31/2017	23.97	1,198.30	1,222.27	

\$1,198.30

Apply For Third Party Notification By: 11/01/2017

Taxes paid by \_\_\_\_\_CA CH

#### CHECK BOX [ ] AND RETURN ENTIRE BILL FOR RECEIPT

Bill No. 000537 2017 TOWN & COUNTY TAXES 046000 36.004-1-1.1 RECEIVER'S STUB Mansfield Town of: Pay By: 01/31/2017 **Bank Code** 0.00 1.198.30 1.198.30 School: Catt-LV Central 02/28/2017 11.98 1,198.30 1,210.28 Property Address: TOTAL TAXES DUE 8229 Otto-Maples Rd 03/31/2017 23.97 1,198.30 1,222.27 \$1,198.30

Lindhurst Jeffrey Lindhurst Mark 1603 Petes Ct Crofton, MD 21114



\* For Fiscal Year 01/01/2017 to 12/31/2017

\* Warrant Date 01/01/2017

Bill No. Sequence No.

000538 492

Page No. 492

#### **MAKE CHECKS PAYABLE TO:**

Betty Jane Horning, Collector Town of Mansfield 7691 Toad Hollow Rd Little Valley, NY 14755 716-938-9360 716-257-9288

#### TO PAY IN PERSON

Monday 9:30AM-3:30PM Thursday 5PM-8PM Saturday 9AM-1PM At Mansfield Town Hall 7691 Toad Hollow Rd

## SWIS S/B/L ADDRESS & LEGAL DESCRIPTION & CK DIGIT

04600036.004-1-1.3Address:Co Rd 13 (Off)Town of:MansfieldSchool:Catt-LV Central

NYS Tax & Finance School District Code:

105 - Vac farmland Roll Sect. 1 Parcel Acreage: 102.20

Parcel Acreage: Account No. 0947

**Bank Code** 

CNTY 21,300,484 TOWN 143,891

# PROPERTY TAXPAYER'S BILL OF RIGHTS

Lindhurst Jeffrey

Crofton, MD 21114

Lindhurst Mark 1603 Petes Ct

The Total Assessed Value of this property is:

43,500 as: 100.00

**Estimated State Aid:** 

The **Uniform Percentage of Value** used to establish assessments in your municipality was: 100.00
The assessor estimates the **Full Market Value** of this property **as of July 1, 2015 was:** 43,500

If you feel your assessment is too high, you have the right to seek a reduction in the future. For further information, please talk to your assessor or go to www.cattco.org/real\_property. Please note that the period for filing complaints on the above assessment has passed.

Exemption	Value	Tax Purpose	Full Value Estimate	<u>Exemption</u>	Value	Tax Purpose	Full Value Estimate
Ag Dist		CO/TOWN/SCI					

PROPERTY TAXE	<u>S</u>		% Change From	Taxable Assessed Value or Units	Rates per \$1000	
Taxing Purpose		Total Tax Levy	Prior Year		or per Unit	Tax Amount
County Tax - 2017		54,596,538	2.2	43,500.00	12.855235	559.20
Town Tax - 2017		609,801	10.4	43,500.00	5.099040	221.81
Fire	TOTAL	55,000	1.0	43,500.00	1.249200	54.34
If 65 or over, and this is your primary residence, you may be						
eligible for a Sr. Citiz	zen exemption.	You must apply by 3/1.				

MAY BE SUBJECT TO PAYMENT UNDER AG DIST LAW UNTIL 2020

For more information, call your assessor at 716/307-3959

Property description(s): 48 04 07

renaity/interest	Amount	1 otal Due	
0.00	835.35	835.35	T
8.35	835.35	843.70	
16.71	835.35	852.06	
	<b>0.00</b> 8.35	0.00         835.35           8.35         835.35	0.00         835.35         835.35           8.35         835.35         843.70

TOTAL TAXES DUE

\$835.35

Apply For Third Party Notification By: 11/01/2017

Taxes paid by \_\_\_\_\_CA CH

#### CHECK BOX [ ] AND RETURN ENTIRE BILL FOR RECEIPT

Bill No. 000538 2017 TOWN & COUNTY TAXES 046000 36.004-1-1.3 RECEIVER'S STUB Mansfield Town of: Pay By: 01/31/2017 Bank Code 0.00 835.35 835.35 School: Catt-LV Central 02/28/2017 8.35 835.35 843.70 Property Address: Co Rd 13 (Off) TOTAL TAXES DUE 03/31/2017 16.71 852.06 835.35 \$835.35

Lindhurst Jeffrey Lindhurst Mark 1603 Petes Ct Crofton, MD 21114



\* For Fiscal Year 01/01/2017 to 12/31/2017

\* Warrant Date 01/01/2017

Bill No. Sequence No.

5.75

Page No.

#### MAKE CHECKS PAYABLE TO:

Betty Jane Horning, Collector Town of Mansfield 7691 Toad Hollow Rd Little Valley, NY 14755 716-938-9360 716-257-9288

#### TO PAY IN PERSON

Monday 9:30AM-3:30PM Thursday 5PM-8PM Saturday 9AM-1PM At Mansfield Town Hall 7691 Toad Hollow Rd

# SWIS S/B/L ADDRESS & LEGAL DESCRIPTION & CK DIGIT

36.004-1-1.4 046000 Address: Otto-Maples Rd Town of: Mansfield Catt-LV Central School:

NYS Tax & Finance School District Code:

147,600

100.00

147,600

210 - 1 Family Res Roll Sect. 1

Parcel Acreage:

Account No.

**Bank Code** 

**Estimated State Aid:** 

CNTY 21,300,484

TOWN 143,891

# PROPERTY TAXPAYER'S BILL OF RIGHTS

The Total Assessed Value of this property is:

Lindhurst Jeffrey

Crofton, MD 21114

Lindhurst Mark 1603 Petes Ct

The Uniform Percentage of Value used to establish assessments in your municipality was: The assessor estimates the Full Market Value of this property as of July 1, 2015 was:

If you feel your assessment is too high, you have the right to seek a reduction in the future. For further information, please talk to your assessor or go to www.cattco.org/real\_property. Please note that the period for filing complaints

on the above assessment has passed.

For more information, call your assessor at 716/307-3959

Value Tax Purpose Full Value Estimate Value Exemption Exemption Tax Purpose Full Value Estimate

PROPERTY TAXES  Taxing Purpose		Total Tax Levy	% Change From <u>Prior Year</u>	Taxable Assessed Value or Units	Rates per \$1000 or per Unit	Tax Amount
County Tax - 2017		54,596,538	2.2	147,600.00	12.855235	1,897.43
Town Tax - 2017		609,801	10.4	147,600.00	5.099040	752.62
Fire	TOTAL	55,000	1.0	147,600.00	1.249200	184.38
If 65 or over, and this is your primary residence, you may be						
eligible for a Sr. Citizen exemption. You must apply by 3/1.						

PENALTY SCHEDULE	Penalty/Interest	<b>Amount</b>	<b>Total Due</b>	TO
Due By: 01/31/2017	0.00	2,834.43	2,834.43	TO
02/28/2017	28.34	2,834.43	2,862.77	
03/31/2017	56.69	2,834.43	2,891.12	

TAL TAXES DUE \$2,834.43

Bill No.

**Bank Code** 

000539

\$2,834.43

046000 36.004-1-1.4

TOTAL TAXES DUE

Apply For Third Party Notification By: 11/01/2017

Otto-Maples Rd

#### CHECK BOX [ ] AND RETURN ENTIRE BILL FOR RECEIPT

2017 TOWN & COUNTY TAXES RECEIVER'S STUB Mansfield Town of: Pay By: 01/31/2017 0.00 2,834,43 School: Catt-LV Central Property Address:

2,834,43 02/28/2017 28.34 2,834.43 2,862.77 03/31/2017 56.69 2,834.43 2,891.12

Lindhurst Jeffrey Lindhurst Mark 1603 Petes Ct Crofton, MD 21114



\* For Fiscal Year 01/01/2017 to 12/31/2017

\* Warrant Date 01/01/2017

Bill No. Sequence No.

000540 494

Page No. 494

#### MAKE CHECKS PAYABLE TO:

Betty Jane Horning, Collector Town of Mansfield 7691 Toad Hollow Rd Little Valley, NY 14755 716-938-9360 716-257-9288

#### TO PAY IN PERSON

Monday 9:30AM-3:30PM Thursday 5PM-8PM Saturday 9AM-1PM At Mansfield Town Hall 7691 Toad Hollow Rd

Linsalata Frank Linsalata Jocelyn 875 Andrews Ln Gates Mills, OH 44040

## SWIS S/B/L ADDRESS & LEGAL DESCRIPTION & CK DIGIT

046000 55.001-2-5.1

Address: 6425 Hencoop Hollow Rd

**Town of:** Mansfield **School:** Ellicottville Cent

**NYS Tax & Finance School District Code:** 

560,000

100.00

560,000

240 - Rural res Roll Sect. 1

36.84

Parcel Acreage: Account No. 0145

Bank Code

**Estimated State Aid:** 

CNTY 21,300,484

TOWN 143,891

PROPERTY TAXPAYER'S BILL OF RIGHTS

The Total Assessed Value of this property is:

For more information, call your assessor at 716/307-3959

The **Uniform Percentage of Value** used to establish assessments in your municipality was:

The assessor estimates the **Full Market Value** of this property **as of July 1, 2015 was:** 

If you feel your assessment is too high, you have the right to seek a reduction in the future. For further information, please talk to your assessor or go to www.cattco.org/real\_property. Please note that the period for filing complaints on the above assessment has passed.

Exemption Value Tax Purpose Full Value Estimate Exemption Value Tax Purpose Full Value Estimate

PROPERTY TAXES <u>Taxing Purpose</u>	Total Tax Levy	% Change From <u>Prior Year</u>	<b>Taxable Assessed Value or Units</b>	Rates per \$1000 or per Unit	Tax Amount
County Tax - 2017	54,596,538	2.2	560,000.00	12.855235	7,198.93
Town Tax - 2017	609,801	10.4	560,000.00	5.099040	2,855.46
Evil Fire Protection TOTAL	24,291	0.0	560,000.00	.525293	294.16
If 65 or over, and this is your primar	y residence, you may be				
eligible for a Sr. Citizen exemption.	You must apply by 3/1.				

Property description(s): 03 04 07

PENALTY SCHEDU	LE <u>Penaity/Interest</u>	<u>Amount</u>	Total Due
Due By: 01/31/2017	0.00	10,348.55	10,348.55
02/28/2017	103.49	10,348.55	10,452.04
03/31/2017	206.97	10,348.55	10,555.52

TOTAL TAXES DUE

\$10,348.55

Apply For Third Party Notification By: 11/01/2017

Taxes paid by \_\_\_\_\_CA CH

#### CHECK BOX [ ] AND RETURN ENTIRE BILL FOR RECEIPT

Bill No. 000540 2017 TOWN & COUNTY TAXES 046000 55.001-2-5.1 RECEIVER'S STUB Mansfield Town of: Pay By: 01/31/2017 **Bank Code** 0.00 10,348.55 10,348.55 School: Ellicottville Cent 02/28/2017 103.49 10,348.55 10,452.04 Property Address: TOTAL TAXES DUE 6425 Hencoop Hollow Rd 10,348.55 03/31/2017 206.97 10,555.52 \$10,348.55

Linsalata Frank Linsalata Jocelyn 875 Andrews Ln Gates Mills, OH 44040



\* For Fiscal Year 01/01/2017 to 12/31/2017

\* Warrant Date 01/01/2017

Bill No. Sequence No.

000541 495

Page No. 1 of 1

#### MAKE CHECKS PAYABLE TO:

Betty Jane Horning, Collector Town of Mansfield 7691 Toad Hollow Rd Little Valley, NY 14755 716-938-9360 716-257-9288

#### TO PAY IN PERSON

Monday 9:30AM-3:30PM Thursday 5PM-8PM Saturday 9AM-1PM At Mansfield Town Hall 7691 Toad Hollow Rd

# SWIS S/B/L ADDRESS & LEGAL DESCRIPTION & CK DIGIT

55.001-2-32.7 046000 Address: Westmont Ridge Town of: Mansfield Ellicottville Cent **School:** 

NYS Tax & Finance School District Code:

386,750

100.00

311 - Res vac land Roll Sect. 1

Parcel Acreage: 0.85

Account No.

**Estimated State Aid:** 

**Bank Code** 

CNTY 21,300,484

TOWN 143,891

# PROPERTY TAXPAYER'S BILL OF RIGHTS

Lochhead Scott

Carlisle, Ont, Canada

3 Bogle Dr

LOR 1H2

The Total Assessed Value of this property is:

For more information, call your assessor at 716/307-3959

The Uniform Percentage of Value used to establish assessments in your municipality was: The assessor estimates the Full Market Value of this property as of July 1, 2015 was:

386,750 If you feel your assessment is too high, you have the right to seek a reduction in the future. For further information, please talk to your assessor or go to www.cattco.org/real\_property. Please note that the period for filing complaints on the above assessment has passed.

Value Tax Purpose Full Value Estimate Value Exemption Exemption Tax Purpose Full Value Estimate

PROPERTY TAXES			% Change From	Taxable Assessed Value or Units	Rates per \$1000	
Taxing Purpose		Total Tax Levy	Prior Year	Tunus Tabbesseu Vuide 62 Cinus	or per Unit	Tax Amount
County Tax - 2017		54,596,538	2.2	386,750.00	12.855235	4,971.76
Town Tax - 2017		609,801	10.4	386,750.00	5.099040	1,972.05
Evil Fire Protection	TOTAL	24,291	0.0	386,750.00	.525293	203.16
If 65 or over, and this is your primary residence, you may be						
eligible for a Sr. Citizer	n exemption	You must apply by 3/1.				

PENALTY SCHEDULE	Penalty/Interest	Amount	<b>Total Due</b>	TOTAL TAVES DIE	\$7 1 <i>14</i> 07
Due By: 01/31/2017	0.00	7,146.97	7,146.97	TOTAL TAXES DUE	\$7,146.97
02/28/2017	71.47	7,146.97	7,218.44		
03/31/2017	142.04	7 146 97	7 280 01		

Apply For Third Party Notification By: 11/01/2017

#### CHECK BOX [ ] AND RETURN ENTIRE BILL FOR RECEIPT

Bill No. 000541 2017 TOWN & COUNTY TAXES 046000 55.001-2-32.7 RECEIVER'S STUB Mansfield Town of: Pay By: 01/31/2017 **Bank Code** 0.00 7.146.97 7.146.97 School: Ellicottville Cent 02/28/2017 71.47 7,146.97 7,218.44 Property Address: TOTAL TAXES DUE Westmont Ridge 03/31/2017 142.94 7,146.97 7,289.91 \$7,146.97

Lochhead Scott 3 Bogle Dr Carlisle, Ont, Canada LOR 1H2



\* For Fiscal Year 01/01/2017 to 12/31/2017

\* Warrant Date 01/01/2017

Bill No. Sequence No.

000542 496

Page No. 1 of 1

#### MAKE CHECKS PAYABLE TO:

Betty Jane Horning, Collector Town of Mansfield 7691 Toad Hollow Rd Little Valley, NY 14755 716-938-9360 716-257-9288

#### TO PAY IN PERSON

Monday 9:30AM-3:30PM Thursday 5PM-8PM Saturday 9AM-1PM At Mansfield Town Hall 7691 Toad Hollow Rd

## SWIS S/B/L ADDRESS & LEGAL DESCRIPTION & CK DIGIT

55.001-2-32.8 046000 Address: Westmont Ridge Town of: Mansfield Ellicottville Cent School:

NYS Tax & Finance School District Code:

159,250

100.00

159,250

311 - Res vac land Roll Sect. 1 0.35

Parcel Acreage: Account No.

**Bank Code** 

CNTY 21,300,484 **Estimated State Aid:** 

TOWN 143,891

PROPERTY TAXPAYER'S BILL OF RIGHTS

Lochhead Scott

Carlisle, Ont, Canada

3 Bogle Dr

LOR 1H2

The Total Assessed Value of this property is:

The Uniform Percentage of Value used to establish assessments in your municipality was: The assessor estimates the Full Market Value of this property as of July 1, 2015 was:

If you feel your assessment is too high, you have the right to seek a reduction in the future. For further information, please talk to your assessor or go to www.cattco.org/real\_property. Please note that the period for filing complaints

on the above assessment has passed.

Value Tax Purpose Full Value Estimate Value Exemption Exemption Tax Purpose Full Value Estimate

PROPERTY TAXES		% Change From	Taxable Assessed Value or Units	Rates per \$1000	
Taxing Purpose	Total Tax Levy	Prior Year		or per Unit	Tax Amount
County Tax - 2017	54,596,538	2.2	159,250.00	12.855235	2,047.20
Town Tax - 2017	609,801	10.4	159,250.00	5.099040	812.02
Evil Fire Protection TOTAL	24,291	0.0	159,250.00	.525293	83.65
If 65 or over, and this is your primary residence, you may be					
eligible for a Sr. Citizen exemption. You must apply by 3/1.					
For more information, call your as	sessor at 716/307-3959				

PENALTY SCHEDULE	Penalty/Interest	<b>Amount</b>	Total Due	TOTAL TAXES DUE
Due By: 01/31/2017	0.00	2,942.87	2,942.87	TOTAL TAXES DUE
02/28/2017	29.43	2,942.87	2,972.30	
03/31/2017	58 86	2 942 87	3 001 73	

\$2,942.87

Apply For Third Party Notification By: 11/01/2017

CHECK BOX [ ] AND RETURN ENTIRE BILL FOR RECEIPT

Bill No. 000542 2017 TOWN & COUNTY TAXES 046000 55.001-2-32.8 RECEIVER'S STUB Mansfield Town of: Pay By: 01/31/2017 **Bank Code** 0.00 2,942.87 2,942.87 School: Ellicottville Cent 02/28/2017 29.43 2,942.87 2,972.30 Property Address: TOTAL TAXES DUE Westmont Ridge 03/31/2017 58.86 2,942.87 3,001.73 \$2,942.87

Lochhead Scott 3 Bogle Dr Carlisle, Ont, Canada LOR 1H2



\* For Fiscal Year 01/01/2017 to 12/31/2017

\* Warrant Date 01/01/2017

Bill No. Sequence No.

000543 497

Page No.

1 of 1

# MAKE CHECKS PAYABLE TO:

Betty Jane Horning, Collector Town of Mansfield 7691 Toad Hollow Rd Little Valley, NY 14755 716-938-9360 716-257-9288

#### TO PAY IN PERSON

Monday 9:30AM-3:30PM Thursday 5PM-8PM Saturday 9AM-1PM At Mansfield Town Hall 7691 Toad Hollow Rd

Loftus Michael Quigley Martha Clair Loftus 7902 Ďublin Rd Salamanca, NY 14779

## SWIS S/B/L ADDRESS & LEGAL DESCRIPTION & CK DIGIT

54.002-1-13.1 046000 Address: Dublin Rd (Off) Town of: Mansfield Catt-LV Central School:

NYS Tax & Finance School District Code:

311 - Res vac land Roll Sect. 1 220.00 X 105.00

**Parcel Dimensions:** Account No.

5,000

**Bank Code** 

CNTY 21,300,484 **Estimated State Aid:** 

TOWN 143,891

PROPERTY TAXPAYER'S BILL OF RIGHTS

The Total Assessed Value of this property is:

For more information, call your assessor at 716/307-3959

The Uniform Percentage of Value used to establish assessments in your municipality was: 100.00 The assessor estimates the Full Market Value of this property as of July 1, 2015 was: 5,000

If you feel your assessment is too high, you have the right to seek a reduction in the future. For further information, please talk to your assessor or go to www.cattco.org/real\_property. Please note that the period for filing complaints on the above assessment has passed.

Value Tax Purpose Full Value Estimate Value Exemption Exemption Tax Purpose Full Value Estimate

PROPERTY TAXES			% Change From	Taxable Assessed Value or Units	Rates per \$1000		
Taxing Purpose		Total Tax Levy	Prior Year		or per Unit	Tax Amount	
County Tax - 2017		54,596,538	2.2	5,000.00	12.855235	64.28	
Town Tax - 2017		609,801	10.4	5,000.00	5.099040	25.50	
L.v. Fire Protection	TOTAL	21,500	0.0	5,000.00	.696210	3.48	
If 65 or over, and this is your primary residence, you may be							
eligible for a Sr. Citizer	eligible for a Sr. Citizen exemption. You must apply by 3/1.						

Property description(s): 26 04 07

Penalty/Interest	<u>Amount</u>	Total Due
0.00	93.26	93.26
0.93	93.26	94.19
1.87	93.26	95.13
	<b>0.00</b> 0.93	0.00         93.26           0.93         93.26

TOTAL TAXES DUE

\$93.26

Apply For Third Party Notification By: 11/01/2017

### CHECK BOX [ ] AND RETURN ENTIRE BILL FOR RECEIPT

Bill No. 000543 2017 TOWN & COUNTY TAXES 046000 54.002-1-13.1 RECEIVER'S STUB Mansfield Town of: Pay By: 01/31/2017 **Bank Code** 0.00 93.26 93.26 School: Catt-LV Central 02/28/2017 0.93 93.26 94.19 Property Address: Dublin Rd (Off) TOTAL TAXES DUE 95.13 03/31/2017 1.87 93.26 \$93.26

Loftus Michael Quigley Martha Clair Loftus 7902 Dublin Rd Salamanca, NY 14779



\* For Fiscal Year 01/01/2017 to 12/31/2017

\* Warrant Date 01/01/2017

Bill No. Sequence No.

000544 498

Page No.

498 1 of 1

#### **MAKE CHECKS PAYABLE TO:**

Betty Jane Horning, Collector Town of Mansfield 7691 Toad Hollow Rd Little Valley, NY 14755 716-938-9360 716-257-9288

#### TO PAY IN PERSON

Monday 9:30AM-3:30PM Thursday 5PM-8PM Saturday 9AM-1PM At Mansfield Town Hall 7691 Toad Hollow Rd

Loftus Michael Quigley Martha Clair Loftus 7902 Dublin Rd

Salamanca, NY 14779

NYS Tax & Finance School District Code: 210 - 1 Family Res Roll Sect. 1

170,100

100.00

Catt-LV Central

210 - 1 Family Res Parcel Acreage: 66.75

SWIS S/B/L ADDRESS & LEGAL DESCRIPTION & CK DIGIT

7902-7908 Dublin Rd (Off)

54.002-1-13.2

Mansfield

Account No. 1047

**Estimated State Aid:** 

**Bank Code** 

046000

Address:

Town of:

School:

CNTY 21,300,484

TOWN 143,891

## PROPERTY TAXPAYER'S BILL OF RIGHTS

The Total Assessed Value of this property is:

The Uniform Percentage of Value used to establish assessments in your municipality was:

The assessor estimates the **Full Market Value** of this property **as of July 1, 2015 was:** 170,100

If you feel your assessment is too high, you have the right to seek a reduction in the future. For further information, please talk to your assessor or go to www.cattco.org/real\_property. Please note that the period for filing complaints

on the above assessment has passed.

For more information, call your assessor at 716/307-3959

<u>Exemption</u> <u>Value Tax Purpose Full Value Estimate</u> <u>Exemption</u> <u>Value Tax Purpose Full Value Estimate</u>

Vet War Ct 12,000 COUNTY/TOWN 12,000

PROPERTY TAXES <u>Taxing Purpose</u>	Total Tax Levy	% Change From <u>Prior Year</u>	Taxable Assessed Value or Units	Rates per \$1000 or per Unit	Tax Amount	
County Tax - 2017	54,596,538	2.2	158,100.00	12.855235	2,032.41	
Town Tax - 2017	609,801	10.4	158,100.00	5.099040	806.16	
L.v. Fire Protection TOTAL	21,500	0.0	170,100.00	.696210	118.43	
If 65 or over, and this is your primary residence, you may be						
eligible for a Sr. Citizen exemption. You must apply by 3/1.						

Property description(s): 26 04 07

PENALT	Y SCHEDULE	Penaity/Interest	<u>Amount</u>	Total Due
Due By:	01/31/2017	0.00	2,957.00	2,957.00
	02/28/2017	29.57	2,957.00	2,986.57
	03/31/2017	59.14	2,957.00	3,016.14

TOTAL TAXES DUE

\$2,957.00

000544

046000 54.002-1-13.2

Bill No.

**Bank Code** 

Apply For Third Party Notification By: 11/01/2017

7902-7908 Dublin Rd (Off)

Taxes paid by \_\_\_\_\_CA CI

#### CHECK BOX [ ] AND RETURN ENTIRE BILL FOR RECEIPT

 2017 TOWN & COUNTY TAXES

 Town of:
 Mansfield
 RECEIVER'S STUB

 School:
 Catt-LV Central
 Pay By: 01/31/2017 0.00 2,5

 Pay By:
 01/31/2017
 0.00
 2,957.00
 2,957.00

 02/28/2017
 29.57
 2,957.00
 2,986.57


 03/31/2017
 59.14
 2,957.00
 3,016.14

 2017
 29.57
 2,957.00
 2,986.57
 TOTAL TAXES DUE

 2017
 59.14
 2,957.00
 3,016.14
 \$2,957.00

Loftus Michael Quigley Martha Clair Loftus 7902 Dublin Rd Salamanca, NY 14779

Property Address:



\* For Fiscal Year 01/01/2017 to 12/31/2017

\* Warrant Date 01/01/2017

Bill No. Sequence No.

000546 499

Page No.

1 of 1

### MAKE CHECKS PAYABLE TO:

Betty Jane Horning, Collector Town of Mansfield 7691 Toad Hollow Rd Little Valley, NY 14755 716-938-9360 716-257-9288

#### TO PAY IN PERSON

Monday 9:30AM-3:30PM Thursday 5PM-8PM Saturday 9AM-1PM At Mansfield Town Hall 7691 Toad Hollow Rd

SWIS S/B/L ADDRESS & LEGAL DESCRIPTION & CK DIGIT

55.001-1-17.5 046000 Address: Dublin Hollow Rd Town of: Mansfield

Ellicottville Cent NYS Tax & Finance School District Code:

22,400

321 - Abandoned ag Roll Sect. 1 Parcel Acreage: 4.95

Account No.

**Bank Code** 

School:

**Estimated State Aid:** 

CNTY 21,300,484

TOWN 143,891

PROPERTY TAXPAYER'S BILL OF RIGHTS

Lowry Joseph Patrick

Charlotte, NC 28278

Lowry Constance K 16649 Flintrock Falls Ln

The Total Assessed Value of this property is:

For more information, call your assessor at 716/307-3959

The Uniform Percentage of Value used to establish assessments in your municipality was: 100.00 The assessor estimates the Full Market Value of this property as of July 1, 2015 was: 22,400

If you feel your assessment is too high, you have the right to seek a reduction in the future. For further information, please talk to your assessor or go to www.cattco.org/real\_property. Please note that the period for filing complaints on the above assessment has passed.

Value Tax Purpose Full Value Estimate Value Exemption Exemption Tax Purpose Full Value Estimate

PROPERTY TAXES		% Change From	Taxable Assessed Value or Units	Rates per_\$1000		
<u>Taxing Purpose</u>	Total Tax Levy	Prior Year		<u>or per Unit</u>	Tax Amount	
County Tax - 2017	54,596,538	2.2	22,400.00	12.855235	287.96	
Town Tax - 2017	609,801	10.4	22,400.00	5.099040	114.22	
L.v. Fire Protection TOTAL	21,500	0.0	22,400.00	.696210	15.60	
If 65 or over, and this is your primary residence, you may be						
eligible for a Sr. Citizen exemption. You must apply by 3/1.						

Property description(s): 17 04 07

Penalty/Interest	Amount	<u> 1 otal Due</u>
0.00	417.78	417.78
4.18	417.78	421.96
8.36	417.78	426.14
	4.18	0.00     417.78       4.18     417.78

TOTAL TAXES DUE

\$417.78

Apply For Third Party Notification By: 11/01/2017

#### CHECK BOX [ ] AND RETURN ENTIRE BILL FOR RECEIPT

Bill No. 000546 2017 TOWN & COUNTY TAXES 046000 55.001-1-17.5 RECEIVER'S STUB Mansfield Town of: Pay By: 01/31/2017 **Bank Code** 0.00 417.78 417.78 School: Ellicottville Cent 02/28/2017 4.18 417.78 421.96 Property Address: Dublin Hollow Rd TOTAL TAXES DUE 03/31/2017 417.78 426.14 8.36 \$417.78

Lowry Joseph Patrick Lowry Constance K 16649 Flintrock Falls Ln Charlotte, NC 28278



\* For Fiscal Year 01/01/2017 to 12/31/2017

\* Warrant Date 01/01/2017

Bill No. Sequence No.

000547 500

Page No.

1 of 1

#### MAKE CHECKS PAYABLE TO:

Betty Jane Horning, Collector Town of Mansfield 7691 Toad Hollow Rd Little Valley, NY 14755 716-938-9360 716-257-9288

#### TO PAY IN PERSON

Monday 9:30AM-3:30PM Thursday 5PM-8PM Saturday 9AM-1PM At Mansfield Town Hall 7691 Toad Hollow Rd

# SWIS S/B/L ADDRESS & LEGAL DESCRIPTION & CK DIGIT

36.004-1-11 046000

Address: 7951 Erdman Hill Rd

Town of: Mansfield Ellicottville Cent School:

NYS Tax & Finance School District Code:

170,000

210 - 1 Family Res Roll Sect. 1 5.31

Parcel Acreage: Account No.

**Bank Code** 

**Estimated State Aid:** 

CNTY 21,300,484

TOWN 143,891

PROPERTY TAXPAYER'S BILL OF RIGHTS

M8Y 3L1

Lubanski Roman

44 Guthrie Ave Toronto, Ont, Canada

The Total Assessed Value of this property is:

For more information, call your assessor at 716/307-3959

The Uniform Percentage of Value used to establish assessments in your municipality was: The assessor estimates the Full Market Value of this property as of July 1, 2015 was:

100.00 170,000

If you feel your assessment is too high, you have the right to seek a reduction in the future. For further information, please talk to your assessor or go to www.cattco.org/real\_property. Please note that the period for filing complaints on the above assessment has passed.

Value Tax Purpose Full Value Estimate Value Exemption Exemption Tax Purpose Full Value Estimate

PROPERTY TAXES	<u>S</u>		% Change From	Taxable Assessed Value or Units	Rates per \$1000		
Taxing Purpose		Total Tax Levy	Prior Year		or per Unit	Tax Amount	
County Tax - 2017		54,596,538	2.2	170,000.00	12.855235	2,185.39	
Town Tax - 2017		609,801	10.4	170,000.00	5.099040	866.84	
Fire	TOTAL	55,000	1.0	170,000.00	1.249200	212.36	
If 65 or over, and this is your primary residence, you may be							
eligible for a Sr. Citiz	eligible for a Sr. Citizen exemption. You must apply by 3/1.						

Property description(s): 24 04 07

Penalty/Interest	<u>Amount</u>	Total Due
0.00	3,264.59	3,264.59
32.65	3,264.59	3,297.24
65.29	3,264.59	3,329.88
	<b>0.00</b> 32.65	0.00     3,264.59       32.65     3,264.59

TOTAL TAXES DUE

\$3,264.59

Apply For Third Party Notification By: 11/01/2017

## CHECK BOX [ ] AND RETURN ENTIRE BILL FOR RECEIPT

Bill No. 000547 2017 TOWN & COUNTY TAXES 046000 RECEIVER'S STUB 36.004-1-11 Mansfield Town of: Pay By: 01/31/2017 **Bank Code** 0.00 3.264.59 3.264.59 School: Ellicottville Cent 02/28/2017 32.65 3,264.59 3,297.24 Property Address: 7951 Erdman Hill Rd TOTAL TAXES DUE 03/31/2017 65.29 3,264.59 3,329.88 \$3,264.59

Lubanski Roman 44 Guthrie Ave Toronto, Ont, Canada M8Y 3L1



\* For Fiscal Year 01/01/2017 to 12/31/2017

\* Warrant Date 01/01/2017

Bill No. Sequence No.

000548

Page No.

501 1 of 1

#### MAKE CHECKS PAYABLE TO:

Betty Jane Horning, Collector Town of Mansfield 7691 Toad Hollow Rd Little Valley, NY 14755 716-938-9360 716-257-9288

#### TO PAY IN PERSON

Monday 9:30AM-3:30PM Thursday 5PM-8PM Saturday 9AM-1PM At Mansfield Town Hall 7691 Toad Hollow Rd

# SWIS S/B/L ADDRESS & LEGAL DESCRIPTION & CK DIGIT

55.001-2-29.9 046000 Address: 7276 Bibbs Rd Town of: Mansfield Ellicottville Cent School:

NYS Tax & Finance School District Code:

300,000

100.00

300,000

210 - 1 Family Res Roll Sect. 1 Parcel Acreage: 6.01

Account No.

**Bank Code** 

CNTY 21,300,484 **Estimated State Aid:** 

TOWN 143,891

# PROPERTY TAXPAYER'S BILL OF RIGHTS

Ludwick Joan M

7276 Bibbs Rd Ellicottville, NY 14731

The Total Assessed Value of this property is:

For more information, call your assessor at 716/307-3959

The Uniform Percentage of Value used to establish assessments in your municipality was:

The assessor estimates the Full Market Value of this property as of July 1, 2015 was:

If you feel your assessment is too high, you have the right to seek a reduction in the future. For further information, please talk to your assessor or go to www.cattco.org/real\_property. Please note that the period for filing complaints on the above assessment has passed.

Value Tax Purpose Full Value Estimate Value Exemption Exemption Tax Purpose Full Value Estimate

PROPERTY TAXES		% Change From	Taxable Assessed Value or Units	Rates per \$1000	
Taxing Purpose	Total Tax Levy	Prior Year		or per Unit	Tax Amount
County Tax - 2017	54,596,538	2.2	300,000.00	12.855235	3,856.57
Town Tax - 2017	609,801	10.4	300,000.00	5.099040	1,529.71
Evil Fire Protection TOT	TAL 24,291	0.0	300,000.00	.525293	157.59
If 65 or over, and this is you	r primary residence, you may be				
eligible for a Sr. Citizen exe	emption. You must apply by 3/1.				

Property description(s): 10 04 07

<u>it Total Due</u>
3.87 5,543.87
3.87 5,599.31
3.87 5,654.75

TOTAL TAXES DUE

\$5,543.87

Apply For Third Party Notification By: 11/01/2017

7276 Bibbs Rd

## CHECK BOX [ ] AND RETURN ENTIRE BILL FOR RECEIPT

2017 TOWN & COUNTY TAXES RECEIVER'S STUB Mansfield Town of: Pay By: 01/31/2017 School: Ellicottville Cent

0.00 55.44 110.88

02/28/2017

03/31/2017

5.543.87 5,543.87 5,543.87

5,543.87 5,599.31 5,654.75

000548 046000 55.001-2-29.9

**Bank Code** 

Bill No.

TOTAL TAXES DUE

\$5,543.87

Ludwick Joan M 7276 Bibbs Rd Ellicottville, NY 14731

Property Address:



\* For Fiscal Year 01/01/2017 to 12/31/2017

\* Warrant Date 01/01/2017

Bill No. Sequence No.

000549 502

Page No. 1 of 1

### MAKE CHECKS PAYABLE TO:

Betty Jane Horning, Collector Town of Mansfield 7691 Toad Hollow Rd Little Valley, NY 14755 716-938-9360 716-257-9288

#### TO PAY IN PERSON

Monday 9:30AM-3:30PM Thursday 5PM-8PM Saturday 9AM-1PM At Mansfield Town Hall 7691 Toad Hollow Rd

Luthringer Paul J Wood Barry

40 Planters Wood Dr Villa2496 Hilton Head Island, SC 29928

## SWIS S/B/L ADDRESS & LEGAL DESCRIPTION & CK DIGIT

46.001-1-27.3 046000

Address: Kent Rd Town of: Mansfield Ellicottville Cent School:

NYS Tax & Finance School District Code:

323 - Vacant rural Roll Sect. 1

Parcel Acreage: 9.60

Account No.

**Bank Code** 

CNTY 21,300,484 **Estimated State Aid:** 11,400

100.00

11,400

TOWN 143,891

PROPERTY TAXPAYER'S BILL OF RIGHTS The Total Assessed Value of this property is:

For more information, call your assessor at 716/307-3959

The Uniform Percentage of Value used to establish assessments in your municipality was:

The assessor estimates the Full Market Value of this property as of July 1, 2015 was: If you feel your assessment is too high, you have the right to seek a reduction in the future. For further information,

please talk to your assessor or go to www.cattco.org/real\_property. Please note that the period for filing complaints on the above assessment has passed.

Value Tax Purpose Full Value Estimate Value Exemption Exemption Tax Purpose Full Value Estimate

PROPERTY TAXE	<u>S</u>		% Change From	Taxable Assessed Value or Units	Rates per \$1000	
<b>Taxing Purpose</b>		Total Tax Levy	Prior Year	Tunus Tabbesseu Vuide 62 Cinus	or per Unit	Tax Amount
County Tax - 2017		54,596,538	2.2	11,400.00	12.855235	146.55
Town Tax - 2017		609,801	10.4	11,400.00	5.099040	58.13
Fire	TOTAL	55,000	1.0	11,400.00	1.249200	14.24
If 65 or over, and this	s is your prima	ry residence, you may be				
eligible for a Sr. Citiz	en exemption.	You must apply by 3/1.				

Property description(s): 22 04 07

Penaity/Interest	Amount	<u> 1 otai Due</u>
0.00	218.92	218.92
2.19	218.92	221.11
4.38	218.92	223.30
	<b>0.00</b> 2.19	0.00         218.92           2.19         218.92

TOTAL TAXES DUE

\$218.92

Apply For Third Party Notification By: 11/01/2017

#### CHECK BOX [ ] AND RETURN ENTIRE BILL FOR RECEIPT

Bill No. 000549 2017 TOWN & COUNTY TAXES 046000 46.001-1-27.3 RECEIVER'S STUB Mansfield Town of: 218.92 Bank Code Pay By: 01/31/2017 0.00 218.92 School: Ellicottville Cent 02/28/2017 2.19 218.92 221.11 Property Address: Kent Rd TOTAL TAXES DUE 03/31/2017 4.38 218.92 223.30 \$218.92

Luthringer Paul J Wood Barry 40 Planters Wood Dr Villa2496 Hilton Head Island, SC 29928



\* For Fiscal Year 01/01/2017 to 12/31/2017

\* Warrant Date 01/01/2017

Bill No. Sequence No.

000550 503

Page No.

1 of 1

### MAKE CHECKS PAYABLE TO:

Betty Jane Horning, Collector Town of Mansfield 7691 Toad Hollow Rd Little Valley, NY 14755 716-938-9360 716-257-9288

#### TO PAY IN PERSON

Monday 9:30AM-3:30PM Thursday 5PM-8PM Saturday 9AM-1PM At Mansfield Town Hall 7691 Toad Hollow Rd

Lyford Jonathan H 455 Delaware Ave Breckenridge, CO 80424

## SWIS S/B/L ADDRESS & LEGAL DESCRIPTION & CK DIGIT

46.003-1-37.1 046000

Address: 6691 Hencoop Hollow Rd

Town of: Mansfield Ellicottville Cent School:

NYS Tax & Finance School District Code:

100,000

100.00

100,000

240 - Rural res Roll Sect. 1 5.30

Parcel Acreage: Account No. 0293

**Bank Code** 

**Estimated State Aid:** 

CNTY 21,300,484

TOWN 143,891

PROPERTY TAXPAYER'S BILL OF RIGHTS

The Total Assessed Value of this property is:

The Uniform Percentage of Value used to establish assessments in your municipality was: The assessor estimates the Full Market Value of this property as of July 1, 2015 was:

If you feel your assessment is too high, you have the right to seek a reduction in the future. For further information, please talk to your assessor or go to www.cattco.org/real\_property. Please note that the period for filing complaints on the above assessment has passed.

Value Tax Purpose Full Value Estimate Value Exemption Exemption Tax Purpose Full Value Estimate

PROPERTY TAXES <u>Taxing Purpose</u>	Total Tax Levy	% Change From <u>Prior Year</u>	Taxable Assessed Value or Units	Rates per \$1000 or per Unit	Tax Amount
County Tax - 2017	54,596,538	2.2	100,000.00	12.855235	1,285.52
Town Tax - 2017	609,801	10.4	100,000.00	5.099040	509.90
School Relevy					923.37
Evil Fire Protection TOTAL	24,291	0.0	100,000.00	.525293	52.53
If 65 or over, and this is your prima	ary residence, you may be				

eligible for a Sr. Citizen exemption. You must apply by 3/1. For more information, call your assessor at 716/307-3959 Taxes from one or more prior levies remain due and owing.

For payment information contact the County Treasurers

Office at 716/701-3296 or 716/938-2290.

Property Address:

CONTINUED FAILURE TO PAY ALL OF THE TAXES LEVIED AGAINST THE

PROPERTY WILL RESULT IN THE LOSS OF YOUR PROPERTY.

Property description(s): 11	04 07 L/p 9	967-613	Ff 545.00
PENALTY SCHEDULE	Penalty/Interest	<b>Amount</b>	<b>Total Due</b>
Due By: 01/31/2017	0.00	2,771.32	2,771.32
02/28/2017	27.71	2,771.32	2,799.03
03/31/2017	55.43	2,771.32	2,826.75

TOTAL TAXES DUE

\$2,771.32

000550

Apply For Third Party Notification By: 11/01/2017

6691 Hencoop Hollow Rd

#### CHECK BOX [ ] AND RETURN ENTIRE BILL FOR RECEIPT

2017 TOWN & COUNTY TAXES RECEIVER'S STUB Mansfield Town of: School: Ellicottville Cent

Pay By: 01/31/2017 0.00 2,771.32 2,771.32 02/28/2017 27.71 2,771.32 2,799.03 2,771.32 2,826.75 03/31/2017 55.43

TOTAL TAXES DUE \$2,771.32 \*\* Prior Taxes Due \*\*

046000 46.003-1-37.1

Bill No.

**Bank Code** 

Lyford Jonathan H 455 Delaware Ave Breckenridge, CO 80424



\* For Fiscal Year 01/01/2017 to 12/31/2017

\* Warrant Date 01/01/2017

Bill No. Sequence No.

000552 504

Page No. 1 of 1

## MAKE CHECKS PAYABLE TO:

Betty Jane Horning, Collector Town of Mansfield 7691 Toad Hollow Rd Little Valley, NY 14755 716-938-9360 716-257-9288

#### TO PAY IN PERSON

Monday 9:30AM-3:30PM Thursday 5PM-8PM Saturday 9AM-1PM At Mansfield Town Hall 7691 Toad Hollow Rd

Lynch Stephen P Lynch Ann M 7272 Edgewater Cir N. Tonawanda, NY 14120

## SWIS S/B/L ADDRESS & LEGAL DESCRIPTION & CK DIGIT

55.001-2-29.30 046000 Address: 6315 Moranda Ln Town of: Mansfield Ellicottville Cent School:

NYS Tax & Finance School District Code:

210 - 1 Family Res Roll Sect. 1 1.50

Parcel Acreage: Account No.

**Bank Code** 

CNTY 21,300,484 **Estimated State Aid:** 

710,000

100.00

710,000

TOWN 143,891

PROPERTY TAXPAYER'S BILL OF RIGHTS

The Total Assessed Value of this property is:

The Uniform Percentage of Value used to establish assessments in your municipality was: The assessor estimates the Full Market Value of this property as of July 1, 2015 was:

If you feel your assessment is too high, you have the right to seek a reduction in the future. For further information, please talk to your assessor or go to www.cattco.org/real\_property. Please note that the period for filing complaints

on the above assessment has passed.

For more information, call your assessor at 716/307-3959

Value Tax Purpose Full Value Estimate Value Exemption Exemption Tax Purpose Full Value Estimate

PROPERTY TAXES Taxing Purpose	Total Tax Levy	% Change From <u>Prior Year</u>	Taxable Assessed Value or Units	Rates per \$1000 or per Unit	Tax Amount
County Tax - 2017	54,596,538	2.2	710,000.00	12.855235	9,127.22
Town Tax - 2017	609,801	10.4	710,000.00	5.099040	3,620.32
Evil Fire Protection TOTAL	24,291	0.0	710,000.00	.525293	372.96
If 65 or over, and this is your prima	ry residence, you may be				
eligible for a Sr. Citizen exemption.	You must apply by 3/1.				

PENALTY SCHEDULE	Penalty/Interest	<b>Amount</b>	<b>Total Due</b>	TOTAL
Due By: 01/31/2017	0.00	13,120.50	13,120.50	<b>TOTAL</b>
02/28/2017	131.21	13,120.50	13,251.71	
03/31/2017	262.41	13,120.50	13,382.91	

TAXES DUE

\$13,120.50

000552

\$13,120.50

Bill No.

**Bank Code** 

046000 55.001-2-29.30

TOTAL TAXES DUE

Apply For Third Party Notification By: 11/01/2017

6315 Moranda Ln

#### CHECK BOX [ ] AND RETURN ENTIRE BILL FOR RECEIPT

2017 TOWN & COUNTY TAXES RECEIVER'S STUB Mansfield Town of: Pay By: 01/31/2017 School: Ellicottville Cent

0.00 13,120.50 02/28/2017 131.21 13,120.50

13,120,50 13,251.71 03/31/2017 262.41 13,120.50 13,382.91

Lynch Stephen P Lynch Ann M 7272 Edgewater Cir N. Tonawanda, NY 14120

Property Address:



\* For Fiscal Year 01/01/2017 to 12/31/2017

\* Warrant Date 01/01/2017

Bill No. Sequence No.

000553

Page No.

505 1 of 1

# MAKE CHECKS PAYABLE TO:

Betty Jane Horning, Collector Town of Mansfield 7691 Toad Hollow Rd Little Valley, NY 14755 716-938-9360 716-257-9288

#### TO PAY IN PERSON

Monday 9:30AM-3:30PM Thursday 5PM-8PM Saturday 9AM-1PM At Mansfield Town Hall 7691 Toad Hollow Rd

Maceachern William N Maceachern Merle Irene 600 Coppercroft Ct Waterloo Ontario, Canada N2K3M2

## SWIS S/B/L ADDRESS & LEGAL DESCRIPTION & CK DIGIT

46.003-1-21.23 046000 Address: 6579 Plum Creek Rd

Town of: Mansfield Ellicottville Cent School:

NYS Tax & Finance School District Code:

275,000

210 - 1 Family Res Roll Sect. 1 **Parcel Dimensions:** 440.00 X 0.00

Account No.

**Bank Code** 

**Estimated State Aid:** 

CNTY 21,300,484

TOWN 143,891

PROPERTY TAXPAYER'S BILL OF RIGHTS The Total Assessed Value of this property is:

The Uniform Percentage of Value used to establish assessments in your municipality was: 100.00 The assessor estimates the Full Market Value of this property as of July 1, 2015 was: 275,000

If you feel your assessment is too high, you have the right to seek a reduction in the future. For further information, please talk to your assessor or go to www.cattco.org/real\_property. Please note that the period for filing complaints on the above assessment has passed.

Value Tax Purpose Full Value Estimate Value Exemption Exemption Tax Purpose Full Value Estimate

PROPERTY TAXES <u>Taxing Purpose</u>	Total Tax Levy	% Change From <u>Prior Year</u>	Taxable Assessed Value or Units	Rates per \$1000 or per Unit	Tax Amount
County Tax - 2017	54,596,538	2.2	275,000.00	12.855235	3,535.19
Town Tax - 2017	609,801	10.4	275,000.00	5.099040	1,402.24
Evil Fire Protection TOTAL	L 24,291	0.0	275,000.00	.525293	144.46
If 65 or over, and this is your peligible for a Sr. Citizen exemp					

Property description(s): 03 04 07 Lot 11 Plum Creek N

For more information, call your assessor at 716/307-3959

Penalty/Interest	<u>Amount</u>	Total Due
0.00	5,081.89	5,081.89
50.82	5,081.89	5,132.71
101.64	5,081.89	5,183.53
	<b>0.00</b> 50.82	0.00     5,081.89       50.82     5,081.89

TOTAL TAXES DUE

\$5,081.89

Apply For Third Party Notification By: 11/01/2017

#### CHECK BOX [ ] AND RETURN ENTIRE BILL FOR RECEIPT

Bill No. 000553 2017 TOWN & COUNTY TAXES 046000 46.003-1-21.23 RECEIVER'S STUB Mansfield Town of: Pay By: 01/31/2017 **Bank Code** 0.00 5.081.89 5.081.89 School: Ellicottville Cent 02/28/2017 50.82 5,081.89 5,132.71 TOTAL TAXES DUE Property Address: 6579 Plum Creek Rd 03/31/2017 101.64 5,183.53 5.081.89 \$5,081.89

Maceachern William N Maceachern Merle Irene 600 Coppercroft Ct Waterloo Ontario, Canada N2K3M2



\* For Fiscal Year 01/01/2017 to 12/31/2017

\* Warrant Date 01/01/2017

Bill No. Sequence No. Page No.

000554 506

1 of 1

### MAKE CHECKS PAYABLE TO:

Betty Jane Horning, Collector Town of Mansfield 7691 Toad Hollow Rd Little Valley, NY 14755 716-938-9360 716-257-9288

#### TO PAY IN PERSON

Monday 9:30AM-3:30PM Thursday 5PM-8PM Saturday 9AM-1PM At Mansfield Town Hall 7691 Toad Hollow Rd

### SWIS S/B/L ADDRESS & LEGAL DESCRIPTION & CK DIGIT

54.001-3-6.1 046000

Address: 6274 Kahler Hill Rd

Town of: Mansfield Catt-LV Central School:

NYS Tax & Finance School District Code:

311 - Res vac land Roll Sect. 1

5.29

Parcel Acreage: 0266

Account No.

**Bank Code** 

CNTY 21,300,484 **Estimated State Aid:** 

13,200

13,200

TOWN 143,891

PROPERTY TAXPAYER'S BILL OF RIGHTS

Machelor Randolf

Machelor Kristin 4540 Harlem Road

Amherst, NY 14226

The Total Assessed Value of this property is:

The Uniform Percentage of Value used to establish assessments in your municipality was: 100.00 The assessor estimates the Full Market Value of this property as of July 1, 2015 was:

If you feel your assessment is too high, you have the right to seek a reduction in the future. For further information, please talk to your assessor or go to www.cattco.org/real\_property. Please note that the period for filing complaints on the above assessment has passed.

Value Tax Purpose Full Value Estimate Value Exemption Exemption Tax Purpose Full Value Estimate

PROPERTY TAXES		% Change From	Taxable Assessed Value or Units	Rates per \$1000		
Taxing Purpose	<b>Total Tax Levy</b>	Prior Year		or per Unit	Tax Amount	
County Tax - 2017	54,596,538	2.2	13,200.00	12.855235	169.69	
Town Tax - 2017	609,801	10.4	13,200.00	5.099040	67.31	
L.v. Fire Protection TC	OTAL 21,500	0.0	13,200.00	.696210	9.19	
If 65 or over, and this is yo	our primary residence, you may be					
eligible for a Sr. Citizen exemption. You must apply by 3/1.						
For more information, call	l your assessor at 716/307-3959					

Property description(s): 45 04 07

PENALTY SCHEDULE	Penalty/Interest	<u>Amount</u>	Total Due
Due By: 01/31/2017	0.00	246.19	246.19
02/28/2017	2.46	246.19	248.65
03/31/2017	4.92	246.19	251.11

TOTAL TAXES DUE

\$246.19

Apply For Third Party Notification By: 11/01/2017

### CHECK BOX [ ] AND RETURN ENTIRE BILL FOR RECEIPT

Bill No. 000554 2017 TOWN & COUNTY TAXES 046000 54.001-3-6.1 RECEIVER'S STUB Mansfield Town of: Pay By: 01/31/2017 **Bank Code** 0.00 246.19 246.19 School: Catt-LV Central 02/28/2017 2.46 246.19 248.65 Property Address: 6274 Kahler Hill Rd TOTAL TAXES DUE 03/31/2017 4.92 246.19 251.11 \$246.19

Machelor Randolf Machelor Kristin 4540 Harlem Road Amherst, NY 14226



\* For Fiscal Year 01/01/2017 to 12/31/2017

\* Warrant Date 01/01/2017

Bill No. Sequence No.

000555 507

Page No. 1 of 1

### MAKE CHECKS PAYABLE TO:

Betty Jane Horning, Collector Town of Mansfield 7691 Toad Hollow Rd Little Valley, NY 14755 716-938-9360 716-257-9288

#### TO PAY IN PERSON

Monday 9:30AM-3:30PM Thursday 5PM-8PM Saturday 9AM-1PM At Mansfield Town Hall 7691 Toad Hollow Rd

Maclean Thomas Maclean Terri 52 Manchester Rd East Aurora, NY 14052

### SWIS S/B/L ADDRESS & LEGAL DESCRIPTION & CK DIGIT

54.001-3-6.2 046000

Address: 6285 Kahler Hill Rd

Town of: Mansfield Catt-LV Central School:

NYS Tax & Finance School District Code:

210 - 1 Family Res Roll Sect. 1

Parcel Acreage: 25.35 1166

Account No.

**Bank Code** 

CNTY 21,300,484 **Estimated State Aid:** 

75,000

100.00

75,000

TOWN 143,891

PROPERTY TAXPAYER'S BILL OF RIGHTS

The Total Assessed Value of this property is:

For more information, call your assessor at 716/307-3959

The Uniform Percentage of Value used to establish assessments in your municipality was: The assessor estimates the Full Market Value of this property as of July 1, 2015 was:

If you feel your assessment is too high, you have the right to seek a reduction in the future. For further information, please talk to your assessor or go to www.cattco.org/real\_property. Please note that the period for filing complaints

on the above assessment has passed. Value Tax Purpose Full Value Estimate Value Exemption Exemption Tax Purpose Full Value Estimate

PROPERTY TAXES  Taxing Purpose		Total Tax Levy	% Change From <u>Prior Year</u>	Taxable Assessed Value or Units	Rates per \$1000 or per Unit	Tax Amount		
County Tax - 2017		54,596,538	2.2	75,000.00	12.855235	964.14		
Town Tax - 2017		609,801	10.4	75,000.00	5.099040	382.43		
L.v. Fire Protection	TOTAL	21,500	0.0	75,000.00	.696210	52.22		
If 65 or over, and this is your primary residence, you may be								
eligible for a Sr. Citizen	eligible for a Sr. Citizen exemption. You must apply by 3/1.							

PENALTY SCHEDULE	Penalty/Interest	Amount	<b>Total Due</b>	TOTAL TAXES DUE	\$1,398.79
Due By: 01/31/2017	0.00	1,398.79	1,398.79	IOIAL TAXES DUE	\$1,396.79
02/28/2017	13.99	1,398.79	1,412.78		
03/31/2017	27.08	1 308 70	1 426 77		

Apply For Third Party Notification By: 11/01/2017

### CHECK BOX [ ] AND RETURN ENTIRE BILL FOR RECEIPT

Bill No. 000555 2017 TOWN & COUNTY TAXES 046000 54.001-3-6.2 RECEIVER'S STUB Mansfield Town of: Pay By: 01/31/2017 **Bank Code** 0.00 1.398.79 1,398,79 School: Catt-LV Central 02/28/2017 13.99 1,398.79 1,412.78 Property Address: 6285 Kahler Hill Rd TOTAL TAXES DUE 03/31/2017 27.98 1,398.79 1,426.77 \$1,398.79

Maclean Thomas Maclean Terri 52 Manchester Rd East Aurora, NY 14052



\* For Fiscal Year 01/01/2017 to 12/31/2017

PROPERTY TAXPAYER'S BILL OF RIGHTS

For more information, call your assessor at 716/307-3959

\* Warrant Date 01/01/2017

Bill No. Sequence No.

000556 508

Page No. 1 of 1

### MAKE CHECKS PAYABLE TO:

Betty Jane Horning, Collector Town of Mansfield 7691 Toad Hollow Rd Little Valley, NY 14755 716-938-9360 716-257-9288

#### TO PAY IN PERSON

Monday 9:30AM-3:30PM Thursday 5PM-8PM Saturday 9AM-1PM At Mansfield Town Hall 7691 Toad Hollow Rd

Maglich Irrevocable Trust Dona Maglich Irrevocable Trust Jani 874 Sturgeon Point Rd Derby, NY 14047

### SWIS S/B/L ADDRESS & LEGAL DESCRIPTION & CK DIGIT

046000 45.002-1-2.3

Address: 7225 Toad Hollow Rd

Town of: Mansfield School: Catt-LV Central

NYS Tax & Finance School District Code:

260 - Seasonal res Roll Sect. 1

Parcel Acreage: 109.70

Account No. 0762

**Bank Code** 

Estimated State Aid: CNTY 21,300,484

TOWN 143,891

The Total Assessed Value of this property is: 72,000
The Uniform Percentage of Value used to establish assessments in your municipality was: 100.00
The assessor estimates the Full Market Value of this property as of July 1, 2015 was: 72,000

If you feel your assessment is too high, you have the right to seek a reduction in the future. For further information, please talk to your assessor or go to www.cattco.org/real\_property. Please note that the period for filing complaints on the above assessment has passed.

<u>Exemption</u> <u>Value</u> <u>Tax Purpose</u> <u>Full Value Estimate</u> <u>Exemption</u> <u>Value</u> <u>Tax Purpose</u> <u>Full Value Estimate</u>

PROPERTY TAXES Taxing Purpose	<u>S</u>	Total Tax Levy	% Change From <u>Prior Year</u>	Taxable Assessed Value or Units	Rates per \$1000 or per Unit	Tax Amount
County Tax - 2017		54,596,538	2.2	72,000.00	12.855235	925.58
Town Tax - 2017		609,801	10.4	72,000.00	5.099040	367.13
Fire	TOTAL	55,000	1.0	72,000.00	1.249200	89.94
If 65 or over, and this is your primary residence, you may be eligible for a Sr. Citizen exemption. You must apply by 3/1.						

Property description(s): 45/46 04 07

Penaity/Interest	Amount	<u> 1 otai Due</u>
0.00	1,382.65	1,382.65
13.83	1,382.65	1,396.48
27.65	1,382.65	1,410.30
	<b>0.00</b> 13.83	13.83 1,382.65

TOTAL TAXES DUE

\$1,382.65

Apply For Third Party Notification By: 11/01/2017

Taxes paid by \_\_\_\_\_CA CH

### CHECK BOX [ ] AND RETURN ENTIRE BILL FOR RECEIPT

Bill No. 000556 2017 TOWN & COUNTY TAXES 046000 45.002-1-2.3 RECEIVER'S STUB Mansfield Town of: Pay By: 01/31/2017 **Bank Code** 0.00 1.382.65 1.382.65 School: Catt-LV Central 02/28/2017 13.83 1,382.65 1,396.48 Property Address: 7225 Toad Hollow Rd TOTAL TAXES DUE 03/31/2017 27.65 1,382.65 1,410.30 \$1,382.65

Maglich Irrevocable Trust Dona Maglich Irrevocable Trust Jani 874 Sturgeon Point Rd Derby, NY 14047



\* For Fiscal Year 01/01/2017 to 12/31/2017

\* Warrant Date 01/01/2017

Bill No. Sequence No.

000559 509

Page No. 1 of 1

### MAKE CHECKS PAYABLE TO:

Betty Jane Horning, Collector Town of Mansfield 7691 Toad Hollow Rd Little Valley, NY 14755 716-938-9360 716-257-9288

#### TO PAY IN PERSON

Monday 9:30AM-3:30PM Thursday 5PM-8PM Saturday 9AM-1PM At Mansfield Town Hall 7691 Toad Hollow Rd

SWIS S/B/L ADDRESS & LEGAL DESCRIPTION & CK DIGIT

45.001-2-26.1 046000 Address: Krager Hill Rd Town of: Mansfield Catt-LV Central School:

NYS Tax & Finance School District Code:

16,000

323 - Vacant rural Roll Sect. 1

31.40

Parcel Acreage: Account No.

**Bank Code** 

**Estimated State Aid:** 

CNTY 21,300,484

TOWN 143,891

PROPERTY TAXPAYER'S BILL OF RIGHTS

Makowski Thomas

Makowski Charlene 8760 Krager Hill Rd

Little Valley, NY 14755

The Total Assessed Value of this property is:

The Uniform Percentage of Value used to establish assessments in your municipality was:

100.00 The assessor estimates the Full Market Value of this property as of July 1, 2015 was: 16,000

If you feel your assessment is too high, you have the right to seek a reduction in the future. For further information, please talk to your assessor or go to www.cattco.org/real\_property. Please note that the period for filing complaints on the above assessment has passed.

<b>Exemption</b>	<u>Value Tax Purpose</u> <u>Full Va</u>	alue Estimate Exemption	<u>Value</u>	Tax Purpose	Full Value Estimate
Ag Dist	1.465 CO/TOWN/SCH	1.465			

PROPERTY TAXES <u>Taxing Purpose</u>	Total Tax Levy	% Change From <u>Prior Year</u>	Taxable Assessed Value or Units	Rates per \$1000 or per Unit	Tax Amount	
County Tax - 2017	54,596,538	2.2	14,535.00	12.855235	186.85	
Town Tax - 2017	609,801	10.4	14,535.00	5.099040	74.11	
L.v. Fire Protection TOTAL	21,500	0.0	16,000.00	.696210	11.14	
If 65 or over, and this is your primary residence, you may be						
eligible for a Sr. Citizen exemption.	You must apply by 3/1.					

MAY BE SUBJECT TO PAYMENT UNDER AG DIST LAW UNTIL 2020

For more information, call your assessor at 716/307-3959

Property description(s): 60 04 07

PENALTY SCHEDULE	Penalty/Interest	<b>Amount</b>	<b>Total Due</b>	TOT
Due By: 01/31/2017	0.00	272.10	272.10	TOT
02/28/2017	2.72	272.10	274.82	
03/31/2017	5.44	272.10	277.54	

TAL TAXES DUE

\$272.10

Apply For Third Party Notification By: 11/01/2017

### CHECK BOX [ ] AND RETURN ENTIRE BILL FOR RECEIPT

Bill No. 000559 2017 TOWN & COUNTY TAXES 046000 45.001-2-26.1 RECEIVER'S STUB Mansfield Town of: 272.10 Bank Code Pay By: 01/31/2017 0.00 272.10 School: Catt-LV Central 02/28/2017 2.72 272.10 274.82 Property Address: Krager Hill Rd TOTAL TAXES DUE 03/31/2017 5.44 272.10 277.54 \$272.10

Makowski Thomas Makowski Charlene 8760 Krager Hill Rd Little Valley, NY 14755



\* For Fiscal Year 01/01/2017 to 12/31/2017

\* Warrant Date 01/01/2017

Bill No. Sequence No.

000560 510

Page No. 1 of 1

#### MAKE CHECKS PAYABLE TO:

Betty Jane Horning, Collector Town of Mansfield 7691 Toad Hollow Rd Little Valley, NY 14755 716-938-9360 716-257-9288

#### TO PAY IN PERSON

Monday 9:30AM-3:30PM Thursday 5PM-8PM Saturday 9AM-1PM At Mansfield Town Hall 7691 Toad Hollow Rd

Makowski Thomas A Makowski Charlene H 8760 Krager Hill Rd Little Valley, NY 14755

### SWIS S/B/L ADDRESS & LEGAL DESCRIPTION & CK DIGIT

04600045.001-2-24.3Address:Krager RdTown of:MansfieldSchool:Catt-LV Central

NYS Tax & Finance School District Code:

17,000

100.00

17,000

323 - Vacant rural Roll Sect. 1

Parcel Acreage:

40.00

Account No. 1042

**Bank Code** 

**Estimated State Aid:** 

CNTY 21,300,484

TOWN 143,891

PROPERTY TAXPAYER'S BILL OF RIGHTS
The Total Assessed Value of this property is:

The Harifarm Barrantage of Walne and the

For more information, call your assessor at 716/307-3959

The **Uniform Percentage of Value** used to establish assessments in your municipality was:

The assessor estimates the **Full Market Value** of this property **as of July 1, 2015 was:** 

If you feel your assessment is too high, you have the right to seek a reduction in the future. For further information, please talk to your assessor or go to www.cattco.org/real\_property. Please note that the period for filing complaints on the above assessment has passed.

Exemption Value Tax Purpose Full Value Estimate Exemption Value Tax Purpose Full Value Estimate

PROPERTY TAXES	<u>S</u>		% Change From	Taxable Assessed Value or Units	Rates per \$1000	
Taxing Purpose		Total Tax Levy	Prior Year	Tulium 1 1 1 1 1 1 1 1 1 1 1 1 1 1 1 1 1 1 1	or per Unit	Tax Amount
County Tax - 2017		54,596,538	2.2	17,000.00	12.855235	218.54
Town Tax - 2017		609,801	10.4	17,000.00	5.099040	86.68
Fire	TOTAL	55,000	1.0	17,000.00	1.249200	21.24
If 65 or over, and this is your primary residence, you may be						
eligible for a Sr. Citizen exemption. You must apply by 3/1.						

Property description(s): 61 4 7

Penalty/Interest	<u>Amount</u>	Total Due
0.00	326.46	326.46
3.26	326.46	329.72
6.53	326.46	332.99
	<b>0.00</b> 3.26	0.00     326.46       3.26     326.46

TOTAL TAXES DUE

\$326.46

Apply For Third Party Notification By: 11/01/2017

Taxes paid by \_\_\_\_\_CA CF

### CHECK BOX [ ] AND RETURN ENTIRE BILL FOR RECEIPT

Bill No. 000560 2017 TOWN & COUNTY TAXES 046000 45.001-2-24.3 RECEIVER'S STUB Mansfield Town of: Pay By: 01/31/2017 **Bank Code** 0.00 326.46 326.46 School: Catt-LV Central 02/28/2017 3.26 326.46 329.72 Property Address: TOTAL TAXES DUE Krager Rd 326.46 03/31/2017 332.99 6.53 \$326.46

Makowski Thomas A Makowski Charlene H 8760 Krager Hill Rd Little Valley, NY 14755



\* For Fiscal Year 01/01/2017 to 12/31/2017

\* Warrant Date 01/01/2017

Bill No. Sequence No.

38.20

000561 511

Page No.

1 of 1

### MAKE CHECKS PAYABLE TO:

Betty Jane Horning, Collector Town of Mansfield 7691 Toad Hollow Rd Little Valley, NY 14755 716-938-9360 716-257-9288

#### TO PAY IN PERSON

Monday 9:30AM-3:30PM Thursday 5PM-8PM Saturday 9AM-1PM At Mansfield Town Hall 7691 Toad Hollow Rd

# SWIS S/B/L ADDRESS & LEGAL DESCRIPTION & CK DIGIT

45.001-2-25 046000

Address: 8760 Krager Hill Rd

Town of: Mansfield Catt-LV Central School:

NYS Tax & Finance School District Code:

210 - 1 Family Res Roll Sect. 1

Parcel Acreage:

Account No.

**Bank Code** 

CNTY 21,300,484 **Estimated State Aid:** 

380,000

100.00

TOWN 143,891

PROPERTY TAXPAYER'S BILL OF RIGHTS

Makowski Thomas A

Makowski Charlene H 8760 Krager Hill Rd

Little Valley, NY 14755

The Total Assessed Value of this property is:

The Uniform Percentage of Value used to establish assessments in your municipality was:

The assessor estimates the Full Market Value of this property as of July 1, 2015 was: 380,000 If you feel your assessment is too high, you have the right to seek a reduction in the future. For further information, please talk to your assessor or go to www.cattco.org/real\_property. Please note that the period for filing complaints

on the above assessment has passed.

Exemption Value Tax Purpose Full Value Estimate Exemption Value Tax Purpose Full Value Estimate Vet War Ct 12,000 COUNTY/TOWN 12,000 Ag Dist 5.624 CO/TOWN/SCH 5,624

PROPERTY TAXES			% Change From	Taxable Assessed Value or Units	Rates per \$1000			
<b>Taxing Purpose</b>		Total Tax Levy	Prior Year		or per Unit	Tax Amount		
County Tax - 2017		54,596,538	2.2	362,376.00	12.855235	4,658.43		
Town Tax - 2017		609,801	10.4	362,376.00	5.099040	1,847.77		
L.v. Fire Protection	TOTAL	21,500	0.0	380,000.00	.696210	264.56		
If 65 or over, and this i	If 65 or over, and this is your primary residence, you may be							
eligible for a Sr. Citize	eligible for a Sr. Citizen exemption. You must apply by 3/1							

MAY BE SUBJECT TO PAYMENT UNDER AG DIST LAW UNTIL 2020

For more information, call your assessor at 716/307-3959

Property description(s): 61 04 07

Y SCHEDULE	Penaity/Interest	Amount	<u> 1 otai Due</u>
01/31/2017	0.00	6,770.76	6,770.76
02/28/2017	67.71	6,770.76	6,838.47
03/31/2017	135.42	6,770.76	6,906.18
	<b>01/31/2017</b> 02/28/2017	<b>01/31/2017 0.00</b> 02/28/2017 67.71	01/31/2017         0.00         6,770.76           02/28/2017         67.71         6,770.76

TOTAL TAXES DUE

\$6,770.76

000561

\$6,770.76

45.001-2-25

Apply For Third Party Notification By: 11/01/2017

8760 Krager Hill Rd

### CHECK BOX [ ] AND RETURN ENTIRE BILL FOR RECEIPT

2017 TOWN & COUNTY TAXES RECEIVER'S STUB Mansfield Town of: Pay By: 01/31/2017 School: Catt-LV Central

0.00 6,770.76 6,770.76 02/28/2017 67.71 6,770.76 6,838.47 135.42 6,770.76 03/31/2017 6.906.18

**Bank Code** TOTAL TAXES DUE

046000

Bill No.

Makowski Thomas A Makowski Charlene H 8760 Krager Hill Rd Little Valley, NY 14755

Property Address:



\* For Fiscal Year 01/01/2017 to 12/31/2017

\* Warrant Date 01/01/2017

Bill No. Sequence No.

000562 512

Page No.

1 of 1

### MAKE CHECKS PAYABLE TO:

Betty Jane Horning, Collector Town of Mansfield 7691 Toad Hollow Rd Little Valley, NY 14755 716-938-9360 716-257-9288

#### TO PAY IN PERSON

Monday 9:30AM-3:30PM Thursday 5PM-8PM Saturday 9AM-1PM At Mansfield Town Hall 7691 Toad Hollow Rd

Mancuso John

Attn: Theresa Schueckler

9837 Hewitt Rd Cuba, NY 14727

### SWIS S/B/L ADDRESS & LEGAL DESCRIPTION & CK DIGIT

54.001-3-9.4 046000

Address: Kahler Hill Rd/hart Rd

Town of: Mansfield Catt-LV Central School:

NYS Tax & Finance School District Code:

314 - Rural vac<10 Roll Sect. 1

**Parcel Dimensions:** 140.00 X 350.00

Account No.

**Bank Code** 

**Estimated State Aid:** 

CNTY 21,300,484

TOWN 143,891

PROPERTY TAXPAYER'S BILL OF RIGHTS

The Total Assessed Value of this property is:

For more information, call your assessor at 716/307-3959

The Uniform Percentage of Value used to establish assessments in your municipality was: The assessor estimates the Full Market Value of this property as of July 1, 2015 was:

100.00 100

100

If you feel your assessment is too high, you have the right to seek a reduction in the future. For further information, please talk to your assessor or go to www.cattco.org/real\_property. Please note that the period for filing complaints on the above assessment has passed.

Value Tax Purpose Full Value Estimate Value Exemption Exemption Tax Purpose Full Value Estimate

PROPERTY TAXES Taxing Purpose	Total Tax	% Change Fr Levy Prior Year		Units Rates per \$1000 or per Unit	Tax Amount
Taxing Ful pose	10tai 1ax	Levy Filor Tear		or per cint	1 ax Amount
County Tax - 2017	54,59	96,538 2.2	100.00	12.855235	1.29
Town Tax - 2017	60	09,801 10.4	100.00	5.099040	0.51
L.v. Fire Protection TO	OTAL 2	21,500 0.0	100.00	.696210	0.07
If 65 or over, and this is your primary residence, you may be					
eligible for a Sr. Citizen e	xemption. You must app	oly by 3/1.			

Property description(s): 49 04 07

renaity/interest	Amount	<u> 10tai Due</u>
0.00	1.87	1.87
0.02	1.87	1.89
0.04	1.87	1.91
	<b>0.00</b> 0.02	0.00 1.87 0.02 1.87

TOTAL TAXES DUE

\$1.87

Apply For Third Party Notification By: 11/01/2017

### CHECK BOX [ ] AND RETURN ENTIRE BILL FOR RECEIPT

Bill No. 000562 2017 TOWN & COUNTY TAXES 046000 54.001-3-9.4 RECEIVER'S STUB Mansfield Town of: Pay By: 01/31/2017 **Bank Code** 0.00 1.87 1.87 School: Catt-LV Central 02/28/2017 0.02 1.87 1.89 Property Address: Kahler Hill Rd/hart Rd TOTAL TAXES DUE 03/31/2017 0.04 1.87 1.91 \$1.87

Mancuso John Attn: Theresa Schueckler 9837 Hewitt Rd Cuba, NY 14727



\* For Fiscal Year 01/01/2017 to 12/31/2017

Bill No. Sequence No.

000564

Page No.

513 1 of 1

\* Warrant Date 01/01/2017

### MAKE CHECKS PAYABLE TO:

Betty Jane Horning, Collector Town of Mansfield 7691 Toad Hollow Rd Little Valley, NY 14755 716-938-9360 716-257-9288

### TO PAY IN PERSON

Monday 9:30AM-3:30PM Thursday 5PM-8PM Saturday 9AM-1PM At Mansfield Town Hall 7691 Toad Hollow Rd

Mann Thomas A Mann Judith PO Box 431

East Amherst, NY 14051

### SWIS S/B/L ADDRESS & LEGAL DESCRIPTION & CK DIGIT

46.003-1-35 046000

Address: 6782 Hencoop Hollow Rd

Town of: Mansfield Ellicottville Cent School:

NYS Tax & Finance School District Code:

157,000

100.00

210 - 1 Family Res Roll Sect. 1

Parcel Acreage: 1.15

Account No.

**Estimated State Aid:** 

**Bank Code** 

CNTY 21,300,484

TOWN 143,891

### PROPERTY TAXPAYER'S BILL OF RIGHTS

The Total Assessed Value of this property is:

The Uniform Percentage of Value used to establish assessments in your municipality was: The assessor estimates the Full Market Value of this property as of July 1, 2015 was:

157,000 If you feel your assessment is too high, you have the right to seek a reduction in the future. For further information, please talk to your assessor or go to www.cattco.org/real\_property. Please note that the period for filing complaints

on the above assessment has passed.

For more information, call your assessor at 716/307-3959

Value Tax Purpose Full Value Estimate Value Exemption Exemption Tax Purpose Full Value Estimate

PROPERTY TAXES		% Change From	Taxable Assessed Value or Units	Rates per \$1000	
Taxing Purpose	Total Tax Levy	Prior Year		or per Unit	Tax Amount
County Tax - 2017	54,596,538	2.2	157,000.00	12.855235	2,018.27
Town Tax - 2017	609,801	10.4	157,000.00	5.099040	800.55
Evil Fire Protection TOTAL	24,291	0.0	157,000.00	.525293	82.47
If 65 or over, and this is your primary residence, you may be					
eligible for a Sr. Citizen exemption. You must apply by 3/1.					

Property description(s): 11 04 07

PENALTY SCHEDULE	Penaity/Interest	<u>Amount</u>	Total Due
Due By: 01/31/2017	0.00	2,901.29	2,901.29
02/28/2017	29.01	2,901.29	2,930.30
03/31/2017	58.03	2,901.29	2,959.32

TOTAL TAXES DUE

\$2,901.29

Apply For Third Party Notification By: 11/01/2017

Ellicottville Cent

6782 Hencoop Hollow Rd

### CHECK BOX [ ] AND RETURN ENTIRE BILL FOR RECEIPT

2017 TOWN & COUNTY TAXES RECEIVER'S STUB Mansfield Town of:

Pay By: 01/31/2017

02/28/2017

03/31/2017

0.00 2,901.29 29.01 2,901.29 58.03 2,901.29 2,901.29 2,930.30

2,959.32

000564 46.003-1-35

046000 **Bank Code** 

Bill No.

TOTAL TAXES DUE

\$2,901.29

Mann Thomas A Mann Judith PO Box 431 East Amherst, NY 14051

School:

Property Address:



\* For Fiscal Year 01/01/2017 to 12/31/2017

\* Warrant Date 01/01/2017

Bill No. Sequence No.

000565 514 1 of 1

Page No.

### MAKE CHECKS PAYABLE TO:

Betty Jane Horning, Collector Town of Mansfield 7691 Toad Hollow Rd Little Valley, NY 14755 716-938-9360 716-257-9288

#### TO PAY IN PERSON

Monday 9:30AM-3:30PM Thursday 5PM-8PM Saturday 9AM-1PM At Mansfield Town Hall 7691 Toad Hollow Rd

Manolopoulos Family Holdings 898 Beechwood Ave Mississauga, Ont, Canada L5G 4E2

### SWIS S/B/L ADDRESS & LEGAL DESCRIPTION & CK DIGIT

46.003-1-28.2 046000

Address: Hencoop Hollow Rd

Town of: Mansfield Ellicottville Cent School:

NYS Tax & Finance School District Code:

287,400

100.00

287,400

210 - 1 Family Res Roll Sect. 1

Parcel Acreage: Account No.

**Bank Code** 

CNTY 21,300,484 **Estimated State Aid:** 

1.40

TOWN 143,891

\$5,311.02

PROPERTY TAXPAYER'S BILL OF RIGHTS

The Total Assessed Value of this property is:

The Uniform Percentage of Value used to establish assessments in your municipality was: The assessor estimates the Full Market Value of this property as of July 1, 2015 was:

If you feel your assessment is too high, you have the right to seek a reduction in the future. For further information, please talk to your assessor or go to www.cattco.org/real\_property. Please note that the period for filing complaints on the above assessment has passed.

For more information, call your assessor at 716/307-3959

Value Tax Purpose Full Value Estimate Value Exemption Exemption Tax Purpose Full Value Estimate

PROPERTY TAXES <u>Taxing Purpose</u>	Total Tax Levy	% Change From <u>Prior Year</u>	<b>Taxable Assessed Value or Units</b>	Rates per \$1000 or per Unit	Tax Amount
County Tax - 2017	54,596,538	2.2	287,400.00	12.855235	3,694.59
Town Tax - 2017	609,801	10.4	287,400.00	5.099040	1,465.46
Evil Fire Protection TOTAL	24,291	0.0	287,400.00	.525293	150.97
If 65 or over, and this is your primary residence, you may be					
eligible for a Sr. Citizen exemption.	You must apply by 3/1.				

PENALTY SCHEDULE	Penalty/Interest	<b>Amount</b>	Total Due	TOTAL TAXES DUE
Due By: 01/31/2017	0.00	5,311.02	5,311.02	TOTAL TAXES DUE
02/28/2017	53.11	5,311.02	5,364.13	
03/31/2017	106.22	5 311 02	5 417 24	

Apply For Third Party Notification By: 11/01/2017

CHECK BOX [ ] AND RETURN ENTIRE BILL FOR RECEIPT

Bill No. 000565 2017 TOWN & COUNTY TAXES 046000 46.003-1-28.2 RECEIVER'S STUB Mansfield Town of: Pay By: 01/31/2017 **Bank Code** 0.00 5.311.02 5.311.02 School: Ellicottville Cent 02/28/2017 53.11 5,311.02 5,364.13 Property Address: TOTAL TAXES DUE Hencoop Hollow Rd 03/31/2017 106.22 5,417.24 5.311.02 \$5,311.02

Manolopoulos Family Holdings 898 Beechwood Ave Mississauga, Ont, Canada L5G 4E2



\* For Fiscal Year 01/01/2017 to 12/31/2017

\* Warrant Date 01/01/2017

Bill No. Sequence No.

000566 515

Page No.

1 of 1

### MAKE CHECKS PAYABLE TO:

Betty Jane Horning, Collector Town of Mansfield 7691 Toad Hollow Rd Little Valley, NY 14755 716-938-9360 716-257-9288

#### TO PAY IN PERSON

Monday 9:30AM-3:30PM Thursday 5PM-8PM Saturday 9AM-1PM At Mansfield Town Hall 7691 Toad Hollow Rd

Maragno Carl F Maragno Carla 8 Liddy Coat Ln Ancaster, Ont, Canada L9G 0A7

### SWIS S/B/L ADDRESS & LEGAL DESCRIPTION & CK DIGIT

54.002-1-11.11 046000 Address: Dublin Ter Town of: Mansfield Catt-LV Central School:

NYS Tax & Finance School District Code:

314 - Rural vac<10 Roll Sect. 1

2.05

Parcel Acreage: Account No.

**Bank Code** 

CNTY 21,300,484 **Estimated State Aid:** 

13.800

TOWN 143,891

PROPERTY TAXPAYER'S BILL OF RIGHTS

The Total Assessed Value of this property is:

The Uniform Percentage of Value used to establish assessments in your municipality was: 100.00 The assessor estimates the Full Market Value of this property as of July 1, 2015 was: 13.800

If you feel your assessment is too high, you have the right to seek a reduction in the future. For further information, please talk to your assessor or go to www.cattco.org/real\_property. Please note that the period for filing complaints

on the above assessment has passed.

For more information, call your assessor at 716/307-3959

Value Tax Purpose Full Value Estimate Value Exemption Exemption Tax Purpose Full Value Estimate

PROPERTY TAXES  Taxing Purpose	Total Tax Levy	% Change From <u>Prior Year</u>	Taxable Assessed Value or Units	Rates per \$1000 or per Unit	Tax Amount
County Tax - 2017	54,596,538	2.2	13,800.00	12.855235	177.40
Town Tax - 2017	609,801	10.4	13,800.00	5.099040	70.37
School Relevy					220.12
L.v. Fire Protection TOTAL	21,500	0.0	13,800.00	.696210	9.61
If 65 or over, and this is your primary residence, you may be					
eligible for a Sr. Citizen exemption.	You must apply by 3/1.				

Property description(s): 34 04 07

PENALTY SCHEDULE	Penalty/Interest	Amount	Total Due	
Due By: 01/31/2017	0.00	477.50	477.50	T
02/28/2017	4.78	477.50	482.28	
03/31/2017	9.55	477.50	487.05	

TOTAL TAXES DUE

\$477.50

Apply For Third Party Notification By: 11/01/2017

### CHECK BOX [ ] AND RETURN ENTIRE BILL FOR RECEIPT

Bill No. 000566 2017 TOWN & COUNTY TAXES 046000 54.002-1-11.11 RECEIVER'S STUB Mansfield Town of: Pay By: 01/31/2017 **Bank Code** 0.00 477.50 477.50 School: Catt-LV Central 02/28/2017 4.78 477.50 482.28 Property Address: Dublin Ter TOTAL TAXES DUE 03/31/2017 9.55 477.50 487.05 \$477.50

Maragno Carl F Maragno Carla 8 Liddy Coat Ln Ancaster, Ont, Canada L9G 0A7



\* For Fiscal Year 01/01/2017 to 12/31/2017

\* Warrant Date 01/01/2017

Bill No. Sequence No.

000567 516

Page No. 1 of 1

### MAKE CHECKS PAYABLE TO:

Betty Jane Horning, Collector Town of Mansfield 7691 Toad Hollow Rd Little Valley, NY 14755 716-938-9360 716-257-9288

#### TO PAY IN PERSON

Monday 9:30AM-3:30PM Thursday 5PM-8PM Saturday 9AM-1PM At Mansfield Town Hall 7691 Toad Hollow Rd SWIS S/B/L ADDRESS & LEGAL DESCRIPTION & CK DIGIT

046000 55.001-2-20

Address: 6414 Plum Creek Rd

**Town of:** Mansfield **School:** Ellicottville Cent

NYS Tax & Finance School District Code:

300,000

100.00

300,000

210 - 1 Family Res **Roll Sect.** 1 **Parcel Dimensions:** 165.00 X 291.89

Account No. 0399

Bank Code

**Estimated State Aid:** 

CNTY 21,300,484

TOWN 143,891

PROPERTY TAXPAYER'S BILL OF RIGHTS

Marchiori Garv

225 Via Foresta Williamsville, NY 14221

The Total Assessed Value of this property is:

The **Uniform Percentage of Value** used to establish assessments in your municipality was:

The assessor estimates the **Full Market Value** of this property **as of July 1, 2015 was:** 

If you feel your assessment is too high, you have the right to seek a reduction in the future. For further information, please talk to your assessor or go to www.cattco.org/real\_property. Please note that the period for filing complaints

on the above assessment has passed.

For more information, call your assessor at 716/307-3959

**Exemption** Value Tax Purpose Full Value Estimate **Exemption** Value Tax Purpose Full Value Estimate

PROPERTY TAXES			% Change From	Taxable Assessed Value or Units	Rates per \$1000	
Taxing Purpose		Total Tax Levy	Prior Year		or per Unit	Tax Amount
County Tax - 2017		54,596,538	2.2	300,000.00	12.855235	3,856.57
Town Tax - 2017		609,801	10.4	300,000.00	5.099040	1,529.71
Evil Fire Protection	TOTAL	24,291	0.0	300,000.00	.525293	157.59
If 65 or over, and this is your primary residence, you may be						
eligible for a Sr. Citize	n exemption.	You must apply by 3/1.				

Property description(s): 02 04 07

CHEDULE	Penalty/Interest	<u>Amount</u>	Total Due
31/2017	0.00	5,543.87	5,543.87
28/2017	55.44	5,543.87	5,599.31
31/2017	110.88	5,543.87	5,654.75
	<b>31/2017</b> 28/2017	<b>31/2017 0.00</b> 28/2017 55.44	<b>31/2017 0.00 5,543.87</b> 28/2017 55.44 5,543.87

TOTAL TAXES DUE

\$5,543.87

Apply For Third Party Notification By: 11/01/2017

Taxes paid by \_\_\_\_\_CA CH

### CHECK BOX [ ] AND RETURN ENTIRE BILL FOR RECEIPT

Bill No. 000567 2017 TOWN & COUNTY TAXES 046000 RECEIVER'S STUB 55.001-2-20 Mansfield Town of: Pay By: 01/31/2017 **Bank Code** 0.00 5.543.87 5,543.87 School: Ellicottville Cent 02/28/2017 55.44 5,543.87 5,599.31 Property Address: 6414 Plum Creek Rd TOTAL TAXES DUE 03/31/2017 110.88 5,654.75 5.543.87 \$5,543.87

Marchiori Gary 225 Via Foresta Williamsville, NY 14221



\* For Fiscal Year 01/01/2017 to 12/31/2017

\* Warrant Date 01/01/2017

Bill No. Sequence No.

000568 517

Page No. 1 of 1

### MAKE CHECKS PAYABLE TO:

Betty Jane Horning, Collector Town of Mansfield 7691 Toad Hollow Rd Little Valley, NY 14755 716-938-9360 716-257-9288

#### TO PAY IN PERSON

Monday 9:30AM-3:30PM Thursday 5PM-8PM Saturday 9AM-1PM At Mansfield Town Hall 7691 Toad Hollow Rd

Marchiori Gary A 225 Via Foresta

Williamsville, NY 14221

### SWIS S/B/L ADDRESS & LEGAL DESCRIPTION & CK DIGIT

55.001-2-15.4 046000 Address: Plum Creek Rd Town of: Mansfield Ellicottville Cent **School:** 

NYS Tax & Finance School District Code:

10,000

100.00

10,000

314 - Rural vac<10 Roll Sect. 1 1.40

Parcel Acreage:

Account No.

**Bank Code** 

**Estimated State Aid:** 

CNTY 21,300,484

TOWN 143,891

PROPERTY TAXPAYER'S BILL OF RIGHTS

The Total Assessed Value of this property is:

The Uniform Percentage of Value used to establish assessments in your municipality was: The assessor estimates the Full Market Value of this property as of July 1, 2015 was:

If you feel your assessment is too high, you have the right to seek a reduction in the future. For further information, please talk to your assessor or go to www.cattco.org/real\_property. Please note that the period for filing complaints

on the above assessment has passed.

Value Tax Purpose Full Value Estimate Value Exemption Exemption Tax Purpose Full Value Estimate

PROPERTY TAXES  Taxing Purpose	Total Tax Levy	% Change From <u>Prior Year</u>	Taxable Assessed Value or Units	Rates per \$1000 or per Unit	Tax Amount
County Tax - 2017	54,596,538	2.2	10,000.00	12.855235	128.55
Town Tax - 2017	609,801	10.4	10,000.00	5.099040	50.99
Evil Fire Protection TO	ΓAL 24,291	0.0	10,000.00	.525293	5.25
If 65 or over, and this is your primary residence, you may be					

eligible for a Sr. Citizen exemption. You must apply by 3/1. For more information, call your assessor at 716/307-3959

Property description(s): 02 04 07

PENALTY SCHEDULE	Penalty/Interest	<b>Amount</b>	Total Due	TOTAL TAVECDIE
Due By: 01/31/2017	0.00	184.79	184.79	TOTAL TAXES DUE
02/28/2017	1.85	184.79	186.64	
03/31/2017	3.70	184.79	188.49	

\$184.79

Apply For Third Party Notification By: 11/01/2017

### CHECK BOX [ ] AND RETURN ENTIRE BILL FOR RECEIPT

Bill No. 000568 2017 TOWN & COUNTY TAXES 046000 55.001-2-15.4 RECEIVER'S STUB Mansfield Town of: Pay By: 01/31/2017 **Bank Code** 0.00 184.79 184.79 School: Ellicottville Cent 02/28/2017 1.85 184.79 186.64 Property Address: Plum Creek Rd TOTAL TAXES DUE 03/31/2017 3.70 184.79 188.49 \$184.79

Marchiori Gary A 225 Via Foresta Williamsville, NY 14221



\* For Fiscal Year 01/01/2017 to 12/31/2017

\* Warrant Date 01/01/2017

Bill No. Sequence No.

000569 518

Page No. 1 of 1

## MAKE CHECKS PAYABLE TO:

Betty Jane Horning, Collector Town of Mansfield 7691 Toad Hollow Rd Little Valley, NY 14755 716-938-9360 716-257-9288

### TO PAY IN PERSON

Monday 9:30AM-3:30PM Thursday 5PM-8PM Saturday 9AM-1PM At Mansfield Town Hall 7691 Toad Hollow Rd

# SWIS S/B/L ADDRESS & LEGAL DESCRIPTION & CK DIGIT

046000 46.003-1-8.12

Address: 7331 Mountain Gate Dr

**Town of:** Mansfield **School:** Ellicottville Cent

NYS Tax & Finance School District Code:

210 - 1 Family Res Roll Sect. 1

5.01

Parcel Acreage: Account No. 0847

Bank Code

**Estimated State Aid:** CNTY 21,300,484

235,000

100.00

235,000

TOWN 143,891

PROPERTY TAXPAYER'S BILL OF RIGHTS

Marlette Guv

Marlette Mary Ellen 21 Brantwood Rd

Snyder, NY 14226

The Total Assessed Value of this property is:

The Uniform Percentage of Value used to establish assessments in your municipality was:

The assessor estimates the Full Market Value of this property as of July 1, 2015 was:

If you feel your assessment is too high, you have the right to seek a reduction in the future. For further information, please talk to your assessor or go to www.cattco.org/real\_property. Please note that the period for filing complaints on the above assessment has passed.

Exemption Value Tax Purpose Full Value Estimate Exemption Value Tax Purpose Full Value Estimate

PROPERTY TAXES			% Change From	Taxable Assessed Value or Units	Rates per \$1000	
Taxing Purpose		Total Tax Levy	Prior Year		or per Unit	Tax Amount
County Tax - 2017		54,596,538	2.2	235,000.00	12.855235	3,020.98
Town Tax - 2017		609,801	10.4	235,000.00	5.099040	1,198.27
<b>Evil Fire Protection</b>	TOTAL	24,291	0.0	235,000.00	.525293	123.44
If 65 or over, and this is your primary residence, you may be						
eligible for a Sr. Citizer	n exemption.	You must apply by 3/1.				

Property description(s): 12 04 07 Lot 7 Mountain Gate Est

For more information, call your assessor at 716/307-3959

PENALTY SCHEDULE	Penaity/Interest	Amount	<u> 1 otai Due</u>
Due By: 01/31/2017	0.00	4,342.69	4,342.69
02/28/2017	43.43	4,342.69	4,386.12
03/31/2017	86.85	4,342.69	4,429.54

TOTAL TAXES DUE

\$4,342.69

Apply For Third Party Notification By: 11/01/2017

Taxes paid by \_\_\_\_\_CA CI

### CHECK BOX [ ] AND RETURN ENTIRE BILL FOR RECEIPT

Bill No. 000569 2017 TOWN & COUNTY TAXES 046000 46.003-1-8.12 RECEIVER'S STUB Mansfield Town of: **Bank Code** Pay By: 01/31/2017 0.00 4,342.69 4,342.69 School: Ellicottville Cent 02/28/2017 43.43 4,342.69 4,386.12 Property Address: TOTAL TAXES DUE 7331 Mountain Gate Dr 03/31/2017 86.85 4,342.69 4,429.54 \$4,342.69

Marlette Guy Marlette Mary Ellen 21 Brantwood Rd Snyder, NY 14226



\* For Fiscal Year 01/01/2017 to 12/31/2017

\* Warrant Date 01/01/2017

Bill No. Sequence No.

000570 519

Page No.

1 of 1

### MAKE CHECKS PAYABLE TO:

Betty Jane Horning, Collector Town of Mansfield 7691 Toad Hollow Rd Little Valley, NY 14755 716-938-9360 716-257-9288

#### TO PAY IN PERSON

Monday 9:30AM-3:30PM Thursday 5PM-8PM Saturday 9AM-1PM At Mansfield Town Hall 7691 Toad Hollow Rd

Marlette Guv Marlette Mary Ellen 21 Brantwood Rd Snyder, NY 14226

### SWIS S/B/L ADDRESS & LEGAL DESCRIPTION & CK DIGIT

46.003-1-8.13 046000

Address: 7341 Mountain Gate Dr

Town of: Mansfield Ellicottville Cent School:

NYS Tax & Finance School District Code:

30,000

100.00

30,000

314 - Rural vac<10 Roll Sect. 1 **Parcel Dimensions:** 100.00 X 0.00

Account No.

**Estimated State Aid:** 

**Bank Code** 

CNTY 21,300,484

TOWN 143,891

### PROPERTY TAXPAYER'S BILL OF RIGHTS

The Total Assessed Value of this property is:

The Uniform Percentage of Value used to establish assessments in your municipality was: The assessor estimates the Full Market Value of this property as of July 1, 2015 was:

If you feel your assessment is too high, you have the right to seek a reduction in the future. For further information, please talk to your assessor or go to www.cattco.org/real\_property. Please note that the period for filing complaints

on the above assessment has passed.

<b>Exemption</b>	Value	Tax Purpose	Full Value Estimate	<b>Exemption</b>	<u>Value</u>	Tax Purpose	Full Value Estimate

PROPERTY TAXES Taxing Purpose	Total Tax Levy	% Change From Prior Year	Taxable Assessed Value or Units	Rates per \$1000 or per Unit	Tax Amount
		·			
County Tax - 2017	54,596,538	2.2	30,000.00	12.855235	385.66
Town Tax - 2017	609,801	10.4	30,000.00	5.099040	152.97
Evil Fire Protection TOTA	AL 24,291	0.0	30,000.00	.525293	15.76
If 65 or over, and this is your primary residence, you may be					
eligible for a Sr. Citizen exemption. You must apply by 3/1.					
For more information, call yo	ur assessor at 716/307-3959				

Property description(s): 12 04 07 Lot 6 Mountain Gate Est

PENALTY SCHEDULE	Penaity/Interest	<u>Amount</u>	Total Due
Due By: 01/31/2017	0.00	554.39	554.39
02/28/2017	5.54	554.39	559.93
03/31/2017	11.09	554.39	565.48

### TOTAL TAXES DUE

\$554.39

Apply For Third Party Notification By: 11/01/2017

### CHECK BOX [ ] AND RETURN ENTIRE BILL FOR RECEIPT

Bill No. 000570 2017 TOWN & COUNTY TAXES 046000 46.003-1-8.13 RECEIVER'S STUB Mansfield Town of: Pay By: 01/31/2017 **Bank Code** 0.00 554.39 554.39 School: Ellicottville Cent 02/28/2017 5.54 554.39 559.93 Property Address: 7341 Mountain Gate Dr TOTAL TAXES DUE 554.39 565.48 03/31/2017 11.09 \$554.39

Marlette Guy Marlette Mary Ellen 21 Brantwood Rd Snyder, NY 14226



\* For Fiscal Year 01/01/2017 to 12/31/2017

\* Warrant Date 01/01/2017

Bill No. Sequence No.

000571 520

Page No.

1 of 1

### MAKE CHECKS PAYABLE TO:

Betty Jane Horning, Collector Town of Mansfield 7691 Toad Hollow Rd Little Valley, NY 14755 716-938-9360 716-257-9288

#### TO PAY IN PERSON

Monday 9:30AM-3:30PM Thursday 5PM-8PM Saturday 9AM-1PM At Mansfield Town Hall 7691 Toad Hollow Rd

Marques Revocable Trust Rodrig 24495 Hedgewood Way Westlake, OH 44145

### SWIS S/B/L ADDRESS & LEGAL DESCRIPTION & CK DIGIT

55.001-1-12.1 046000 Address: 7410 Nys Rte 242 Town of: Mansfield

Ellicottville Cent NYS Tax & Finance School District Code:

144,900

210 - 1 Family Res Roll Sect. 1

Parcel Acreage: 4.70 Account No.

**Bank Code** 

School:

CNTY 21,300,484 **Estimated State Aid:** 

TOWN 143,891

PROPERTY TAXPAYER'S BILL OF RIGHTS

The Total Assessed Value of this property is:

For more information, call your assessor at 716/307-3959

The Uniform Percentage of Value used to establish assessments in your municipality was: 100.00 The assessor estimates the Full Market Value of this property as of July 1, 2015 was: 144,900

If you feel your assessment is too high, you have the right to seek a reduction in the future. For further information, please talk to your assessor or go to www.cattco.org/real\_property. Please note that the period for filing complaints on the above assessment has passed.

Value Tax Purpose Full Value Estimate Value Exemption Exemption Tax Purpose Full Value Estimate

PROPERTY TAXES <u>Taxing Purpose</u>	Total Tax Levy	% Change From <u>Prior Year</u>	Taxable Assessed Value or Units	Rates per \$1000 or per Unit	Tax Amount	
County Tax - 2017	54,596,538	2.2	144,900.00	12.855235	1,862.72	
Town Tax - 2017	609,801	10.4	144,900.00	5.099040	738.85	
L.v. Fire Protection TOTAL	21,500	0.0	144,900.00	.696210	100.88	
If 65 or over, and this is your primary residence, you may be						
eligible for a Sr. Citizen exemption. You must apply by 3/1.						

Property description(s): 09 04 07

PENALTY SCHEDULE	Penalty/Interest	<u>Amount</u>	Total Due
Due By: 01/31/2017	0.00	2,702.45	2,702.45
02/28/2017	27.02	2,702.45	2,729.47
03/31/2017	54.05	2,702.45	2,756.50

TOTAL TAXES DUE

\$2,702.45

Apply For Third Party Notification By: 11/01/2017

### CHECK BOX [ ] AND RETURN ENTIRE BILL FOR RECEIPT

Bill No. 2017 TOWN & COUNTY TAXES 000571 046000 55.001-1-12.1 RECEIVER'S STUB Mansfield Town of: Pay By: 01/31/2017 **Bank Code** 0.00 2,702,45 2,702,45 School: Ellicottville Cent 02/28/2017 27.02 2,702.45 2,729.47 Property Address: 7410 Nys Rte 242 TOTAL TAXES DUE 03/31/2017 54.05 2,702.45 2,756.50 \$2,702.45

Marques Revocable Trust Rodrig 24495 Hedgewood Way Westlake, OH 44145



\* For Fiscal Year 01/01/2017 to 12/31/2017

\* Warrant Date 01/01/2017

Bill No. Sequence No.

000572 521

ience No. 521 Page No. 1 of 1

### MAKE CHECKS PAYABLE TO: TO

Betty Jane Horning, Collector Town of Mansfield 7691 Toad Hollow Rd Little Valley, NY 14755 716-938-9360 716-257-9288

### TO PAY IN PERSON

Monday 9:30AM-3:30PM Thursday 5PM-8PM Saturday 9AM-1PM At Mansfield Town Hall 7691 Toad Hollow Rd

Marquis Keith D 21 Green Lake Dr Orchard Park, NY 14127

### SWIS S/B/L ADDRESS & LEGAL DESCRIPTION & CK DIGIT

046000 37.003-1-8

Address: 7867 Crumb Hill Rd

**Town of:** Mansfield **School:** Ellicottville Cent

NYS Tax & Finance School District Code:

260 - Seasonal res Roll Sect. 1

32.46

Parcel Acreage:

Account No. 0270

Bank Code

**Estimated State Aid:** CNTY 21,300,484

78,700

100.00

78,700

TOWN 143,891

PROPERTY TAXPAYER'S BILL OF RIGHTS

The Total Assessed Value of this property is:

For more information, call your assessor at 716/307-3959

The Uniform Percentage of Value used to establish assessments in your municipality was:

The assessor estimates the Full Market Value of this property as of July 1, 2015 was:

If you feel your assessment is too high, you have the right to seek a reduction in the future. For further information, please talk to your assessor or go to www.cattco.org/real\_property. Please note that the period for filing complaints on the above assessment has passed.

Exemption Value Tax Purpose Full Value Estimate Exemption Value Tax Purpose Full Value Estimate

PROPERTY TAXE	<u>S</u>		% Change From	Taxable Assessed Value or Units	Rates per \$1000	
<b>Taxing Purpose</b>		Total Tax Levy	Prior Year		or per Unit	Tax Amount
County Tax - 2017		54,596,538	2.2	78,700.00	12.855235	1,011.71
Town Tax - 2017		609,801	10.4	78,700.00	5.099040	401.29
Fire	TOTAL	55,000	1.0	78,700.00	1.249200	98.31
If 65 or over, and this is your primary residence, you may be						
eligible for a Sr. Citizen exemption. You must apply by 3/1.						

Property description(s): 16/24 04 07

PENALTY SCHEDULE	Penaity/Interest	<u>Amount</u>	Total Due
Due By: 01/31/2017	0.00	1,511.31	1,511.31
02/28/2017	15.11	1,511.31	1,526.42
03/31/2017	30.23	1,511.31	1,541.54

TOTAL TAXES DUE

\$1,511.31

Apply For Third Party Notification By: 11/01/2017

Taxes paid by \_\_\_\_\_CA CF

### CHECK BOX [ ] AND RETURN ENTIRE BILL FOR RECEIPT

Bill No. 000572 2017 TOWN & COUNTY TAXES 046000 RECEIVER'S STUB 37.003-1-8 Mansfield Town of: Pay By: 01/31/2017 **Bank Code** 0.00 1.511.31 1.511.31 School: Ellicottville Cent 02/28/2017 15.11 1,511.31 1,526.42 Property Address: 7867 Crumb Hill Rd TOTAL TAXES DUE 03/31/2017 30.23 1,541.54 1,511.31 \$1,511.31

Marquis Keith D 21 Green Lake Dr Orchard Park, NY 14127



\* For Fiscal Year 01/01/2017 to 12/31/2017

\* Warrant Date 01/01/2017

Bill No. Sequence No.

000573 522

Page No.

522 1 of 1

### MAKE CHECKS PAYABLE TO:

Betty Jane Horning, Collector Town of Mansfield 7691 Toad Hollow Rd Little Valley, NY 14755 716-938-9360 716-257-9288

#### TO PAY IN PERSON

Monday 9:30AM-3:30PM Thursday 5PM-8PM Saturday 9AM-1PM At Mansfield Town Hall 7691 Toad Hollow Rd SWIS S/B/L ADDRESS & LEGAL DESCRIPTION & CK DIGIT

04600054.001-3-5.4Address:Hart RdTown of:MansfieldSchool:Catt-LV Central

NYS Tax & Finance School District Code:

12,000

323 - Vacant rural Roll Sect. 1

Parcel Acreage: Account No. 0960

account No. 0900

Bank Code

**Estimated State Aid:** CNTY 21,300,484

10.15

TOWN 143,891

PROPERTY TAXPAYER'S BILL OF RIGHTS

Marranca Kathrvn R

Little Valley, NY 14755

O'Leary Laurie 6251 Hart Rd

The Total Assessed Value of this property is:

The **Uniform Percentage of Value** used to establish assessments in your municipality was: 100.00

The assessor estimates the **Full Market Value** of this property **as of July 1, 2015 was:** 12,000

If you feel your assessment is too high, you have the right to seek a reduction in the future. For further information, please talk to your assessor or go to www.cattco.org/real\_property. Please note that the period for filing complaints

on the above assessment has passed.

For more information, call your assessor at 716/307-3959

<u>Exemption</u> <u>Value Tax Purpose</u> <u>Full Value Estimate</u> <u>Exemption</u> <u>Value Tax Purpose</u> <u>Full Value Estimate</u>

PROPERTY TAXES Taxing Purpose	Total Tax Levy	% Change From Prior Year	<b>Taxable Assessed Value or Units</b>	Rates per \$1000 or per Unit	Tax Amount	
County Tax - 2017	54,596,538	2.2	12,000.00	12.855235	154.26	
Town Tax - 2017	609,801	10.4	12,000.00	5.099040	61.19	
L.v. Fire Protection TOTAL	21,500	0.0	12,000.00	.696210	8.35	
If 65 or over, and this is your primary residence, you may be						
eligible for a Sr. Citizen exemption. You must apply by 3/1.						

Property description(s): 57 04 07

Penaity/Interest	<u>Amount</u>	<u> 1 otai Due</u>
0.00	223.80	223.80
2.24	223.80	226.04
4.48	223.80	228.28
	<b>0.00</b> 2.24	0.00         223.80           2.24         223.80

TOTAL TAXES DUE

\$223.80

Apply For Third Party Notification By: 11/01/2017

Taxes paid by \_\_\_\_\_CA CF

### CHECK BOX [ ] AND RETURN ENTIRE BILL FOR RECEIPT

Bill No. 000573 2017 TOWN & COUNTY TAXES 046000 54.001-3-5.4 RECEIVER'S STUB Mansfield Town of: Pay By: 01/31/2017 **Bank Code** 0.00 223.80 223.80 School: Catt-LV Central 02/28/2017 2.24 223.80 226.04 Property Address: Hart Rd TOTAL TAXES DUE 03/31/2017 4.48 223.80 228.28 \$223.80

Marranca Kathryn R O'Leary Laurie 6251 Hart Rd Little Valley, NY 14755



\* For Fiscal Year 01/01/2017 to 12/31/2017

\* Warrant Date 01/01/2017

Bill No. Sequence No. Page No. 000574 523

523 1 of 1

### **MAKE CHECKS PAYABLE TO:**

Betty Jane Horning, Collector Town of Mansfield 7691 Toad Hollow Rd Little Valley, NY 14755 716-938-9360 716-257-9288

#### TO PAY IN PERSON

Monday 9:30AM-3:30PM Thursday 5PM-8PM Saturday 9AM-1PM At Mansfield Town Hall 7691 Toad Hollow Rd

### SWIS S/B/L ADDRESS & LEGAL DESCRIPTION & CK DIGIT

**046000 46.003-1-21.26** Hencoop Hollow Rd

Town of: Mansfield Ellicottville Cent

NYS Tax & Finance School District Code: 314 - Rural vac<10 Roll Sect. 1

Parcel Dimensions: 240.00 X 0.00

Account No. 0639

**Bank Code** 

**Estimated State Aid:** CNTY

21,000

100.00

CNTY 21,300,484

TOWN 143,891

PROPERTY TAXPAYER'S BILL OF RIGHTS

Marsh Scott 6424 Hencoop Road

Marsh Kathleen M

Ellicottville, NY 14731

The Total Assessed Value of this property is:

For more information, call your assessor at 716/307-3959

The Uniform Percentage of Value used to establish assessments in your municipality was:

The assessor estimates the **Full Market Value** of this property **as of July 1, 2015 was:** 21,000 **If you feel your assessment is too high, you have the right to seek a reduction in the future. For further information,** 

If you feel your assessment is too high, you have the right to seek a reduction in the future. For further information, please talk to your assessor or go to www.cattco.org/real\_property. Please note that the period for filing complaints on the above assessment has passed.

Exemption Value Tax Purpose Full Value Estimate Exemption Value Tax Purpose Full Value Estimate

PROPERTY TAXES <u>Taxing Purpose</u>	Total Tax Levy	% Change From <u>Prior Year</u>	Taxable Assessed Value or Units	Rates per \$1000 or per Unit	Tax Amount
County Tax - 2017	54,596,538	2.2	21,000.00	12.855235	269.96
Town Tax - 2017	609,801	10.4	21,000.00	5.099040	107.08
Evil Fire Protection TOTAL	24,291	0.0	21,000.00	.525293	11.03
If 65 or over, and this is your prima	ry residence, you may be				
eligible for a Sr. Citizen exemption.	You must apply by 3/1.				

Property description(s): 03 04 07

Penalty/Interest	<u>Amount</u>	Total Due
0.00	388.07	388.07
3.88	388.07	391.95
7.76	388.07	395.83
	<b>0.00</b> 3.88	0.00         388.07           3.88         388.07

TOTAL TAXES DUE

\$388.07

Apply For Third Party Notification By: 11/01/2017

Taxes paid by \_\_\_\_\_CA CH

### CHECK BOX [ ] AND RETURN ENTIRE BILL FOR RECEIPT

Bill No. 000574 2017 TOWN & COUNTY TAXES 046000 46.003-1-21.26 RECEIVER'S STUB Mansfield Town of: Pay By: 01/31/2017 **Bank Code** 0.00 388.07 388.07 School: Ellicottville Cent 02/28/2017 3.88 388.07 391.95 Property Address: Hencoop Hollow Rd TOTAL TAXES DUE 03/31/2017 7.76 388.07 395.83 \$388.07

Marsh Kathleen M Marsh Scott 6424 Hencoop Road Ellicottville, NY 14731



\* For Fiscal Year 01/01/2017 to 12/31/2017

\* Warrant Date 01/01/2017

Bill No. Sequence No.

000575 524

Page No.

1 of 1

### MAKE CHECKS PAYABLE TO:

Betty Jane Horning, Collector Town of Mansfield 7691 Toad Hollow Rd Little Valley, NY 14755 716-938-9360 716-257-9288

#### TO PAY IN PERSON

Monday 9:30AM-3:30PM Thursday 5PM-8PM Saturday 9AM-1PM At Mansfield Town Hall 7691 Toad Hollow Rd

# SWIS S/B/L ADDRESS & LEGAL DESCRIPTION & CK DIGIT

46.003-1-23 046000

Address: 6424 Hencoop Hollow Rd

Town of: Mansfield Ellicottville Cent School:

NYS Tax & Finance School District Code:

210 - 1 Family Res Roll Sect. 1

**Parcel Dimensions:** 570.00 X 0.00

Account No.

**Bank Code** 

**Estimated State Aid:** 

CNTY 21,300,484

TOWN 143,891

### PROPERTY TAXPAYER'S BILL OF RIGHTS

Marsh Scott 6424 Hencoop Road

Marsh Kathleen M

Ellicottville, NY 14731

The Total Assessed Value of this property is:

135.000 The Uniform Percentage of Value used to establish assessments in your municipality was: 100.00 The assessor estimates the Full Market Value of this property as of July 1, 2015 was: 135.000

If you feel your assessment is too high, you have the right to seek a reduction in the future. For further information, please talk to your assessor or go to www.cattco.org/real\_property. Please note that the period for filing complaints

on the above assessment has passed.

For more information, call your assessor at 716/307-3959

Value Tax Purpose Full Value Estimate Value Exemption Exemption Tax Purpose Full Value Estimate

PROPERTY TAXES		% Change From	Taxable Assessed Value or Units	Rates per \$1000	
Taxing Purpose	<b>Total Tax Levy</b>	Prior Year	Tunus 1255esseu Vuite 62 Cinus	or per Unit	Tax Amount
County Tax - 2017	54,596,538	2.2	135,000.00	12.855235	1,735.46
Town Tax - 2017	609,801	10.4	135,000.00	5.099040	688.37
Evil Fire Protection TOTA	AL 24,291	0.0	135,000.00	.525293	70.91
If 65 or over, and this is your	primary residence, you may be				
eligible for a Sr. Citizen exer	nption. You must apply by 3/1.				

Property description(s): 03 04 07

Penaity/Interest	Amount	<u> 1 otal Due</u>
0.00	2,494.74	2,494.74
24.95	2,494.74	2,519.69
49.89	2,494.74	2,544.63
	<b>0.00</b> 24.95	24.95 2,494.74

TOTAL TAXES DUE

\$2,494.74

Apply For Third Party Notification By: 11/01/2017

### CHECK BOX [ ] AND RETURN ENTIRE BILL FOR RECEIPT

Bill No. 000575 2017 TOWN & COUNTY TAXES 046000 RECEIVER'S STUB 46.003-1-23 Mansfield Town of: Pay By: 01/31/2017 **Bank Code** 0.00 2,494.74 2,494,74 School: Ellicottville Cent 02/28/2017 24.95 2,494.74 2,519.69 Property Address: TOTAL TAXES DUE 6424 Hencoop Hollow Rd 03/31/2017 49.89 2,494.74 2,544.63 \$2,494.74

Marsh Kathleen M Marsh Scott 6424 Hencoop Road Ellicottville, NY 14731



\* For Fiscal Year 01/01/2017 to 12/31/2017

\* Warrant Date 01/01/2017

Bill No. Sequence No.

000576 525

Page No.

1 of 1

### MAKE CHECKS PAYABLE TO:

Betty Jane Horning, Collector Town of Mansfield 7691 Toad Hollow Rd Little Valley, NY 14755 716-938-9360 716-257-9288

#### TO PAY IN PERSON

Monday 9:30AM-3:30PM Thursday 5PM-8PM Saturday 9AM-1PM At Mansfield Town Hall 7691 Toad Hollow Rd

# SWIS S/B/L ADDRESS & LEGAL DESCRIPTION & CK DIGIT

46.003-1-24 046000

Address: Hencoop Hollow Rd

Town of: Mansfield Ellicottville Cent School:

NYS Tax & Finance School District Code:

2,300

314 - Rural vac<10 Roll Sect. 1 **Parcel Dimensions:** 

Account No.

100.00 X 170.00

**Bank Code** 

**Estimated State Aid:** 

CNTY 21,300,484

TOWN 143,891

PROPERTY TAXPAYER'S BILL OF RIGHTS

Marsh Scott 6424 Hencoop Road

Marsh Kathleen M

Ellicottville, NY 14731

The Total Assessed Value of this property is:

The Uniform Percentage of Value used to establish assessments in your municipality was: 100.00 The assessor estimates the Full Market Value of this property as of July 1, 2015 was: 2,300

If you feel your assessment is too high, you have the right to seek a reduction in the future. For further information, please talk to your assessor or go to www.cattco.org/real\_property. Please note that the period for filing complaints

on the above assessment has passed.

For more information, call your assessor at 716/307-3959

Value Tax Purpose Full Value Estimate Value Exemption Exemption Tax Purpose Full Value Estimate

PROPERTY TAXES		% Change From	Taxable Assessed Value or Units	Rates per \$1000	
Taxing Purpose	<b>Total Tax Levy</b>	Prior Year		or per Unit	Tax Amount
County Tax - 2017	54,596,538	2.2	2,300.00	12.855235	29.57
Town Tax - 2017	609,801	10.4	2,300.00	5.099040	11.73
Evil Fire Protection TO	TAL 24,291	0.0	2,300.00	.525293	1.21
If 65 or over, and this is yo	ur primary residence, you may be				
eligible for a Sr. Citizen ex	emption. You must apply by 3/1.				

Property description(s): 03 04 07

PENALTY SCHEDULE	Penalty/Interest	<u>Amount</u>	Total Due
Due By: 01/31/2017	0.00	42.51	42.51
02/28/2017	0.43	42.51	42.94
03/31/2017	0.85	42.51	43.36

TOTAL TAXES DUE

\$42.51

Apply For Third Party Notification By: 11/01/2017

### CHECK BOX [ ] AND RETURN ENTIRE BILL FOR RECEIPT

Bill No. 000576 2017 TOWN & COUNTY TAXES 046000 RECEIVER'S STUB 46.003-1-24 Mansfield Town of: Pay By: 01/31/2017 **Bank Code** 0.00 42.51 42.51 School: Ellicottville Cent 02/28/2017 0.43 42.51 42.94 Property Address: Hencoop Hollow Rd TOTAL TAXES DUE 03/31/2017 0.85 42.51 43.36 \$42.51

Marsh Kathleen M Marsh Scott 6424 Hencoop Road Ellicottville, NY 14731



\* For Fiscal Year 01/01/2017 to 12/31/2017

\* Warrant Date 01/01/2017

Bill No. Sequence No.

000577 526

Page No.

1 of 1

### MAKE CHECKS PAYABLE TO:

Betty Jane Horning, Collector Town of Mansfield 7691 Toad Hollow Rd Little Valley, NY 14755 716-938-9360 716-257-9288

#### TO PAY IN PERSON

Monday 9:30AM-3:30PM Thursday 5PM-8PM Saturday 9AM-1PM At Mansfield Town Hall 7691 Toad Hollow Rd

Marshall Peter W Marshall Paul H 1062 Ridge Rd Lewiston, NY 14092

### SWIS S/B/L ADDRESS & LEGAL DESCRIPTION & CK DIGIT

55.001-1-16.11 046000

Address: 7 Dublin Meadows Rd

Town of: Mansfield Ellicottville Cent School:

NYS Tax & Finance School District Code:

135.000

210 - 1 Family Res Roll Sect. 1

Parcel Acreage: 1.20

Account No.

**Bank Code** 

CNTY 21,300,484 **Estimated State Aid:** 

TOWN 143,891

PROPERTY TAXPAYER'S BILL OF RIGHTS

The Total Assessed Value of this property is:

The Uniform Percentage of Value used to establish assessments in your municipality was: 100.00 The assessor estimates the Full Market Value of this property as of July 1, 2015 was: 135.000

If you feel your assessment is too high, you have the right to seek a reduction in the future. For further information, please talk to your assessor or go to www.cattco.org/real\_property. Please note that the period for filing complaints

on the above assessment has passed.

For more information, call your assessor at 716/307-3959

Value Tax Purpose Full Value Estimate Value Exemption Exemption Tax Purpose Full Value Estimate

PROPERTY TAXES  Taxing Purpose	Total Tax Levy	% Change From <u>Prior Year</u>	Taxable Assessed Value or Units	Rates per \$1000 or per Unit	Tax Amount
County Tax - 2017	54,596,538	2.2	135,000.00	12.855235	1,735.46
Town Tax - 2017	609,801	10.4	135,000.00	5.099040	688.37
L.v. Fire Protection TC	OTAL 21,500	0.0	135,000.00	.696210	93.99
If 65 or over, and this is yo	our primary residence, you may be				
eligible for a Sr. Citizen ex	xemption You must apply by 3/1				

Property description(s): 17 04 07

PENALTY SCHEDULE	Penaity/Interest	<u>Amount</u>	Total Due
Due By: 01/31/2017	0.00	2,517.82	2,517.82
02/28/2017	25.18	2,517.82	2,543.00
03/31/2017	50.36	2,517.82	2,568.18

TOTAL TAXES DUE

\$2,517.82

Apply For Third Party Notification By: 11/01/2017

### CHECK BOX [ ] AND RETURN ENTIRE BILL FOR RECEIPT

Bill No. 000577 2017 TOWN & COUNTY TAXES 046000 55.001-1-16.11 RECEIVER'S STUB Mansfield Town of: Pay By: 01/31/2017 **Bank Code** 0.00 2,517.82 2,517.82 School: Ellicottville Cent 02/28/2017 25.18 2,517.82 2,543.00 Property Address: 7 Dublin Meadows Rd TOTAL TAXES DUE 03/31/2017 50.36 2,568.18 2.517.82 \$2,517.82

Marshall Peter W Marshall Paul H 1062 Ridge Rd Lewiston, NY 14092



\* For Fiscal Year 01/01/2017 to 12/31/2017

\* Warrant Date 01/01/2017

Bill No. Sequence No.

000578 527

Page No.

1 of 1

### MAKE CHECKS PAYABLE TO:

Betty Jane Horning, Collector Town of Mansfield 7691 Toad Hollow Rd Little Valley, NY 14755 716-938-9360 716-257-9288

#### TO PAY IN PERSON

Monday 9:30AM-3:30PM Thursday 5PM-8PM Saturday 9AM-1PM At Mansfield Town Hall 7691 Toad Hollow Rd

SWIS S/B/L ADDRESS & LEGAL DESCRIPTION & CK DIGIT

55.001-2-29.18 046000 Address: 7255 Bibbs Rd Town of: Mansfield Ellicottville Cent School:

NYS Tax & Finance School District Code:

210 - 1 Family Res Roll Sect. 1 2.00

Parcel Acreage: Account No.

**Bank Code** 

CNTY 21,300,484 **Estimated State Aid:** 

240,000

100.00

240,000

TOWN 143,891

PROPERTY TAXPAYER'S BILL OF RIGHTS

L6J 2K6

Martel Robin J

505 Anthony Drive Oakville, Ont, Canada

The Total Assessed Value of this property is:

The Uniform Percentage of Value used to establish assessments in your municipality was: The assessor estimates the Full Market Value of this property as of July 1, 2015 was:

If you feel your assessment is too high, you have the right to seek a reduction in the future. For further information, please talk to your assessor or go to www.cattco.org/real\_property. Please note that the period for filing complaints

on the above assessment has passed.

For more information, call your assessor at 716/307-3959

Value Tax Purpose Full Value Estimate Value Exemption Exemption Tax Purpose Full Value Estimate

PROPERTY TAXES <u>Taxing Purpose</u>	Total Tax Levy	% Change From <u>Prior Year</u>	Taxable Assessed Value or Units	Rates per \$1000 or per Unit	Tax Amount
County Tax - 2017	54,596,538	2.2	240,000.00	12.855235	3,085.26
Town Tax - 2017	609,801	10.4	240,000.00	5.099040	1,223.77
Evil Fire Protection TOTAL	24,291	0.0	240,000.00	.525293	126.07
If 65 or over, and this is your primar	ry residence, you may be				
eligible for a Sr. Citizen exemption.	You must apply by 3/1.				

Property description(s): 02 04 07

PENALTY SCHEDULE	Penaity/Interest	<u>Amount</u>	Total Due
Due By: 01/31/2017	0.00	4,435.10	4,435.10
02/28/2017	44.35	4,435.10	4,479.45
03/31/2017	88.70	4,435.10	4,523.80

TOTAL TAXES DUE

\$4,435.10

Apply For Third Party Notification By: 11/01/2017

### CHECK BOX [ ] AND RETURN ENTIRE BILL FOR RECEIPT

Bill No. 2017 TOWN & COUNTY TAXES 000578 046000 55.001-2-29.18 RECEIVER'S STUB Mansfield Town of: Pay By: 01/31/2017 **Bank Code** 0.00 4,435.10 4,435.10 School: Ellicottville Cent 02/28/2017 44.35 4,435.10 4,479.45 Property Address: 7255 Bibbs Rd TOTAL TAXES DUE 03/31/2017 88.70 4,435.10 4,523.80 \$4,435.10

Martel Robin J 505 Anthony Drive Oakville, Ont, Canada L6J 2K6



\* For Fiscal Year 01/01/2017 to 12/31/2017

\* Warrant Date 01/01/2017

Bill No. Sequence No.

000581 528

Page No. 1 of 1

### MAKE CHECKS PAYABLE TO:

Betty Jane Horning, Collector Town of Mansfield 7691 Toad Hollow Rd Little Valley, NY 14755 716-938-9360 716-257-9288

#### TO PAY IN PERSON

Monday 9:30AM-3:30PM Thursday 5PM-8PM Saturday 9AM-1PM At Mansfield Town Hall 7691 Toad Hollow Rd

# SWIS S/B/L ADDRESS & LEGAL DESCRIPTION & CK DIGIT

45.003-1-4.3 046000

Address: 8578 Krager Hill Rd

Town of: Mansfield Catt-LV Central School:

NYS Tax & Finance School District Code:

93,100

100.00

93,100

260 - Seasonal res Roll Sect. 1

5.31

Parcel Acreage: Account No. 0608

**Bank Code** 

**Estimated State Aid:** 

CNTY 21,300,484

TOWN 143,891

PROPERTY TAXPAYER'S BILL OF RIGHTS

Martin James E

Martin Katherin 1675 Huth

Grand Island, NY 14072

The Total Assessed Value of this property is:

The Uniform Percentage of Value used to establish assessments in your municipality was:

The assessor estimates the Full Market Value of this property as of July 1, 2015 was:

If you feel your assessment is too high, you have the right to seek a reduction in the future. For further information, please talk to your assessor or go to www.cattco.org/real\_property. Please note that the period for filing complaints

on the above assessment has passed.

For more information, call your assessor at 716/307-3959

Value Tax Purpose Full Value Estimate Value Exemption Exemption Tax Purpose Full Value Estimate

PROPERTY TAXES <u>Taxing Purpose</u>	Total Tax Levy	% Change From <u>Prior Year</u>	Taxable Assessed Value or Units	Rates per \$1000 or per Unit	Tax Amount
County Tax - 2017	54,596,538	2.2	93,100.00	12.855235	1,196.82
Town Tax - 2017	609,801	10.4	93,100.00	5.099040	474.72
L.v. Fire Protection TOTAL	21,500	0.0	93,100.00	.696210	64.82
If 65 or over, and this is your prima	ry residence, you may be				
eligible for a Sr. Citizen exemption.	You must apply by 3/1.				

Property description(s): 61 04 07

Penalty/Interest	<u>Amount</u>	Total Due
0.00	1,736.36	1,736.36
17.36	1,736.36	1,753.72
34.73	1,736.36	1,771.09
	<b>0.00</b> 17.36	0.00         1,736.36           17.36         1,736.36

TOTAL TAXES DUE

\$1,736.36

000581

Apply For Third Party Notification By: 11/01/2017

### CHECK BOX [ ] AND RETURN ENTIRE BILL FOR RECEIPT

2017 TOWN & COUNTY TAXES RECEIVER'S STUB Mansfield Town of: Pay By: 01/31/2017 0.00 School: Catt-LV Central Property Address: 8578 Krager Hill Rd

1.736.36 1.736.36 02/28/2017 17.36 1,736.36 1,753.72 03/31/2017 34.73 1,736.36 1,771.09

TOTAL TAXES DUE \$1,736.36

046000 45.003-1-4.3

Bill No.

**Bank Code** 

Martin James E Martin Katherin 1675 Huth Grand Island, NY 14072



\* For Fiscal Year 01/01/2017 to 12/31/2017

\* Warrant Date 01/01/2017

Bill No. Sequence No.

000582 529

Page No.

1 of 1

### MAKE CHECKS PAYABLE TO:

Betty Jane Horning, Collector Town of Mansfield 7691 Toad Hollow Rd Little Valley, NY 14755 716-938-9360 716-257-9288

#### TO PAY IN PERSON

Monday 9:30AM-3:30PM Thursday 5PM-8PM Saturday 9AM-1PM At Mansfield Town Hall 7691 Toad Hollow Rd

Martin Kenneth 1129 Indian Rd

Mississaugua, Ont, Canada

L5H 1R8

### SWIS S/B/L ADDRESS & LEGAL DESCRIPTION & CK DIGIT

46.001-1-8.1 046000 Address: Kent Rd Town of: Mansfield Ellicottville Cent School:

NYS Tax & Finance School District Code:

32,300

100.00

32,300

323 - Vacant rural Roll Sect. 1

31.60

Account No. 0286

**Bank Code** 

Parcel Acreage:

**Estimated State Aid:** 

CNTY 21,300,484

TOWN 143,891

PROPERTY TAXPAYER'S BILL OF RIGHTS

The Total Assessed Value of this property is:

The Uniform Percentage of Value used to establish assessments in your municipality was: The assessor estimates the Full Market Value of this property as of July 1, 2015 was:

If you feel your assessment is too high, you have the right to seek a reduction in the future. For further information, please talk to your assessor or go to www.cattco.org/real\_property. Please note that the period for filing complaints on the above assessment has passed.

For more information, call your assessor at 716/307-3959

Value Tax Purpose Full Value Estimate Value Exemption Exemption Tax Purpose Full Value Estimate

PROPERTY TAXES Taxing Purpose	<u>S</u>	Total Tax Levy	% Change From <u>Prior Year</u>	<b>Taxable Assessed Value or Units</b>	Rates per \$1000 or per Unit	Tax Amount
County Tax - 2017		54,596,538	2.2	32,300.00	12.855235	415.22
Town Tax - 2017		609,801	10.4	32,300.00	5.099040	164.70
Fire	TOTAL	55,000	1.0	32,300.00	1.249200	40.35
If 65 or over, and this	s is your prima	ry residence, you may be				
eligible for a Sr. Citiz	en exemption	You must apply by 3/1.				

Property description(s): 13 04 07

PENALTY SCHEDULE	Penalty/Interest	<b>Amount</b>	Total Due
Due By: 01/31/2017	0.00	620.27	620.27
02/28/2017	6.20	620.27	626.47
03/31/2017	12.41	620.27	632.68

TOTAL TAXES DUE

\$620.27

Apply For Third Party Notification By: 11/01/2017

### CHECK BOX [ ] AND RETURN ENTIRE BILL FOR RECEIPT

Bill No. 000582 2017 TOWN & COUNTY TAXES 046000 46.001-1-8.1 RECEIVER'S STUB Mansfield Town of: Pay By: 01/31/2017 **Bank Code** 0.00 620.27 620.27 School: Ellicottville Cent 02/28/2017 6.20 620.27 626.47 Property Address: Kent Rd TOTAL TAXES DUE 03/31/2017 12.41 620.27 632.68 \$620.27

Martin Kenneth 1129 Indian Rd Mississaugua, Ont, Canada L5H 1R8



\* For Fiscal Year 01/01/2017 to 12/31/2017

MAKE CHECKS PAYABLE TO:

\* Warrant Date 01/01/2017

Bill No. Sequence No. Page No.

000583

Roll Sect. 1

530 1 of 1

TO PAY IN PERSON

Betty Jane Horning, Collector Town of Mansfield 7691 Toad Hollow Rd Little Valley, NY 14755

716-938-9360 716-257-9288

Monday 9:30AM-3:30PM Thursday 5PM-8PM Saturday 9AM-1PM At Mansfield Town Hall 7691 Toad Hollow Rd

Ellicottville Cent School: NYS Tax & Finance School District Code:

46.001-1-9.4

Mansfield

7251 Kent Rd

SWIS S/B/L ADDRESS & LEGAL DESCRIPTION & CK DIGIT

Parcel Acreage: 2.90 Account No.

266,000

100.00

266,000

210 - 1 Family Res

**Bank Code** 

046000

Address:

Town of:

**Estimated State Aid:** 

CNTY 21,300,484

TOWN 143,891

PROPERTY TAXPAYER'S BILL OF RIGHTS The Total Assessed Value of this property is:

L5H 1R8

Martin Kenneth W

Mississauga, Ont, Canada

1129 Indian Rd

The Uniform Percentage of Value used to establish assessments in your municipality was: The assessor estimates the Full Market Value of this property as of July 1, 2015 was:

If you feel your assessment is too high, you have the right to seek a reduction in the future. For further information, please talk to your assessor or go to www.cattco.org/real\_property. Please note that the period for filing complaints on the above assessment has passed.

Value Tax Purpose Full Value Estimate Value Exemption Exemption Tax Purpose Full Value Estimate

PROPERTY TAXE	<u>S</u>		% Change From	Taxable Assessed Value or Units	Rates per \$1000	
Taxing Purpose		Total Tax Levy	Prior Year	Tunusci i zisesseu Vuitue or einius	or per Unit	Tax Amount
County Tax - 2017		54,596,538	2.2	266,000.00	12.855235	3,419.49
Town Tax - 2017		609,801	10.4	266,000.00	5.099040	1,356.34
Fire	TOTAL	55,000	1.0	266,000.00	1.249200	332.29
If 65 or over, and this is your primary residence, you may be						
eligible for a Sr. Citizen exemption. You must apply by 3/1.						
For more information, call your assessor at 716/307-3959						

Property description(s): 13 04 07

PENALTY SCHEDULE	Penaity/Interest	<u>Amount</u>	Total Due
Due By: 01/31/2017	0.00	5,108.12	5,108.12
02/28/2017	51.08	5,108.12	5,159.20
03/31/2017	102.16	5,108.12	5,210.28

TOTAL TAXES DUE

\$5,108.12

Apply For Third Party Notification By: 11/01/2017

### CHECK BOX [ ] AND RETURN ENTIRE BILL FOR RECEIPT

Bill No. 000583 2017 TOWN & COUNTY TAXES 046000 46.001-1-9.4 RECEIVER'S STUB Mansfield Town of: Pay By: 01/31/2017 **Bank Code** 0.00 5.108.12 5.108.12 School: Ellicottville Cent 02/28/2017 51.08 5,108.12 5,159.20 Property Address: 7251 Kent Rd TOTAL TAXES DUE 03/31/2017 102.16 5,108.12 5,210.28 \$5,108.12

Martin Kenneth W 1129 Indian Rd Mississauga, Ont, Canada L5H 1R8



\* For Fiscal Year 01/01/2017 to 12/31/2017

\* Warrant Date 01/01/2017

Bill No. Sequence No.

000584 531

Page No. 531 Page No. 1 of 1

## MAKE CHECKS PAYABLE TO:

Betty Jane Horning, Collector Town of Mansfield 7691 Toad Hollow Rd Little Valley, NY 14755 716-938-9360 716-257-9288

#### TO PAY IN PERSON

Monday 9:30AM-3:30PM Thursday 5PM-8PM Saturday 9AM-1PM At Mansfield Town Hall 7691 Toad Hollow Rd

Martin Robert G Martin Leeann 2710 Del Prado Blvd #2-274 Cape Coral, FL 33904

### SWIS S/B/L ADDRESS & LEGAL DESCRIPTION & CK DIGIT

04600045.003-1-14Address:6834 Sodum RdTown of:MansfieldSchool:Catt-LV Central

NYS Tax & Finance School District Code:

75,000

100.00

75,000

210 - 1 Family Res Roll Sect. 1
Parcel Acreage: 1.82

Parcel Acreage: Account No. 0380

**Bank Code** 

**Estimated State Aid:** 

CNTY 21,300,484

TOWN 143,891

PROPERTY TAXPAYER'S BILL OF RIGHTS

The Total Assessed Value of this property is:

For more information, call your assessor at 716/307-3959

The **Uniform Percentage of Value** used to establish assessments in your municipality was:

The assessor estimates the **Full Market Value** of this property **as of July 1, 2015 was:** 

If you feel your assessment is too high, you have the right to seek a reduction in the future. For further information, please talk to your assessor or go to www.cattco.org/real\_property. Please note that the period for filing complaints on the above assessment has passed.

Exemption Value Tax Purpose Full Value Estimate Exemption Value Tax Purpose Full Value Estimate

PROPERTY TAXES			% Change From	Taxable Assessed Value or Units	Rates per \$1000	
Taxing Purpose		Total Tax Levy	Prior Year		or per Unit	Tax Amount
County Tax - 2017		54,596,538	2.2	75,000.00	12.855235	964.14
Town Tax - 2017		609,801	10.4	75,000.00	5.099040	382.43
L.v. Fire Protection	TOTAL	21,500	0.0	75,000.00	.696210	52.22
If 65 or over, and this is your primary residence, you may be						
eligible for a Sr. Citize	en exemption.	You must apply by 3/1.				

Property description(s): 52 04 07

Penalty/Interest	Amount	Total Due
0.00	1,398.79	1,398.79
13.99	1,398.79	1,412.78
27.98	1,398.79	1,426.77
	<b>0.00</b> 13.99	13.99 1,398.79

TOTAL TAXES DUE

\$1,398.79

Apply For Third Party Notification By: 11/01/2017

Taxes paid by \_\_\_\_\_CA CH

### CHECK BOX [ ] AND RETURN ENTIRE BILL FOR RECEIPT

Bill No. 000584 2017 TOWN & COUNTY TAXES 046000 RECEIVER'S STUB 45.003-1-14 Mansfield Town of: Pay By: 01/31/2017 **Bank Code** 0.00 1.398.79 1.398.79 School: Catt-LV Central 02/28/2017 13.99 1,398.79 1,412.78 Property Address: 6834 Sodum Rd TOTAL TAXES DUE 03/31/2017 27.98 1,398.79 1,426.77 \$1,398.79

Martin Robert G Martin Leeann 2710 Del Prado Blvd #2-274 Cape Coral, FL 33904



\* For Fiscal Year 01/01/2017 to 12/31/2017

\* Warrant Date 01/01/2017

Bill No. Sequence No.

000585 532

1 of 1

Page No.

#### MAKE CHECKS PAYABLE TO:

Betty Jane Horning, Collector Town of Mansfield 7691 Toad Hollow Rd Little Valley, NY 14755 716-938-9360 716-257-9288

### TO PAY IN PERSON

Monday 9:30AM-3:30PM Thursday 5PM-8PM Saturday 9AM-1PM At Mansfield Town Hall 7691 Toad Hollow Rd

# SWIS S/B/L ADDRESS & LEGAL DESCRIPTION & CK DIGIT

37.003-1-26 046000

Address: 7791 Town Line Rd

Town of: Mansfield Ellicottville Cent School:

NYS Tax & Finance School District Code:

60,600

260 - Seasonal res Roll Sect. 1

Parcel Acreage:

Account No. 0299

**Bank Code** 

CNTY 21,300,484 **Estimated State Aid:** 

2.46

TOWN 143,891

PROPERTY TAXPAYER'S BILL OF RIGHTS

Massey Mark C

Kenmore, NY 14217

Massey Kirk 153 Washington Ave

The Total Assessed Value of this property is:

The Uniform Percentage of Value used to establish assessments in your municipality was: 100.00 The assessor estimates the Full Market Value of this property as of July 1, 2015 was: 60,600

If you feel your assessment is too high, you have the right to seek a reduction in the future. For further information, please talk to your assessor or go to www.cattco.org/real\_property. Please note that the period for filing complaints

on the above assessment has passed.

Value Tax Purpose Full Value Estimate Value Exemption Exemption Tax Purpose Full Value Estimate

PROPERTY TAXES Taxing Purpose	<u>S</u>	<u>Total Tax Levy</u>	% Change From <u>Prior Year</u>	Taxable Assessed Value or Units	Rates per \$1000 or per Unit	Tax Amount
County Tax - 2017		54,596,538	2.2	60,600.00	12.855235	779.03
Town Tax - 2017		609,801	10.4	60,600.00	5.099040	309.00
Fire	TOTAL	55,000	1.0	60,600.00	1.249200	75.70
If 65 or over, and this is your primary residence, you may be						

eligible for a Sr. Citizen exemption. You must apply by 3/1. For more information, call your assessor at 716/307-3959

Property description(s): 08 04 07

PENALTY SCHEDULE	Penalty/Interest	<b>Amount</b>	Total Due	TOTAL TAVECDIE
Due By: 01/31/2017	0.00	1,163.73	1,163.73	TOTAL TAXES DUE
02/28/2017	11.64	1,163.73	1,175.37	
03/31/2017	23.27	1,163.73	1,187.00	

\$1,163.73

Apply For Third Party Notification By: 11/01/2017

### CHECK BOX [ ] AND RETURN ENTIRE BILL FOR RECEIPT

Bill No. 000585 2017 TOWN & COUNTY TAXES 046000 RECEIVER'S STUB 37.003-1-26 Mansfield Town of: Pay By: 01/31/2017 **Bank Code** 0.00 1.163.73 1.163.73 School: Ellicottville Cent 02/28/2017 11.64 1,163.73 1,175.37 Property Address: 7791 Town Line Rd TOTAL TAXES DUE 03/31/2017 1,163.73 1,187.00 23.27 \$1,163.73

Massey Mark C Massey Kirk 153 Washington Ave Kenmore, NY 14217



\* For Fiscal Year 01/01/2017 to 12/31/2017

Bill No. Sequence No.

000586 533

Page No.

1 of 1

MAKE CHECKS PAYABLE TO:

\* Warrant Date 01/01/2017

Betty Jane Horning, Collector Town of Mansfield 7691 Toad Hollow Rd Little Valley, NY 14755 716-938-9360 716-257-9288

#### TO PAY IN PERSON

Monday 9:30AM-3:30PM Thursday 5PM-8PM Saturday 9AM-1PM At Mansfield Town Hall 7691 Toad Hollow Rd

Catt-LV Central School: NYS Tax & Finance School District Code:

7657 Wilson Rd

36.003-2-12

Mansfield

260 - Seasonal res Roll Sect. 1 Parcel Acreage: 15.35

38,500

100.00

38,500

SWIS S/B/L ADDRESS & LEGAL DESCRIPTION & CK DIGIT

Account No. 0021

**Bank Code** 

046000

Address:

Town of:

**Estimated State Aid:** 

CNTY 21,300,484

TOWN 143,891

PROPERTY TAXPAYER'S BILL OF RIGHTS

Mathies Michelle

Rockwood, Ont, Canada

Mathies Jeremy

8452 Harris St

The Total Assessed Value of this property is:

For more information, call your assessor at 716/307-3959

N0B 2K0

The Uniform Percentage of Value used to establish assessments in your municipality was: The assessor estimates the Full Market Value of this property as of July 1, 2015 was:

If you feel your assessment is too high, you have the right to seek a reduction in the future. For further information, please talk to your assessor or go to www.cattco.org/real\_property. Please note that the period for filing complaints on the above assessment has passed.

Value Tax Purpose Full Value Estimate Value Exemption Exemption Tax Purpose Full Value Estimate

PROPERTY TA Taxing Purpose		Total Tax Levy	% Change From <u>Prior Year</u>	Taxable Assessed Value or Units	Rates per \$1000 or per Unit	Tax Amount
County Tax - 201	.7	54,596,538	2.2	38,500.00	12.855235	494.93
Town Tax - 2017		609,801	10.4	38,500.00	5.099040	196.31
Fire	TOTAL	55,000	1.0	38,500.00	1.249200	48.09
If 65 or over, and	this is your prima	ry residence, you may be				
eligible for a Sr. (	Citizen exemption	You must apply by 3/1.				

Property description(s): 63 04 07

Penalty/Interest	<u>Amount</u>	Total Due
0.00	739.33	739.33
7.39	739.33	746.72
14.79	739.33	754.12
	<b>0.00</b> 7.39	0.00     739.33       7.39     739.33

TOTAL TAXES DUE

\$739.33

Apply For Third Party Notification By: 11/01/2017

### CHECK BOX [ ] AND RETURN ENTIRE BILL FOR RECEIPT

Bill No. 000586 2017 TOWN & COUNTY TAXES 046000 RECEIVER'S STUB 36.003-2-12 Mansfield Town of: 739,33 Bank Code Pay By: 01/31/2017 0.00 739.33 School: Catt-LV Central 02/28/2017 7.39 739.33 746.72 Property Address: 7657 Wilson Rd TOTAL TAXES DUE 03/31/2017 14.79 739.33 754.12 \$739.33

Mathies Michelle Mathies Jeremy 8452 Harris St Rockwood, Ont, Canada N0B 2K0



\* For Fiscal Year 01/01/2017 to 12/31/2017

\* Warrant Date 01/01/2017

Bill No. Sequence No.

000587

Page No.

534 1 of 1

#### MAKE CHECKS PAYABLE TO: TO PAY I

Betty Jane Horning, Collector Town of Mansfield 7691 Toad Hollow Rd Little Valley, NY 14755 716-938-9360 716-257-9288

#### TO PAY IN PERSON

Monday 9:30AM-3:30PM Thursday 5PM-8PM Saturday 9AM-1PM At Mansfield Town Hall 7691 Toad Hollow Rd

Matia David T M 2274 Demington Dr

Cleveland Heights, OH 44106

### SWIS S/B/L ADDRESS & LEGAL DESCRIPTION & CK DIGIT

046000 55.001-1-12.4

Address: 7427 Dublin Hollow Rd

**Town of:** Mansfield **School:** Ellicottville Cent

**NYS Tax & Finance School District Code:** 

210 - 1 Family Res Roll Sect. 1

2.29

Parcel Acreage:

Account No. 0790

**Bank Code** 

**Estimated State Aid:** CNTY 21,300,484

125,000

100.00

125,000

TOWN 143,891

PROPERTY TAXPAYER'S BILL OF RIGHTS

The Total Assessed Value of this property is:

The **Uniform Percentage of Value** used to establish assessments in your municipality was: The assessor estimates the **Full Market Value** of this property **as of July 1, 2015 was:** 

If you feel your assessment is too high, you have the right to seek a reduction in the future. For further information, please talk to your assessor or go to www.cattco.org/real\_property. Please note that the period for filing complaints

on the above assessment has passed.

For more information, call your assessor at 716/307-3959

**Exemption** Value Tax Purpose Full Value Estimate **Exemption** Value Tax Purpose Full Value Estimate

PROPERTY TAXES		% Change From	Taxable Assessed Value or Units	Rates per \$1000		
Taxing Purpose	Total Tax Levy	Prior Year		or per Unit	Tax Amount	
County Tax - 2017	54,596,538	2.2	125,000.00	12.855235	1,606.90	
Town Tax - 2017	609,801	10.4	125,000.00	5.099040	637.38	
L.v. Fire Protection TOTAL	21,500	0.0	125,000.00	.696210	87.03	
If 65 or over, and this is your primary residence, you may be						
eligible for a Sr. Citizen exemption. You must apply by 3/1.						

Property description(s): 09 04 07

PENALTY SCHEDULE	Penalty/Interest	<b>Amount</b>	Total Due	
Due By: 01/31/2017	0.00	2,331.31	2,331.31	
02/28/2017	23.31	2,331.31	2,354.62	
03/31/2017	46.63	2.331.31	2,377.94	

TOTAL TAXES DUE

\$2,331.31

Apply For Third Party Notification By: 11/01/2017

Taxes paid by \_\_\_\_\_CA CI

### CHECK BOX [ ] AND RETURN ENTIRE BILL FOR RECEIPT

Bill No. 000587 2017 TOWN & COUNTY TAXES 046000 55.001-1-12.4 RECEIVER'S STUB Mansfield Town of: Pay By: 01/31/2017 **Bank Code** 0.00 2.331.31 2,331,31 School: Ellicottville Cent 02/28/2017 23.31 2,331.31 2,354.62 Property Address: 7427 Dublin Hollow Rd TOTAL TAXES DUE 03/31/2017 46.63 2,331.31 2,377.94 \$2,331.31

Matia David T M 2274 Demington Dr Cleveland Heights, OH 44106



\* For Fiscal Year 01/01/2017 to 12/31/2017

\* Warrant Date 01/01/2017

Bill No. Sequence No.

000588 535

Page No. 1 of 1

### MAKE CHECKS PAYABLE TO:

Betty Jane Horning, Collector Town of Mansfield 7691 Toad Hollow Rd Little Valley, NY 14755 716-938-9360 716-257-9288

#### TO PAY IN PERSON

Monday 9:30AM-3:30PM Thursday 5PM-8PM Saturday 9AM-1PM At Mansfield Town Hall 7691 Toad Hollow Rd

# SWIS S/B/L ADDRESS & LEGAL DESCRIPTION & CK DIGIT

55.001-2-29.12 046000 Address: 7171 Bibbs Rd Town of: Mansfield Ellicottville Cent School:

NYS Tax & Finance School District Code:

196,500

210 - 1 Family Res Roll Sect. 1

Parcel Acreage: 1.30

Account No.

**Bank Code** 

**Estimated State Aid:** 

CNTY 21,300,484

TOWN 143,891

PROPERTY TAXPAYER'S BILL OF RIGHTS

Matthews Pamela N

7171 Bibbs Rd Ellicottville, NY 14731

The Total Assessed Value of this property is:

For more information, call your assessor at 716/307-3959

The Uniform Percentage of Value used to establish assessments in your municipality was:

100.00 The assessor estimates the Full Market Value of this property as of July 1, 2015 was: 196,500

If you feel your assessment is too high, you have the right to seek a reduction in the future. For further information, please talk to your assessor or go to www.cattco.org/real\_property. Please note that the period for filing complaints on the above assessment has passed.

Value Tax Purpose Full Value Estimate Value Exemption Exemption Tax Purpose Full Value Estimate

PROPERTY TAXES <u>Taxing Purpose</u>	Total Tax Levy	% Change From <u>Prior Year</u>	Taxable Assessed Value or Units	Rates per \$1000 or per Unit	Tax Amount		
County Tax - 2017	54,596,538	2.2	196,500.00	12.855235	2,526.05		
Town Tax - 2017	609,801	10.4	196,500.00	5.099040	1,001.96		
Evil Fire Protection TOTAL	24,291	0.0	196,500.00	.525293	103.22		
If 65 or over, and this is your primary residence, you may be							
eligible for a Sr. Citizen exemption. You must apply by 3/1.							

Property description(s): 02 04 07

Penalty/Interest	Amount	Total Due
0.00	3,631.23	3,631.23
36.31	3,631.23	3,667.54
72.62	3,631.23	3,703.85
	<b>0.00</b> 36.31	0.00     3,631.23       36.31     3,631.23

TOTAL TAXES DUE

\$3,631.23

000588

Apply For Third Party Notification By: 11/01/2017

### CHECK BOX [ ] AND RETURN ENTIRE BILL FOR RECEIPT

Bill No. 2017 TOWN & COUNTY TAXES 046000 55.001-2-29.12 RECEIVER'S STUB Mansfield Town of: Pay By: 01/31/2017 **Bank Code** 0.00 3.631.23 3,631.23 School: Ellicottville Cent 02/28/2017 36.31 3,631.23 3,667.54 Property Address: 7171 Bibbs Rd TOTAL TAXES DUE 03/31/2017 72.62 3,631.23 3,703.85 \$3,631.23

Matthews Pamela N 7171 Bibbs Rd Ellicottville, NY 14731



\* For Fiscal Year 01/01/2017 to 12/31/2017

\* Warrant Date 01/01/2017

Bill No. Sequence No.

000589

Page No.

536 1 of 1

### MAKE CHECKS PAYABLE TO:

Betty Jane Horning, Collector Town of Mansfield 7691 Toad Hollow Rd Little Valley, NY 14755 716-938-9360 716-257-9288

#### TO PAY IN PERSON

Monday 9:30AM-3:30PM Thursday 5PM-8PM Saturday 9AM-1PM At Mansfield Town Hall 7691 Toad Hollow Rd

Matthews Sarah 332 Bay St

S Hamilton Prov Ont, Canada

L8P 3J8

### SWIS S/B/L ADDRESS & LEGAL DESCRIPTION & CK DIGIT

55.001-1-16.13 046000

Address: 10 Dublin Meadows Rd

Town of: Mansfield Ellicottville Cent School:

NYS Tax & Finance School District Code:

210 - 1 Family Res Roll Sect. 1

1.35

Parcel Acreage:

Account No.

**Bank Code** 

CNTY 21,300,484 **Estimated State Aid:** 

245,000

100.00

245,000

TOWN 143,891

PROPERTY TAXPAYER'S BILL OF RIGHTS The Total Assessed Value of this property is:

The Uniform Percentage of Value used to establish assessments in your municipality was: The assessor estimates the Full Market Value of this property as of July 1, 2015 was:

If you feel your assessment is too high, you have the right to seek a reduction in the future. For further information, please talk to your assessor or go to www.cattco.org/real\_property. Please note that the period for filing complaints

on the above assessment has passed.

For more information, call your assessor at 716/307-3959

Value Tax Purpose Full Value Estimate Value Exemption Exemption Tax Purpose Full Value Estimate

PROPERTY TAXES <u>Taxing Purpose</u>		Total Tax Levy	% Change From <u>Prior Year</u>	Taxable Assessed Value or Units	Rates per \$1000 or per Unit	Tax Amount	
County Tax - 2017		54,596,538	2.2	245,000.00	12.855235	3,149.53	
Town Tax - 2017		609,801	10.4	245,000.00	5.099040	1,249.26	
L.v. Fire Protection	TOTAL	21,500	0.0	245,000.00	.696210	170.57	
If 65 or over, and this is your primary residence, you may be							
eligible for a Sr. Citizen exemption. You must apply by 3/1.							

Property description(s): 17 04 07

Penalty/Interest	<u>Amount</u>	Total Due
0.00	4,569.36	4,569.36
45.69	4,569.36	4,615.05
91.39	4,569.36	4,660.75
	<b>0.00</b> 45.69	<b>0.00 4,569.36</b> 45.69 4,569.36

TOTAL TAXES DUE

\$4,569.36

000589

Apply For Third Party Notification By: 11/01/2017

### CHECK BOX [ ] AND RETURN ENTIRE BILL FOR RECEIPT

2017 TOWN & COUNTY TAXES RECEIVER'S STUB Mansfield Town of: Pay By: 01/31/2017 0.00 School: Ellicottville Cent Property Address: 10 Dublin Meadows Rd

4.569.36 4,569.36 02/28/2017 45.69 4,569.36 4,615.05 03/31/2017 91.39 4,569.36 4,660.75


TOTAL TAXES DUE \$4,569.36

046000 55.001-1-16.13

Bill No.

**Bank Code** 

Matthews Sarah 332 Bay St S Hamilton Prov Ont, Canada L8P 3J8



\* For Fiscal Year 01/01/2017 to 12/31/2017

\* Warrant Date 01/01/2017

Bill No. Sequence No.

000590 537

Page No. 1 of 1

### MAKE CHECKS PAYABLE TO:

Betty Jane Horning, Collector Town of Mansfield 7691 Toad Hollow Rd Little Valley, NY 14755 716-938-9360 716-257-9288

#### TO PAY IN PERSON

Monday 9:30AM-3:30PM Thursday 5PM-8PM Saturday 9AM-1PM At Mansfield Town Hall 7691 Toad Hollow Rd

### SWIS S/B/L ADDRESS & LEGAL DESCRIPTION & CK DIGIT

45.004-1-9 046000

Address: 8004 Meacham Hill Rd

Town of: Mansfield Ellicottville Cent School:

NYS Tax & Finance School District Code:

373,000

240 - Rural res Roll Sect. 1 219.45

Parcel Acreage: Account No. 0303

**Estimated State Aid:** 

**Bank Code** 

CNTY 21,300,484

TOWN 143,891

### PROPERTY TAXPAYER'S BILL OF RIGHTS

Mayer Farm, LLC

East Aurora, NY 14052

1644 Mill Rd

The Total Assessed Value of this property is:

The Uniform Percentage of Value used to establish assessments in your municipality was:

100.00 The assessor estimates the Full Market Value of this property as of July 1, 2015 was: 373,000

If you feel your assessment is too high, you have the right to seek a reduction in the future. For further information, please talk to your assessor or go to www.cattco.org/real\_property. Please note that the period for filing complaints on the above assessment has passed.

Exemption	<u>Value</u> <u>Tax Purpose</u> <u>F</u>	Full Value Estimate	<b>Exemption</b>	Value	Tax Purpose	Full Value Estimate
Ag Dist	18,827 CO/TOWN/SCH	18,827				

PROPERTY TAXES			% Change From	Taxable Assessed Value or Units	Rates per \$1000		
<u>Taxing Purpose</u> <u>Total Tax I</u>		Total Tax Levy	Prior Year		<u>or per Unit</u>	Tax Amount	
County Tax - 2017		54,596,538	2.2	354,173.00	12.855235	4,552.98	
Town Tax - 2017		609,801	10.4	354,173.00	5.099040	1,805.94	
Fire	TOTAL	55,000	1.0	373,000.00	1.249200	465.95	
If 65 or over, and this is your primary residence, you may be							
eligible for a Sr. Citizen exemption. You must apply by 3/1.							

MAY BE SUBJECT TO PAYMENT UNDER AG DIST LAW UNTIL 2020

For more information, call your assessor at 716/307-3959

Property description(s): 36 04 07

Penalty/Interest	<u>Amount</u>	Total Due
0.00	6,824.87	6,824.87
68.25	6,824.87	6,893.12
136.50	6,824.87	6,961.37
	<b>0.00</b> 68.25	0.00     6,824.87       68.25     6,824.87

TOTAL TAXES DUE

\$6,824.87

000590

45.004-1-9

Bill No.

046000

Apply For Third Party Notification By: 11/01/2017

### CHECK BOX [ ] AND RETURN ENTIRE BILL FOR RECEIPT

2017 TOWN & COUNTY TAXES RECEIVER'S STUB Mansfield Town of: Pay By: 01/31/2017 0.00 6.824.87 6.824.87 School: Ellicottville Cent Property Address: 8004 Meacham Hill Rd

**Bank Code** 02/28/2017 68.25 6,824.87 6,893.12 TOTAL TAXES DUE 136.50 6,824.87 6,961.37 03/31/2017 \$6,824.87

Mayer Farm, LLC 1644 Mill Rd East Aurora, NY 14052



\* For Fiscal Year 01/01/2017 to 12/31/2017

\* Warrant Date 01/01/2017

Bill No. Sequence No.

000591

Page No.

538 1 of 1

### MAKE CHECKS PAYABLE TO:

Betty Jane Horning, Collector Town of Mansfield 7691 Toad Hollow Rd Little Valley, NY 14755 716-938-9360 716-257-9288

Ag Dist

#### TO PAY IN PERSON

Monday 9:30AM-3:30PM Thursday 5PM-8PM Saturday 9AM-1PM At Mansfield Town Hall 7691 Toad Hollow Rd

### SWIS S/B/L ADDRESS & LEGAL DESCRIPTION & CK DIGIT

45.004-1-13.3 046000 Address: 7797 Watson Rd Town of: Mansfield Ellicottville Cent School:

NYS Tax & Finance School District Code:

51.300

100.00

323 - Vacant rural Roll Sect. 1

Parcel Acreage: 120.24

Account No. 1082

**Estimated State Aid:** 

**Bank Code** 

CNTY 21,300,484

TOWN 143,891

# PROPERTY TAXPAYER'S BILL OF RIGHTS

Mayer Farm, LLC

East Aurora, NY 14052

1644 Mill Rd

The Total Assessed Value of this property is:

The Uniform Percentage of Value used to establish assessments in your municipality was: The assessor estimates the Full Market Value of this property as of July 1, 2015 was:

CO/TOWN/SCH

51.300 If you feel your assessment is too high, you have the right to seek a reduction in the future. For further information, please talk to your assessor or go to www.cattco.org/real\_property. Please note that the period for filing complaints

on the above assessment has passed. Value Tax Purpose Full Value Estimate Value Exemption Exemption Tax Purpose Full Value Estimate

PROPERTY TAX Taxing Purpose		Total Tax Levy	% Change From <u>Prior Year</u>	Taxable Assessed Value or Units	Rates per \$1000 or per Unit	Tax Amount	
County Tax - 201	7	54,596,538	2.2	51,300.00	12.855235	659.47	
Town Tax - 2017		609,801	10.4	51,300.00	5.099040	261.58	
Fire	TOTAL	55,000	1.0	51,300.00	1.249200	64.08	
If 65 or over, and this is your primary residence, you may be							
eligible for a Sr. Citizen exemption. You must apply by 3/1.							

MAY BE SUBJECT TO PAYMENT UNDER AG DIST LAW UNTIL 2020

For more information, call your assessor at 716/307-3959

Property description(s): 28 04 07

PENALTY SCHEL	OULE <u>Penaity/Interest</u>	<u>Amount</u>	Total Due
Due By: 01/31/2017	0.00	985.13	985.13
02/28/2017	9.85	985.13	994.98
03/31/2017	19.70	985.13	1,004.83

TOTAL TAXES DUE

\$985.13

Apply For Third Party Notification By: 11/01/2017

### CHECK BOX [ ] AND RETURN ENTIRE BILL FOR RECEIPT

Bill No. 000591 2017 TOWN & COUNTY TAXES 046000 45.004-1-13.3 RECEIVER'S STUB Mansfield Town of: Pay By: 01/31/2017 **Bank Code** 0.00 985.13 985.13 School: Ellicottville Cent 02/28/2017 9.85 985.13 994.98 Property Address: 7797 Watson Rd TOTAL TAXES DUE 03/31/2017 19.70 985.13 1,004.83 \$985.13

Mayer Farm, LLC 1644 Mill Rd East Aurora, NY 14052



\* For Fiscal Year 01/01/2017 to 12/31/2017

\* Warrant Date 01/01/2017

Bill No. Sequence No.

000592

Page No.

539 1 of 1

### MAKE CHECKS PAYABLE TO:

Betty Jane Horning, Collector Town of Mansfield 7691 Toad Hollow Rd Little Valley, NY 14755 716-938-9360 716-257-9288

#### TO PAY IN PERSON

Monday 9:30AM-3:30PM Thursday 5PM-8PM Saturday 9AM-1PM At Mansfield Town Hall 7691 Toad Hollow Rd

### SWIS S/B/L ADDRESS & LEGAL DESCRIPTION & CK DIGIT

046000 45.004-1-19.1 Address: California Hill Rd Town of: Mansfield Catt-LV Central School:

NYS Tax & Finance School District Code:

312 - Vac w/imprv Roll Sect. 1 299.20

Parcel Acreage: Account No.

**Bank Code** 

CNTY 21,300,484 **Estimated State Aid:** 125,500

100.00

125,500

TOWN 143,891

PROPERTY TAXPAYER'S BILL OF RIGHTS

The Total Assessed Value of this property is:

Mayer Farm, LLC

East Aurora, NY 14052

1644 Mill Rd

The Uniform Percentage of Value used to establish assessments in your municipality was: The assessor estimates the Full Market Value of this property as of July 1, 2015 was:

If you feel your assessment is too high, you have the right to seek a reduction in the future. For further information, please talk to your assessor or go to www.cattco.org/real\_property. Please note that the period for filing complaints on the above assessment has passed.

Value Tax Purpose Full Value Estimate Value Exemption Exemption Tax Purpose Full Value Estimate Ag Dist CO/TOWN/SCH

PROPERTY TATION TAXING Purpos		Total Tax Levy	% Change From <u>Prior Year</u>	Taxable Assessed Value or Units	Rates per \$1000 or per Unit	Tax Amount	
County Tax - 20	17	54,596,538	2.2	125,500.00	12.855235	1,613.33	
Town Tax - 2017	7	609,801	10.4	125,500.00	5.099040	639.93	
Fire	TOTAL	55,000	1.0	125,500.00	1.249200	156.77	
If 65 or over, and this is your primary residence, you may be							
eligible for a Sr	Citizen exemption	You must apply by 3/1					

MAY BE SUBJECT TO PAYMENT UNDER AG DIST LAW UNTIL 2020

For more information, call your assessor at 716/307-3959

Property description(s): 35 04 07

PENALTY SCHEDULE	Penalty/Interest	<b>Amount</b>	<b>Total Due</b>	TOTAL TAVES DIE
Due By: 01/31/2017	0.00	2,410.03	2,410.03	TOTAL TAXES DUE
02/28/2017	24.10	2,410.03	2,434.13	
03/31/2017	48.20	2,410.03	2,458.23	

\$2,410.03

Apply For Third Party Notification By: 11/01/2017

### CHECK BOX [ ] AND RETURN ENTIRE BILL FOR RECEIPT

		2	2017 TOWN &	COUNTY TA	XES		Bill No.	000592
Town of:	Mansfield		RECEIVER'	S STUB			046000	45.004-1-19.1
School:	Catt-LV Central	Pay By	01/31/2017	0.00	2,410.03	2,410.03	Bank Co	de
Property Address:	California Hill Rd		02/28/2017	24.10	2,410.03	2,434.13	TOTAL	TAXES DUE
			03/31/2017	48.20	2,410.03	2,458.23		\$2.410.03

Mayer Farm, LLC 1644 Mill Rd East Aurora, NY 14052



\* For Fiscal Year 01/01/2017 to 12/31/2017

\* Warrant Date 01/01/2017

Bill No. Sequence No.

000593 540

Page No.

1 of 1

### MAKE CHECKS PAYABLE TO:

Betty Jane Horning, Collector Town of Mansfield 7691 Toad Hollow Rd Little Valley, NY 14755 716-938-9360 716-257-9288

#### TO PAY IN PERSON

Monday 9:30AM-3:30PM Thursday 5PM-8PM Saturday 9AM-1PM At Mansfield Town Hall 7691 Toad Hollow Rd

### SWIS S/B/L ADDRESS & LEGAL DESCRIPTION & CK DIGIT

45.002-1-36 046000

Address: 7033 California Hill Rd

Town of: Mansfield Ellicottville Cent School:

NYS Tax & Finance School District Code:

168,100

100.00

168,100

240 - Rural res Roll Sect. 1

Parcel Acreage: 154.50

Account No. 0215

**Estimated State Aid:** 

**Bank Code** 

CNTY 21,300,484

TOWN 143,891

### PROPERTY TAXPAYER'S BILL OF RIGHTS

1644 Mill Rd

Mayer Farms, LLC

East Aurora, NY 14052

The Total Assessed Value of this property is:

The Uniform Percentage of Value used to establish assessments in your municipality was: The assessor estimates the Full Market Value of this property as of July 1, 2015 was:

If you feel your assessment is too high, you have the right to seek a reduction in the future. For further information, please talk to your assessor or go to www.cattco.org/real\_property. Please note that the period for filing complaints

on the above assessment has passed.

Exemption	Value	Tax Purpose	Full Value Estimate	Exemption	Value	Tax Purpose	Full Value Estimate
Exchiption	V arac	Tax Turpose	I dil Valde Estillate	Excliption	v aruc	Tax Turpose	Tull value Estillate

PROPERTY TAXE	E <u>S</u>		% Change From	Taxable Assessed Value or Units	Rates per \$1000	
Taxing Purpose		Total Tax Levy	Prior Year		or per Unit	Tax Amount
County Tax - 2017		54,596,538	2.2	168,100.00	12.855235	2,160.97
Town Tax - 2017		609,801	10.4	168,100.00	5.099040	857.15
Fire	TOTAL	55,000	1.0	168,100.00	1.249200	209.99
If 65 or over, and thi	is is your primar	y residence, you may be				
eligible for a Sr. Citi	zen exemption.	You must apply by 3/1.				
For more information, call your assessor at 716/307-3959						

Property description(s): 37 04 07

renaity/interest	Amount	<u> 10tai Due</u>
0.00	3,228.11	3,228.11
32.28	3,228.11	3,260.39
64.56	3,228.11	3,292.67
	<b>0.00</b> 32.28	0.00         3,228.11           32.28         3,228.11

TOTAL TAXES DUE

\$3,228.11

Apply For Third Party Notification By: 11/01/2017

### CHECK BOX [ ] AND RETURN ENTIRE BILL FOR RECEIPT

Bill No. 000593 2017 TOWN & COUNTY TAXES 046000 RECEIVER'S STUB 45.002-1-36 Mansfield Town of: Pay By: 01/31/2017 **Bank Code** 0.00 3.228.11 3.228.11 School: Ellicottville Cent 02/28/2017 32.28 3,228.11 3,260.39 Property Address: 7033 California Hill Rd TOTAL TAXES DUE 03/31/2017 64.56 3,292.67 3,228.11 \$3,228.11

Mayer Farms, LLC 1644 Mill Rd East Aurora, NY 14052



\* For Fiscal Year 01/01/2017 to 12/31/2017

\* Warrant Date 01/01/2017

Bill No. Sequence No.

000594 541

Page No. 1 of 1

### MAKE CHECKS PAYABLE TO:

Betty Jane Horning, Collector Town of Mansfield 7691 Toad Hollow Rd Little Valley, NY 14755 716-938-9360 716-257-9288

#### TO PAY IN PERSON

Monday 9:30AM-3:30PM Thursday 5PM-8PM Saturday 9AM-1PM At Mansfield Town Hall 7691 Toad Hollow Rd

### SWIS S/B/L ADDRESS & LEGAL DESCRIPTION & CK DIGIT

37.003-1-11 046000

Address: 7944 Bailey Hill Rd

Town of: Mansfield Ellicottville Cent School:

NYS Tax & Finance School District Code:

336,500

210 - 1 Family Res Roll Sect. 1

Parcel Acreage: Account No.

12.65

**Bank Code** 

**Estimated State Aid:** 

CNTY 21,300,484

TOWN 143,891

PROPERTY TAXPAYER'S BILL OF RIGHTS

Maver John A

Mayer Anna L Hiller Br

Buffalo, NY 14223

The Total Assessed Value of this property is:

For more information, call your assessor at 716/307-3959

PO Box 7

The Uniform Percentage of Value used to establish assessments in your municipality was:

100.00 The assessor estimates the Full Market Value of this property as of July 1, 2015 was: 336,500 If you feel your assessment is too high, you have the right to seek a reduction in the future. For further information,

please talk to your assessor or go to www.cattco.org/real\_property. Please note that the period for filing complaints on the above assessment has passed.

Value Tax Purpose Full Value Estimate Value Exemption Exemption Tax Purpose Full Value Estimate

PROPERTY TAXE	<u>S</u>		% Change From	Taxable Assessed Value or Units	Rates per \$1000	
Taxing Purpose		Total Tax Levy	Prior Year		or per Unit	Tax Amount
County Tax - 2017		54,596,538	2.2	336,500.00	12.855235	4,325.79
Town Tax - 2017		609,801	10.4	336,500.00	5.099040	1,715.83
Fire	TOTAL	55,000	1.0	336,500.00	1.249200	420.36
If 65 or over, and this is your primary residence, you may be						
eligible for a Sr. Citizen exemption. You must apply by 3/1.						

Property description(s): 16 04 07

PENALTY SCHEDULE	Penaity/Interest	<u>Amount</u>	Total Due
Due By: 01/31/2017	0.00	6,461.98	6,461.98
02/28/2017	64.62	6,461.98	6,526.60
03/31/2017	129.24	6,461.98	6,591.22

TOTAL TAXES DUE

\$6,461.98

Apply For Third Party Notification By: 11/01/2017

7944 Bailey Hill Rd

### CHECK BOX [ ] AND RETURN ENTIRE BILL FOR RECEIPT

2017 TOWN & COUNTY TAXES RECEIVER'S STUB Mansfield Town of: School: Ellicottville Cent

Pay By: 01/31/2017 0.00 6,461.98 02/28/2017 64.62

129.24

03/31/2017

6,461.98 6,461.98 6.461.98 6,526.60 6,591.22

Bill No. 000594 046000 37.003-1-11

**Bank Code** 

TOTAL TAXES DUE

\$6,461.98

Mayer John A Mayer Anna L Hiller Br PO Box 7 Buffalo, NY 14223

Property Address:



\* For Fiscal Year 01/01/2017 to 12/31/2017

\* Warrant Date 01/01/2017

Bill No. Sequence No.

000596

Page No.

542 1 of 1

# MAKE CHECKS PAYABLE TO:

Betty Jane Horning, Collector Town of Mansfield 7691 Toad Hollow Rd Little Valley, NY 14755 716-938-9360 716-257-9288

#### TO PAY IN PERSON

Monday 9:30AM-3:30PM Thursday 5PM-8PM Saturday 9AM-1PM At Mansfield Town Hall 7691 Toad Hollow Rd

SWIS S/B/L ADDRESS & LEGAL DESCRIPTION & CK DIGIT

45.018-1-38 046000 Address: 6649 W Hill Rd Town of: Mansfield Catt-LV Central School:

NYS Tax & Finance School District Code:

14.000

270 - Mfg housing Roll Sect. 1 2.16

Parcel Acreage: Account No.

**Estimated State Aid:** 

**Bank Code** 

CNTY 21,300,484

TOWN 143,891

# PROPERTY TAXPAYER'S BILL OF RIGHTS

L8P 1Y8

McAuley Alex

McAuley Audrey 33 Robinson St Apt 702

Hamilton, Ont, Canada

The Total Assessed Value of this property is:

14.000 The Uniform Percentage of Value used to establish assessments in your municipality was: 100.00

The assessor estimates the Full Market Value of this property as of July 1, 2015 was: If you feel your assessment is too high, you have the right to seek a reduction in the future. For further information, please talk to your assessor or go to www.cattco.org/real\_property. Please note that the period for filing complaints on the above assessment has passed.

Value Tax Purpose Full Value Estimate Value Exemption Exemption Tax Purpose Full Value Estimate

PROPERTY TAXES Taxing Purpose	Total Tax Levy	% Change From Prior Year	Taxable Assessed Value or Units	Rates per \$1000 or per Unit	Tax Amount	
Tuning Tul pose	Total Tax Ecty	THUI TELL		or per eme	<u> 1un mount</u>	
County Tax - 2017	54,596,538	2.2	14,000.00	12.855235	179.97	
Town Tax - 2017	609,801	10.4	14,000.00	5.099040	71.39	
L.v. Fire Protection TOTAL	21,500	0.0	14,000.00	.696210	9.75	
If 65 or over, and this is your primary residence, you may be						
eligible for a Sr. Citizen exemption. You must apply by 3/1.						

Property description(s): 59 04 07 Indian Village Sub Div

For more information, call your assessor at 716/307-3959

Penalty/Interest	Amount	<u> 1 otai Due</u>
0.00	261.11	261.11
2.61	261.11	263.72
5.22	261.11	266.33
	<b>0.00</b> 2.61	0.00         261.11           2.61         261.11

TOTAL TAXES DUE

\$261.11

Apply For Third Party Notification By: 11/01/2017

### CHECK BOX [ ] AND RETURN ENTIRE BILL FOR RECEIPT

Bill No. 000596 2017 TOWN & COUNTY TAXES 046000 RECEIVER'S STUB 45.018-1-38 Mansfield Town of: 261.11 Bank Code Pay By: 01/31/2017 0.00 261.11 School: Catt-LV Central 02/28/2017 2.61 261.11 263.72 Property Address: 6649 W Hill Rd TOTAL TAXES DUE 03/31/2017 261.11 266.33 5.22 \$261.11

McAuley Alex McAuley Audrey 33 Robinson St Apt 702 Hamilton, Ont, Canada L8P 1Y8



\* For Fiscal Year 01/01/2017 to 12/31/2017

\* Warrant Date 01/01/2017

Bill No. Sequence No.

000597 543

Page No. 1 of 1

# MAKE CHECKS PAYABLE TO:

Betty Jane Horning, Collector Town of Mansfield 7691 Toad Hollow Rd Little Valley, NY 14755 716-938-9360 716-257-9288

#### TO PAY IN PERSON

Monday 9:30AM-3:30PM Thursday 5PM-8PM Saturday 9AM-1PM At Mansfield Town Hall 7691 Toad Hollow Rd

SWIS S/B/L ADDRESS & LEGAL DESCRIPTION & CK DIGIT

46.003-1-8.10 046000 Address: Mountain Gate Dr

Town of: Mansfield Ellicottville Cent School:

NYS Tax & Finance School District Code:

314 - Rural vac<10 Roll Sect. 1 5.04

Parcel Acreage: Account No.

**Bank Code** 

CNTY 21,300,484 **Estimated State Aid:** 30,100

100.00

30,100

TOWN 143,891

PROPERTY TAXPAYER'S BILL OF RIGHTS The Total Assessed Value of this property is:

L3M5J9

Mccallum Ross

Mccallum Madeline 142 Dorchester Dr

Grimsby Ontario, Canada

The Uniform Percentage of Value used to establish assessments in your municipality was: The assessor estimates the Full Market Value of this property as of July 1, 2015 was:

If you feel your assessment is too high, you have the right to seek a reduction in the future. For further information, please talk to your assessor or go to www.cattco.org/real\_property. Please note that the period for filing complaints on the above assessment has passed.

Value Tax Purpose Full Value Estimate Value Exemption Exemption Tax Purpose Full Value Estimate

PROPERTY TAXES <u>Taxing Purpose</u>	Total Tax Levy	% Change From <u>Prior Year</u>	Taxable Assessed Value or Units	Rates per \$1000 or per Unit	Tax Amount	
County Tax - 2017	54,596,538	2.2	30,100.00	12.855235	386.94	
Town Tax - 2017	609,801	10.4	30,100.00	5.099040	153.48	
Evil Fire Protection TOTAL	24,291	0.0	30,100.00	.525293	15.81	
If 65 or over, and this is your primary residence, you may be eligible for a Sr. Citizen exemption. You must apply by 3/1.						
engione for a 51. Chizen exemptio	ii. Tou must apply by 3/1.					

Property description(s): 11/12 04 07 Lot 9 Mountain Gate Est

For more information, call your assessor at 716/307-3959

renaity/interest	Amount	Total Due
0.00	556.23	556.23
5.56	556.23	561.79
11.12	556.23	567.35
	<b>0.00</b> 5.56	0.00     556.23       5.56     556.23

TOTAL TAXES DUE

\$556.23

Apply For Third Party Notification By: 11/01/2017

### CHECK BOX [ ] AND RETURN ENTIRE BILL FOR RECEIPT

Bill No. 000597 2017 TOWN & COUNTY TAXES 046000 46.003-1-8.10 RECEIVER'S STUB Mansfield Town of: Pay By: 01/31/2017 **Bank Code** 0.00 556.23 556.23 School: Ellicottville Cent 02/28/2017 5.56 556.23 561.79 Property Address: TOTAL TAXES DUE Mountain Gate Dr 03/31/2017 11.12 556.23 567.35 \$556.23

Mccallum Ross Mccallum Madeline 142 Dorchester Dr Grimsby Ontario, Canada L3M5J9



\* For Fiscal Year 01/01/2017 to 12/31/2017

\* Warrant Date 01/01/2017

Bill No. Sequence No. Page No. 000598 544

544 1 of 1

# MAKE CHECKS PAYABLE TO:

Betty Jane Horning, Collector Town of Mansfield 7691 Toad Hollow Rd Little Valley, NY 14755 716-938-9360 716-257-9288

#### TO PAY IN PERSON

Monday 9:30AM-3:30PM Thursday 5PM-8PM Saturday 9AM-1PM At Mansfield Town Hall 7691 Toad Hollow Rd

McCourt Kevin A Mc Court Kenneth M 190 Tudor Blvd West Seneca, NY 14220

# SWIS S/B/L ADDRESS & LEGAL DESCRIPTION & CK DIGIT

046000 45.018-1-45

Address: 6721 Toad Hollow Rd

Town of: Mansfield School: Catt-LV Central

NYS Tax & Finance School District Code:

62,000

100.00

62,000

210 - 1 Family Res **Roll Sect.** 1 **Parcel Dimensions:** 400.00 X 0.00

Account No. 0488

**Bank Code** 

**Estimated State Aid:** 

CNTY 21,300,484

TOWN 143,891

PROPERTY TAXPAYER'S BILL OF RIGHTS

The Total Assessed Value of this property is:

The **Uniform Percentage of Value** used to establish assessments in your municipality was: The assessor estimates the **Full Market Value** of this property **as of July 1, 2015 was:** 

If you feel your assessment is too high, you have the right to seek a reduction in the future. For further information, please talk to your assessor or go to www.cattco.org/real\_property. Please note that the period for filing complaints on the charge agreement has pessed

on the above assessment has passed.

For more information, call your assessor at 716/307-3959

**Exemption** Value Tax Purpose Full Value Estimate **Exemption** Value Tax Purpose Full Value Estimate

PROPERTY TAXES  Taxing Purpose	Total Tax Levy	% Change From <u>Prior Year</u>	Taxable Assessed Value or Units	Rates per \$1000 or per Unit	Tax Amount	
County Tax - 2017	54,596,538	2.2	62,000.00	12.855235	797.02	
Town Tax - 2017	609,801	10.4	62,000.00	5.099040	316.14	
L.v. Fire Protection TC	OTAL 21,500	0.0	62,000.00	.696210	43.17	
If 65 or over, and this is your primary residence, you may be						
eligible for a Sr. Citizen ex	remption. You must apply by 3/1					

Property description(s): 59/60 04 07 Indian Village Sub Div L/p 871-245 PENALTY SCHEDULE Penalty/Interest Amount **Total Due** Due By: 01/31/2017 1.156.33 1.156.33 0.0002/28/2017 1,156.33 1,167.89 11.56 03/31/2017 23.13 1,156.33 1,179.46

TOTAL TAXES DUE

\$1,156.33

Apply For Third Party Notification By: 11/01/2017

Taxes paid by \_\_\_\_\_CA CH

### CHECK BOX [ ] AND RETURN ENTIRE BILL FOR RECEIPT

Bill No. 000598 2017 TOWN & COUNTY TAXES 046000 RECEIVER'S STUB 45.018-1-45 Mansfield Town of: Pay By: 01/31/2017 **Bank Code** 0.00 1.156.33 1.156.33 School: Catt-LV Central 02/28/2017 11.56 1,156.33 1,167.89 Property Address: TOTAL TAXES DUE 6721 Toad Hollow Rd 03/31/2017 1,156.33 1,179.46 23.13 \$1,156.33

McCourt Kevin A Mc Court Kenneth M 190 Tudor Blvd West Seneca, NY 14220



\* For Fiscal Year 01/01/2017 to 12/31/2017

\* Warrant Date 01/01/2017

Bill No. Sequence No.

000599 545

Page No. 1 of 1

#### MAKE CHECKS PAYABLE TO:

Betty Jane Horning, Collector Town of Mansfield 7691 Toad Hollow Rd Little Valley, NY 14755 716-938-9360 716-257-9288

#### TO PAY IN PERSON

Monday 9:30AM-3:30PM Thursday 5PM-8PM Saturday 9AM-1PM At Mansfield Town Hall 7691 Toad Hollow Rd

McCracken Richard McCracken Donna 7457 Hinman Hollow Rd Little Valley, NY 14755

# SWIS S/B/L ADDRESS & LEGAL DESCRIPTION & CK DIGIT

37.003-1-38 046000

Address: 7457 Hinman Hollow Rd

Town of: Mansfield Ellicottville Cent School:

NYS Tax & Finance School District Code:

24,000

270 - Mfg housing Roll Sect. 1 **Parcel Dimensions:** 

Account No.

400.00 X 90.00

**Bank Code** 

**Estimated State Aid:** 

CNTY 21,300,484

TOWN 143,891

PROPERTY TAXPAYER'S BILL OF RIGHTS

The Total Assessed Value of this property is:

The Uniform Percentage of Value used to establish assessments in your municipality was: The assessor estimates the Full Market Value of this property as of July 1, 2015 was:

100.00 24,000

If you feel your assessment is too high, you have the right to seek a reduction in the future. For further information, please talk to your assessor or go to www.cattco.org/real\_property. Please note that the period for filing complaints

on the above assessment has passed.

For more information, call your assessor at 716/307-3959

Value Tax Purpose Full Value Estimate Value Exemption Exemption Tax Purpose Full Value Estimate

PROPERTY TAX	KES		% Change From	Taxable Assessed Value or Units	Rates per \$1000	
Taxing Purpose		Total Tax Levy	Prior Year	Tunuse Tablessed Value of Chills	or per Unit	Tax Amount
County Tax - 2017	,	54,596,538	2.2	24,000.00	12.855235	308.53
Town Tax - 2017		609,801	10.4	24,000.00	5.099040	122.38
School Relevy						0.95
Fire	TOTAL	55,000	1.0	24,000.00	1.249200	29.98
If 65 or over, and this is your primary residence, you may be						
eligible for a Sr. Citizen exemption. You must apply by 3/1.						

Property description(s): 23 04 07

PENALTY SCHEDULE	Penaity/Interest	<u>Amount</u>	Total Due
Due By: 01/31/2017	0.00	461.84	461.84
02/28/2017	4.62	461.84	466.46
03/31/2017	9.24	461.84	471.08

TOTAL TAXES DUE

\$461.84

Apply For Third Party Notification By: 11/01/2017

### CHECK BOX [ ] AND RETURN ENTIRE BILL FOR RECEIPT

Bill No. 000599 2017 TOWN & COUNTY TAXES 046000 RECEIVER'S STUB 37.003-1-38 Mansfield Town of: Pay By: 01/31/2017 **Bank Code** 0.00 461.84 461.84 School: Ellicottville Cent 02/28/2017 4.62 461.84 466.46 Property Address: 7457 Hinman Hollow Rd TOTAL TAXES DUE 03/31/2017 9.24 461.84 471.08 \$461.84

McCracken Richard McCracken Donna 7457 Hinman Hollow Rd Little Valley, NY 14755



\* For Fiscal Year 01/01/2017 to 12/31/2017

\* Warrant Date 01/01/2017

Bill No. Sequence No.

000601

Page No.

546 1 of 1

#### MAKE CHECKS PAYABLE TO:

Betty Jane Horning, Collector Town of Mansfield 7691 Toad Hollow Rd Little Valley, NY 14755 716-938-9360 716-257-9288

#### TO PAY IN PERSON

Monday 9:30AM-3:30PM Thursday 5PM-8PM Saturday 9AM-1PM At Mansfield Town Hall 7691 Toad Hollow Rd

McCusker Brian E McCusker Julia A 223 Toles Hollow Rd Coudersport, PA 16915

# SWIS S/B/L ADDRESS & LEGAL DESCRIPTION & CK DIGIT

55.001-1-4.22 046000 Address: Woodard Rd Town of: Mansfield Ellicottville Cent School:

NYS Tax & Finance School District Code:

4,200

4,200

100.00

311 - Res vac land Roll Sect. 1

Parcel Acreage:

Account No.

**Bank Code** 

CNTY 21,300,484 **Estimated State Aid:** 

4.20

TOWN 143,891

PROPERTY TAXPAYER'S BILL OF RIGHTS

The Total Assessed Value of this property is:

The Uniform Percentage of Value used to establish assessments in your municipality was:

The assessor estimates the Full Market Value of this property as of July 1, 2015 was:

If you feel your assessment is too high, you have the right to seek a reduction in the future. For further information, please talk to your assessor or go to www.cattco.org/real\_property. Please note that the period for filing complaints on the above assessment has passed.

Value Tax Purpose Full Value Estimate Value Exemption Exemption Tax Purpose Full Value Estimate

PROPERTY TAXES		% Change From	Taxable Assessed Value or Units	Rates per \$1000		
Taxing Purpose	Total Tax Levy	Prior Year		<u>or per Unit</u>	Tax Amount	
County Tax - 2017	54,596,538	2.2	4,200.00	12.855235	53.99	
Town Tax - 2017	609,801	10.4	4,200.00	5.099040	21.42	
Evil Fire Protection TOTAL	24,291	0.0	4,200.00	.525293	2.21	
If 65 or over, and this is your primary residence, you may be						
eligible for a Sr. Citizen exemption. You must apply by 3/1.						
For more information, call your asse	ssor at 716/307-3959					

PENALTY SCHEDULE	Penalty/Interest	Amount	<b>Total Due</b>	TOTAL TAXES DUE	\$77.62
Due By: 01/31/2017	0.00	77.62	77.62	TOTAL TAXES DUE	\$77.02
02/28/2017	0.78	77.62	78.40		
03/31/2017	1.55	77.62	79 17		

Apply For Third Party Notification By: 11/01/2017

#### CHECK BOX [ ] AND RETURN ENTIRE BILL FOR RECEIPT

Bill No. 000601 2017 TOWN & COUNTY TAXES 046000 55.001-1-4.22 RECEIVER'S STUB Mansfield Town of: 77.62 Bank Code Pay By: 01/31/2017 0.00 77.62 School: Ellicottville Cent 02/28/2017 0.78 77.62 78.40 Property Address: Woodard Rd TOTAL TAXES DUE 03/31/2017 1.55 77.62 79.17 \$77.62

McCusker Brian E McCusker Julia A 223 Toles Hollow Rd Coudersport, PA 16915



\* For Fiscal Year 01/01/2017 to 12/31/2017

MAKE CHECKS PAYABLE TO:

\* Warrant Date 01/01/2017

Bill No. Sequence No.

000603 547

Page No. 1 of 1

#### TO PAY IN PERSON

Betty Jane Horning, Collector Town of Mansfield 7691 Toad Hollow Rd Little Valley, NY 14755 716-938-9360 716-257-9288

Monday 9:30AM-3:30PM Thursday 5PM-8PM Saturday 9AM-1PM At Mansfield Town Hall 7691 Toad Hollow Rd

SWIS S/B/L ADDRESS & LEGAL DESCRIPTION & CK DIGIT

46.001-1-27.5 046000 Address: Kent Rd (Off) Town of: Mansfield Ellicottville Cent School:

NYS Tax & Finance School District Code:

314 - Rural vac<10 Roll Sect. 1 3.20

Parcel Acreage: Account No.

**Bank Code** 

CNTY 21,300,484 **Estimated State Aid:** 

TOWN 143,891

PROPERTY TAXPAYER'S BILL OF RIGHTS

McDonald Michael J

McDonald Rosalie A 5108 Woodland Dr

Lewiston, NY 14092

The Total Assessed Value of this property is:

11.300 The Uniform Percentage of Value used to establish assessments in your municipality was: 100.00 The assessor estimates the Full Market Value of this property as of July 1, 2015 was: 11.300

If you feel your assessment is too high, you have the right to seek a reduction in the future. For further information, please talk to your assessor or go to www.cattco.org/real\_property. Please note that the period for filing complaints

on the above assessment has passed.

For more information, call your assessor at 716/307-3959

Value Tax Purpose Full Value Estimate Value Exemption Exemption Tax Purpose Full Value Estimate

PROPERTY TAXES Taxing Purpose	<u>S</u>	Total Tax Levy	% Change From <u>Prior Year</u>	Taxable Assessed Value or Units	Rates per \$1000 or per Unit	Tax Amount
County Tax - 2017		54,596,538	2.2	11,300.00	12.855235	145.26
Town Tax - 2017		609,801	10.4	11,300.00	5.099040	57.62
Fire	TOTAL	55,000	1.0	11,300.00	1.249200	14.12
If 65 or over, and this is your primary residence, you may be eligible for a Sr. Citizen exemption. You must apply by 3/1.						

Property description(s): 22 04 07

Penalty/Interest	<u>Amount</u>	<u> 1 otai Due</u>
0.00	217.00	217.00
2.17	217.00	219.17
4.34	217.00	221.34
	<b>0.00</b> 2.17	0.00         217.00           2.17         217.00

TOTAL TAXES DUE

\$217.00

Apply For Third Party Notification By: 11/01/2017

# CHECK BOX [ ] AND RETURN ENTIRE BILL FOR RECEIPT

Bill No. 000603 2017 TOWN & COUNTY TAXES 046000 46.001-1-27.5 RECEIVER'S STUB Mansfield Town of: 217.00 Bank Code Pay By: 01/31/2017 0.00 217.00 School: Ellicottville Cent 02/28/2017 2.17 217.00 219.17 Kent Rd (Off) Property Address: TOTAL TAXES DUE 03/31/2017 221.34 4.34 217.00 \$217.00

McDonald Michael J McDonald Rosalie A 5108 Woodland Dr Lewiston, NY 14092



\* For Fiscal Year 01/01/2017 to 12/31/2017

\* Warrant Date 01/01/2017

Bill No. Sequence No.

Page No.

000604 548

1 of 1

### MAKE CHECKS PAYABLE TO:

Betty Jane Horning, Collector Town of Mansfield 7691 Toad Hollow Rd Little Valley, NY 14755 716-938-9360 716-257-9288

#### TO PAY IN PERSON

Monday 9:30AM-3:30PM Thursday 5PM-8PM Saturday 9AM-1PM At Mansfield Town Hall 7691 Toad Hollow Rd

# SWIS S/B/L ADDRESS & LEGAL DESCRIPTION & CK DIGIT

46.001-1-27.6 046000 Address: 7375 Kent Rd Town of: Mansfield Ellicottville Cent School:

NYS Tax & Finance School District Code:

230,000

210 - 1 Family Res Roll Sect. 1 Parcel Acreage: 2.00

Account No.

**Bank Code** 

CNTY 21,300,484 **Estimated State Aid:** 

TOWN 143,891

PROPERTY TAXPAYER'S BILL OF RIGHTS

McDonald Michael J

McDonald Rosalie A 5108 Woodland Dr

Lewiston, NY 14092

The Total Assessed Value of this property is:

For more information, call your assessor at 716/307-3959

The Uniform Percentage of Value used to establish assessments in your municipality was: 100.00 The assessor estimates the Full Market Value of this property as of July 1, 2015 was: 230,000

If you feel your assessment is too high, you have the right to seek a reduction in the future. For further information, please talk to your assessor or go to www.cattco.org/real\_property. Please note that the period for filing complaints on the above assessment has passed.

Value Tax Purpose Full Value Estimate Value Exemption Exemption Tax Purpose Full Value Estimate

PROPERTY TAXES	<u>S</u>		% Change From	Taxable Assessed Value or Units	Rates per \$1000	
Taxing Purpose		Total Tax Levy	Prior Year	Tulium 1 1 1 1 1 1 1 1 1 1 1 1 1 1 1 1 1 1 1	or per Unit	Tax Amount
County Tax - 2017		54,596,538	2.2	230,000.00	12.855235	2,956.70
Town Tax - 2017		609,801	10.4	230,000.00	5.099040	1,172.78
Fire	TOTAL	55,000	1.0	230,000.00	1.249200	287.32
If 65 or over, and this is your primary residence, you may be						
eligible for a Sr. Citizen exemption. You must apply by 3/1.						

Property description(s): 22 04 07

Penalty/Interest	<u>Amount</u>	Total Due
0.00	4,416.80	4,416.80
44.17	4,416.80	4,460.97
88.34	4,416.80	4,505.14
	<b>0.00</b> 44.17	0.00     4,416.80       44.17     4,416.80

TOTAL TAXES DUE

\$4,416.80

Apply For Third Party Notification By: 11/01/2017

### CHECK BOX [ ] AND RETURN ENTIRE BILL FOR RECEIPT

Bill No. 000604 2017 TOWN & COUNTY TAXES 046000 46.001-1-27.6 RECEIVER'S STUB Mansfield Town of: Pay By: 01/31/2017 **Bank Code** 0.00 4,416.80 4,416.80 School: Ellicottville Cent 02/28/2017 44.17 4,416.80 4,460.97 Property Address: 7375 Kent Rd TOTAL TAXES DUE 03/31/2017 88.34 4,416.80 4,505.14 \$4,416.80

McDonald Michael J McDonald Rosalie A 5108 Woodland Dr Lewiston, NY 14092



\* For Fiscal Year 01/01/2017 to 12/31/2017

Mcdonnell Joseph

Mcdonnell Sandra 30 Symphony Cir

Orchard Park, NY 14127

\* Warrant Date 01/01/2017

Bill No. Sequence No.

000605

Page No.

549 1 of 1

MAKE CHECKS PAYABLE TO: TO PAY IN PERSON

Betty Jane Horning, Collector Town of Mansfield 7691 Toad Hollow Rd Little Valley, NY 14755 716-938-9360 716-257-9288

Monday 9:30AM-3:30PM Thursday 5PM-8PM Saturday 9AM-1PM At Mansfield Town Hall

7691 Toad Hollow Rd

Ellicottville Cent School: NYS Tax & Finance School District Code:

6568 Watson Hill

55.001-1-4.9

Mansfield

SWIS S/B/L ADDRESS & LEGAL DESCRIPTION & CK DIGIT

210 - 1 Family Res Roll Sect. 1 Parcel Acreage: 3.90

Account No.

**Bank Code** 

046000

Address:

Town of:

CNTY 21,300,484 **Estimated State Aid:** 

TOWN 143,891

The Total Assessed Value of this property is: 203,600 The Uniform Percentage of Value used to establish assessments in your municipality was: 100.00 The assessor estimates the Full Market Value of this property as of July 1, 2015 was: 203,600

If you feel your assessment is too high, you have the right to seek a reduction in the future. For further information, please talk to your assessor or go to www.cattco.org/real\_property. Please note that the period for filing complaints on the above assessment has passed.

For more information, call your assessor at 716/307-3959

PROPERTY TAXPAYER'S BILL OF RIGHTS

Value Tax Purpose Full Value Estimate Value Exemption Exemption Tax Purpose Full Value Estimate

PROPERTY TAXES  Taxing Purpose		Total Tax Levy	% Change From <u>Prior Year</u>	Taxable Assessed Value or Units	Rates per \$1000 or per Unit	Tax Amount
County Tax - 2017		54,596,538	2.2	203,600.00	12.855235	2,617.33
Town Tax - 2017		609,801	10.4	203,600.00	5.099040	1,038.16
Evil Fire Protection T	ΓΟΤΑL	24,291	0.0	203,600.00	.525293	106.95
If 65 or over, and this is your primary residence, you may be						
eligible for a Sr. Citizen	exemption.	You must apply by 3/1.				

Property description(s): 11 04 07

renaity/interest	Amount	1 otal Due
0.00	3,762.44	3,762.44
37.62	3,762.44	3,800.06
75.25	3,762.44	3,837.69
	<b>0.00</b> 37.62	0.00     3,762.44       37.62     3,762.44

TOTAL TAXES DUE

\$3,762.44

Apply For Third Party Notification By: 11/01/2017

### CHECK BOX [ ] AND RETURN ENTIRE BILL FOR RECEIPT

Bill No. 000605 2017 TOWN & COUNTY TAXES 046000 55.001-1-4.9 RECEIVER'S STUB Mansfield Town of: Pay By: 01/31/2017 **Bank Code** 0.00 3,762,44 3,762,44 School: Ellicottville Cent 02/28/2017 37.62 3,762.44 3,800.06 Property Address: 6568 Watson Hill TOTAL TAXES DUE 03/31/2017 75.25 3,762.44 3,837.69 \$3,762.44

Mcdonnell Joseph Mcdonnell Sandra 30 Symphony Cir Orchard Park, NY 14127



\* For Fiscal Year 01/01/2017 to 12/31/2017

\* Warrant Date 01/01/2017

Bill No. Sequence No.

000606 550

Page No. 550

# MAKE CHECKS PAYABLE TO:

Betty Jane Horning, Collector Town of Mansfield 7691 Toad Hollow Rd Little Valley, NY 14755 716-938-9360 716-257-9288

#### **TO PAY IN PERSON**

Monday 9:30AM-3:30PM Thursday 5PM-8PM Saturday 9AM-1PM At Mansfield Town Hall 7691 Toad Hollow Rd

Mcdonough Beatrice A 587 Deborah Cres Burlington Ontario, Canada L7T2N2

# SWIS S/B/L ADDRESS & LEGAL DESCRIPTION & CK DIGIT

Address: Dublin Ter
Town of: Mansfield
School: Catt-LV Central

NYS Tax & Finance School District Code:

12,700

100.00

12,700

314 - Rural vac<10 **Roll Sect.** 1

1.39

Parcel Acreage:

Account No. 0871

Bank Code

**Estimated State Aid:** CNTY 21,300,484

TOWN 143,891

PROPERTY TAXPAYER'S BILL OF RIGHTS

For more information, call your assessor at 716/307-3959

The Total Assessed Value of this property is: The **Uniform Percentage of Value** used to establish a

The **Uniform Percentage of Value** used to establish assessments in your municipality was:

The assessor estimates the **Full Market Value** of this property **as of July 1, 2015 was:** 

If you feel your assessment is too high, you have the right to seek a reduction in the future. For further information, please talk to your assessor or go to www.cattco.org/real\_property. Please note that the period for filing complaints on the above assessment has passed.

Exemption Value Tax Purpose Full Value Estimate Exemption Value Tax Purpose Full Value Estimate

PROPERTY TAXES  Taxing Purpose	Total Tax Levy	% Change From <u>Prior Year</u>	<b>Taxable Assessed Value or Units</b>	Rates per \$1000 or per Unit	Tax Amount	
County Tax - 2017	54,596,538	2.2	12,700.00	12.855235	163.26	
Town Tax - 2017	609,801	10.4	12,700.00	5.099040	64.76	
School Relevy					202.57	
L.v. Fire Protection TOTAL	21,500	0.0	12,700.00	.696210	8.84	
If 65 or over, and this is your primary residence, you may be						
eligible for a Sr. Citizen exemption. You must apply by 3/1.						

Property description(s): 34 04 07

Penalty/Interest	Amount	Total Due
0.00	439.43	439.43
4.39	439.43	443.82
8.79	439.43	448.22
	<b>0.00</b> 4.39	0.00     439.43       4.39     439.43

TOTAL TAXES DUE

\$439.43

Apply For Third Party Notification By: 11/01/2017

Taxes paid by \_\_\_\_\_CA CH

### CHECK BOX [ ] AND RETURN ENTIRE BILL FOR RECEIPT

Bill No. 000606 2017 TOWN & COUNTY TAXES 046000 54.002-1-11.28 RECEIVER'S STUB Mansfield Town of: Pay By: 01/31/2017 **Bank Code** 0.00 439.43 439.43 School: Catt-LV Central 02/28/2017 4.39 439.43 443.82 Property Address: Dublin Ter TOTAL TAXES DUE 448.22 03/31/2017 8.79 439.43 \$439.43

Mcdonough Beatrice A 587 Deborah Cres Burlington Ontario, Canada L7T2N2



\* For Fiscal Year 01/01/2017 to 12/31/2017

\* Warrant Date 01/01/2017

Bill No. Sequence No.

000607 551

Page No. 1 of 1

MAKE CHECKS PAYABLE TO:

Betty Jane Horning, Collector Town of Mansfield 7691 Toad Hollow Rd Little Valley, NY 14755 716-938-9360 716-257-9288

#### TO PAY IN PERSON

Monday 9:30AM-3:30PM Thursday 5PM-8PM Saturday 9AM-1PM At Mansfield Town Hall 7691 Toad Hollow Rd

# SWIS S/B/L ADDRESS & LEGAL DESCRIPTION & CK DIGIT

55.001-2-32.12 046000 Address: Westmont Ridge Town of: Mansfield Ellicottville Cent **School:** 

NYS Tax & Finance School District Code:

136,500

100.00

136,500

311 - Res vac land Roll Sect. 1 0.40

Parcel Acreage: Account No.

**Estimated State Aid:** 

**Bank Code** 

CNTY 21,300,484

TOWN 143,891

# PROPERTY TAXPAYER'S BILL OF RIGHTS

McDowell Bridge D.L.

6025 Martin's Pond Rd Kitty Hawk, NC 27949

The Total Assessed Value of this property is:

The Uniform Percentage of Value used to establish assessments in your municipality was: The assessor estimates the Full Market Value of this property as of July 1, 2015 was:

If you feel your assessment is too high, you have the right to seek a reduction in the future. For further information, please talk to your assessor or go to www.cattco.org/real\_property. Please note that the period for filing complaints on the above assessment has passed.

Value Tax Purpose Full Value Estimate Value Exemption Exemption Tax Purpose Full Value Estimate

PROPERTY TAXES		% Change From	Taxable Assessed Value or Units	Rates per \$1000	
Taxing Purpose	Total Tax Levy	Prior Year		or per Unit	Tax Amount
County Tax - 2017	54,596,538	2.2	136,500.00	12.855235	1,754.74
Town Tax - 2017	609,801	10.4	136,500.00	5.099040	696.02
Evil Fire Protection TOTAL	24,291	0.0	136,500.00	.525293	71.70
If 65 or over, and this is your primary residence, you may be					
eligible for a Sr. Citizen exemption. You must apply by 3/1.					
For more information, call your ass	sessor at 716/307-3959				

PENALTY SCHEDULE	Penalty/Interest	Amount	<b>Total Due</b>	TOTAL TAXES DUE	
Due By: 01/31/2017	0.00	2,522.46	2,522.46	TOTAL TAXES DUE	
02/28/2017	25.22	2,522.46	2,547.68		
03/31/2017	50.45	2 522 46	2 572 91		

\$2,522.46

000607

Apply For Third Party Notification By: 11/01/2017

### CHECK BOX [ ] AND RETURN ENTIRE BILL FOR RECEIPT

Bill No. 2017 TOWN & COUNTY TAXES 046000 55.001-2-32.12 RECEIVER'S STUB Mansfield Town of: Pay By: 01/31/2017 **Bank Code** 0.00 2,522,46 2,522,46 School: Ellicottville Cent 02/28/2017 25.22 2,522.46 2,547.68 Property Address: Westmont Ridge 03/31/2017

TOTAL TAXES DUE 50.45 2,522.46 2,572.91 \$2,522.46

McDowell Bridge D.L. 6025 Martin's Pond Rd Kitty Hawk, NC 27949



\* For Fiscal Year 01/01/2017 to 12/31/2017

\* Warrant Date 01/01/2017

Bill No. Sequence No. Page No.

000608 552

1 of 1

MAKE CHECKS PAYABLE TO:

Betty Jane Horning, Collector

716-938-9360 716-257-9288

Town of Mansfield

7691 Toad Hollow Rd

Little Valley, NY 14755

TO PAY IN PERSON Monday 9:30AM-3:30PM Thursday 5PM-8PM Saturday 9AM-1PM At Mansfield Town Hall 7691 Toad Hollow Rd

Mansfield Catt-LV Central School: NYS Tax & Finance School District Code:

36.003-2-8.1

7594 Wilson Rd

240 - Rural res Roll Sect. 1 Parcel Acreage: 251.74

SWIS S/B/L ADDRESS & LEGAL DESCRIPTION & CK DIGIT

Account No. 0162

**Bank Code** 

046000

Address:

Town of:

CNTY 21,300,484 **Estimated State Aid:** 

TOWN 143,891

PROPERTY TAXPAYER'S BILL OF RIGHTS

For more information, call your assessor at 716/307-3959

McElhaney Richard F

McElhaney Alberta E 7594 Wilson Road

Little Valley, NY 14755

The Total Assessed Value of this property is: 298,000 The Uniform Percentage of Value used to establish assessments in your municipality was: 100.00 The assessor estimates the Full Market Value of this property as of July 1, 2015 was: 298,000

If you feel your assessment is too high, you have the right to seek a reduction in the future. For further information, please talk to your assessor or go to www.cattco.org/real\_property. Please note that the period for filing complaints on the above assessment has passed.

Value Tax Purpose Full Value Estimate Value Exemption Exemption Tax Purpose Full Value Estimate

PROPERTY TAXES	<u>S</u>		% Change From	Taxable Assessed Value or Units	Rates per \$1000	
Taxing Purpose		Total Tax Levy	Prior Year		or per Unit	Tax Amount
County Tax - 2017		54,596,538	2.2	298,000.00	12.855235	3,830.86
Town Tax - 2017		609,801	10.4	298,000.00	5.099040	1,519.51
Fire	TOTAL	55,000	1.0	298,000.00	1.249200	372.26
If 65 or over, and this is your primary residence, you may be						
eligible for a Sr. Citiz	en exemption.	You must apply by 3/1.				

Property description(s): 55/56 04 07

PENALTY SCHEDULE	renaity/interest	Amount	1 otai Due
Due By: 01/31/2017	0.00	5,722.63	5,722.63
02/28/2017	57.23	5,722.63	5,779.86
03/31/2017	114.45	5,722.63	5,837.08

TOTAL TAXES DUE

\$5,722.63

Apply For Third Party Notification By: 11/01/2017

### CHECK BOX [ ] AND RETURN ENTIRE BILL FOR RECEIPT

Bill No. 000608 2017 TOWN & COUNTY TAXES 046000 36.003-2-8.1 RECEIVER'S STUB Mansfield Town of: Pay By: 01/31/2017 **Bank Code** 0.00 5,722.63 5,722.63 School: Catt-LV Central 02/28/2017 57.23 5,722.63 5,779.86 Property Address: 7594 Wilson Rd TOTAL TAXES DUE 5,837.08 114.45 5,722.63 03/31/2017 \$5,722.63

McElhaney Richard F McElhaney Alberta E 7594 Wilson Road Little Valley, NY 14755



\* For Fiscal Year 01/01/2017 to 12/31/2017

\* Warrant Date 01/01/2017

Bill No. Sequence No.

000610 553

Page No. 1 of 1

### MAKE CHECKS PAYABLE TO:

Betty Jane Horning, Collector Town of Mansfield 7691 Toad Hollow Rd Little Valley, NY 14755 716-938-9360 716-257-9288

#### TO PAY IN PERSON

Monday 9:30AM-3:30PM Thursday 5PM-8PM Saturday 9AM-1PM At Mansfield Town Hall 7691 Toad Hollow Rd

# SWIS S/B/L ADDRESS & LEGAL DESCRIPTION & CK DIGIT

45.003-1-7.8 046000 Address: Sodum Rd Town of: Mansfield Catt-LV Central School:

NYS Tax & Finance School District Code:

14,400

100.00

311 - Res vac land Roll Sect. 1

23.35

Parcel Acreage: Account No.

**Bank Code** 

CNTY 21,300,484 **Estimated State Aid:** 

TOWN 143,891

# PROPERTY TAXPAYER'S BILL OF RIGHTS

McGraw Thomas

6864 Sodum Rd Little Valley, NY 14755

The Total Assessed Value of this property is:

The Uniform Percentage of Value used to establish assessments in your municipality was:

The assessor estimates the Full Market Value of this property as of July 1, 2015 was: 14,400 If you feel your assessment is too high, you have the right to seek a reduction in the future. For further information, please talk to your assessor or go to www.cattco.org/real\_property. Please note that the period for filing complaints

on the above assessment has passed.

For more information, call your assessor at 716/307-3959

Value Tax Purpose Full Value Estimate Value Exemption Exemption Tax Purpose Full Value Estimate

PROPERTY TAX Taxing Purpose		Total Tax Levy	% Change From <u>Prior Year</u>	Taxable Assessed Value or Units	Rates per \$1000 or per Unit	Tax Amount
County Tax - 2017	7	54,596,538	2.2	14,400.00	12.855235	185.12
Town Tax - 2017		609,801	10.4	14,400.00	5.099040	73.43
Fire	TOTAL	55,000	1.0	14,400.00	1.249200	17.99
If 65 or over, and t	this is your prima	ry residence, you may be				
eligible for a Sr. C	itizen exemption	You must apply by 3/1				

Property description(s): 43/52 04 07

PENALTY SCHEDULE	Penalty/Interest	Amount	<u> 1 otal Due</u>
Due By: 01/31/2017	0.00	276.54	276.54
02/28/2017	2.77	276.54	279.31
03/31/2017	5.53	276.54	282.07

TOTAL TAXES DUE

\$276.54

Apply For Third Party Notification By: 11/01/2017

# CHECK BOX [ ] AND RETURN ENTIRE BILL FOR RECEIPT

Bill No. 000610 2017 TOWN & COUNTY TAXES 046000 45.003-1-7.8 RECEIVER'S STUB Mansfield Town of: Pay By: 01/31/2017 **Bank Code** 0.00 276.54 276.54 School: Catt-LV Central 02/28/2017 2.77 276.54 279.31 Property Address: Sodum Rd TOTAL TAXES DUE 03/31/2017 276.54 282.07 5.53 \$276.54

McGraw Thomas 6864 Sodum Rd Little Valley, NY 14755



\* For Fiscal Year 01/01/2017 to 12/31/2017

McGuire Michael

McGuire Andrea 32 Trails End

PROPERTY TAXPAYER'S BILL OF RIGHTS

The Total Assessed Value of this property is:

Grand Island, NY 14072

\* Warrant Date 01/01/2017

Bill No. Sequence No.

000611

Page No.

554 1 of 1

# MAKE CHECKS PAYABLE TO:

Betty Jane Horning, Collector Town of Mansfield 7691 Toad Hollow Rd Little Valley, NY 14755 716-938-9360 716-257-9288

#### TO PAY IN PERSON

Monday 9:30AM-3:30PM Thursday 5PM-8PM Saturday 9AM-1PM At Mansfield Town Hall 7691 Toad Hollow Rd

Ellicottville Cent School: NYS Tax & Finance School District Code:

046000

Address:

Town of:

210 - 1 Family Res Roll Sect. 1

6907 Hencoop Hollow Rd

SWIS S/B/L ADDRESS & LEGAL DESCRIPTION & CK DIGIT

Parcel Acreage: 26.55 Account No.

46.003-1-6.2

Mansfield

**Bank Code** 

CNTY 21,300,484 **Estimated State Aid:** TOWN 143,891

234,000 100.00

The Uniform Percentage of Value used to establish assessments in your municipality was: The assessor estimates the Full Market Value of this property as of July 1, 2015 was: 234,000

If you feel your assessment is too high, you have the right to seek a reduction in the future. For further information, please talk to your assessor or go to www.cattco.org/real\_property. Please note that the period for filing complaints on the above assessment has passed.

Value Tax Purpose Full Value Estimate Value Exemption Exemption Tax Purpose Full Value Estimate

PROPERTY TAXES <u>Taxing Purpose</u>		Total Tax Levy	% Change From <u>Prior Year</u>	<b>Taxable Assessed Value or Units</b>	Rates per \$1000 or per Unit	Tax Amount
County Tax - 2017		54,596,538	2.2	234,000.00	12.855235	3,008.12
Town Tax - 2017		609,801	10.4	234,000.00	5.099040	1,193.18
<b>Evil Fire Protection</b>	TOTAL	24,291	0.0	234,000.00	.525293	122.92
If 65 or over, and this is your primary residence, you may be						
eligible for a Sr. Citizen exemption. You must apply by 3/1.						

For more information, call your assessor at 716/307-3959

Property description(s): 12 04 07

PENALTY SCHEDULE	Penaity/Interest	<u>Amount</u>	Total Due
Due By: 01/31/2017	0.00	4,324.22	4,324.22
02/28/2017	43.24	4,324.22	4,367.46
03/31/2017	86.48	4,324.22	4,410.70

TOTAL TAXES DUE

\$4,324.22

Apply For Third Party Notification By: 11/01/2017

### CHECK BOX [ ] AND RETURN ENTIRE BILL FOR RECEIPT

Bill No. 000611 2017 TOWN & COUNTY TAXES 046000 46.003-1-6.2 RECEIVER'S STUB Mansfield Town of: Pay By: 01/31/2017 **Bank Code** 0.00 4.324.22 4,324,22 School: Ellicottville Cent 02/28/2017 43.24 4,324.22 4,367.46 Property Address: TOTAL TAXES DUE 6907 Hencoop Hollow Rd 03/31/2017 86.48 4,324.22 4,410.70 \$4,324.22

McGuire Michael McGuire Andrea 32 Trails End Grand Island, NY 14072



\* For Fiscal Year 01/01/2017 to 12/31/2017

\* Warrant Date 01/01/2017

Bill No. Sequence No.

000614 555

Page No.

1 of 1

### MAKE CHECKS PAYABLE TO:

Betty Jane Horning, Collector Town of Mansfield 7691 Toad Hollow Rd Little Valley, NY 14755 716-938-9360 716-257-9288

#### TO PAY IN PERSON

Monday 9:30AM-3:30PM Thursday 5PM-8PM Saturday 9AM-1PM At Mansfield Town Hall 7691 Toad Hollow Rd

SWIS S/B/L ADDRESS & LEGAL DESCRIPTION & CK DIGIT

45.003-1-20.2 046000

Address: 6581 Toad Hollow Rd

Town of: Mansfield Catt-LV Central School:

NYS Tax & Finance School District Code:

210 - 1 Family Res Roll Sect. 1

1.20

Parcel Acreage: Account No.

**Bank Code** 

CNTY 21,300,484 **Estimated State Aid:** 

15.000

100.00

15.000

TOWN 143,891

PROPERTY TAXPAYER'S BILL OF RIGHTS

McKav Ronald W

6581 Toad Hollow Rd Little Valley, NY 14755

The Total Assessed Value of this property is:

The Uniform Percentage of Value used to establish assessments in your municipality was: The assessor estimates the Full Market Value of this property as of July 1, 2015 was:

If you feel your assessment is too high, you have the right to seek a reduction in the future. For further information, please talk to your assessor or go to www.cattco.org/real\_property. Please note that the period for filing complaints

on the above assessment has passed.

<b>Exemption</b>	<u>Value</u> <u>Tax Purpose</u>	Full Value Estimate	<u>Exemption</u>	<u>Value</u> <u>Tax Purpose</u>	Full Value Estimate
Aged C/t/s	7,500 COUNTY	7,500	Aged C/t/s	7,500 TOWN	7,500

PROPERTY TAXES		% Change From	Taxable Assessed Value or Units	Rates per \$1000			
Taxing Purpose	Total Tax Levy	Prior Year		or per Unit	Tax Amount		
County Tax - 2017	54,596,538	2.2	7,500.00	12.855235	96.41		
Town Tax - 2017	609,801	10.4	7,500.00	5.099040	38.24		
L.v. Fire Protection TO	OTAL 21,500	0.0	15,000.00	.696210	10.44		
If 65 or over, and this is y	If 65 or over, and this is your primary residence, you may be						
eligible for a Sr. Citizen exemption. You must apply by 3/1.							
For more information, cal	For more information, call your assessor at 716/307-3959						

Property description(s): 59 04 07

renaity/interest	Amount	1 otai Due
0.00	145.09	145.09
1.45	145.09	146.54
2.90	145.09	147.99
	<b>0.00</b> 1.45	0.00     145.09       1.45     145.09

TOTAL TAXES DUE

\$145.09

Apply For Third Party Notification By: 11/01/2017

# CHECK BOX [ ] AND RETURN ENTIRE BILL FOR RECEIPT

Bill No. 000614 2017 TOWN & COUNTY TAXES 046000 45.003-1-20.2 RECEIVER'S STUB Mansfield Town of: Pay By: 01/31/2017 **Bank Code** 0.00 145.09 145.09 School: Catt-LV Central 02/28/2017 1.45 145.09 146.54 Property Address: TOTAL TAXES DUE 6581 Toad Hollow Rd 03/31/2017 2.90 145.09 147.99 \$145.09

McKay Ronald W 6581 Toad Hollow Rd Little Valley, NY 14755



\* For Fiscal Year 01/01/2017 to 12/31/2017

\* Warrant Date 01/01/2017

Bill No. Sequence No.

000615 556

Page No.

1 of 1

MAKE CHECKS PAYABLE TO:

Betty Jane Horning, Collector Town of Mansfield 7691 Toad Hollow Rd Little Valley, NY 14755 716-938-9360 716-257-9288

# TO PAY IN PERSON

Monday 9:30AM-3:30PM Thursday 5PM-8PM Saturday 9AM-1PM At Mansfield Town Hall 7691 Toad Hollow Rd

Mckay Terry R 601 Rock City St Little Valley, NY 14755

# SWIS S/B/L ADDRESS & LEGAL DESCRIPTION & CK DIGIT

54.001-3-3.3 046000

Address: 6230 Toad Hollow Rd

Town of: Mansfield Catt-LV Central School:

NYS Tax & Finance School District Code:

270 - Mfg housing Roll Sect. 1

**Parcel Dimensions:** 175.00 X 185.00

Account No.

**Bank Code** 

**Estimated State Aid:** 

CNTY 21,300,484

TOWN 143,891

PROPERTY TAXPAYER'S BILL OF RIGHTS

The Total Assessed Value of this property is:

36,600 The Uniform Percentage of Value used to establish assessments in your municipality was: 100.00 The assessor estimates the Full Market Value of this property as of July 1, 2015 was: 36,600

If you feel your assessment is too high, you have the right to seek a reduction in the future. For further information, please talk to your assessor or go to www.cattco.org/real\_property. Please note that the period for filing complaints

on the above assessment has passed.

Exemption	Value	Tax Purpose	Full Value Estimate	Exemption	Value	Tax Purpose	Full Value Estimate
Exchiption	v aruc	Tux Turpose	I dii value Estillate	Excliption	v aruc	Tax Turpose	Tull value Estillate

PROPERTY TAXES  Taxing Purpose	<u>Total Tax Levy</u>	% Change From <u>Prior Year</u>	Taxable Assessed Value or Units	Rates per \$1000 or per Unit	Tax Amount		
County Tax - 2017	54,596,538	2.2	36,600.00	12.855235	470.50		
Town Tax - 2017	609,801	10.4	36,600.00	5.099040	186.62		
L.v. Fire Protection TOTA	AL 21,500	0.0	36,600.00	.696210	25.48		
If 65 or over, and this is your	If 65 or over, and this is your primary residence, you may be						
eligible for a Sr. Citizen exemption. You must apply by 3/1.							
For more information, call ye	For more information, call your assessor at 716/307-3959						

Property description(s): 65 04 07

PENALTY SCHEDULE	Penalty/Interest	<b>Amount</b>	Total Due
Due By: 01/31/2017	0.00	682.60	682.60
02/28/2017	6.83	682.60	689.43
03/31/2017	13.65	682.60	696.25

TOTAL TAXES DUE

\$682.60

Apply For Third Party Notification By: 11/01/2017

### CHECK BOX [ ] AND RETURN ENTIRE BILL FOR RECEIPT

Bill No. 000615 2017 TOWN & COUNTY TAXES 046000 54.001-3-3.3 RECEIVER'S STUB Mansfield Town of: Pay By: 01/31/2017 **Bank Code** 0.00 682.60 682.60 School: Catt-LV Central 02/28/2017 6.83 682.60 689.43 Property Address: 6230 Toad Hollow Rd TOTAL TAXES DUE 03/31/2017 682.60 696.25 13.65 \$682.60

Mckay Terry R 601 Rock City St Little Valley, NY 14755



\* For Fiscal Year 01/01/2017 to 12/31/2017

\* Warrant Date 01/01/2017

Bill No. Sequence No. Page No.

000616 557

1 of 1

# SWIS S/B/L ADDRESS & LEGAL DESCRIPTION & CK DIGIT

MAKE CHECKS PAYABLE TO:

Betty Jane Horning, Collector Town of Mansfield 7691 Toad Hollow Rd Little Valley, NY 14755 716-938-9360 716-257-9288

TO PAY IN PERSON Monday 9:30AM-3:30PM Thursday 5PM-8PM Saturday 9AM-1PM At Mansfield Town Hall 7691 Toad Hollow Rd

Mcmillen Vern R Mcmillen Deborah 7095 Jersey Hollow Rd Little Valley, NY 14755

45.001-2-13.2 046000

Address: 7095 Jersey Hollow Rd

Town of: Mansfield Catt-LV Central School:

NYS Tax & Finance School District Code:

210 - 1 Family Res Roll Sect. 1

4.50

Parcel Acreage: Account No.

**Bank Code** 

CNTY 21,300,484 **Estimated State Aid:** 

150,000

100.00

150,000

TOWN 143,891

PROPERTY TAXPAYER'S BILL OF RIGHTS

The Total Assessed Value of this property is:

For more information, call your assessor at 716/307-3959

The Uniform Percentage of Value used to establish assessments in your municipality was: The assessor estimates the Full Market Value of this property as of July 1, 2015 was:

If you feel your assessment is too high, you have the right to seek a reduction in the future. For further information, please talk to your assessor or go to www.cattco.org/real\_property. Please note that the period for filing complaints on the above assessment has passed.

Value Tax Purpose Full Value Estimate Value Exemption Exemption Tax Purpose Full Value Estimate

PROPERTY T  Taxing Purpos		Total Tax Levy	% Change From <u>Prior Year</u>	Taxable Assessed Value or Units	Rates per \$1000 or per Unit	Tax Amount
County Tax - 20	)17	54,596,538	2.2	150,000.00	12.855235	1,928.29
Town Tax - 201	7	609,801	10.4	150,000.00	5.099040	764.86
Fire	TOTAL	55,000	1.0	150,000.00	1.249200	187.38
If 65 or over, and this is your primary residence, you may be						
eligible for a Sr	Citizen exemption	You must apply by 3/1				

Property description(s): 53 04 07

PENALTY SCHEI	DULE <u>Penaity/Interest</u>	<u>Amount</u>	Total Due
Due By: 01/31/2017	7 0.00	2,880.53	2,880.53
02/28/2017	7 28.81	2,880.53	2,909.34
03/31/2017	57.61	2,880.53	2,938.14

TOTAL TAXES DUE

57.61

\$2,880.53

000616

\$2,880.53

Apply For Third Party Notification By: 11/01/2017

2,938.14

### CHECK BOX [ ] AND RETURN ENTIRE BILL FOR RECEIPT

Bill No. 2017 TOWN & COUNTY TAXES 046000 45.001-2-13.2 RECEIVER'S STUB Mansfield Town of: Pay By: 01/31/2017 **Bank Code** 0.00 2.880.53 2.880.53 School: Catt-LV Central 02/28/2017 28.81 2,880.53 2,909.34 Property Address: 7095 Jersey Hollow Rd TOTAL TAXES DUE

03/31/2017

Mcmillen Vern R Mcmillen Deborah 7095 Jersev Hollow Rd Little Valley, NY 14755



2,880.53

\* For Fiscal Year 01/01/2017 to 12/31/2017

\* Warrant Date 01/01/2017

Bill No. Sequence No.

000618 558

Page No.

1 of 1

### MAKE CHECKS PAYABLE TO:

Betty Jane Horning, Collector Town of Mansfield 7691 Toad Hollow Rd Little Valley, NY 14755 716-938-9360 716-257-9288

#### TO PAY IN PERSON

Monday 9:30AM-3:30PM Thursday 5PM-8PM Saturday 9AM-1PM At Mansfield Town Hall 7691 Toad Hollow Rd

# SWIS S/B/L ADDRESS & LEGAL DESCRIPTION & CK DIGIT

54.002-1-7.4 046000

Address: 6320 California Hill Rd

Town of: Mansfield Catt-LV Central School:

NYS Tax & Finance School District Code:

275,000

100.00

275,000

240 - Rural res Roll Sect. 1 24.90

Parcel Acreage: Account No. 0931

**Bank Code** 

CNTY 21,300,484 **Estimated State Aid:** 

TOWN 143,891

PROPERTY TAXPAYER'S BILL OF RIGHTS

Mecca Nicholas D

Buffalo, NY 14221

Mecca Efterpe K 71 Homer Ln Apt F

The Total Assessed Value of this property is:

The Uniform Percentage of Value used to establish assessments in your municipality was:

The assessor estimates the Full Market Value of this property as of July 1, 2015 was:

If you feel your assessment is too high, you have the right to seek a reduction in the future. For further information, please talk to your assessor or go to www.cattco.org/real\_property. Please note that the period for filing complaints

on the above assessment has passed.

For more information, call your assessor at 716/307-3959

Value Tax Purpose Full Value Estimate Value Exemption Exemption Tax Purpose Full Value Estimate

PROPERTY TAXE	E <u>S</u>		% Change From	Taxable Assessed Value or Units	Rates per \$1000		
Taxing Purpose		Total Tax Levy	<u>Prior Year</u>		<u>or per Unit</u>	Tax Amount	
County Tax - 2017		54,596,538	2.2	275,000.00	12.855235	3,535.19	
Town Tax - 2017		609,801	10.4	275,000.00	5.099040	1,402.24	
Fire	TOTAL	55,000	1.0	275,000.00	1.249200	343.53	
If 65 or over, and this is your primary residence, you may be							
eligible for a Sr. Citizen exemption. You must apply by 3/1.							

Property description(s): 34		04 07	L/p 9	968-278	Ff 600.00
PENALT	Y SCHEDULE	Penalty/In	<u>terest</u>	<b>Amount</b>	<b>Total Due</b>
Due By:	01/31/2017	0.	00	5,280.96	5,280.96
	02/28/2017	52.	81	5,280.96	5,333.77
	03/31/2017	105.	62	5,280.96	5,386.58

TOTAL TAXES DUE

\$5,280.96

Apply For Third Party Notification By: 11/01/2017

6320 California Hill Rd

### CHECK BOX [ ] AND RETURN ENTIRE BILL FOR RECEIPT

2017 TOWN & COUNTY TAXES RECEIVER'S STUB Mansfield Town of: School: Catt-LV Central

Pay By: 01/31/2017 0.00 5.280.96 02/28/2017 52.81 5,280.96 105.62 5,280.96 03/31/2017

5,280,96 5,333.77 5,386.58

Bill No. 000618 046000 54.002-1-7.4

**Bank Code** 

TOTAL TAXES DUE

\$5,280.96

Mecca Nicholas D Mecca Efterpe K 71 Homer Ln Apt F Buffalo, NY 14221

Property Address:



\* For Fiscal Year 01/01/2017 to 12/31/2017

\* Warrant Date 01/01/2017

Bill No. Sequence No. Page No.

000619 559

1 of 1

#### MAKE CHECKS PAYABLE TO:

Betty Jane Horning, Collector Town of Mansfield 7691 Toad Hollow Rd Little Valley, NY 14755 716-938-9360 716-257-9288

#### TO PAY IN PERSON

Monday 9:30AM-3:30PM Thursday 5PM-8PM Saturday 9AM-1PM At Mansfield Town Hall 7691 Toad Hollow Rd

Meeder Ronald Meeder Nancy 7335 Maples Rd

Little Valley, NY 14755

# SWIS S/B/L ADDRESS & LEGAL DESCRIPTION & CK DIGIT

37.003-1-42 046000 Address: Otto-Maples Rd Town of: Mansfield Ellicottville Cent School:

NYS Tax & Finance School District Code:

91.000

100.00

91,000

105 - Vac farmland Roll Sect. 1 118.28

Parcel Acreage:

Account No. 0069

**Bank Code** 

CNTY 21,300,484 **Estimated State Aid:** 

TOWN 143,891

### PROPERTY TAXPAYER'S BILL OF RIGHTS

The Total Assessed Value of this property is:

The Uniform Percentage of Value used to establish assessments in your municipality was: The assessor estimates the Full Market Value of this property as of July 1, 2015 was:

If you feel your assessment is too high, you have the right to seek a reduction in the future. For further information, please talk to your assessor or go to www.cattco.org/real\_property. Please note that the period for filing complaints on the above assessment has passed.

For more information, call your assessor at 716/307-3959

Value Tax Purpose Full Value Estimate Value Exemption Exemption Tax Purpose Full Value Estimate Ag Dist 4,033 CO/TOWN/SCH 4,033

PROPERTY TAXES		% Change From Taxable Assessed Value or Units	Rates per \$1000				
Taxing Purpose		Total Tax Levy	Prior Year		or per Unit	Tax Amount	
County Tax - 2017		54,596,538	2.2	86,967.00	12.855235	1,117.98	
Town Tax - 2017		609,801	10.4	86,967.00	5.099040	443.45	
Fire	TOTAL	55,000	1.0	91,000.00	1.249200	113.68	
If 65 or over, and this is your primary residence, you may be							
eligible for a Sr. Citizen exemption. You must apply by 3/1.							

MAY BE SUBJECT TO PAYMENT UNDER AG DIST LAW UNTIL 2020

Property description(s): 23 04 07

PENALTY SCHEDULE	Penalty/Interest	<b>Amount</b>	<b>Total Due</b>	TOTAL TAVECDUE
Due By: 01/31/2017	0.00	1,675.11	1,675.11	TOTAL TAXES DUE
02/28/2017	16.75	1,675.11	1,691.86	
03/31/2017	33.50	1,675.11	1,708.61	

\$1,675.11

Apply For Third Party Notification By: 11/01/2017

### CHECK BOX [ ] AND RETURN ENTIRE BILL FOR RECEIPT

Bill No. 000619 2017 TOWN & COUNTY TAXES 046000 RECEIVER'S STUB 37.003-1-42 Mansfield Town of: Pay By: 01/31/2017 **Bank Code** 0.00 1.675.11 1,675.11 School: Ellicottville Cent 02/28/2017 16.75 1,675.11 1,691.86 Property Address: TOTAL TAXES DUE Otto-Maples Rd 03/31/2017 1,675.11 1,708.61 33.50 \$1,675.11

Meeder Ronald Meeder Nancy 7335 Maples Rd Little Valley, NY 14755



\* For Fiscal Year 01/01/2017 to 12/31/2017

\* Warrant Date 01/01/2017

Bill No. Sequence No. Page No.

000620

560 1 of 1

#### MAKE CHECKS PAYABLE TO:

Betty Jane Horning, Collector Town of Mansfield 7691 Toad Hollow Rd Little Valley, NY 14755 716-938-9360 716-257-9288

#### TO PAY IN PERSON

Monday 9:30AM-3:30PM Thursday 5PM-8PM Saturday 9AM-1PM At Mansfield Town Hall 7691 Toad Hollow Rd

Meeder Ronald G Meeder Nancy R 7335 Maples Rd Little Valley, NY 14755

# SWIS S/B/L ADDRESS & LEGAL DESCRIPTION & CK DIGIT

46.001-1-28.1 046000

Address: 7335 Ellicottville-Maples Rd

Town of: Mansfield Ellicottville Cent School:

NYS Tax & Finance School District Code:

120,800

100.00

120,800

112 - Dairy farm Roll Sect. 1 49.95

Parcel Acreage: Account No. 0309

**Estimated State Aid:** 

**Bank Code** 

CNTY 21,300,484

TOWN 143,891

### PROPERTY TAXPAYER'S BILL OF RIGHTS

The Total Assessed Value of this property is:

The Uniform Percentage of Value used to establish assessments in your municipality was: The assessor estimates the Full Market Value of this property as of July 1, 2015 was:

If you feel your assessment is too high, you have the right to seek a reduction in the future. For further information, please talk to your assessor or go to www.cattco.org/real\_property. Please note that the period for filing complaints

on the above assessment has passed.

For more information, call your assessor at 716/307-3959

<b>Exemption</b>	Value <u>Tax Purpose</u>	Full Value Estimate	<u>Exemption</u>	Value Tax Purpose	Full Value Estimate
Ag Dist	4,570 CO/TOWN/SCH	4,570	Silo T/c/s	9,607 CO/TOWN/SC	CH 9,607

PROPERTY TAX	<u>ES</u>		% Change From	Taxable Assessed Value or Units	Rates per \$1000	
Taxing Purpose		Total Tax Levy	<u>Prior Year</u>		<u>or per Unit</u>	Tax Amount
County Tax - 2017		54,596,538	2.2	106,623.00	12.855235	1,370.66
Town Tax - 2017		609,801	10.4	106,623.00	5.099040	543.67
Fire	TOTAL	55,000	1.0	120,800.00	1.249200	150.90
If 65 or over, and this is your primary residence, you may be						
eligible for a Sr. Ci	tizen exemption	You must apply by 3/1				

MAY BE SUBJECT TO PAYMENT UNDER AG DIST LAW UNTIL 2020

Property description(s): 22 04 07

Penalty/Interest	<u>Amount</u>	Total Due
0.00	2,065.23	2,065.23
20.65	2,065.23	2,085.88
41.30	2,065.23	2,106.53
	<b>0.00</b> 20.65	0.00     2,065.23       20.65     2,065.23

TOTAL TAXES DUE

\$2,065.23

Apply For Third Party Notification By: 11/01/2017

7335 Ellicottville-Maples Rd

Ellicottville Cent

#### CHECK BOX [ ] AND RETURN ENTIRE BILL FOR RECEIPT

2017 TOWN & COUNTY TAXES RECEIVER'S STUB Mansfield Town of:

Pay By: 01/31/2017 02/28/2017

03/31/2017

0.00 2.065.23 20.65 2,065.23 2,065.23 41.30

2,065.23 2,085.88 2,106.53

Bill No. 000620 046000 46.001-1-28.1

**Bank Code** 

TOTAL TAXES DUE

\$2,065.23

Meeder Ronald G Meeder Nancy R 7335 Maples Rd Little Valley, NY 14755

School:

Property Address:



\* For Fiscal Year 01/01/2017 to 12/31/2017

Meijer Edward

Wilkinson Jill Bachman Straat 54

PROPERTY TAXPAYER'S BILL OF RIGHTS

2596 JD The Hague

The Netherlands,

\* Warrant Date 01/01/2017

Bill No. Sequence No.

000621

Page No.

561 1 of 1

### MAKE CHECKS PAYABLE TO:

Betty Jane Horning, Collector Town of Mansfield 7691 Toad Hollow Rd Little Valley, NY 14755 716-938-9360 716-257-9288

#### TO PAY IN PERSON

Monday 9:30AM-3:30PM Thursday 5PM-8PM Saturday 9AM-1PM At Mansfield Town Hall 7691 Toad Hollow Rd

# SWIS S/B/L ADDRESS & LEGAL DESCRIPTION & CK DIGIT

45.002-1-2.8 046000

Address: Toad Hollow Rd (Co Rd 14)

Town of: Mansfield Catt-LV Central School:

NYS Tax & Finance School District Code:

314 - Rural vac<10 Roll Sect. 1

Parcel Acreage: 2.34

Account No.

**Bank Code** 

CNTY 21,300,484 **Estimated State Aid:** 12,000

TOWN 143,891

The Total Assessed Value of this property is: The Uniform Percentage of Value used to establish assessments in your municipality was:

100.00 The assessor estimates the Full Market Value of this property as of July 1, 2015 was: 12,000

If you feel your assessment is too high, you have the right to seek a reduction in the future. For further information, please talk to your assessor or go to www.cattco.org/real\_property. Please note that the period for filing complaints on the above assessment has passed.

Value Tax Purpose Full Value Estimate Value Exemption Exemption Tax Purpose Full Value Estimate

PROPERTY TAXE	<u>S</u>		% Change From	Taxable Assessed Value or Units	Rates per \$1000	
Taxing Purpose		Total Tax Levy	Prior Year		or per Unit	Tax Amount
County Tax - 2017		54,596,538	2.2	12,000.00	12.855235	154.26
Town Tax - 2017		609,801	10.4	12,000.00	5.099040	61.19
School Relevy						191.40
Fire	TOTAL	55,000	1.0	12,000.00	1.249200	14.99
If 65 or over, and this is your primary residence, you may be						
eligible for a Sr. Citizen exemption. You must apply by 3/1.						

Ff 243.7 Property description(s): 45 04 07

For more information, call your assessor at 716/307-3959

PENALTY SCHEDULE	Penalty/Interest	<b>Amount</b>	<b>Total Due</b>
Due By: 01/31/2017	0.00	421.84	421.84
02/28/2017	4.22	421.84	426.06
03/31/2017	8.44	421.84	430.28

TOTAL TAXES DUE

\$421.84

Apply For Third Party Notification By: 11/01/2017

### CHECK BOX [ ] AND RETURN ENTIRE BILL FOR RECEIPT

Bill No. 000621 2017 TOWN & COUNTY TAXES 046000 45.002-1-2.8 RECEIVER'S STUB Mansfield Town of: Pay By: 01/31/2017 **Bank Code** 0.00 421.84 421.84 School: Catt-LV Central 02/28/2017 4.22 421.84 426.06 Property Address: Toad Hollow Rd (Co Rd 14) TOTAL TAXES DUE 03/31/2017 8.44 421.84 430.28 \$421.84

Meijer Edward Wilkinson Jill Bachman Straat 54 2596 JD The Hague The Netherlands,



\* For Fiscal Year 01/01/2017 to 12/31/2017

MAKE CHECKS PAYABLE TO:

\* Warrant Date 01/01/2017

Bill No. Sequence No. Page No.

000622

562 1 of 1

#### TO PAY IN PERSON

Betty Jane Horning, Collector Town of Mansfield 7691 Toad Hollow Rd Little Valley, NY 14755 716-938-9360 716-257-9288

Monday 9:30AM-3:30PM Thursday 5PM-8PM Saturday 9AM-1PM At Mansfield Town Hall 7691 Toad Hollow Rd

Meisner Robert J Meisner Karen 9045 Falls Rd West Falls, NY 14170

# SWIS S/B/L ADDRESS & LEGAL DESCRIPTION & CK DIGIT

55.001-1-4.7 046000 Address: Woodard Rd Town of: Mansfield Ellicottville Cent School:

NYS Tax & Finance School District Code:

314 - Rural vac<10 Roll Sect. 1 4.33

Parcel Acreage: Account No.

**Estimated State Aid:** 

**Bank Code** 

CNTY 21,300,484

TOWN 143,891

PROPERTY TAXPAYER'S BILL OF RIGHTS

The Total Assessed Value of this property is:

29,300 The Uniform Percentage of Value used to establish assessments in your municipality was: 100.00 The assessor estimates the Full Market Value of this property as of July 1, 2015 was: 29,300

If you feel your assessment is too high, you have the right to seek a reduction in the future. For further information, please talk to your assessor or go to www.cattco.org/real\_property. Please note that the period for filing complaints on the above assessment has passed.

Value Tax Purpose Full Value Estimate Value Exemption Exemption Tax Purpose Full Value Estimate

PROPERTY TAXES		% Change From	Taxable Assessed Value or Units	Rates per \$1000	
Taxing Purpose	Total Tax Levy	Prior Year		or per Unit	Tax Amount
County Tax - 2017	54,596,538	2.2	29,300.00	12.855235	376.66
Town Tax - 2017	609,801	10.4	29,300.00	5.099040	149.40
Evil Fire Protection TOTAL	24,291	0.0	29,300.00	.525293	15.39
If 65 or over, and this is your primary residence, you may be					
eligible for a Sr. Citizen exemption. You must apply by 3/1.					
For more information, call your assessor at 716/307-3959					

Property description(s): 11 04 07

PENALTY S	CHEDULE	Penalty/Interest	<u>Amount</u>	Total Due
Due By: 01/	31/2017	0.00	541.45	541.45
02/	/28/2017	5.41	541.45	546.86
03/	/31/2017	10.83	541.45	552.28

TOTAL TAXES DUE

\$541.45

Apply For Third Party Notification By: 11/01/2017

### CHECK BOX [ ] AND RETURN ENTIRE BILL FOR RECEIPT

Bill No. 000622 2017 TOWN & COUNTY TAXES 046000 55.001-1-4.7 RECEIVER'S STUB Mansfield Town of: Pay By: 01/31/2017 **Bank Code** 0.00 541.45 541.45 School: Ellicottville Cent 02/28/2017 5.41 541.45 546.86 Property Address: Woodard Rd TOTAL TAXES DUE 541.45 03/31/2017 10.83 552.28 \$541.45

Meisner Robert J Meisner Karen 9045 Falls Rd West Falls, NY 14170



\* For Fiscal Year 01/01/2017 to 12/31/2017

\* Warrant Date 01/01/2017

Bill No. Sequence No. Page No.

000623

563 1 of 1

# MAKE CHECKS PAYABLE TO:

Betty Jane Horning, Collector Town of Mansfield 7691 Toad Hollow Rd Little Valley, NY 14755 716-938-9360 716-257-9288

#### TO PAY IN PERSON

Monday 9:30AM-3:30PM Thursday 5PM-8PM Saturday 9AM-1PM At Mansfield Town Hall 7691 Toad Hollow Rd

Metzgar Gary J Metzgar Janet A 3333 Angle Rd

Orchard Park, NY 14127

# SWIS S/B/L ADDRESS & LEGAL DESCRIPTION & CK DIGIT

45.002-1-11.1 046000 Address: 7398 Barse Rd Town of: Mansfield Catt-LV Central School:

NYS Tax & Finance School District Code:

210 - 1 Family Res Roll Sect. 1 3.45

Parcel Acreage: Account No.

**Bank Code** 

**Estimated State Aid:** 

220,000

100.00

220,000

CNTY 21,300,484

TOWN 143,891

PROPERTY TAXPAYER'S BILL OF RIGHTS

The Total Assessed Value of this property is:

The Uniform Percentage of Value used to establish assessments in your municipality was: The assessor estimates the Full Market Value of this property as of July 1, 2015 was:

If you feel your assessment is too high, you have the right to seek a reduction in the future. For further information, please talk to your assessor or go to www.cattco.org/real\_property. Please note that the period for filing complaints

on the above assessment has passed.

For more information, call your assessor at 716/307-3959

Value Tax Purpose Full Value Estimate Value Exemption Exemption Tax Purpose Full Value Estimate

PROPERTY TAXE	<u>S</u>		% Change From	Taxable Assessed Value or Units	Rates per \$1000	
<b>Taxing Purpose</b>		Total Tax Levy	Prior Year	Tunus Tabbesseu Vuide 62 Cinus	or per Unit	Tax Amount
County Tax - 2017		54,596,538	2.2	220,000.00	12.855235	2,828.15
Town Tax - 2017		609,801	10.4	220,000.00	5.099040	1,121.79
Fire	TOTAL	55,000	1.0	220,000.00	1.249200	274.82
If 65 or over, and this is your primary residence, you may be						
eligible for a Sr. Citiz	en exemption.	You must apply by 3/1.				

Property description(s): 30 04 07

Penaity/Interest	Amount	<u> 1 otai Due</u>
0.00	4,224.76	4,224.76
42.25	4,224.76	4,267.01
84.50	4,224.76	4,309.26
	42.25	0.00     4,224.76       42.25     4,224.76

TOTAL TAXES DUE

\$4,224.76

Apply For Third Party Notification By: 11/01/2017

### CHECK BOX [ ] AND RETURN ENTIRE BILL FOR RECEIPT

Bill No. 000623 2017 TOWN & COUNTY TAXES 046000 45.002-1-11.1 RECEIVER'S STUB Mansfield Town of: Pay By: 01/31/2017 **Bank Code** 0.00 4,224,76 4,224,76 School: Catt-LV Central 02/28/2017 42.25 4,224.76 4,267.01 Property Address: 7398 Barse Rd TOTAL TAXES DUE 03/31/2017 84.50 4,224.76 4,309.26 \$4,224.76

Metzgar Gary J Metzgar Janet A 3333 Angle Rd Orchard Park, NY 14127



\* For Fiscal Year 01/01/2017 to 12/31/2017

\* Warrant Date 01/01/2017

Bill No. Sequence No.

000624 564

Page No.

1 of 1

# MAKE CHECKS PAYABLE TO:

Betty Jane Horning, Collector Town of Mansfield 7691 Toad Hollow Rd Little Valley, NY 14755 716-938-9360 716-257-9288

#### TO PAY IN PERSON

Monday 9:30AM-3:30PM Thursday 5PM-8PM Saturday 9AM-1PM At Mansfield Town Hall 7691 Toad Hollow Rd

# SWIS S/B/L ADDRESS & LEGAL DESCRIPTION & CK DIGIT

36.004-1-18 046000

Address: 7787 Otto-Maples Rd

Town of: Mansfield Ellicottville Cent School:

NYS Tax & Finance School District Code:

362,000

100.00

362,000

449 - Other Storag Roll Sect. 1

Parcel Acreage: 138.00 Account No.

**Estimated State Aid:** 

**Bank Code** 

CNTY 21,300,484

TOWN 143,891

Meyer Gregory L 7787 Maples Rd Little Valley, NY 14755

PROPERTY TAXPAYER'S BILL OF RIGHTS

The Total Assessed Value of this property is:

The Uniform Percentage of Value used to establish assessments in your municipality was:

The assessor estimates the Full Market Value of this property as of July 1, 2015 was:

If you feel your assessment is too high, you have the right to seek a reduction in the future. For further information, please talk to your assessor or go to www.cattco.org/real\_property. Please note that the period for filing complaints on the above assessment has passed.

Value Tax Purpose Full Value Estimate Value Exemption Exemption Tax Purpose Full Value Estimate CO/TOWN/SCH Vet War Ct 10,860 COUNTY/TOWN 10,860 Ag Dist

PROPERTY TAXE  Taxing Purpose	<u>S</u>	Total Tax Levy	% Change From <u>Prior Year</u>	Taxable Assessed Value or Units	Rates per \$1000 or per Unit	Tax Amount
County Tax - 2017		54,596,538	2.2	351,140.00	12.855235	4,513.99
Town Tax - 2017		609,801	10.4	351,140.00	5.099040	1,790.48
Fire	TOTAL	55,000	1.0	362,000.00	1.249200	452.21
If 65 or over, and this is your primary residence, you may be						
eligible for a Sr. Citizen exemption. You must apply by 3/1.						

MAY BE SUBJECT TO PAYMENT UNDER AG DIST LAW UNTIL 2020

For more information, call your assessor at 716/307-3959

Property description(s): 31 04 07

PENALTY SCHEDULE	Penalty/Interest	<u>Amount</u>	<u> 1 otai Due</u>
Due By: 01/31/2017	0.00	6,756.68	6,756.68
02/28/2017	67.57	6,756.68	6,824.25
03/31/2017	135.13	6,756.68	6,891.81

TOTAL TAXES DUE

\$6,756.68

Apply For Third Party Notification By: 11/01/2017

7787 Otto-Maples Rd

### CHECK BOX [ ] AND RETURN ENTIRE BILL FOR RECEIPT

2017 TOWN & COUNTY TAXES RECEIVER'S STUB Mansfield Town of: School: Ellicottville Cent

Pay By: 01/31/2017 02/28/2017

03/31/2017

0.00 67.57 135.13 6,756.68 6,756.68 6.756.68

6.756.68 6,824.25 6,891.81

Bill No. 000624 046000 36.004-1-18

**Bank Code** 

TOTAL TAXES DUE

\$6,756.68

Meyer Gregory L 7787 Maples Rd Little Valley, NY 14755

Property Address:



\* For Fiscal Year 01/01/2017 to 12/31/2017

\* Warrant Date 01/01/2017

Bill No. Sequence No.

000625 565

Page No. 1 of 1

### MAKE CHECKS PAYABLE TO:

Betty Jane Horning, Collector Town of Mansfield 7691 Toad Hollow Rd Little Valley, NY 14755 716-938-9360 716-257-9288

#### TO PAY IN PERSON

Monday 9:30AM-3:30PM Thursday 5PM-8PM Saturday 9AM-1PM At Mansfield Town Hall 7691 Toad Hollow Rd

# SWIS S/B/L ADDRESS & LEGAL DESCRIPTION & CK DIGIT

36.004-1-17 046000 Address: Otto-Maples Rd Town of: Mansfield Ellicottville Cent School:

NYS Tax & Finance School District Code:

105 - Vac farmland Roll Sect. 1 38.44

Parcel Acreage: Account No.

**Bank Code** 

CNTY 21,300,484 **Estimated State Aid:** 

26,200

TOWN 143,891

PROPERTY TAXPAYER'S BILL OF RIGHTS

Meyer Gregory Lee

7787 Maples Rd Little Valley, NY 14755

The Total Assessed Value of this property is:

The Uniform Percentage of Value used to establish assessments in your municipality was: 100.00 The assessor estimates the Full Market Value of this property as of July 1, 2015 was: 26,200

If you feel your assessment is too high, you have the right to seek a reduction in the future. For further information, please talk to your assessor or go to www.cattco.org/real\_property. Please note that the period for filing complaints on the above assessment has passed.

Value Tax Purpose Full Value Estimate Value Exemption Exemption Tax Purpose Full Value Estimate Ag Dist 2,967 CO/TOWN/SCH 2,967

PROPERTY TAXE	<u>S</u>		% Change From	Taxable Assessed Value or Units	Rates per \$1000		
Taxing Purpose		Total Tax Levy	Prior Year		or per Unit	Tax Amount	
County Tax - 2017		54,596,538	2.2	23,233.00	12.855235	298.67	
Town Tax - 2017		609,801	10.4	23,233.00	5.099040	118.47	
Fire	TOTAL	55,000	1.0	26,200.00	1.249200	32.73	
If 65 or over, and this is your primary residence, you may be							
eligible for a Sr. Citizen exemption. You must apply by 3/1.							

MAY BE SUBJECT TO PAYMENT UNDER AG DIST LAW UNTIL 2020

For more information, call your assessor at 716/307-3959

Property description(s): 32 04 07

PENALTY SCHED	ULE <u>Penaity/Interest</u>	<u>Amount</u>	Total Due
Due By: 01/31/2017	0.00	449.87	449.87
02/28/2017	4.50	449.87	454.37
03/31/2017	9.00	449.87	458.87

TOTAL TAXES DUE

\$449.87

Apply For Third Party Notification By: 11/01/2017

### CHECK BOX [ ] AND RETURN ENTIRE BILL FOR RECEIPT

Bill No. 000625 2017 TOWN & COUNTY TAXES 046000 RECEIVER'S STUB 36.004-1-17 Mansfield Town of: Pay By: 01/31/2017 **Bank Code** 0.00 449.87 449.87 School: Ellicottville Cent 02/28/2017 4.50 449.87 454.37 Property Address: TOTAL TAXES DUE Otto-Maples Rd 03/31/2017 9.00 449.87 458.87 \$449.87

Meyer Gregory Lee 7787 Maples Rd Little Valley, NY 14755



\* For Fiscal Year 01/01/2017 to 12/31/2017

\* Warrant Date 01/01/2017

Bill No. Sequence No.

000626 566

Page No.

1 of 1

#### MAKE CHECKS PAYABLE TO:

Betty Jane Horning, Collector Town of Mansfield 7691 Toad Hollow Rd Little Valley, NY 14755 716-938-9360 716-257-9288

#### TO PAY IN PERSON

Monday 9:30AM-3:30PM Thursday 5PM-8PM Saturday 9AM-1PM At Mansfield Town Hall 7691 Toad Hollow Rd

# SWIS S/B/L ADDRESS & LEGAL DESCRIPTION & CK DIGIT

36.004-1-26 046000 Address: Cross Rd Town of: Mansfield Catt-LV Central School:

NYS Tax & Finance School District Code:

11,200

100.00

11,200

314 - Rural vac<10 Roll Sect. 1 9.19

Parcel Acreage: Account No.

**Bank Code** 

**Estimated State Aid:** 

CNTY 21,300,484

TOWN 143,891

# PROPERTY TAXPAYER'S BILL OF RIGHTS

Meyer Gregory Lee

7787 Otto-Maples Rd Little Valley, NY 14755

The Total Assessed Value of this property is:

The Uniform Percentage of Value used to establish assessments in your municipality was:

The assessor estimates the Full Market Value of this property as of July 1, 2015 was:

If you feel your assessment is too high, you have the right to seek a reduction in the future. For further information, please talk to your assessor or go to www.cattco.org/real\_property. Please note that the period for filing complaints on the above assessment has passed.

Value Tax Purpose Full Value Estimate Value Exemption Exemption Tax Purpose Full Value Estimate Ag Dist 6,508 CO/TOWN/SCH 6,508

PROPERTY TA  Taxing Purpose		Total Tax Levy	% Change From <u>Prior Year</u>	Taxable Assessed Value or Units	Rates per \$1000 or per Unit	Tax Amount
County Tax - 201	17	54,596,538	2.2	4,692.00	12.855235	60.32
Town Tax - 2017	7	609,801	10.4	4,692.00	5.099040	23.92
Fire	TOTAL	55,000	1.0	11,200.00	1.249200	13.99
If 65 or over, and	l this is your prima	ry residence, you may be				
eligible for a Sr. (	Citizen exemption	You must apply by 3/1.				

MAY BE SUBJECT TO PAYMENT UNDER AG DIST LAW UNTIL 2020

For more information, call your assessor at 716/307-3959

Property description(s): 31 04 07

Penaity/Interest	<u>Amount</u>	<u> 1 otal Due</u>
0.00	98.23	98.23
0.98	98.23	99.21
1.96	98.23	100.19
	<b>0.00</b> 0.98	0.00         98.23           0.98         98.23

TOTAL TAXES DUE

\$98.23

000626

36.004-1-26

Apply For Third Party Notification By: 11/01/2017

### CHECK BOX [ ] AND RETURN ENTIRE BILL FOR RECEIPT

2017 TOWN & COUNTY TAXES RECEIVER'S STUB Mansfield Town of: Pay By: 01/31/2017 School: Catt-LV Central 02/28/2017 Property Address: Cross Rd

0.00 98.23 98.23 0.98 98.23 99.21 03/31/2017 1.96 98.23 100.19

TOTAL TAXES DUE \$98.23

Bill No.

046000

**Bank Code** 

Meyer Gregory Lee 7787 Otto-Maples Rd Little Valley, NY 14755



\* For Fiscal Year 01/01/2017 to 12/31/2017

\* Warrant Date 01/01/2017

Bill No. Sequence No.

000628

Page No. 1 of 1

567

#### MAKE CHECKS PAYABLE TO:

Betty Jane Horning, Collector Town of Mansfield 7691 Toad Hollow Rd Little Valley, NY 14755 716-938-9360 716-257-9288

#### TO PAY IN PERSON

Monday 9:30AM-3:30PM Thursday 5PM-8PM Saturday 9AM-1PM At Mansfield Town Hall 7691 Toad Hollow Rd

SWIS S/B/L ADDRESS & LEGAL DESCRIPTION & CK DIGIT

54.002-1-11.23 046000 Address: 14 Dublin Ter Town of: Mansfield Catt-LV Central School:

NYS Tax & Finance School District Code:

210 - 1 Family Res Roll Sect. 1 1.23

Parcel Acreage: Account No.

**Bank Code** 

CNTY 21,300,484 **Estimated State Aid:** 

156,400

100.00

156,400

TOWN 143,891

PROPERTY TAXPAYER'S BILL OF RIGHTS

Mevers Heather A.

39 Grandview Ave Lakewood, NY 14750

The Total Assessed Value of this property is:

For more information, call your assessor at 716/307-3959

The Uniform Percentage of Value used to establish assessments in your municipality was:

The assessor estimates the Full Market Value of this property as of July 1, 2015 was:

If you feel your assessment is too high, you have the right to seek a reduction in the future. For further information, please talk to your assessor or go to www.cattco.org/real\_property. Please note that the period for filing complaints on the above assessment has passed.

Value Tax Purpose Full Value Estimate Value Exemption Exemption Tax Purpose Full Value Estimate

PROPERTY TAXES Taxing Purpose	Total Tax Levy	% Change From Prior Year	Taxable Assessed Value or Units	Rates per \$1000 or per Unit	Tax Amount		
Turning Turnouv	10441 1441 2501 3	11101 1011		or per cine	2 40.1 12210 4221		
County Tax - 2017	54,596,538	2.2	156,400.00	12.855235	2,010.56		
Town Tax - 2017	609,801	10.4	156,400.00	5.099040	797.49		
L.v. Fire Protection TOTAL	21,500	0.0	156,400.00	.696210	108.89		
If 65 or over, and this is your primary residence, you may be							
eligible for a Sr. Citizen exemption. You must apply by 3/1.							

Property description(s): 34 04 07

PENALTY SCHEDULE	Penaity/Interest	<u>Amount</u>	Total Due
Due By: 01/31/2017	0.00	2,916.94	2,916.94
02/28/2017	29.17	2,916.94	2,946.11
03/31/2017	58.34	2,916.94	2,975.28

TOTAL TAXES DUE

\$2,916.94

Apply For Third Party Notification By: 11/01/2017

### CHECK BOX [ ] AND RETURN ENTIRE BILL FOR RECEIPT

Bill No. 000628 2017 TOWN & COUNTY TAXES 046000 54.002-1-11.23 RECEIVER'S STUB Mansfield Town of: Pay By: 01/31/2017 **Bank Code** 0.00 2,916,94 2,916,94 School: Catt-LV Central 02/28/2017 29.17 2,916.94 2,946.11 Property Address: 14 Dublin Ter TOTAL TAXES DUE 03/31/2017 58.34 2,916.94 2,975.28 \$2,916.94

Meyers Heather A. 39 Grandview Ave Lakewood, NY 14750



\* For Fiscal Year 01/01/2017 to 12/31/2017

\* Warrant Date 01/01/2017

Bill No. Sequence No.

000629 568

Page No.

1 of 1

### MAKE CHECKS PAYABLE TO:

Betty Jane Horning, Collector Town of Mansfield 7691 Toad Hollow Rd Little Valley, NY 14755 716-938-9360 716-257-9288

#### TO PAY IN PERSON

Monday 9:30AM-3:30PM Thursday 5PM-8PM Saturday 9AM-1PM At Mansfield Town Hall 7691 Toad Hollow Rd

Miller Donald W Miller Wanda J 3065 Bayview Ave North York Ontario, Canada

M2K1G1

# SWIS S/B/L ADDRESS & LEGAL DESCRIPTION & CK DIGIT

55.001-2-25 046000 Address: 7020 Nys Rte 242

Town of: Mansfield Ellicottville Cent School:

NYS Tax & Finance School District Code:

130,000

100.00

130,000

210 - 1 Family Res Roll Sect. 1

Parcel Acreage: 2.65 Account No.

**Bank Code** 

**Estimated State Aid:** 

CNTY 21,300,484

TOWN 143,891

PROPERTY TAXPAYER'S BILL OF RIGHTS

The Total Assessed Value of this property is:

For more information, call your assessor at 716/307-3959

The Uniform Percentage of Value used to establish assessments in your municipality was: The assessor estimates the Full Market Value of this property as of July 1, 2015 was:

If you feel your assessment is too high, you have the right to seek a reduction in the future. For further information, please talk to your assessor or go to www.cattco.org/real\_property. Please note that the period for filing complaints on the above assessment has passed.

Value Tax Purpose Full Value Estimate Value Exemption Exemption Tax Purpose Full Value Estimate

PROPERTY TAXES Taxing Purpose	Total Tax Levy	% Change From Prior Year	<b>Taxable Assessed Value or Units</b>	Rates per \$1000 or per Unit	Tax Amount	
Taxing Ful pose	Total Tax Levy	riioi ieai		or per cint	1 ax Amount	
County Tax - 2017	54,596,538	2.2	130,000.00	12.855235	1,671.18	
Town Tax - 2017	609,801	10.4	130,000.00	5.099040	662.88	
Evil Fire Protection TOTAL	24,291	0.0	130,000.00	.525293	68.29	
If 65 or over, and this is your primary residence, you may be						
eligible for a Sr. Citizen exemp	tion. You must apply by 3/1.					

Property description(s): 02 04 07

Penalty/Interest	<u>Amount</u>	Total Due
0.00	2,402.35	2,402.35
24.02	2,402.35	2,426.37
48.05	2,402.35	2,450.40
	<b>0.00</b> 24.02	0.00         2,402.35           24.02         2,402.35

TOTAL TAXES DUE

\$2,402.35

Apply For Third Party Notification By: 11/01/2017

### CHECK BOX [ ] AND RETURN ENTIRE BILL FOR RECEIPT

Bill No. 000629 2017 TOWN & COUNTY TAXES 046000 RECEIVER'S STUB 55.001-2-25 Mansfield Town of: Pay By: 01/31/2017 **Bank Code** 0.00 2,402.35 2,402.35 School: Ellicottville Cent 02/28/2017 24.02 2,402.35 2,426.37 Property Address: TOTAL TAXES DUE 7020 Nys Rte 242 03/31/2017 48.05 2,402.35 2,450.40 \$2,402.35

Miller Donald W Miller Wanda J 3065 Bayview Ave North York Ontario, Canada M2K1G1



\* For Fiscal Year 01/01/2017 to 12/31/2017

Bill No. Sequence No.

000630 569

Page No.

1 of 1

MAKE CHECKS PAYABLE TO:

\* Warrant Date 01/01/2017

Betty Jane Horning, Collector Town of Mansfield 7691 Toad Hollow Rd Little Valley, NY 14755 716-938-9360 716-257-9288

#### TO PAY IN PERSON

Monday 9:30AM-3:30PM Thursday 5PM-8PM Saturday 9AM-1PM At Mansfield Town Hall 7691 Toad Hollow Rd

45.001-2-6.3 046000

Address: 7437 Jersey Hollow Rd

Town of: Mansfield Catt-LV Central School:

NYS Tax & Finance School District Code:

47,700

SWIS S/B/L ADDRESS & LEGAL DESCRIPTION & CK DIGIT

210 - 1 Family Res Roll Sect. 1

Parcel Acreage:

4.75

Account No.

**Bank Code** 

**Estimated State Aid:** 

CNTY 21,300,484

TOWN 143,891

PROPERTY TAXPAYER'S BILL OF RIGHTS

Miller Emma A

7437 Jersey Hollow Rd

Little Valley, NY 14755

Miller Abe D

The Total Assessed Value of this property is:

The Uniform Percentage of Value used to establish assessments in your municipality was: 100.00 The assessor estimates the Full Market Value of this property as of July 1, 2015 was: 47,700

If you feel your assessment is too high, you have the right to seek a reduction in the future. For further information, please talk to your assessor or go to www.cattco.org/real\_property. Please note that the period for filing complaints

on the above assessment has passed.

For more information, call your assessor at 716/307-3959

Value Tax Purpose Full Value Estimate Value Exemption Exemption Tax Purpose Full Value Estimate

PROPERTY TAXES			% Change From	Taxable Assessed Value or Units	Rates per \$1000	
Taxing Purpose		Total Tax Levy	Prior Year		or per Unit	Tax Amount
County Tax - 2017		54,596,538	2.2	47,700.00	12.855235	613.19
Town Tax - 2017		609,801	10.4	47,700.00	5.099040	243.22
Fire	TOTAL	55,000	1.0	47,700.00	1.249200	59.59
If 65 or over, and this i	is your primar	y residence, you may be				
eligible for a Sr. Citizer	n exemption.	You must apply by 3/1.				

PENALTY SCHEDULE	Penalty/Interest	<b>Amount</b>	<b>Total Due</b>	TOTAL TAXES DUE
Due By: 01/31/2017	0.00	916.00	916.00	TOTAL TAXES DUE
02/28/2017	9.16	916.00	925.16	
03/31/2017	18 32	916.00	934 32	

\$916.00

Apply For Third Party Notification By: 11/01/2017

CHECK BOX [ ] AND RETURN ENTIRE BILL FOR RECEIPT

Bill No. 000630 2017 TOWN & COUNTY TAXES 046000 45.001-2-6.3 RECEIVER'S STUB Mansfield Town of: Pay By: 01/31/2017 **Bank Code** 0.00 916.00 916.00 School: Catt-LV Central 02/28/2017 9.16 916.00 925.16 Property Address: TOTAL TAXES DUE 7437 Jersey Hollow Rd 03/31/2017 18.32 916.00 934.32 \$916.00

Miller Emma A Miller Abe D 7437 Jersey Hollow Rd Little Valley, NY 14755



\* For Fiscal Year 01/01/2017 to 12/31/2017

\* Warrant Date 01/01/2017

Bill No. Sequence No.

000632 570

Page No.

1 of 1

### MAKE CHECKS PAYABLE TO:

Betty Jane Horning, Collector Town of Mansfield 7691 Toad Hollow Rd Little Valley, NY 14755 716-938-9360 716-257-9288

#### TO PAY IN PERSON

Monday 9:30AM-3:30PM Thursday 5PM-8PM Saturday 9AM-1PM At Mansfield Town Hall 7691 Toad Hollow Rd

# SWIS S/B/L ADDRESS & LEGAL DESCRIPTION & CK DIGIT

45.004-1-5.5 046000 Address: Meacham Hill Rd Town of: Mansfield Ellicottville Cent School:

NYS Tax & Finance School District Code:

32,500

100.00

32,500

323 - Vacant rural Roll Sect. 1

31.90

Parcel Acreage: Account No.

**Estimated State Aid:** 

**Bank Code** 

CNTY 21,300,484

TOWN 143,891

# PROPERTY TAXPAYER'S BILL OF RIGHTS

Miller James Sr

8175 Meacham Hill Rd

Salamanca, NY 14779

Miller Patrici

The Total Assessed Value of this property is:

The Uniform Percentage of Value used to establish assessments in your municipality was: The assessor estimates the Full Market Value of this property as of July 1, 2015 was:

If you feel your assessment is too high, you have the right to seek a reduction in the future. For further information, please talk to your assessor or go to www.cattco.org/real\_property. Please note that the period for filing complaints

on the above assessment has passed. Value Tax Purpose Full Value Estimate Value Exemption Exemption Tax Purpose Full Value Estimate

PROPERTY TAXE Taxing Purpose	<u>S</u>	Total Tay Lawy	% Change From	Taxable Assessed Value or Units	Rates per \$1000	Toy Amount
raxing rurpose		Total Tax Levy	<u>Prior Year</u>		<u>or per Unit</u>	Tax Amount
County Tax - 2017		54,596,538	2.2	32,500.00	12.855235	417.80
Town Tax - 2017		609,801	10.4	32,500.00	5.099040	165.72
Fire	TOTAL	55,000	1.0	32,500.00	1.249200	40.60
If 65 or over, and this is your primary residence, you may be						
eligible for a Sr. Citiz	zen exemption	. You must apply by 3/1.				
For more information, call your assessor at 716/307-3959						

Property description(s): 44 04 07

PENALTY SCHEDULE	Penalty/Interest	Amount	Total Due
Due By: 01/31/2017	0.00	624.12	624.12
02/28/2017	6.24	624.12	630.36
03/31/2017	12.48	624.12	636.60

TOTAL TAXES DUE

\$624.12

Apply For Third Party Notification By: 11/01/2017

# CHECK BOX [ ] AND RETURN ENTIRE BILL FOR RECEIPT

Bill No. 000632 2017 TOWN & COUNTY TAXES 046000 45.004-1-5.5 RECEIVER'S STUB Mansfield Town of: Pay By: 01/31/2017 **Bank Code** 0.00 624.12 624.12 School: Ellicottville Cent 02/28/2017 6.24 624.12 630.36 Property Address: Meacham Hill Rd TOTAL TAXES DUE 624.12 03/31/2017 12.48 636.60 \$624.12

Miller James Sr Miller Patrici 8175 Meacham Hill Rd Salamanca, NY 14779



\* For Fiscal Year 01/01/2017 to 12/31/2017

\* Warrant Date 01/01/2017

Bill No. Sequence No. Page No.

000633 571

1 of 1

#### MAKE CHECKS PAYABLE TO:

Betty Jane Horning, Collector Town of Mansfield 7691 Toad Hollow Rd Little Valley, NY 14755 716-938-9360 716-257-9288

#### TO PAY IN PERSON

Monday 9:30AM-3:30PM Thursday 5PM-8PM Saturday 9AM-1PM At Mansfield Town Hall 7691 Toad Hollow Rd

# SWIS S/B/L ADDRESS & LEGAL DESCRIPTION & CK DIGIT

46.003-1-30 046000

Address: 6643 Hencoop Hollow Rd

Town of: Mansfield Ellicottville Cent School:

NYS Tax & Finance School District Code:

210 - 1 Family Res Roll Sect. 1

1.85

Parcel Acreage: Account No.

**Bank Code** 

CNTY 21,300,484 **Estimated State Aid:** 

126,300

100.00

126,300

TOWN 143,891

196 South Broadway Geneva, OH 44041

Miller Joseph H

PROPERTY TAXPAYER'S BILL OF RIGHTS

The Total Assessed Value of this property is:

For more information, call your assessor at 716/307-3959

The Uniform Percentage of Value used to establish assessments in your municipality was: The assessor estimates the Full Market Value of this property as of July 1, 2015 was:

If you feel your assessment is too high, you have the right to seek a reduction in the future. For further information, please talk to your assessor or go to www.cattco.org/real\_property. Please note that the period for filing complaints on the above assessment has passed.

Value Tax Purpose Full Value Estimate Value Exemption Exemption Tax Purpose Full Value Estimate

PROPERTY TAXES Taxing Purpose	Total Tax Levy	% Change From Prior Year	<b>Taxable Assessed Value or Units</b>	Rates per \$1000 or per Unit	Tax Amount
Taxing Turpose	Total Tax Levy	THUI Tear		or per cint	1 ax Amount
County Tax - 2017	54,596,538	2.2	126,300.00	12.855235	1,623.62
Town Tax - 2017	609,801	10.4	126,300.00	5.099040	644.01
Evil Fire Protection TOTAL	24,291	0.0	126,300.00	.525293	66.34
If 65 or over, and this is your primar	ry residence, you may be				
eligible for a Sr. Citizen exemption.	You must apply by 3/1.				

Property description(s): 11 04 07

renaity/interest	Amount	Total Due
0.00	2,333.97	2,333.97
23.34	2,333.97	2,357.31
46.68	2,333.97	2,380.65
	<b>0.00</b> 23.34	0.00     2,333.97       23.34     2,333.97

TOTAL TAXES DUE

\$2,333.97

Apply For Third Party Notification By: 11/01/2017

### CHECK BOX [ ] AND RETURN ENTIRE BILL FOR RECEIPT

Bill No. 000633 2017 TOWN & COUNTY TAXES 046000 RECEIVER'S STUB 46.003-1-30 Mansfield Town of: Pay By: 01/31/2017 **Bank Code** 0.00 2.333.97 2,333,97 School: Ellicottville Cent 02/28/2017 23.34 2,333.97 2,357.31 Property Address: TOTAL TAXES DUE 6643 Hencoop Hollow Rd 03/31/2017 46.68 2,380.65 2.333.97 \$2,333.97

Miller Joseph H 196 South Broadway Geneva, OH 44041



\* For Fiscal Year 01/01/2017 to 12/31/2017

Miller Levi A

Miller Ada Y

14725-9782

PROPERTY TAXPAYER'S BILL OF RIGHTS

For more information, call your assessor at 716/307-3959

11439 Seager Hill Rd

Conewango Valley, NY

\* Warrant Date 01/01/2017

Bill No. Sequence No.

000634 572

Page No. 1 of 1

### MAKE CHECKS PAYABLE TO:

Betty Jane Horning, Collector Town of Mansfield 7691 Toad Hollow Rd Little Valley, NY 14755 716-938-9360 716-257-9288

#### TO PAY IN PERSON

Monday 9:30AM-3:30PM Thursday 5PM-8PM Saturday 9AM-1PM At Mansfield Town Hall 7691 Toad Hollow Rd SWIS S/B/L ADDRESS & LEGAL DESCRIPTION & CK DIGIT

04600036.003-2-19.5Address:West Hill RdTown of:MansfieldSchool:Catt-LV Central

NYS Tax & Finance School District Code:

105 - Vac farmland Roll Sect. 1
Parcel Acreage: 24.45

Parcel Acreage:

Bank Code

Account No. 1165

bank couc

Estimated State Aid: CNTY 21,300,484

TOWN 143,891

The Total Assessed Value of this property is:

24,500
The Uniform Percentage of Value used to establish assessments in your municipality was:

100.00
The assessor estimates the Full Market Value of this property as of July 1, 2015 was:

24,500

If you feel your assessment is too high, you have the right to seek a reduction in the future. For further information, please talk to your assessor or go to www.cattco.org/real\_property. Please note that the period for filing complaints on the above assessment has passed.

<u>Exemption</u> <u>Value</u> <u>Tax Purpose</u> <u>Full Value Estimate</u> <u>Exemption</u> <u>Value</u> <u>Tax Purpose</u> <u>Full Value Estimate</u>

PROPERTY TA Taxing Purpose		Total Tax Levy	% Change From <u>Prior Year</u>	Taxable Assessed Value or Units	Rates per \$1000 or per Unit	Tax Amount
County Tax - 20	17	54,596,538	2.2	24,500.00	12.855235	314.95
Town Tax - 2017	7	609,801	10.4	24,500.00	5.099040	124.93
Fire	TOTAL	55,000	1.0	24,500.00	1.249200	30.61
If 65 or over, and	d this is your prima	ry residence, you may be				
eligible for a Sr	Citizen exemption	You must apply by 3/1				

PENALTY SCHEDULE	Penalty/Interest	<b>Amount</b>	<b>Total Due</b>	TOTAL TAVES DIE
Due By: 01/31/2017	0.00	470.49	470.49	TOTAL TAXES DUE
02/28/2017	4.70	470.49	475.19	
03/31/2017	9.41	470.49	479.90	

\$470.49

Apply For Third Party Notification By: 11/01/2017

Taxes paid by \_\_\_\_\_CA CF

### CHECK BOX [ ] AND RETURN ENTIRE BILL FOR RECEIPT

Bill No. 000634 2017 TOWN & COUNTY TAXES 046000 36.003-2-19.5 RECEIVER'S STUB Mansfield Town of: Pay By: 01/31/2017 **Bank Code** 0.00 470.49 470.49 School: Catt-LV Central 02/28/2017 4.70 470.49 475.19 Property Address: West Hill Rd TOTAL TAXES DUE 470.49 479.90 03/31/2017 9.41 \$470.49

Miller Levi A Miller Ada Y 11439 Seager Hill Rd Conewango Valley, NY 14725-9782



\* For Fiscal Year 01/01/2017 to 12/31/2017

\* Warrant Date 01/01/2017

Bill No. Sequence No. Page No.

000635

573 1 of 1

# MAKE CHECKS PAYABLE TO:

Betty Jane Horning, Collector Town of Mansfield 7691 Toad Hollow Rd Little Valley, NY 14755 716-938-9360 716-257-9288

#### TO PAY IN PERSON

Monday 9:30AM-3:30PM Thursday 5PM-8PM Saturday 9AM-1PM At Mansfield Town Hall 7691 Toad Hollow Rd

Milliman Lyle 14 Garland St

New Windsor, NY 12553

# SWIS S/B/L ADDRESS & LEGAL DESCRIPTION & CK DIGIT

54.002-1-39.1 046000 Address: Crandall Rd Town of: Mansfield Catt-LV Central School:

NYS Tax & Finance School District Code:

96,400

100.00

96,400

311 - Res vac land Roll Sect. 1 119.25

Parcel Acreage: 0091

Account No.

**Estimated State Aid:** 

**Bank Code** 

CNTY 21,300,484

TOWN 143,891

### PROPERTY TAXPAYER'S BILL OF RIGHTS

The Total Assessed Value of this property is:

The Uniform Percentage of Value used to establish assessments in your municipality was:

The assessor estimates the Full Market Value of this property as of July 1, 2015 was:

If you feel your assessment is too high, you have the right to seek a reduction in the future. For further information, please talk to your assessor or go to www.cattco.org/real\_property. Please note that the period for filing complaints on the above assessment has passed.

Value Tax Purpose Full Value Estimate Value Exemption Exemption Tax Purpose Full Value Estimate

PROPERTY TAXES		% Change From	Taxable Assessed Value or Units	Rates per \$1000	
Taxing Purpose	Total Tax Levy	Prior Year		<u>or per Unit</u>	Tax Amount
County Tax - 2017	54,596,538	2.2	96,400.00	12.855235	1,239.24
Town Tax - 2017	609,801	10.4	96,400.00	5.099040	491.55
L.v. Fire Protection To	OTAL 21,500	0.0	96,400.00	.696210	67.11
If 65 or over, and this is y	your primary residence, you may be				
eligible for a Sr. Citizen e	exemption. You must apply by 3/1.				
For more information, cal	ll your assessor at 716/307-3959				

Property description(s): 21 04 07

Penalty/Interest	Amount	<u> 1 otal Due</u>
0.00	1,797.90	1,797.90
17.98	1,797.90	1,815.88
35.96	1,797.90	1,833.86
	<b>0.00</b> 17.98	<b>0.00 1,797.90</b> 17.98 1,797.90

TOTAL TAXES DUE

\$1,797.90

Apply For Third Party Notification By: 11/01/2017

### CHECK BOX [ ] AND RETURN ENTIRE BILL FOR RECEIPT

Mansfield Town of: School: Catt-LV Central Property Address: Crandall Rd

RECEIVER'S STUB Pay By: 01/31/2017 02/28/2017 03/31/2017

0.00 1,797,90 17.98 1,797.90 35.96 1,797.90

2017 TOWN & COUNTY TAXES

1,797.90 1,815.88 1,833.86

Bill No. 000635 046000 54.002-1-39.1

**Bank Code** 

TOTAL TAXES DUE

\$1,797.90

Milliman Lyle 14 Garland St New Windsor, NY 12553



\* For Fiscal Year 01/01/2017 to 12/31/2017

\* Warrant Date 01/01/2017

Bill No. Sequence No.

000636 574

Page No. 1 of 1

# MAKE CHECKS PAYABLE TO:

Betty Jane Horning, Collector Town of Mansfield 7691 Toad Hollow Rd Little Valley, NY 14755 716-938-9360 716-257-9288

#### TO PAY IN PERSON

Monday 9:30AM-3:30PM Thursday 5PM-8PM Saturday 9AM-1PM At Mansfield Town Hall 7691 Toad Hollow Rd

Minner Leo A Minner Barbara T 98 Washington St Cattaraugus, NY 14719

# SWIS S/B/L ADDRESS & LEGAL DESCRIPTION & CK DIGIT

54.001-3-8 046000 Address: Kahler Hill Rd Town of: Mansfield Catt-LV Central School:

NYS Tax & Finance School District Code:

323 - Vacant rural Roll Sect. 1

70.34

Parcel Acreage:

49,700

100.00

49,700

Account No.

**Estimated State Aid:** 

**Bank Code** 

CNTY 21,300,484

TOWN 143,891

### PROPERTY TAXPAYER'S BILL OF RIGHTS

The Total Assessed Value of this property is:

For more information, call your assessor at 716/307-3959

The Uniform Percentage of Value used to establish assessments in your municipality was: The assessor estimates the Full Market Value of this property as of July 1, 2015 was:

If you feel your assessment is too high, you have the right to seek a reduction in the future. For further information, please talk to your assessor or go to www.cattco.org/real\_property. Please note that the period for filing complaints on the above assessment has passed.

Value Tax Purpose Full Value Estimate Value Exemption Exemption Tax Purpose Full Value Estimate

PROPERTY TAXES	m ( 1m ) T	% Change From	Taxable Assessed Value or Units	Rates per \$1000	T
<u>Taxing Purpose</u>	Total Tax Levy	<u>Prior Year</u>		<u>or per Unit</u>	Tax Amount
County Tax - 2017	54,596,538	2.2	49,700.00	12.855235	638.91
Town Tax - 2017	609,801	10.4	49,700.00	5.099040	253.42
L.v. Fire Protection TOTAL	21,500	0.0	49,700.00	.696210	34.60
If 65 or over, and this is your prima	ry residence, you may be				
eligible for a Sr. Citizen exemption.	You must apply by 3/1.				

Property description(s): 49 04 07

Penalty/Interest	Amount	<u> 1 otal Due</u>
0.00	926.93	926.93
9.27	926.93	936.20
18.54	926.93	945.47
	<b>0.00</b> 9.27	0.00         926.93           9.27         926.93

TOTAL TAXES DUE

\$926.93

Apply For Third Party Notification By: 11/01/2017

### CHECK BOX [ ] AND RETURN ENTIRE BILL FOR RECEIPT

Bill No. 000636 2017 TOWN & COUNTY TAXES 046000 RECEIVER'S STUB 54.001-3-8 Mansfield Town of: Pay By: 01/31/2017 **Bank Code** 0.00 926.93 926.93 School: Catt-LV Central 02/28/2017 9.27 926.93 936.20 Property Address: Kahler Hill Rd TOTAL TAXES DUE 03/31/2017 18.54 926.93 945.47 \$926.93

Minner Leo A Minner Barbara T 98 Washington St Cattaraugus, NY 14719



\* For Fiscal Year 01/01/2017 to 12/31/2017

\* Warrant Date 01/01/2017

Bill No. Sequence No. Page No. 000637 575

575 1 of 1

SWIS S/B/L ADDRESS & LEGAL DESCRIPTION & CK DIGIT

MAKE CHECKS PAYABLE TO:

Betty Jane Horning, Collector Town of Mansfield 7691 Toad Hollow Rd Little Valley, NY 14755 716-938-9360 716-257-9288 TO PAY IN PERSON

Monday 9:30AM-3:30PM Thursday 5PM-8PM Saturday 9AM-1PM At Mansfield Town Hall 7691 Toad Hollow Rd

School: Catt-LV Central

NYS Tax & Finance School District Code:

Toad Hollow Rd (Off)

314 - Rural vac<10 **Roll Sect.** 1 **Parcel Acreage:** 4.57

Parcel Acreage: Account No. 0492

45.014-1-3

Mansfield

Bank Code

046000

Address:

Town of:

CNTY 21,300,484

PROPERTY TAXPAYER'S BILL OF RIGHTS

Minnick Patrick James

1889 Willow Ave Niagara Falls, NY 14305

The Total Assessed Value of this property is:

Estimated State Aid: 6,600

TOWN 143,891

The **Uniform Percentage of Value** used to establish assessments in your municipality was: 100.00
The assessor estimates the **Full Market Value** of this property **as of July 1, 2015 was:** 6,600

If you feel your assessment is too high, you have the right to seek a reduction in the future. For further information, please talk to your assessor or go to www.cattco.org/real\_property. Please note that the period for filing complaints

on the above assessment has passed.

**Exemption** Value Tax Purpose Full Value Estimate **Exemption** Value Tax Purpose Full Value Estimate

PROPERTY TAXES			% Change From	Taxable Assessed Value or Units	Rates per \$1000	
Taxing Purpose		Total Tax Levy	Prior Year		or per Unit	Tax Amount
County Tax - 2017		54,596,538	2.2	6,600.00	12.855235	84.84
Town Tax - 2017		609,801	10.4	6,600.00	5.099040	33.65
L.v. Fire Protection	TOTAL	21,500	0.0	6,600.00	.696210	4.59
If 65 or over, and this is	s your primai	ry residence, you may be				
eligible for a Sr. Citizer	n exemption.	You must apply by 3/1.				
For more information, o	call your asse	essor at 716/307-3959				

Property description(s): 60 04 07 Indian Village Sub Div

PENALTY SCHEDULE	Penalty/Interest	<b>Amount</b>	<b>Total Due</b>
Due By: 01/31/2017	0.00	123.08	123.08
02/28/2017	1.23	123.08	124.31
03/31/2017	2.46	123.08	125.54

TOTAL TAXES DUE

\$123.08

Apply For Third Party Notification By: 11/01/2017

Taxes paid by \_\_\_\_\_CA CH

#### CHECK BOX [ ] AND RETURN ENTIRE BILL FOR RECEIPT

Bill No. 000637 2017 TOWN & COUNTY TAXES 046000 RECEIVER'S STUB 45.014-1-3 Mansfield Town of: Pay By: 01/31/2017 **Bank Code** 0.00 123.08 123.08 School: Catt-LV Central 02/28/2017 1.23 123.08 124.31 Property Address: Toad Hollow Rd (Off) TOTAL TAXES DUE 03/31/2017 2.46 123.08 125.54 \$123.08

Minnick Patrick James 1889 Willow Ave Niagara Falls, NY 14305



\* For Fiscal Year 01/01/2017 to 12/31/2017

Bill No. Sequence No.

000638 576

Page No.

1 of 1

\* Warrant Date 01/01/2017

#### MAKE CHECKS PAYABLE TO:

Betty Jane Horning, Collector Town of Mansfield 7691 Toad Hollow Rd Little Valley, NY 14755 716-938-9360 716-257-9288

#### TO PAY IN PERSON

Monday 9:30AM-3:30PM Thursday 5PM-8PM Saturday 9AM-1PM At Mansfield Town Hall 7691 Toad Hollow Rd

Minnick Patrick James 1889 Willow Ave Niagara Falls, NY 14305

# SWIS S/B/L ADDRESS & LEGAL DESCRIPTION & CK DIGIT

45.018-1-1 046000

Address: Toad Hollow Rd (Off)

Town of: Mansfield Catt-LV Central School:

NYS Tax & Finance School District Code:

314 - Rural vac<10 Roll Sect. 1

3.20

Parcel Acreage:

Account No.

**Bank Code** 

CNTY 21,300,484 **Estimated State Aid:** 4,800

100.00

4,800

TOWN 143,891

PROPERTY TAXPAYER'S BILL OF RIGHTS

The Total Assessed Value of this property is:

The Uniform Percentage of Value used to establish assessments in your municipality was: The assessor estimates the Full Market Value of this property as of July 1, 2015 was:

If you feel your assessment is too high, you have the right to seek a reduction in the future. For further information, please talk to your assessor or go to www.cattco.org/real\_property. Please note that the period for filing complaints on the above assessment has passed.

Value Tax Purpose Full Value Estimate Value Exemption Exemption Tax Purpose Full Value Estimate

PROPERTY TAXES			% Change From	Taxable Assessed Value or Units	Rates per \$1000	
Taxing Purpose	-	<b>Fotal Tax Levy</b>	Prior Year		or per Unit	Tax Amount
County Tax - 2017		54,596,538	2.2	4,800.00	12.855235	61.71
Town Tax - 2017		609,801	10.4	4,800.00	5.099040	24.48
L.v. Fire Protection 7	ΓOTAL	21,500	0.0	4,800.00	.696210	3.34
If 65 or over, and this is	your primary re	sidence, you may be				
eligible for a Sr. Citizen	exemption. Yo	u must apply by 3/1.				
For more information, ca	all your assessor	at 716/307-3959				

Property description(s): 60 04 07 Indian Village Sbu Div

Penalty/Interest	<u>Amount</u>	Total Due
0.00	89.53	89.53
0.90	89.53	90.43
1.79	89.53	91.32
	<b>0.00</b> 0.90	<b>0.00 89.53</b> 0.90 89.53

TOTAL TAXES DUE

\$89.53

Apply For Third Party Notification By: 11/01/2017

### CHECK BOX [ ] AND RETURN ENTIRE BILL FOR RECEIPT

Bill No. 000638 2017 TOWN & COUNTY TAXES 046000 RECEIVER'S STUB 45.018-1-1 Mansfield Town of: Pay By: 01/31/2017 **Bank Code** 0.00 89.53 89.53 School: Catt-LV Central 02/28/2017 0.90 89.53 90.43 Property Address: Toad Hollow Rd (Off) TOTAL TAXES DUE 91.32 03/31/2017 1.79 89.53 \$89.53

Minnick Patrick James 1889 Willow Ave Niagara Falls, NY 14305



\* For Fiscal Year 01/01/2017 to 12/31/2017

\* Warrant Date 01/01/2017

Bill No. Sequence No.

000639 577

Page No. 1 of 1

### MAKE CHECKS PAYABLE TO:

Betty Jane Horning, Collector Town of Mansfield 7691 Toad Hollow Rd Little Valley, NY 14755 716-938-9360 716-257-9288

#### TO PAY IN PERSON

Monday 9:30AM-3:30PM Thursday 5PM-8PM Saturday 9AM-1PM At Mansfield Town Hall 7691 Toad Hollow Rd

45.018-1-2 046000

Address: Toad Hollow Rd (Off) Town of: Mansfield Catt-LV Central School:

NYS Tax & Finance School District Code:

SWIS S/B/L ADDRESS & LEGAL DESCRIPTION & CK DIGIT

314 - Rural vac<10 Roll Sect. 1

3.00

Parcel Acreage:

Account No.

**Estimated State Aid:** 

**Bank Code** 

CNTY 21,300,484

TOWN 143,891

# PROPERTY TAXPAYER'S BILL OF RIGHTS

Minnick Patrick James

1889 Willow Ave Niagara Falls, NY 14305

The Total Assessed Value of this property is:

4,500 The Uniform Percentage of Value used to establish assessments in your municipality was: 100.00 The assessor estimates the Full Market Value of this property as of July 1, 2015 was: 4,500

If you feel your assessment is too high, you have the right to seek a reduction in the future. For further information, please talk to your assessor or go to www.cattco.org/real\_property. Please note that the period for filing complaints

on the above assessment has passed.

<b>Exemption</b>	<u>Value</u>	Tax Purpose	Full Value Estimate	<b>Exemption</b>	Value	Tax Purpose	Full Value Estimate
------------------	--------------	-------------	---------------------	------------------	-------	-------------	---------------------

PROPERTY TAXES		% Change From	Taxable Assessed Value or Units	Rates per \$1000			
Taxing Purpose	Total Tax Levy	Prior Year		or per Unit	Tax Amount		
County Tax - 2017	54,596,538	2.2	4,500.00	12.855235	57.85		
Town Tax - 2017	609,801	10.4	4,500.00	5.099040	22.95		
L.v. Fire Protection TOTAL	21,500	0.0	4,500.00	.696210	3.13		
If 65 or over, and this is your primary residence, you may be							
eligible for a Sr. Citizen exemption	. You must apply by 3/1.						
For more information, call your assessor at 716/307-3959							

Property description(s): 60 04 07 Indian Village Sub Div

Penaity/Interest	Amount	<u> 1 otai Due</u>
0.00	83.93	83.93
0.84	83.93	84.77
1.68	83.93	85.61
	<b>0.00</b> 0.84	0.00         83.93           0.84         83.93

TOTAL TAXES DUE

\$83.93

Apply For Third Party Notification By: 11/01/2017

### CHECK BOX [ ] AND RETURN ENTIRE BILL FOR RECEIPT

Bill No. 000639 2017 TOWN & COUNTY TAXES 046000 RECEIVER'S STUB 45.018-1-2 Mansfield Town of: Pay By: 01/31/2017 **Bank Code** 0.00 83.93 83.93 School: Catt-LV Central 02/28/2017 0.84 83.93 84.77 Property Address: Toad Hollow Rd (Off) TOTAL TAXES DUE 03/31/2017 83.93 85.61 1.68 \$83.93

Minnick Patrick James 1889 Willow Ave Niagara Falls, NY 14305



\* For Fiscal Year 01/01/2017 to 12/31/2017

\* Warrant Date 01/01/2017

Bill No. Sequence No. Page No.

000640 578

1 of 1

,087.74

MAKE CHECKS PAYABLE TO:

Betty Jane Horning, Collector

716-938-9360 716-257-9288

Town of Mansfield

7691 Toad Hollow Rd

Little Valley, NY 14755

TO PAY IN PERSON Monday 9:30AM-3:30PM Thursday 5PM-8PM Saturday 9AM-1PM At Mansfield Town Hall

7691 Toad Hollow Rd

55.001-2-32.15 046000

SWIS S/B/L ADDRESS & LEGAL DESCRIPTION & CK DIGIT

Address: Westmont Ridge Town of: Mansfield Ellicottville Cent School:

NYS Tax & Finance School District Code:

311 - Res vac land Roll Sect. 1 Parcel Acreage: 1.10

Account No.

**Estimated State Aid:** 

**Bank Code** 

CNTY 21,300,484

600,000

100.00

600,000

TOWN 143,891

PROPERTY TAXPAYER'S BILL OF RIGHTS

MN Holimont LLC

790 LeBrun Rd Amherst, NY 14226

The Total Assessed Value of this property is:

The Uniform Percentage of Value used to establish assessments in your municipality was:

For more information, call your assessor at 716/307-3959

The assessor estimates the Full Market Value of this property as of July 1, 2015 was:

If you feel your assessment is too high, you have the right to seek a reduction in the future. For further information, please talk to your assessor or go to www.cattco.org/real\_property. Please note that the period for filing complaints on the above assessment has passed.

Value Tax Purpose Full Value Estimate Value Exemption Exemption Tax Purpose Full Value Estimate

PROPERTY TAXES		% Change From	Taxable Assessed Value or Units	Rates per \$1000	
Taxing Purpose	Total Tax Levy	Prior Year	Tunusci i zisesseu Vuitue or einius	or per Unit	Tax Amount
County Tax - 2017	54,596,538	2.2	600,000.00	12.855235	7,713.14
Town Tax - 2017	609,801	10.4	600,000.00	5.099040	3,059.42
Evil Fire Protection TOTAL	24,291	0.0	600,000.00	.525293	315.18
If 65 or over, and this is your prim	nary residence, you may be				
eligible for a Sr. Citizen exemptio	n. You must apply by 3/1.				

PENALTY SCHEDULE	Penalty/Interest	<u>Amount</u>	Total Due	TOTAL TAVECDUE	<b>011</b>
Due By: 01/31/2017	0.00	11,087.74	11,087.74	TOTAL TAXES DUE	<b>\$11</b> ,
02/28/2017	110.88	11,087.74	11,198.62		
03/31/2017	221.75	11.087.74	11,309.49		

Apply For Third Party Notification By: 11/01/2017

CHECK BOX [ ] AND RETURN ENTIRE BILL FOR RECEIPT

Bill No. 000640 2017 TOWN & COUNTY TAXES 046000 55.001-2-32.15 RECEIVER'S STUB Mansfield Town of: Pay By: 01/31/2017 **Bank Code** 0.00 11.087.74 11.087.74 School: Ellicottville Cent 02/28/2017 110.88 11,087.74 11,198.62 Property Address: TOTAL TAXES DUE Westmont Ridge 221.75 11,087.74 11,309.49 03/31/2017 \$11,087.74

MN Holimont LLC 790 LeBrun Rd Amherst, NY 14226



\* For Fiscal Year 01/01/2017 to 12/31/2017

\* Warrant Date 01/01/2017

Bill No. Sequence No.

000641 579

Page No. 1 of 1

### MAKE CHECKS PAYABLE TO:

Betty Jane Horning, Collector Town of Mansfield 7691 Toad Hollow Rd Little Valley, NY 14755 716-938-9360 716-257-9288

#### TO PAY IN PERSON

Monday 9:30AM-3:30PM Thursday 5PM-8PM Saturday 9AM-1PM At Mansfield Town Hall 7691 Toad Hollow Rd SWIS S/B/L ADDRESS & LEGAL DESCRIPTION & CK DIGIT

046000 45.004-1-7

Address: 8110 Meacham Hill Rd

**Town of:** Mansfield **School:** Ellicottville Cent

NYS Tax & Finance School District Code:

142,900

100.00

142,900

260 - Seasonal res Roll Sect. 1

85.00

Parcel Acreage: Account No. 0316

Count No. 031

**Bank Code** 

**Estimated State Aid:** CNTY 21,300,484

TOWN 143,891

PROPERTY TAXPAYER'S BILL OF RIGHTS

Moleski Ruth 1601 Curtis Rd

Moleski Desmond D

Chapel Hill, NC 25714

The Total Assessed Value of this property is:

The **Uniform Percentage of Value** used to establish assessments in your municipality was:

The assessor estimates the **Full Market Value** of this property **as of July 1, 2015 was:** 

If you feel your assessment is too high, you have the right to seek a reduction in the future. For further information, please talk to your assessor or go to www.cattco.org/real\_property. Please note that the period for filing complaints

on the above assessment has passed.

For more information, call your assessor at 716/307-3959

<u>Exemption</u> <u>Value Tax Purpose</u> <u>Full Value Estimate</u> <u>Exemption</u> <u>Value Tax Purpose</u> <u>Full Value Estimate</u>

PROPERTY TAX Taxing Purpose	<u>KES</u>	Total Tax Levy	% Change From <u>Prior Year</u>	<b>Taxable Assessed Value or Units</b>	Rates per \$1000 or per Unit	Tax Amount
County Tax - 2017	,	54,596,538	2.2	142,900.00	12.855235	1,837.01
Town Tax - 2017		609,801	10.4	142,900.00	5.099040	728.65
Fire	TOTAL	55,000	1.0	142,900.00	1.249200	178.51
If 65 or over, and this is your primary residence, you may be						
eligible for a Sr. C	itizen exemption	You must apply by 3/1.				

Property description(s): 36 04 07

renaity/interest	Amount	10tal Due
0.00	2,744.17	2,744.17
27.44	2,744.17	2,771.61
54.88	2,744.17	2,799.05
	<b>0.00</b> 27.44	0.00     2,744.17       27.44     2,744.17

TOTAL TAXES DUE

\$2,744.17

Apply For Third Party Notification By: 11/01/2017

Taxes paid by \_\_\_\_\_CA CH

CHECK BOX [ ] AND RETURN ENTIRE BILL FOR RECEIPT

Bill No. 000641 2017 TOWN & COUNTY TAXES 046000 RECEIVER'S STUB 45.004-1-7 Mansfield Town of: Pay By: 01/31/2017 **Bank Code** 0.00 2,744.17 2,744.17 School: Ellicottville Cent 02/28/2017 27.44 2,744.17 2,771.61 Property Address: 8110 Meacham Hill Rd TOTAL TAXES DUE 03/31/2017 54.88 2,744.17 2,799.05 \$2,744.17

Moleski Desmond D Moleski Ruth 1601 Curtis Rd Chapel Hill, NC 25714



\* For Fiscal Year 01/01/2017 to 12/31/2017

\* Warrant Date 01/01/2017

Bill No. Sequence No.

000642 580

Page No. 1 of 1

### MAKE CHECKS PAYABLE TO:

Betty Jane Horning, Collector Town of Mansfield 7691 Toad Hollow Rd Little Valley, NY 14755 716-938-9360 716-257-9288

#### TO PAY IN PERSON

Monday 9:30AM-3:30PM Thursday 5PM-8PM Saturday 9AM-1PM At Mansfield Town Hall 7691 Toad Hollow Rd

## SWIS S/B/L ADDRESS & LEGAL DESCRIPTION & CK DIGIT

46.001-1-13.2 046000 Address: Kent Rd Town of: Mansfield Ellicottville Cent School:

NYS Tax & Finance School District Code:

37,300

321 - Abandoned ag Roll Sect. 1

10.79

Parcel Acreage: Account No.

**Estimated State Aid:** 

**Bank Code** 

CNTY 21,300,484

TOWN 143,891

PROPERTY TAXPAYER'S BILL OF RIGHTS

159 High St Avon, NY 14414

Montague William E

The Total Assessed Value of this property is:

The Uniform Percentage of Value used to establish assessments in your municipality was: 100.00 The assessor estimates the Full Market Value of this property as of July 1, 2015 was: 37,300

If you feel your assessment is too high, you have the right to seek a reduction in the future. For further information, please talk to your assessor or go to www.cattco.org/real\_property. Please note that the period for filing complaints

on the above assessment has passed.

Value Tax Purpose Full Value Estimate Value Exemption Exemption Tax Purpose Full Value Estimate

PROPERTY TAXES  Taxing Purpose		Total Tax Levy	% Change From <u>Prior Year</u>	Taxable Assessed Value or Units	Rates per \$1000 or per Unit	Tax Amount
County Tax - 2017		54,596,538	2.2	37,300.00	12.855235	479.50
Town Tax - 2017		609,801	10.4	37,300.00	5.099040	190.19
Fire	TOTAL	55,000	1.0	37,300.00	1.249200	46.60
If 65 or over, and this is your primary residence, you may be						
eligible for a Sr. Citizen	exemption. Y	ou must apply by 3/1.				

Property description(s): 13 04 07 Trustees

For more information, call your assessor at 716/307-3959

Penalty/Interest	<u>Amount</u>	Total Due
0.00	716.29	716.29
7.16	716.29	723.45
14.33	716.29	730.62
	<b>0.00</b> 7.16	<b>0.00 716.29</b> 7.16 716.29

TOTAL TAXES DUE

\$716.29

Apply For Third Party Notification By: 11/01/2017

#### CHECK BOX [ ] AND RETURN ENTIRE BILL FOR RECEIPT

Bill No. 000642 2017 TOWN & COUNTY TAXES 046000 46.001-1-13.2 RECEIVER'S STUB Mansfield Town of: Pay By: 01/31/2017 **Bank Code** 0.00 716.29 716.29 School: Ellicottville Cent 02/28/2017 7.16 716.29 723.45 Property Address: Kent Rd TOTAL TAXES DUE 03/31/2017 14.33 716.29 730.62 \$716.29

Montague William E 159 High St Avon, NY 14414



\* For Fiscal Year 01/01/2017 to 12/31/2017

Bill No. Sequence No. Page No.

000643 581

1 of 1

\* Warrant Date 01/01/2017

#### MAKE CHECKS PAYABLE TO:

Betty Jane Horning, Collector Town of Mansfield 7691 Toad Hollow Rd Little Valley, NY 14755 716-938-9360 716-257-9288

TO PAY IN PERSON

Monday 9:30AM-3:30PM Thursday 5PM-8PM Saturday 9AM-1PM At Mansfield Town Hall 7691 Toad Hollow Rd

SWIS S/B/L ADDRESS & LEGAL DESCRIPTION & CK DIGIT

46.001-1-13.3 046000

Address: Kent Rd Town of: Mansfield Ellicottville Cent School:

NYS Tax & Finance School District Code:

37,200

100.00

37,200

312 - Vac w/imprv Roll Sect. 1

Parcel Acreage: 10.73 Account No.

**Estimated State Aid:** 

**Bank Code** 

CNTY 21,300,484

TOWN 143,891

PROPERTY TAXPAYER'S BILL OF RIGHTS

Montague William E

Montague Dian 159 High St

Avon, NY 14414

The Total Assessed Value of this property is:

For more information, call your assessor at 716/307-3959

The Uniform Percentage of Value used to establish assessments in your municipality was:

The assessor estimates the Full Market Value of this property as of July 1, 2015 was:

If you feel your assessment is too high, you have the right to seek a reduction in the future. For further information, please talk to your assessor or go to www.cattco.org/real\_property. Please note that the period for filing complaints on the above assessment has passed.

Value Tax Purpose Full Value Estimate Value Exemption Exemption Tax Purpose Full Value Estimate

PROPERTY TA Taxing Purpose		Total Tax Levy	% Change From <u>Prior Year</u>	Taxable Assessed Value or Units	Rates per \$1000 or per Unit	Tax Amount
County Tax - 201	17	54,596,538	2.2	37,200.00	12.855235	478.21
Town Tax - 2017	7	609,801	10.4	37,200.00	5.099040	189.68
Fire	TOTAL	55,000	1.0	37,200.00	1.249200	46.47
If 65 or over, and this is your primary residence, you may be						
eligible for a Sr	Citizen exemption	You must apply by 3/1				

Property description(s): 13 04 07

Penalty/Interest	<u>Amount</u>	Total Due
0.00	714.36	714.36
7.14	714.36	721.50
14.29	714.36	728.65
	<b>0.00</b> 7.14	<b>0.00 714.36</b> 7.14 714.36

TOTAL TAXES DUE

\$714.36

Apply For Third Party Notification By: 11/01/2017

CHECK BOX [ ] AND RETURN ENTIRE BILL FOR RECEIPT

2017 TOWN & COUNTY TAXES RECEIVER'S STUB Mansfield Ellicottville Cent

Pay By: 01/31/2017 02/28/2017

03/31/2017

0.00 714.36 7.14 714.36 14.29 714.36 714.36 721.50

728.65

000643 046000 46.001-1-13.3

**Bank Code** 

Bill No.

TOTAL TAXES DUE \$714.36

Montague William E Montague Dian 159 High St Avon, NY 14414

Kent Rd

Town of:

School:

Property Address:



\* For Fiscal Year 01/01/2017 to 12/31/2017

\* Warrant Date 01/01/2017

Bill No. Sequence No. Page No. 000644 582

582 1 of 1

#### MAKE CHECKS PAYABLE TO:

Betty Jane Horning, Collector Town of Mansfield 7691 Toad Hollow Rd Little Valley, NY 14755 716-938-9360 716-257-9288

#### TO PAY IN PERSON

Monday 9:30AM-3:30PM Thursday 5PM-8PM Saturday 9AM-1PM At Mansfield Town Hall 7691 Toad Hollow Rd

## SWIS S/B/L ADDRESS & LEGAL DESCRIPTION & CK DIGIT

Address: Kent Rd
Town of: Mansfield
School: Ellicottville Cent

NYS Tax & Finance School District Code:

37,100

100.00

37,100

312 - Vac w/imprv Roll Sect. 1

10.55

Parcel Acreage: Account No. 0689

**Estimated State Aid:** 

Bank Code

CNTY 21,300,484

TOWN 143,891

PROPERTY TAXPAYER'S BILL OF RIGHTS

159 High St Avon, NY 14414

Montague William E

The Total Assessed Value of this property is:

For more information, call your assessor at 716/307-3959

The **Uniform Percentage of Value** used to establish assessments in your municipality was:

The assessor estimates the Full Market Value of this property as of July 1, 2015 was:

If you feel your assessment is too high, you have the right to seek a reduction in the future. For further information, please talk to your assessor or go to www.cattco.org/real\_property. Please note that the period for filing complaints on the above assessment has passed.

Exemption Value Tax Purpose Full Value Estimate Exemption Value Tax Purpose Full Value Estimate

PROPERTY TAXES Taxing Purpose	<u>s</u>	Total Tax Levy	% Change From <u>Prior Year</u>	Taxable Assessed Value or Units	Rates per \$1000 or per Unit	Tax Amount
County Tax - 2017		54,596,538	2.2	37,100.00	12.855235	476.93
Town Tax - 2017		609,801	10.4	37,100.00	5.099040	189.17
Fire	TOTAL	55,000	1.0	37,100.00	1.249200	46.35
If 65 or over, and this is your primary residence, you may be						
eligible for a Sr. Citizen exemption. You must apply by 3/1.						

Property description(s): 13 04 07

PENALTY SCHEDULE	Penalty/Interest	Amount	<u> 1 otal Due</u>
Due By: 01/31/2017	0.00	712.45	712.45
02/28/2017	7.12	712.45	719.57
03/31/2017	14.25	712.45	726.70

TOTAL TAXES DUE

\$712.45

Apply For Third Party Notification By: 11/01/2017

Taxes paid by \_\_\_\_\_CA CI

#### CHECK BOX [ ] AND RETURN ENTIRE BILL FOR RECEIPT

Bill No. 000644 2017 TOWN & COUNTY TAXES 046000 46.001-1-13.4 RECEIVER'S STUB Mansfield Town of: Pay By: 01/31/2017 **Bank Code** 0.00 712.45 712.45 School: Ellicottville Cent 02/28/2017 7.12 712.45 719.57 Property Address: Kent Rd TOTAL TAXES DUE 03/31/2017 14.25 726.70 712.45 \$712.45

Montague William E 159 High St Avon, NY 14414



\* For Fiscal Year 01/01/2017 to 12/31/2017

\* Warrant Date 01/01/2017

Bill No. Sequence No.

000645

Page No.

583 1 of 1

#### MAKE CHECKS PAYABLE TO:

Betty Jane Horning, Collector Town of Mansfield 7691 Toad Hollow Rd Little Valley, NY 14755 716-938-9360 716-257-9288

#### TO PAY IN PERSON

Monday 9:30AM-3:30PM Thursday 5PM-8PM Saturday 9AM-1PM At Mansfield Town Hall 7691 Toad Hollow Rd

#### SWIS S/B/L ADDRESS & LEGAL DESCRIPTION & CK DIGIT

54.002-1-11.9 046000 Address: Dublin Rd Town of: Mansfield Catt-LV Central School:

NYS Tax & Finance School District Code:

27,900

314 - Rural vac<10 Roll Sect. 1

Parcel Acreage: 6.90 Account No.

**Bank Code** 

**Estimated State Aid:** 

CNTY 21,300,484

TOWN 143,891

PROPERTY TAXPAYER'S BILL OF RIGHTS

Montgomery Stephen

Montgomery Amanda 7902 Dublin Rd

Salamanca, NY 14779

The Total Assessed Value of this property is:

The Uniform Percentage of Value used to establish assessments in your municipality was: 100.00 The assessor estimates the Full Market Value of this property as of July 1, 2015 was: 27,900

If you feel your assessment is too high, you have the right to seek a reduction in the future. For further information, please talk to your assessor or go to www.cattco.org/real\_property. Please note that the period for filing complaints on the above assessment has passed.

Value Tax Purpose Full Value Estimate Value Exemption Exemption Tax Purpose Full Value Estimate

PROPERTY TAXES			% Change From	Taxable Assessed Value or Units	Rates per \$1000	
Taxing Purpose		Total Tax Levy	Prior Year		<u>or per Unit</u>	Tax Amount
County Tax - 2017		54,596,538	2.2	27,900.00	12.855235	358.66
Town Tax - 2017		609,801	10.4	27,900.00	5.099040	142.26
L.v. Fire Protection	TOTAL	21,500	0.0	27,900.00	.696210	19.42
If 65 or over, and this is your primary residence, you may be						
eligible for a Sr. Citizen exemption. You must apply by 3/1.						
For more information, call your assessor at 716/307-3959						

Property description(s): 34 04 07

PENALTY SCH	EDULE <u>Penaity/Inter</u>	est Amount	Total Due
Due By: 01/31/20	0.00	520.34	520.34
02/28/20	5.20	520.34	525.54
03/31/20	10.41	520.34	530.75

TOTAL TAXES DUE

\$520.34

Apply For Third Party Notification By: 11/01/2017

#### CHECK BOX [ ] AND RETURN ENTIRE BILL FOR RECEIPT

Bill No. 000645 2017 TOWN & COUNTY TAXES 046000 54.002-1-11.9 RECEIVER'S STUB Mansfield Town of: Pay By: 01/31/2017 **Bank Code** 0.00 520.34 520.34 School: Catt-LV Central 02/28/2017 5.20 520.34 525.54 Property Address: Dublin Rd TOTAL TAXES DUE 03/31/2017 10.41 520.34 530.75 \$520.34

Montgomery Stephen Montgomery Amanda 7902 Dublin Rd Salamanca, NY 14779



\* For Fiscal Year 01/01/2017 to 12/31/2017

\* Warrant Date 01/01/2017

Bill No. Sequence No.

000646 584

1 of 1

Roll Sect. 1

Page No.

#### MAKE CHECKS PAYABLE TO:

Betty Jane Horning, Collector Town of Mansfield 7691 Toad Hollow Rd Little Valley, NY 14755 716-938-9360 716-257-9288

#### TO PAY IN PERSON

Monday 9:30AM-3:30PM Thursday 5PM-8PM Saturday 9AM-1PM At Mansfield Town Hall 7691 Toad Hollow Rd

Moodley Vasse Moodley Jeanette 476 Arrowhead Rd Mississauga Ontario, Canada

L5H1V6

#### SWIS S/B/L ADDRESS & LEGAL DESCRIPTION & CK DIGIT

54.002-1-20 046000 Address: Windsor Rd Town of: Mansfield Catt-LV Central School:

NYS Tax & Finance School District Code:

321 - Abandoned ag 134.10

Parcel Acreage:

Account No.

**Bank Code** 

CNTY 21,300,484 **Estimated State Aid:** 

69,300

TOWN 143,891

PROPERTY TAXPAYER'S BILL OF RIGHTS The Total Assessed Value of this property is:

The Uniform Percentage of Value used to establish assessments in your municipality was: 100.00 The assessor estimates the Full Market Value of this property as of July 1, 2015 was: 69,300

If you feel your assessment is too high, you have the right to seek a reduction in the future. For further information, please talk to your assessor or go to www.cattco.org/real\_property. Please note that the period for filing complaints

on the above assessment has passed.

For more information, call your assessor at 716/307-3959

Value Tax Purpose Full Value Estimate Value Exemption Exemption Tax Purpose Full Value Estimate

PROPERTY TAXES Taxing Purpose	Total Tax Levy	% Change From <u>Prior Year</u>	<b>Taxable Assessed Value or Units</b>	Rates per \$1000 or per Unit	Tax Amount	
County Tax - 2017	54,596,538	2.2	69.300.00	12.855235	890.87	
Town Tax - 2017	609.801	10.4	69,300.00	5.099040	353.36	
	,		*			
L.v. Fire Protection TOTAL	21,500	0.0	69,300.00	.696210	48.25	
If 65 or over, and this is your primary residence, you may be						
eligible for a Sr. Citizen exemption	. You must apply by 3/1.					

Property description(s): 25 04 07

Penalty/Interest	<u>Amount</u>	Total Due
0.00	1,292.48	1,292.48
12.92	1,292.48	1,305.40
25.85	1,292.48	1,318.33
	<b>0.00</b> 12.92	0.00         1,292.48           12.92         1,292.48

TOTAL TAXES DUE

\$1,292.48

Apply For Third Party Notification By: 11/01/2017

#### CHECK BOX [ ] AND RETURN ENTIRE BILL FOR RECEIPT

Bill No. 000646 2017 TOWN & COUNTY TAXES 046000 RECEIVER'S STUB 54.002-1-20 Mansfield Town of: Pay By: 01/31/2017 **Bank Code** 0.00 1.292.48 1,292,48 School: Catt-LV Central 02/28/2017 12.92 1,292.48 1,305.40 Property Address: Windsor Rd TOTAL TAXES DUE 03/31/2017 25.85 1,292.48 1,318.33 \$1,292.48

Moodley Vasse Moodley Jeanette 476 Arrowhead Rd Mississauga Ontario, Canada L5H1V6



\* For Fiscal Year 01/01/2017 to 12/31/2017

\* Warrant Date 01/01/2017

Bill No. Sequence No. Page No.

000647 585

1 of 1

MAKE CHECKS PAYABLE TO:

Morlock Robert C

Lackawanna, NY 14218

20 Adrian St

Betty Jane Horning, Collector Town of Mansfield 7691 Toad Hollow Rd Little Valley, NY 14755 716-938-9360 716-257-9288

#### TO PAY IN PERSON

Monday 9:30AM-3:30PM Thursday 5PM-8PM Saturday 9AM-1PM At Mansfield Town Hall 7691 Toad Hollow Rd

# SWIS S/B/L ADDRESS & LEGAL DESCRIPTION & CK DIGIT

45.002-1-43 046000

Address: 7514 California Hill Rd

Town of: Mansfield Catt-LV Central School:

NYS Tax & Finance School District Code:

260 - Seasonal res Roll Sect. 1

Parcel Acreage: 19.65

Account No.

**Bank Code** 

CNTY 21,300,484 **Estimated State Aid:** 

77,200

100.00

77,200

TOWN 143,891

PROPERTY TAXPAYER'S BILL OF RIGHTS

The Total Assessed Value of this property is:

The Uniform Percentage of Value used to establish assessments in your municipality was: The assessor estimates the Full Market Value of this property as of July 1, 2015 was:

If you feel your assessment is too high, you have the right to seek a reduction in the future. For further information, please talk to your assessor or go to www.cattco.org/real\_property. Please note that the period for filing complaints on the above assessment has passed.

<b>Exemption</b>	<u>Value</u>	Tax Purpose	Full Value Estimate	<b>Exemption</b>	Value	Tax Purpose	Full Value Estimate
------------------	--------------	-------------	---------------------	------------------	-------	-------------	---------------------

PROPERTY TAXE	<u>S</u>		% Change From	Taxable Assessed Value or Units	Rates per \$1000	
Taxing Purpose		Total Tax Levy	Prior Year	Tunus Tabbesseu Vunue of China	or per Unit	Tax Amount
County Tax - 2017		54,596,538	2.2	77,200.00	12.855235	992.42
Town Tax - 2017		609,801	10.4	77,200.00	5.099040	393.65
School Relevy						1,231.38
Fire	TOTAL	55,000	1.0	77,200.00	1.249200	96.44
If 65 or over, and this is your primary residence, you may be						
eligible for a Sr. Citizen exemption. You must apply by 3/1.						
For more information, call your assessor at 716/307-3959						

Property description(s): 38 04 07

PENALTY SCHEDULE	renaity/interest	Amount	1 otal Due
Due By: 01/31/2017	0.00	2,713.89	2,713.89
02/28/2017	27.14	2,713.89	2,741.03
03/31/2017	54.28	2,713.89	2,768.17

TOTAL TAXES DUE

\$2,713.89

Apply For Third Party Notification By: 11/01/2017

#### CHECK BOX [ ] AND RETURN ENTIRE BILL FOR RECEIPT

Bill No. 000647 2017 TOWN & COUNTY TAXES 046000 RECEIVER'S STUB 45.002-1-43 Mansfield Town of: Pay By: 01/31/2017 **Bank Code** 0.00 2,713.89 2,713.89 School: Catt-LV Central 02/28/2017 27.14 2,713.89 2,741.03 Property Address: 7514 California Hill Rd TOTAL TAXES DUE 03/31/2017 54.28 2,768.17 2.713.89 \$2,713.89

Morlock Robert C 20 Adrian St Lackawanna, NY 14218



\* For Fiscal Year 01/01/2017 to 12/31/2017

\* Warrant Date 01/01/2017

Bill No. Sequence No.

000648

Page No.

586 1 of 1

### MAKE CHECKS PAYABLE TO:

Betty Jane Horning, Collector Town of Mansfield 7691 Toad Hollow Rd Little Valley, NY 14755 716-938-9360 716-257-9288

#### TO PAY IN PERSON

Monday 9:30AM-3:30PM Thursday 5PM-8PM Saturday 9AM-1PM At Mansfield Town Hall 7691 Toad Hollow Rd

Catt-LV Central School: NYS Tax & Finance School District Code:

6925 Sodum Rd

45.014-1-15

Mansfield

210 - 1 Family Res Roll Sect. 1 2.69

29,000

100.00

29,000

SWIS S/B/L ADDRESS & LEGAL DESCRIPTION & CK DIGIT

Parcel Acreage: Account No.

**Estimated State Aid:** 

**Bank Code** 

046000

Address:

Town of:

CNTY 21,300,484

TOWN 143,891

#### PROPERTY TAXPAYER'S BILL OF RIGHTS

Morris Truman J

Morris Helen H 6925 Sodum Rd

Little Valley, NY 14755

The Total Assessed Value of this property is:

For more information, call your assessor at 716/307-3959

The Uniform Percentage of Value used to establish assessments in your municipality was:

The assessor estimates the Full Market Value of this property as of July 1, 2015 was:

If you feel your assessment is too high, you have the right to seek a reduction in the future. For further information, please talk to your assessor or go to www.cattco.org/real\_property. Please note that the period for filing complaints on the above assessment has passed.

Value Tax Purpose Full Value Estimate Value Exemption Exemption Tax Purpose Full Value Estimate

PROPERTY TAXES <u>Taxing Purpose</u>	Total Tax Levy	% Change From <u>Prior Year</u>	Taxable Assessed Value or Units	Rates per \$1000 or per Unit	Tax Amount
County Tax - 2017	54,596,538	2.2	29,000.00	12.855235	372.80
Town Tax - 2017	609,801	10.4	29,000.00	5.099040	147.87
School Relevy					2.17
L.v. Fire Protection TOTAL	21,500	0.0	29,000.00	.696210	20.19
If 65 or over, and this is your primary residence, you may be					
eligible for a Sr. Citizen exemption.	You must apply by 3/1.				

Property description(s): 52 04 07

PENALTY SCHEDULE	renaity/interest	Amount	Total Due
Due By: 01/31/2017	0.00	543.03	543.03
02/28/2017	5.43	543.03	548.46
03/31/2017	10.86	543.03	553.89

TOTAL TAXES DUE

\$543.03

Apply For Third Party Notification By: 11/01/2017

#### CHECK BOX [ ] AND RETURN ENTIRE BILL FOR RECEIPT

Bill No. 000648 2017 TOWN & COUNTY TAXES 046000 RECEIVER'S STUB 45.014-1-15 Mansfield Town of: Pay By: 01/31/2017 **Bank Code** 0.00 543.03 543.03 School: Catt-LV Central 02/28/2017 5.43 543.03 548.46 Property Address: 6925 Sodum Rd TOTAL TAXES DUE 543.03 03/31/2017 10.86 553.89 \$543.03

Morris Truman J Morris Helen H 6925 Sodum Rd Little Valley, NY 14755



\* For Fiscal Year 01/01/2017 to 12/31/2017

\* Warrant Date 01/01/2017

Bill No. Sequence No.

000649 587

Page No. 1 of 1

#### MAKE CHECKS PAYABLE TO:

Betty Jane Horning, Collector Town of Mansfield 7691 Toad Hollow Rd Little Valley, NY 14755 716-938-9360 716-257-9288

#### TO PAY IN PERSON

Monday 9:30AM-3:30PM Thursday 5PM-8PM Saturday 9AM-1PM At Mansfield Town Hall 7691 Toad Hollow Rd

# SWIS S/B/L ADDRESS & LEGAL DESCRIPTION & CK DIGIT

54.002-1-11.15 046000 Address: **Dublin** Ter Town of: Mansfield Catt-LV Central School:

NYS Tax & Finance School District Code:

314 - Rural vac<10 Roll Sect. 1

Parcel Acreage: 1.91 Account No.

**Bank Code** 

CNTY 21,300,484 **Estimated State Aid:** 13.500

TOWN 143,891

PROPERTY TAXPAYER'S BILL OF RIGHTS

Morrison Sean

32 Eaglewood Buffalo, NY 14220

The Total Assessed Value of this property is:

The Uniform Percentage of Value used to establish assessments in your municipality was: 100.00 The assessor estimates the Full Market Value of this property as of July 1, 2015 was: 13.500

If you feel your assessment is too high, you have the right to seek a reduction in the future. For further information, please talk to your assessor or go to www.cattco.org/real\_property. Please note that the period for filing complaints

on the above assessment has passed.

Value Tax Purpose Full Value Estimate Value Exemption Exemption Tax Purpose Full Value Estimate

PROPERTY TAXES			% Change From	Taxable Assessed Value or Units	Rates per \$1000	
Taxing Purpose	Total Ta	<u>x Levy</u>	Prior Year		or per Unit	Tax Amount
County Tax - 2017	54,	596,538	2.2	13,500.00	12.855235	173.55
Town Tax - 2017		609,801	10.4	13,500.00	5.099040	68.84
L.v. Fire Protection T	OTAL	21,500	0.0	13,500.00	.696210	9.40
If 65 or over, and this is your primary residence, you may be						
eligible for a Sr. Citizen exemption. You must apply by 3/1.						
For more information, ca	all your assessor at 716/2	307-3959				

Property description(s): 34 04 07

Penaity/Interest	<u>Amount</u>	<u> 1 otai Due</u>
0.00	251.79	251.79
2.52	251.79	254.31
5.04	251.79	256.83
	<b>0.00</b> 2.52	0.00     251.79       2.52     251.79

TOTAL TAXES DUE

\$251.79

Apply For Third Party Notification By: 11/01/2017

#### CHECK BOX [ ] AND RETURN ENTIRE BILL FOR RECEIPT

Bill No. 2017 TOWN & COUNTY TAXES 000649 046000 54.002-1-11.15 RECEIVER'S STUB Mansfield Town of: Pay By: 01/31/2017 **Bank Code** 0.00 251.79 251.79 School: Catt-LV Central 02/28/2017 2.52 251.79 254.31 Property Address: Dublin Ter TOTAL TAXES DUE 251.79 03/31/2017 5.04 256.83 \$251.79

Morrison Sean 32 Eaglewood Buffalo, NY 14220



\* For Fiscal Year 01/01/2017 to 12/31/2017

\* Warrant Date 01/01/2017

Bill No. Sequence No.

000650 588

Page No.

1 of 1

### MAKE CHECKS PAYABLE TO:

Betty Jane Horning, Collector Town of Mansfield 7691 Toad Hollow Rd Little Valley, NY 14755 716-938-9360 716-257-9288

#### TO PAY IN PERSON

Monday 9:30AM-3:30PM Thursday 5PM-8PM Saturday 9AM-1PM At Mansfield Town Hall 7691 Toad Hollow Rd

Mosher Donald F Mosher Carol 6380 Hencoop Hollow Rd PO Box 1198

Ellicottville, NY 14731

#### SWIS S/B/L ADDRESS & LEGAL DESCRIPTION & CK DIGIT

55.001-2-7.3 046000

Address: 6380 Hencoop Hollow Rd

Town of: Mansfield Ellicottville Cent School:

NYS Tax & Finance School District Code:

275,000

210 - 1 Family Res Roll Sect. 1

Parcel Acreage:

Account No.

**Bank Code** 

CNTY 21,300,484 **Estimated State Aid:** 

5.22

TOWN 143,891

PROPERTY TAXPAYER'S BILL OF RIGHTS The Total Assessed Value of this property is:

The Uniform Percentage of Value used to establish assessments in your municipality was: 100.00 The assessor estimates the Full Market Value of this property as of July 1, 2015 was: 275,000

If you feel your assessment is too high, you have the right to seek a reduction in the future. For further information, please talk to your assessor or go to www.cattco.org/real\_property. Please note that the period for filing complaints on the above assessment has passed.

Value Tax Purpose Full Value Estimate Value Exemption Exemption Tax Purpose Full Value Estimate

PROPERTY TAXES		% Change From	Taxable Assessed Value or Units	Rates per \$1000		
Taxing Purpose	Total Tax Levy	Prior Year	Tunuse Tassessed Value of Chills	or per Unit	Tax Amount	
County Tax - 2017	54,596,538	2.2	275,000.00	12.855235	3,535.19	
Town Tax - 2017	609,801	10.4	275,000.00	5.099040	1,402.24	
Evil Fire Protection TOTAL	24,291	0.0	275,000.00	.525293	144.46	
If 65 or over, and this is your primary residence, you may be						
eligible for a Sr. Citizen exemp	otion. You must apply by 3/1.					

Property description(s): 02 04 07 Lot 2 Plum Creek N

For more information, call your assessor at 716/307-3959

Penalty/Interest	<u>Amount</u>	Total Due
0.00	5,081.89	5,081.89
50.82	5,081.89	5,132.71
101.64	5,081.89	5,183.53
	<b>0.00</b> 50.82	0.00     5,081.89       50.82     5,081.89

TOTAL TAXES DUE

\$5,081.89

Apply For Third Party Notification By: 11/01/2017

#### CHECK BOX [ ] AND RETURN ENTIRE BILL FOR RECEIPT

Bill No. 000650 2017 TOWN & COUNTY TAXES 046000 55.001-2-7.3 RECEIVER'S STUB Mansfield Town of: Pay By: 01/31/2017 **Bank Code** 0.00 5.081.89 5.081.89 School: Ellicottville Cent 02/28/2017 50.82 5,081.89 5,132.71 Property Address: TOTAL TAXES DUE 6380 Hencoop Hollow Rd 03/31/2017 101.64 5,183.53 5.081.89 \$5,081.89

Mosher Donald F Mosher Carol 6380 Hencoop Hollow Rd PO Box 1198 Ellicottville, NY 14731



\* For Fiscal Year 01/01/2017 to 12/31/2017

\* Warrant Date 01/01/2017

Bill No. Sequence No.

Page No.

000652 589

1 of 1

#### MAKE CHECKS PAYABLE TO:

Betty Jane Horning, Collector Town of Mansfield 7691 Toad Hollow Rd Little Valley, NY 14755 716-938-9360 716-257-9288

#### TO PAY IN PERSON

Monday 9:30AM-3:30PM Thursday 5PM-8PM Saturday 9AM-1PM At Mansfield Town Hall 7691 Toad Hollow Rd

#### SWIS S/B/L ADDRESS & LEGAL DESCRIPTION & CK DIGIT

46.001-1-30 046000 Address: 7365 Maples Rd Town of: Mansfield Ellicottville Cent **School:** 

NYS Tax & Finance School District Code:

210 - 1 Family Res Roll Sect. 1 3.50

Parcel Acreage: Account No.

**Bank Code** 

CNTY 21,300,484 **Estimated State Aid:** 

45,000

100.00

45,000

TOWN 143,891

PROPERTY TAXPAYER'S BILL OF RIGHTS

Mowry Jewel A

27 Greenwood Place Springville, NY 14141

The Total Assessed Value of this property is:

The Uniform Percentage of Value used to establish assessments in your municipality was: The assessor estimates the Full Market Value of this property as of July 1, 2015 was:

If you feel your assessment is too high, you have the right to seek a reduction in the future. For further information, please talk to your assessor or go to www.cattco.org/real\_property. Please note that the period for filing complaints

on the above assessment has passed.

For more information, call your assessor at 716/307-3959

Value Tax Purpose Full Value Estimate Value Exemption Exemption Tax Purpose Full Value Estimate

PROPERTY TAX Taxing Purpose		Total Tax Levy	% Change From <u>Prior Year</u>	Taxable Assessed Value or Units	Rates per \$1000 or per Unit	Tax Amount
County Tax - 201	7	54,596,538	2.2	45,000.00	12.855235	578.49
Town Tax - 2017		609,801	10.4	45,000.00	5.099040	229.46
Fire	TOTAL	55,000	1.0	45,000.00	1.249200	56.21
If 65 or over, and this is your primary residence, you may be						
eligible for a Sr. C	itizen exemption	You must apply by 3/1				

Property description(s): 22 04 07

Ff 330.00

PENALTY SCHEDULE Penalty/Interest Amount **Total Due** Due By: 01/31/2017 0.00 864.16 864.16 02/28/2017 872.80 8.64 864.16 03/31/2017 17.28 864.16 881.44

TOTAL TAXES DUE

17.28

\$864.16

Apply For Third Party Notification By: 11/01/2017

881.44

#### CHECK BOX [ ] AND RETURN ENTIRE BILL FOR RECEIPT

2017 TOWN & COUNTY TAXES RECEIVER'S STUB Mansfield Town of: Pay By: 01/31/2017 0.00 864.16 864.16 School: Ellicottville Cent 02/28/2017 8.64 864.16 872.80 Property Address: 7365 Maples Rd

03/31/2017

Mowry Jewel A 27 Greenwood Place Springville, NY 14141

864.16

Bill No. 000652 046000 46.001-1-30

**Bank Code** 

TOTAL TAXES DUE

\$864.16

\* For Fiscal Year 01/01/2017 to 12/31/2017

\* Warrant Date 01/01/2017

Bill No. Sequence No.

000653 590

Page No. 590

#### MAKE CHECKS PAYABLE TO:

Betty Jane Horning, Collector Town of Mansfield 7691 Toad Hollow Rd Little Valley, NY 14755 716-938-9360 716-257-9288

#### TO PAY IN PERSON

Monday 9:30AM-3:30PM Thursday 5PM-8PM Saturday 9AM-1PM At Mansfield Town Hall 7691 Toad Hollow Rd

## SWIS S/B/L ADDRESS & LEGAL DESCRIPTION & CK DIGIT

046000 45.002-1-4Address: Toad Hollow RdTown of: MansfieldSchool: Catt-LV Central

NYS Tax & Finance School District Code:

323 - Vacant rural Roll Sect. 1
Parcel Acreage: 9.72

Parcel Acreage: Account No. 0123

Bank Code

Estimated State Aid: CNTY 21,300,484

20,000

100.00

20,000

TOWN 143,891

PROPERTY TAXPAYER'S BILL OF RIGHTS

Murray Andrea J

Jacksonville, NY 14854

PO Box 13

The Total Assessed Value of this property is:

For more information, call your assessor at 716/307-3959

The Uniform Percentage of Value used to establish assessments in your municipality was:

The assessor estimates the Full Market Value of this property as of July 1, 2015 was:

If you feel your assessment is too high, you have the right to seek a reduction in the future. For further information, please talk to your assessor or go to www.cattco.org/real\_property. Please note that the period for filing complaints on the above assessment has passed.

Exemption Value Tax Purpose Full Value Estimate Exemption Value Tax Purpose Full Value Estimate

PROPERTY TAXES Taxing Purpose	<u>S</u>	<u>Total Tax Levy</u>	% Change From <u>Prior Year</u>	Taxable Assessed Value or Units	Rates per \$1000 or per Unit	Tax Amount
County Tax - 2017		54,596,538	2.2	20,000.00	12.855235	257.10
Town Tax - 2017		609,801	10.4	20,000.00	5.099040	101.98
Fire	TOTAL	55,000	1.0	20,000.00	1.249200	24.98
If 65 or over, and this is your primary residence, you may be eligible for a Sr. Citizen exemption. You must apply by 3/1.						

Property description(s): 46 04 07

PENALTY SCHEDULE	Penaity/Interest	<u>Amount</u>	Total Due
Due By: 01/31/2017	0.00	384.06	384.06
02/28/2017	3.84	384.06	387.90
03/31/2017	7.68	384.06	391.74

TOTAL TAXES DUE

\$384.06

Apply For Third Party Notification By: 11/01/2017

Taxes paid by \_\_\_\_\_CA CH

#### CHECK BOX [ ] AND RETURN ENTIRE BILL FOR RECEIPT

Bill No. 000653 2017 TOWN & COUNTY TAXES 046000 RECEIVER'S STUB 45.002-1-4 Mansfield Town of: Pay By: 01/31/2017 **Bank Code** 0.00 384.06 384.06 School: Catt-LV Central 02/28/2017 3.84 384.06 387.90 Property Address: Toad Hollow Rd TOTAL TAXES DUE 03/31/2017 7.68 384.06 391.74 \$384.06

Murray Andrea J PO Box 13 Jacksonville, NY 14854



\* For Fiscal Year 01/01/2017 to 12/31/2017

\* Warrant Date 01/01/2017

Bill No. Sequence No.

000654 591

Page No. 1 of 1

#### MAKE CHECKS PAYABLE TO:

Betty Jane Horning, Collector Town of Mansfield 7691 Toad Hollow Rd Little Valley, NY 14755 716-938-9360 716-257-9288

#### TO PAY IN PERSON

Monday 9:30AM-3:30PM Thursday 5PM-8PM Saturday 9AM-1PM At Mansfield Town Hall 7691 Toad Hollow Rd

# SWIS S/B/L ADDRESS & LEGAL DESCRIPTION & CK DIGIT

45.001-2-14.1 046000

Address: 7137 Toad Hollow Rd

Town of: Mansfield Catt-LV Central School:

NYS Tax & Finance School District Code:

59,000

100.00

59,000

312 - Vac w/imprv Roll Sect. 1

74.64

Parcel Acreage:

Account No.

**Bank Code** 

CNTY 21,300,484 **Estimated State Aid:** 

TOWN 143,891

PROPERTY TAXPAYER'S BILL OF RIGHTS

The Total Assessed Value of this property is:

For more information, call your assessor at 716/307-3959

The Uniform Percentage of Value used to establish assessments in your municipality was:

Napieralski Amv L

5 Ravenwood Lancaster, NY 14086

The assessor estimates the Full Market Value of this property as of July 1, 2015 was:

If you feel your assessment is too high, you have the right to seek a reduction in the future. For further information, please talk to your assessor or go to www.cattco.org/real\_property. Please note that the period for filing complaints on the above assessment has passed.

Value Tax Purpose Full Value Estimate Value Exemption Exemption Tax Purpose Full Value Estimate

PROPERTY TAXES			% Change From	Taxable Assessed Value or Units	Rates per \$1000	
Taxing Purpose		Total Tax Levy	Prior Year		or per Unit	Tax Amount
County Tax - 2017		54,596,538	2.2	59,000.00	12.855235	758.46
Town Tax - 2017		609,801	10.4	59,000.00	5.099040	300.84
Fire	TOTAL	55,000	1.0	59,000.00	1.249200	73.70
If 65 or over, and this is your primary residence, you may be						
eligible for a Sr. Citizen exemption. You must apply by 3/1.						

Property description(s): 53 04 07

PENALTY SCHEDULE	renaity/interest	Amount	Total Due
Due By: 01/31/2017	0.00	1,133.00	1,133.00
02/28/2017	11.33	1,133.00	1,144.33
03/31/2017	22.66	1,133.00	1,155.66

TOTAL TAXES DUE

\$1,133.00

Apply For Third Party Notification By: 11/01/2017

#### CHECK BOX [ ] AND RETURN ENTIRE BILL FOR RECEIPT

Bill No. 000654 2017 TOWN & COUNTY TAXES 046000 45.001-2-14.1 RECEIVER'S STUB Mansfield Town of: Pay By: 01/31/2017 **Bank Code** 0.00 1.133.00 1.133.00 School: Catt-LV Central 02/28/2017 11.33 1,133.00 1,144.33 Property Address: 7137 Toad Hollow Rd TOTAL TAXES DUE 22.66 03/31/2017 1,133.00 1,155.66 \$1,133.00

Napieralski Amy L 5 Ravenwood Lancaster, NY 14086

\* For Fiscal Year 01/01/2017 to 12/31/2017

Bill No. Sequence No.

000655 592

Page No. 1 of 1

\* Warrant Date 01/01/2017

#### MAKE CHECKS PAYABLE TO:

Betty Jane Horning, Collector Town of Mansfield 7691 Toad Hollow Rd Little Valley, NY 14755 716-938-9360 716-257-9288

#### TO PAY IN PERSON

Monday 9:30AM-3:30PM Thursday 5PM-8PM Saturday 9AM-1PM At Mansfield Town Hall 7691 Toad Hollow Rd

Napora Dennis J Napora Rosanne 25 Crystal Tree Ct West Seneca, NY 14224

#### SWIS S/B/L ADDRESS & LEGAL DESCRIPTION & CK DIGIT

45.001-2-16 046000

Address: 7061 Toad Hollow Rd

Town of: Mansfield Catt-LV Central School:

NYS Tax & Finance School District Code:

141.800

210 - 1 Family Res Roll Sect. 1

Parcel Acreage:

10.56

Account No.

**Bank Code** 

**Estimated State Aid:** 

CNTY 21,300,484

TOWN 143,891

PROPERTY TAXPAYER'S BILL OF RIGHTS

The Total Assessed Value of this property is:

The Uniform Percentage of Value used to establish assessments in your municipality was: 100.00 The assessor estimates the Full Market Value of this property as of July 1, 2015 was: 141.800

If you feel your assessment is too high, you have the right to seek a reduction in the future. For further information, please talk to your assessor or go to www.cattco.org/real\_property. Please note that the period for filing complaints on the above assessment has passed.

Value Tax Purpose Full Value Estimate Value Exemption Exemption Tax Purpose Full Value Estimate

PROPERTY TAXE	<u>S</u>		% Change From	Taxable Assessed Value or Units	Rates per \$1000		
Taxing Purpose		Total Tax Levy	Prior Year		or per Unit	Tax Amount	
County Tax - 2017		54,596,538	2.2	141,800.00	12.855235	1,822.87	
Town Tax - 2017		609,801	10.4	141,800.00	5.099040	723.04	
Fire	TOTAL	55,000	1.0	141,800.00	1.249200	177.14	
If 65 or over, and this is your primary residence, you may be							
eligible for a Sr. Citizen exemption. You must apply by 3/1.							
For more information, call your assessor at 716/307-3959							

Property description(s): 53 04 07

Penalty/Interest	Amount	<u> 1 otal Due</u>
0.00	2,723.05	2,723.05
27.23	2,723.05	2,750.28
54.46	2,723.05	2,777.51
	<b>0.00</b> 27.23	0.00     2,723.05       27.23     2,723.05

TOTAL TAXES DUE

\$2,723.05

000655

\$2,723.05

45.001-2-16

TOTAL TAXES DUE

Bill No.

046000

**Bank Code** 

Apply For Third Party Notification By: 11/01/2017

#### CHECK BOX [ ] AND RETURN ENTIRE BILL FOR RECEIPT

2017 TOWN & COUNTY TAXES Mansfield Town of: School: Catt-LV Central Property Address: 7061 Toad Hollow Rd

RECEIVER'S STUB Pay By: 01/31/2017 0.00 2,723.05 2,723.05 02/28/2017 27.23 2,723.05 2,750.28 03/31/2017 54.46 2,723.05 2,777.51

Napora Dennis J Napora Rosanne 25 Crystal Tree Ct West Seneca, NY 14224



\* For Fiscal Year 01/01/2017 to 12/31/2017

\* Warrant Date 01/01/2017

Bill No. Sequence No.

000656 593

Page No. 1 of 1

#### MAKE CHECKS PAYABLE TO:

Betty Jane Horning, Collector Town of Mansfield 7691 Toad Hollow Rd Little Valley, NY 14755 716-938-9360 716-257-9288

#### TO PAY IN PERSON

Monday 9:30AM-3:30PM Thursday 5PM-8PM Saturday 9AM-1PM At Mansfield Town Hall 7691 Toad Hollow Rd

Nati Magdalene H 287 N Pleasant Pky Cheektowaga, NY 14206

#### SWIS S/B/L ADDRESS & LEGAL DESCRIPTION & CK DIGIT

55.001-1-16.25 046000

Address: 19 Dublin Meadows Rd

Town of: Mansfield Ellicottville Cent School:

NYS Tax & Finance School District Code:

314 - Rural vac<10 Roll Sect. 1

3.70

Parcel Acreage:

Account No.

**Bank Code** 

CNTY 21,300,484 **Estimated State Aid:** 

28,000

100.00

TOWN 143,891

PROPERTY TAXPAYER'S BILL OF RIGHTS

The Total Assessed Value of this property is:

The Uniform Percentage of Value used to establish assessments in your municipality was: The assessor estimates the Full Market Value of this property as of July 1, 2015 was:

28,000 If you feel your assessment is too high, you have the right to seek a reduction in the future. For further information, please talk to your assessor or go to www.cattco.org/real\_property. Please note that the period for filing complaints

on the above assessment has passed.

For more information, call your assessor at 716/307-3959

Value Tax Purpose Full Value Estimate Value Exemption Exemption Tax Purpose Full Value Estimate

PROPERTY TAXES <u>Taxing Purpose</u>	Total Tax Levy	% Change From <u>Prior Year</u>	<b>Taxable Assessed Value or Units</b>	Rates per \$1000 or per Unit	Tax Amount	
County Tax - 2017	54,596,538	2.2	28,000.00	12.855235	359.95	
Town Tax - 2017	609,801	10.4	28,000.00	5.099040	142.77	
L.v. Fire Protection TOTAL	21,500	0.0	28,000.00	.696210	19.49	
If 65 or over, and this is your primary residence, you may be						
eligible for a Sr. Citizen exemption	You must apply by 3/1.					

Property description(s): 17 04 07

PENALTY SCHEDULE	Penaity/Interest	<u>Amount</u>	Total Due
Due By: 01/31/2017	0.00	522.21	522,21
02/28/2017	5.22	522.21	527.43
03/31/2017	10.44	522.21	532.65

TOTAL TAXES DUE

\$522.21

Apply For Third Party Notification By: 11/01/2017

#### CHECK BOX [ ] AND RETURN ENTIRE BILL FOR RECEIPT

Bill No. 000656 2017 TOWN & COUNTY TAXES 046000 55.001-1-16.25 RECEIVER'S STUB Mansfield Town of: Pay By: 01/31/2017 **Bank Code** 0.00 522.21 522.21 School: Ellicottville Cent 02/28/2017 5.22 522.21 527.43 Property Address: 19 Dublin Meadows Rd TOTAL TAXES DUE 03/31/2017 10.44 522.21 532.65 \$522.21

Nati Magdalene H 287 N Pleasant Pky Cheektowaga, NY 14206



\* For Fiscal Year 01/01/2017 to 12/31/2017

\* Warrant Date 01/01/2017

Bill No. Sequence No.

Page No.

#### MAKE CHECKS PAYABLE TO:

Betty Jane Horning, Collector Town of Mansfield 7691 Toad Hollow Rd Little Valley, NY 14755 716-938-9360 716-257-9288

#### TO PAY IN PERSON

Monday 9:30AM-3:30PM Thursday 5PM-8PM Saturday 9AM-1PM At Mansfield Town Hall 7691 Toad Hollow Rd

National Fuel Gas Supply Corp Real Property Tax Office 6363 Main St Williamsville, NY 14221

#### SWIS S/B/L ADDRESS & LEGAL DESCRIPTION & CK DIGIT

54.002-1-45 046000 Address: 6063 Dublin Rd Town of: Mansfield Catt-LV Central School:

NYS Tax & Finance School District Code:

873 - Gas Meas Sta Roll Sect. 1 **Parcel Dimensions:** 

Account No. 1160

25.00 X 125.00

**Bank Code** 

CNTY 21,300,484 **Estimated State Aid:** 

TOWN 143,891

\$279.76

PROPERTY TAXPAYER'S BILL OF RIGHTS The Total Assessed Value of this property is:

For more information, call your assessor at 716/307-3959

15.000 The Uniform Percentage of Value used to establish assessments in your municipality was: 100.00 The assessor estimates the Full Market Value of this property as of July 1, 2015 was: 15.000

If you feel your assessment is too high, you have the right to seek a reduction in the future. For further information, please talk to your assessor or go to www.cattco.org/real\_property. Please note that the period for filing complaints on the above assessment has passed.

Value Tax Purpose Full Value Estimate Value Exemption Exemption Tax Purpose Full Value Estimate

PROPERTY TAXES		% Change From	Taxable Assessed Value or Units	Rates per \$1000			
Taxing Purpose	Total Tax Levy	Prior Year		or per Unit	Tax Amount		
County Tax - 2017	54,596,538	2.2	15,000.00	12.855235	192.83		
Town Tax - 2017	609,801	10.4	15,000.00	5.099040	76.49		
L.v. Fire Protection TO	TAL 21,500	0.0	15,000.00	.696210	10.44		
If 65 or over, and this is your primary residence, you may be							
eligible for a Sr. Citizen exemption. You must apply by 3/1.							

PENALTY SCHEDULE	Penalty/Interest	Amount	<b>Total Due</b>	TOTAL TAXES DUE
Due By: 01/31/2017	0.00	279.76	279.76	TOTAL TAXES DUE
02/28/2017	2.80	279.76	282.56	
03/31/2017	5.60	279.76	285 36	

Apply For Third Party Notification By: 11/01/2017

CHECK BOX [ ] AND RETURN ENTIRE BILL FOR RECEIPT

Bill No. 000657 2017 TOWN & COUNTY TAXES 046000 RECEIVER'S STUB 54.002-1-45 Mansfield Town of: Pay By: 01/31/2017 **Bank Code** 0.00 279.76 279.76 School: Catt-LV Central 02/28/2017 2.80 279.76 282.56 Property Address: 6063 Dublin Rd TOTAL TAXES DUE 03/31/2017 279.76 285.36 5.60 \$279.76

National Fuel Gas Supply Corp Real Property Tax Office 6363 Main St Williamsville, NY 14221



\* For Fiscal Year 01/01/2017 to 12/31/2017

MAKE CHECKS PAYABLE TO:

\* Warrant Date 01/01/2017

Bill No. Sequence No. Page No.

000658 595

Roll Sect. 1

1 of 1

SWIS S/B/L ADDRESS & LEGAL DESCRIPTION & CK DIGIT TO PAY IN PERSON

046000

Address:

Town of:

Betty Jane Horning, Collector Town of Mansfield 7691 Toad Hollow Rd Little Valley, NY 14755 716-938-9360 716-257-9288

Monday 9:30AM-3:30PM Thursday 5PM-8PM Saturday 9AM-1PM At Mansfield Town Hall 7691 Toad Hollow Rd

Catt-LV Central School: NYS Tax & Finance School District Code:

Bedient Hill Rd

54.002-1-7.8

Mansfield

Parcel Acreage: 17.80

32,600

Account No.

322 - Rural vac>10

**Bank Code** 

CNTY 21,300,484 **Estimated State Aid:** TOWN 143,891

PROPERTY TAXPAYER'S BILL OF RIGHTS

Nellist Renee

7738 Zimmerman Hamburg, NY 14075

The Total Assessed Value of this property is:

For more information, call your assessor at 716/307-3959

The Uniform Percentage of Value used to establish assessments in your municipality was: 100.00 The assessor estimates the Full Market Value of this property as of July 1, 2015 was: 32,600

If you feel your assessment is too high, you have the right to seek a reduction in the future. For further information, please talk to your assessor or go to www.cattco.org/real\_property. Please note that the period for filing complaints on the above assessment has passed.

Value Tax Purpose Full Value Estimate Value Exemption Exemption Tax Purpose Full Value Estimate

PROPERTY TAXES	<u> </u>		% Change From	Taxable Assessed Value or Units	Rates per \$1000	
Taxing Purpose		Total Tax Levy	Prior Year	Tunusci i zisesseu Vuitue or einius	or per Unit	Tax Amount
County Tax - 2017		54,596,538	2.2	32,600.00	12.855235	419.08
Town Tax - 2017		609,801	10.4	32,600.00	5.099040	166.23
L.v. Fire Protection	TOTAL	21,500	0.0	32,600.00	.696210	22.70
If 65 or over, and this is your primary residence, you may be						
eligible for a Sr. Citize	en exemption.	You must apply by 3/1.				

Property description(s): 42 04 07

Also 864/1120

PENALTY SCHEDULE	Penaity/Interest	<u>Amount</u>	Total Due
Due By: 01/31/2017	0.00	608.01	608.01
02/28/2017	6.08	608.01	614.09
03/31/2017	12.16	608.01	620.17

TOTAL TAXES DUE

\$608.01

000658

\$608.01

046000 54.002-1-7.8

TOTAL TAXES DUE

Apply For Third Party Notification By: 11/01/2017

Bedient Hill Rd

Bill No.

**Bank Code** 

#### CHECK BOX [ ] AND RETURN ENTIRE BILL FOR RECEIPT

2017 TOWN & COUNTY TAXES RECEIVER'S STUB Mansfield Town of: School: Catt-LV Central

Pay By: 01/31/2017 0.00 608.01 608.01 02/28/2017 6.08 608.01 614.09 608.01 620.17 03/31/2017 12.16

Nellist Renee 7738 Zimmerman Hamburg, NY 14075

Property Address:



\* For Fiscal Year 01/01/2017 to 12/31/2017

\* Warrant Date 01/01/2017

Bill No. Sequence No.

000661

Page No.

596 1 of 1

#### MAKE CHECKS PAYABLE TO:

Betty Jane Horning, Collector Town of Mansfield 7691 Toad Hollow Rd Little Valley, NY 14755 716-938-9360 716-257-9288

#### TO PAY IN PERSON

Monday 9:30AM-3:30PM Thursday 5PM-8PM Saturday 9AM-1PM At Mansfield Town Hall 7691 Toad Hollow Rd

## SWIS S/B/L ADDRESS & LEGAL DESCRIPTION & CK DIGIT

45.001-2-29 046000 Address: 6990 W Hill Rd Town of: Mansfield Catt-LV Central School:

NYS Tax & Finance School District Code:

41,000

100.00

41,000

312 - Vac w/imprv Roll Sect. 1 Parcel Acreage: 2.46

Account No.

**Bank Code** 

**Estimated State Aid:** 

CNTY 21,300,484

TOWN 143,891

PROPERTY TAXPAYER'S BILL OF RIGHTS

Nigro Victor

Nigro Phyllis

84 Lincoln St Depew, NY 14043

The Total Assessed Value of this property is:

The Uniform Percentage of Value used to establish assessments in your municipality was: The assessor estimates the Full Market Value of this property as of July 1, 2015 was:

If you feel your assessment is too high, you have the right to seek a reduction in the future. For further information, please talk to your assessor or go to www.cattco.org/real\_property. Please note that the period for filing complaints

on the above assessment has passed.

For more information, call your assessor at 716/307-3959

Value Tax Purpose Full Value Estimate Value Exemption Exemption Tax Purpose Full Value Estimate

PROPERTY TAXES		T-4-1 T I	% Change From	Taxable Assessed Value or Units	Rates per \$1000	Т А
Taxing Purpose		Total Tax Levy	Prior Year		<u>or per Unit</u>	Tax Amount
County Tax - 2017		54,596,538	2.2	41,000.00	12.855235	527.06
Town Tax - 2017		609,801	10.4	41,000.00	5.099040	209.06
L.v. Fire Protection	TOTAL	21,500	0.0	41,000.00	.696210	28.54
If 65 or over, and this is your primary residence, you may be						
eligible for a Sr. Citize	en exemption.	You must apply by 3/1.				

Property description(s): 69 04 07

PENALTY SCHEDULE	Penaity/Interest	Amount	<u> 1 otal Due</u>
Due By: 01/31/2017	0.00	764.66	764.66
02/28/2017	7.65	764.66	772.31
03/31/2017	15.29	764.66	779.95

TOTAL TAXES DUE

\$764.66

Apply For Third Party Notification By: 11/01/2017

#### CHECK BOX [ ] AND RETURN ENTIRE BILL FOR RECEIPT

Bill No. 000661 2017 TOWN & COUNTY TAXES 046000 RECEIVER'S STUB 45.001-2-29 Mansfield Town of: Pay By: 01/31/2017 **Bank Code** 0.00 764.66 764.66 School: Catt-LV Central 02/28/2017 7.65 764.66 772.31 Property Address: 6990 W Hill Rd TOTAL TAXES DUE 03/31/2017 764.66 779.95 15.29 \$764.66

Nigro Victor Nigro Phyllis 84 Lincoln St Depew, NY 14043



\* For Fiscal Year 01/01/2017 to 12/31/2017

\* Warrant Date 01/01/2017

Bill No. Sequence No.

000662 597

Page No. 1 of 1

#### MAKE CHECKS PAYABLE TO:

Betty Jane Horning, Collector Town of Mansfield 7691 Toad Hollow Rd Little Valley, NY 14755 716-938-9360 716-257-9288

#### TO PAY IN PERSON

Monday 9:30AM-3:30PM Thursday 5PM-8PM Saturday 9AM-1PM At Mansfield Town Hall 7691 Toad Hollow Rd

Niparts Eriks Niparts Gail 6277 Woodard Rd PO Box 515 Ellicottville, NY 14731

# SWIS S/B/L ADDRESS & LEGAL DESCRIPTION & CK DIGIT

55.001-1-10.20 046000

Address: 6277 Windsor Rd/woodard Rd

Town of: Mansfield Ellicottville Cent School:

NYS Tax & Finance School District Code:

210 - 1 Family Res Roll Sect. 1

4.90

Parcel Acreage: Account No.

**Bank Code** 

CNTY 21,300,484 **Estimated State Aid:** 

331.500

100.00

331.500

TOWN 143,891

PROPERTY TAXPAYER'S BILL OF RIGHTS

The Total Assessed Value of this property is:

The Uniform Percentage of Value used to establish assessments in your municipality was: The assessor estimates the Full Market Value of this property as of July 1, 2015 was:

If you feel your assessment is too high, you have the right to seek a reduction in the future. For further information, please talk to your assessor or go to www.cattco.org/real\_property. Please note that the period for filing complaints on the above assessment has passed.

For more information, call your assessor at 716/307-3959

Value Tax Purpose Full Value Estimate Value Exemption Exemption Tax Purpose Full Value Estimate

PROPERTY TAXES <u>Taxing Purpose</u>	Total Tax Levy	% Change From <u>Prior Year</u>	<b>Taxable Assessed Value or Units</b>	Rates per \$1000 or per Unit	Tax Amount	
County Tax - 2017	54,596,538	2.2	331,500.00	12.855235	4,261.51	
Town Tax - 2017	609,801	10.4	331,500.00	5.099040	1,690.33	
L.v. Fire Protection TOTAL	21,500	0.0	331,500.00	.696210	230.79	
If 65 or over, and this is your primary residence, you may be						
eligible for a Sr. Citizen exemption. You must apply by 3/1.						

Property description(s): 10 04 07

PENALTY SCHEDULE	renaity/interest	Amount	Total Due
Due By: 01/31/2017	0.00	6,182.63	6,182.63
02/28/2017	61.83	6,182.63	6,244.46
03/31/2017	123.65	6,182.63	6,306.28

TOTAL TAXES DUE

\$6,182.63

Apply For Third Party Notification By: 11/01/2017

#### CHECK BOX [ ] AND RETURN ENTIRE BILL FOR RECEIPT

Bill No. 000662 2017 TOWN & COUNTY TAXES 046000 55.001-1-10.20 RECEIVER'S STUB Mansfield Town of: Pay By: 01/31/2017 **Bank Code** 0.00 6.182.63 6.182.63 School: Ellicottville Cent 02/28/2017 61.83 6,182.63 6,244.46 Property Address: 6277 Windsor Rd/woodard Rd TOTAL TAXES DUE 03/31/2017 123.65 6,182.63 6,306.28 \$6,182.63

Niparts Eriks Niparts Gail 6277 Woodard Rd PO Box 515 Ellicottville, NY 14731



\* For Fiscal Year 01/01/2017 to 12/31/2017

\* Warrant Date 01/01/2017

Bill No. Sequence No.

000663 598

Page No.

1 of 1

#### MAKE CHECKS PAYABLE TO:

Betty Jane Horning, Collector Town of Mansfield 7691 Toad Hollow Rd Little Valley, NY 14755 716-938-9360 716-257-9288

#### TO PAY IN PERSON

Monday 9:30AM-3:30PM Thursday 5PM-8PM Saturday 9AM-1PM At Mansfield Town Hall 7691 Toad Hollow Rd

# SWIS S/B/L ADDRESS & LEGAL DESCRIPTION & CK DIGIT

55.001-2-23.1 046000 Address: Nys Rte 242 Town of: Mansfield Ellicottville Cent School:

NYS Tax & Finance School District Code:

314 - Rural vac<10 Roll Sect. 1 1.50

Parcel Acreage: Account No.

**Bank Code** 

CNTY 21,300,484 **Estimated State Aid:** 

2,200

2,200

100.00

TOWN 143,891

PROPERTY TAXPAYER'S BILL OF RIGHTS

Northrup John

PO Box 1465

The Total Assessed Value of this property is:

The Uniform Percentage of Value used to establish assessments in your municipality was:

Ellicottville, NY 14731

The assessor estimates the Full Market Value of this property as of July 1, 2015 was:

If you feel your assessment is too high, you have the right to seek a reduction in the future. For further information, please talk to your assessor or go to www.cattco.org/real\_property. Please note that the period for filing complaints on the above assessment has passed.

Value Tax Purpose Full Value Estimate Value Exemption Exemption Tax Purpose Full Value Estimate

PROPERTY TAXES		% Change From	Taxable Assessed Value or Units	Rates per \$1000	
Taxing Purpose	Total Tax Levy	Prior Year		or per Unit	Tax Amount
County Tax - 2017	54,596,538	2.2	2,200.00	12.855235	28.28
Town Tax - 2017	609,801	10.4	2,200.00	5.099040	11.22
Evil Fire Protection TO	TAL 24,291	0.0	2,200.00	.525293	1.16
If 65 or over, and this is your primary residence, you may be					
eligible for a Sr. Citizen exemption. You must apply by 3/1.					
For more information, call your assessor at 716/307-3959					

Property description(s): 02 04 07

Penalty/Interest	<u>Amount</u>	Total Due
0.00	40.66	40.66
0.41	40.66	41.07
0.81	40.66	41.47
	<b>0.00</b> 0.41	<b>0.00 40.66</b> 0.41 40.66

TOTAL TAXES DUE

\$40.66

Apply For Third Party Notification By: 11/01/2017

#### CHECK BOX [ ] AND RETURN ENTIRE BILL FOR RECEIPT

Bill No. 000663 2017 TOWN & COUNTY TAXES 046000 55.001-2-23.1 RECEIVER'S STUB Mansfield Town of: 40.66 Bank Code Pay By: 01/31/2017 0.00 40.66 School: Ellicottville Cent 02/28/2017 0.41 40.66 41.07 Property Address: TOTAL TAXES DUE Nys Rte 242 03/31/2017 0.81 40.66 41.47 \$40.66

Northrup John PO Box 1465 Ellicottville, NY 14731



\* For Fiscal Year 01/01/2017 to 12/31/2017

Bill No. Sequence No. Page No.

000664 599

1 of 1

\* Warrant Date 01/01/2017

#### MAKE CHECKS PAYABLE TO:

Betty Jane Horning, Collector Town of Mansfield 7691 Toad Hollow Rd Little Valley, NY 14755 716-938-9360 716-257-9288

#### TO PAY IN PERSON

Monday 9:30AM-3:30PM Thursday 5PM-8PM Saturday 9AM-1PM At Mansfield Town Hall 7691 Toad Hollow Rd

#### SWIS S/B/L ADDRESS & LEGAL DESCRIPTION & CK DIGIT

46.003-1-21.1 046000

Address: Hencoop Hollow Rd

Town of: Mansfield Ellicottville Cent School:

NYS Tax & Finance School District Code:

96.593

100.00

96.593

910 - Priv forest Roll Sect. 1

Parcel Acreage: 153.06 Account No. 0137

**Bank Code** 

**Estimated State Aid:** 

CNTY 21,300,484

TOWN 143,891

PROPERTY TAXPAYER'S BILL OF RIGHTS

Northrup John D

Ellicottville, NY 14731

PO Box 1465

The Total Assessed Value of this property is:

The Uniform Percentage of Value used to establish assessments in your municipality was: The assessor estimates the Full Market Value of this property as of July 1, 2015 was:

If you feel your assessment is too high, you have the right to seek a reduction in the future. For further information, please talk to your assessor or go to www.cattco.org/real\_property. Please note that the period for filing complaints

on the above assessment has passed.

For more information, call your assessor at 716/307-3959

Value Tax Purpose Full Value Estimate Value Exemption Exemption Tax Purpose Full Value Estimate

PROPERTY TAXES	T ( 1 T )	% Change From	Taxable Assessed Value or Units	Rates per \$1000	<b>T</b>	
Taxing Purpose	Total Tax Levy	<u>Prior Year</u>		<u>or per Unit</u>	Tax Amount	
County Tax - 2017	54,596,538	2.2	96,593.00	12.855235	1,241.73	
Town Tax - 2017	609,801	10.4	96,593.00	5.099040	492.53	
Evil Fire Protection TOTAL	24,291	0.0	96,593.00	.525293	50.74	
If 65 or over, and this is your primary residence, you may be						
eligible for a Sr. Citizen exemptio	n. You must apply by 3/1.					

Property description(s): 03 04 07

PENALTY SCHEDULE	Penaity/Interest	<u>Amount</u>	Total Due
Due By: 01/31/2017	0.00	1,785.00	1,785.00
02/28/2017	17.85	1,785.00	1,802.85
03/31/2017	35.70	1,785.00	1,820.70

TOTAL TAXES DUE

\$1,785.00

Apply For Third Party Notification By: 11/01/2017

#### CHECK BOX [ ] AND RETURN ENTIRE BILL FOR RECEIPT

Bill No. 000664 2017 TOWN & COUNTY TAXES 046000 46.003-1-21.1 RECEIVER'S STUB Mansfield Town of: Pay By: 01/31/2017 **Bank Code** 0.00 1.785.00 1.785.00 School: Ellicottville Cent 02/28/2017 17.85 1,785.00 1,802.85 Property Address: Hencoop Hollow Rd TOTAL TAXES DUE 03/31/2017 35.70 1,785.00 1,820.70 \$1,785.00

Northrup John D PO Box 1465 Ellicottville, NY 14731



\* For Fiscal Year 01/01/2017 to 12/31/2017

\* Warrant Date 01/01/2017

Bill No. Sequence No.

000666 600

Page No. 1 of 1

#### MAKE CHECKS PAYABLE TO:

Betty Jane Horning, Collector Town of Mansfield 7691 Toad Hollow Rd Little Valley, NY 14755 716-938-9360 716-257-9288

#### TO PAY IN PERSON

Monday 9:30AM-3:30PM Thursday 5PM-8PM Saturday 9AM-1PM At Mansfield Town Hall 7691 Toad Hollow Rd

## SWIS S/B/L ADDRESS & LEGAL DESCRIPTION & CK DIGIT

55.001-1-15.1 046000 Address: 7460 NYS Rte 242 Town of: Mansfield

Ellicottville Cent School: NYS Tax & Finance School District Code:

348,600

100.00

210 - 1 Family Res Roll Sect. 1 Parcel Acreage: 124.90

Account No. 0251

**Bank Code** 

CNTY 21,300,484 **Estimated State Aid:** 

TOWN 143,891

#### PROPERTY TAXPAYER'S BILL OF RIGHTS

Northrup Karl W

7624 Dublin Rd Salamanca, NY 14779

The Total Assessed Value of this property is:

The Uniform Percentage of Value used to establish assessments in your municipality was:

The assessor estimates the Full Market Value of this property as of July 1, 2015 was: 348,600 If you feel your assessment is too high, you have the right to seek a reduction in the future. For further information, please talk to your assessor or go to www.cattco.org/real\_property. Please note that the period for filing complaints

on the above assessment has passed.

For more information, call your assessor at 716/307-3959

Value Tax Purpose Full Value Estimate Value Exemption Exemption Tax Purpose Full Value Estimate

PROPERTY TAXES	<u> </u>		% Change From	Taxable Assessed Value or Units	Rates per \$1000	
Taxing Purpose		Total Tax Levy	Prior Year		or per Unit	Tax Amount
County Tax - 2017		54,596,538	2.2	348,600.00	12.855235	4,481.33
Town Tax - 2017		609,801	10.4	348,600.00	5.099040	1,777.53
L.v. Fire Protection	TOTAL	21,500	0.0	348,600.00	.696210	242.70
If 65 or over, and this	is your prima	ry residence, you may be				
eligible for a Sr. Citize	en exemption.	You must apply by 3/1.				

Property description(s): 17 04 07

PENALTY SCHEDULE	Penalty/Interest	<u>Amount</u>	Total Due
Due By: 01/31/2017	0.00	6,501.56	6,501.56
02/28/2017	65.02	6,501.56	6,566.58
03/31/2017	130.03	6,501.56	6,631.59

TOTAL TAXES DUE

\$6,501.56

000666

\$6,501.56

Apply For Third Party Notification By: 11/01/2017

6,501.56

6,566.58

6,631.59

#### CHECK BOX [ ] AND RETURN ENTIRE BILL FOR RECEIPT

Mansfield Town of: School: Ellicottville Cent Property Address: 7460 NYS Rte 242

2017 TOWN & COUNTY TAXES RECEIVER'S STUB Pay By: 01/31/2017 0.00 6.501.56 02/28/2017 65.02 6,501.56

130.03

03/31/2017

Northrup Karl W 7624 Dublin Rd Salamanca, NY 14779



6,501.56

046000 55.001-1-15.1

TOTAL TAXES DUE

Bill No.

**Bank Code** 

\* For Fiscal Year 01/01/2017 to 12/31/2017

\* Warrant Date 01/01/2017

Bill No. Sequence No.

000668

Page No.

601 1 of 1

#### MAKE CHECKS PAYABLE TO:

Betty Jane Horning, Collector Town of Mansfield 7691 Toad Hollow Rd Little Valley, NY 14755 716-938-9360 716-257-9288

#### TO PAY IN PERSON

Monday 9:30AM-3:30PM Thursday 5PM-8PM Saturday 9AM-1PM At Mansfield Town Hall 7691 Toad Hollow Rd

SWIS S/B/L ADDRESS & LEGAL DESCRIPTION & CK DIGIT

36.004-1-22 046000

Address: 7811 Cross Rd (Off)

Town of: Mansfield Ellicottville Cent School:

NYS Tax & Finance School District Code:

240 - Rural res Roll Sect. 1

12.07

Parcel Acreage: 0269

Account No.

**Bank Code** 

CNTY 21,300,484 **Estimated State Aid:** 

125,000

100.00

125,000

TOWN 143,891

Little Valley, NY 14755

PROPERTY TAXPAYER'S BILL OF RIGHTS The Total Assessed Value of this property is:

Nve Lawrence E

Nye Deborah 7811 Cross Rd

The Uniform Percentage of Value used to establish assessments in your municipality was:

The assessor estimates the Full Market Value of this property as of July 1, 2015 was:

If you feel your assessment is too high, you have the right to seek a reduction in the future. For further information, please talk to your assessor or go to www.cattco.org/real\_property. Please note that the period for filing complaints on the above assessment has passed.

For more information, call your assessor at 716/307-3959

Value Tax Purpose Full Value Estimate Value Exemption Exemption Tax Purpose Full Value Estimate

PROPERTY TAXES	<u>S</u>		% Change From	Taxable Assessed Value or Units	Rates per \$1000	
Taxing Purpose		Total Tax Levy	Prior Year	Tullunio I appendica y unue o a culto	or per Unit	Tax Amount
County Tax - 2017		54,596,538	2.2	125,000.00	12.855235	1,606.90
Town Tax - 2017		609,801	10.4	125,000.00	5.099040	637.38
Fire	TOTAL	55,000	1.0	125,000.00	1.249200	156.15
If 65 or over, and this is your primary residence, you may be						
eligible for a Sr. Citizen exemption. You must apply by 3/1.						

Property description(s): 31 04 07

PENALTY SCHEDULE	Penalty/Interest	Amount	<b>Total Due</b>	
Due By: 01/31/2017	0.00	2,400.43	2,400.43	
02/28/2017	24.00	2,400.43	2,424.43	
03/31/2017	48.01	2,400.43	2,448.44	

TOTAL TAXES DUE

\$2,400.43

Apply For Third Party Notification By: 11/01/2017

Ellicottville Cent

7811 Cross Rd (Off)

CHECK BOX [ ] AND RETURN ENTIRE BILL FOR RECEIPT

2017 TOWN & COUNTY TAXES RECEIVER'S STUB Mansfield

Pay By: 01/31/2017 0.00

02/28/2017 24.00 03/31/2017 48.01

2,400.43 2,400,43 2,400.43 2,424.43 2,400.43 2,448.44

Bill No. 000668 046000 36.004-1-22

**Bank Code** 

TOTAL TAXES DUE

\$2,400.43

Nye Lawrence E Nye Deborah 7811 Cross Rd Little Valley, NY 14755

Town of:

School:

Property Address:



\* For Fiscal Year 01/01/2017 to 12/31/2017

\* Warrant Date 01/01/2017

Bill No. Sequence No.

000669 602

Page No.

1 of 1

#### MAKE CHECKS PAYABLE TO:

Betty Jane Horning, Collector Town of Mansfield 7691 Toad Hollow Rd Little Valley, NY 14755 716-938-9360 716-257-9288

#### TO PAY IN PERSON

Monday 9:30AM-3:30PM Thursday 5PM-8PM Saturday 9AM-1PM At Mansfield Town Hall 7691 Toad Hollow Rd

# SWIS S/B/L ADDRESS & LEGAL DESCRIPTION & CK DIGIT

54.001-3-5.1 046000 Address: 6251 Hart Rd Town of: Mansfield Catt-LV Central School:

NYS Tax & Finance School District Code:

240 - Rural res Roll Sect. 1

20.70

Parcel Acreage:

Account No.

**Bank Code** 

CNTY 21,300,484 **Estimated State Aid:** 

115,100

TOWN 143,891

PROPERTY TAXPAYER'S BILL OF RIGHTS

O'Leary Timothy

Little Valley, NY 14755

O'Leary Laurie 6251 Hart Road

The Total Assessed Value of this property is:

The Uniform Percentage of Value used to establish assessments in your municipality was: 100.00 The assessor estimates the Full Market Value of this property as of July 1, 2015 was: 115,100

If you feel your assessment is too high, you have the right to seek a reduction in the future. For further information, please talk to your assessor or go to www.cattco.org/real\_property. Please note that the period for filing complaints

on the above assessment has passed.

For more information, call your assessor at 716/307-3959

Value Tax Purpose Full Value Estimate Value Exemption Exemption Tax Purpose Full Value Estimate

PROPERTY TAXES <u>Taxing Purpose</u>	Total Tax Levy	% Change From <u>Prior Year</u>	<b>Taxable Assessed Value or Units</b>	Rates per \$1000 or per Unit	Tax Amount
County Tax - 2017	54,596,538	2.2	115,100.00	12.855235	1,479.64
Town Tax - 2017	609,801	10.4	115,100.00	5.099040	586.90
L.v. Fire Protection TOTAL	21,500	0.0	115,100.00	.696210	80.13
If 65 or over, and this is your primary residence, you may be					
eligible for a Sr. Citizen exemption	You must apply by 3/1.				

Property description(s): 57 04 07

Penaity/Interest	<u>Amount</u>	<u> 1 otal Due</u>
0.00	2,146.67	2,146.67
21.47	2,146.67	2,168.14
42.93	2,146.67	2,189.60
	<b>0.00</b> 21.47	0.00     2,146.67       21.47     2,146.67

TOTAL TAXES DUE

\$2,146.67

Apply For Third Party Notification By: 11/01/2017

#### CHECK BOX [ ] AND RETURN ENTIRE BILL FOR RECEIPT

Bill No. 000669 2017 TOWN & COUNTY TAXES 046000 54.001-3-5.1 RECEIVER'S STUB Mansfield Town of: Pay By: 01/31/2017 **Bank Code** 0.00 2.146.67 2.146.67 School: Catt-LV Central 02/28/2017 21.47 2,146.67 2,168.14 6251 Hart Rd Property Address: TOTAL TAXES DUE 03/31/2017 42.93 2,146.67 2,189.60 \$2,146.67

O'Leary Timothy O'Leary Laurie 6251 Hart Road Little Valley, NY 14755



\* For Fiscal Year 01/01/2017 to 12/31/2017

\* Warrant Date 01/01/2017

Bill No. Sequence No.

000670 603

Page No.

1 of 1

#### MAKE CHECKS PAYABLE TO:

Betty Jane Horning, Collector Town of Mansfield 7691 Toad Hollow Rd Little Valley, NY 14755 716-938-9360 716-257-9288

#### TO PAY IN PERSON

Monday 9:30AM-3:30PM Thursday 5PM-8PM Saturday 9AM-1PM At Mansfield Town Hall 7691 Toad Hollow Rd

O'Rourke John C O'Rourke Janet A 6425 Woodard Rd

Ellicottville, NY 14731

#### SWIS S/B/L ADDRESS & LEGAL DESCRIPTION & CK DIGIT

55.001-1-4.21 046000 Address: 6425 Woodard Rd Town of: Mansfield

Ellicottville Cent NYS Tax & Finance School District Code:

210 - 1 Family Res Roll Sect. 1 3.75

Parcel Acreage: Account No.

**Bank Code** 

School:

**Estimated State Aid:** 

175,000

CNTY 21,300,484

TOWN 143,891

PROPERTY TAXPAYER'S BILL OF RIGHTS The Total Assessed Value of this property is:

The Uniform Percentage of Value used to establish assessments in your municipality was: 100.00 The assessor estimates the Full Market Value of this property as of July 1, 2015 was: 175,000

If you feel your assessment is too high, you have the right to seek a reduction in the future. For further information, please talk to your assessor or go to www.cattco.org/real\_property. Please note that the period for filing complaints on the above assessment has passed.

Value Tax Purpose Full Value Estimate Value Exemption Exemption Tax Purpose Full Value Estimate

PROPERTY TAXES  Taxing Purpose	Total Tax Levy	% Change From <u>Prior Year</u>	Taxable Assessed Value or Units	Rates per \$1000 or per Unit	Tax Amount
County Tax - 2017	54,596,538	2.2	175,000.00	12.855235	2,249.67
Town Tax - 2017	609,801	10.4	175,000.00	5.099040	892.33
Evil Fire Protection TOTAL	24,291	0.0	175,000.00	.525293	91.93
If 65 or over, and this is your primary residence, you may be					
eligible for a Sr. Citizen exemption. You must apply by 3/1.					
For more information, call your assessor at 716/307-3959					

PENALTY SCHEDULE	Penalty/Interest	Amount	<b>Total Due</b>	TOTAL TAYED DIE
Due By: 01/31/2017	0.00	3,233.93	3,233.93	TOTAL TAXES DUE
02/28/2017	32.34	3,233.93	3,266.27	
03/31/2017	64.68	3,233.93	3,298.61	

\$3,233.93

Apply For Third Party Notification By: 11/01/2017

CHECK BOX [ ] AND RETURN ENTIRE BILL FOR RECEIPT

Bill No. 000670 2017 TOWN & COUNTY TAXES 046000 55.001-1-4.21 RECEIVER'S STUB Mansfield Town of: Pay By: 01/31/2017 **Bank Code** 0.00 3.233.93 3,233,93 School: Ellicottville Cent 02/28/2017 32.34 3,233.93 3,266.27 Property Address: 6425 Woodard Rd TOTAL TAXES DUE 03/31/2017 64.68 3,233.93 3,298.61 \$3,233.93

O'Rourke John C O'Rourke Janet A 6425 Woodard Rd Ellicottville, NY 14731



\* For Fiscal Year 01/01/2017 to 12/31/2017

\* Warrant Date 01/01/2017

Bill No. Sequence No. Page No. 000671 604

604 1 of 1

#### MAKE CHECKS PAYABLE TO:

Betty Jane Horning, Collector Town of Mansfield 7691 Toad Hollow Rd Little Valley, NY 14755 716-938-9360 716-257-9288

#### TO PAY IN PERSON

Monday 9:30AM-3:30PM Thursday 5PM-8PM Saturday 9AM-1PM At Mansfield Town Hall 7691 Toad Hollow Rd

## SWIS S/B/L ADDRESS & LEGAL DESCRIPTION & CK DIGIT

046000 37.003-1-65

Address: 7712 Otto-Maples Rd

**Town of:** Mansfield **School:** Ellicottville Cent

NYS Tax & Finance School District Code:

112,400

210 - 1 Family Res **Roll Sect.** 1

**Parcel Dimensions:** 150.00 X 125.00

Account No. 0351

Bank Code

**Estimated State Aid:** 

CNTY 21,300,484

TOWN 143,891

PROPERTY TAXPAYER'S BILL OF RIGHTS

Oakes Randall L

Oakes Kathy M 7712 Otto-Maples Rd

Little Valley, NY 14755

The Total Assessed Value of this property is:

The **Uniform Percentage of Value** used to establish assessments in your municipality was:

The assessor estimates the **Full Market Value** of this property **as of July 1, 2015 was:** 

100.00 112.400

If you feel your assessment is too high, you have the right to seek a reduction in the future. For further information, please talk to your assessor or go to www.cattco.org/real\_property. Please note that the period for filing complaints

on the above assessment has passed.

For more information, call your assessor at 716/307-3959

**Exemption** Value Tax Purpose Full Value Estimate **Exemption** Value Tax Purpose Full Value Estimate

PROPERTY TAXES	<u>S</u>		% Change From	Taxable Assessed Value or Units	Rates per \$1000	
<b>Taxing Purpose</b>		Total Tax Levy	Prior Year		or per Unit	Tax Amount
County Tax - 2017		54,596,538	2.2	112,400.00	12.855235	1,444.93
Town Tax - 2017		609,801	10.4	112,400.00	5.099040	573.13
Fire	TOTAL	55,000	1.0	112,400.00	1.249200	140.41
If 65 or over, and this is your primary residence, you may be						
eligible for a Sr. Citizen exemption. You must apply by 3/1.						

Property description(s): 23 04 07

renaity/interest	Amount	1 otal Due
0.00	2,158.47	2,158.47
21.58	2,158.47	2,180.05
43.17	2,158.47	2,201.64
	<b>0.00</b> 21.58	0.00     2,158.47       21.58     2,158.47

TOTAL TAXES DUE

\$2,158.47

Apply For Third Party Notification By: 11/01/2017

Taxes paid by \_\_\_\_\_CA CH

#### CHECK BOX [ ] AND RETURN ENTIRE BILL FOR RECEIPT

Bill No. 000671 2017 TOWN & COUNTY TAXES 046000 RECEIVER'S STUB 37.003-1-65 Mansfield Town of: Pay By: 01/31/2017 **Bank Code** 0.00 2.158.47 2.158.47 School: Ellicottville Cent 02/28/2017 21.58 2,158.47 2,180.05 Property Address: TOTAL TAXES DUE 7712 Otto-Maples Rd 03/31/2017 2,201.64 43.17 2.158.47 \$2,158.47

Oakes Randall L Oakes Kathy M 7712 Otto-Maples Rd Little Valley, NY 14755



\* For Fiscal Year 01/01/2017 to 12/31/2017

\* Warrant Date 01/01/2017

Bill No. Sequence No.

000672 605

Page No.

1 of 1

#### MAKE CHECKS PAYABLE TO:

Betty Jane Horning, Collector Town of Mansfield 7691 Toad Hollow Rd Little Valley, NY 14755 716-938-9360 716-257-9288

#### TO PAY IN PERSON

Monday 9:30AM-3:30PM Thursday 5PM-8PM Saturday 9AM-1PM At Mansfield Town Hall 7691 Toad Hollow Rd

## SWIS S/B/L ADDRESS & LEGAL DESCRIPTION & CK DIGIT

45.001-2-14.2 046000

Address: 7122 Toad Hollow Rd

Town of: Mansfield Catt-LV Central School:

NYS Tax & Finance School District Code:

84,000

100.00

84,000

210 - 1 Family Res Roll Sect. 1

Parcel Acreage: 1.50

Account No.

**Bank Code** 

**Estimated State Aid:** 

CNTY 21,300,484

TOWN 143,891

PROPERTY TAXPAYER'S BILL OF RIGHTS

Oberholzer Michael R

Oberholzer Julieanne 3 Arlidge Dr

Rochester, NY 14016

The Total Assessed Value of this property is:

The Uniform Percentage of Value used to establish assessments in your municipality was: The assessor estimates the Full Market Value of this property as of July 1, 2015 was:

If you feel your assessment is too high, you have the right to seek a reduction in the future. For further information, please talk to your assessor or go to www.cattco.org/real\_property. Please note that the period for filing complaints on the above assessment has passed.

For more information, call your assessor at 716/307-3959

Value Tax Purpose Full Value Estimate Value Exemption Exemption Tax Purpose Full Value Estimate

PROPERTY TAX Taxing Purpose	<u>KES</u>	Total Tax Levy	% Change From <u>Prior Year</u>	<b>Taxable Assessed Value or Units</b>	Rates per \$1000 or per Unit	Tax Amount
County Tax - 2017	,	54,596,538	2.2	84,000.00	12.855235	1,079.84
Town Tax - 2017		609,801	10.4	84,000.00	5.099040	428.32
Fire	TOTAL	55,000	1.0	84,000.00	1.249200	104.93
If 65 or over, and this is your primary residence, you may be						
eligible for a Sr. C	itizen exemption	You must apply by 3/1.				

Property description(s): 61 04 07

Penalty/Interest	<u>Amount</u>	Total Due
0.00	1,613.09	1,613.09
16.13	1,613.09	1,629.22
32.26	1,613.09	1,645.35
	<b>0.00</b> 16.13	0.00 1,613.09 16.13 1,613.09

TOTAL TAXES DUE

\$1,613.09

Apply For Third Party Notification By: 11/01/2017

#### CHECK BOX [ ] AND RETURN ENTIRE BILL FOR RECEIPT

Bill No. 000672 2017 TOWN & COUNTY TAXES 046000 45.001-2-14.2 RECEIVER'S STUB Mansfield Town of: Pay By: 01/31/2017 **Bank Code** 0.00 1,613.09 1.613.09 School: Catt-LV Central 02/28/2017 16.13 1,613.09 1,629.22 Property Address: TOTAL TAXES DUE 7122 Toad Hollow Rd 03/31/2017 1,613.09 1,645.35 32.26 \$1,613.09

Oberholzer Michael R Oberholzer Julieanne 3 Arlidge Dr Rochester, NY 14016



\* For Fiscal Year 01/01/2017 to 12/31/2017

\* Warrant Date 01/01/2017

Bill No. Sequence No.

000673

Page No.

606 1 of 1

#### MAKE CHECKS PAYABLE TO:

Betty Jane Horning, Collector Town of Mansfield 7691 Toad Hollow Rd Little Valley, NY 14755 716-938-9360 716-257-9288

#### TO PAY IN PERSON

Monday 9:30AM-3:30PM Thursday 5PM-8PM Saturday 9AM-1PM At Mansfield Town Hall 7691 Toad Hollow Rd

## SWIS S/B/L ADDRESS & LEGAL DESCRIPTION & CK DIGIT

46.003-1-12 046000

Address: Ellicottville-Maples Rd

Town of: Mansfield Ellicottville Cent School:

NYS Tax & Finance School District Code:

29,900

100.00

314 - Rural vac<10 Roll Sect. 1

2.40

Parcel Acreage: Account No.

**Bank Code** 

**Estimated State Aid:** 

CNTY 21,300,484

TOWN 143,891

PROPERTY TAXPAYER'S BILL OF RIGHTS

Oehler Michael A

Oehler Beverly A 7567 Boston Štate Rd

Hamburg, NY 14075

The Total Assessed Value of this property is:

The Uniform Percentage of Value used to establish assessments in your municipality was: The assessor estimates the Full Market Value of this property as of July 1, 2015 was:

29,900 If you feel your assessment is too high, you have the right to seek a reduction in the future. For further information, please talk to your assessor or go to www.cattco.org/real\_property. Please note that the period for filing complaints

on the above assessment has passed.

For more information, call your assessor at 716/307-3959

Value Tax Purpose Full Value Estimate Value Exemption Exemption Tax Purpose Full Value Estimate

PROPERTY TAXES	T-4-1 T I	% Change From	Taxable Assessed Value or Units	Rates per \$1000	T A4
Taxing Purpose	<u>Total Tax Levy</u>	<u>Prior Year</u>		<u>or per Unit</u>	Tax Amount
County Tax - 2017	54,596,538	2.2	29,900.00	12.855235	384.37
Town Tax - 2017	609,801	10.4	29,900.00	5.099040	152.46
Evil Fire Protection TO	TAL 24,291	0.0	29,900.00	.525293	15.71
If 65 or over, and this is your primary residence, you may be					
eligible for a Sr. Citizen ex	emption. You must apply by 3/1.				

Property description(s): 04/05 04 07

PENALTY SCHEDULE	Penaity/Interest	<u>Amount</u>	Total Due
Due By: 01/31/2017	0.00	552.54	552.54
02/28/2017	5.53	552.54	558.07
03/31/2017	11.05	552.54	563.59

TOTAL TAXES DUE

\$552.54

Apply For Third Party Notification By: 11/01/2017

#### CHECK BOX [ ] AND RETURN ENTIRE BILL FOR RECEIPT

Bill No. 000673 2017 TOWN & COUNTY TAXES 046000 RECEIVER'S STUB 46.003-1-12 Mansfield Town of: Pay By: 01/31/2017 **Bank Code** 0.00 552.54 552.54 School: Ellicottville Cent 02/28/2017 5.53 552.54 558.07 Property Address: Ellicottville-Maples Rd TOTAL TAXES DUE 03/31/2017 552.54 563.59 11.05 \$552.54

Oehler Michael A Oehler Beverly A 7567 Boston State Rd Hamburg, NY 14075



\* For Fiscal Year 01/01/2017 to 12/31/2017

MAKE CHECKS PAYABLE TO:

Betty Jane Horning, Collector

716-938-9360 716-257-9288

Town of Mansfield

7691 Toad Hollow Rd

Little Valley, NY 14755

\* Warrant Date 01/01/2017

Bill No. Sequence No. Page No.

000674 607

1 of 1

SWIS S/B/L ADDRESS & LEGAL DESCRIPTION & CK DIGIT TO PAY IN PERSON

Monday 9:30AM-3:30PM

Thursday 5PM-8PM Saturday 9AM-1PM At Mansfield Town Hall

7691 Toad Hollow Rd

Ogiony Colleen PO Box 772

Ellicottville, NY 14731

46.003-1-21.4 046000

Address: 6652 Plum Creek Rd

Town of: Mansfield Ellicottville Cent School:

NYS Tax & Finance School District Code:

210 - 1 Family Res Roll Sect. 1 580.00 X 0.00

**Parcel Dimensions:** Account No.

**Bank Code** 

CNTY 21,300,484 **Estimated State Aid:** 

410,100

100.00

410,100

TOWN 143,891

PROPERTY TAXPAYER'S BILL OF RIGHTS The Total Assessed Value of this property is:

The Uniform Percentage of Value used to establish assessments in your municipality was: The assessor estimates the Full Market Value of this property as of July 1, 2015 was:

If you feel your assessment is too high, you have the right to seek a reduction in the future. For further information, please talk to your assessor or go to www.cattco.org/real\_property. Please note that the period for filing complaints

on the above assessment has passed.

For more information, call your assessor at 716/307-3959

Value Tax Purpose Full Value Estimate Value Exemption Exemption Tax Purpose Full Value Estimate

PROPERTY TAXES Taxing Purpose	Total Tax Levy	% Change From Prior Year	Taxable Assessed Value or Units	Rates per \$1000 or per Unit	Tax Amount
Tuning Turpose		<u> </u>		or per cane	
County Tax - 2017	54,596,538	2.2	410,100.00	12.855235	5,271.93
Town Tax - 2017	609,801	10.4	410,100.00	5.099040	2,091.12
Evil Fire Protection TOTAL	24,291	0.0	410,100.00	.525293	215.42
If 65 or over, and this is your primary residence, you may be					
eligible for a Sr. Citizen exempt	ion. You must apply by 3/1.				

Property description(s): 03 04 07 Lot 7 Plum Creek N

PENALTY SCHEDULE Penalty/Interest Amount **Total Due** Due By: 01/31/2017 0.00 7,578.47 7,578,47 02/28/2017 7,578.47 7,654.25 75.78 03/31/2017 151.57 7,578.47 7,730.04

TOTAL TAXES DUE

\$7,578.47

Apply For Third Party Notification By: 11/01/2017

Mansfield

Ellicottville Cent

6652 Plum Creek Rd

#### CHECK BOX [ ] AND RETURN ENTIRE BILL FOR RECEIPT

2017 TOWN & COUNTY TAXES RECEIVER'S STUB

Pay By: 01/31/2017 0.00 7,578,47 7,578,47 02/28/2017 75.78 7,578.47 03/31/2017 151.57 7,578.47

7,654.25 7,730.04

046000 46.003-1-21.4 **Bank Code** 

Bill No.

TOTAL TAXES DUE

\$7,578.47

000674

Ogiony Colleen PO Box 772 Ellicottville, NY 14731

Town of:

School:

Property Address:



\* For Fiscal Year 01/01/2017 to 12/31/2017

\* Warrant Date 01/01/2017

Bill No. Sequence No.

Page No.

#### MAKE CHECKS PAYABLE TO:

Betty Jane Horning, Collector Town of Mansfield 7691 Toad Hollow Rd Little Valley, NY 14755 716-938-9360 716-257-9288

#### TO PAY IN PERSON

Monday 9:30AM-3:30PM Thursday 5PM-8PM Saturday 9AM-1PM At Mansfield Town Hall 7691 Toad Hollow Rd

Olmstead Richard N 4551 Gulfshore Blvd N #1101 Naples, FL 34103

#### SWIS S/B/L ADDRESS & LEGAL DESCRIPTION & CK DIGIT

046000 55.001-1-4.20

Address: 6436 Watson Hill Ln

**Town of:** Mansfield **School:** Ellicottville Cent

**NYS Tax & Finance School District Code:** 

275,000

100.00

275,000

210 - 1 Family Res Roll Sect. 1

Parcel Acreage: Account No. 1156

Bank Code

**Estimated State Aid:** CNTY 21,300,484

3.16

TOWN 143,891

#### PROPERTY TAXPAYER'S BILL OF RIGHTS

The Total Assessed Value of this property is:

The **Uniform Percentage of Value** used to establish assessments in your municipality was: The assessor estimates the **Full Market Value** of this property **as of July 1, 2015 was:** 

If you feel your assessment is too high, you have the right to seek a reduction in the future. For further information, please talk to your assessor or go to www.cattco.org/real\_property. Please note that the period for filing complaints on the above assessment has passed.

Exemption Value Tax Purpose Full Value Estimate Exemption Value Tax Purpose Full Value Estimate

PROPERTY TAXES		% Change From	Taxable Assessed Value or Units	Rates per \$1000	
Taxing Purpose	Total Tax Levy	Prior Year		or per Unit	Tax Amount
County Tax - 2017	54,596,538	2.2	275,000.00	12.855235	3,535.19
Town Tax - 2017	609,801	10.4	275,000.00	5.099040	1,402.24
Evil Fire Protection TOTAL	24,291	0.0	275,000.00	.525293	144.46
If 65 or over, and this is your primary residence, you may be					
eligible for a Sr. Citizen exemption. You must apply by 3/1.					
For more information, call your assessor at 716/307-3959					

PENALTY SCHEDULE	Penalty/Interest	<b>Amount</b>	<b>Total Due</b>	TOT
Due By: 01/31/2017	0.00	5,081.89	5,081.89	TOT
02/28/2017	50.82	5,081.89	5,132.71	
03/31/2017	101.64	5,081.89	5,183.53	

TAL TAXES DUE \$5,081.89

Apply For Third Party Notification By: 11/01/2017

Taxes paid by \_\_\_\_\_CA CF

#### CHECK BOX [ ] AND RETURN ENTIRE BILL FOR RECEIPT

Town of: Mansfield
School: Ellicottville Cent

6436 Watson Hill Ln

 RECEIVER'S STUB

 Pay By:
 01/31/2017
 0.0

 02/28/2017
 50.8

 03/31/2017
 101.6

 0.00
 5,081.89

 50.82
 5,081.89

 101.64
 5,081.89

2017 TOWN & COUNTY TAXES

**5,081.89** 5,132.71 5,183.53

Bill No. 000675 046000 55.001-1-4.20

Bank Code

TOTAL TAXES DUE

\$5,081.89

Olmstead Richard N 4551 Gulfshore Blvd N #1101 Naples, FL 34103

Property Address:



\* For Fiscal Year 01/01/2017 to 12/31/2017

\* Warrant Date 01/01/2017

Bill No. Sequence No.

000676 609

Page No.

1 of 1

#### MAKE CHECKS PAYABLE TO:

Betty Jane Horning, Collector Town of Mansfield 7691 Toad Hollow Rd Little Valley, NY 14755 716-938-9360 716-257-9288

#### TO PAY IN PERSON

Monday 9:30AM-3:30PM Thursday 5PM-8PM Saturday 9AM-1PM At Mansfield Town Hall 7691 Toad Hollow Rd

SWIS S/B/L ADDRESS & LEGAL DESCRIPTION & CK DIGIT

45.002-1-11.2 046000 Address: 7396 Barse Rd Town of: Mansfield Catt-LV Central School:

NYS Tax & Finance School District Code:

210 - 1 Family Res Roll Sect. 1

Parcel Acreage:

Account No.

**Bank Code** 

**Estimated State Aid:** TOWN 143,891

103.500

100.00

103,500

CNTY 21,300,484

1.35

PROPERTY TAXPAYER'S BILL OF RIGHTS

Olson Renee

7396 Barse Rd

Little Valley, NY 14755

The Total Assessed Value of this property is:

For more information, call your assessor at 716/307-3959

The Uniform Percentage of Value used to establish assessments in your municipality was:

The assessor estimates the Full Market Value of this property as of July 1, 2015 was:

If you feel your assessment is too high, you have the right to seek a reduction in the future. For further information, please talk to your assessor or go to www.cattco.org/real\_property. Please note that the period for filing complaints on the above assessment has passed.

Value Tax Purpose Full Value Estimate Value Exemption Exemption Tax Purpose Full Value Estimate

PROPERTY TAXES	<u>S</u>		% Change From	Taxable Assessed Value or Units	Rates per \$1000	
Taxing Purpose		Total Tax Levy	Prior Year		or per Unit	Tax Amount
County Tax - 2017		54,596,538	2.2	103,500.00	12.855235	1,330.52
Town Tax - 2017		609,801	10.4	103,500.00	5.099040	527.75
Fire	TOTAL	55,000	1.0	103,500.00	1.249200	129.29
If 65 or over, and this is your primary residence, you may be						
eligible for a Sr. Citiz	en exemption.	You must apply by 3/1.				

Property description(s): 30 04 07

Penalty/Interest	<u>Amount</u>	<u> 1 otal Due</u>
0.00	1,987.56	1,987.56
19.88	1,987.56	2,007.44
39.75	1,987.56	2,027.31
	<b>0.00</b> 19.88	0.00         1,987.56           19.88         1,987.56

TOTAL TAXES DUE

\$1,987.56

000676

Apply For Third Party Notification By: 11/01/2017

#### CHECK BOX [ ] AND RETURN ENTIRE BILL FOR RECEIPT

Bill No. 2017 TOWN & COUNTY TAXES 046000 45.002-1-11.2 RECEIVER'S STUB Mansfield Town of: Pay By: 01/31/2017 **Bank Code** 0.00 1.987.56 1.987.56 School: Catt-LV Central 02/28/2017 19.88 1,987.56 2,007.44 Property Address: 7396 Barse Rd TOTAL TAXES DUE 03/31/2017 39.75 1,987.56 2,027.31 \$1,987.56

Olson Renee 7396 Barse Rd Little Valley, NY 14755



\* For Fiscal Year 01/01/2017 to 12/31/2017

\* Warrant Date 01/01/2017

Bill No. Sequence No.

000677 610

Page No.

1 of 1

### MAKE CHECKS PAYABLE TO:

Betty Jane Horning, Collector Town of Mansfield 7691 Toad Hollow Rd Little Valley, NY 14755 716-938-9360 716-257-9288

#### TO PAY IN PERSON

Monday 9:30AM-3:30PM Thursday 5PM-8PM Saturday 9AM-1PM At Mansfield Town Hall 7691 Toad Hollow Rd

# SWIS S/B/L ADDRESS & LEGAL DESCRIPTION & CK DIGIT

46.003-1-43.16 046000 Address: 7409 Watson Rd Town of: Mansfield Ellicottville Cent School:

NYS Tax & Finance School District Code:

210 - 1 Family Res Roll Sect. 1

Parcel Acreage: 4.35

Account No.

**Bank Code** 

CNTY 21,300,484 **Estimated State Aid:** 

326,500

100.00

326,500

TOWN 143,891

PROPERTY TAXPAYER'S BILL OF RIGHTS

Olszak Joseph P

3011 Stonebrooke Ln Medina, OH 44256

The Total Assessed Value of this property is:

For more information, call your assessor at 716/307-3959

The Uniform Percentage of Value used to establish assessments in your municipality was:

The assessor estimates the Full Market Value of this property as of July 1, 2015 was:

If you feel your assessment is too high, you have the right to seek a reduction in the future. For further information, please talk to your assessor or go to www.cattco.org/real\_property. Please note that the period for filing complaints on the above assessment has passed.

Value Tax Purpose Full Value Estimate Value Exemption Exemption Tax Purpose Full Value Estimate

PROPERTY TAXES		% Change From	Taxable Assessed Value or Units	Rates per \$1000	
Taxing Purpose	Total Tax Levy	Prior Year		or per Unit	Tax Amount
County Tax - 2017	54,596,538	2.2	326,500.00	12.855235	4,197.23
Town Tax - 2017	609,801	10.4	326,500.00	5.099040	1,664.84
Evil Fire Protection TO	TAL 24,291	0.0	326,500.00	.525293	171.51
If 65 or over, and this is yo	our primary residence, you may be				
eligible for a Sr. Citizen ex	temption. You must apply by 3/1.				

PENALT	Y SCHEDULE	Penalty/Interest	Amount	<b>Total Due</b>
Due By:	01/31/2017	0.00	6,033.58	6,033.58
	02/28/2017	60.34	6,033.58	6,093.92
	03/31/2017	120.67	6,033.58	6,154.25

TOTAL TAXES DUE

\$6,033.58

000677

\$6,033.58

Bill No.

**Bank Code** 

046000 46.003-1-43.16

TOTAL TAXES DUE

Apply For Third Party Notification By: 11/01/2017

#### CHECK BOX [ ] AND RETURN ENTIRE BILL FOR RECEIPT

2017 TOWN & COUNTY TAXES RECEIVER'S STUB Mansfield Town of: Pay By: 01/31/2017 0.00 School: Ellicottville Cent 7409 Watson Rd Property Address:

6.033.58 6.033.58 02/28/2017 60.34 6,033.58 6,093.92 03/31/2017 120.67 6,033.58 6,154.25

Olszak Joseph P 3011 Stonebrooke Ln Medina, OH 44256



\* For Fiscal Year 01/01/2017 to 12/31/2017

\* Warrant Date 01/01/2017

Bill No. Sequence No.

000678 611

Page No.

1 of 1

#### MAKE CHECKS PAYABLE TO:

Betty Jane Horning, Collector Town of Mansfield 7691 Toad Hollow Rd Little Valley, NY 14755 716-938-9360 716-257-9288

#### TO PAY IN PERSON

Monday 9:30AM-3:30PM Thursday 5PM-8PM Saturday 9AM-1PM At Mansfield Town Hall 7691 Toad Hollow Rd

Orzel David Iacucci Barbara 4545 East Overlook Dr Williamsville, NY 14221

PROPERTY TAXPAYER'S BILL OF RIGHTS

For more information, call your assessor at 716/307-3959

#### SWIS S/B/L ADDRESS & LEGAL DESCRIPTION & CK DIGIT

55.001-2-35.6 046000

Address: Hencoop Hollow Rd

Town of: Mansfield Ellicottville Cent School:

NYS Tax & Finance School District Code:

314 - Rural vac<10 Roll Sect. 1

Parcel Acreage: 1.00 Account No.

**Bank Code** 

CNTY 21,300,484 **Estimated State Aid:** 

TOWN 143,891

The Total Assessed Value of this property is: 66,500 The Uniform Percentage of Value used to establish assessments in your municipality was: 100.00 The assessor estimates the Full Market Value of this property as of July 1, 2015 was: 66,500

If you feel your assessment is too high, you have the right to seek a reduction in the future. For further information, please talk to your assessor or go to www.cattco.org/real\_property. Please note that the period for filing complaints on the above assessment has passed.

Value Tax Purpose Full Value Estimate Value Exemption Exemption Tax Purpose Full Value Estimate

PROPERTY TAXES  Taxing Purpose	Total Tax Levy	% Change From <u>Prior Year</u>	<b>Taxable Assessed Value or Units</b>	Rates per \$1000 or per Unit	Tax Amount
County Tax - 2017	54,596,538	2.2	66,500.00	12.855235	854.87
Town Tax - 2017	609,801	10.4	66,500.00	5.099040	339.09
Evil Fire Protection TOTAL	24,291	0.0	66,500.00	.525293	34.93
If 65 or over, and this is your prima	ary residence, you may be				
eligible for a Sr. Citizen exemption	You must apply by 3/1.				

Property description(s): 02 04 07

PENALTY SCHEDULE	renaity/interest	Amount	1 otai Due
Due By: 01/31/2017	0.00	1,228.89	1,228.89
02/28/2017	12.29	1,228.89	1,241.18
03/31/2017	24.58	1,228.89	1,253.47

TOTAL TAXES DUE

\$1,228.89

Apply For Third Party Notification By: 11/01/2017

#### CHECK BOX [ ] AND RETURN ENTIRE BILL FOR RECEIPT

Bill No. 000678 2017 TOWN & COUNTY TAXES 046000 55.001-2-35.6 RECEIVER'S STUB Mansfield Town of: Pay By: 01/31/2017 **Bank Code** 0.00 1,228.89 1,228.89 School: Ellicottville Cent 02/28/2017 12.29 1,228.89 1,241.18 Property Address: TOTAL TAXES DUE Hencoop Hollow Rd 03/31/2017 24.58 1,228.89 1,253.47 \$1,228.89

Orzel David Iacucci Barbara 4545 East Overlook Dr Williamsville, NY 14221



\* For Fiscal Year 01/01/2017 to 12/31/2017

\* Warrant Date 01/01/2017

Bill No. Sequence No.

000679

Page No.

612 1 of 1

#### MAKE CHECKS PAYABLE TO:

Betty Jane Horning, Collector Town of Mansfield 7691 Toad Hollow Rd Little Valley, NY 14755 716-938-9360 716-257-9288

#### TO PAY IN PERSON

Monday 9:30AM-3:30PM Thursday 5PM-8PM Saturday 9AM-1PM At Mansfield Town Hall 7691 Toad Hollow Rd

# SWIS S/B/L ADDRESS & LEGAL DESCRIPTION & CK DIGIT

45.001-2-17 046000

Address: 7045 Toad Hollow Rd

Town of: Mansfield Catt-LV Central School:

NYS Tax & Finance School District Code:

260 - Seasonal res Roll Sect. 1

Parcel Acreage:

9.38

Account No.

**Bank Code** 

CNTY 21,300,484 **Estimated State Aid:** 

56,000

100.00

56,000

TOWN 143,891

PROPERTY TAXPAYER'S BILL OF RIGHTS

Osinski Dennis M

Osinski Kathleen A 48 Round Trail Rd

West Seneca, NY 14218

The Total Assessed Value of this property is:

The Uniform Percentage of Value used to establish assessments in your municipality was: The assessor estimates the Full Market Value of this property as of July 1, 2015 was:

If you feel your assessment is too high, you have the right to seek a reduction in the future. For further information, please talk to your assessor or go to www.cattco.org/real\_property. Please note that the period for filing complaints on the above assessment has passed.

For more information, call your assessor at 716/307-3959

Value Tax Purpose Full Value Estimate Value Exemption Exemption Tax Purpose Full Value Estimate

PROPERTY TAXES	<u>S</u>		% Change From	Taxable Assessed Value or Units	Rates per \$1000	
Taxing Purpose		Total Tax Levy	Prior Year		or per Unit	Tax Amount
County Tax - 2017		54,596,538	2.2	56,000.00	12.855235	719.89
Town Tax - 2017		609,801	10.4	56,000.00	5.099040	285.55
Fire	TOTAL	55,000	1.0	56,000.00	1.249200	69.96
If 65 or over, and this is your primary residence, you may be						
eligible for a Sr. Citiz	en exemption.	You must apply by 3/1.				

Property description(s): 53 04 07

Penaity/Interest	<u>Amount</u>	<u> 1 otai Due</u>
0.00	1,075.40	1,075.40
10.75	1,075.40	1,086.15
21.51	1,075.40	1,096.91
	<b>0.00</b> 10.75	0.00 1,075.40 10.75 1,075.40

TOTAL TAXES DUE

\$1,075.40

Apply For Third Party Notification By: 11/01/2017

#### CHECK BOX [ ] AND RETURN ENTIRE BILL FOR RECEIPT

Bill No. 000679 2017 TOWN & COUNTY TAXES 046000 RECEIVER'S STUB 45.001-2-17 Mansfield Town of: Pay By: 01/31/2017 **Bank Code** 0.00 1.075.40 1.075.40 School: Catt-LV Central 02/28/2017 10.75 1,075.40 1,086.15 Property Address: 7045 Toad Hollow Rd TOTAL TAXES DUE 03/31/2017 21.51 1,075.40 1,096.91 \$1,075.40

Osinski Dennis M Osinski Kathleen A 48 Round Trail Rd West Seneca, NY 14218



\* For Fiscal Year 01/01/2017 to 12/31/2017

\* Warrant Date 01/01/2017

Bill No. Sequence No.

000680 613 1 of 1

Page No.

#### MAKE CHECKS PAYABLE TO:

Betty Jane Horning, Collector Town of Mansfield 7691 Toad Hollow Rd Little Valley, NY 14755 716-938-9360 716-257-9288

#### TO PAY IN PERSON

Monday 9:30AM-3:30PM Thursday 5PM-8PM Saturday 9AM-1PM At Mansfield Town Hall 7691 Toad Hollow Rd

## SWIS S/B/L ADDRESS & LEGAL DESCRIPTION & CK DIGIT

46.003-1-8.6 046000

Address: 7350 Mountain Gate Dr

Town of: Mansfield Ellicottville Cent School:

NYS Tax & Finance School District Code:

355,000

100.00

355,000

210 - 1 Family Res Roll Sect. 1

Parcel Acreage: Account No.

5.03

**Bank Code** 

**Estimated State Aid:** 

CNTY 21,300,484

TOWN 143,891

PROPERTY TAXPAYER'S BILL OF RIGHTS

Osinski Kevin

Buffalo, NY 14202

Osinski Jodi 108 Rivermist Dr

The Total Assessed Value of this property is:

The Uniform Percentage of Value used to establish assessments in your municipality was:

The assessor estimates the Full Market Value of this property as of July 1, 2015 was:

If you feel your assessment is too high, you have the right to seek a reduction in the future. For further information, please talk to your assessor or go to www.cattco.org/real\_property. Please note that the period for filing complaints on the above assessment has passed.

For more information, call your assessor at 716/307-3959

Value Tax Purpose Full Value Estimate Value Exemption Exemption Tax Purpose Full Value Estimate

PROPERTY TAXES		% Change From	Taxable Assessed Value or Units	Rates per \$1000		
Taxing Purpose	Total Tax Levy	Prior Year		or per Unit	Tax Amount	
County Tax - 2017	54,596,538	2.2	355,000.00	12.855235	4,563.61	
Town Tax - 2017	609,801	10.4	355,000.00	5.099040	1,810.16	
Evil Fire Protection TOTAL	24,291	0.0	355,000.00	.525293	186.48	
If 65 or over, and this is your primary residence, you may be						
eligible for a Sr. Citizen exemp	tion. You must apply by 3/1.					

Property description(s): 12 04 07 Lot 5 Mountain Gate

PENALTY SCHEDULE Penalty/Interest Amount **Total Due** Due By: 01/31/2017 0.00 6,560.25 6.560.25 02/28/2017 6,560.25 6,625.85 65.60 03/31/2017 131.21 6,560.25 6,691.46

TOTAL TAXES DUE

\$6,560.25

Apply For Third Party Notification By: 11/01/2017

Mansfield

Ellicottville Cent

7350 Mountain Gate Dr

#### CHECK BOX [ ] AND RETURN ENTIRE BILL FOR RECEIPT

2017 TOWN & COUNTY TAXES RECEIVER'S STUB

Pay By: 01/31/2017

02/28/2017

03/31/2017

0.00 6,560.25 65.60 6,560.25 131.21 6,560.25 6,560.25 6,625.85

6,691.46

Bill No. 000680 046000 46.003-1-8.6

**Bank Code** 

TOTAL TAXES DUE

\$6,560.25

Osinski Kevin Osinski Iodi 108 Rivermist Dr Buffalo, NY 14202

Town of:

School:

Property Address:



\* For Fiscal Year 01/01/2017 to 12/31/2017

\* Warrant Date 01/01/2017

Bill No. Sequence No.

000681 614

Page No. 1 of 1

## MAKE CHECKS PAYABLE TO:

Betty Jane Horning, Collector Town of Mansfield 7691 Toad Hollow Rd Little Valley, NY 14755 716-938-9360 716-257-9288

#### TO PAY IN PERSON

Monday 9:30AM-3:30PM Thursday 5PM-8PM Saturday 9AM-1PM At Mansfield Town Hall 7691 Toad Hollow Rd

Palmo Dominick V 5 Lakewood Dr Orchard Park, NY 14127

# SWIS S/B/L ADDRESS & LEGAL DESCRIPTION & CK DIGIT

45.004-1-25.6 046000

Address: 6689 Shuppenhouer Rd

Town of: Mansfield Catt-LV Central School:

NYS Tax & Finance School District Code:

240 - Rural res Roll Sect. 1

Parcel Acreage:

21.85

Account No. 1080

**Bank Code** 

CNTY 21,300,484 **Estimated State Aid:** 184,400

100.00

184,400

TOWN 143,891

PROPERTY TAXPAYER'S BILL OF RIGHTS

The Total Assessed Value of this property is:

For more information, call your assessor at 716/307-3959

The Uniform Percentage of Value used to establish assessments in your municipality was: The assessor estimates the Full Market Value of this property as of July 1, 2015 was:

If you feel your assessment is too high, you have the right to seek a reduction in the future. For further information, please talk to your assessor or go to www.cattco.org/real\_property. Please note that the period for filing complaints on the above assessment has passed.

Value Tax Purpose Full Value Estimate Value Exemption Exemption Tax Purpose Full Value Estimate

PROPERTY TAXES  Taxing Purpose		Total Tax Levy	% Change From <u>Prior Year</u>	Taxable Assessed Value or Units	Rates per \$1000 or per Unit	Tax Amount
County Tax - 2017		54,596,538	2.2	184,400.00	12.855235	2,370.51
Town Tax - 2017		609,801	10.4	184,400.00	5.099040	940.26
Fire	TOTAL	55,000	1.0	184,400.00	1.249200	230.35
If 65 or over, and this is	s your primary i	residence, you may be				
eligible for a Sr. Citizen	exemption. Y	ou must apply by 3/1.				

Property description(s): 51 04 07

Penaity/Interest	<u>Amount</u>	<u> 1 otai Due</u>
0.00	3,541.12	3,541.12
35.41	3,541.12	3,576.53
70.82	3,541.12	3,611.94
	<b>0.00</b> 35.41	0.00     3,541.12       35.41     3,541.12

TOTAL TAXES DUE

\$3,541.12

Apply For Third Party Notification By: 11/01/2017

#### CHECK BOX [ ] AND RETURN ENTIRE BILL FOR RECEIPT

Bill No. 000681 2017 TOWN & COUNTY TAXES 046000 45.004-1-25.6 RECEIVER'S STUB Mansfield Town of: 3,541.12 Bank Code Pay By: 01/31/2017 0.00 3,541.12 School: Catt-LV Central 02/28/2017 35.41 3,541.12 3,576.53 Property Address: TOTAL TAXES DUE 6689 Shuppenhouer Rd 70.82 03/31/2017 3,541.12 3,611.94 \$3,541.12

Palmo Dominick V 5 Lakewood Dr Orchard Park, NY 14127



\* For Fiscal Year 01/01/2017 to 12/31/2017

\* Warrant Date 01/01/2017

Bill No. Sequence No.

000682

Page No.

615 1 of 1

### MAKE CHECKS PAYABLE TO:

Betty Jane Horning, Collector Town of Mansfield 7691 Toad Hollow Rd Little Valley, NY 14755 716-938-9360 716-257-9288

#### TO PAY IN PERSON

Monday 9:30AM-3:30PM Thursday 5PM-8PM Saturday 9AM-1PM At Mansfield Town Hall 7691 Toad Hollow Rd

Palumbo Fred 56 Baker Ct

Lackawanna, NY 14218

## SWIS S/B/L ADDRESS & LEGAL DESCRIPTION & CK DIGIT

54.001-2-11.1 046000 Address: Hart Rd (Off) Town of: Mansfield Catt-LV Central School:

NYS Tax & Finance School District Code:

9,000

9,000

100.00

312 - Vac w/imprv Roll Sect. 1 6.98

Parcel Acreage: Account No.

**Estimated State Aid:** 

**Bank Code** 

CNTY 21,300,484

TOWN 143,891

#### PROPERTY TAXPAYER'S BILL OF RIGHTS

The Total Assessed Value of this property is:

The Uniform Percentage of Value used to establish assessments in your municipality was: The assessor estimates the Full Market Value of this property as of July 1, 2015 was:

If you feel your assessment is too high, you have the right to seek a reduction in the future. For further information, please talk to your assessor or go to www.cattco.org/real\_property. Please note that the period for filing complaints

on the above assessment has passed.

For more information, call your assessor at 716/307-3959

Value Tax Purpose Full Value Estimate Value Exemption Exemption Tax Purpose Full Value Estimate

PROPERTY TAXES <u>Taxing Purpose</u>	Total Tax Levy	% Change From <u>Prior Year</u>	Taxable Assessed Value or Units	Rates per \$1000 or per Unit	Tax Amount
County Tax - 2017	54,596,538	2.2	9,000.00	12.855235	115.70
Town Tax - 2017	609,801	10.4	9,000.00	5.099040	45.89
L.v. Fire Protection TOTAL	21,500	0.0	9,000.00	.696210	6.27
If 65 or over, and this is your prir	nary residence, you may be				
eligible for a Sr. Citizen exemption	on. You must apply by 3/1.				

Property description(s): 58 04 07 Lot 11 High Meadows

PENALTY SCHEDULE	Penalty/Interest	<u>Amount</u>	Total Due
Due By: 01/31/2017	0.00	167.86	167.86
02/28/2017	1.68	167.86	169.54
03/31/2017	3.36	167.86	171.22
03/31/2017	3.36	167.86	171.22

TOTAL TAXES DUE

\$167.86

Apply For Third Party Notification By: 11/01/2017

#### CHECK BOX [ ] AND RETURN ENTIRE BILL FOR RECEIPT

Bill No. 000682 2017 TOWN & COUNTY TAXES 046000 54.001-2-11.1 RECEIVER'S STUB Mansfield Town of: Pay By: 01/31/2017 **Bank Code** 0.00 167.86 167.86 School: Catt-LV Central 02/28/2017 1.68 167.86 169.54 Property Address: Hart Rd (Off) TOTAL TAXES DUE 171.22 03/31/2017 167.86 3.36 \$167.86

Palumbo Fred 56 Baker Ct Lackawanna, NY 14218



\* For Fiscal Year 01/01/2017 to 12/31/2017

\* Warrant Date 01/01/2017

Bill No. Sequence No.

000683 616

Page No.

1 of 1

# MAKE CHECKS PAYABLE TO:

Betty Jane Horning, Collector Town of Mansfield 7691 Toad Hollow Rd Little Valley, NY 14755 716-938-9360 716-257-9288

#### TO PAY IN PERSON

Monday 9:30AM-3:30PM Thursday 5PM-8PM Saturday 9AM-1PM At Mansfield Town Hall 7691 Toad Hollow Rd

# SWIS S/B/L ADDRESS & LEGAL DESCRIPTION & CK DIGIT

45.004-1-20 046000

Address: 8133 Meacham Hill Rd

Town of: Mansfield Ellicottville Cent School:

NYS Tax & Finance School District Code:

270 - Mfg housing Roll Sect. 1

Parcel Acreage: 9.60

Account No.

**Bank Code** 

CNTY 21,300,484 **Estimated State Aid:** 

74,800

100.00

74,800

TOWN 143,891

PROPERTY TAXPAYER'S BILL OF RIGHTS The Total Assessed Value of this property is:

Papay Timothy

8133 Meacham Hill Rd Salamanca, NY 14779

The Uniform Percentage of Value used to establish assessments in your municipality was: The assessor estimates the Full Market Value of this property as of July 1, 2015 was:

If you feel your assessment is too high, you have the right to seek a reduction in the future. For further information, please talk to your assessor or go to www.cattco.org/real\_property. Please note that the period for filing complaints

on the above assessment has passed.

Value Tax Purpose Full Value Estimate Value Exemption Exemption Tax Purpose Full Value Estimate

PROPERTY TAXE	<u>'S</u>		% Change From	Taxable Assessed Value or Units	Rates per \$1000	
Taxing Purpose		Total Tax Levy	Prior Year		or per Unit	Tax Amount
County Tax - 2017		54,596,538	2.2	74,800.00	12.855235	961.57
Town Tax - 2017		609,801	10.4	74,800.00	5.099040	381.41
Fire	TOTAL	55,000	1.0	74,800.00	1.249200	93.44
If 65 or over, and this is your primary residence, you may be						
eligible for a Sr. Citizen exemption. You must apply by 3/1.						
For more information	n, call your asso	essor at 716/307-3959				

Property description(s): 36 04 07

PENALTY SCHE	EDULE <u>Penalty/Inter</u>	rest Amount	Total Due
Due By: 01/31/20	17 0.00	1,436.42	1,436.42
02/28/20	17 14.36	1,436.42	1,450.78
03/31/20	17 28.73	1,436.42	1,465.15

TOTAL TAXES DUE

\$1,436.42

Apply For Third Party Notification By: 11/01/2017

#### CHECK BOX [ ] AND RETURN ENTIRE BILL FOR RECEIPT

Bill No. 000683 2017 TOWN & COUNTY TAXES 046000 RECEIVER'S STUB 45.004-1-20 Mansfield Town of: Pay By: 01/31/2017 **Bank Code** 0.00 1,436,42 1,436,42 School: Ellicottville Cent 02/28/2017 14.36 1,436.42 1,450.78 Property Address: 8133 Meacham Hill Rd TOTAL TAXES DUE 03/31/2017 28.73 1,436.42 1,465.15 \$1,436.42

Papay Timothy 8133 Meacham Hill Rd Salamanca, NY 14779



\* For Fiscal Year 01/01/2017 to 12/31/2017

\* Warrant Date 01/01/2017

Bill No. Sequence No.

000684

Page No.

617 1 of 1

# MAKE CHECKS PAYABLE TO:

Betty Jane Horning, Collector Town of Mansfield 7691 Toad Hollow Rd Little Valley, NY 14755 716-938-9360 716-257-9288

#### TO PAY IN PERSON

Monday 9:30AM-3:30PM Thursday 5PM-8PM Saturday 9AM-1PM At Mansfield Town Hall 7691 Toad Hollow Rd

45.004-1-21 046000

Address: Schuppenhauer Rd (Off)

Town of: Mansfield Ellicottville Cent **School:** 

NYS Tax & Finance School District Code:

17,300

100.00

SWIS S/B/L ADDRESS & LEGAL DESCRIPTION & CK DIGIT

323 - Vacant rural Roll Sect. 1

Parcel Acreage:

20.54

Account No. 0166

**Bank Code** 

**Estimated State Aid:** 

CNTY 21,300,484

TOWN 143,891

PROPERTY TAXPAYER'S BILL OF RIGHTS

Papay Timothy J

8133 Meacham Hill Rd Salamanca, NY 14779

The Total Assessed Value of this property is:

The Uniform Percentage of Value used to establish assessments in your municipality was: The assessor estimates the Full Market Value of this property as of July 1, 2015 was:

17,300 If you feel your assessment is too high, you have the right to seek a reduction in the future. For further information, please talk to your assessor or go to www.cattco.org/real\_property. Please note that the period for filing complaints

on the above assessment has passed.

For more information, call your assessor at 716/307-3959

Value Tax Purpose Full Value Estimate Value Exemption Exemption Tax Purpose Full Value Estimate

PROPERTY TA Taxing Purpose		Total Tax Levy	% Change From <u>Prior Year</u>	Taxable Assessed Value or Units	Rates per \$1000 or per Unit	<u>Tax Amount</u>
County Tax - 201	17	54,596,538	2.2	17,300.00	12.855235	222.40
Town Tax - 2017	•	609,801	10.4	17,300.00	5.099040	88.21
Fire	TOTAL	55,000	1.0	17,300.00	1.249200	21.61
If 65 or over, and	this is your prima	ry residence, you may be				
eligible for a Sr. (	Citizen exemption	You must apply by 3/1				

Property description(s): 43 04 07

PENALTY SCHEDULE	Penalty/Interest	<b>Amount</b>	Total Due
Due By: 01/31/2017	0.00	332.22	332.22
02/28/2017	3.32	332.22	335.54
03/31/2017	6.64	332.22	338.86

TOTAL TAXES DUE

\$332.22

Apply For Third Party Notification By: 11/01/2017

## CHECK BOX [ ] AND RETURN ENTIRE BILL FOR RECEIPT

Bill No. 000684 2017 TOWN & COUNTY TAXES 046000 RECEIVER'S STUB 45.004-1-21 Mansfield Town of: Pay By: 01/31/2017 **Bank Code** 0.00 332.22 332.22 School: Ellicottville Cent 02/28/2017 3.32 332.22 335.54 Property Address: TOTAL TAXES DUE Schuppenhauer Rd (Off) 03/31/2017 332.22 338.86 6.64 \$332.22

Papay Timothy J 8133 Meacham Hill Rd Salamanca, NY 14779



\* For Fiscal Year 01/01/2017 to 12/31/2017

\* Warrant Date 01/01/2017

Bill No. Sequence No.

000685 618 1 of 1

Page No.

#### MAKE CHECKS PAYABLE TO:

Betty Jane Horning, Collector Town of Mansfield 7691 Toad Hollow Rd Little Valley, NY 14755 716-938-9360 716-257-9288

#### TO PAY IN PERSON

Monday 9:30AM-3:30PM Thursday 5PM-8PM Saturday 9AM-1PM At Mansfield Town Hall 7691 Toad Hollow Rd

School:

046000

Address:

Town of:

NYS Tax & Finance School District Code: Roll Sect. 1

SWIS S/B/L ADDRESS & LEGAL DESCRIPTION & CK DIGIT

55.001-1-10.11

Nys Rte 242

Mansfield

312 - Vac w/imprv

100.00

Ellicottville Cent

Parcel Acreage: Account No.

41.30

**Bank Code** 

CNTY 21,300,484

213 W 3rd Ave Ste 304 Warren, PA 16365

PROPERTY TAXPAYER'S BILL OF RIGHTS

Papco, Inc.

The Total Assessed Value of this property is: The Uniform Percentage of Value used to establish assessments in your municipality was:

The assessor estimates the Full Market Value of this property as of July 1, 2015 was:

If you feel your assessment is too high, you have the right to seek a reduction in the future. For further information,

please talk to your assessor or go to www.cattco.org/real\_property. Please note that the period for filing complaints

on the above assessment has passed.

**Estimated State Aid:** 67.500

TOWN 143,891

67.500

Value Tax Purpose Full Value Estimate Value Exemption Exemption Tax Purpose Full Value Estimate

PROPERTY TAXES <u>Taxing Purpose</u>	Total Tax Levy	% Change From <u>Prior Year</u>	Taxable Assessed Value or Units	Rates per \$1000 or per Unit	Tax Amount
County Tax - 2017	54,596,538	2.2	67,500.00	12.855235	867.73
Town Tax - 2017	609,801	10.4	67,500.00	5.099040	344.19
L.v. Fire Protection TOTAL	21,500	0.0	67,500.00	.696210	46.99
If 65 or over, and this is your prim	ary residence, you may be				
eligible for a Sr. Citizen exemption	n. You must apply by 3/1.				

Property description(s): 09/10 04 07 Trustee

For more information, call your assessor at 716/307-3959

PENALTY SCHEDULE	Penalty/Interest	<u>Amount</u>	Total Due
Due By: 01/31/2017	0.00	1,258.91	1,258.91
02/28/2017	12.59	1,258.91	1,271.50
03/31/2017	25.18	1,258.91	1,284.09

TOTAL TAXES DUE

\$1,258.91

000685

Apply For Third Party Notification By: 11/01/2017

#### CHECK BOX [ ] AND RETURN ENTIRE BILL FOR RECEIPT

2017 TOWN & COUNTY TAXES RECEIVER'S STUB Mansfield Town of: Pay By: 01/31/2017 0.00 School: Ellicottville Cent Property Address: Nys Rte 242

1.258.91 1.258.91 02/28/2017 12.59 1,258.91 1,271.50 03/31/2017 25.18 1,258.91 1,284.09

**Bank Code** TOTAL TAXES DUE \$1,258.91

046000 55.001-1-10.11

Bill No.

Papco, Inc.

213 W 3rd Ave Ste 304 Warren, PA 16365



\* For Fiscal Year 01/01/2017 to 12/31/2017

\* Warrant Date 01/01/2017

Bill No. Sequence No. Page No.

000686 619

1 of 1

MAKE CHECKS PAYABLE TO:

Betty Jane Horning, Collector Town of Mansfield 7691 Toad Hollow Rd Little Valley, NY 14755 716-938-9360 716-257-9288

TO PAY IN PERSON

Monday 9:30AM-3:30PM Thursday 5PM-8PM Saturday 9AM-1PM At Mansfield Town Hall 7691 Toad Hollow Rd

SWIS S/B/L ADDRESS & LEGAL DESCRIPTION & CK DIGIT

55.001-1-11.1 046000

Address: 7390 Dublin Hollow Rd

Town of: Mansfield Ellicottville Cent School:

NYS Tax & Finance School District Code:

27,100

311 - Res vac land Roll Sect. 1

9.58

Parcel Acreage: Account No.

**Bank Code** 

**Estimated State Aid:** 

CNTY 21,300,484

TOWN 143,891

PROPERTY TAXPAYER'S BILL OF RIGHTS

Papco, Inc.

213 W Third St Ste 304 Warren, PA 16365

The Total Assessed Value of this property is:

For more information, call your assessor at 716/307-3959

The Uniform Percentage of Value used to establish assessments in your municipality was:

100.00 The assessor estimates the Full Market Value of this property as of July 1, 2015 was: 27,100 If you feel your assessment is too high, you have the right to seek a reduction in the future. For further information,

please talk to your assessor or go to www.cattco.org/real\_property. Please note that the period for filing complaints on the above assessment has passed.

Value Tax Purpose Full Value Estimate Value Exemption Exemption Tax Purpose Full Value Estimate

PROPERTY TAXES			% Change From	Taxable Assessed Value or Units	Rates per \$1000	
Taxing Purpose		Total Tax Levy	Prior Year		or per Unit	Tax Amount
County Tax - 2017		54,596,538	2.2	27,100.00	12.855235	348.38
Town Tax - 2017		609,801	10.4	27,100.00	5.099040	138.18
L.v. Fire Protection	TOTAL	21,500	0.0	27,100.00	.696210	18.87
If 65 or over, and this i	s your prima	ry residence, you may be				
eligible for a Sr. Citizer	n exemption.	You must apply by 3/1.				

Property description(s): 09 04 07

Penalty/Interest	<u>Amount</u>	Total Due
0.00	505.43	505.43
5.05	505.43	510.48
10.11	505.43	515.54
	<b>0.00</b> 5.05	0.00         505.43           5.05         505.43

TOTAL TAXES DUE

\$505.43

Apply For Third Party Notification By: 11/01/2017

#### CHECK BOX [ ] AND RETURN ENTIRE BILL FOR RECEIPT

Bill No. 000686 2017 TOWN & COUNTY TAXES 046000 55.001-1-11.1 RECEIVER'S STUB Mansfield Town of: Pay By: 01/31/2017 **Bank Code** 0.00 505.43 505.43 School: Ellicottville Cent 02/28/2017 5.05 505.43 510.48 Property Address: 7390 Dublin Hollow Rd TOTAL TAXES DUE 03/31/2017 10.11 505.43 515.54 \$505.43

Papco, Inc.

213 W Third St Ste 304 Warren, PA 16365



\* For Fiscal Year 01/01/2017 to 12/31/2017

\* Warrant Date 01/01/2017

Bill No. Sequence No.

000687 620

nence No. 620 Page No. 1 of 1

## MAKE CHECKS PAYABLE TO:

Betty Jane Horning, Collector Town of Mansfield 7691 Toad Hollow Rd Little Valley, NY 14755 716-938-9360 716-257-9288

#### TO PAY IN PERSON

Monday 9:30AM-3:30PM Thursday 5PM-8PM Saturday 9AM-1PM At Mansfield Town Hall 7691 Toad Hollow Rd

# SWIS S/B/L ADDRESS & LEGAL DESCRIPTION & CK DIGIT

046000 55.001-1-11.2Address: Dublin RdTown of: MansfieldSchool: Ellicottville Cent

NYS Tax & Finance School District Code:

314 - Rural vac<10 **Roll Sect.** 1 **Parcel Dimensions:** 158.00 X 150.00

Account No. 0658

Account No. 0658

Bank Code

**Estimated State Aid:** CNTY 21,300,484

1.900

1.900

100.00

TOWN 143,891

PROPERTY TAXPAYER'S BILL OF RIGHTS

213 W Third St Ste 304 Warren, PA 16365

The Total Assessed Value of this property is:

Papco, Inc.

The Uniform Percentage of Value used to establish assessments in your municipality was:

The assessor estimates the Full Market Value of this property as of July 1, 2015 was:

If you feel your assessment is too high, you have the right to seek a reduction in the future. For further information, please talk to your assessor or go to www.cattco.org/real\_property. Please note that the period for filing complaints

on the above assessment has passed.

Exemption Value Tax Purpose Full Value Estimate Exemption Value Tax Purpose Full Value Estimate

PROPERTY TAXES		% Change From	Taxable Assessed Value or Units	Rates per \$1000	
Taxing Purpose	Total Tax Levy	Prior Year		or per Unit	Tax Amount
County Tax - 2017	54,596,538	2.2	1,900.00	12.855235	24.42
Town Tax - 2017	609,801	10.4	1,900.00	5.099040	9.69
L.v. Fire Protection TOTAL	21,500	0.0	1,900.00	.696210	1.32
If 65 or over, and this is your primary residence, you may be					
eligible for a Sr. Citizen exemption. You must apply by 3/1.					
For more information, call your a	ssessor at 716/307-3959				

Property description(s): 09 04 07

Penaity/Interest	<u>Amount</u>	<u> 1 otai Due</u>
0.00	35.43	35.43
0.35	35.43	35.78
0.71	35.43	36.14
	<b>0.00</b> 0.35	0.00     35.43       0.35     35.43

TOTAL TAXES DUE

\$35.43

Apply For Third Party Notification By: 11/01/2017

Taxes paid by \_\_\_\_\_CA CH

#### CHECK BOX [ ] AND RETURN ENTIRE BILL FOR RECEIPT

Bill No. 000687 2017 TOWN & COUNTY TAXES 046000 55.001-1-11.2 RECEIVER'S STUB Mansfield Town of: Pay By: 01/31/2017 **Bank Code** 0.00 35.43 35.43 School: Ellicottville Cent 02/28/2017 0.35 35.43 35.78 Property Address: Dublin Rd TOTAL TAXES DUE 03/31/2017 0.71 35.43 36.14 \$35.43

Papco, Inc.

213 W Third St Ste 304 Warren, PA 16365



\* For Fiscal Year 01/01/2017 to 12/31/2017

Bill No. Sequence No.

000688 621

Page No.

1 of 1

MAKE CHECKS PAYABLE TO:

\* Warrant Date 01/01/2017

Betty Jane Horning, Collector Town of Mansfield 7691 Toad Hollow Rd Little Valley, NY 14755 716-938-9360 716-257-9288

### TO PAY IN PERSON

Monday 9:30AM-3:30PM Thursday 5PM-8PM Saturday 9AM-1PM At Mansfield Town Hall 7691 Toad Hollow Rd

Papco, Inc. PO Box 627 Warren, PA 16365

## SWIS S/B/L ADDRESS & LEGAL DESCRIPTION & CK DIGIT

55.001-2-31.3 046000 Address: NYS Rte 242 Town of: Mansfield Ellicottville Cent School:

NYS Tax & Finance School District Code:

311 - Res vac land Roll Sect. 1

Parcel Acreage: 51.75 Account No. 5020

**Bank Code** 

**Estimated State Aid:** 

CNTY 21,300,484

TOWN 143,891

PROPERTY TAXPAYER'S BILL OF RIGHTS

The Total Assessed Value of this property is:

140,900

The Uniform Percentage of Value used to establish assessments in your municipality was: 100.00 The assessor estimates the Full Market Value of this property as of July 1, 2015 was: 140,900

If you feel your assessment is too high, you have the right to seek a reduction in the future. For further information, please talk to your assessor or go to www.cattco.org/real\_property. Please note that the period for filing complaints on the above assessment has passed.

Value Tax Purpose Full Value Estimate Value Exemption Exemption Tax Purpose Full Value Estimate

PROPERTY TAXES  Taxing Purpose	Total Tax Levy	% Change From <u>Prior Year</u>	Taxable Assessed Value or Units	Rates per \$1000 or per Unit	Tax Amount
County Tax - 2017	54,596,538	2.2	140,900.00	12.855235	1,811.30
Town Tax - 2017	609,801	10.4	140,900.00	5.099040	718.45
Evil Fire Protection TOTAL	24,291	0.0	140,900.00	.525293	74.01
If 65 or over, and this is your prima	ry residence, you may be				
eligible for a Sr. Citizen exemption	You must apply by 3/1.				
For more information, call your ass	essor at 716/307-3959				

PENALTY SCHEDULE	Penalty/Interest	<u>Amount</u>	Total Due	TOTAL TAXES DUE	\$2,603.76
Due By: 01/31/2017	0.00	2,603.76	2,603.76	IOIAL IAXES DUE	\$4,003.70
02/28/2017	26.04	2,603.76	2,629.80		
03/31/2017	52.08	2,603.76	2,655.84		

Apply For Third Party Notification By: 11/01/2017

CHECK BOX [ ] AND RETURN ENTIRE BILL FOR RECEIPT

Bill No. 000688 2017 TOWN & COUNTY TAXES 046000 55.001-2-31.3 RECEIVER'S STUB Mansfield Town of: Pay By: 01/31/2017 **Bank Code** 0.00 2,603.76 2,603.76 School: Ellicottville Cent 02/28/2017 26.04 2,603.76 2,629.80 NYS Rte 242 Property Address: TOTAL TAXES DUE 03/31/2017 52.08 2,603.76 2,655.84 \$2,603.76

Papco, Inc. PO Box 627 Warren, PA 16365



\* For Fiscal Year 01/01/2017 to 12/31/2017

Parker Michael L

Toronto, Ont, Canada

Parker Julia K 106 Kingswood Rd

M4E 3N5

PROPERTY TAXPAYER'S BILL OF RIGHTS

MAKE CHECKS PAYABLE TO:

\* Warrant Date 01/01/2017

Bill No. Sequence No.

000689

Roll Sect. 1

Page No.

622 1 of 1

#### TO PAY IN PERSON

Betty Jane Horning, Collector Town of Mansfield 7691 Toad Hollow Rd Little Valley, NY 14755 716-938-9360 716-257-9288

Monday 9:30AM-3:30PM Thursday 5PM-8PM Saturday 9AM-1PM At Mansfield Town Hall 7691 Toad Hollow Rd

Ellicottville Cent School: NYS Tax & Finance School District Code:

46.003-1-3

Mansfield

SWIS S/B/L ADDRESS & LEGAL DESCRIPTION & CK DIGIT

7520 Boyce Hill Rd

Parcel Acreage: 5.95 Account No.

112,500

**Bank Code** 

210 - 1 Family Res

**Estimated State Aid:** 

046000

Address:

Town of:

CNTY 21,300,484

TOWN 143,891

The Total Assessed Value of this property is: The Uniform Percentage of Value used to establish assessments in your municipality was:

100.00 The assessor estimates the Full Market Value of this property as of July 1, 2015 was: 112,500

If you feel your assessment is too high, you have the right to seek a reduction in the future. For further information, please talk to your assessor or go to www.cattco.org/real\_property. Please note that the period for filing complaints on the above assessment has passed.

Value Tax Purpose Full Value Estimate Value Exemption Exemption Tax Purpose Full Value Estimate

PROPERTY TAXES	<u> </u>	Total Tay Lavr	% Change From	Taxable Assessed Value or Units	Rates per \$1000	Tor Amount
Taxing Purpose		Total Tax Levy	<u>Prior Year</u>		<u>or per Unit</u>	Tax Amount
County Tax - 2017		54,596,538	2.2	112,500.00	12.855235	1,446.21
Town Tax - 2017		609,801	10.4	112,500.00	5.099040	573.64
Fire	TOTAL	55,000	1.0	112,500.00	1.249200	140.54
If 65 or over, and this	is your primar	ry residence, you may be				
eligible for a Sr. Citizen exemption. You must apply by 3/1.						

L/p 941-719 Property description(s): 21 04 07

For more information, call your assessor at 716/307-3959

PENALTY SCHEDULE	Penalty/Interest	<u>Amount</u>	Total Due
Due By: 01/31/2017	0.00	2,160.39	2,160.39
02/28/2017	21.60	2,160.39	2,181.99
03/31/2017	43.21	2,160.39	2,203.60
05/51/201/	43.21	2,100.37	2,200

TOTAL TAXES DUE

\$2,160.39

Apply For Third Party Notification By: 11/01/2017

#### CHECK BOX [ ] AND RETURN ENTIRE BILL FOR RECEIPT

Bill No. 000689 2017 TOWN & COUNTY TAXES 046000 RECEIVER'S STUB 46.003-1-3 Mansfield Town of: Pay By: 01/31/2017 **Bank Code** 0.00 2.160.39 2.160.39 School: Ellicottville Cent 02/28/2017 21.60 2,160.39 2,181.99 Property Address: TOTAL TAXES DUE 7520 Boyce Hill Rd 03/31/2017 2,160.39 2,203.60 43.21 \$2,160.39

Parker Michael L Parker Julia K 106 Kingswood Rd Toronto, Ont, Canada M4E 3N5



\* For Fiscal Year 01/01/2017 to 12/31/2017

\* Warrant Date 01/01/2017

Bill No. Sequence No.

3.38

000690

Page No.

623 1 of 1

## MAKE CHECKS PAYABLE TO:

Betty Jane Horning, Collector Town of Mansfield 7691 Toad Hollow Rd Little Valley, NY 14755 716-938-9360 716-257-9288

#### TO PAY IN PERSON

Monday 9:30AM-3:30PM Thursday 5PM-8PM Saturday 9AM-1PM At Mansfield Town Hall 7691 Toad Hollow Rd

Parks James Parks Deborah 94 Elmview Ave Lackawanna, NY 14218

## SWIS S/B/L ADDRESS & LEGAL DESCRIPTION & CK DIGIT

37.003-1-30.1 046000

Address: Hinman Hollow Rd

Town of: Mansfield Ellicottville Cent School:

NYS Tax & Finance School District Code:

260 - Seasonal res Roll Sect. 1

Parcel Acreage: Account No.

**Bank Code** 

CNTY 21,300,484 **Estimated State Aid:** 

17,600

100.00

17,600

TOWN 143,891

PROPERTY TAXPAYER'S BILL OF RIGHTS

The Total Assessed Value of this property is:

For more information, call your assessor at 716/307-3959

The Uniform Percentage of Value used to establish assessments in your municipality was:

The assessor estimates the Full Market Value of this property as of July 1, 2015 was:

If you feel your assessment is too high, you have the right to seek a reduction in the future. For further information, please talk to your assessor or go to www.cattco.org/real\_property. Please note that the period for filing complaints on the above assessment has passed.

Value Tax Purpose Full Value Estimate Value Exemption Exemption Tax Purpose Full Value Estimate

PROPERTY TAX Taxing Purpose	Œ <u>S</u>	Total Tax Levy	% Change From <u>Prior Year</u>	Taxable Assessed Value or Units	Rates per \$1000 or per Unit	Tax Amount
County Tax - 2017		54,596,538	2.2	17,600.00	12.855235	226.25
Town Tax - 2017		609,801	10.4	17,600.00	5.099040	89.74
Fire	TOTAL	55,000	1.0	17,600.00	1.249200	21.99
If 65 or over, and t	his is your prima	ry residence, you may be				
eligible for a Sr. Ci	itizen exemption	You must apply by 3/1				

Property description(s): 07 04 07

Penalty/Interest	<u>Amount</u>	Total Due
0.00	337.98	337.98
3.38	337.98	341.36
6.76	337.98	344.74
	<b>0.00</b> 3.38	0.00     337.98       3.38     337.98

TOTAL TAXES DUE

\$337.98

Apply For Third Party Notification By: 11/01/2017

#### CHECK BOX [ ] AND RETURN ENTIRE BILL FOR RECEIPT

Bill No. 000690 2017 TOWN & COUNTY TAXES 046000 37.003-1-30.1 RECEIVER'S STUB Mansfield Town of: Pay By: 01/31/2017 **Bank Code** 0.00 337.98 337.98 School: Ellicottville Cent 02/28/2017 3.38 337.98 341.36 Property Address: Hinman Hollow Rd TOTAL TAXES DUE 03/31/2017 6.76 337.98 344.74 \$337.98

Parks James Parks Deborah 94 Elmview Ave Lackawanna, NY 14218



\* For Fiscal Year 01/01/2017 to 12/31/2017

Bill No. Sequence No.

000691 624 1 of 1

Page No.

\* Warrant Date 01/01/2017

#### MAKE CHECKS PAYABLE TO:

Betty Jane Horning, Collector Town of Mansfield 7691 Toad Hollow Rd Little Valley, NY 14755 716-938-9360 716-257-9288

#### TO PAY IN PERSON

Monday 9:30AM-3:30PM Thursday 5PM-8PM Saturday 9AM-1PM At Mansfield Town Hall 7691 Toad Hollow Rd

Parmenter Edward J 507 Fiar Oak St Little Valley, NY 14755

## SWIS S/B/L ADDRESS & LEGAL DESCRIPTION & CK DIGIT

54.001-2-21 046000

Address: 6380 Toad Hollow Rd

Town of: Mansfield Catt-LV Central School:

NYS Tax & Finance School District Code:

210 - 1 Family Res Roll Sect. 1 **Parcel Dimensions:** 

Account No.

184.00 X 75.00

**Bank Code** 

CNTY 21,300,484 **Estimated State Aid:** 10,000

100.00

10,000

TOWN 143,891

PROPERTY TAXPAYER'S BILL OF RIGHTS

The Total Assessed Value of this property is:

The Uniform Percentage of Value used to establish assessments in your municipality was:

The assessor estimates the Full Market Value of this property as of July 1, 2015 was:

If you feel your assessment is too high, you have the right to seek a reduction in the future. For further information, please talk to your assessor or go to www.cattco.org/real\_property. Please note that the period for filing complaints on the above assessment has passed.

Value Tax Purpose Full Value Estimate Value Exemption Exemption Tax Purpose Full Value Estimate

PROPERTY TAXES Taxing Purpose	Total Tax Levy	% Change From Prior Year	Taxable Assessed Value or Units	Rates per \$1000 or per Unit	Tax Amount
Taxing I ut pose	Total Tax Levy	11101 1 Ca1		or per cint	1 ax Amount
County Tax - 2017	54,596,538	2.2	10,000.00	12.855235	128.55
Town Tax - 2017	609,801	10.4	10,000.00	5.099040	50.99
L.v. Fire Protection TOTAL	21,500	0.0	10,000.00	.696210	6.96
If 65 or over, and this is your primary residence, you may be					
eligible for a Sr. Citizen exemption. You must apply by 3/1.					
For more information, call your	assessor at 716/307-3959				

Property description(s): 66 04 07 Life Use

PENALTY SCHEDULE	Penalty/Interest	<u>Amount</u>	Total Due
Due By: 01/31/2017	0.00	186.50	186.50
02/28/2017	1.87	186.50	188.37
03/31/2017	3.73	186.50	190.23

TOTAL TAXES DUE

\$186.50

Apply For Third Party Notification By: 11/01/2017

## CHECK BOX [ ] AND RETURN ENTIRE BILL FOR RECEIPT

Bill No. 000691 2017 TOWN & COUNTY TAXES 046000 RECEIVER'S STUB 54.001-2-21 Mansfield Town of: Pay By: 01/31/2017 **Bank Code** 0.00 186.50 186.50 School: Catt-LV Central 02/28/2017 1.87 186.50 188.37 Property Address: 6380 Toad Hollow Rd TOTAL TAXES DUE 03/31/2017 186.50 190.23 3.73 \$186.50

Parmenter Edward J 507 Fiar Oak St Little Valley, NY 14755



\* For Fiscal Year 01/01/2017 to 12/31/2017

MAKE CHECKS PAYABLE TO:

\* Warrant Date 01/01/2017

Bill No. Sequence No.

000692 625

Roll Sect. 1

Page No.

625 1 of 1

## TO PAY IN PERSON SWIS S/B/L ADI

Betty Jane Horning, Collector Town of Mansfield 7691 Toad Hollow Rd Little Valley, NY 14755 716-938-9360 716-257-9288 Monday 9:30AM-3:30PM Thursday 5PM-8PM Saturday 9AM-1PM At Mansfield Town Hall 7691 Toad Hollow Rd

Paschen Brian C Baldwin Diania J 8898 Buelow Rd Little Valley, NY 14755 SWIS S/B/L ADDRESS & LEGAL DESCRIPTION & CK DIGIT

04600054.001-3-26Address:8898 Buelow RdTown of:MansfieldSchool:Catt-LV Central

**NYS Tax & Finance School District Code:** 

70,000

100.00

70,000

210 - 1 Family Res Parcel Acreage: 1.46

Account No. 0313

**Estimated State Aid:** 

Bank Code

CNTY 21,300,484

TOWN 143,891

PROPERTY TAXPAYER'S BILL OF RIGHTS

The Total Assessed Value of this property is:

The **Uniform Percentage of Value** used to establish assessments in your municipality was: The assessor estimates the **Full Market Value** of this property **as of July 1, 2015 was:** 

If you feel your assessment is too high, you have the right to seek a reduction in the future. For further information, please talk to your assessor or go to www.cattco.org/real\_property. Please note that the period for filing complaints

on the above assessment has passed.

For more information, call your assessor at 716/307-3959

<u>Exemption</u> <u>Value Tax Purpose</u> <u>Full Value Estimate</u> <u>Exemption</u> <u>Value Tax Purpose</u> <u>Full Value Estimate</u>

PROPERTY TAXES <u>Taxing Purpose</u>	Total Tax Levy	% Change From <u>Prior Year</u>	<b>Taxable Assessed Value or Units</b>	Rates per \$1000 or per Unit	Tax Amount
County Tax - 2017	54,596,538	2.2	70,000.00	12.855235	899.87
Town Tax - 2017	609,801	10.4	70,000.00	5.099040	356.93
L.v. Fire Protection TOTAL	21,500	0.0	70,000.00	.696210	48.73
If 65 or over, and this is your primar	ry residence, you may be				
eligible for a Sr. Citizen exemption	You must apply by 3/1.				

Property description(s): 65 04 07

renaity/interest	Amount	<u> 1 otai Due</u>
0.00	1,305.53	1,305.53
13.06	1,305.53	1,318.59
26.11	1,305.53	1,331.64
	<b>0.00</b> 13.06	13.06 1,305.53

TOTAL TAXES DUE

\$1,305.53

Apply For Third Party Notification By: 11/01/2017

Taxes paid by \_\_\_\_\_CA CH

#### CHECK BOX [ ] AND RETURN ENTIRE BILL FOR RECEIPT

Bill No. 000692 2017 TOWN & COUNTY TAXES 046000 RECEIVER'S STUB 54.001-3-26 Mansfield Town of: Pay By: 01/31/2017 **Bank Code** 0.00 1.305.53 1.305.53 School: Catt-LV Central 02/28/2017 13.06 1,305.53 1,318.59 Property Address: 8898 Buelow Rd TOTAL TAXES DUE 03/31/2017 1,305.53 1,331.64 26.11 \$1,305.53

Paschen Brian C Baldwin Diania J 8898 Buelow Rd Little Valley, NY 14755



\* For Fiscal Year 01/01/2017 to 12/31/2017

\* Warrant Date 01/01/2017

Bill No. Sequence No.

000693 626

Page No.

1 of 1

MAKE CHECKS PAYABLE TO:

Betty Jane Horning, Collector Town of Mansfield 7691 Toad Hollow Rd Little Valley, NY 14755 716-938-9360 716-257-9288

#### TO PAY IN PERSON

Monday 9:30AM-3:30PM Thursday 5PM-8PM Saturday 9AM-1PM At Mansfield Town Hall 7691 Toad Hollow Rd

# SWIS S/B/L ADDRESS & LEGAL DESCRIPTION & CK DIGIT 046000

Address:

54.001-2-11.4 6347 Hart Rd (Off)

Town of: Mansfield Catt-LV Central School:

NYS Tax & Finance School District Code:

30,000

100.00

270 - Mfg housing Roll Sect. 1

Parcel Acreage: 5.28

Account No.

**Bank Code** 

**Estimated State Aid:** 

CNTY 21,300,484

TOWN 143,891

## PROPERTY TAXPAYER'S BILL OF RIGHTS

Paschen Michael

Little Valley, NY 14755

6347 Hart Rd

The Total Assessed Value of this property is:

The Uniform Percentage of Value used to establish assessments in your municipality was:

The assessor estimates the Full Market Value of this property as of July 1, 2015 was: 30,000 If you feel your assessment is too high, you have the right to seek a reduction in the future. For further information, please talk to your assessor or go to www.cattco.org/real\_property. Please note that the period for filing complaints

on the above assessment has passed.

For more information, call your assessor at 716/307-3959

Value Tax Purpose Full Value Estimate Value Exemption Exemption Tax Purpose Full Value Estimate

PROPERTY TAXES			% Change From	Taxable Assessed Value or Units	Rates per \$1000		
Taxing Purpose		Total Tax Levy	Prior Year		or per Unit	Tax Amount	
County Tax - 2017		54,596,538	2.2	30,000.00	12.855235	385.66	
Town Tax - 2017		609,801	10.4	30,000.00	5.099040	152.97	
L.v. Fire Protection	TOTAL	21,500	0.0	30,000.00	.696210	20.89	
If 65 or over, and this is your primary residence, you may be							
eligible for a Sr. Citize	eligible for a Sr. Citizen exemption. You must apply by 3/1.						

Property description(s): 58 04 07

Penalty/Interest	Amount	<u> 1 otal Due</u>
0.00	559.52	559.52
5.60	559.52	565.12
11.19	559.52	570.71
	<b>0.00</b> 5.60	0.00         559.52           5.60         559.52

TOTAL TAXES DUE

\$559.52

Apply For Third Party Notification By: 11/01/2017

#### CHECK BOX [ ] AND RETURN ENTIRE BILL FOR RECEIPT

Bill No. 000693 2017 TOWN & COUNTY TAXES 046000 54.001-2-11.4 RECEIVER'S STUB Mansfield Town of: Pay By: 01/31/2017 **Bank Code** 0.00 559.52 559.52 School: Catt-LV Central 02/28/2017 5.60 559.52 565.12 Property Address: 6347 Hart Rd (Off) TOTAL TAXES DUE 03/31/2017 11.19 559.52 570.71 \$559.52

Paschen Michael 6347 Hart Rd Little Valley, NY 14755



\* For Fiscal Year 01/01/2017 to 12/31/2017

MAKE CHECKS PAYABLE TO:

\* Warrant Date 01/01/2017

Bill No. Sequence No.

000694 627

Page No. 1 of 1

Betty Jane Horning, Collector Town of Mansfield 7691 Toad Hollow Rd Little Valley, NY 14755 716-938-9360 716-257-9288

TO PAY IN PERSON Monday 9:30AM-3:30PM Thursday 5PM-8PM Saturday 9AM-1PM At Mansfield Town Hall 7691 Toad Hollow Rd

Paszek Ronald Kozak Stanley 63 Fisher Rd

Lackawanna, NY 14218

SWIS S/B/L ADDRESS & LEGAL DESCRIPTION & CK DIGIT

45.004-1-5.1 046000

Address: 8198 Meacham Hill Rd

Town of: Mansfield Ellicottville Cent School:

NYS Tax & Finance School District Code:

260 - Seasonal res Roll Sect. 1

14.60

Parcel Acreage: Account No. 0216

**Bank Code** 

CNTY 21,300,484 **Estimated State Aid:** 

79,400

100.00

79,400

TOWN 143,891

PROPERTY TAXPAYER'S BILL OF RIGHTS

The Total Assessed Value of this property is:

The Uniform Percentage of Value used to establish assessments in your municipality was: The assessor estimates the Full Market Value of this property as of July 1, 2015 was:

If you feel your assessment is too high, you have the right to seek a reduction in the future. For further information, please talk to your assessor or go to www.cattco.org/real\_property. Please note that the period for filing complaints

on the above assessment has passed.

For more information, call your assessor at 716/307-3959

Value Tax Purpose Full Value Estimate Value Exemption Exemption Tax Purpose Full Value Estimate

PROPERTY TAXE	<u>S</u>		% Change From	Taxable Assessed Value or Units	Rates per \$1000	
Taxing Purpose		Total Tax Levy	Prior Year		or per Unit	Tax Amount
County Tax - 2017		54,596,538	2.2	79,400.00	12.855235	1,020.71
Town Tax - 2017		609,801	10.4	79,400.00	5.099040	404.86
Fire	TOTAL	55,000	1.0	79,400.00	1.249200	99.19
If 65 or over, and this is your primary residence, you may be						
eligible for a Sr. Citizen exemption. You must apply by 3/1.						

Property description(s): 44 04 07

PENALT	Y SCHEDULE	Penalty/Interest	<u>Amount</u>	Total Due
Due By:	01/31/2017	0.00	1,524.76	1,524.76
	02/28/2017	15.25	1,524.76	1,540.01
	03/31/2017	30.50	1,524.76	1,555.26

TOTAL TAXES DUE

\$1,524.76

Apply For Third Party Notification By: 11/01/2017

Mansfield

Ellicottville Cent

8198 Meacham Hill Rd

CHECK BOX [ ] AND RETURN ENTIRE BILL FOR RECEIPT

2017 TOWN & COUNTY TAXES RECEIVER'S STUB

Pay By: 01/31/2017 0.00 1.524.76 02/28/2017 15.25 1,524.76

1,524.76 1,540.01 03/31/2017 30.50 1,524.76 1,555.26

TOTAL TAXES DUE

046000 45.004-1-5.1

Bill No.

**Bank Code** 

\$1,524.76

000694

Paszek Ronald Kozak Stanley 63 Fisher Rd Lackawanna, NY 14218

Town of:

School:

Property Address:



\* For Fiscal Year 01/01/2017 to 12/31/2017

\* Warrant Date 01/01/2017

Bill No. Sequence No.

000695 628

Page No.

1 of 1

### MAKE CHECKS PAYABLE TO:

Betty Jane Horning, Collector Town of Mansfield 7691 Toad Hollow Rd Little Valley, NY 14755 716-938-9360 716-257-9288

#### TO PAY IN PERSON

Monday 9:30AM-3:30PM Thursday 5PM-8PM Saturday 9AM-1PM At Mansfield Town Hall 7691 Toad Hollow Rd

Pavis Ronald Pavis Claudia 7425 Jersey Hollow Road Little Valley, NY 14755

## SWIS S/B/L ADDRESS & LEGAL DESCRIPTION & CK DIGIT

45.001-2-3.4 046000

Address: 7425 Jersey Hollow Rd

Town of: Mansfield Catt-LV Central School:

NYS Tax & Finance School District Code:

48,800

100.00

48,800

210 - 1 Family Res Roll Sect. 1

4.55

Parcel Acreage:

Account No.

**Estimated State Aid:** 

**Bank Code** 

CNTY 21,300,484

TOWN 143,891

PROPERTY TAXPAYER'S BILL OF RIGHTS

The Total Assessed Value of this property is:

The Uniform Percentage of Value used to establish assessments in your municipality was: The assessor estimates the Full Market Value of this property as of July 1, 2015 was:

If you feel your assessment is too high, you have the right to seek a reduction in the future. For further information, please talk to your assessor or go to www.cattco.org/real\_property. Please note that the period for filing complaints

on the above assessment has passed.

For more information, call your assessor at 716/307-3959

Value Tax Purpose Full Value Estimate Value Exemption Exemption Tax Purpose Full Value Estimate

PROPERTY TAXE	<u>S</u>		% Change From	Taxable Assessed Value or Units	Rates per \$1000		
<b>Taxing Purpose</b>		Total Tax Levy	Prior Year	Tunus Tabbesseu Vuide 62 Cinus	or per Unit	Tax Amount	
County Tax - 2017		54,596,538	2.2	48,800.00	12.855235	627.34	
Town Tax - 2017		609,801	10.4	48,800.00	5.099040	248.83	
Fire	TOTAL	55,000	1.0	48,800.00	1.249200	60.96	
If 65 or over, and this is your primary residence, you may be							
eligible for a Sr. Citiz	eligible for a Sr. Citizen exemption. You must apply by 3/1.						

Property description(s): 62 04 07

Penalty/Interest	Amount	<u> 1 otal Due</u>
0.00	937.13	937.13
9.37	937.13	946.50
18.74	937.13	955.87
	<b>0.00</b> 9.37	<b>0.00 937.13</b> 9.37 937.13

TOTAL TAXES DUE

\$937.13

Apply For Third Party Notification By: 11/01/2017

#### CHECK BOX [ ] AND RETURN ENTIRE BILL FOR RECEIPT

Bill No. 000695 2017 TOWN & COUNTY TAXES 046000 45.001-2-3.4 RECEIVER'S STUB Mansfield Town of: Pay By: 01/31/2017 **Bank Code** 0.00 937.13 937.13 School: Catt-LV Central 02/28/2017 9.37 937.13 946.50 Property Address: TOTAL TAXES DUE 7425 Jersey Hollow Rd 03/31/2017 18.74 937.13 955.87 \$937.13

Pavis Ronald Pavis Claudia 7425 Jersey Hollow Road Little Valley, NY 14755



\* For Fiscal Year 01/01/2017 to 12/31/2017

\* Warrant Date 01/01/2017

Bill No. Sequence No.

000696 629

Page No.

1 of 1

### MAKE CHECKS PAYABLE TO:

Betty Jane Horning, Collector Town of Mansfield 7691 Toad Hollow Rd Little Valley, NY 14755 716-938-9360 716-257-9288

#### TO PAY IN PERSON

Monday 9:30AM-3:30PM Thursday 5PM-8PM Saturday 9AM-1PM At Mansfield Town Hall 7691 Toad Hollow Rd

Pavis Ronald Pavis Claudia 93 Oueens Dr

Grand Island, NY 14072

## SWIS S/B/L ADDRESS & LEGAL DESCRIPTION & CK DIGIT

45.001-2-3.6 046000

Address: Jersey Hollow Rd

Town of: Mansfield Catt-LV Central School:

NYS Tax & Finance School District Code:

49,700

100.00

49,700

323 - Vacant rural Roll Sect. 1

Parcel Acreage: 66.45 Account No.

**Bank Code** 

**Estimated State Aid:** 

CNTY 21,300,484

TOWN 143,891

PROPERTY TAXPAYER'S BILL OF RIGHTS

The Total Assessed Value of this property is:

The Uniform Percentage of Value used to establish assessments in your municipality was:

The assessor estimates the Full Market Value of this property as of July 1, 2015 was:

If you feel your assessment is too high, you have the right to seek a reduction in the future. For further information, please talk to your assessor or go to www.cattco.org/real\_property. Please note that the period for filing complaints

on the above assessment has passed.

For more information, call your assessor at 716/307-3959

Value Tax Purpose Full Value Estimate Value Exemption Exemption Tax Purpose Full Value Estimate

PROPERTY TAXES Taxing Purpose	Total Tax Levy	% Change From Prior Year	<b>Taxable Assessed Value or Units</b>	Rates per \$1000 or per Unit	Tax Amount	
County Tax - 2017	54,596,538	2.2	49,700.00	12.855235	638.91	
•	, , , , , , , , , , , , , , , , , , ,		· · · · · · · · · · · · · · · · · · ·			
Town Tax - 2017	609,801	10.4	49,700.00	5.099040	253.42	
Fire TOT	TAL 55,000	1.0	49,700.00	1.249200	62.09	
If 65 or over, and this is your primary residence, you may be						
eligible for a Sr. Citizen exemption. You must apply by 3/1.						

Property description(s): 62 04 07

PENALTY SCHEDULE	Penalty/Interest	<b>Amount</b>	<b>Total Due</b>	
Due By: 01/31/2017	0.00	954.42	954.42	
02/28/2017	9.54	954.42	963.96	
03/31/2017	19.09	954.42	973.51	

TOTAL TAXES DUE

\$954.42

Apply For Third Party Notification By: 11/01/2017

#### CHECK BOX [ ] AND RETURN ENTIRE BILL FOR RECEIPT

Bill No. 000696 2017 TOWN & COUNTY TAXES 046000 45.001-2-3.6 RECEIVER'S STUB Mansfield Town of: 954.42 Bank Code Pay By: 01/31/2017 0.00 954.42 School: Catt-LV Central 02/28/2017 9.54 954.42 963.96 Property Address: Jersey Hollow Rd TOTAL TAXES DUE 954.42 03/31/2017 19.09 973.51 \$954.42

Pavis Ronald Pavis Claudia 93 Oueens Dr Grand Island, NY 14072



\* For Fiscal Year 01/01/2017 to 12/31/2017

\* Warrant Date 01/01/2017

Bill No. Sequence No.

000697 630

Page No.

1 of 1

#### MAKE CHECKS PAYABLE TO:

Betty Jane Horning, Collector Town of Mansfield 7691 Toad Hollow Rd Little Valley, NY 14755 716-938-9360 716-257-9288

#### TO PAY IN PERSON

Monday 9:30AM-3:30PM Thursday 5PM-8PM Saturday 9AM-1PM At Mansfield Town Hall 7691 Toad Hollow Rd

Pavis Ronald Pavis Claudia 7425 Jersey Hollow Rd Little Valley, NY 14755

## SWIS S/B/L ADDRESS & LEGAL DESCRIPTION & CK DIGIT

45.001-2-3.8 046000 Address: Jersey Hollow Rd

Town of: Mansfield Catt-LV Central School:

NYS Tax & Finance School District Code:

1.200

100.00

311 - Res vac land Roll Sect. 1 **Parcel Dimensions:** 

Account No.

78.00 X 154.00

**Estimated State Aid:** 

**Bank Code** 

CNTY 21,300,484

TOWN 143,891

PROPERTY TAXPAYER'S BILL OF RIGHTS

The Total Assessed Value of this property is:

The Uniform Percentage of Value used to establish assessments in your municipality was: The assessor estimates the Full Market Value of this property as of July 1, 2015 was:

1.200 If you feel your assessment is too high, you have the right to seek a reduction in the future. For further information, please talk to your assessor or go to www.cattco.org/real\_property. Please note that the period for filing complaints

on the above assessment has passed.

Value Tax Purpose Full Value Estimate Value Exemption Exemption Tax Purpose Full Value Estimate

PROPERTY TAXE	E <u>S</u>		% Change From	Taxable Assessed Value or Units	Rates per \$1000	
Taxing Purpose		Total Tax Levy	<u>Prior Year</u>		<u>or per Unit</u>	Tax Amount
County Tax - 2017		54,596,538	2.2	1,200.00	12.855235	15.43
Town Tax - 2017		609,801	10.4	1,200.00	5.099040	6.12
Fire	TOTAL	55,000	1.0	1,200.00	1.249200	1.50
If 65 or over, and this is your primary residence, you may be						
eligible for a Sr. Citizen exemption. You must apply by 3/1.						
For more information	n, call your asse	ssor at 716/307-3959				

PENALTY SCHEDULE	Penalty/Interest	Amount	Total Due	TOTAL TAYES DUE	\$23.05
Due By: 01/31/2017	0.00	23.05	23.05	TOTAL TAXES DUE	\$43.05
02/28/2017	0.23	23.05	23.28		
03/31/2017	0.46	23.05	23.51		

Apply For Third Party Notification By: 11/01/2017

#### CHECK BOX [ ] AND RETURN ENTIRE BILL FOR RECEIPT

Bill No. 000697 2017 TOWN & COUNTY TAXES 046000 45.001-2-3.8 RECEIVER'S STUB Mansfield Town of: Pay By: 01/31/2017 **Bank Code** 0.00 23.05 23.05 School: Catt-LV Central 02/28/2017 0.23 23.05 23.28 Property Address: Jersey Hollow Rd TOTAL TAXES DUE 03/31/2017 23.05 23.51 0.46 \$23.05

Pavis Ronald Pavis Claudia 7425 Jersey Hollow Rd Little Valley, NY 14755



\* For Fiscal Year 01/01/2017 to 12/31/2017

\* Warrant Date 01/01/2017

Bill No. Sequence No.

000698 631 1 of 1

Page No.

### MAKE CHECKS PAYABLE TO:

Betty Jane Horning, Collector Town of Mansfield 7691 Toad Hollow Rd Little Valley, NY 14755 716-938-9360 716-257-9288

#### TO PAY IN PERSON

Monday 9:30AM-3:30PM Thursday 5PM-8PM Saturday 9AM-1PM At Mansfield Town Hall 7691 Toad Hollow Rd

SWIS S/B/L ADDRESS & LEGAL DESCRIPTION & CK DIGIT

37.003-1-55 046000 Address: 7707 Maples Rd Town of: Mansfield Ellicottville Cent School:

NYS Tax & Finance School District Code:

100,000

100.00

210 - 1 Family Res Roll Sect. 1 7.58

Parcel Acreage: Account No.

**Estimated State Aid:** 

**Bank Code** 

CNTY 21,300,484

TOWN 143,891

PROPERTY TAXPAYER'S BILL OF RIGHTS

Pearl Eric W

Pearl Cathy S 7707 Maples Rd

Little Valley, NY 14755

The Total Assessed Value of this property is:

The Uniform Percentage of Value used to establish assessments in your municipality was: The assessor estimates the Full Market Value of this property as of July 1, 2015 was:

100,000 If you feel your assessment is too high, you have the right to seek a reduction in the future. For further information, please talk to your assessor or go to www.cattco.org/real\_property. Please note that the period for filing complaints

on the above assessment has passed.

Value Tax Purpose Full Value Estimate Value Exemption Exemption Tax Purpose Full Value Estimate Ag Dist 6,941 CO/TOWN/SCH 6,941

PROPERTY TAXES	<u>S</u>		% Change From	Taxable Assessed Value or Units	Rates per \$1000	
Taxing Purpose		Total Tax Levy	Prior Year		or per Unit	Tax Amount
County Tax - 2017		54,596,538	2.2	93,059.00	12.855235	1,196.30
Town Tax - 2017		609,801	10.4	93,059.00	5.099040	474.51
Fire	TOTAL	55,000	1.0	100,000.00	1.249200	124.92
If 65 or over, and this	If 65 or over, and this is your primary residence, you may be					

eligible for a Sr. Citizen exemption. You must apply by 3/1. For more information, call your assessor at 716/307-3959

MAY BE SUBJECT TO PAYMENT UNDER AG DIST LAW UNTIL 2020

Property description(s): 23 04 07

PENALTY SCHEDULE	Penalty/Interest	Amount	Total Due	T
Due By: 01/31/2017	0.00	1,795.73	1,795.73	T
02/28/2017	17.96	1,795.73	1,813.69	
03/31/2017	35.91	1,795.73	1,831.64	

ΓOTAL TAXES DUE

\$1,795.73

Apply For Third Party Notification By: 11/01/2017

Mansfield

Ellicottville Cent

7707 Maples Rd

CHECK BOX [ ] AND RETURN ENTIRE BILL FOR RECEIPT

2017 TOWN & COUNTY TAXES RECEIVER'S STUB

Pay By: 01/31/2017 0.00 1,795,73 02/28/2017 17.96 1,795.73 03/31/2017 35.91 1,795.73

1,795,73 1,813.69 1,831.64

Bill No. 000698 046000 37.003-1-55

**Bank Code** 

TOTAL TAXES DUE

\$1,795.73

Pearl Eric W Pearl Cathy S 7707 Maples Rd Little Valley, NY 14755

Town of:

School:

Property Address:



\* For Fiscal Year 01/01/2017 to 12/31/2017

\* Warrant Date 01/01/2017

Bill No. Sequence No.

000699 632

Page No.

632 1 of 1

# MAKE CHECKS PAYABLE TO:

Betty Jane Horning, Collector Town of Mansfield 7691 Toad Hollow Rd Little Valley, NY 14755 716-938-9360 716-257-9288

#### TO PAY IN PERSON

Monday 9:30AM-3:30PM Thursday 5PM-8PM Saturday 9AM-1PM At Mansfield Town Hall 7691 Toad Hollow Rd SWIS S/B/L ADDRESS & LEGAL DESCRIPTION & CK DIGIT

046000 46.001-1-2

Address: 7489 Ellicottville-Maples Rd

**Town of:** Mansfield **School:** Ellicottville Cent

**NYS Tax & Finance School District Code:** 

125,000

100.00

125,000

210 - 1 Family Res **Roll Sect.** 1 **Parcel Dimensions:** 150.00 X 200.00

Account No. 0025

**Bank Code** 

**Estimated State Aid:** 

CNTY 21,300,484

TOWN 143,891

PROPERTY TAXPAYER'S BILL OF RIGHTS

Pearl Ruth A

7489 Maples Rd Little Valley, NY 14755

The Total Assessed Value of this property is:

The Uniform Percentage of Value used to establish assessments in your municipality was:
The assessor estimates the Full Market Value of this property as of July 1, 2015 was:

If you feel your assessment is too high, you have the right to seek a reduction in the future. For further information, please talk to your assessor or go to www.cattco.org/real\_property. Please note that the period for filing complaints

on the above assessment has passed.

For more information, call your assessor at 716/307-3959

<u>Exemption</u> <u>Value Tax Purpose Full Value Estimate</u> <u>Exemption</u> <u>Value Tax Purpose Full Value Estimate</u>

Vet Com Ct 20,000 COUNTY/TOWN 20,000

PROPERTY TAXI Taxing Purpose	<u>ES</u>	Total Tax Levy	% Change From <u>Prior Year</u>	<b>Taxable Assessed Value or Units</b>	Rates per \$1000 or per Unit	Tax Amount
County Tax - 2017		54,596,538	2.2	105,000.00	12.855235	1,349.80
Town Tax - 2017		609,801	10.4	105,000.00	5.099040	535.40
Fire	TOTAL	55,000	1.0	125,000.00	1.249200	156.15
If 65 or over, and th	is is your prima	ry residence, you may be				
eligible for a Sr. Cit	izen exemption	You must apply by 3/1.				

Property description(s): 22 04 07

Penalty/Interest	<u>Amount</u>	Total Due
0.00	2,041.35	2,041.35
20.41	2,041.35	2,061.76
40.83	2,041.35	2,082.18
	<b>0.00</b> 20.41	0.00         2,041.35           20.41         2,041.35

TOTAL TAXES DUE

\$2,041.35

Apply For Third Party Notification By: 11/01/2017

Taxes paid by \_\_\_\_\_CA CI

CHECK BOX [ ] AND RETURN ENTIRE BILL FOR RECEIPT

Bill No. 000699 2017 TOWN & COUNTY TAXES 046000 RECEIVER'S STUB 46.001-1-2 Mansfield Town of: Pay By: 01/31/2017 **Bank Code** 0.00 2.041.35 2.041.35 School: Ellicottville Cent 02/28/2017 20.41 2,041.35 2,061.76 Property Address: TOTAL TAXES DUE 7489 Ellicottville-Maples Rd 03/31/2017 40.83 2,041.35 2,082.18 \$2,041.35

Pearl Ruth A 7489 Maples Rd Little Valley, NY 14755



\* For Fiscal Year 01/01/2017 to 12/31/2017

\* Warrant Date 01/01/2017

Bill No. Sequence No.

000700 633

Page No.

1 of 1

# MAKE CHECKS PAYABLE TO:

Betty Jane Horning, Collector Town of Mansfield 7691 Toad Hollow Rd Little Valley, NY 14755 716-938-9360 716-257-9288

#### TO PAY IN PERSON

Monday 9:30AM-3:30PM Thursday 5PM-8PM Saturday 9AM-1PM At Mansfield Town Hall 7691 Toad Hollow Rd

# SWIS S/B/L ADDRESS & LEGAL DESCRIPTION & CK DIGIT

55.001-2-12 046000

Address: Hencoop Hollow Rd

Town of: Mansfield Ellicottville Cent School:

NYS Tax & Finance School District Code:

23,500

314 - Rural vac<10 Roll Sect. 1

Parcel Acreage: Account No. 0261

2.57

**Bank Code** 

**Estimated State Aid:** 

CNTY 21,300,484

TOWN 143,891

PROPERTY TAXPAYER'S BILL OF RIGHTS

Pelc Virginia

4504 Zenner Rd Eden, NY 14057

The Total Assessed Value of this property is:

For more information, call your assessor at 716/307-3959

The Uniform Percentage of Value used to establish assessments in your municipality was:

100.00 The assessor estimates the Full Market Value of this property as of July 1, 2015 was: 23,500

If you feel your assessment is too high, you have the right to seek a reduction in the future. For further information, please talk to your assessor or go to www.cattco.org/real\_property. Please note that the period for filing complaints on the above assessment has passed.

Value Tax Purpose Full Value Estimate Value Exemption Exemption Tax Purpose Full Value Estimate

PROPERTY TAXES <u>Taxing Purpose</u>	Total Tax Levy	% Change From <u>Prior Year</u>	Taxable Assessed Value or Units	Rates per \$1000 or per Unit	Tax Amount
County Tax - 2017	54,596,538	2.2	23,500.00	12.855235	302.10
Town Tax - 2017	609,801	10.4	23,500.00	5.099040	119.83
Evil Fire Protection TOTAL	24,291	0.0	23,500.00	.525293	12.34
If 65 or over, and this is your primar	ry residence, you may be				
eligible for a Sr. Citizen exemption.	You must apply by 3/1.				

Property description(s): 02 04 07

<u>Due</u>
34.27
38.61
42.96

TOTAL TAXES DUE

\$434.27

Apply For Third Party Notification By: 11/01/2017

#### CHECK BOX [ ] AND RETURN ENTIRE BILL FOR RECEIPT

Bill No. 000700 2017 TOWN & COUNTY TAXES 046000 RECEIVER'S STUB 55.001-2-12 Mansfield Town of: Pay By: 01/31/2017 **Bank Code** 0.00 434.27 434.27 School: Ellicottville Cent 02/28/2017 4.34 434.27 438.61 Property Address: Hencoop Hollow Rd TOTAL TAXES DUE 03/31/2017 8.69 434.27 442.96 \$434.27

Pelc Virginia 4504 Zenner Rd Eden, NY 14057



\* For Fiscal Year 01/01/2017 to 12/31/2017

\* Warrant Date 01/01/2017

Bill No. Sequence No.

000701 634

Page No. 1 of 1

## MAKE CHECKS PAYABLE TO:

Betty Jane Horning, Collector Town of Mansfield 7691 Toad Hollow Rd Little Valley, NY 14755 716-938-9360 716-257-9288

#### TO PAY IN PERSON

Monday 9:30AM-3:30PM Thursday 5PM-8PM Saturday 9AM-1PM At Mansfield Town Hall 7691 Toad Hollow Rd

SWIS S/B/L ADDRESS & LEGAL DESCRIPTION & CK DIGIT

55.001-2-29.17 046000 Address: 7241 Bibbs Rd Town of: Mansfield Ellicottville Cent School:

NYS Tax & Finance School District Code:

210 - 1 Family Res Roll Sect. 1 Parcel Acreage: 2.24

Account No.

**Bank Code** 

**Estimated State Aid:** 

CNTY 21,300,484

TOWN 143,891

# PROPERTY TAXPAYER'S BILL OF RIGHTS

Perkins Neil

Perkins Heather 1433 N 50th St

Milwaukee, WI 53208

The Total Assessed Value of this property is:

For more information, call your assessor at 716/307-3959

400,000 The Uniform Percentage of Value used to establish assessments in your municipality was: 100.00 The assessor estimates the Full Market Value of this property as of July 1, 2015 was: 400,000

If you feel your assessment is too high, you have the right to seek a reduction in the future. For further information, please talk to your assessor or go to www.cattco.org/real\_property. Please note that the period for filing complaints on the above assessment has passed.

Value Tax Purpose Full Value Estimate Value Exemption Exemption Tax Purpose Full Value Estimate

PROPERTY TAXES		% Change From	Taxable Assessed Value or Units	Rates per \$1000	
Taxing Purpose	Total Tax Levy	Prior Year		or per Unit	Tax Amount
County Tax - 2017	54,596,538	2.2	400,000.00	12.855235	5,142.09
Town Tax - 2017	609,801	10.4	400,000.00	5.099040	2,039.62
Evil Fire Protection TOTAL	24,291	0.0	400,000.00	.525293	210.12
If 65 or over, and this is your primary residence, you may be					
eligible for a Sr. Citizen exemption. You must apply by 3/1.					

Property description(s): 02 04 07

Penaity/Interest	<u>Amount</u>	<u> 1 otai Due</u>
0.00	7,391.83	7,391.83
73.92	7,391.83	7,465.75
147.84	7,391.83	7,539.67
	<b>0.00</b> 73.92	0.00     7,391.83       73.92     7,391.83

TOTAL TAXES DUE

\$7,391.83

Apply For Third Party Notification By: 11/01/2017

## CHECK BOX [ ] AND RETURN ENTIRE BILL FOR RECEIPT

Bill No. 000701 2017 TOWN & COUNTY TAXES 046000 55.001-2-29.17 RECEIVER'S STUB Mansfield Town of: Pay By: 01/31/2017 **Bank Code** 0.00 7.391.83 7.391.83 School: Ellicottville Cent 02/28/2017 73.92 7,391.83 7,465.75 Property Address: 7241 Bibbs Rd TOTAL TAXES DUE 03/31/2017 147.84 7,391.83 7,539.67 \$7,391.83

Perkins Neil Perkins Heather 1433 N 50th St Milwaukee, WI 53208



\* For Fiscal Year 01/01/2017 to 12/31/2017

\* Warrant Date 01/01/2017

Bill No. Sequence No.

Page No.

000702

635 1 of 1

### MAKE CHECKS PAYABLE TO:

Betty Jane Horning, Collector Town of Mansfield 7691 Toad Hollow Rd Little Valley, NY 14755 716-938-9360 716-257-9288

#### TO PAY IN PERSON

Monday 9:30AM-3:30PM Thursday 5PM-8PM Saturday 9AM-1PM At Mansfield Town Hall 7691 Toad Hollow Rd

SWIS S/B/L ADDRESS & LEGAL DESCRIPTION & CK DIGIT

45.003-1-4.2 046000

Address: 8608 Krager Hill Rd

Town of: Mansfield Catt-LV Central School:

NYS Tax & Finance School District Code:

123,000

100.00

123,000

210 - 1 Family Res Roll Sect. 1

Parcel Acreage: 2.02

Account No.

**Bank Code** 

**Estimated State Aid:** 

CNTY 21,300,484

TOWN 143,891

PROPERTY TAXPAYER'S BILL OF RIGHTS

Perkins William D

Perkins Geniece M 8608 Krager Rd

Little Valley, NY 14755

The Total Assessed Value of this property is:

The Uniform Percentage of Value used to establish assessments in your municipality was: The assessor estimates the Full Market Value of this property as of July 1, 2015 was:

If you feel your assessment is too high, you have the right to seek a reduction in the future. For further information, please talk to your assessor or go to www.cattco.org/real\_property. Please note that the period for filing complaints on the above assessment has passed.

For more information, call your assessor at 716/307-3959

Value Tax Purpose Full Value Estimate Value Exemption Exemption Tax Purpose Full Value Estimate

PROPERTY TAXES		% Change From	Taxable Assessed Value or Units	Rates per \$1000	
Taxing Purpose	Total Tax Levy	Prior Year	Tunus Tabbesseu Vunue of Chins	or per Unit	Tax Amount
County Tax - 2017	54,596,538	2.2	123,000.00	12.855235	1,581.19
Town Tax - 2017	609,801	10.4	123,000.00	5.099040	627.18
L.v. Fire Protection TOTAL	21,500	0.0	123,000.00	.696210	85.63
If 65 or over, and this is your prin	nary residence, you may be				
eligible for a Sr. Citizen exemption	on. You must apply by 3/1.				

Property description(s): 61 04 07

PENALTY SCHEDULE	Penaity/Interest	Amount	<u> 1 otai Due</u>
Due By: 01/31/2017	0.00	2,294.00	2,294.00
02/28/2017	22.94	2,294.00	2,316.94
03/31/2017	45.88	2,294.00	2,339.88

TOTAL TAXES DUE

\$2,294.00

Apply For Third Party Notification By: 11/01/2017

#### CHECK BOX [ ] AND RETURN ENTIRE BILL FOR RECEIPT

Bill No. 000702 2017 TOWN & COUNTY TAXES 046000 45.003-1-4.2 RECEIVER'S STUB Mansfield Town of: **Bank Code** Pay By: 01/31/2017 0.00 2,294.00 2,294.00 School: Catt-LV Central 02/28/2017 22.94 2,294.00 2,316.94 Property Address: TOTAL TAXES DUE 8608 Krager Hill Rd 2,339.88 03/31/2017 45.88 2,294.00 \$2,294.00

Perkins William D Perkins Geniece M 8608 Krager Rd Little Valley, NY 14755



\* For Fiscal Year 01/01/2017 to 12/31/2017

\* Warrant Date 01/01/2017

Bill No. Sequence No.

000703 636

Page No.

1 of 1

## MAKE CHECKS PAYABLE TO:

Betty Jane Horning, Collector Town of Mansfield 7691 Toad Hollow Rd Little Valley, NY 14755 716-938-9360 716-257-9288

#### TO PAY IN PERSON

Monday 9:30AM-3:30PM Thursday 5PM-8PM Saturday 9AM-1PM At Mansfield Town Hall 7691 Toad Hollow Rd

Perkins William D Perkins Geniece M 8608 Krager Rd Little Valley, NY 14755

## SWIS S/B/L ADDRESS & LEGAL DESCRIPTION & CK DIGIT

45.003-1-4.4 046000 Address: Krager Hill Rd Town of: Mansfield Catt-LV Central School:

NYS Tax & Finance School District Code:

8,000

8,000

100.00

314 - Rural vac<10 Roll Sect. 1 4.98

Parcel Acreage: Account No.

**Estimated State Aid:** 

**Bank Code** 

CNTY 21,300,484

TOWN 143,891

## PROPERTY TAXPAYER'S BILL OF RIGHTS

The Total Assessed Value of this property is:

For more information, call your assessor at 716/307-3959

The Uniform Percentage of Value used to establish assessments in your municipality was:

The assessor estimates the Full Market Value of this property as of July 1, 2015 was:

If you feel your assessment is too high, you have the right to seek a reduction in the future. For further information, please talk to your assessor or go to www.cattco.org/real\_property. Please note that the period for filing complaints on the above assessment has passed.

Value Tax Purpose Full Value Estimate Value Exemption Exemption Tax Purpose Full Value Estimate

PROPERTY TAXES <u>Taxing Purpose</u>	Total Tax Levy	% Change From <u>Prior Year</u>	<b>Taxable Assessed Value or Units</b>	Rates per \$1000 or per Unit	Tax Amount
County Tax - 2017	54,596,538	2.2	8,000.00	12.855235	102.84
Town Tax - 2017	609,801	10.4	8,000.00	5.099040	40.79
L.v. Fire Protection TOTAL	21,500	0.0	8,000.00	.696210	5.57
If 65 or over, and this is your prim	ary residence, you may be				
eligible for a Sr. Citizen exemption	n. You must apply by 3/1.				

Property description(s): 61 04 07

PENALTY SCHEDULE	Penaity/Interest	<u>Amount</u>	Total Due
Due By: 01/31/2017	0.00	149.20	149.20
02/28/2017	1.49	149.20	150.69
03/31/2017	2.98	149.20	152.18

TOTAL TAXES DUE

\$149.20

Apply For Third Party Notification By: 11/01/2017

#### CHECK BOX [ ] AND RETURN ENTIRE BILL FOR RECEIPT

Bill No. 000703 2017 TOWN & COUNTY TAXES 046000 45.003-1-4.4 RECEIVER'S STUB Mansfield Town of: Pay By: 01/31/2017 **Bank Code** 0.00 149.20 149.20 School: Catt-LV Central 02/28/2017 1.49 149.20 150.69 Property Address: TOTAL TAXES DUE Krager Hill Rd 03/31/2017 2.98 149.20 152.18 \$149.20

Perkins William D Perkins Geniece M 8608 Krager Rd Little Valley, NY 14755



\* For Fiscal Year 01/01/2017 to 12/31/2017

\* Warrant Date 01/01/2017

Bill No. Sequence No.

3.11

000705 637

Page No. 1 of 1

## MAKE CHECKS PAYABLE TO:

Betty Jane Horning, Collector Town of Mansfield 7691 Toad Hollow Rd Little Valley, NY 14755 716-938-9360 716-257-9288

#### TO PAY IN PERSON

Monday 9:30AM-3:30PM Thursday 5PM-8PM Saturday 9AM-1PM At Mansfield Town Hall 7691 Toad Hollow Rd

# SWIS S/B/L ADDRESS & LEGAL DESCRIPTION & CK DIGIT

45.018-1-31 046000

Address: 6694 Toad Hollow Rd

Town of: Mansfield Catt-LV Central School:

NYS Tax & Finance School District Code:

260 - Seasonal res Roll Sect. 1

Parcel Acreage: Account No.

**Bank Code** 

CNTY 21,300,484 **Estimated State Aid:** 

30,000

TOWN 143,891

PROPERTY TAXPAYER'S BILL OF RIGHTS

Pernick Marilyn

Little Valley, NY 14755

PO Box 14

The Total Assessed Value of this property is:

The Uniform Percentage of Value used to establish assessments in your municipality was: 100.00 The assessor estimates the Full Market Value of this property as of July 1, 2015 was: 30,000

If you feel your assessment is too high, you have the right to seek a reduction in the future. For further information, please talk to your assessor or go to www.cattco.org/real\_property. Please note that the period for filing complaints on the above assessment has passed.

Value Tax Purpose Full Value Estimate Value Exemption Exemption Tax Purpose Full Value Estimate

PROPERTY TAXES		% Change From	Taxable Assessed Value or Units	Rates per_\$1000	
Taxing Purpose	Total Tax Levy	<u>Prior Year</u>		<u>or per Unit</u>	Tax Amount
County Tax - 2017	54,596,538	2.2	30,000.00	12.855235	385.66
Town Tax - 2017	609,801	10.4	30,000.00	5.099040	152.97
L.v. Fire Protection To	OTAL 21,500	0.0	30,000.00	.696210	20.89
If 65 or over, and this is your primary residence, you may be					
eligible for a Sr. Citizen exemption. You must apply by 3/1.					
For more information, cal	ll your assessor at 716/307-3959				

Property description(s): 59 04 07 Indian Village Sub Div

PENALTY SCHEDULE	Penalty/Interest	<b>Amount</b>	<b>Total Due</b>
Due By: 01/31/2017	0.00	559.52	559.52
02/28/2017	5.60	559.52	565.12
03/31/2017	11.19	559.52	570.71

TOTAL TAXES DUE

\$559.52

Apply For Third Party Notification By: 11/01/2017

#### CHECK BOX [ ] AND RETURN ENTIRE BILL FOR RECEIPT

Bill No. 000705 2017 TOWN & COUNTY TAXES 046000 RECEIVER'S STUB 45.018-1-31 Mansfield Town of: Pay By: 01/31/2017 **Bank Code** 0.00 559.52 559.52 School: Catt-LV Central 02/28/2017 5.60 559.52 565.12 Property Address: 6694 Toad Hollow Rd TOTAL TAXES DUE 03/31/2017 11.19 559.52 570.71 \$559.52

Pernick Marilyn PO Box 14 Little Valley, NY 14755



\* For Fiscal Year 01/01/2017 to 12/31/2017

Bill No. Sequence No.

000706 638

Page No.

1 of 1

MAKE CHECKS PAYABLE TO:

\* Warrant Date 01/01/2017

Betty Jane Horning, Collector Town of Mansfield 7691 Toad Hollow Rd Little Valley, NY 14755 716-938-9360 716-257-9288

#### TO PAY IN PERSON

Monday 9:30AM-3:30PM Thursday 5PM-8PM Saturday 9AM-1PM At Mansfield Town Hall 7691 Toad Hollow Rd

Perry Louis J Maddaloni Anthony N 590 Read Rd RR 6 St. Catharines, Ont., Canada L2R 7K6

## SWIS S/B/L ADDRESS & LEGAL DESCRIPTION & CK DIGIT

36.003-2-11 046000

Address: 7640 Jersey Hollow Rd

Town of: Mansfield Catt-LV Central School:

NYS Tax & Finance School District Code:

26,000

100.00

260 - Seasonal res Roll Sect. 1

4.68

Parcel Acreage: Account No.

**Estimated State Aid:** 

**Bank Code** 

CNTY 21,300,484

TOWN 143,891

PROPERTY TAXPAYER'S BILL OF RIGHTS

The Total Assessed Value of this property is:

For more information, call your assessor at 716/307-3959

The Uniform Percentage of Value used to establish assessments in your municipality was:

The assessor estimates the Full Market Value of this property as of July 1, 2015 was: 26,000 If you feel your assessment is too high, you have the right to seek a reduction in the future. For further information,

please talk to your assessor or go to www.cattco.org/real\_property. Please note that the period for filing complaints on the above assessment has passed.

Value Tax Purpose Full Value Estimate Value Exemption Exemption Tax Purpose Full Value Estimate

PROPERTY TAXES Taxing Purpose	Total Tax Levy	% Change From Prior Year	<b>Taxable Assessed Value or Units</b>	Rates per \$1000 or per Unit	Tax Amount	
Ct T 2017	54 50C 539	2.2	26,000,00	12.055225	224.24	
County Tax - 2017	54,596,538	2.2	26,000.00	12.855235	334.24	
Town Tax - 2017	609,801	10.4	26,000.00	5.099040	132.58	
School Relevy					414.71	
Fire TOTA	AL 55,000	1.0	26,000.00	1.249200	32.48	
If 65 or over, and this is your primary residence, you may be						
eligible for a Sr. Citizen exemption. You must apply by 3/1.						

Property description(s): 63 04 07

Penaity/Interest	Amount	<u> 1 otal Due</u>
0.00	914.01	914.01
9.14	914.01	923.15
18.28	914.01	932.29
	9.14	<b>0.00 914.01</b> 9.14 914.01

TOTAL TAXES DUE

\$914.01

Apply For Third Party Notification By: 11/01/2017

#### CHECK BOX [ ] AND RETURN ENTIRE BILL FOR RECEIPT

Bill No. 000706 2017 TOWN & COUNTY TAXES 046000 RECEIVER'S STUB 36.003-2-11 Mansfield Town of: Pay By: 01/31/2017 Bank Code 0.00 914.01 914.01 School: Catt-LV Central 02/28/2017 9.14 914.01 923.15 Property Address: 7640 Jersey Hollow Rd TOTAL TAXES DUE 03/31/2017 18.28 914.01 932.29 \$914.01

Perry Louis J Maddaloni Anthony N 590 Read Rd RR 6 St. Catharines, Ont., Canada L2R 7K6



\* For Fiscal Year 01/01/2017 to 12/31/2017

MAKE CHECKS PAYABLE TO:

\* Warrant Date 01/01/2017

Bill No. Sequence No. Page No.

000707 639

1 of 1

#### TO PAY IN PERSON

Betty Jane Horning, Collector Town of Mansfield 7691 Toad Hollow Rd Little Valley, NY 14755 716-938-9360 716-257-9288

Monday 9:30AM-3:30PM Thursday 5PM-8PM Saturday 9AM-1PM At Mansfield Town Hall 7691 Toad Hollow Rd

SWIS S/B/L ADDRESS & LEGAL DESCRIPTION & CK DIGIT

46.003-1-14.3 046000

Address: 6967 Ellicottville-Maples Rd

Town of: Mansfield Ellicottville Cent School:

NYS Tax & Finance School District Code:

260 - Seasonal res Roll Sect. 1

4.55

Parcel Acreage: Account No.

**Bank Code** 

CNTY 21,300,484 **Estimated State Aid:** 

77,300

100.00

77,300

TOWN 143,891

PROPERTY TAXPAYER'S BILL OF RIGHTS

Pettit Frederick M

3111 Faywell Rd Fonthill Ontario, Canada

The Total Assessed Value of this property is:

L0S1E6

The Uniform Percentage of Value used to establish assessments in your municipality was: The assessor estimates the Full Market Value of this property as of July 1, 2015 was:

If you feel your assessment is too high, you have the right to seek a reduction in the future. For further information, please talk to your assessor or go to www.cattco.org/real\_property. Please note that the period for filing complaints

on the above assessment has passed.

For more information, call your assessor at 716/307-3959

Value Tax Purpose Full Value Estimate Value Exemption Exemption Tax Purpose Full Value Estimate

PROPERTY TAXES Taxing Purpose	Total Tax Levy	% Change From Prior Year	Taxable Assessed Value or Units	Rates per \$1000 or per Unit	Tax Amount	
Taxing Turpose	Total Tax Levy	11101 Teal		or per cint	1 ax Amount	
County Tax - 2017	54,596,538	2.2	77,300.00	12.855235	993.71	
Town Tax - 2017	609,801	10.4	77,300.00	5.099040	394.16	
Evil Fire Protection TO	OTAL 24,291	0.0	77,300.00	.525293	40.61	
If 65 or over, and this is your primary residence, you may be						
eligible for a Sr. Citizen exemption. You must apply by 3/1.						

Property description(s): 04 04 07

Penaity/Interest	Amount	<u> 1 otal Due</u>
0.00	1,428.48	1,428.48
14.28	1,428.48	1,442.76
28.57	1,428.48	1,457.05
	<b>0.00</b> 14.28	0.00         1,428.48           14.28         1,428.48

TOTAL TAXES DUE

\$1,428.48

Apply For Third Party Notification By: 11/01/2017

## CHECK BOX [ ] AND RETURN ENTIRE BILL FOR RECEIPT

Bill No. 000707 2017 TOWN & COUNTY TAXES 046000 46.003-1-14.3 RECEIVER'S STUB Mansfield Town of: Pay By: 01/31/2017 **Bank Code** 0.00 1,428,48 1,428,48 School: Ellicottville Cent 02/28/2017 14.28 1,428.48 1,442.76 Property Address: 6967 Ellicottville-Maples Rd TOTAL TAXES DUE 03/31/2017 28.57 1,428.48 1,457.05 \$1,428.48

Pettit Frederick M 3111 Faywell Rd Fonthill Ontario, Canada L0S1E6



\* For Fiscal Year 01/01/2017 to 12/31/2017

Bill No. Sequence No.

000708 640 1 of 1

Page No.

MAKE CHECKS PAYABLE TO:

\* Warrant Date 01/01/2017

Betty Jane Horning, Collector Town of Mansfield 7691 Toad Hollow Rd Little Valley, NY 14755 716-938-9360 716-257-9288

#### TO PAY IN PERSON

Monday 9:30AM-3:30PM Thursday 5PM-8PM Saturday 9AM-1PM At Mansfield Town Hall 7691 Toad Hollow Rd

# SWIS S/B/L ADDRESS & LEGAL DESCRIPTION & CK DIGIT

46.003-1-14.4 046000

Address: Ellicottville-Maples Rd

Town of: Mansfield Ellicottville Cent School:

NYS Tax & Finance School District Code:

32,000

314 - Rural vac<10 Roll Sect. 1

Parcel Acreage:

3.00

Account No.

**Bank Code** 

**Estimated State Aid:** 

CNTY 21,300,484

TOWN 143,891

PROPERTY TAXPAYER'S BILL OF RIGHTS

Pettit Frederick M

3111 Faywell Rd Fonthill Ontario, Canada

The Total Assessed Value of this property is:

L0S1E6

The Uniform Percentage of Value used to establish assessments in your municipality was: 100.00 The assessor estimates the Full Market Value of this property as of July 1, 2015 was: 32,000

If you feel your assessment is too high, you have the right to seek a reduction in the future. For further information, please talk to your assessor or go to www.cattco.org/real\_property. Please note that the period for filing complaints

on the above assessment has passed.

Exemption	Value	Tax Purpose	Full Value Estimate	Exemption	Value	Tax Purpose	Full Value Estimate
Exchiption	v aruc	Tux Turpose	I dii value Estillate	Excliption	v aruc	Tax Turpose	Tull value Estillate

PROPERTY TAXES Taxing Purpose		Total Tax Levy	% Change From <u>Prior Year</u>	Taxable Assessed Value or Units	Rates per \$1000 or per Unit	<u>Tax Amount</u>
County Tax - 2017		54,596,538	2.2	32,000.00	12.855235	411.37
Town Tax - 2017		609,801	10.4	32,000.00	5.099040	163.17
<b>Evil Fire Protection</b>	TOTAL	24,291	0.0	32,000.00	.525293	16.81
If 65 or over, and this is your primary residence, you may be						
eligible for a Sr. Citizen exemption. You must apply by 3/1.						
For more information, call your assessor at 716/307-3959						

Property description(s): 04 04 07

PENALTY SCHEDULE	Penaity/Interest	<u>Amount</u>	Total Due
Due By: 01/31/2017	0.00	591.35	591.35
02/28/2017	5.91	591.35	597.26
03/31/2017	11.83	591.35	603.18

TOTAL TAXES DUE

\$591.35

Apply For Third Party Notification By: 11/01/2017

#### CHECK BOX [ ] AND RETURN ENTIRE BILL FOR RECEIPT

Bill No. 000708 2017 TOWN & COUNTY TAXES 046000 46.003-1-14.4 RECEIVER'S STUB Mansfield Town of: 591,35 Bank Code Pay By: 01/31/2017 0.00 591.35 School: Ellicottville Cent 02/28/2017 5.91 591.35 597.26 Property Address: Ellicottville-Maples Rd TOTAL TAXES DUE 03/31/2017 591.35 603.18 11.83 \$591.35

Pettit Frederick M 3111 Faywell Rd Fonthill Ontario, Canada L0S1E6



\* For Fiscal Year 01/01/2017 to 12/31/2017

\* Warrant Date 01/01/2017

Bill No. Sequence No.

000709 641 1 of 1

Page No.

# MAKE CHECKS PAYABLE TO:

Betty Jane Horning, Collector Town of Mansfield 7691 Toad Hollow Rd Little Valley, NY 14755 716-938-9360 716-257-9288

#### TO PAY IN PERSON

Monday 9:30AM-3:30PM Thursday 5PM-8PM Saturday 9AM-1PM At Mansfield Town Hall 7691 Toad Hollow Rd SWIS S/B/L ADDRESS & LEGAL DESCRIPTION & CK DIGIT

046000 46.003-1-18

Address: 6953 Ellicottville-Maples Rd

**Town of:** Mansfield **School:** Ellicottville Cent

**NYS Tax & Finance School District Code:** 

154,700

100.00

154,700

210 - 1 Family Res **Roll Sect.** 1

Parcel Dimensions: 210.00 X 175.00

Account No. 0225

**Bank Code** 

**Estimated State Aid:** 

CNTY 21,300,484

TOWN 143,891

PROPERTY TAXPAYER'S BILL OF RIGHTS

Phillips Gary R

Ellicottville, NY 14731

PO Box 635

The Total Assessed Value of this property is:

The **Uniform Percentage of Value** used to establish assessments in your municipality was:

The assessor estimates the **Full Market Value** of this property **as of July 1, 2015 was:** 

If you feel your assessment is too high, you have the right to seek a reduction in the future. For further information, please talk to your assessor or go to www.cattco.org/real\_property. Please note that the period for filing complaints

on the above assessment has passed.

For more information, call your assessor at 716/307-3959

**Exemption** Value Tax Purpose Full Value Estimate **Exemption** Value Tax Purpose Full Value Estimate

PROPERTY TAXES			% Change From	Taxable Assessed Value or Units	Rates per \$1000	
Taxing Purpose		Total Tax Levy	Prior Year		or per Unit	Tax Amount
County Tax - 2017		54,596,538	2.2	154,700.00	12.855235	1,988.70
Town Tax - 2017		609,801	10.4	154,700.00	5.099040	788.82
<b>Evil Fire Protection</b>	TOTAL	24,291	0.0	154,700.00	.525293	81.26
If 65 or over, and this is your primary residence, you may be						
eligible for a Sr. Citize	en exemption.	You must apply by 3/1.				

Property description(s): 04 04 07

DULE <u>Penaity/intere</u>	<u>Amount</u>	<u> 1 otai Due</u>
0.00	2,858.78	2,858.78
17 28.59	2,858.78	2,887.37
57.18	2,858.78	2,915.96
1	7 <b>0.00</b> 7 28.59	7 <b>0.00 2,858.78</b> 7 28.59 2,858.78

TOTAL TAXES DUE

\$2,858.78

Apply For Third Party Notification By: 11/01/2017

Taxes paid by \_\_\_\_\_CA CH

#### CHECK BOX [ ] AND RETURN ENTIRE BILL FOR RECEIPT

Bill No. 000709 2017 TOWN & COUNTY TAXES 046000 RECEIVER'S STUB 46.003-1-18 Mansfield Town of: Pay By: 01/31/2017 **Bank Code** 0.00 2,858,78 2,858.78 School: Ellicottville Cent 02/28/2017 28.59 2,858.78 2,887.37 Property Address: 6953 Ellicottville-Maples Rd TOTAL TAXES DUE 03/31/2017 57.18 2,858.78 2,915.96 \$2,858.78

Phillips Gary R PO Box 635 Ellicottville, NY 14731



\* For Fiscal Year 01/01/2017 to 12/31/2017

\* Warrant Date 01/01/2017

Bill No. Sequence No.

Page No.

000710

642 1 of 1

# MAKE CHECKS PAYABLE TO:

Betty Jane Horning, Collector Town of Mansfield 7691 Toad Hollow Rd Little Valley, NY 14755 716-938-9360 716-257-9288

#### TO PAY IN PERSON

Monday 9:30AM-3:30PM Thursday 5PM-8PM Saturday 9AM-1PM At Mansfield Town Hall 7691 Toad Hollow Rd

School:

NYS Tax & Finance School District Code: 210 - 1 Family Res Roll Sect. 1

6018 Dublin Hollow Rd

SWIS S/B/L ADDRESS & LEGAL DESCRIPTION & CK DIGIT

54.002-1-36.1

Mansfield

Parcel Acreage: 2.82 Account No.

222,400

100.00

222,400

Catt-LV Central

**Bank Code** 

046000

Address:

Town of:

**Estimated State Aid:** 

CNTY 21,300,484

TOWN 143,891

PROPERTY TAXPAYER'S BILL OF RIGHTS

Pierce James J

Pierce Therese

6018 Dublin Hollow Rd

Salamanca, NY 14779

The Total Assessed Value of this property is:

The Uniform Percentage of Value used to establish assessments in your municipality was: The assessor estimates the Full Market Value of this property as of July 1, 2015 was:

If you feel your assessment is too high, you have the right to seek a reduction in the future. For further information, please talk to your assessor or go to www.cattco.org/real\_property. Please note that the period for filing complaints

on the above assessment has passed.

For more information, call your assessor at 716/307-3959

Value Tax Purpose Full Value Estimate Value Exemption Exemption Tax Purpose Full Value Estimate

PROPERTY TAXES			% Change From	Taxable Assessed Value or Units	Rates per \$1000	
Taxing Purpose		Total Tax Levy	Prior Year		or per Unit	Tax Amount
County Tax - 2017		54,596,538	2.2	222,400.00	12.855235	2,859.00
Town Tax - 2017		609,801	10.4	222,400.00	5.099040	1,134.03
L.v. Fire Protection	TOTAL	21,500	0.0	222,400.00	.696210	154.84
If 65 or over, and this is your primary residence, you may be						
eligible for a Sr. Citizen exemption. You must apply by 3/1.						

Property description(s): 33 04 07

Ff 238.00

PENALT	Y SCHEDULE	Penalty/Interest	<u>Amount</u>	Total Due
Due By:	01/31/2017	0.00	4,147.87	4,147.87
	02/28/2017	41.48	4,147.87	4,189.35
	03/31/2017	82.96	4,147.87	4,230.83

TOTAL TAXES DUE

\$4,147.87

000710

\$4,147.87

046000 54.002-1-36.1

TOTAL TAXES DUE

Bill No.

**Bank Code** 

Apply For Third Party Notification By: 11/01/2017

6018 Dublin Hollow Rd

#### CHECK BOX [ ] AND RETURN ENTIRE BILL FOR RECEIPT

2017 TOWN & COUNTY TAXES RECEIVER'S STUB Mansfield Town of: School: Catt-LV Central

Pay By: 01/31/2017 0.00 4.147.87 4.147.87 02/28/2017 41.48 4,147.87 4,189.35 03/31/2017 82.96 4,147.87 4,230.83

Pierce James J Pierce Therese 6018 Dublin Hollow Rd Salamanca, NY 14779

Property Address:



\* For Fiscal Year 01/01/2017 to 12/31/2017

\* Warrant Date 01/01/2017

Bill No. Sequence No.

000711 643

Page No. 1 of 1

MAKE CHECKS PAYABLE TO:

Betty Jane Horning, Collector Town of Mansfield 7691 Toad Hollow Rd Little Valley, NY 14755 716-938-9360 716-257-9288

#### TO PAY IN PERSON

Monday 9:30AM-3:30PM Thursday 5PM-8PM Saturday 9AM-1PM At Mansfield Town Hall 7691 Toad Hollow Rd

# SWIS S/B/L ADDRESS & LEGAL DESCRIPTION & CK DIGIT

36.004-1-5.2 046000 Address: Reed Hill Rd Town of: Mansfield Catt-LV Central School:

NYS Tax & Finance School District Code:

312 - Vac w/imprv Roll Sect. 1

29.50

Parcel Acreage: Account No.

**Bank Code** 

CNTY 21,300,484 **Estimated State Aid:** 

33,900

100.00

TOWN 143,891

PROPERTY TAXPAYER'S BILL OF RIGHTS

Pitzonka Paul L

Pitzonka Sharon M 8036 Otto-Maples Rd

Little Valley, NY 14755

The Total Assessed Value of this property is:

For more information, call your assessor at 716/307-3959

The Uniform Percentage of Value used to establish assessments in your municipality was:

The assessor estimates the Full Market Value of this property as of July 1, 2015 was: 33,900 If you feel your assessment is too high, you have the right to seek a reduction in the future. For further information,

please talk to your assessor or go to www.cattco.org/real\_property. Please note that the period for filing complaints on the above assessment has passed.

Value Tax Purpose Full Value Estimate Value Exemption Exemption Tax Purpose Full Value Estimate

PROPERTY TAXES  Taxing Purpose	Total Tax Levy	% Change From <u>Prior Year</u>	<b>Taxable Assessed Value or Units</b>	Rates per \$1000 or per Unit	Tax Amount	
County Tax - 2017	54,596,538	2.2	33,900.00	12.855235	435.79	
Town Tax - 2017	609,801	10.4	33,900.00	5.099040	172.86	
Fire TOTA	AL 55,000	1.0	33,900.00	1.249200	42.35	
If 65 or over, and this is your primary residence, you may be						
eligible for a Sr. Citizen exemption. You must apply by 3/1.						

Property description(s): 40 04 07

PENALTY SCHEDULE	Penaity/Interest	Amount	Total Due
Due By: 01/31/2017	0.00	651.00	651.00
02/28/2017	6.51	651.00	657.51
03/31/2017	13.02	651.00	664.02

TOTAL TAXES DUE

\$651.00

Apply For Third Party Notification By: 11/01/2017

#### CHECK BOX [ ] AND RETURN ENTIRE BILL FOR RECEIPT

Bill No. 000711 2017 TOWN & COUNTY TAXES 046000 36.004-1-5.2 RECEIVER'S STUB Mansfield Town of: Pay By: 01/31/2017 **Bank Code** 0.00 651.00 651.00 School: Catt-LV Central 02/28/2017 6.51 651.00 657.51 Property Address: Reed Hill Rd TOTAL TAXES DUE 651.00 03/31/2017 13.02 664.02 \$651.00

Pitzonka Paul L Pitzonka Sharon M 8036 Otto-Maples Rd Little Valley, NY 14755



\* For Fiscal Year 01/01/2017 to 12/31/2017

\* Warrant Date 01/01/2017

Bill No. Sequence No.

000712

Page No.

644 1 of 1

### MAKE CHECKS PAYABLE TO:

Betty Jane Horning, Collector Town of Mansfield 7691 Toad Hollow Rd Little Valley, NY 14755 716-938-9360 716-257-9288

#### TO PAY IN PERSON

Monday 9:30AM-3:30PM Thursday 5PM-8PM Saturday 9AM-1PM At Mansfield Town Hall 7691 Toad Hollow Rd

Pitzonka Paul L Pitzonka Sharon M 8036 Otto-Maples Rd Little Valley, NY 14755

## SWIS S/B/L ADDRESS & LEGAL DESCRIPTION & CK DIGIT

36.004-1-5.4 046000

Address: 8003 Otto-Maples Rd

Town of: Mansfield Catt-LV Central School:

NYS Tax & Finance School District Code:

240 - Rural res Roll Sect. 1

Parcel Acreage: 34.94

Account No. 0907

**Bank Code** 

**Estimated State Aid:** 

390,000

100.00

390,000

CNTY 21,300,484

TOWN 143,891

PROPERTY TAXPAYER'S BILL OF RIGHTS

The Total Assessed Value of this property is:

The Uniform Percentage of Value used to establish assessments in your municipality was: The assessor estimates the Full Market Value of this property as of July 1, 2015 was:

If you feel your assessment is too high, you have the right to seek a reduction in the future. For further information, please talk to your assessor or go to www.cattco.org/real\_property. Please note that the period for filing complaints

on the above assessment has passed.

For more information, call your assessor at 716/307-3959

Value Tax Purpose Full Value Estimate Value Exemption Exemption Tax Purpose Full Value Estimate

PROPERTY TAXE	<u>S</u>		% Change From	Taxable Assessed Value or Units	Rates per \$1000	
Taxing Purpose		Total Tax Levy	Prior Year		or per Unit	Tax Amount
County Tax - 2017		54,596,538	2.2	390,000.00	12.855235	5,013.54
Town Tax - 2017		609,801	10.4	390,000.00	5.099040	1,988.63
Fire	TOTAL	55,000	1.0	390,000.00	1.249200	487.19
If 65 or over, and this is your primary residence, you may be						
eligible for a Sr. Citiz	en exemption.	You must apply by 3/1.				

Property description(s): 40 04 07

LE <u>Penalty/Interest</u>	<u>Amount</u>	Total Due
0.00	7,489.36	7,489.36
74.89	7,489.36	7,564.25
149.79	7,489.36	7,639.15
	<b>0.00</b> 74.89	0.00     7,489.36       74.89     7,489.36

TOTAL TAXES DUE

\$7,489.36

Apply For Third Party Notification By: 11/01/2017

#### CHECK BOX [ ] AND RETURN ENTIRE BILL FOR RECEIPT

Bill No. 000712 2017 TOWN & COUNTY TAXES 046000 36.004-1-5.4 RECEIVER'S STUB Mansfield Town of: Pay By: 01/31/2017 **Bank Code** 0.00 7,489,36 7,489.36 School: Catt-LV Central 02/28/2017 74.89 7,489.36 7,564.25 Property Address: 8003 Otto-Maples Rd TOTAL TAXES DUE 03/31/2017 149.79 7,489.36 7,639.15 \$7,489.36

Pitzonka Paul L Pitzonka Sharon M 8036 Otto-Maples Rd Little Valley, NY 14755



\* For Fiscal Year 01/01/2017 to 12/31/2017

\* Warrant Date 01/01/2017

Bill No. Sequence No.

000713 645 1 of 1

Page No.

### MAKE CHECKS PAYABLE TO:

Betty Jane Horning, Collector Town of Mansfield 7691 Toad Hollow Rd Little Valley, NY 14755 716-938-9360 716-257-9288

#### TO PAY IN PERSON

Monday 9:30AM-3:30PM Thursday 5PM-8PM Saturday 9AM-1PM At Mansfield Town Hall 7691 Toad Hollow Rd

# SWIS S/B/L ADDRESS & LEGAL DESCRIPTION & CK DIGIT

55.001-1-16.1 046000

Address: 7552 Dublin Hollow Rd

Town of: Mansfield Ellicottville Cent School:

NYS Tax & Finance School District Code:

66,700

100.00

66,700

260 - Seasonal res Roll Sect. 1

28.15

Parcel Acreage: 0621

Account No.

**Bank Code** 

CNTY 21,300,484 **Estimated State Aid:** 

TOWN 143,891

## PROPERTY TAXPAYER'S BILL OF RIGHTS

Planter Walter D

Planter Margaret 111 Nanette Dr

Elma, NY 14059

The Total Assessed Value of this property is:

For more information, call your assessor at 716/307-3959

The Uniform Percentage of Value used to establish assessments in your municipality was: The assessor estimates the Full Market Value of this property as of July 1, 2015 was:

If you feel your assessment is too high, you have the right to seek a reduction in the future. For further information, please talk to your assessor or go to www.cattco.org/real\_property. Please note that the period for filing complaints on the above assessment has passed.

Value Tax Purpose Full Value Estimate Value Exemption Exemption Tax Purpose Full Value Estimate

PROPERTY TAXES  Taxing Purpose		Total Tax Levy	% Change From <u>Prior Year</u>	Taxable Assessed Value or Units	Rates per \$1000 or per Unit	Tax Amount
County Tax - 2017		54,596,538	2.2	66,700.00	12.855235	857.44
Town Tax - 2017		609,801	10.4	66,700.00	5.099040	340.11
L.v. Fire Protection	TOTAL	21,500	0.0	66,700.00	.696210	46.44
If 65 or over, and this is your primary residence, you may be eligible for a Sr. Citizen exemption. You must apply by 3/1.						

Property description(s): 17 04 07

PENALTY SCHEDULE	Penaity/Interest	Amount	<u> 1 otal Due</u>
Due By: 01/31/2017	0.00	1,243.99	1,243.99
02/28/2017	12.44	1,243.99	1,256.43
03/31/2017	24.88	1,243.99	1,268.87

TOTAL TAXES DUE

\$1,243.99

Apply For Third Party Notification By: 11/01/2017

## CHECK BOX [ ] AND RETURN ENTIRE BILL FOR RECEIPT

Bill No. 000713 2017 TOWN & COUNTY TAXES 046000 55.001-1-16.1 RECEIVER'S STUB Mansfield Town of: Pay By: 01/31/2017 **Bank Code** 0.00 1.243.99 1,243,99 School: Ellicottville Cent 02/28/2017 12.44 1,243.99 1,256.43 Property Address: 7552 Dublin Hollow Rd TOTAL TAXES DUE 03/31/2017 24.88 1,243.99 1,268.87 \$1,243.99

Planter Walter D Planter Margaret 111 Nanette Dr Elma, NY 14059



\* For Fiscal Year 01/01/2017 to 12/31/2017

\* Warrant Date 01/01/2017

Bill No. Sequence No. Page No.

000714 646

1 of 1

### MAKE CHECKS PAYABLE TO:

Betty Jane Horning, Collector Town of Mansfield 7691 Toad Hollow Rd Little Valley, NY 14755 716-938-9360 716-257-9288

#### TO PAY IN PERSON

Monday 9:30AM-3:30PM Thursday 5PM-8PM Saturday 9AM-1PM At Mansfield Town Hall 7691 Toad Hollow Rd

# SWIS S/B/L ADDRESS & LEGAL DESCRIPTION & CK DIGIT

54.002-1-11.19 046000 Address: **Dublin** Ter Town of: Mansfield Catt-LV Central School:

NYS Tax & Finance School District Code:

2,500

314 - Rural vac<10 Roll Sect. 1 2.47

Parcel Acreage: Account No. 0862

**Bank Code** 

**Estimated State Aid:** 

CNTY 21,300,484

TOWN 143,891

PROPERTY TAXPAYER'S BILL OF RIGHTS

Plesac Daniel R

3667 South Hill Rd Hamburg, NY 14075

The Total Assessed Value of this property is:

The Uniform Percentage of Value used to establish assessments in your municipality was:

100.00 The assessor estimates the Full Market Value of this property as of July 1, 2015 was: 2,500

If you feel your assessment is too high, you have the right to seek a reduction in the future. For further information, please talk to your assessor or go to www.cattco.org/real\_property. Please note that the period for filing complaints on the above assessment has passed.

Value Tax Purpose Full Value Estimate Value Exemption Exemption Tax Purpose Full Value Estimate

PROPERTY TAXES			% Change From	Taxable Assessed Value or Units	Rates per \$1000	
Taxing Purpose		Total Tax Levy	Prior Year		or per Unit	Tax Amount
County Tax - 2017		54,596,538	2.2	2,500.00	12.855235	32.14
Town Tax - 2017		609,801	10.4	2,500.00	5.099040	12.75
L.v. Fire Protection	TOTAL	21,500	0.0	2,500.00	.696210	1.74
If 65 or over, and this is	s your primai	ry residence, you may be				
eligible for a Sr. Citizen	exemption.	You must apply by 3/1.				
For more information, c	all your asse	essor at 716/307-3959				

Property description(s): 34 04 07

PENALTY SCHEDULE	Penaity/Interest	<u>Amount</u>	Total Due
Due By: 01/31/2017	0.00	46.63	46.63
02/28/2017	0.47	46.63	47.10
03/31/2017	0.93	46.63	47.56

TOTAL TAXES DUE

\$46.63

Apply For Third Party Notification By: 11/01/2017

#### CHECK BOX [ ] AND RETURN ENTIRE BILL FOR RECEIPT

Bill No. 000714 2017 TOWN & COUNTY TAXES 046000 54.002-1-11.19 RECEIVER'S STUB Mansfield Town of: Pay By: 01/31/2017 **Bank Code** 0.00 46.63 46.63 School: Catt-LV Central 02/28/2017 0.47 46.63 47.10 Property Address: Dublin Ter TOTAL TAXES DUE 46.63 03/31/2017 0.93 47.56 \$46.63

Plesac Daniel R 3667 South Hill Rd Hamburg, NY 14075



\* For Fiscal Year 01/01/2017 to 12/31/2017

\* Warrant Date 01/01/2017

Bill No. Sequence No.

000715 647

Page No.

1 of 1

## MAKE CHECKS PAYABLE TO:

Betty Jane Horning, Collector Town of Mansfield 7691 Toad Hollow Rd Little Valley, NY 14755 716-938-9360 716-257-9288

#### TO PAY IN PERSON

Monday 9:30AM-3:30PM Thursday 5PM-8PM Saturday 9AM-1PM At Mansfield Town Hall 7691 Toad Hollow Rd

## SWIS S/B/L ADDRESS & LEGAL DESCRIPTION & CK DIGIT

55.001-2-29.3 046000 Address: Nys Rte 242 Town of: Mansfield Ellicottville Cent School:

NYS Tax & Finance School District Code:

212,500

314 - Rural vac<10 Roll Sect. 1

6.75

Parcel Acreage:

Account No.

**Estimated State Aid:** 

**Bank Code** 

CNTY 21,300,484

TOWN 143,891

# PROPERTY TAXPAYER'S BILL OF RIGHTS

Plum Creek, LLC

770 Riverview Blvd Buffalo, NY 14150

The Total Assessed Value of this property is:

The Uniform Percentage of Value used to establish assessments in your municipality was:

100.00 The assessor estimates the Full Market Value of this property as of July 1, 2015 was: 212,500 If you feel your assessment is too high, you have the right to seek a reduction in the future. For further information,

please talk to your assessor or go to www.cattco.org/real\_property. Please note that the period for filing complaints on the above assessment has passed.

For more information, call your assessor at 716/307-3959

Value Tax Purpose Full Value Estimate Value Exemption Exemption Tax Purpose Full Value Estimate

PROPERTY TAXES			% Change From	Taxable Assessed Value or Units	Rates per \$1000	
Taxing Purpose		Total Tax Levy	Prior Year	14.14.70 125505504 V 4.140 02 C 12.145	or per Unit	Tax Amount
County Tax - 2017		54,596,538	2.2	212,500.00	12.855235	2,731.74
Town Tax - 2017		609,801	10.4	212,500.00	5.099040	1,083.55
<b>Evil Fire Protection</b>	TOTAL	24,291	0.0	212,500.00	.525293	111.62
If 65 or over, and this i	s your prima	ry residence, you may be				
eligible for a Sr. Citizer	n exemption.	You must apply by 3/1.				

Property description(s): 02 04 07

Penalty/Interest	<u>Amount</u>	Total Due
0.00	3,926.91	3,926.91
39.27	3,926.91	3,966.18
78.54	3,926.91	4,005.45
	<b>0.00</b> 39.27	0.00     3,926.91       39.27     3,926.91

TOTAL TAXES DUE

\$3,926.91

Apply For Third Party Notification By: 11/01/2017

#### CHECK BOX [ ] AND RETURN ENTIRE BILL FOR RECEIPT

Mansfield Town of: School: Ellicottville Cent Property Address: Nys Rte 242

Plum Creek, LLC 770 Riverview Blvd Buffalo, NY 14150

2017 TOWN & COUNTY TAXES RECEIVER'S STUB

Pay By: 01/31/2017 0.00 3.926.91 02/28/2017 39.27 3,926.91 03/31/2017 78.54 3,926.91

3.926.91 3,966.18 4,005.45

Bill No. 000715 046000 55.001-2-29.3

**Bank Code** 

TOTAL TAXES DUE

\$3,926.91



\* For Fiscal Year 01/01/2017 to 12/31/2017

\* Warrant Date 01/01/2017

Bill No. Sequence No. Page No.

000716 648

1 of 1

# MAKE CHECKS PAYABLE TO:

Betty Jane Horning, Collector Town of Mansfield 7691 Toad Hollow Rd Little Valley, NY 14755 716-938-9360 716-257-9288

#### TO PAY IN PERSON

Monday 9:30AM-3:30PM Thursday 5PM-8PM Saturday 9AM-1PM At Mansfield Town Hall 7691 Toad Hollow Rd

# SWIS S/B/L ADDRESS & LEGAL DESCRIPTION & CK DIGIT

45.002-1-40.4 046000 Address: 7153 Kidney Rd Town of: Mansfield Catt-LV Central School:

NYS Tax & Finance School District Code:

277,500

100.00

277,500

210 - 1 Family Res Roll Sect. 1 9.75

Parcel Acreage: Account No.

**Estimated State Aid:** 

**Bank Code** 

CNTY 21,300,484

TOWN 143,891

# PROPERTY TAXPAYER'S BILL OF RIGHTS

Polino Nicole M

7153 Kidney Rd Little Valley, NY 14755

The Total Assessed Value of this property is:

The Uniform Percentage of Value used to establish assessments in your municipality was: The assessor estimates the Full Market Value of this property as of July 1, 2015 was:

If you feel your assessment is too high, you have the right to seek a reduction in the future. For further information, please talk to your assessor or go to www.cattco.org/real\_property. Please note that the period for filing complaints on the above assessment has passed.

Value Tax Purpose Full Value Estimate Value Exemption Exemption Tax Purpose Full Value Estimate

PROPERTY TAXES <u>Taxing Purpose</u>	Total Tax Levy	% Change From <u>Prior Year</u>	<b>Taxable Assessed Value or Units</b>	Rates per \$1000 or per Unit	Tax Amount
County Tax - 2017	54,596,538	2.2	277,500.00	12.855235	3,567.33
Town Tax - 2017	609,801	10.4	277,500.00	5.099040	1,414.98
School Relevy					4,426.26
Fire TOTAL	55,000	1.0	277,500.00	1.249200	346.65
If 65 or over, and this is your prin	mary residence, you may be				

eligible for a Sr. Citizen exemption. You must apply by 3/1. For more information, call your assessor at 716/307-3959 Taxes from one or more prior levies remain due and owing. For payment information contact the County Treasurers

Office at 716/701-3296 or 716/938-2290.

CONTINUED FAILURE TO PAY ALL OF THE TAXES LEVIED AGAINST THE PROPERTY WILL RESULT IN THE LOSS OF YOUR PROPERTY.

Ff 485.0 Property description(s): 45 04 07

PENALTY SCHEDULE	Penalty/Interest	Amount	<b>Total Due</b>	
Due By: 01/31/2017	0.00	9,755.22	9,755.22	
02/28/2017	97.55	9,755.22	9,852.77	
03/31/2017	195.10	9,755.22	9,950.32	

TOTAL TAXES DUE

\$9,755.22

000716

Apply For Third Party Notification By: 11/01/2017

#### CHECK BOX [ ] AND RETURN ENTIRE BILL FOR RECEIPT

2017 TOWN & COUNTY TAXES RECEIVER'S STUB Mansfield Town of: Pay By: 01/31/2017 School: Catt-LV Central Property Address: 7153 Kidney Rd

0.00 9.755.22 9,755.22 02/28/2017 97.55 9,755.22 9,852.77 195.10 03/31/2017 9.755.22 9,950.32

**Bank Code** TOTAL TAXES DUE \$9,755.22

Bill No.

\*\* Prior Taxes Due \*\*

046000 45.002-1-40.4

Polino Nicole M 7153 Kidney Rd Little Valley, NY 14755



\* For Fiscal Year 01/01/2017 to 12/31/2017

\* Warrant Date 01/01/2017

Bill No. Sequence No.

000717 649

Page No. 1 of 1

#### MAKE CHECKS PAYABLE TO:

Betty Jane Horning, Collector Town of Mansfield 7691 Toad Hollow Rd Little Valley, NY 14755 716-938-9360 716-257-9288

#### TO PAY IN PERSON

Monday 9:30AM-3:30PM Thursday 5PM-8PM Saturday 9AM-1PM At Mansfield Town Hall 7691 Toad Hollow Rd

Polino Nicole M 7153 Kidney Rd Little Valley, NY 14755

# SWIS S/B/L ADDRESS & LEGAL DESCRIPTION & CK DIGIT

45.002-1-40.5 046000 Address: Toad Hollow Rd Town of: Mansfield Catt-LV Central School:

NYS Tax & Finance School District Code:

311 - Res vac land Roll Sect. 1

Parcel Acreage: 12.10 1188

Account No.

**Estimated State Aid:** 

**Bank Code** 

CNTY 21,300,484

TOWN 143,891

## PROPERTY TAXPAYER'S BILL OF RIGHTS

The Total Assessed Value of this property is:

22,600 The Uniform Percentage of Value used to establish assessments in your municipality was: 100.00 The assessor estimates the Full Market Value of this property as of July 1, 2015 was: 22,600

If you feel your assessment is too high, you have the right to seek a reduction in the future. For further information, please talk to your assessor or go to www.cattco.org/real\_property. Please note that the period for filing complaints

on the above assessment has passed.

<b>Exemption</b>	<u>Value</u>	Tax Purpose	Full Value Estimate	<b>Exemption</b>	Value	Tax Purpose	Full Value Estimate
------------------	--------------	-------------	---------------------	------------------	-------	-------------	---------------------

Taxing Purpose	Total Tax Levy	% Change From <u>Prior Year</u>	Taxable Assessed Value or Units	Rates per \$1000 or per Unit	Tax Amount			
County Tax - 2017	54,596,538	2.2	22,600.00	12.855235	290.53			
Town Tax - 2017	609,801	10.4	22,600.00	5.099040	115.24			
School Relevy					360.48			
Fire To	OTAL 55,000	1.0	22,600.00	1.249200	28.23			
If 65 or over, and this is your primary residence, you may be								
eligible for a Sr. Citizen exemption. You must apply by 3/1.								
For more information, call your assessor at 716/307-3959								
Taxes from one or more prior levies remain due and owing								

Taxes from one or more prior levies remain due and owing. For payment information contact the County Treasurers

Office at 716/701-3296 or 716/938-2290.

DDODEDTV TAYES

CONTINUED FAILURE TO PAY ALL OF THE TAXES LEVIED AGAINST THE

PROPERTY WILL RESULT IN THE LOSS OF YOUR PROPERTY.

PENALTY SCHEDULE	Penalty/Interest	<b>Amount</b>	<b>Total Due</b>	TOTAL TAVECDIE
Due By: 01/31/2017	0.00	794.48	794.48	TOTAL TAXES DUE
02/28/2017	7.94	794.48	802.42	
03/31/2017	15.89	794.48	810.37	

\$794.48

\*\* Prior Taxes Due \*\*

Apply For Third Party Notification By: 11/01/2017

#### CHECK BOX [ ] AND RETURN ENTIRE BILL FOR RECEIPT

Bill No. 000717 2017 TOWN & COUNTY TAXES 046000 45.002-1-40.5 RECEIVER'S STUB Mansfield Town of: Pay By: 01/31/2017 **Bank Code** 0.00 794.48 794.48 School: Catt-LV Central 02/28/2017 7.94 794.48 802.42 Property Address: Toad Hollow Rd TOTAL TAXES DUE 03/31/2017 15.89 794.48 810.37 \$794.48

Polino Nicole M 7153 Kidney Rd Little Valley, NY 14755



\* For Fiscal Year 01/01/2017 to 12/31/2017

\* Warrant Date 01/01/2017

Bill No. Sequence No.

9.35

000719 650

1 of 1

Page No.

MAKE CHECKS PAYABLE TO:

Betty Jane Horning, Collector Town of Mansfield 7691 Toad Hollow Rd Little Valley, NY 14755 716-938-9360 716-257-9288

#### TO PAY IN PERSON

Monday 9:30AM-3:30PM Thursday 5PM-8PM Saturday 9AM-1PM At Mansfield Town Hall 7691 Toad Hollow Rd

Potts William J Jerge-Potts Cheryl 108 Prospect Ave Hamburg, NY 14075

## SWIS S/B/L ADDRESS & LEGAL DESCRIPTION & CK DIGIT

36.003-2-7.1 046000

Address: 8339 Otto-Maples Rd

Town of: Mansfield Catt-LV Central School:

NYS Tax & Finance School District Code:

70,000

100.00

70,000

240 - Rural res Roll Sect. 1

Parcel Acreage: Account No.

**Bank Code** 

**Estimated State Aid:** 

CNTY 21,300,484

TOWN 143,891

PROPERTY TAXPAYER'S BILL OF RIGHTS

The Total Assessed Value of this property is:

The Uniform Percentage of Value used to establish assessments in your municipality was: The assessor estimates the Full Market Value of this property as of July 1, 2015 was:

If you feel your assessment is too high, you have the right to seek a reduction in the future. For further information, please talk to your assessor or go to www.cattco.org/real\_property. Please note that the period for filing complaints on the above assessment has passed.

For more information, call your assessor at 716/307-3959

Value Tax Purpose Full Value Estimate Value Exemption Exemption Tax Purpose Full Value Estimate

PROPERTY TAX Taxing Purpose	<u>ES</u>	Total Tax Levy	% Change From <u>Prior Year</u>	Taxable Assessed Value or Units	Rates per \$1000 or per Unit	Tax Amount
County Tax - 2017		54,596,538	2.2	70,000.00	12.855235	899.87
Town Tax - 2017		609,801	10.4	70,000.00	5.099040	356.93
Fire	TOTAL	55,000	1.0	70,000.00	1.249200	87.44
If 65 or over, and this is your primary residence, you may be						
eligible for a Sr. Citizen exemption. You must apply by 3/1						

Property description(s): 48/56 04 07

Penalty/Interest	<u>Amount</u>	Total Due	
0.00	1,344.24	1,344.24	
13.44	1,344.24	1,357.68	
26.88	1,344.24	1,371.12	
	<b>0.00</b> 13.44	0.00         1,344.24           13.44         1,344.24	

TOTAL TAXES DUE

\$1,344.24

Apply For Third Party Notification By: 11/01/2017

## CHECK BOX [ ] AND RETURN ENTIRE BILL FOR RECEIPT

Bill No. 000719 2017 TOWN & COUNTY TAXES 046000 36.003-2-7.1 RECEIVER'S STUB Mansfield Town of: Pay By: 01/31/2017 **Bank Code** 0.00 1.344.24 1,344.24 School: Catt-LV Central 02/28/2017 13.44 1,344.24 1,357.68 Property Address: 8339 Otto-Maples Rd TOTAL TAXES DUE 1,344.24 1,371.12 03/31/2017 26.88 \$1,344.24

Potts William J Jerge-Potts Cheryl 108 Prospect Ave Hamburg, NY 14075



\* For Fiscal Year 01/01/2017 to 12/31/2017

\* Warrant Date 01/01/2017

Bill No. Sequence No.

000720 651

Page No.

1 of 2

### MAKE CHECKS PAYABLE TO:

Betty Jane Horning, Collector Town of Mansfield 7691 Toad Hollow Rd Little Valley, NY 14755 716-938-9360 716-257-9288

#### TO PAY IN PERSON

Monday 9:30AM-3:30PM Thursday 5PM-8PM Saturday 9AM-1PM At Mansfield Town Hall 7691 Toad Hollow Rd

Powers John Powers Rita 214 Monticello Dr Chagrin Falls, OH 44022

## SWIS S/B/L ADDRESS & LEGAL DESCRIPTION & CK DIGIT

46.001-1-22.3 046000

Address: 7229 Ellicottville-Maples Rd

Town of: Mansfield Ellicottville Cent School:

NYS Tax & Finance School District Code:

Roll Sect. 1 240 - Rural res

Parcel Acreage: 151.20 1090

Account No.

**Bank Code** 

CNTY 21,300,484 **Estimated State Aid:** 

631.000

TOWN 143,891

The Total Assessed Value of this property is:

PROPERTY TAXPAYER'S BILL OF RIGHTS

The Uniform Percentage of Value used to establish assessments in your municipality was: 100.00 The assessor estimates the Full Market Value of this property as of July 1, 2015 was: 631.000

If you feel your assessment is too high, you have the right to seek a reduction in the future. For further information, please talk to your assessor or go to www.cattco.org/real\_property. Please note that the period for filing complaints on the above assessment has passed.

Value Tax Purpose Full Value Estimate Value Exemption Exemption Tax Purpose Full Value Estimate Ag Dist 12,516 CO/TOWN/SCH 12,516

PROPERTY TAXES <u>Taxing Purpose</u>	Total Tax Levy	% Change From <u>Prior Year</u>	<b>Taxable Assessed Value or Units</b>	Rates per \$1000 or per Unit	Tax Amount
County Tax - 2017	54,596,538	2.2	618,484.00	12.855235	7,950.76
Town Tax - 2017	609,801	10.4	618,484.00	5.099040	3,153.67
School Relevy					5,710.91
Fire TOTAL	55,000	1.0	631,000.00	1.249200	788.25
TC 65 1.41' '					

If 65 or over, and this is your primary residence, you may be eligible for a Sr. Citizen exemption. You must apply by 3/1. For more information, call your assessor at 716/307-3959 Taxes from one or more prior levies remain due and owing. For payment information contact the County Treasurers

Office at 716/701-3296 or 716/938-2290.

CONTINUED FAILURE TO PAY ALL OF THE TAXES LEVIED AGAINST THE

PROPERTY WILL RESULT IN THE LOSS OF YOUR PROPERTY.

Property description(s): 13/21 04 07

PENALTY SCHEDULE Penalty/Interest Amount

Due By:

Town of:

Apply For Third Party Notification By: 11/01/2017

**Total Due** 

#### CHECK BOX [ ] AND RETURN ENTIRE BILL FOR RECEIPT

2017 TOWN & COUNTY TAXES RECEIVER'S STUB

School: Ellicottville Cent

Property Address: 7229 Ellicottville-Maples Rd

Mansfield

Powers John Powers Rita 214 Monticello Dr Chagrin Falls, OH 44022 Pay By:

Bill No. 000720 046000 46.001-1-22.3

**Bank Code** 

TOTAL TAXES DUE \$17,603.59

\*\* Prior Taxes Due \*\*



\* For Fiscal Year 01/01/2017 to 12/31/2017

\* Warrant Date 01/01/2017

Bill No. Sequence No.

000720

652

Page No. 2 of 2

#### MAKE CHECKS PAYABLE TO:

Betty Jane Horning, Collector Town of Mansfield 7691 Toad Hollow Rd Little Valley, NY 14755 716-938-9360 716-257-9288

#### TO PAY IN PERSON

Monday 9:30AM-3:30PM Thursday 5PM-8PM Saturday 9AM-1PM At Mansfield Town Hall 7691 Toad Hollow Rd

Powers John Powers Rita 214 Monticello Dr Chagrin Falls, OH 44022

## SWIS S/B/L ADDRESS & LEGAL DESCRIPTION & CK DIGIT

46.001-1-22.3 046000

Address: 7229 Ellicottville-Maples Rd

Town of: Mansfield Ellicottville Cent School:

NYS Tax & Finance School District Code:

Roll Sect. 1 240 - Rural res

Parcel Acreage: 151.20 Account No. 1090

**Bank Code** 

CNTY 21,300,484 **Estimated State Aid:** 631.000

TOWN 143,891

PROPERTY TAXPAYER'S BILL OF RIGHTS The Total Assessed Value of this property is:

The Uniform Percentage of Value used to establish assessments in your municipality was: 100.00 The assessor estimates the Full Market Value of this property as of July 1, 2015 was: 631.000

If you feel your assessment is too high, you have the right to seek a reduction in the future. For further information, please talk to your assessor or go to www.cattco.org/real\_property. Please note that the period for filing complaints

% Change From

on the above assessment has passed.

Value Tax Purpose Full Value Estimate Value Exemption Exemption Tax Purpose Full Value Estimate

PROPERTY TAXES

Rates per \$1000 **Taxing Purpose Total Tax Levy Prior Year** or per Unit Tax Amount

MAY BE SUBJECT TO PAYMENT UNDER AG DIST LAW UNTIL 2020

Property description(s): 13/21 04 07

PENALTY SCHEDULE	Penalty/Interest	<u>Amount</u>	Total Due
Due By: 01/31/2017	0.00	17,603.59	17,603.59
02/28/2017	176.04	17,603.59	17,779.63
03/31/2017	352.07	17,603.59	17,955.66

TOTAL TAXES DUE

**Taxable Assessed Value or Units** 

\$17,603.59

Apply For Third Party Notification By: 11/01/2017

#### CHECK BOX [ ] AND RETURN ENTIRE BILL FOR RECEIPT

2017 TOWN & COUNTY TAXES RECEIVER'S STUB Mansfield Town of:

> Ellicottville Cent 7229 Ellicottville-Maples Rd

Pay By: 01/31/2017 02/28/2017 03/31/2017

0.00 17,603.59 176.04 17,603.59 352.07 17,603.59 17,603.59 17,779.63 17,955.66

Bill No. 000720 046000 46.001-1-22.3

**Bank Code** 

TOTAL TAXES DUE \$17,603.59

\*\* Prior Taxes Due \*\*

Powers John Powers Rita 214 Monticello Dr Chagrin Falls, OH 44022

School:

Property Address:



\* For Fiscal Year 01/01/2017 to 12/31/2017

\* Warrant Date 01/01/2017

Bill No. Sequence No.

000721 653

Page No.

1 of 1

#### MAKE CHECKS PAYABLE TO:

Betty Jane Horning, Collector Town of Mansfield 7691 Toad Hollow Rd Little Valley, NY 14755 716-938-9360 716-257-9288

#### TO PAY IN PERSON

Monday 9:30AM-3:30PM Thursday 5PM-8PM Saturday 9AM-1PM At Mansfield Town Hall 7691 Toad Hollow Rd

Probst Hubert B Probst Jane M PO Box 1953

Ellicottville, NY 14731

## SWIS S/B/L ADDRESS & LEGAL DESCRIPTION & CK DIGIT

55.001-1-10.22 046000 Address: 7362 Windsor Rd Town of: Mansfield Ellicottville Cent

NYS Tax & Finance School District Code:

230,000

100.00

230,000

210 - 1 Family Res Roll Sect. 1 Parcel Acreage: 5.60

Account No.

**Bank Code** 

School:

**Estimated State Aid:** 

CNTY 21,300,484

TOWN 143,891

PROPERTY TAXPAYER'S BILL OF RIGHTS The Total Assessed Value of this property is:

The Uniform Percentage of Value used to establish assessments in your municipality was:

The assessor estimates the Full Market Value of this property as of July 1, 2015 was:

If you feel your assessment is too high, you have the right to seek a reduction in the future. For further information, please talk to your assessor or go to www.cattco.org/real\_property. Please note that the period for filing complaints on the above assessment has passed.

For more information, call your assessor at 716/307-3959

Value Tax Purpose Full Value Estimate Value Exemption Exemption Tax Purpose Full Value Estimate

PROPERTY TAXES			% Change From	Taxable Assessed Value or Units	Rates per \$1000	
Taxing Purpose		Total Tax Levy	Prior Year	Tunus Tabbesseu Vuide 62 Cinus	or per Unit	Tax Amount
County Tax - 2017		54,596,538	2.2	230,000.00	12.855235	2,956.70
Town Tax - 2017		609,801	10.4	230,000.00	5.099040	1,172.78
L.v. Fire Protection	TOTAL	21,500	0.0	230,000.00	.696210	160.13
If 65 or over, and this is your primary residence, you may be						
eligible for a Sr. Citizen exemption. You must apply by 3/1.						

Property description(s): 10 04 07

PENALTY SCHEDULE	Penalty/Interest	<b>Amount</b>	<b>Total Due</b>	
Due By: 01/31/2017	0.00	4,289.61	4,289.61	
02/28/2017	42.90	4,289.61	4,332.51	
03/31/2017	85.79	4,289.61	4,375.40	

TOTAL TAXES DUE

\$4,289.61

Apply For Third Party Notification By: 11/01/2017

#### CHECK BOX [ ] AND RETURN ENTIRE BILL FOR RECEIPT

Bill No. 000721 2017 TOWN & COUNTY TAXES 046000 55.001-1-10.22 RECEIVER'S STUB Mansfield Town of: Pay By: 01/31/2017 **Bank Code** 0.00 4,289,61 4.289.61 School: Ellicottville Cent 02/28/2017 42.90 4,289.61 4,332.51 Property Address: TOTAL TAXES DUE 7362 Windsor Rd 03/31/2017 85.79 4,289.61 4,375.40 \$4,289.61

Probst Hubert B Probst Jane M PO Box 1953 Ellicottville, NY 14731



\* For Fiscal Year 01/01/2017 to 12/31/2017

Bill No. Sequence No.

000722 654 1 of 1

Page No.

MAKE CHECKS PAYABLE TO:

\* Warrant Date 01/01/2017

Betty Jane Horning, Collector Town of Mansfield 7691 Toad Hollow Rd Little Valley, NY 14755 716-938-9360 716-257-9288

#### TO PAY IN PERSON

Monday 9:30AM-3:30PM Thursday 5PM-8PM Saturday 9AM-1PM At Mansfield Town Hall 7691 Toad Hollow Rd

Przybyla Phillip D 5949 Lake Ave

Orchard Park, NY 14127

# SWIS S/B/L ADDRESS & LEGAL DESCRIPTION & CK DIGIT

45.002-1-31 046000

Address: 7205 California Hill Rd

Town of: Mansfield Ellicottville Cent **School:** 

NYS Tax & Finance School District Code:

260 - Seasonal res Roll Sect. 1

Parcel Acreage: 3.70 Account No.

**Bank Code** 

CNTY 21,300,484 **Estimated State Aid:** 35,000

100.00

35,000

TOWN 143,891

PROPERTY TAXPAYER'S BILL OF RIGHTS

The Total Assessed Value of this property is:

The Uniform Percentage of Value used to establish assessments in your municipality was:

The assessor estimates the Full Market Value of this property as of July 1, 2015 was:

If you feel your assessment is too high, you have the right to seek a reduction in the future. For further information, please talk to your assessor or go to www.cattco.org/real\_property. Please note that the period for filing complaints

on the above assessment has passed.

For more information, call your assessor at 716/307-3959

Value Tax Purpose Full Value Estimate Value Exemption Exemption Tax Purpose Full Value Estimate

PROPERTY TAXES Taxing Purpose	Total Tax Levy	% Change From <u>Prior Year</u>	<b>Taxable Assessed Value or Units</b>	Rates per \$1000 or per Unit	Tax Amount	
County Tax - 2017	54,596,538	2.2	35.000.00	12.855235	449.93	
County Tax = 2017	34,390,336	2.2	33,000.00	12.655255	449.93	
Town Tax - 2017	609,801	10.4	35,000.00	5.099040	178.47	
School Relevy					323.17	
Fire TOTAL	55,000	1.0	35,000.00	1.249200	43.72	
If 65 or over, and this is your primary residence, you may be						
eligible for a Sr. Citizen exemption. You must apply by 3/1.						

Property description(s): 37 04 07

PENALTY SCHEDULE		Penaity/Interest	<u>Amount</u>	Total Due
Due By:	01/31/2017	0.00	995.29	995.29
	02/28/2017	9.95	995.29	1,005.24
	03/31/2017	19.91	995.29	1,015.20

TOTAL TAXES DUE

\$995.29

Apply For Third Party Notification By: 11/01/2017

## CHECK BOX [ ] AND RETURN ENTIRE BILL FOR RECEIPT

Bill No. 000722 2017 TOWN & COUNTY TAXES 046000 RECEIVER'S STUB 45.002-1-31 Mansfield Town of: Pay By: 01/31/2017 **Bank Code** 0.00 995.29 995.29 School: Ellicottville Cent 02/28/2017 9.95 995.29 1,005.24 Property Address: 7205 California Hill Rd TOTAL TAXES DUE 03/31/2017 19.91 995.29 1,015.20 \$995.29

Przybyla Phillip D 5949 Lake Ave Orchard Park, NY 14127



\* For Fiscal Year 01/01/2017 to 12/31/2017

\* Warrant Date 01/01/2017

Bill No. Sequence No.

000723 655

Page No.

1 of 1

# MAKE CHECKS PAYABLE TO:

Betty Jane Horning, Collector Town of Mansfield 7691 Toad Hollow Rd Little Valley, NY 14755 716-938-9360 716-257-9288

#### TO PAY IN PERSON

Monday 9:30AM-3:30PM Thursday 5PM-8PM Saturday 9AM-1PM At Mansfield Town Hall 7691 Toad Hollow Rd

Pulvino Richard C Pulvino Deborah A 232 S Cayuga Rd Williamsville, NY 14221

## SWIS S/B/L ADDRESS & LEGAL DESCRIPTION & CK DIGIT

46.003-1-26 046000

Address: 6452 Hencoop Hollow Rd

Town of: Mansfield Ellicottville Cent School:

NYS Tax & Finance School District Code:

215,000

100.00

215,000

210 - 1 Family Res Roll Sect. 1

1.06

Parcel Acreage: Account No.

**Bank Code** 

CNTY 21,300,484 **Estimated State Aid:** 

TOWN 143,891

PROPERTY TAXPAYER'S BILL OF RIGHTS

The Total Assessed Value of this property is:

For more information, call your assessor at 716/307-3959

The Uniform Percentage of Value used to establish assessments in your municipality was:

The assessor estimates the Full Market Value of this property as of July 1, 2015 was:

If you feel your assessment is too high, you have the right to seek a reduction in the future. For further information, please talk to your assessor or go to www.cattco.org/real\_property. Please note that the period for filing complaints on the above assessment has passed.

Value Tax Purpose Full Value Estimate Value Exemption Exemption Tax Purpose Full Value Estimate

PROPERTY TAXES <u>Taxing Purpose</u>	Total Tax Levy	% Change From <u>Prior Year</u>	Taxable Assessed Value or Units	Rates per \$1000 or per Unit	Tax Amount	
County Tax - 2017	54,596,538	2.2	215,000.00	12.855235	2,763.88	
Town Tax - 2017	609,801	10.4	215,000.00	5.099040	1,096.29	
Evil Fire Protection TOTAL	24,291	0.0	215,000.00	.525293	112.94	
If 65 or over, and this is your primary residence, you may be						
eligible for a Sr. Citizen exemption. You must apply by 3/1.						

Property description(s): 03 04 07

PENALTY SCHEDULE	Penaity/Interest	<u>Amount</u>	Total Due
Due By: 01/31/2017	0.00	3,973.11	3,973.11
02/28/2017	39.73	3,973.11	4,012.84
03/31/2017	79.46	3,973.11	4,052.57

TOTAL TAXES DUE

\$3,973.11

Apply For Third Party Notification By: 11/01/2017

### CHECK BOX [ ] AND RETURN ENTIRE BILL FOR RECEIPT

Bill No. 000723 2017 TOWN & COUNTY TAXES 046000 RECEIVER'S STUB 46.003-1-26 Mansfield Town of: Pay By: 01/31/2017 **Bank Code** 0.00 3.973.11 3.973.11 School: Ellicottville Cent 02/28/2017 39.73 3,973.11 4,012.84 Property Address: TOTAL TAXES DUE 6452 Hencoop Hollow Rd 03/31/2017 79.46 3,973.11 4,052.57 \$3,973.11

Pulvino Richard C Pulvino Deborah A 232 S Cayuga Rd Williamsville, NY 14221



\* For Fiscal Year 01/01/2017 to 12/31/2017

\* Warrant Date 01/01/2017

Bill No. Sequence No.

000724 656

Page No.

1 of 1

#### MAKE CHECKS PAYABLE TO:

Betty Jane Horning, Collector Town of Mansfield 7691 Toad Hollow Rd Little Valley, NY 14755 716-938-9360 716-257-9288

#### TO PAY IN PERSON

Monday 9:30AM-3:30PM Thursday 5PM-8PM Saturday 9AM-1PM At Mansfield Town Hall 7691 Toad Hollow Rd

Puszcz James Puszcz Margaret 7674 Hinman Hollow Rd Little Valley, NY 14755

## SWIS S/B/L ADDRESS & LEGAL DESCRIPTION & CK DIGIT

37.003-1-62 046000

Address: 7674 Hinman Hollow Rd

Town of: Mansfield Ellicottville Cent School:

NYS Tax & Finance School District Code:

210 - 1 Family Res Roll Sect. 1

1.83

Parcel Acreage:

Account No.

**Bank Code** 

CNTY 21,300,484 **Estimated State Aid:** 

86,000

100.00

86,000

TOWN 143,891

PROPERTY TAXPAYER'S BILL OF RIGHTS

The Total Assessed Value of this property is:

For more information, call your assessor at 716/307-3959

The Uniform Percentage of Value used to establish assessments in your municipality was: The assessor estimates the Full Market Value of this property as of July 1, 2015 was:

If you feel your assessment is too high, you have the right to seek a reduction in the future. For further information, please talk to your assessor or go to www.cattco.org/real\_property. Please note that the period for filing complaints on the above assessment has passed.

Value Tax Purpose Full Value Estimate Value Exemption Exemption Tax Purpose Full Value Estimate

PROPERTY TAX Taxing Purpose		Total Tax Levy	% Change From <u>Prior Year</u>	<b>Taxable Assessed Value or Units</b>	Rates per \$1000 or per Unit	Tax Amount	
County Tax - 2017	7	54,596,538	2.2	86,000.00	12.855235	1,105.55	
Town Tax - 2017		609,801	10.4	86,000.00	5.099040	438.52	
Fire	TOTAL	55,000	1.0	86,000.00	1.249200	107.43	
If 65 or over, and this is your primary residence, you may be							
eligible for a Sr. Citizen exemption. You must apply by 3/1.							

Property description(s): 23 04 07

PENALTY SCHEDULE		Penaity/Interest	<u>Amount</u>	Total Due
Due By:	01/31/2017	0.00	1,651.50	1,651.50
	02/28/2017	16.52	1,651.50	1,668.02
	03/31/2017	33.03	1,651.50	1,684.53

TOTAL TAXES DUE

\$1,651.50

Apply For Third Party Notification By: 11/01/2017

## CHECK BOX [ ] AND RETURN ENTIRE BILL FOR RECEIPT

Bill No. 000724 2017 TOWN & COUNTY TAXES 046000 RECEIVER'S STUB 37.003-1-62 Mansfield Town of: Pay By: 01/31/2017 **Bank Code** 0.00 1.651.50 1.651.50 School: Ellicottville Cent 02/28/2017 16.52 1,651.50 1,668.02 Property Address: 7674 Hinman Hollow Rd TOTAL TAXES DUE 03/31/2017 1,651.50 1,684.53 33.03 \$1,651.50

Puszcz James Puszcz Margaret 7674 Hinman Hollow Rd Little Valley, NY 14755



\* For Fiscal Year 01/01/2017 to 12/31/2017

\* Warrant Date 01/01/2017

Bill No. Sequence No.

000725 657

Page No.

657 1 of 1

#### **MAKE CHECKS PAYABLE TO:**

Betty Jane Horning, Collector Town of Mansfield 7691 Toad Hollow Rd Little Valley, NY 14755 716-938-9360 716-257-9288

#### TO PAY IN PERSON

Monday 9:30AM-3:30PM Thursday 5PM-8PM Saturday 9AM-1PM At Mansfield Town Hall 7691 Toad Hollow Rd

Puszcz James B Puszcz Margaret E 7626 Kent Rd Little Valley, NY 14755

## SWIS S/B/L ADDRESS & LEGAL DESCRIPTION & CK DIGIT

046000 37.003-1-37.1Address: 7626 Kent RdTown of: MansfieldSchool: Ellicottville Cent

NYS Tax & Finance School District Code:

135,000

100.00

135,000

112 - Dairy farm Roll Sect. 1

Parcel Acreage: 60.15 Account No. 0134

Bank Code

**Estimated State Aid:** 

CNTY 21,300,484

TOWN 143,891

PROPERTY TAXPAYER'S BILL OF RIGHTS

The Total Assessed Value of this property is:

The **Uniform Percentage of Value** used to establish assessments in your municipality was: The assessor estimates the **Full Market Value** of this property **as of July 1, 2015 was:** 

If you feel your assessment is too high, you have the right to seek a reduction in the future. For further information, please talk to your assessor or go to www.cattco.org/real\_property. Please note that the period for filing complaints on the above assessment has passed.

 Exemption
 Value
 Tax Purpose
 Full Value Estimate
 Exemption
 Value
 Tax Purpose
 Full Value Estimate

 Silo T/c/s
 5,492 CO/TOWN/SCH
 5,492
 Ag Dist
 CO/TOWN/SCH

PROPERTY TAXE Taxing Purpose	<u> </u>	Total Tax Levy	% Change From <u>Prior Year</u>	Taxable Assessed Value or Units	Rates per \$1000 or per Unit	Tax Amount
County Tax - 2017		54,596,538	2.2	129,508.00	12.855235	1,664.86
Town Tax - 2017		609,801	10.4	129,508.00	5.099040	660.37
Fire	TOTAL	55,000	1.0	135,000.00	1.249200	168.64
If 65 or over, and thi	s is your prima	ry residence, you may be				
eligible for a Sr. Citizen exemption. You must apply by 3/1.						

MAY BE SUBJECT TO PAYMENT UNDER AG DIST LAW UNTIL 2020

For more information, call your assessor at 716/307-3959

Property description(s): 15 04 07

PENALTY SCHEDULE	Penalty/Interest	<b>Amount</b>	Total Due	
Due By: 01/31/2017	0.00	2,493.87	2,493.87	
02/28/2017	24.94	2,493.87	2,518.81	
03/31/2017	49.88	2,493,87	2.543.75	

TOTAL TAXES DUE

\$2,493.87

Apply For Third Party Notification By: 11/01/2017

Taxes paid by \_\_\_\_\_CA CH

#### CHECK BOX [ ] AND RETURN ENTIRE BILL FOR RECEIPT

Bill No. 000725 2017 TOWN & COUNTY TAXES 046000 37.003-1-37.1 RECEIVER'S STUB Mansfield Town of: Pay By: 01/31/2017 **Bank Code** 0.00 2,493.87 2,493.87 School: Ellicottville Cent 02/28/2017 24.94 2,493.87 2,518.81 Property Address: 7626 Kent Rd TOTAL TAXES DUE 03/31/2017 49.88 2,493.87 2,543.75 \$2,493.87

Puszcz James B Puszcz Margaret E 7626 Kent Rd Little Valley, NY 14755



\* For Fiscal Year 01/01/2017 to 12/31/2017

\* Warrant Date 01/01/2017

Bill No. Sequence No.

000726 658 1 of 1

Page No.

#### **MAKE CHECKS PAYABLE TO:**

Betty Jane Horning, Collector Town of Mansfield 7691 Toad Hollow Rd Little Valley, NY 14755 716-938-9360 716-257-9288

#### TO PAY IN PERSON

Monday 9:30AM-3:30PM Thursday 5PM-8PM Saturday 9AM-1PM At Mansfield Town Hall 7691 Toad Hollow Rd

R & D Contracting, Inc. 6633 Main St Williamsville, NY 14221

## SWIS S/B/L ADDRESS & LEGAL DESCRIPTION & CK DIGIT

046000 55.001-2-29.7Address: Bibbs RdTown of: MansfieldSchool: Ellicottville Cent

NYS Tax & Finance School District Code:

311 - Res vac land **Roll Sect.** 1 **Parcel Dimensions:** 120.00 X 106.00

Account No. 0610

**Bank Code** 

**Estimated State Aid:** CNTY 21,300,484

5,900

TOWN 143,891

PROPERTY TAXPAYER'S BILL OF RIGHTS

The Total Assessed Value of this property is:

For more information, call your assessor at 716/307-3959

The **Uniform Percentage of Value** used to establish assessments in your municipality was: 100.00

The assessor estimates the **Full Market Value** of this property **as of July 1, 2015 was:** 5,900

If you feel your assessment is too high, you have the right to seek a reduction in the future. For further information, please talk to your assessor or go to www.cattco.org/real\_property. Please note that the period for filing complaints on the above assessment has passed.

<u>Exemption</u> <u>Value</u> <u>Tax Purpose</u> <u>Full Value Estimate</u> <u>Exemption</u> <u>Value</u> <u>Tax Purpose</u> <u>Full Value Estimate</u>

PROPERTY TAXES <u>Taxing Purpose</u>	Total Tax Levy	% Change From <u>Prior Year</u>	Taxable Assessed Value or Units	Rates per \$1000 or per Unit	Tax Amount	
County Tax - 2017	54,596,538	2.2	5,900.00	12.855235	75.85	
Town Tax - 2017	609,801	10.4	5,900.00	5.099040	30.08	
Evil Fire Protection TOTAL	24,291	0.0	5,900.00	.525293	3.10	
If 65 or over, and this is your primar	ry residence, you may be					
eligible for a Sr. Citizen exemption. You must apply by 3/1.						

Property description(s): 02 04 07

Penalty/Interest	<u>Amount</u>	Total Due
0.00	109.03	109.03
1.09	109.03	110.12
2.18	109.03	111.21
	<b>0.00</b> 1.09	0.00         109.03           1.09         109.03

TOTAL TAXES DUE

\$109.03

Apply For Third Party Notification By: 11/01/2017

Taxes paid by \_\_\_\_\_CA CH

#### CHECK BOX [ ] AND RETURN ENTIRE BILL FOR RECEIPT

Bill No. 2017 TOWN & COUNTY TAXES 000726 046000 55.001-2-29.7 RECEIVER'S STUB Mansfield Town of: 109.03 Bank Code Pay By: 01/31/2017 0.00 109.03 School: Ellicottville Cent 02/28/2017 1.09 109.03 110.12 Property Address: Bibbs Rd TOTAL TAXES DUE 03/31/2017 109.03 111.21 2.18 \$109.03

R & D Contracting, Inc. 6633 Main St

Williamsville, NY 14221



\* For Fiscal Year 01/01/2017 to 12/31/2017

\* Warrant Date 01/01/2017

Bill No. Sequence No.

000727 659

Page No.

1 of 1

### MAKE CHECKS PAYABLE TO:

Betty Jane Horning, Collector Town of Mansfield 7691 Toad Hollow Rd Little Valley, NY 14755 716-938-9360 716-257-9288

#### TO PAY IN PERSON

Monday 9:30AM-3:30PM Thursday 5PM-8PM Saturday 9AM-1PM At Mansfield Town Hall 7691 Toad Hollow Rd

R & D Contracting, Inc. 6633 Main St Williamsville, NY 14221

## SWIS S/B/L ADDRESS & LEGAL DESCRIPTION & CK DIGIT

55.001-2-29.24 046000

Address: Bibbs Rd Town of: Mansfield Ellicottville Cent School:

NYS Tax & Finance School District Code:

40,000

311 - Res vac land Roll Sect. 1

**Parcel Dimensions:** 225.00 X 116.00

Account No.

**Bank Code** 

**Estimated State Aid:** 

CNTY 21,300,484

TOWN 143,891

PROPERTY TAXPAYER'S BILL OF RIGHTS

The Total Assessed Value of this property is:

The Uniform Percentage of Value used to establish assessments in your municipality was: 100.00 The assessor estimates the Full Market Value of this property as of July 1, 2015 was: 40,000

If you feel your assessment is too high, you have the right to seek a reduction in the future. For further information, please talk to your assessor or go to www.cattco.org/real\_property. Please note that the period for filing complaints on the above assessment has passed.

Value Tax Purpose Full Value Estimate Value Exemption Exemption Tax Purpose Full Value Estimate

PROPERTY TAXES		% Change From	Taxable Assessed Value or Units	Rates per \$1000	
Taxing Purpose	Total Tax Levy	Prior Year		or per Unit	Tax Amount
County Tax - 2017	54,596,538	2.2	40,000.00	12.855235	514.21
Town Tax - 2017	609,801	10.4	40,000.00	5.099040	203.96
Evil Fire Protection TOTAL	24,291	0.0	40,000.00	.525293	21.01
If 65 or over, and this is your primary residence, you may be					
eligible for a Sr. Citizen exemption. You must apply by 3/1.					
For more information, call your as	sessor at 716/307-3959				

PENALTY SCHEDULE	Penalty/Interest	<b>Amount</b>	<b>Total Due</b>	TO
Due By: 01/31/2017	0.00	739.18	739.18	TOT
02/28/2017	7.39	739.18	746.57	
03/31/2017	14.78	739.18	753.96	

TAL TAXES DUE

\$739.18

Apply For Third Party Notification By: 11/01/2017

#### CHECK BOX [ ] AND RETURN ENTIRE BILL FOR RECEIPT

Bill No. 000727 2017 TOWN & COUNTY TAXES 046000 55.001-2-29.24 RECEIVER'S STUB Mansfield Town of: Pay By: 01/31/2017 **Bank Code** 0.00 739.18 739.18 School: Ellicottville Cent 02/28/2017 7.39 739.18 746.57 Property Address: Bibbs Rd TOTAL TAXES DUE 03/31/2017 14.78 739.18 753.96 \$739.18

R & D Contracting, Inc. 6633 Main St

Williamsville, NY 14221



\* For Fiscal Year 01/01/2017 to 12/31/2017

\* Warrant Date 01/01/2017

Bill No. Sequence No.

000728 660 1 of 1

Page No.

# MAKE CHECKS PAYABLE TO:

Betty Jane Horning, Collector Town of Mansfield 7691 Toad Hollow Rd Little Valley, NY 14755 716-938-9360 716-257-9288

#### TO PAY IN PERSON

Monday 9:30AM-3:30PM Thursday 5PM-8PM Saturday 9AM-1PM At Mansfield Town Hall 7691 Toad Hollow Rd

# SWIS S/B/L ADDRESS & LEGAL DESCRIPTION & CK DIGIT

45.001-2-23 046000

Address: 7139 Jersey Hollow Rd

Town of: Mansfield Catt-LV Central School:

NYS Tax & Finance School District Code:

240 - Rural res Roll Sect. 1

50.96

Parcel Acreage: Account No. 0360

**Estimated State Aid:** 

**Bank Code** 

CNTY 21,300,484

TOWN 143,891

## PROPERTY TAXPAYER'S BILL OF RIGHTS

Raber Levi D

Raber Annie A 7139 Jersey Hollow Rd

Little Valley, NY 14755

The Total Assessed Value of this property is:

105,000

The Uniform Percentage of Value used to establish assessments in your municipality was: 100.00 The assessor estimates the Full Market Value of this property as of July 1, 2015 was: 105,000

If you feel your assessment is too high, you have the right to seek a reduction in the future. For further information, please talk to your assessor or go to www.cattco.org/real\_property. Please note that the period for filing complaints on the above assessment has passed.

Value Tax Purpose Full Value Estimate Value Exemption Exemption Tax Purpose Full Value Estimate Ag Dist 6,851 CO/TOWN/SCH 6,851

PROPERTY TAXES		% Change From	Taxable Assessed Value or Units	Rates per \$1000		
Taxing Purpose	Total Tax Levy	Prior Year		or per Unit	Tax Amount	
County Tax - 2017	54,596,538	2.2	98,149.00	12.855235	1,261.73	
Town Tax - 2017	609,801	10.4	98,149.00	5.099040	500.47	
L.v. Fire Protection TOTAL	21,500	0.0	105,000.00	.696210	73.10	
If 65 or over, and this is your primary residence, you may be						
eligible for a Sr. Citizen exemption. You must apply by 3/1.						

MAY BE SUBJECT TO PAYMENT UNDER AG DIST LAW UNTIL 2020

For more information, call your assessor at 716/307-3959

Property description(s): 61 04 07

PENALTY SCHEDULE	renaity/interest	Amount	Total Due
Due By: 01/31/2017	0.00	1,835.30	1,835.30
02/28/2017	18.35	1,835.30	1,853.65
03/31/2017	36.71	1,835.30	1,872.01

TOTAL TAXES DUE

\$1,835.30

000728

45.001-2-23

Apply For Third Party Notification By: 11/01/2017

#### CHECK BOX [ ] AND RETURN ENTIRE BILL FOR RECEIPT

2017 TOWN & COUNTY TAXES RECEIVER'S STUB Mansfield Town of: Pay By: 01/31/2017 0.00 School: Catt-LV Central Property Address: 7139 Jersey Hollow Rd

1.835.30 1.835.30 02/28/2017 18.35 1,835.30 1,853.65 03/31/2017 1,835.30 1,872.01 36.71

TOTAL TAXES DUE \$1,835.30

Bill No.

046000

**Bank Code** 

Raber Levi D Raber Annie A 7139 Jersey Hollow Rd

Little Valley, NY 14755



\* For Fiscal Year 01/01/2017 to 12/31/2017

\* Warrant Date 01/01/2017

Bill No. Sequence No.

000729 661

Page No.

1 of 1

# MAKE CHECKS PAYABLE TO:

Betty Jane Horning, Collector Town of Mansfield 7691 Toad Hollow Rd Little Valley, NY 14755 716-938-9360 716-257-9288

#### TO PAY IN PERSON

Monday 9:30AM-3:30PM Thursday 5PM-8PM Saturday 9AM-1PM At Mansfield Town Hall 7691 Toad Hollow Rd

Rall Edwin E Jr Wozniak John 140 Lowell Ln

West Seneca, NY 14224

## SWIS S/B/L ADDRESS & LEGAL DESCRIPTION & CK DIGIT

45.018-1-3 046000

Address: Toad Hollow Rd (Off)

Town of: Mansfield Catt-LV Central School:

NYS Tax & Finance School District Code:

4,500

4,500

100.00

314 - Rural vac<10 Roll Sect. 1

3.00

Parcel Acreage: Account No.

**Bank Code** 

**Estimated State Aid:** 

CNTY 21,300,484

TOWN 143,891

PROPERTY TAXPAYER'S BILL OF RIGHTS

The Total Assessed Value of this property is:

The Uniform Percentage of Value used to establish assessments in your municipality was:

The assessor estimates the Full Market Value of this property as of July 1, 2015 was:

If you feel your assessment is too high, you have the right to seek a reduction in the future. For further information, please talk to your assessor or go to www.cattco.org/real\_property. Please note that the period for filing complaints

on the above assessment has passed.

For more information, call your assessor at 716/307-3959

Value Tax Purpose Full Value Estimate Value Exemption Exemption Tax Purpose Full Value Estimate

PROPERTY TAXES	<u>.</u>		% Change From	Taxable Assessed Value or Units	Rates per \$1000	
Taxing Purpose		Total Tax Levy	Prior Year	Tunus Tabbesseu Vuide 62 Cinus	or per Unit	Tax Amount
County Tax - 2017		54,596,538	2.2	4,500.00	12.855235	57.85
Town Tax - 2017		609,801	10.4	4,500.00	5.099040	22.95
L.v. Fire Protection	TOTAL	21,500	0.0	4,500.00	.696210	3.13
If 65 or over, and this is your primary residence, you may be						
eligible for a Sr. Citize	en exemption.	You must apply by 3/1.				

Property description(s): 60 04 07 Indian Village Sub Div

PENALTY SCHEDULE	Penaity/Interest	Amount	Total Due
Due By: 01/31/2017	0.00	83.93	83.93
02/28/2017	0.84	83.93	84.77
03/31/2017	1.68	83.93	85.61

TOTAL TAXES DUE

\$83.93

Apply For Third Party Notification By: 11/01/2017

#### CHECK BOX [ ] AND RETURN ENTIRE BILL FOR RECEIPT

Bill No. 000729 2017 TOWN & COUNTY TAXES 046000 RECEIVER'S STUB 45.018-1-3 Mansfield Town of: Pay By: 01/31/2017 **Bank Code** 0.00 83.93 83.93 School: Catt-LV Central 02/28/2017 0.84 83.93 84.77 Property Address: Toad Hollow Rd (Off) TOTAL TAXES DUE 03/31/2017 1.68 83.93 85.61 \$83.93

Rall Edwin E Jr Wozniak John 140 Lowell Ln West Seneca, NY 14224



\* For Fiscal Year 01/01/2017 to 12/31/2017

\* Warrant Date 01/01/2017

Bill No. Sequence No.

000730 662 1 of 1

Page No.

### MAKE CHECKS PAYABLE TO:

Betty Jane Horning, Collector Town of Mansfield 7691 Toad Hollow Rd Little Valley, NY 14755 716-938-9360 716-257-9288

#### TO PAY IN PERSON

Monday 9:30AM-3:30PM Thursday 5PM-8PM Saturday 9AM-1PM At Mansfield Town Hall 7691 Toad Hollow Rd

Rall Edwin E Jr Wozniak John 140 Lowell Ln

West Seneca, NY 14224

## SWIS S/B/L ADDRESS & LEGAL DESCRIPTION & CK DIGIT

45.018-1-4 046000

Address: Toad Hollow Rd (Off)

Town of: Mansfield Catt-LV Central School:

NYS Tax & Finance School District Code:

314 - Rural vac<10 Roll Sect. 1

Parcel Acreage: 6.02

Account No.

**Bank Code** 

CNTY 21,300,484 **Estimated State Aid:** 

7,200

7,200

100.00

TOWN 143,891

PROPERTY TAXPAYER'S BILL OF RIGHTS

The Total Assessed Value of this property is:

The Uniform Percentage of Value used to establish assessments in your municipality was:

The assessor estimates the Full Market Value of this property as of July 1, 2015 was:

If you feel your assessment is too high, you have the right to seek a reduction in the future. For further information, please talk to your assessor or go to www.cattco.org/real\_property. Please note that the period for filing complaints on the above assessment has passed.

Value Tax Purpose Full Value Estimate Value Exemption Exemption Tax Purpose Full Value Estimate

PROPERTY TAXES			% Change From	Taxable Assessed Value or Units	Rates per \$1000	
Taxing Purpose		Total Tax Levy	Prior Year	Tunus Tabbesseu Vunue of China	or per Unit	Tax Amount
County Tax - 2017		54,596,538	2.2	7,200.00	12.855235	92.56
Town Tax - 2017		609,801	10.4	7,200.00	5.099040	36.71
L.v. Fire Protection T	ΓΟΤΑL	21,500	0.0	7,200.00	.696210	5.01
If 65 or over, and this is your primary residence, you may be						
eligible for a Sr. Citizen exemption. You must apply by 3/1.						
For more information, ca	all your assesso	or at 716/307-3959				

Property description(s): 60 04 07 Indian Village Sub Div

PENALTY SCHEDULE	Penalty/Interest	<b>Amount</b>	<b>Total Due</b>	
Due By: 01/31/2017	0.00	134.28	134.28	
02/28/2017	1.34	134.28	135.62	
03/31/2017	2.69	134.28	136.97	

TOTAL TAXES DUE

\$134.28

Apply For Third Party Notification By: 11/01/2017

#### CHECK BOX [ ] AND RETURN ENTIRE BILL FOR RECEIPT

Bill No. 000730 2017 TOWN & COUNTY TAXES 046000 RECEIVER'S STUB 45.018-1-4 Mansfield Town of: Pay By: 01/31/2017 **Bank Code** 0.00 134.28 134.28 School: Catt-LV Central 02/28/2017 1.34 134.28 135.62 Property Address: Toad Hollow Rd (Off) TOTAL TAXES DUE 03/31/2017 2.69 134.28 136.97 \$134.28

Rall Edwin E Jr Wozniak John 140 Lowell Ln West Seneca, NY 14224



\* For Fiscal Year 01/01/2017 to 12/31/2017

\* Warrant Date 01/01/2017

Bill No. Sequence No.

000731 663

Page No. 1 of 1

# MAKE CHECKS PAYABLE TO:

Betty Jane Horning, Collector Town of Mansfield 7691 Toad Hollow Rd Little Valley, NY 14755 716-938-9360 716-257-9288

#### TO PAY IN PERSON

Monday 9:30AM-3:30PM Thursday 5PM-8PM Saturday 9AM-1PM At Mansfield Town Hall 7691 Toad Hollow Rd

SWIS S/B/L ADDRESS & LEGAL DESCRIPTION & CK DIGIT

45.018-1-9 046000

Address: 6769 Toad Hollow Rd

Town of: Mansfield Catt-LV Central School:

NYS Tax & Finance School District Code:

9,100

9,100

100.00

311 - Res vac land Roll Sect. 1

2.66

Parcel Acreage: Account No.

**Estimated State Aid:** 

**Bank Code** 

CNTY 21,300,484

TOWN 143,891

Rall Edwin E Jr Wozniak John 140 Lowell Ln

West Seneca, NY 14224

PROPERTY TAXPAYER'S BILL OF RIGHTS

The Total Assessed Value of this property is:

The Uniform Percentage of Value used to establish assessments in your municipality was:

The assessor estimates the Full Market Value of this property as of July 1, 2015 was:

If you feel your assessment is too high, you have the right to seek a reduction in the future. For further information, please talk to your assessor or go to www.cattco.org/real\_property. Please note that the period for filing complaints on the above assessment has passed.

Value Tax Purpose Full Value Estimate Value Exemption Exemption Tax Purpose Full Value Estimate

PROPERTY TAXES <u>Taxing Purpose</u>	Total Tax Levy	% Change From <u>Prior Year</u>	Taxable Assessed Value or Units	Rates per \$1000 or per Unit	Tax Amount
County Tax - 2017	54,596,538	2.2	9,100.00	12.855235	116.98
Town Tax - 2017	609,801	10.4	9,100.00	5.099040	46.40
L.v. Fire Protection TOTAL	21,500	0.0	9,100.00	.696210	6.34
If 65 or over, and this is your prim	ary residence, you may be				
eligible for a Sr. Citizen exemption	n. You must apply by 3/1.				

Property description(s): 60 04 07 Indian Village Sub Div

For more information, call your assessor at 716/307-3959

PENALTY SCHEDULE	Penaity/Interest	<u>Amount</u>	Total Due
Due By: 01/31/2017	0.00	169.72	169.72
02/28/2017	1.70	169.72	171.42
03/31/2017	3.39	169.72	173.11

TOTAL TAXES DUE

\$169.72

Apply For Third Party Notification By: 11/01/2017

#### CHECK BOX [ ] AND RETURN ENTIRE BILL FOR RECEIPT

Bill No. 000731 2017 TOWN & COUNTY TAXES 046000 RECEIVER'S STUB 45.018-1-9 Mansfield Town of: 169.72 Bank Code Pay By: 01/31/2017 0.00 169.72 School: Catt-LV Central 02/28/2017 1.70 169.72 171.42 Property Address: 6769 Toad Hollow Rd TOTAL TAXES DUE 03/31/2017 169.72 173.11 3.39 \$169.72

Rall Edwin E Jr Wozniak John 140 Lowell Ln West Seneca, NY 14224



\* For Fiscal Year 01/01/2017 to 12/31/2017

\* Warrant Date 01/01/2017

Bill No. Sequence No.

000732

Page No.

664 1 of 1

SWIS S/B/L ADDRESS & LEGAL DESCRIPTION & CK DIGIT MAKE CHECKS PAYABLE TO: TO PAY IN PERSON

Betty Jane Horning, Collector Town of Mansfield 7691 Toad Hollow Rd Little Valley, NY 14755 716-938-9360 716-257-9288

Monday 9:30AM-3:30PM Thursday 5PM-8PM Saturday 9AM-1PM At Mansfield Town Hall 7691 Toad Hollow Rd

Randazzo Thomas M Randazzo Jana M 520 Kimerly Ct BayVillage, OH 44140

46.003-1-8.9 046000 Address: Mountain Gate Dr Town of: Mansfield

Ellicottville Cent School:

NYS Tax & Finance School District Code:

314 - Rural vac<10 Roll Sect. 1 5.01

Parcel Acreage: Account No.

**Bank Code** 

**Estimated State Aid:** 

30,000

CNTY 21,300,484

TOWN 143,891

PROPERTY TAXPAYER'S BILL OF RIGHTS

The Total Assessed Value of this property is:

For more information, call your assessor at 716/307-3959

The Uniform Percentage of Value used to establish assessments in your municipality was: 100.00 The assessor estimates the Full Market Value of this property as of July 1, 2015 was: 30,000

If you feel your assessment is too high, you have the right to seek a reduction in the future. For further information, please talk to your assessor or go to www.cattco.org/real\_property. Please note that the period for filing complaints on the above assessment has passed.

Value Tax Purpose Full Value Estimate Value Exemption Exemption Tax Purpose Full Value Estimate

PROPERTY TAXES  Taxing Purpose	Total Tax Levy	% Change From <u>Prior Year</u>	Taxable Assessed Value or Units	Rates per \$1000 or per Unit	Tax Amount
County Tax - 2017	54,596,538	2.2	30,000.00	12.855235	385.66
Town Tax - 2017	609,801	10.4	30,000.00	5.099040	152.97
Evil Fire Protection TOTA	L 24,291	0.0	30,000.00	.525293	15.76
	primary residence, you may be ption. You must apply by 3/1.				

Property description(s): 11/12 04 07 Lot 10 Mountain Gate Est

PENALTY SCHEDULE	renaity/interest	Amount	<u> 10tai Due</u>
Due By: 01/31/2017	0.00	554.39	554.39
02/28/2017	5.54	554.39	559.93
03/31/2017	11.09	554.39	565.48

TOTAL TAXES DUE

\$554.39

Apply For Third Party Notification By: 11/01/2017

#### CHECK BOX [ ] AND RETURN ENTIRE BILL FOR RECEIPT

Bill No. 000732 2017 TOWN & COUNTY TAXES 046000 46.003-1-8.9 RECEIVER'S STUB Mansfield Town of: Pay By: 01/31/2017 **Bank Code** 0.00 554.39 554.39 School: Ellicottville Cent 02/28/2017 5.54 554.39 559.93 Property Address: TOTAL TAXES DUE Mountain Gate Dr 03/31/2017 11.09 554.39 565.48 \$554.39

Randazzo Thomas M Randazzo Jana M 520 Kimerly Ct BayVillage, OH 44140



\* For Fiscal Year 01/01/2017 to 12/31/2017

\* Warrant Date 01/01/2017

Bill No. Sequence No. Page No.

000733 665

1 of 1

### MAKE CHECKS PAYABLE TO:

Betty Jane Horning, Collector Town of Mansfield 7691 Toad Hollow Rd Little Valley, NY 14755 716-938-9360 716-257-9288

#### TO PAY IN PERSON

Monday 9:30AM-3:30PM Thursday 5PM-8PM Saturday 9AM-1PM At Mansfield Town Hall 7691 Toad Hollow Rd

Rapino Mario 33 Seaton Pl

Stoney Creek, ONT, Canada

L8E 3E3

## SWIS S/B/L ADDRESS & LEGAL DESCRIPTION & CK DIGIT

46.003-1-21.17 046000

Address: Ridge Rd Town of: Mansfield Ellicottville Cent School:

NYS Tax & Finance School District Code:

9,200

9,200

100.00

314 - Rural vac<10 Roll Sect. 1

1.80

Parcel Acreage: Account No.

**Estimated State Aid:** 

**Bank Code** 

CNTY 21,300,484

TOWN 143,891

PROPERTY TAXPAYER'S BILL OF RIGHTS

The Total Assessed Value of this property is:

The Uniform Percentage of Value used to establish assessments in your municipality was:

The assessor estimates the Full Market Value of this property as of July 1, 2015 was:

If you feel your assessment is too high, you have the right to seek a reduction in the future. For further information, please talk to your assessor or go to www.cattco.org/real\_property. Please note that the period for filing complaints on the above assessment has passed.

Value Tax Purpose Full Value Estimate Value Exemption Exemption Tax Purpose Full Value Estimate

PROPERTY TAXES		% Change From	Taxable Assessed Value or Units	Rates per \$1000	
Taxing Purpose	Total Tax Levy	Prior Year		or per Unit	Tax Amount
County Tax - 2017	54,596,538	2.2	9,200.00	12.855235	118.27
Town Tax - 2017	609,801	10.4	9,200.00	5.099040	46.91
Evil Fire Protection TOTAL	24,291	0.0	9,200.00	.525293	4.83
If 65 or over, and this is your prin	mary residence, you may be				
eligible for a Sr. Citizen exempti	on. You must apply by 3/1.				
For more information, call your a	assessor at 716/307-3959				

Property description(s): 03	04 07 Lot 1	19 Plum Creek N	Ff 355.00
PENALTY SCHEDULE	Penalty/Interest	<b>Amount</b>	<b>Total Due</b>
Due By: 01/31/2017	0.00	170.01	170.01
02/28/2017	1.70	170.01	171.71
03/31/2017	3.40	170.01	173.41

TOTAL TAXES DUE

\$170.01

000733

Apply For Third Party Notification By: 11/01/2017

#### CHECK BOX [ ] AND RETURN ENTIRE BILL FOR RECEIPT

2017 TOWN & COUNTY TAXES RECEIVER'S STUB Mansfield Town of: Pay By: 01/31/2017 0.00 170.01 School: Ellicottville Cent 02/28/2017 1.70 170.01 Property Address: Ridge Rd

170.01 171.71 03/31/2017 3.40 170.01 173.41

TOTAL TAXES DUE \$170.01

046000 46.003-1-21.17

Bill No.

**Bank Code** 

Rapino Mario 33 Seaton Pl Stoney Creek, ONT, Canada L8E 3E3



\* For Fiscal Year 01/01/2017 to 12/31/2017

\* Warrant Date 01/01/2017

Bill No. Sequence No.

000734 666

Page No. 1 of 1

# MAKE CHECKS PAYABLE TO:

Betty Jane Horning, Collector Town of Mansfield 7691 Toad Hollow Rd Little Valley, NY 14755 716-938-9360 716-257-9288

#### TO PAY IN PERSON

Monday 9:30AM-3:30PM Thursday 5PM-8PM Saturday 9AM-1PM At Mansfield Town Hall 7691 Toad Hollow Rd

# SWIS S/B/L ADDRESS & LEGAL DESCRIPTION & CK DIGIT

36.004-1-25 046000 Address: 7881 Cross Rd Town of: Mansfield Catt-LV Central School:

NYS Tax & Finance School District Code:

73,000

100.00

73,000

240 - Rural res Roll Sect. 1 18.00

Parcel Acreage: Account No. 0163

**Estimated State Aid:** 

**Bank Code** 

CNTY 21,300,484

TOWN 143,891

## PROPERTY TAXPAYER'S BILL OF RIGHTS

Ratzel Everett E

Ratzel Adrianne L 7881 Cross Rd

Little Valley, NY 14755

The Total Assessed Value of this property is:

For more information, call your assessor at 716/307-3959

The Uniform Percentage of Value used to establish assessments in your municipality was: The assessor estimates the Full Market Value of this property as of July 1, 2015 was:

If you feel your assessment is too high, you have the right to seek a reduction in the future. For further information, please talk to your assessor or go to www.cattco.org/real\_property. Please note that the period for filing complaints on the above assessment has passed.

Value Tax Purpose Full Value Estimate Value Exemption Exemption Tax Purpose Full Value Estimate

PROPERTY TAXES  Taxing Purpose	Total Tax Levy	% Change From <u>Prior Year</u>	Taxable Assessed Value or Units	Rates per \$1000 or per Unit	Tax Amount
County Tax - 2017	54,596,538	2.2	73,000.00	12.855235	938.43
Town Tax - 2017	609,801	10.4	73,000.00	5.099040	372.23
School Relevy					688.12
Fire TOTAL	55,000	1.0	73,000.00	1.249200	91.19
If 65 or over, and this is your primar	y residence, you may be				
eligible for a Sr. Citizen exemption.	You must apply by 3/1.				

Property description(s): 31 04 07

Penaity/Interest	Amount	<u> 1 otal Due</u>
0.00	2,089.97	2,089.97
20.90	2,089.97	2,110.87
41.80	2,089.97	2,131.77
	<b>0.00</b> 20.90	0.00         2,089.97           20.90         2,089.97

TOTAL TAXES DUE

\$2,089.97

000734

\$2,089.97

Apply For Third Party Notification By: 11/01/2017

#### CHECK BOX [ ] AND RETURN ENTIRE BILL FOR RECEIPT

Bill No. 2017 TOWN & COUNTY TAXES 046000 RECEIVER'S STUB 36.004-1-25 Mansfield Town of: Pay By: 01/31/2017 **Bank Code** 0.00 2.089.97 2.089.97 School: Catt-LV Central 02/28/2017 20.90 2,089.97 2,110.87 Property Address: 7881 Cross Rd TOTAL TAXES DUE 41.80 2,089.97 03/31/2017 2,131.77

Ratzel Everett E Ratzel Adrianne L 7881 Cross Rd Little Valley, NY 14755



\* For Fiscal Year 01/01/2017 to 12/31/2017

\* Warrant Date 01/01/2017

Bill No. Sequence No.

000735 667

Page No.

1 of 1

Roll Sect. 1

### MAKE CHECKS PAYABLE TO:

Betty Jane Horning, Collector Town of Mansfield 7691 Toad Hollow Rd Little Valley, NY 14755 716-938-9360 716-257-9288

#### TO PAY IN PERSON

Monday 9:30AM-3:30PM Thursday 5PM-8PM Saturday 9AM-1PM At Mansfield Town Hall 7691 Toad Hollow Rd

Reeb Ronald M Reeb Christine C 2 Mount Airy Dr Orchard Park, NY 14127

## SWIS S/B/L ADDRESS & LEGAL DESCRIPTION & CK DIGIT

54.002-1-24.1 046000 Address: Dublin Rd Town of: Mansfield Catt-LV Central School:

NYS Tax & Finance School District Code:

314 - Rural vac<10

21,000

100.00

21,000

Parcel Acreage: 2.65 Account No.

**Bank Code** 

**Estimated State Aid:** 

CNTY 21,300,484 TOWN 143,891

## PROPERTY TAXPAYER'S BILL OF RIGHTS

The Total Assessed Value of this property is:

The Uniform Percentage of Value used to establish assessments in your municipality was:

The assessor estimates the Full Market Value of this property as of July 1, 2015 was:

If you feel your assessment is too high, you have the right to seek a reduction in the future. For further information, please talk to your assessor or go to www.cattco.org/real\_property. Please note that the period for filing complaints on the above assessment has passed.

Value Tax Purpose Full Value Estimate Value Exemption Exemption Tax Purpose Full Value Estimate

PROPERTY TAXES		% Change From	Taxable Assessed Value or Units	Rates per \$1000	
Taxing Purpose	Total Tax Levy	Prior Year		or per Unit	Tax Amount
County Tax - 2017	54,596,538	2.2	21,000.00	12.855235	269.96
Town Tax - 2017	609,801	10.4	21,000.00	5.099040	107.08
L.v. Fire Protection TO	TAL 21,500	0.0	21,000.00	.696210	14.62
If 65 or over, and this is yo	our primary residence, you may be				
eligible for a Sr. Citizen ex	emption. You must apply by 3/1.				
For more information, call	your assessor at 716/307-3959				

Property description(s): 25 04 07

Penaity/Interest	<u>Amount</u>	<u> 1 otai Due</u>
0.00	391.66	391.66
3.92	391.66	395.58
7.83	391.66	399.49
	<b>0.00</b> 3.92	0.00         391.66           3.92         391.66

TOTAL TAXES DUE

\$391.66

Apply For Third Party Notification By: 11/01/2017

#### CHECK BOX [ ] AND RETURN ENTIRE BILL FOR RECEIPT

Bill No. 000735 2017 TOWN & COUNTY TAXES 046000 54.002-1-24.1 RECEIVER'S STUB Mansfield Town of: Pay By: 01/31/2017 **Bank Code** 0.00 391.66 391.66 School: Catt-LV Central 02/28/2017 3.92 391.66 395.58 Property Address: Dublin Rd TOTAL TAXES DUE 03/31/2017 7.83 391.66 399.49 \$391.66

Reeb Ronald M Reeb Christine C 2 Mount Airy Dr Orchard Park, NY 14127



\* For Fiscal Year 01/01/2017 to 12/31/2017

Bill No. Sequence No.

000736 668

Page No. 1 of 1

\* Warrant Date 01/01/2017

#### MAKE CHECKS PAYABLE TO:

Betty Jane Horning, Collector Town of Mansfield 7691 Toad Hollow Rd Little Valley, NY 14755 716-938-9360 716-257-9288

#### TO PAY IN PERSON

Monday 9:30AM-3:30PM Thursday 5PM-8PM Saturday 9AM-1PM At Mansfield Town Hall 7691 Toad Hollow Rd

Reed Thomas A Reed Cheri M 8002 Maples Rd Little Valley, NY 14755

## SWIS S/B/L ADDRESS & LEGAL DESCRIPTION & CK DIGIT

36.004-1-5.1 046000

Address: 8002 Otto-Maples Rd

Town of: Mansfield Catt-LV Central School:

NYS Tax & Finance School District Code:

165,000

100.00

165,000

240 - Rural res Roll Sect. 1

Parcel Acreage: 51.87

Account No. 0312

**Bank Code** 

CNTY 21,300,484 **Estimated State Aid:** 

TOWN 143,891

PROPERTY TAXPAYER'S BILL OF RIGHTS

The Total Assessed Value of this property is:

For more information, call your assessor at 716/307-3959

The Uniform Percentage of Value used to establish assessments in your municipality was: The assessor estimates the Full Market Value of this property as of July 1, 2015 was:

If you feel your assessment is too high, you have the right to seek a reduction in the future. For further information, please talk to your assessor or go to www.cattco.org/real\_property. Please note that the period for filing complaints on the above assessment has passed.

Value Tax Purpose Full Value Estimate Value Exemption Exemption Tax Purpose Full Value Estimate

PROPERTY TAXES Taxing Purpose	<u>S</u>	<u>Total Tax Levy</u>	% Change From <u>Prior Year</u>	Taxable Assessed Value or Units	Rates per \$1000 or per Unit	Tax Amount
County Tax - 2017		54,596,538	2.2	165,000.00	12.855235	2,121.11
Town Tax - 2017		609,801	10.4	165,000.00	5.099040	841.34
Fire	TOTAL	55,000	1.0	165,000.00	1.249200	206.12
If 65 or over, and this is your primary residence, you may be eligible for a Sr. Citizen exemption. You must apply by 3/1.						

Property description(s): 40 04 07

Penaity/Interest	<u>Amount</u>	<u> 1 otai Due</u>
0.00	3,168.57	3,168.57
31.69	3,168.57	3,200.26
63.37	3,168.57	3,231.94
	<b>0.00</b> 31.69	0.00     3,168.57       31.69     3,168.57

TOTAL TAXES DUE

\$3,168.57

Apply For Third Party Notification By: 11/01/2017

## CHECK BOX [ ] AND RETURN ENTIRE BILL FOR RECEIPT

Bill No. 000736 2017 TOWN & COUNTY TAXES 046000 36.004-1-5.1 RECEIVER'S STUB Mansfield Town of: Pay By: 01/31/2017 **Bank Code** 0.00 3.168.57 3.168.57 School: Catt-LV Central 02/28/2017 31.69 3,168.57 3,200.26 Property Address: TOTAL TAXES DUE 8002 Otto-Maples Rd 03/31/2017 3,168.57 3,231.94 63.37 \$3,168.57

Reed Thomas A Reed Cheri M 8002 Maples Rd Little Valley, NY 14755



\* For Fiscal Year 01/01/2017 to 12/31/2017

\* Warrant Date 01/01/2017

Bill No. Sequence No.

Page No.

# MAKE CHECKS PAYABLE TO:

Betty Jane Horning, Collector Town of Mansfield 7691 Toad Hollow Rd Little Valley, NY 14755 716-938-9360 716-257-9288

#### TO PAY IN PERSON

Monday 9:30AM-3:30PM Thursday 5PM-8PM Saturday 9AM-1PM At Mansfield Town Hall 7691 Toad Hollow Rd

# SWIS S/B/L ADDRESS & LEGAL DESCRIPTION & CK DIGIT

55.001-1-4.8 046000 Address: Woodard Rd Town of: Mansfield Ellicottville Cent School:

NYS Tax & Finance School District Code:

67,000

100.00

67,000

322 - Rural vac>10 Roll Sect. 1 32.90

Parcel Acreage: Account No.

**Bank Code** 

**Estimated State Aid:** 

CNTY 21,300,484

TOWN 143,891

PROPERTY TAXPAYER'S BILL OF RIGHTS

Reil Richard J

Amherst, NY 14228

Reil Elaine J 1135 New Rd

The Total Assessed Value of this property is:

The Uniform Percentage of Value used to establish assessments in your municipality was: The assessor estimates the Full Market Value of this property as of July 1, 2015 was:

If you feel your assessment is too high, you have the right to seek a reduction in the future. For further information, please talk to your assessor or go to www.cattco.org/real\_property. Please note that the period for filing complaints

on the above assessment has passed.

For more information, call your assessor at 716/307-3959

Value Tax Purpose Full Value Estimate Value Exemption Exemption Tax Purpose Full Value Estimate

PROPERTY TAXES  Taxing Purpose		Total Tax Levy	% Change From <u>Prior Year</u>	Taxable Assessed Value or Units	Rates per \$1000 or per Unit	Tax Amount
County Tax - 2017		54,596,538	2.2	67,000.00	12.855235	861.30
Town Tax - 2017		609,801	10.4	67,000.00	5.099040	341.64
Evil Fire Protection 7	ΓΟΤΑL	24,291	0.0	67,000.00	.525293	35.19
If 65 or over, and this is	your primar	y residence, you may be				
eligible for a Sr. Citizen	exemption.	You must apply by 3/1.				

Property description(s): 10/18 04 07

PENALTY SCHEDULE	renaity/interest	Amount	1 otai Due
Due By: 01/31/2017	0.00	1,238.13	1,238.13
02/28/2017	12.38	1,238.13	1,250.51
03/31/2017	24.76	1,238.13	1,262.89

TOTAL TAXES DUE

\$1,238.13

Apply For Third Party Notification By: 11/01/2017

#### CHECK BOX [ ] AND RETURN ENTIRE BILL FOR RECEIPT

Bill No. 000737 2017 TOWN & COUNTY TAXES 046000 55.001-1-4.8 RECEIVER'S STUB Mansfield Town of: Pay By: 01/31/2017 **Bank Code** 0.00 1.238.13 1.238.13 School: Ellicottville Cent 02/28/2017 12.38 1,238.13 1,250.51 Property Address: Woodard Rd TOTAL TAXES DUE 03/31/2017 24.76 1,238.13 1,262.89 \$1,238.13

Reil Richard J Reil Elaine J 1135 New Rd Amherst, NY 14228



\* For Fiscal Year 01/01/2017 to 12/31/2017

MAKE CHECKS PAYABLE TO:

\* Warrant Date 01/01/2017

Bill No. Sequence No.

000738 670

Page No.

1 of 1

# SWIS S/B/L ADDRESS & LEGAL DESCRIPTION & CK DIGIT

TO PAY IN PERSON

Betty Jane Horning, Collector Town of Mansfield 7691 Toad Hollow Rd Little Valley, NY 14755 716-938-9360 716-257-9288

Monday 9:30AM-3:30PM Thursday 5PM-8PM Saturday 9AM-1PM At Mansfield Town Hall 7691 Toad Hollow Rd

Reinhardt Scott Reinhardt Ann M 8176 Meacham Hill Rd Salamanca, NY 14779-9721

45.004-1-5.4 046000

Address: 8176 Meacham Hill Rd Town of: Mansfield

Ellicottville Cent School:

NYS Tax & Finance School District Code:

139,000

100.00

139,000

240 - Rural res Roll Sect. 1

14.65

Account No.

**Bank Code** 

Parcel Acreage:

CNTY 21,300,484 **Estimated State Aid:** 

TOWN 143,891

PROPERTY TAXPAYER'S BILL OF RIGHTS

The Total Assessed Value of this property is:

For more information, call your assessor at 716/307-3959

The Uniform Percentage of Value used to establish assessments in your municipality was: The assessor estimates the Full Market Value of this property as of July 1, 2015 was:

If you feel your assessment is too high, you have the right to seek a reduction in the future. For further information, please talk to your assessor or go to www.cattco.org/real\_property. Please note that the period for filing complaints on the above assessment has passed.

Value Tax Purpose Full Value Estimate Value Exemption Exemption Tax Purpose Full Value Estimate

PROPERTY TAXE	<u>S</u>		% Change From	Taxable Assessed Value or Units	Rates per \$1000	
<b>Taxing Purpose</b>		Total Tax Levy	Prior Year	Tunus Tabbesseu Vuide 62 Cinus	or per Unit	Tax Amount
County Tax - 2017		54,596,538	2.2	139,000.00	12.855235	1,786.88
Town Tax - 2017		609,801	10.4	139,000.00	5.099040	708.77
Fire	TOTAL	55,000	1.0	139,000.00	1.249200	173.64
If 65 or over, and this	s is your prima	ry residence, you may be				
eligible for a Sr. Citiz	zen exemption.	You must apply by 3/1.				

Property description(s): 44 04 07

PENALTY SCHEDULE	Penaity/Interest	<u>Amount</u>	Total Due
Due By: 01/31/2017	0.00	2,669.29	2,669.29
02/28/2017	26.69	2,669.29	2,695.98
03/31/2017	53.39	2,669.29	2,722.68

TOTAL TAXES DUE

\$2,669.29

Apply For Third Party Notification By: 11/01/2017

#### CHECK BOX [ ] AND RETURN ENTIRE BILL FOR RECEIPT

Bill No. 000738 2017 TOWN & COUNTY TAXES 046000 45.004-1-5.4 RECEIVER'S STUB Mansfield Town of: **Bank Code** Pay By: 01/31/2017 0.00 2,669,29 2,669,29 School: Ellicottville Cent 02/28/2017 26.69 2,669.29 2,695.98 Property Address: 8176 Meacham Hill Rd TOTAL TAXES DUE 03/31/2017 53.39 2,669.29 2,722.68 \$2,669.29

Reinhardt Scott Reinhardt Ann M 8176 Meacham Hill Rd Salamanca, NY 14779-9721



\* For Fiscal Year 01/01/2017 to 12/31/2017

\* Warrant Date 01/01/2017

Bill No. Sequence No.

000739 671

Page No.

1 of 1

#### MAKE CHECKS PAYABLE TO:

Betty Jane Horning, Collector Town of Mansfield 7691 Toad Hollow Rd Little Valley, NY 14755 716-938-9360 716-257-9288

#### TO PAY IN PERSON

Monday 9:30AM-3:30PM Thursday 5PM-8PM Saturday 9AM-1PM At Mansfield Town Hall 7691 Toad Hollow Rd

# SWIS S/B/L ADDRESS & LEGAL DESCRIPTION & CK DIGIT

54.002-1-24.3 046000 Address: Dublin Rd Town of: Mansfield Catt-LV Central School:

NYS Tax & Finance School District Code:

21,400

100.00

21,400

311 - Res vac land Roll Sect. 1

Parcel Acreage: 3.10 Account No.

**Bank Code** 

CNTY 21,300,484 **Estimated State Aid:** 

TOWN 143,891

PROPERTY TAXPAYER'S BILL OF RIGHTS

Reinhold Richard C

5911 Crittenden Rd Akron, NY 14001

The Total Assessed Value of this property is:

The Uniform Percentage of Value used to establish assessments in your municipality was: The assessor estimates the Full Market Value of this property as of July 1, 2015 was:

If you feel your assessment is too high, you have the right to seek a reduction in the future. For further information, please talk to your assessor or go to www.cattco.org/real\_property. Please note that the period for filing complaints on the above assessment has passed.

Value Tax Purpose Full Value Estimate Value Exemption Exemption Tax Purpose Full Value Estimate

PROPERTY TAXES		% Change From	Taxable Assessed Value or Units	Rates per \$1000	
Taxing Purpose	Total Tax Levy	Prior Year		or per Unit	Tax Amount
County Tax - 2017	54,596,538	2.2	21,400.00	12.855235	275.10
Town Tax - 2017	609,801	10.4	21,400.00	5.099040	109.12
L.v. Fire Protection TOTAL	21,500	0.0	21,400.00	.696210	14.90
If 65 or over, and this is your primary	y residence, you may be				
eligible for a Sr. Citizen exemption.	You must apply by 3/1.				
For more information, call your asses	ssor at 716/307-3959				

Property description(s): 25 04 07

renaity/interest	Amount	1 otai Due
0.00	399.12	399.12
3.99	399.12	403.11
7.98	399.12	407.10
	<b>0.00</b> 3.99	0.00     399.12       3.99     399.12

TOTAL TAXES DUE

\$399.12

Apply For Third Party Notification By: 11/01/2017

## CHECK BOX [ ] AND RETURN ENTIRE BILL FOR RECEIPT

Bill No. 000739 2017 TOWN & COUNTY TAXES 046000 54.002-1-24.3 RECEIVER'S STUB Mansfield Town of: 399.12 Bank Code Pay By: 01/31/2017 0.00 399.12 School: Catt-LV Central 02/28/2017 3.99 399.12 403.11 Property Address: Dublin Rd TOTAL TAXES DUE 399.12 407.10 03/31/2017 7.98 \$399.12

Reinhold Richard C 5911 Crittenden Rd Akron, NY 14001



\* For Fiscal Year 01/01/2017 to 12/31/2017

\* Warrant Date 01/01/2017

Bill No. Sequence No.

000740 672

Page No.

1 of 1

#### MAKE CHECKS PAYABLE TO:

Betty Jane Horning, Collector Town of Mansfield 7691 Toad Hollow Rd Little Valley, NY 14755 716-938-9360 716-257-9288

#### TO PAY IN PERSON

Monday 9:30AM-3:30PM Thursday 5PM-8PM Saturday 9AM-1PM At Mansfield Town Hall 7691 Toad Hollow Rd

Ellicottville Cent NYS Tax & Finance School District Code:

266,500

100.00

266,500

SWIS S/B/L ADDRESS & LEGAL DESCRIPTION & CK DIGIT

280 - Res Multiple Roll Sect. 1

Parcel Acreage: 10.10

36.004-1-19

Mansfield

7739 Cross Rd

Account No.

**Bank Code** 

046000

Address:

Town of:

School:

**Estimated State Aid:** 

CNTY 21,300,484

TOWN 143,891

PROPERTY TAXPAYER'S BILL OF RIGHTS

Revnolds Bradley

110 Hamlett Ct Bratenahl, OH 44108

The Total Assessed Value of this property is:

The Uniform Percentage of Value used to establish assessments in your municipality was: The assessor estimates the Full Market Value of this property as of July 1, 2015 was:

If you feel your assessment is too high, you have the right to seek a reduction in the future. For further information, please talk to your assessor or go to www.cattco.org/real\_property. Please note that the period for filing complaints

on the above assessment has passed.

Value Tax Purpose Full Value Estimate Value Exemption Exemption Tax Purpose Full Value Estimate

PROPERTY TAXE Taxing Purpose	E <u>S</u>	<u>Total Tax Levy</u>	% Change From <u>Prior Year</u>	Taxable Assessed Value or Units	Rates per \$1000 or per Unit	Tax Amount
County Tax - 2017		54,596,538	2.2	266,500.00	12.855235	3,425.92
Town Tax - 2017		609,801	10.4	266,500.00	5.099040	1,358.89
Fire	TOTAL	55,000	1.0	266,500.00	1.249200	332.91
If 65 or over, and this is your primary residence, you may be						

eligible for a Sr. Citizen exemption. You must apply by 3/1. For more information, call your assessor at 716/307-3959

Property description(s): 31 04 07

$\frac{100000}{5,117.72}$ $\frac{100000000}{5,117.72}$ TC
,117.72 5,168.90
,117.72 5,220.07
5

TAL TAXES DUE

\$5,117.72

Apply For Third Party Notification By: 11/01/2017

## CHECK BOX [ ] AND RETURN ENTIRE BILL FOR RECEIPT

Bill No. 000740 2017 TOWN & COUNTY TAXES 046000 RECEIVER'S STUB 36.004-1-19 Mansfield Town of: Pay By: 01/31/2017 **Bank Code** 0.00 5.117.72 5.117.72 School: Ellicottville Cent 02/28/2017 51.18 5,117.72 5,168.90 Property Address: 7739 Cross Rd TOTAL TAXES DUE 03/31/2017 102.35 5,220.07 5.117.72 \$5,117.72

Reynolds Bradley 110 Hamlett Ct Bratenahl, OH 44108



\* For Fiscal Year 01/01/2017 to 12/31/2017

\* Warrant Date 01/01/2017

Bill No. Sequence No. Page No.

000741 673

1 of 1

### MAKE CHECKS PAYABLE TO:

Rilev Daniel L

6804 Toad Hollow Rd Little Valley, NY 14755

Betty Jane Horning, Collector Town of Mansfield 7691 Toad Hollow Rd Little Valley, NY 14755 716-938-9360 716-257-9288

#### TO PAY IN PERSON

Monday 9:30AM-3:30PM Thursday 5PM-8PM Saturday 9AM-1PM At Mansfield Town Hall 7691 Toad Hollow Rd

45.003-1-12.1 046000

Address: 6804 Toad Hollow Rd

Town of: Mansfield Catt-LV Central School:

NYS Tax & Finance School District Code:

SWIS S/B/L ADDRESS & LEGAL DESCRIPTION & CK DIGIT

240 - Rural res Roll Sect. 1

51.25

Parcel Acreage:

Account No. 0026

**Bank Code** 

CNTY 21,300,484 **Estimated State Aid:** 

76,400

100.00

TOWN 143,891

PROPERTY TAXPAYER'S BILL OF RIGHTS

The Total Assessed Value of this property is:

The Uniform Percentage of Value used to establish assessments in your municipality was: The assessor estimates the Full Market Value of this property as of July 1, 2015 was:

76,400 If you feel your assessment is too high, you have the right to seek a reduction in the future. For further information, please talk to your assessor or go to www.cattco.org/real\_property. Please note that the period for filing complaints

on the above assessment has passed.

For more information, call your assessor at 716/307-3959

Value Tax Purpose Full Value Estimate Value Exemption Exemption Tax Purpose Full Value Estimate

PROPERTY TAXES		% Change From	Taxable Assessed Value or Units	Rates per \$1000	
Taxing Purpose	Total Tax Levy	Prior Year		or per Unit	Tax Amount
County Tax - 2017	54,596,538	2.2	76,400.00	12.855235	982.14
Town Tax - 2017	609,801	10.4	76,400.00	5.099040	389.57
L.v. Fire Protection TOTAL	21,500	0.0	76,400.00	.696210	53.19
If 65 or over, and this is your prima	ary residence, you may be				
eligible for a Sr. Citizen exemption	n. You must apply by 3/1.				

Property description(s): 60 04 07

Also 989/712,913/327,1010

PENALTY SCHEDULE	Penalty/Interest	<u>Amount</u>	Total Due
Due By: 01/31/2017	0.00	1,424.90	1,424.90
02/28/2017	14.25	1,424.90	1,439.15
03/31/2017	28.50	1,424.90	1,453.40

TOTAL TAXES DUE \$1,424.90

Apply For Third Party Notification By: 11/01/2017

#### CHECK BOX [ ] AND RETURN ENTIRE BILL FOR RECEIPT

Bill No. 000741 2017 TOWN & COUNTY TAXES 046000 45.003-1-12.1 RECEIVER'S STUB Mansfield Town of: **Bank Code** Pay By: 01/31/2017 0.00 1,424.90 1,424.90 School: Catt-LV Central 02/28/2017 14.25 1,424.90 1,439.15 Property Address: 6804 Toad Hollow Rd TOTAL TAXES DUE 03/31/2017 28.50 1,424.90 1,453.40 \$1,424.90

Riley Daniel L 6804 Toad Hollow Rd Little Valley, NY 14755



\* For Fiscal Year 01/01/2017 to 12/31/2017

\* Warrant Date 01/01/2017

Bill No. Sequence No.

000742

Page No.

674 1 of 1

## MAKE CHECKS PAYABLE TO:

Betty Jane Horning, Collector Town of Mansfield 7691 Toad Hollow Rd Little Valley, NY 14755 716-938-9360 716-257-9288

#### TO PAY IN PERSON

Monday 9:30AM-3:30PM Thursday 5PM-8PM Saturday 9AM-1PM At Mansfield Town Hall 7691 Toad Hollow Rd

Rilev Daniel L 6804 Toad Hollow Rd Little Valley, NY 14755

## SWIS S/B/L ADDRESS & LEGAL DESCRIPTION & CK DIGIT

45.018-1-7 046000

Address: 6781 Toad Hollow Rd

Town of: Mansfield Catt-LV Central School:

NYS Tax & Finance School District Code:

54.500

100.00

54.500

260 - Seasonal res Roll Sect. 1

2.60

Parcel Acreage: Account No. 0466

**Bank Code** 

**Estimated State Aid:** 

CNTY 21,300,484

TOWN 143,891

#### PROPERTY TAXPAYER'S BILL OF RIGHTS

The Total Assessed Value of this property is:

The Uniform Percentage of Value used to establish assessments in your municipality was: The assessor estimates the Full Market Value of this property as of July 1, 2015 was:

If you feel your assessment is too high, you have the right to seek a reduction in the future. For further information, please talk to your assessor or go to www.cattco.org/real\_property. Please note that the period for filing complaints on the above assessment has passed.

Value Tax Purpose Full Value Estimate Value Exemption Exemption Tax Purpose Full Value Estimate

PROPERTY TAXES  Taxing Purpose	Total Tax Levy	% Change From <u>Prior Year</u>	Taxable Assessed Value or Units	Rates per \$1000 or per Unit	Tax Amount
County Tax - 2017	54,596,538	2.2	54,500.00	12.855235	700.61
Town Tax - 2017	609,801	10.4	54,500.00	5.099040	277.90
L.v. Fire Protection TOTA	AL 21,500	0.0	54,500.00	.696210	37.94
If 65 or over, and this is your primary residence, you may be eligible for a Sr. Citizen exemption. You must apply by 3/1.					

Property description(s): 60 04 07 Indian Village Sub Div

For more information, call your assessor at 716/307-3959

Penaity/Interest	Amount	<u> 1 otal Due</u>
0.00	1,016.45	1,016.45
10.16	1,016.45	1,026.61
20.33	1,016.45	1,036.78
	<b>0.00</b> 10.16	0.00         1,016.45           10.16         1,016.45

TOTAL TAXES DUE

\$1,016.45

Apply For Third Party Notification By: 11/01/2017

## CHECK BOX [ ] AND RETURN ENTIRE BILL FOR RECEIPT

Bill No. 000742 2017 TOWN & COUNTY TAXES 046000 RECEIVER'S STUB 45.018-1-7 Mansfield Town of: Pay By: 01/31/2017 **Bank Code** 0.00 1.016.45 1.016.45 School: Catt-LV Central 02/28/2017 10.16 1,016.45 1,026.61 Property Address: TOTAL TAXES DUE 6781 Toad Hollow Rd 20.33 1,016.45 03/31/2017 1,036.78 \$1,016.45

Riley Daniel L 6804 Toad Hollow Rd Little Valley, NY 14755



\* For Fiscal Year 01/01/2017 to 12/31/2017

\* Warrant Date 01/01/2017

Bill No. Sequence No.

000743 675

Page No.

1 of 1

#### MAKE CHECKS PAYABLE TO:

Betty Jane Horning, Collector Town of Mansfield 7691 Toad Hollow Rd Little Valley, NY 14755 716-938-9360 716-257-9288

#### TO PAY IN PERSON

Monday 9:30AM-3:30PM Thursday 5PM-8PM Saturday 9AM-1PM At Mansfield Town Hall 7691 Toad Hollow Rd

Ritchie Stewart A Ritchie Debor 8501 Maples Rd Little Valley, NY 14755

## SWIS S/B/L ADDRESS & LEGAL DESCRIPTION & CK DIGIT

36.003-2-6 046000 Address: Moss Rd (Off) Town of: Mansfield Catt-LV Central School:

NYS Tax & Finance School District Code:

105 - Vac farmland Roll Sect. 1

30.24

Parcel Acreage:

Account No.

**Bank Code** 

CNTY 21,300,484 **Estimated State Aid:** 

15,700

100.00

15,700

TOWN 143,891

PROPERTY TAXPAYER'S BILL OF RIGHTS

The Total Assessed Value of this property is:

For more information, call your assessor at 716/307-3959

The Uniform Percentage of Value used to establish assessments in your municipality was: The assessor estimates the Full Market Value of this property as of July 1, 2015 was:

If you feel your assessment is too high, you have the right to seek a reduction in the future. For further information, please talk to your assessor or go to www.cattco.org/real\_property. Please note that the period for filing complaints on the above assessment has passed.

Value Tax Purpose Full Value Estimate Value Exemption Exemption Tax Purpose Full Value Estimate

PROPERTY TAXES	<u> </u>		% Change From	Taxable Assessed Value or Units	Rates per \$1000	
Taxing Purpose		Total Tax Levy	Prior Year		<u>or per Unit</u>	Tax Amount
County Tax - 2017		54,596,538	2.2	15,700.00	12.855235	201.83
Town Tax - 2017		609,801	10.4	15,700.00	5.099040	80.05
Fire	TOTAL	55,000	1.0	15,700.00	1.249200	19.61
If 65 or over, and this	is your primar	ry residence, you may be				
eligible for a Sr. Citize	en exemption.	You must apply by 3/1.				

Property description(s): 56 04 07

PENALTY SCHEDU	LE <u>Penalty/Interest</u>	<u>Amount</u>	Total Due
Due By: 01/31/2017	0.00	301.49	301.49
02/28/2017	3.01	301.49	304.50
03/31/2017	6.03	301.49	307.52

TOTAL TAXES DUE

\$301.49

Apply For Third Party Notification By: 11/01/2017

## CHECK BOX [ ] AND RETURN ENTIRE BILL FOR RECEIPT

Bill No. 000743 2017 TOWN & COUNTY TAXES 046000 RECEIVER'S STUB 36.003-2-6 Mansfield Town of: Pay By: 01/31/2017 **Bank Code** 0.00 301.49 301.49 School: Catt-LV Central 02/28/2017 3.01 301.49 304.50 Property Address: Moss Rd (Off) TOTAL TAXES DUE 301.49 03/31/2017 307.52 6.03 \$301.49

Ritchie Stewart A Ritchie Debor 8501 Maples Rd Little Valley, NY 14755



\* For Fiscal Year 01/01/2017 to 12/31/2017

\* Warrant Date 01/01/2017

Bill No. Sequence No. Page No.

000744 676

1 of 1

#### MAKE CHECKS PAYABLE TO:

Betty Jane Horning, Collector Town of Mansfield 7691 Toad Hollow Rd Little Valley, NY 14755 716-938-9360 716-257-9288

#### TO PAY IN PERSON

Monday 9:30AM-3:30PM Thursday 5PM-8PM Saturday 9AM-1PM At Mansfield Town Hall 7691 Toad Hollow Rd

Robertson Daniel K Robertson Anitta 1204 Boomerang Rd Haliburton, Ont, Canada K0M 1S0

# SWIS S/B/L ADDRESS & LEGAL DESCRIPTION & CK DIGIT

54.002-1-11.7 046000 Address: Dublin Ter Town of: Mansfield Catt-LV Central School:

NYS Tax & Finance School District Code:

13.500

314 - Rural vac<10 Roll Sect. 1 1.88

Parcel Acreage: Account No.

**Bank Code** 

CNTY 21,300,484 **Estimated State Aid:** 

TOWN 143,891

PROPERTY TAXPAYER'S BILL OF RIGHTS

The Total Assessed Value of this property is:

For more information, call your assessor at 716/307-3959

The Uniform Percentage of Value used to establish assessments in your municipality was: 100.00 The assessor estimates the Full Market Value of this property as of July 1, 2015 was: 13.500

If you feel your assessment is too high, you have the right to seek a reduction in the future. For further information, please talk to your assessor or go to www.cattco.org/real\_property. Please note that the period for filing complaints on the above assessment has passed.

Value Tax Purpose Full Value Estimate Value Exemption Exemption Tax Purpose Full Value Estimate

PROPERTY TAXES  Taxing Purpose	Total Tax Levy	% Change From <u>Prior Year</u>	Taxable Assessed Value or Units	Rates per \$1000 or per Unit	Tax Amount
County Tax - 2017	54,596,538	2.2	13,500.00	12.855235	173.55
Town Tax - 2017	609,801	10.4	13,500.00	5.099040	68.84
L.v. Fire Protection TOTA	L 21,500	0.0	13,500.00	.696210	9.40
	primary residence, you may be ption. You must apply by 3/1.				

Property description(s): 34 04 07

Penaity/Interest	<u>Amount</u>	<u> 1 otai Due</u>
0.00	251.79	251.79
2.52	251.79	254.31
5.04	251.79	256.83
	<b>0.00</b> 2.52	0.00         251.79           2.52         251.79

TOTAL TAXES DUE

\$251.79

Apply For Third Party Notification By: 11/01/2017

#### CHECK BOX [ ] AND RETURN ENTIRE BILL FOR RECEIPT

Bill No. 000744 2017 TOWN & COUNTY TAXES 046000 54.002-1-11.7 RECEIVER'S STUB Mansfield Town of: Pay By: 01/31/2017 **Bank Code** 0.00 251.79 251.79 School: Catt-LV Central 02/28/2017 2.52 251.79 254.31 Property Address: Dublin Ter TOTAL TAXES DUE 251.79 03/31/2017 5.04 256.83 \$251.79

Robertson Daniel K Robertson Anitta 1204 Boomerang Rd Haliburton, Ont, Canada K0M 1S0



\* For Fiscal Year 01/01/2017 to 12/31/2017

\* Warrant Date 01/01/2017

Bill No. Sequence No.

000745 677

Page No.

1 of 1

MAKE CHECKS PAYABLE TO:

Betty Jane Horning, Collector Town of Mansfield 7691 Toad Hollow Rd Little Valley, NY 14755 716-938-9360 716-257-9288

#### TO PAY IN PERSON

Monday 9:30AM-3:30PM Thursday 5PM-8PM Saturday 9AM-1PM At Mansfield Town Hall 7691 Toad Hollow Rd

Catt-LV Central NYS Tax & Finance School District Code:

92,000

7218 Kidney Rd

SWIS S/B/L ADDRESS & LEGAL DESCRIPTION & CK DIGIT

210 - 1 Family Res Roll Sect. 1

Parcel Acreage: 4.00

45.002-1-2.7

Mansfield

Account No.

**Bank Code** 

046000

Address:

Town of:

School:

**Estimated State Aid:** 

CNTY 21,300,484

TOWN 143,891

PROPERTY TAXPAYER'S BILL OF RIGHTS

Rogers Mary

7218 Kidney Rd Little Valley, NY 14755

The Total Assessed Value of this property is:

For more information, call your assessor at 716/307-3959

The Uniform Percentage of Value used to establish assessments in your municipality was: 100.00 The assessor estimates the Full Market Value of this property as of July 1, 2015 was: 92,000

If you feel your assessment is too high, you have the right to seek a reduction in the future. For further information, please talk to your assessor or go to www.cattco.org/real\_property. Please note that the period for filing complaints on the above assessment has passed.

Value Tax Purpose Full Value Estimate Value Exemption Exemption Tax Purpose Full Value Estimate

PROPERTY TAXES  Taxing Purpose	<u>Total Tax Levy</u>	% Change From <u>Prior Year</u>	<b>Taxable Assessed Value or Units</b>	Rates per \$1000 or per Unit	Tax Amount
County Tax - 2017	54,596,538	2.2	92,000.00	12.855235	1,182.68
Town Tax - 2017	609,801	10.4	92,000.00	5.099040	469.11
School Relevy					1,467.44
Fire TOTA	L 55,000	1.0	92,000.00	1.249200	114.93
If 65 or over, and this is your	orimary residence, you may be				
eligible for a Sr. Citizen exem	ption. You must apply by 3/1.				

Property description(s): 45 04 07

PENALTY SCHEDULE	renaity/interest	Amount	1 otal Due
Due By: 01/31/2017	0.00	3,234.16	3,234.16
02/28/2017	32.34	3,234.16	3,266.50
03/31/2017	64.68	3,234.16	3,298.84

TOTAL TAXES DUE

\$3,234.16

Apply For Third Party Notification By: 11/01/2017

## CHECK BOX [ ] AND RETURN ENTIRE BILL FOR RECEIPT

Bill No. 000745 2017 TOWN & COUNTY TAXES 046000 45.002-1-2.7 RECEIVER'S STUB Mansfield Town of: **Bank Code** Pay By: 01/31/2017 0.00 3.234.16 3.234.16 School: Catt-LV Central 02/28/2017 32.34 3,234.16 3,266.50 Property Address: 7218 Kidney Rd TOTAL TAXES DUE 03/31/2017 64.68 3,234.16 3,298.84 \$3,234.16

Rogers Mary 7218 Kidney Rd Little Valley, NY 14755



\* For Fiscal Year 01/01/2017 to 12/31/2017

\* Warrant Date 01/01/2017

Bill No. Sequence No.

000746

Page No.

678 1 of 1

MAKE CHECKS PAYABLE TO:

Betty Jane Horning, Collector Town of Mansfield 7691 Toad Hollow Rd Little Valley, NY 14755 716-938-9360 716-257-9288

TO PAY IN PERSON

Monday 9:30AM-3:30PM Thursday 5PM-8PM Saturday 9AM-1PM At Mansfield Town Hall 7691 Toad Hollow Rd

Ellicottville Cent School: NYS Tax & Finance School District Code:

46.001-1-10.1

Mansfield

7204 Kent Rd

270 - Mfg housing Roll Sect. 1 Parcel Acreage: 117.85

113,900

100.00

113,900

SWIS S/B/L ADDRESS & LEGAL DESCRIPTION & CK DIGIT

Account No.

**Bank Code** 

046000

Address:

Town of:

CNTY 21,300,484 **Estimated State Aid:** 

TOWN 143,891

PROPERTY TAXPAYER'S BILL OF RIGHTS

Rohauer Richard

Rohauer Ronald C 7204 Kent Rd

Little Valley, NY 14755

The Total Assessed Value of this property is:

The Uniform Percentage of Value used to establish assessments in your municipality was: The assessor estimates the Full Market Value of this property as of July 1, 2015 was:

If you feel your assessment is too high, you have the right to seek a reduction in the future. For further information, please talk to your assessor or go to www.cattco.org/real\_property. Please note that the period for filing complaints on the above assessment has passed.

Value Tax Purpose Full Value Estimate Value Exemption Exemption Tax Purpose Full Value Estimate

PROPERTY TAXES <u>Taxing Purpose</u>	Total Tax Levy	% Change From <u>Prior Year</u>	Taxable Assessed Value or Units	Rates per \$1000 or per Unit	Tax Amount
County Tax - 2017	54,596,538	2.2	113,900.00	12.855235	1,464.21
Town Tax - 2017	609,801	10.4	113,900.00	5.099040	580.78
School Relevy					1,051.71
Fire TO	ΓAL 55,000	1.0	113,900.00	1.249200	142.28
If 65 or over, and this is you	ur primary residence, you may be				

eligible for a Sr. Citizen exemption. You must apply by 3/1. For more information, call your assessor at 716/307-3959 Taxes from one or more prior levies remain due and owing. For payment information contact the County Treasurers

Office at 716/701-3296 or 716/938-2290.

CONTINUED FAILURE TO PAY ALL OF THE TAXES LEVIED AGAINST THE PROPERTY WILL RESULT IN THE LOSS OF YOUR PROPERTY.

Property description(s): 05	/13 04 07 Life	e Use	Ff 870.00
PENALTY SCHEDULE	Penalty/Interest	<b>Amount</b>	<b>Total Due</b>
Due By: 01/31/2017	0.00	3,238.98	3,238.98
02/28/2017	32.39	3,238.98	3,271.37
03/31/2017	64.78	3.238.98	3,303.76

# TOTAL TAXES DUE

\$3,238.98

000746

\$3,238.98

Apply For Third Party Notification By: 11/01/2017

#### CHECK BOX [ ] AND RETURN ENTIRE BILL FOR RECEIPT

Bill No. 2017 TOWN & COUNTY TAXES RECEIVER'S STUB Mansfield Town of: Pay By: 01/31/2017 0.00 3,238,98 3.238.98 School: Ellicottville Cent 02/28/2017 32.39 3,238.98 3,271.37 Property Address: 7204 Kent Rd

Rohauer Richard Rohauer Ronald C 7204 Kent Rd Little Valley, NY 14755

046000 46.001-1-10.1 **Bank Code** TOTAL TAXES DUE 3,303.76 03/31/2017 64.78 3,238.98

\*\* Prior Taxes Due \*\*



\* For Fiscal Year 01/01/2017 to 12/31/2017

\* Warrant Date 01/01/2017

Bill No. Sequence No.

000747 679

Page No.

1 of 1

# MAKE CHECKS PAYABLE TO:

Betty Jane Horning, Collector Town of Mansfield 7691 Toad Hollow Rd Little Valley, NY 14755 716-938-9360 716-257-9288

#### TO PAY IN PERSON

Monday 9:30AM-3:30PM Thursday 5PM-8PM Saturday 9AM-1PM At Mansfield Town Hall 7691 Toad Hollow Rd

# SWIS S/B/L ADDRESS & LEGAL DESCRIPTION & CK DIGIT

37.003-1-12.1 046000 Address: 7920 Crumb Hill Rd

Town of: Mansfield Ellicottville Cent School:

NYS Tax & Finance School District Code:

50,000

100.00

260 - Seasonal res Roll Sect. 1

10.32

Parcel Acreage: Account No.

**Estimated State Aid:** 

**Bank Code** 

CNTY 21,300,484

TOWN 143,891

PROPERTY TAXPAYER'S BILL OF RIGHTS

The Total Assessed Value of this property is:

**Rohring Thomas** 

Rohring Susan M 298 Woodward Ave

Buffalo, NY 14214

The Uniform Percentage of Value used to establish assessments in your municipality was: The assessor estimates the Full Market Value of this property as of July 1, 2015 was:

50,000 If you feel your assessment is too high, you have the right to seek a reduction in the future. For further information, please talk to your assessor or go to www.cattco.org/real\_property. Please note that the period for filing complaints

on the above assessment has passed.

For more information, call your assessor at 716/307-3959

Value Tax Purpose Full Value Estimate Value Exemption Exemption Tax Purpose Full Value Estimate

PROPERTY TAXE	<u>S</u>		% Change From	Taxable Assessed Value or Units	Rates per \$1000	
Taxing Purpose		Total Tax Levy	Prior Year		or per Unit	Tax Amount
County Tax - 2017		54,596,538	2.2	50,000.00	12.855235	642.76
Town Tax - 2017		609,801	10.4	50,000.00	5.099040	254.95
Fire	TOTAL	55,000	1.0	50,000.00	1.249200	62.46
If 65 or over, and this is your primary residence, you may be						
eligible for a Sr. Citiz	en exemption.	You must apply by 3/1.				

Property description(s): 16 04 07

PENALT	Y SCHEDULE	Penaity/Interest	Amount	Total Due
Due By:	01/31/2017	0.00	960.17	960.17
	02/28/2017	9.60	960.17	969.77
	03/31/2017	19.20	960.17	979.37

TOTAL TAXES DUE

\$960.17

Apply For Third Party Notification By: 11/01/2017

#### CHECK BOX [ ] AND RETURN ENTIRE BILL FOR RECEIPT

Bill No. 000747 2017 TOWN & COUNTY TAXES 046000 37.003-1-12.1 RECEIVER'S STUB Mansfield Town of: Pay By: 01/31/2017 **Bank Code** 0.00 960.17 960.17 School: Ellicottville Cent 02/28/2017 9.60 960.17 969.77 Property Address: 7920 Crumb Hill Rd TOTAL TAXES DUE 03/31/2017 19.20 960.17 979.37 \$960.17

**Rohring Thomas** Rohring Susan M 298 Woodward Ave Buffalo, NY 14214



\* For Fiscal Year 01/01/2017 to 12/31/2017

\* Warrant Date 01/01/2017

Bill No. Sequence No.

000748

Page No.

680 1 of 1

# MAKE CHECKS PAYABLE TO:

Betty Jane Horning, Collector Town of Mansfield 7691 Toad Hollow Rd Little Valley, NY 14755 716-938-9360 716-257-9288

#### TO PAY IN PERSON

Monday 9:30AM-3:30PM Thursday 5PM-8PM Saturday 9AM-1PM At Mansfield Town Hall 7691 Toad Hollow Rd

SWIS S/B/L ADDRESS & LEGAL DESCRIPTION & CK DIGIT

046000 36.003-2-13

Address: 7654-7664 Jersey Hollow Rd

Town of: Mansfield Catt-LV Central School:

NYS Tax & Finance School District Code:

92,800

270 - Mfg housing Roll Sect. 1

Parcel Acreage:

12.21

Account No.

**Bank Code** 

**Estimated State Aid:** 

CNTY 21,300,484

TOWN 143,891

PROPERTY TAXPAYER'S BILL OF RIGHTS

Rohwer Alice J

7664 Jersey Hollow Little Valley, NY 14755

The Total Assessed Value of this property is:

For more information, call your assessor at 716/307-3959

The Uniform Percentage of Value used to establish assessments in your municipality was:

The assessor estimates the Full Market Value of this property as of July 1, 2015 was:

100.00 92,800

If you feel your assessment is too high, you have the right to seek a reduction in the future. For further information, please talk to your assessor or go to www.cattco.org/real\_property. Please note that the period for filing complaints on the above assessment has passed.

Value Tax Purpose Full Value Estimate Value Exemption Exemption Tax Purpose Full Value Estimate

PROPERTY TAXE	<u>S</u>		% Change From	Taxable Assessed Value or Units	Rates per \$1000	
Taxing Purpose		Total Tax Levy	Prior Year		or per Unit	Tax Amount
County Tax - 2017		54,596,538	2.2	92,800.00	12.855235	1,192.97
Town Tax - 2017		609,801	10.4	92,800.00	5.099040	473.19
Fire	TOTAL	55,000	1.0	92,800.00	1.249200	115.93
If 65 or over, and this is your primary residence, you may be						
eligible for a Sr. Citiz	en exemption.	You must apply by 3/1.				

Property description(s): 63 04 07

renaity/interest	Amount	Total Due
0.00	1,782.09	1,782.09
17.82	1,782.09	1,799.91
35.64	1,782.09	1,817.73
	<b>0.00</b> 17.82	17.82 1,782.09

TOTAL TAXES DUE

\$1,782.09

000748

\$1,782.09

36.003-2-13

TOTAL TAXES DUE

Bill No.

046000

**Bank Code** 

Apply For Third Party Notification By: 11/01/2017

7654-7664 Jersey Hollow Rd

Catt-LV Central

#### CHECK BOX [ ] AND RETURN ENTIRE BILL FOR RECEIPT

2017 TOWN & COUNTY TAXES RECEIVER'S STUB Mansfield

Pay By: 01/31/2017 0.00 1.782.09 1.782.09 02/28/2017 17.82 1,782.09 1,799.91 03/31/2017 1,782.09 1,817.73 35.64

Rohwer Alice J 7664 Jersey Hollow Little Valley, NY 14755

Town of:

School:

Property Address:

\* For Fiscal Year 01/01/2017 to 12/31/2017

\* Warrant Date 01/01/2017

Bill No. Sequence No.

000749 681

Page No. 1 of 1

MAKE CHECKS PAYABLE TO:

Betty Jane Horning, Collector Town of Mansfield 7691 Toad Hollow Rd Little Valley, NY 14755 716-938-9360 716-257-9288

Ag Dist

#### TO PAY IN PERSON

Monday 9:30AM-3:30PM Thursday 5PM-8PM Saturday 9AM-1PM At Mansfield Town Hall 7691 Toad Hollow Rd

SWIS S/B/L ADDRESS & LEGAL DESCRIPTION & CK DIGIT

54.002-1-32.2 046000 Address: Dublin Rd Town of: Mansfield Catt-LV Central School:

NYS Tax & Finance School District Code:

15,400

100.00

15,400

120 - Field crops Roll Sect. 1

22.40

Parcel Acreage: Account No. 1030

**Estimated State Aid:** 

**Bank Code** 

CNTY 21,300,484

TOWN 143,891

PROPERTY TAXPAYER'S BILL OF RIGHTS

Rublee Dana

Rublee Julie 6041 Dublin Rd

Salamanca, NY 14779

The Total Assessed Value of this property is:

The Uniform Percentage of Value used to establish assessments in your municipality was:

CO/TOWN/SCH

The assessor estimates the Full Market Value of this property as of July 1, 2015 was:

If you feel your assessment is too high, you have the right to seek a reduction in the future. For further information, please talk to your assessor or go to www.cattco.org/real\_property. Please note that the period for filing complaints

on the above assessment has passed. Value Tax Purpose Full Value Estimate Value Exemption Exemption Tax Purpose Full Value Estimate

PROPERTY TAXES			% Change From	Taxable Assessed Value or Units	Rates per \$1000	
Taxing Purpose		Total Tax Levy	Prior Year	Tunus Tabbesseu Vuide 62 Cinus	or per Unit	Tax Amount
County Tax - 2017		54,596,538	2.2	15,400.00	12.855235	197.97
Town Tax - 2017		609,801	10.4	15,400.00	5.099040	78.53
L.v. Fire Protection	TOTAL	21,500	0.0	15,400.00	.696210	10.72
If 65 or over, and this	is your prima	ry residence, you may be				
eligible for a Sr. Citize	en exemption.	You must apply by 3/1.				

MAY BE SUBJECT TO PAYMENT UNDER AG DIST LAW UNTIL 2020

For more information, call your assessor at 716/307-3959

Property description(s): 33 04 07

	Т
37.22	I
90.09	
92.96	
)	0.09

TOTAL TAXES DUE

\$287.22

Apply For Third Party Notification By: 11/01/2017

#### CHECK BOX [ ] AND RETURN ENTIRE BILL FOR RECEIPT

Bill No. 000749 2017 TOWN & COUNTY TAXES 046000 54.002-1-32.2 RECEIVER'S STUB Mansfield Town of: Pay By: 01/31/2017 **Bank Code** 0.00 287.22 287.22 School: Catt-LV Central 02/28/2017 2.87 287.22 290.09 Property Address: Dublin Rd TOTAL TAXES DUE 03/31/2017 5.74 287.22 292.96 \$287.22

Rublee Dana Rublee Julie 6041 Dublin Rd Salamanca, NY 14779



\* For Fiscal Year 01/01/2017 to 12/31/2017

MAKE CHECKS PAYABLE TO:

\* Warrant Date 01/01/2017

Bill No. Sequence No.

000750 682

Page No.

1 of 1

#### SWIS S/B/L ADDRESS & LEGAL DESCRIPTION & CK DIGIT TO PAY IN PERSON 54.002-1-40.1

046000

Address:

Town of:

School:

Betty Jane Horning, Collector Town of Mansfield 7691 Toad Hollow Rd Little Valley, NY 14755 716-938-9360 716-257-9288

Monday 9:30AM-3:30PM Thursday 5PM-8PM Saturday 9AM-1PM At Mansfield Town Hall 7691 Toad Hollow Rd

NYS Tax & Finance School District Code: 112 - Dairy farm Roll Sect. 1

Catt-LV Central

6041 Dublin Hollow Rd

Parcel Acreage: 203.72 0368

Mansfield

Account No.

**Bank Code** 

**Estimated State Aid:** 

CNTY 21,300,484

TOWN 143,891

PROPERTY TAXPAYER'S BILL OF RIGHTS

Rublee Dana

Rublee Julie L 6041 Dublin Rd

Salamanca, NY 14779

The Total Assessed Value of this property is:

336,000 The Uniform Percentage of Value used to establish assessments in your municipality was: 100.00 The assessor estimates the Full Market Value of this property as of July 1, 2015 was: 336,000

If you feel your assessment is too high, you have the right to seek a reduction in the future. For further information, please talk to your assessor or go to www.cattco.org/real\_property. Please note that the period for filing complaints on the above assessment has passed.

Value Tax Purpose Full Value Estimate Exemption Exemption Value Tax Purpose Full Value Estimate Ag Bldg 96,000 CO/TOWN/SCH 96,000 Silo T/c/s 12.415 CO/TOWN/SCH 12,415

PROPERTY TAXES		% Change From	Taxable Assessed Value or Units	Rates per \$1000	
Taxing Purpose	Total Tax Levy	Prior Year		or per Unit	Tax Amount
County Tax - 2017	54,596,538	2.2	227,585.00	12.855235	2,925.66
Town Tax - 2017	609,801	10.4	227,585.00	5.099040	1,160.47
L.v. Fire Protection TOTAL	21,500	0.0	336,000.00	.696210	233.93
If 65 or over, and this is your prim	ary residence, you may be				

eligible for a Sr. Citizen exemption. You must apply by 3/1. For more information, call your assessor at 716/307-3959

MAY BE SUBJECT TO PAYMENT UNDER RPTL 483 UNTIL 2025

Property description(s): 33/41 04 07

Penalty/Interest	<u>Amount</u>	Total Due
0.00	4,320.06	4,320.06
43.20	4,320.06	4,363.26
86.40	4,320.06	4,406.46
	<b>0.00</b> 43.20	0.00     4,320.06       43.20     4,320.06

TOTAL TAXES DUE

\$4,320.06

Apply For Third Party Notification By: 11/01/2017

Mansfield

Catt-LV Central

6041 Dublin Hollow Rd

CHECK BOX [ ] AND RETURN ENTIRE BILL FOR RECEIPT

2017 TOWN & COUNTY TAXES RECEIVER'S STUB

03/31/2017

Pay By: 01/31/2017 0.00 4.320.06 4.320.06 02/28/2017 43.20 4,320.06

86.40

4,363.26 4,406.46 046000 54.002-1-40.1

**Bank Code** 

Bill No.

TOTAL TAXES DUE

\$4,320.06

000750

Rublee Dana Rublee Julie L. 6041 Dublin Rd Salamanca, NY 14779

Town of:

School:

Property Address:



4,320.06

\* For Fiscal Year 01/01/2017 to 12/31/2017

\* Warrant Date 01/01/2017

Bill No. Sequence No.

000751 683

Page No.

1 of 1

#### MAKE CHECKS PAYABLE TO:

Betty Jane Horning, Collector Town of Mansfield 7691 Toad Hollow Rd Little Valley, NY 14755 716-938-9360 716-257-9288

#### TO PAY IN PERSON

Monday 9:30AM-3:30PM Thursday 5PM-8PM Saturday 9AM-1PM At Mansfield Town Hall 7691 Toad Hollow Rd

# SWIS S/B/L ADDRESS & LEGAL DESCRIPTION & CK DIGIT

54.002-1-38.1 046000 Address: Dublin Rd Town of: Mansfield Catt-LV Central School:

NYS Tax & Finance School District Code:

105 - Vac farmland Roll Sect. 1

Parcel Acreage:

29.40

Account No. 0200

**Bank Code** 

**Estimated State Aid:** 

CNTY 21,300,484

TOWN 143,891

## PROPERTY TAXPAYER'S BILL OF RIGHTS

Rublee Dana L

Rublee Julie A 6041 Dublin Rd

Salamanca, NY 14779

The Total Assessed Value of this property is:

27,500 The Uniform Percentage of Value used to establish assessments in your municipality was: 100.00 The assessor estimates the Full Market Value of this property as of July 1, 2015 was: 27,500

If you feel your assessment is too high, you have the right to seek a reduction in the future. For further information, please talk to your assessor or go to www.cattco.org/real\_property. Please note that the period for filing complaints

on the above assessment has passed.

For more information, call your assessor at 716/307-3959

Exemption	<u>Value</u> <u>Tax Purpose</u>	Full Value Estimate	<u>Exemption</u>	Value	Tax Purpose	Full Value Estimate
Ag Dist	5,332 CO/TOWN/SCH	5,332				

PROPERTY TAXES			% Change From	Taxable Assessed Value or Units	Rates per \$1000	
<b>Taxing Purpose</b>		Total Tax Levy	Prior Year	Tulium 12 125505500 Vulue 02 Claus	or per Unit	Tax Amount
County Tax - 2017		54,596,538	2.2	22,168.00	12.855235	284.97
Town Tax - 2017		609,801	10.4	22,168.00	5.099040	113.04
L.v. Fire Protection	TOTAL	21,500	0.0	27,500.00	.696210	19.15
If 65 or over, and this i	is your prima	ry residence, you may be				
eligible for a Sr. Citize	n exemption.	You must apply by 3/1.				

MAY BE SUBJECT TO PAYMENT UNDER AG DIST LAW UNTIL 2020

Property description(s): 33/34/41 04 07

PENALTY SCHEDULE	Penaity/Interest	<u>Amount</u>	Total Due
Due By: 01/31/2017	0.00	417.16	417.16
02/28/2017	4.17	417.16	421.33
03/31/2017	8.34	417.16	425.50

TOTAL TAXES DUE

\$417.16

Apply For Third Party Notification By: 11/01/2017

#### CHECK BOX [ ] AND RETURN ENTIRE BILL FOR RECEIPT

Bill No. 000751 2017 TOWN & COUNTY TAXES 046000 54.002-1-38.1 RECEIVER'S STUB Mansfield Town of: 417.16 Bank Code Pay By: 01/31/2017 0.00 417.16 School: Catt-LV Central 02/28/2017 4.17 417.16 421.33 Property Address: Dublin Rd TOTAL TAXES DUE 417.16 425.50 03/31/2017 8.34 \$417.16

Rublee Dana L Rublee Julie A 6041 Dublin Rd Salamanca, NY 14779



\* For Fiscal Year 01/01/2017 to 12/31/2017

\* Warrant Date 01/01/2017

Bill No. Sequence No.

000752 684

Page No.

1 of 1

# MAKE CHECKS PAYABLE TO:

Betty Jane Horning, Collector Town of Mansfield 7691 Toad Hollow Rd Little Valley, NY 14755 716-938-9360 716-257-9288

#### TO PAY IN PERSON

Monday 9:30AM-3:30PM Thursday 5PM-8PM Saturday 9AM-1PM At Mansfield Town Hall 7691 Toad Hollow Rd

SWIS S/B/L ADDRESS & LEGAL DESCRIPTION & CK DIGIT

54.002-1-38.4 046000 Address: 8079 Dublin Rd Town of: Mansfield Catt-LV Central School:

NYS Tax & Finance School District Code:

118,900

100.00

210 - 1 Family Res Roll Sect. 1 Parcel Acreage: 7.50

Account No.

**Bank Code** 

**Estimated State Aid:** 

CNTY 21,300,484

TOWN 143,891

PROPERTY TAXPAYER'S BILL OF RIGHTS

Rublee Rick

Rublee Shantell 8079 Dublin Rd

Salamanca, NY 14779

The Total Assessed Value of this property is:

The Uniform Percentage of Value used to establish assessments in your municipality was: The assessor estimates the Full Market Value of this property as of July 1, 2015 was:

118,900 If you feel your assessment is too high, you have the right to seek a reduction in the future. For further information, please talk to your assessor or go to www.cattco.org/real\_property. Please note that the period for filing complaints

on the above assessment has passed.

For more information, call your assessor at 716/307-3959

Value Tax Purpose Full Value Estimate Value Exemption Exemption Tax Purpose Full Value Estimate

PROPERTY TAXES Taxing Purpose		Total Tax Levy	% Change From <u>Prior Year</u>	Taxable Assessed Value or Units	Rates per \$1000 or per Unit	<u>Tax Amount</u>
County Tax - 2017		54,596,538	2.2	118,900.00	12.855235	1,528.49
Town Tax - 2017		609,801	10.4	118,900.00	5.099040	606.28
L.v. Fire Protection	TOTAL	21,500	0.0	118,900.00	.696210	82.78
If 65 or over, and this	is your prima	ry residence, you may be				
eligible for a Sr. Citize	en exemption	You must apply by 3/1				

PENALTY SCHEDULE	Penalty/Interest	<b>Amount</b>	<b>Total Due</b>	TOTAL TAVECDIE
Due By: 01/31/2017	0.00	2,217.55	2,217.55	TOTAL TAXES DUE
02/28/2017	22.18	2,217.55	2,239.73	
03/31/2017	44.35	2,217.55	2,261.90	

\$2,217.55

Apply For Third Party Notification By: 11/01/2017

## CHECK BOX [ ] AND RETURN ENTIRE BILL FOR RECEIPT

Bill No. 000752 2017 TOWN & COUNTY TAXES 046000 54.002-1-38.4 RECEIVER'S STUB Mansfield Town of: Pay By: 01/31/2017 **Bank Code** 0.00 2.217.55 2,217.55 School: Catt-LV Central 02/28/2017 22.18 2,217.55 2,239.73 Property Address: 8079 Dublin Rd TOTAL TAXES DUE 03/31/2017 44.35 2,217.55 2,261.90 \$2,217.55

Rublee Rick Rublee Shantell 8079 Dublin Rd Salamanca, NY 14779



\* For Fiscal Year 01/01/2017 to 12/31/2017

\* Warrant Date 01/01/2017

Bill No. Sequence No.

000754

Page No.

685 1 of 1

# MAKE CHECKS PAYABLE TO:

Betty Jane Horning, Collector Town of Mansfield 7691 Toad Hollow Rd Little Valley, NY 14755 716-938-9360 716-257-9288

#### TO PAY IN PERSON

Monday 9:30AM-3:30PM Thursday 5PM-8PM Saturday 9AM-1PM At Mansfield Town Hall 7691 Toad Hollow Rd

SWIS S/B/L ADDRESS & LEGAL DESCRIPTION & CK DIGIT

55.001-2-32.10 046000 Address: Westmont Ridge Town of: Mansfield Ellicottville Cent School:

NYS Tax & Finance School District Code:

311 - Res vac land Roll Sect. 1 Parcel Acreage: 0.50

Account No.

**Bank Code** 

CNTY 21,300,484 **Estimated State Aid:** 

165,000

TOWN 143,891

PROPERTY TAXPAYER'S BILL OF RIGHTS

Russell Catriona Davie

3088 Balmoral Ave Burlington, Ont, Canada

The Total Assessed Value of this property is:

L7N 1E4

The Uniform Percentage of Value used to establish assessments in your municipality was: 100.00 The assessor estimates the Full Market Value of this property as of July 1, 2015 was: 165,000

If you feel your assessment is too high, you have the right to seek a reduction in the future. For further information, please talk to your assessor or go to www.cattco.org/real\_property. Please note that the period for filing complaints

on the above assessment has passed.

Value Tax Purpose Full Value Estimate Value Exemption Exemption Tax Purpose Full Value Estimate

PROPERTY TAXES		% Change From	Taxable Assessed Value or Units	Rates per \$1000		
Taxing Purpose	Total Tax Levy	Prior Year		or per Unit	Tax Amount	
County Tax - 2017	54,596,538	2.2	165,000.00	12.855235	2,121.11	
Town Tax - 2017	609,801	10.4	165,000.00	5.099040	841.34	
Evil Fire Protection TOTA	AL 24,291	0.0	165,000.00	.525293	86.67	
If 65 or over, and this is your	primary residence, you may be					
eligible for a Sr. Citizen exemption. You must apply by 3/1.						
For more information, call yo	our assessor at 716/307-3959					

PENALTY SCHEDULE	Penalty/Interest	<b>Amount</b>	Total Due	TOTAL TAVECDIE
Due By: 01/31/2017	0.00	3,049.12	3,049.12	TOTAL TAXES DUE
02/28/2017	30.49	3,049.12	3,079.61	
03/31/2017	60.98	3,049.12	3,110.10	

\$3,049.12

Apply For Third Party Notification By: 11/01/2017

#### CHECK BOX [ ] AND RETURN ENTIRE BILL FOR RECEIPT

Bill No. 000754 2017 TOWN & COUNTY TAXES 046000 55.001-2-32.10 RECEIVER'S STUB Mansfield Town of: Pay By: 01/31/2017 **Bank Code** 0.00 3.049.12 3.049.12 School: Ellicottville Cent 02/28/2017 30.49 3,049.12 3,079.61 Property Address: TOTAL TAXES DUE Westmont Ridge 3,049.12 03/31/2017 60.98 3,110.10 \$3,049.12

Russell Catriona Davie 3088 Balmoral Ave Burlington, Ont, Canada L7N 1E4



\* For Fiscal Year 01/01/2017 to 12/31/2017

\* Warrant Date 01/01/2017

Bill No. Sequence No. Page No.

000755 686 1 of 1

MAKE CHECKS PAYABLE TO:

Betty Jane Horning, Collector Town of Mansfield 7691 Toad Hollow Rd Little Valley, NY 14755 716-938-9360 716-257-9288

#### TO PAY IN PERSON

Monday 9:30AM-3:30PM Thursday 5PM-8PM Saturday 9AM-1PM At Mansfield Town Hall 7691 Toad Hollow Rd

# SWIS S/B/L ADDRESS & LEGAL DESCRIPTION & CK DIGIT

54.001-3-3.2 046000

Address: 6240 Toad Hollow Rd

Town of: Mansfield Catt-LV Central School:

NYS Tax & Finance School District Code:

270 - Mfg housing Roll Sect. 1

Parcel Acreage: Account No.

1.35

43,800

100.00

43,800

**Bank Code** 

**Estimated State Aid:** 

CNTY 21,300,484

TOWN 143,891

PROPERTY TAXPAYER'S BILL OF RIGHTS

Rutherford David P II

6240 Toad Hollow Rd Little Valley, NY 14755

The Total Assessed Value of this property is:

For more information, call your assessor at 716/307-3959

The Uniform Percentage of Value used to establish assessments in your municipality was:

The assessor estimates the Full Market Value of this property as of July 1, 2015 was:

If you feel your assessment is too high, you have the right to seek a reduction in the future. For further information, please talk to your assessor or go to www.cattco.org/real\_property. Please note that the period for filing complaints on the above assessment has passed.

Value Tax Purpose Full Value Estimate Value Exemption Exemption Tax Purpose Full Value Estimate

PROPERTY TAXES <u>Taxing Purpose</u>	Total Tax Levy	% Change From <u>Prior Year</u>	Taxable Assessed Value or Units	Rates per \$1000 or per Unit	Tax Amount	
County Tax - 2017	54,596,538	2.2	43,800.00	12.855235	563.06	
Town Tax - 2017	609,801	10.4	43,800.00	5.099040	223.34	
School Relevy					222.36	
L.v. Fire Protection TOTAL	21,500	0.0	43,800.00	.696210	30.49	
If 65 or over, and this is your primary residence, you may be						
eligible for a Sr. Citizen exemption	n. You must apply by 3/1.					

Property description(s): 65 04 07

SCHEDULE	renaity/interest	<u>Amount</u>	Total Due
1/31/2017	0.00	1,039.25	1,039.25
2/28/2017	10.39	1,039.25	1,049.64
3/31/2017	20.79	1,039.25	1,060.04
	<b>1/31/2017</b> 2/28/2017	1/31/2017 0.00 2/28/2017 10.39	1/31/2017         0.00         1,039.25           2/28/2017         10.39         1,039.25

TOTAL TAXES DUE

\$1,039.25

000755

\$1,039.25

Apply For Third Party Notification By: 11/01/2017

### CHECK BOX [ ] AND RETURN ENTIRE BILL FOR RECEIPT

Bill No. 2017 TOWN & COUNTY TAXES 046000 54.001-3-3.2 RECEIVER'S STUB Mansfield Town of: Pay By: 01/31/2017 **Bank Code** 0.00 1.039.25 1.039.25 School: Catt-LV Central 02/28/2017 10.39 1,039.25 1,049.64 Property Address: 6240 Toad Hollow Rd TOTAL TAXES DUE 03/31/2017 20.79 1,039.25 1,060.04

Rutherford David P II 6240 Toad Hollow Rd Little Valley, NY 14755



\* For Fiscal Year 01/01/2017 to 12/31/2017

\* Warrant Date 01/01/2017

Bill No. Sequence No.

000756 687

Page No.

1 of 1

# MAKE CHECKS PAYABLE TO:

Betty Jane Horning, Collector Town of Mansfield 7691 Toad Hollow Rd Little Valley, NY 14755 716-938-9360 716-257-9288

#### TO PAY IN PERSON

Monday 9:30AM-3:30PM Thursday 5PM-8PM Saturday 9AM-1PM At Mansfield Town Hall 7691 Toad Hollow Rd

SWIS S/B/L ADDRESS & LEGAL DESCRIPTION & CK DIGIT

45.018-1-36 046000

Address: 6648 Toad Hollow Rd

Town of: Mansfield Catt-LV Central School:

NYS Tax & Finance School District Code:

33,000

100.00

33,000

260 - Seasonal res Roll Sect. 1

2.86

Parcel Acreage: Account No.

**Estimated State Aid:** 

**Bank Code** 

CNTY 21,300,484

TOWN 143,891

Rutledge Sharon J 2 Crowell Ct

Rutledge John

Tonawanda, NY 14150

PROPERTY TAXPAYER'S BILL OF RIGHTS

The Total Assessed Value of this property is:

The Uniform Percentage of Value used to establish assessments in your municipality was:

The assessor estimates the Full Market Value of this property as of July 1, 2015 was:

If you feel your assessment is too high, you have the right to seek a reduction in the future. For further information, please talk to your assessor or go to www.cattco.org/real\_property. Please note that the period for filing complaints

on the above assessment has passed.

For more information, call your assessor at 716/307-3959

Value Tax Purpose Full Value Estimate Value Exemption Exemption Tax Purpose Full Value Estimate

PROPERTY TAXES			% Change From	Taxable Assessed Value or Units	Rates per \$1000	
Taxing Purpose		Total Tax Levy	Prior Year		or per Unit	Tax Amount
County Tax - 2017		54,596,538	2.2	33,000.00	12.855235	424.22
Town Tax - 2017		609,801	10.4	33,000.00	5.099040	168.27
L.v. Fire Protection	TOTAL	21,500	0.0	33,000.00	.696210	22.97
If 65 or over, and this is your primary residence, you may be						
eligible for a Sr. Citize	en exemption.	You must apply by 3/1.				

Property description(s): 59 04 07

PENALTY SCHEDULE	Penalty/Interest	<b>Amount</b>	Total Due
Due By: 01/31/2017	0.00	615.46	615.46
02/28/2017	6.15	615.46	621.61
03/31/2017	12.31	615.46	627.77

TOTAL TAXES DUE

\$615.46

Apply For Third Party Notification By: 11/01/2017

### CHECK BOX [ ] AND RETURN ENTIRE BILL FOR RECEIPT

Bill No. 000756 2017 TOWN & COUNTY TAXES 046000 RECEIVER'S STUB 45.018-1-36 Mansfield Town of: Pay By: 01/31/2017 **Bank Code** 0.00 615.46 615.46 School: Catt-LV Central 02/28/2017 6.15 615.46 621.61 Property Address: 6648 Toad Hollow Rd TOTAL TAXES DUE 03/31/2017 12.31 615.46 627.77 \$615.46

Rutledge John Rutledge Sharon J 2 Crowell Ct Tonawanda, NY 14150



\* For Fiscal Year 01/01/2017 to 12/31/2017

\* Warrant Date 01/01/2017

Bill No. Sequence No.

000757 688 1 of 1

Page No.

### MAKE CHECKS PAYABLE TO:

Betty Jane Horning, Collector Town of Mansfield 7691 Toad Hollow Rd Little Valley, NY 14755 716-938-9360 716-257-9288

#### TO PAY IN PERSON

Monday 9:30AM-3:30PM Thursday 5PM-8PM Saturday 9AM-1PM At Mansfield Town Hall 7691 Toad Hollow Rd

Rvan Andrew Ryan Laura 800 W Ferry St Unit 4D Buffalo, NY 14222

# SWIS S/B/L ADDRESS & LEGAL DESCRIPTION & CK DIGIT

55.001-1-4.16 046000 Address: 6524 Watson Rd Town of: Mansfield Ellicottville Cent School:

NYS Tax & Finance School District Code:

210 - 1 Family Res Roll Sect. 1 3.27

Parcel Acreage:

Account No.

**Bank Code** 

CNTY 21,300,484 **Estimated State Aid:** 

215,000

100.00

215,000

TOWN 143,891

PROPERTY TAXPAYER'S BILL OF RIGHTS

The Total Assessed Value of this property is:

For more information, call your assessor at 716/307-3959

The Uniform Percentage of Value used to establish assessments in your municipality was: The assessor estimates the Full Market Value of this property as of July 1, 2015 was:

If you feel your assessment is too high, you have the right to seek a reduction in the future. For further information, please talk to your assessor or go to www.cattco.org/real\_property. Please note that the period for filing complaints on the above assessment has passed.

Value Tax Purpose Full Value Estimate Value Exemption Exemption Tax Purpose Full Value Estimate

PROPERTY TAXES <u>Taxing Purpose</u>	Total Tax Levy	% Change From <u>Prior Year</u>	Taxable Assessed Value or Units	Rates per \$1000 or per Unit	Tax Amount
County Tax - 2017	54,596,538	2.2	215,000.00	12.855235	2,763.88
Town Tax - 2017	609,801	10.4	215,000.00	5.099040	1,096.29
Evil Fire Protection TOTAL	24,291	0.0	215,000.00	.525293	112.94
If 65 or over, and this is your primary residence, you may be					
eligible for a Sr. Citizen exemption	You must apply by 3/1				

PENALT	Y SCHEDULE	Penalty/Interest	<u>Amount</u>	Total Due
Due By:	01/31/2017	0.00	3,973.11	3,973.11
	02/28/2017	39.73	3,973.11	4,012.84
	03/31/2017	79.46	3,973.11	4,052.57

TOTAL TAXES DUE

\$3,973.11

Apply For Third Party Notification By: 11/01/2017

### CHECK BOX [ ] AND RETURN ENTIRE BILL FOR RECEIPT

Bill No. 000757 2017 TOWN & COUNTY TAXES 046000 55.001-1-4.16 RECEIVER'S STUB Mansfield Town of: Pay By: 01/31/2017 **Bank Code** 0.00 3.973.11 3.973.11 School: Ellicottville Cent 02/28/2017 39.73 3,973.11 4,012.84 Property Address: 6524 Watson Rd TOTAL TAXES DUE 03/31/2017 79.46 3,973.11 4,052.57 \$3,973.11

Ryan Andrew Ryan Laura 800 W Ferry St Unit 4D Buffalo, NY 14222



\* For Fiscal Year 01/01/2017 to 12/31/2017

Rvan Andrew

800 W Ferry St Unit 4D

Buffalo, NY 14222

Ryan Laura

PROPERTY TAXPAYER'S BILL OF RIGHTS

\* Warrant Date 01/01/2017

Bill No. Sequence No.

000758 689

Page No.

1 of 1

### MAKE CHECKS PAYABLE TO:

Betty Jane Horning, Collector Town of Mansfield 7691 Toad Hollow Rd Little Valley, NY 14755 716-938-9360 716-257-9288

#### TO PAY IN PERSON

Monday 9:30AM-3:30PM Thursday 5PM-8PM Saturday 9AM-1PM At Mansfield Town Hall 7691 Toad Hollow Rd

Town of: Mansfield

55.001-1-4.18

Address: Woodard Rd Ellicottville Cent **School:** 

NYS Tax & Finance School District Code:

SWIS S/B/L ADDRESS & LEGAL DESCRIPTION & CK DIGIT

311 - Res vac land Roll Sect. 1 1.40

Parcel Acreage: Account No. 1130

**Bank Code** 

046000

CNTY 21,300,484 **Estimated State Aid:** 4,500

TOWN 143,891

The Total Assessed Value of this property is:

The Uniform Percentage of Value used to establish assessments in your municipality was: 100.00 The assessor estimates the Full Market Value of this property as of July 1, 2015 was: 4,500

If you feel your assessment is too high, you have the right to seek a reduction in the future. For further information, please talk to your assessor or go to www.cattco.org/real\_property. Please note that the period for filing complaints on the above assessment has passed.

Value Tax Purpose Full Value Estimate Value Exemption Exemption Tax Purpose Full Value Estimate

PROPERTY TAXES		% Change From	Taxable Assessed Value or Units	Rates per \$1000	
Taxing Purpose	Total Tax Levy	Prior Year	Tunuse Tablessed Value of Chills	or per Unit	Tax Amount
County Tax - 2017	54,596,538	2.2	4,500.00	12.855235	57.85
Town Tax - 2017	609,801	10.4	4,500.00	5.099040	22.95
Evil Fire Protection T	OTAL 24,291	0.0	4,500.00	.525293	2.36
If 65 or over, and this is your primary residence, you may be					
eligible for a Sr. Citizen exemption. You must apply by 3/1.					
For more information, call your assessor at 716/307-3959					

PENALTY SCHEDULE	Penalty/Interest	Amount	<b>Total Due</b>	TOTAL TAXES DUE	¢02 1 <i>C</i>
Due By: 01/31/2017	0.00	83.16	83.16	IUIAL IAAES DUE	\$83.16
02/28/2017	0.83	83.16	83.99		
03/31/2017	1.66	83 16	84.82		

Apply For Third Party Notification By: 11/01/2017

#### CHECK BOX [ ] AND RETURN ENTIRE BILL FOR RECEIPT

Bill No. 000758 2017 TOWN & COUNTY TAXES 046000 55.001-1-4.18 RECEIVER'S STUB Mansfield Town of: Pay By: 01/31/2017 **Bank Code** 0.00 83.16 83.16 School: Ellicottville Cent 02/28/2017 0.83 83.16 83.99 Woodard Rd Property Address: TOTAL TAXES DUE 03/31/2017 83.16 84.82 1.66 \$83.16

Ryan Andrew Ryan Laura 800 W Ferry St Unit 4D Buffalo, NY 14222



\* For Fiscal Year 01/01/2017 to 12/31/2017

\* Warrant Date 01/01/2017

Bill No. Sequence No.

000759 690 1 of 1

Page No.

# MAKE CHECKS PAYABLE TO:

Betty Jane Horning, Collector Town of Mansfield 7691 Toad Hollow Rd Little Valley, NY 14755 716-938-9360 716-257-9288

#### TO PAY IN PERSON

Monday 9:30AM-3:30PM Thursday 5PM-8PM Saturday 9AM-1PM At Mansfield Town Hall 7691 Toad Hollow Rd

Ryc Zbigniew J Bedell Betty Ann 1064 Manorwood Dr Burlington Ontario, Canada L7T2I8

# SWIS S/B/L ADDRESS & LEGAL DESCRIPTION & CK DIGIT

46.003-1-21.19 046000 Address: 6507 Plum Creek Rd

Town of: Mansfield Ellicottville Cent School:

NYS Tax & Finance School District Code:

359,000

210 - 1 Family Res Roll Sect. 1 **Parcel Dimensions:** 590.00 X 0.00

Account No.

**Bank Code** 

**Estimated State Aid:** 

CNTY 21,300,484

TOWN 143,891

PROPERTY TAXPAYER'S BILL OF RIGHTS The Total Assessed Value of this property is:

The Uniform Percentage of Value used to establish assessments in your municipality was: 100.00 The assessor estimates the Full Market Value of this property as of July 1, 2015 was: 359,000

If you feel your assessment is too high, you have the right to seek a reduction in the future. For further information, please talk to your assessor or go to www.cattco.org/real\_property. Please note that the period for filing complaints on the above assessment has passed.

For more information, call your assessor at 716/307-3959

Value Tax Purpose Full Value Estimate Value Exemption Exemption Tax Purpose Full Value Estimate

PROPERTY TAXES		% Change From	Taxable Assessed Value or Units	Rates per \$1000		
Taxing Purpose	Total Tax Levy	Prior Year		or per Unit	Tax Amount	
County Tax - 2017	54,596,538	2.2	359,000.00	12.855235	4,615.03	
Town Tax - 2017	609,801	10.4	359,000.00	5.099040	1,830.56	
Evil Fire Protection TOTAL	24,291	0.0	359,000.00	.525293	188.58	
If 65 or over, and this is your primary residence, you may be						
eligible for a Sr. Citizen exemption. You must apply by 3/1.						

Property description(s): 03 04 07 Lot 14 Plum Creek N

Penalty/Interest	<b>Amount</b>	Total Due
0.00	6,634.17	6,634.17
66.34	6,634.17	6,700.51
132.68	6,634.17	6,766.85
	<b>0.00</b> 66.34	0.00     6,634.17       66.34     6,634.17

TOTAL TAXES DUE

\$6,634.17

Apply For Third Party Notification By: 11/01/2017

#### CHECK BOX [ ] AND RETURN ENTIRE BILL FOR RECEIPT

Bill No. 000759 2017 TOWN & COUNTY TAXES 046000 46.003-1-21.19 RECEIVER'S STUB Mansfield Town of: Pay By: 01/31/2017 **Bank Code** 0.00 6,634.17 6,634.17 School: Ellicottville Cent 02/28/2017 66.34 6,634.17 6,700.51 Property Address: 6507 Plum Creek Rd TOTAL TAXES DUE 03/31/2017 132.68 6,634.17 6,766.85 \$6,634.17

Ryc Zbigniew J Bedell Betty Ann 1064 Manorwood Dr Burlington Ontario, Canada L7T2I8



\* For Fiscal Year 01/01/2017 to 12/31/2017

\* Warrant Date 01/01/2017

Bill No. Sequence No. Page No.

000760 691 1 of 1

#### MAKE CHECKS PAYABLE TO: TO PAY IN PERSON

Betty Jane Horning, Collector Town of Mansfield 7691 Toad Hollow Rd Little Valley, NY 14755 716-938-9360 716-257-9288

Monday 9:30AM-3:30PM Thursday 5PM-8PM Saturday 9AM-1PM At Mansfield Town Hall 7691 Toad Hollow Rd

Sadoff Stephen Sadoff Kathleen 655 West Delevan Ave Buffalo, NY 14222

# SWIS S/B/L ADDRESS & LEGAL DESCRIPTION & CK DIGIT

46.001-1-24.2 046000

Address: Ellicottville-Maple Rd

Town of: Mansfield Ellicottville Cent School:

NYS Tax & Finance School District Code:

15,200

100.00

15,200

311 - Res vac land Roll Sect. 1

4.45

Parcel Acreage:

**Estimated State Aid:** 

Account No.

**Bank Code** 

CNTY 21,300,484

TOWN 143,891

### PROPERTY TAXPAYER'S BILL OF RIGHTS

The Total Assessed Value of this property is:

The Uniform Percentage of Value used to establish assessments in your municipality was: The assessor estimates the Full Market Value of this property as of July 1, 2015 was:

If you feel your assessment is too high, you have the right to seek a reduction in the future. For further information, please talk to your assessor or go to www.cattco.org/real\_property. Please note that the period for filing complaints on the above assessment has passed.

Value Tax Purpose Full Value Estimate Value Exemption Exemption Tax Purpose Full Value Estimate

PROPERTY TAX	<u>ES</u>		% Change From	Taxable Assessed Value or Units	Rates per \$1000	
Taxing Purpose		Total Tax Levy	Prior Year		<u>or per Unit</u>	Tax Amount
County Tax - 2017		54,596,538	2.2	15,200.00	12.855235	195.40
Town Tax - 2017		609,801	10.4	15,200.00	5.099040	77.51
School Relevy						140.35
Fire	TOTAL	55,000	1.0	15,200.00	1.249200	18.99
If 65 or over, and this is your primary residence, you may be						
eligible for a Sr. Citizen exemption. You must apply by 3/1.						
For more information, call your assessor at 716/307-3959						

Property description(s): 21 4 7

PENALTY SCHEDULE	renaity/interest	Amount	1 otai Due
Due By: 01/31/2017	0.00	432.25	432.25
02/28/2017	4.32	432.25	436.57
03/31/2017	8.65	432.25	440.90

TOTAL TAXES DUE

\$432.25

Apply For Third Party Notification By: 11/01/2017

### CHECK BOX [ ] AND RETURN ENTIRE BILL FOR RECEIPT

Bill No. 000760 2017 TOWN & COUNTY TAXES 046000 46.001-1-24.2 RECEIVER'S STUB Mansfield Town of: Pay By: 01/31/2017 **Bank Code** 0.00 432.25 432.25 School: Ellicottville Cent 02/28/2017 4.32 432.25 436.57 Property Address: Ellicottville-Maple Rd TOTAL TAXES DUE 440.90 03/31/2017 432.25 8.65 \$432.25

Sadoff Stephen Sadoff Kathleen 655 West Delevan Ave Buffalo, NY 14222



\* For Fiscal Year 01/01/2017 to 12/31/2017

\* Warrant Date 01/01/2017

Bill No. Sequence No.

000761 692 1 of 1

Roll Sect. 1

Page No.

#### MAKE CHECKS PAYABLE TO:

Betty Jane Horning, Collector Town of Mansfield 7691 Toad Hollow Rd Little Valley, NY 14755 716-938-9360 716-257-9288

#### TO PAY IN PERSON

Monday 9:30AM-3:30PM Thursday 5PM-8PM Saturday 9AM-1PM At Mansfield Town Hall 7691 Toad Hollow Rd

Salamanca Conserv Club Attn: Ted Robinson Sr 4345 Rte 353 Salamanca, NY 14779

# SWIS S/B/L ADDRESS & LEGAL DESCRIPTION & CK DIGIT

04600054.002-1-11.1Address:7956 Dublin RdTown of:MansfieldSchool:Catt-LV Central

NYS Tax & Finance School District Code:

534 - Social org.

52,500

Parcel Acreage: 9.55

Account No. 0353

**Bank Code** 

**Estimated State Aid:** 

CNTY 21,300,484

TOWN 143,891

PROPERTY TAXPAYER'S BILL OF RIGHTS

The Uniform Percentage of Value used to est

For more information, call your assessor at 716/307-3959

The **Uniform Percentage of Value** used to establish assessments in your municipality was: 100.00

The assessor estimates the **Full Market Value** of this property **as of July 1, 2015 was:** 52,500

If you feel your assessment is too high, you have the right to seek a reduction in the future. For further information, please talk to your assessor or go to www.cattco.org/real\_property. Please note that the period for filing complaints on the above assessment has passed.

<u>Exemption</u> <u>Value</u> <u>Tax Purpose</u> <u>Full Value Estimate</u> <u>Exemption</u> <u>Value</u> <u>Tax Purpose</u> <u>Full Value Estimate</u>

PROPERTY TAXES			% Change From	Taxable Assessed Value or Units	Rates per \$1000	
Taxing Purpose		Total Tax Levy	Prior Year	Tunus Tabbesseu Vuide 62 Cinus	or per Unit	Tax Amount
County Tax - 2017		54,596,538	2.2	52,500.00	12.855235	674.90
Town Tax - 2017		609,801	10.4	52,500.00	5.099040	267.70
L.v. Fire Protection	TOTAL	21,500	0.0	52,500.00	.696210	36.55
If 65 or over, and this is your primary residence, you may be						
eligible for a Sr. Citize	en exemption.	You must apply by 3/1.				

Property description(s): 34 04 07

Penalty/Interest	<u>Amount</u>	Total Due
0.00	979.15	979.15
9.79	979.15	988.94
19.58	979.15	998.73
	<b>0.00</b> 9.79	<b>0.00 979.15</b> 9.79 979.15

TOTAL TAXES DUE

\$979.15

Apply For Third Party Notification By: 11/01/2017

Taxes paid by \_\_\_\_\_CA CI

# CHECK BOX [ ] AND RETURN ENTIRE BILL FOR RECEIPT

Bill No. 000761 2017 TOWN & COUNTY TAXES 046000 54.002-1-11.1 RECEIVER'S STUB Mansfield Town of: Pay By: 01/31/2017 **Bank Code** 0.00 979.15 979.15 School: Catt-LV Central 02/28/2017 9.79 979.15 988.94 Property Address: 7956 Dublin Rd TOTAL TAXES DUE 979.15 03/31/2017 19.58 998.73 \$979.15

Salamanca Conserv Club Attn: Ted Robinson Sr 4345 Rte 353 Salamanca, NY 14779



\* For Fiscal Year 01/01/2017 to 12/31/2017

\* Warrant Date 01/01/2017

Bill No. Sequence No.

2.44

000762 693 1 of 1

Page No.

#### MAKE CHECKS PAYABLE TO:

Betty Jane Horning, Collector Town of Mansfield 7691 Toad Hollow Rd Little Valley, NY 14755 716-938-9360 716-257-9288

#### TO PAY IN PERSON

Monday 9:30AM-3:30PM Thursday 5PM-8PM Saturday 9AM-1PM At Mansfield Town Hall 7691 Toad Hollow Rd

SWIS S/B/L ADDRESS & LEGAL DESCRIPTION & CK DIGIT

37.003-1-52.2 046000

Address: 7733 Otto-Maples Rd

Town of: Mansfield Ellicottville Cent School:

NYS Tax & Finance School District Code:

270 - Mfg housing Roll Sect. 1

Parcel Acreage: Account No.

**Bank Code** 

**Estimated State Aid:** 

55,000

100.00

55,000

CNTY 21,300,484

TOWN 143,891

PROPERTY TAXPAYER'S BILL OF RIGHTS

Sanders Glenn E

Sanders Kay E 7733 Otto-Maples Rd

The Total Assessed Value of this property is:

The Uniform Percentage of Value used to establish assessments in your municipality was:

Little Valley, NY 14755

The assessor estimates the Full Market Value of this property as of July 1, 2015 was:

If you feel your assessment is too high, you have the right to seek a reduction in the future. For further information, please talk to your assessor or go to www.cattco.org/real\_property. Please note that the period for filing complaints on the above assessment has passed.

Value Tax Purpose Full Value Estimate Value Exemption Exemption Tax Purpose Full Value Estimate 8,250 COUNTY/TOWN Vet War Ct 8,250

PROPERTY TAXES <u>Taxing Purpose</u>	<u>S</u>	Total Tax Levy	% Change From <u>Prior Year</u>	Taxable Assessed Value or Units	Rates per \$1000 or per Unit	Tax Amount
County Tax - 2017		54,596,538	2.2	46,750.00	12.855235	600.98
Town Tax - 2017		609,801	10.4	46,750.00	5.099040	238.38
Fire	TOTAL	55,000	1.0	55,000.00	1.249200	68.71
If 65 or over, and this is your primary residence, you may be						

eligible for a Sr. Citizen exemption. You must apply by 3/1. For more information, call your assessor at 716/307-3959

Property description(s): 52 04 07

PENALTY SCHEDULE	Penalty/Interest Amount		<b>Total Due</b>	
Due By: 01/31/2017	0.00	908.07	908.07	T
02/28/2017	9.08	908.07	917.15	
03/31/2017	18.16	908.07	926.23	

OTAL TAXES DUE

\$908.07

Apply For Third Party Notification By: 11/01/2017

#### CHECK BOX [ ] AND RETURN ENTIRE BILL FOR RECEIPT

Bill No. 000762 2017 TOWN & COUNTY TAXES 046000 37.003-1-52.2 RECEIVER'S STUB Mansfield Town of: Pay By: 01/31/2017 **Bank Code** 0.00 908.07 908.07 School: Ellicottville Cent 02/28/2017 9.08 908.07 917.15 Property Address: 7733 Otto-Maples Rd TOTAL TAXES DUE 03/31/2017 18.16 908.07 926.23 \$908.07

Sanders Glenn E Sanders Kay E 7733 Otto-Maples Rd Little Valley, NY 14755



\* For Fiscal Year 01/01/2017 to 12/31/2017

\* Warrant Date 01/01/2017

Bill No. Sequence No.

000763

Page No.

694 1 of 1

#### MAKE CHECKS PAYABLE TO:

Betty Jane Horning, Collector Town of Mansfield 7691 Toad Hollow Rd Little Valley, NY 14755 716-938-9360 716-257-9288

#### TO PAY IN PERSON

Monday 9:30AM-3:30PM Thursday 5PM-8PM Saturday 9AM-1PM At Mansfield Town Hall 7691 Toad Hollow Rd

SWIS S/B/L ADDRESS & LEGAL DESCRIPTION & CK DIGIT

54.001-3-25.2 046000

Address: 8976 New Albion Rd

Town of: Mansfield Catt-LV Central School:

NYS Tax & Finance School District Code:

210 - 1 Family Res Roll Sect. 1 **Parcel Dimensions:** 

209.00 X 204.20

Account No.

**Bank Code** 

CNTY 21,300,484 **Estimated State Aid:** 

238,300

100.00

238,300

TOWN 143,891

PROPERTY TAXPAYER'S BILL OF RIGHTS

Savidge Jennifer M

Little Valley, NY 14755

Savidge Wayde L 8976 New Albion Rd

The Total Assessed Value of this property is:

The Uniform Percentage of Value used to establish assessments in your municipality was: The assessor estimates the Full Market Value of this property as of July 1, 2015 was:

If you feel your assessment is too high, you have the right to seek a reduction in the future. For further information, please talk to your assessor or go to www.cattco.org/real\_property. Please note that the period for filing complaints

on the above assessment has passed.

For more information, call your assessor at 716/307-3959

Value Tax Purpose Full Value Estimate Value Exemption Exemption Tax Purpose Full Value Estimate

PROPERTY TAXES  Taxing Purpose	Total Tax Levy	% Change From <u>Prior Year</u>	<b>Taxable Assessed Value or Units</b>	Rates per \$1000 or per Unit	Tax Amount
County Tax - 2017	54,596,538	2.2	238,300.00	12.855235	3,063.40
Town Tax - 2017	609,801	10.4	238,300.00	5.099040	1,215.10
L.v. Fire Protection TOTAL	21,500	0.0	238,300.00	.696210	165.91
If 65 or over, and this is your primary residence, you may be					
eligible for a Sr. Citizen exemption.	You must apply by 3/1.				

PENALTY SCHEDULE	Penalty/Interest	<b>Amount</b>	Total Due	
Due By: 01/31/2017	0.00	4,444.41	4,444.41	
02/28/2017	44.44	4,444.41	4,488.85	
03/31/2017	88.89	4,444.41	4,533.30	

TOTAL TAXES DUE

\$4,444.41

000763

### CHECK BOX [ ] AND RETURN ENTIRE BILL FOR RECEIPT

2017 TOWN & COUNTY TAXES RECEIVER'S STUB Mansfield Town of: Pay By: 01/31/2017 0.00 4,444.41 School: Catt-LV Central Property Address: 8976 New Albion Rd

4.444.41 02/28/2017 44.44 4,444.41 4,488.85 03/31/2017 88.89 4,444.41 4,533.30

TOTAL TAXES DUE \$4,444.41

046000 54.001-3-25.2

Bill No.

**Bank Code** 

Savidge Jennifer M Savidge Wayde L 8976 New Albion Rd Little Valley, NY 14755



Apply For Third Party Notification By: 11/01/2017

\* For Fiscal Year 01/01/2017 to 12/31/2017

\* Warrant Date 01/01/2017

Bill No. Sequence No.

000765

Page No.

695 1 of 1

# MAKE CHECKS PAYABLE TO:

Betty Jane Horning, Collector Town of Mansfield 7691 Toad Hollow Rd Little Valley, NY 14755 716-938-9360 716-257-9288

#### TO PAY IN PERSON

Monday 9:30AM-3:30PM Thursday 5PM-8PM Saturday 9AM-1PM At Mansfield Town Hall 7691 Toad Hollow Rd

Ellicottville Cent School: NYS Tax & Finance School District Code:

219,500

100.00

219,500

SWIS S/B/L ADDRESS & LEGAL DESCRIPTION & CK DIGIT

240 - Rural res

37.003-1-23.2

Mansfield

7081 Plato Rd

Roll Sect. 1

Parcel Acreage:

26.00

Account No. 1086

**Bank Code** 

046000

Address:

Town of:

**Estimated State Aid:** 

CNTY 21,300,484

TOWN 143,891

PROPERTY TAXPAYER'S BILL OF RIGHTS

Schaab Richard

Schaab Elizabeth 3012 Love Rd

Grand Island, NY 14072

The Total Assessed Value of this property is:

The Uniform Percentage of Value used to establish assessments in your municipality was:

The assessor estimates the Full Market Value of this property as of July 1, 2015 was:

If you feel your assessment is too high, you have the right to seek a reduction in the future. For further information, please talk to your assessor or go to www.cattco.org/real\_property. Please note that the period for filing complaints

on the above assessment has passed.

For more information, call your assessor at 716/307-3959

Value Tax Purpose Full Value Estimate Value Exemption Exemption Tax Purpose Full Value Estimate

PROPERTY TAXE Taxing Purpose	<u>S</u>	Total Tax Levy	% Change From <u>Prior Year</u>	Taxable Assessed Value or Units	Rates per \$1000 or per Unit	Tax Amount
County Tax - 2017		54,596,538	2.2	219,500.00	12.855235	2,821.72
Town Tax - 2017		609,801	10.4	219,500.00	5.099040	1,119.24
Fire	TOTAL	55,000	1.0	219,500.00	1.249200	274.20
If 65 or over, and this is your primary residence, you may be						
eligible for a Sr. Citizen exemption. You must apply by 3/1.						

Property description(s): 08 04 07

PENALTY SCHEDULE	Penalty/Interest	<u>Amount</u>	Total Due
Due By: 01/31/2017	0.00	4,215.16	4,215.16
02/28/2017	42.15	4,215.16	4,257.31
03/31/2017	84.30	4,215.16	4,299.46

TOTAL TAXES DUE

\$4,215.16

Apply For Third Party Notification By: 11/01/2017

Mansfield

Ellicottville Cent

7081 Plato Rd

CHECK BOX [ ] AND RETURN ENTIRE BILL FOR RECEIPT

2017 TOWN & COUNTY TAXES RECEIVER'S STUB

03/31/2017

Pay By: 01/31/2017 0.00 4.215.16 02/28/2017 42.15 4,215.16

84.30

4,215,16 4,257.31 4,215.16 4,299.46

Bill No. 000765 046000 37.003-1-23.2

**Bank Code** 

TOTAL TAXES DUE

\$4,215.16

Schaab Richard Schaab Elizabeth 3012 Love Rd Grand Island, NY 14072

Town of:

School:

Property Address:



\* For Fiscal Year 01/01/2017 to 12/31/2017

\* Warrant Date 01/01/2017

Bill No. Sequence No.

000766

Page No.

696 1 of 1

# MAKE CHECKS PAYABLE TO:

Betty Jane Horning, Collector Town of Mansfield 7691 Toad Hollow Rd Little Valley, NY 14755 716-938-9360 716-257-9288

#### TO PAY IN PERSON

Monday 9:30AM-3:30PM Thursday 5PM-8PM Saturday 9AM-1PM At Mansfield Town Hall 7691 Toad Hollow Rd

SWIS S/B/L ADDRESS & LEGAL DESCRIPTION & CK DIGIT

45.003-1-21 046000

Address: 6905 W Hill Rd (Off)

Town of: Mansfield Catt-LV Central School:

NYS Tax & Finance School District Code:

323 - Vacant rural Roll Sect. 1

Parcel Acreage: 248.77

Account No. 0356

**Bank Code** 

CNTY 21,300,484 **Estimated State Aid:** 

75,000

100.00

TOWN 143,891

PROPERTY TAXPAYER'S BILL OF RIGHTS

Schaub Garv F

Schaub Francis R 8 Colonial Manor Ct

West Seneca, NY 14224

The Total Assessed Value of this property is:

The Uniform Percentage of Value used to establish assessments in your municipality was:

The assessor estimates the Full Market Value of this property as of July 1, 2015 was: 75,000 If you feel your assessment is too high, you have the right to seek a reduction in the future. For further information, please talk to your assessor or go to www.cattco.org/real\_property. Please note that the period for filing complaints

on the above assessment has passed.

Value Tax Purpose Full Value Estimate Value Full Value Estimate Exemption Exemption Tax Purpose 700 COUNTY/TOWN CO/TOWN/SCH Vet C/t Ag Dist

PROPERTY TAXES <u>Taxing Purpose</u>	<u>S</u>	Total Tax Levy	% Change From <u>Prior Year</u>	<b>Taxable Assessed Value or Units</b>	Rates per \$1000 or per Unit	Tax Amount
County Tax - 2017		54,596,538	2.2	74,300.00	12.855235	955.14
Town Tax - 2017		609,801	10.4	74,300.00	5.099040	378.86
L.v. Fire Protection	TOTAL	21,500	0.0	75,000.00	.696210	52.22
If 65 or over, and this is your primary residence, you may be						

eligible for a Sr. Citizen exemption. You must apply by 3/1. For more information, call your assessor at 716/307-3959

MAY BE SUBJECT TO PAYMENT UNDER AG DIST LAW UNTIL 2020

Property description(s): 66/67 04 07 Life Use

Mansfield

Catt-LV Central

6905 W Hill Rd (Off)

SCHEDULE	Penalty/Interest	<u>ty/Interest</u> <u>Amount</u> <u>Tota</u>	
1/31/2017	0.00	1,386.22	1,386.22
2/28/2017	13.86	1,386.22	1,400.08
3/31/2017	27.72	1,386.22	1,413.94
	<b>1/31/2017</b> 2/28/2017	<b>1/31/2017 0.00</b> 2/28/2017 13.86	1/31/2017         0.00         1,386.22           2/28/2017         13.86         1,386.22

TOTAL TAXES DUE

\$1,386.22

Apply For Third Party Notification By: 11/01/2017

CHECK BOX [ ] AND RETURN ENTIRE BILL FOR RECEIPT

2017 TOWN & COUNTY TAXES RECEIVER'S STUB

Pay By: 01/31/2017 0.00 1.386.22 1,386,22 02/28/2017 13.86 1,386.22 03/31/2017 27.72 1,386.22

1,400.08 1,413.94

Bill No. 000766 046000 45.003-1-21

**Bank Code** 

TOTAL TAXES DUE

\$1,386.22

Schaub Gary F Schaub Francis R 8 Colonial Manor Ct West Seneca, NY 14224

Town of:

School:

Property Address:



\* For Fiscal Year 01/01/2017 to 12/31/2017

Bill No. Sequence No.

000767 697

Page No.

1 of 1

\* Warrant Date 01/01/2017

#### MAKE CHECKS PAYABLE TO:

Betty Jane Horning, Collector Town of Mansfield 7691 Toad Hollow Rd Little Valley, NY 14755 716-938-9360 716-257-9288

#### TO PAY IN PERSON

Monday 9:30AM-3:30PM Thursday 5PM-8PM Saturday 9AM-1PM At Mansfield Town Hall 7691 Toad Hollow Rd

Schaub Garv F Schaub Francis R 8 Colonial Manor Ct West Seneca, NY 14224

# SWIS S/B/L ADDRESS & LEGAL DESCRIPTION & CK DIGIT

45.003-1-22 046000

Address: 6905 W Hill Rd (Off)

Town of: Mansfield Catt-LV Central School:

NYS Tax & Finance School District Code:

135,000

100.00

135,000

240 - Rural res Roll Sect. 1

Parcel Acreage: 142.60

Account No. 0357

**Estimated State Aid:** 

**Bank Code** 

CNTY 21,300,484

TOWN 143,891

### PROPERTY TAXPAYER'S BILL OF RIGHTS

The Total Assessed Value of this property is:

The Uniform Percentage of Value used to establish assessments in your municipality was:

The assessor estimates the Full Market Value of this property as of July 1, 2015 was:

If you feel your assessment is too high, you have the right to seek a reduction in the future. For further information, please talk to your assessor or go to www.cattco.org/real\_property. Please note that the period for filing complaints on the above assessment has passed.

Value Tax Purpose Full Value Estimate Value Exemption Exemption Tax Purpose Full Value Estimate Ag Dist 15,603 CO/TOWN/SCH 15,603

PROPERTY TAXES <u>Taxing Purpose</u>	Total Tax Levy	% Change From <u>Prior Year</u>	Taxable Assessed Value or Units	Rates per \$1000 or per Unit	Tax Amount
County Tax - 2017	54,596,538	2.2	119,397.00	12.855235	1,534.88
Town Tax - 2017	609,801	10.4	119,397.00	5.099040	608.81
L.v. Fire Protection TOTAL	21,500	0.0	135,000.00	.696210	93.99
If 65 or over, and this is your primary residence, you may be					
eligible for a Sr. Citizen exemption	1. You must apply by 3/1.				

MAY BE SUBJECT TO PAYMENT UNDER AG DIST LAW UNTIL 2020

For more information, call your assessor at 716/307-3959

Property description(s): 67/68 04 07

Penaity/Interest	<u>Amount</u>	<u> 1 otai Due</u>
0.00	2,237.68	2,237.68
22.38	2,237.68	2,260.06
44.75	2,237.68	2,282.43
	<b>0.00</b> 22.38	0.00     2,237.68       22.38     2,237.68

TOTAL TAXES DUE

\$2,237.68

000767

\$2,237.68

45.003-1-22

TOTAL TAXES DUE

Bill No.

046000

**Bank Code** 

Apply For Third Party Notification By: 11/01/2017

### CHECK BOX [ ] AND RETURN ENTIRE BILL FOR RECEIPT

2017 TOWN & COUNTY TAXES RECEIVER'S STUB Mansfield Town of: Pay By: 01/31/2017 School: Catt-LV Central Property Address: 6905 W Hill Rd (Off)

0.00 2,237,68 2,237.68 02/28/2017 22.38 2,237.68 2,260.06 03/31/2017 44.75 2,282.43 2.237.68



\* For Fiscal Year 01/01/2017 to 12/31/2017

\* Warrant Date 01/01/2017

Bill No. Sequence No.

000768 698 1 of 1

Page No.

#### **MAKE CHECKS PAYABLE TO:**

Betty Jane Horning, Collector Town of Mansfield 7691 Toad Hollow Rd Little Valley, NY 14755 716-938-9360 716-257-9288

#### TO PAY IN PERSON

Monday 9:30AM-3:30PM Thursday 5PM-8PM Saturday 9AM-1PM At Mansfield Town Hall 7691 Toad Hollow Rd SWIS S/B/L ADDRESS & LEGAL DESCRIPTION & CK DIGIT

04600045.003-1-25.2Address:W Hill RdTown of:MansfieldSchool:Catt-LV Central

NYS Tax & Finance School District Code:

314 - Rural vac<10 **Roll Sect.** 1

8.10

Parcel Acreage: Account No. 1029

Account No. 1029

Bank Code

**Estimated State Aid:** CNTY 21,300,484

3,300

100.00

TOWN 143,891

PROPERTY TAXPAYER'S BILL OF RIGHTS

Schaub Garv F

Schaub Francis R 8 Colonial Manor Ct

West Seneca, NY 14224

The Total Assessed Value of this property is:

The **Uniform Percentage of Value** used to establish assessments in your municipality was:

The assessor estimates the **Full Market Value** of this property **as of July 1, 2015 was:** 

The assessor estimates the **Full Market Value** of this property **as of July 1, 2015 was:** 3,300

If you feel your assessment is too high, you have the right to seek a reduction in the future. For further information, please talk to your assessor or go to www.cattco.org/real\_property. Please note that the period for filing complaints

on the above assessment has passed.

 Exemption
 Value
 Tax Purpose
 Full Value Estimate
 Exemption
 Value
 Tax Purpose
 Full Value Estimate

 Ag Dist
 252 CO/TOWN/SCH
 252

PROPERTY TAXES			% Change From	Taxable Assessed Value or Units	Rates per \$1000	
Taxing Purpose		Total Tax Levy	Prior Year		or per Unit	Tax Amount
County Tax - 2017		54,596,538	2.2	3,048.00	12.855235	39.18
Town Tax - 2017		609,801	10.4	3,048.00	5.099040	15.54
L.v. Fire Protection	TOTAL	21,500	0.0	3,300.00	.696210	2.30
If 65 or over, and this is your primary residence, you may be						
eligible for a Sr. Citizen exemption. You must apply by 3/1						

MAY BE SUBJECT TO PAYMENT UNDER AG DIST LAW UNTIL 2020

For more information, call your assessor at 716/307-3959

Property description(s): 68 04 07 Ff 75.0

PENALTY SCHEDULE	Penalty/Interest	<u>Amount</u>	Total Due
Due By: 01/31/2017	0.00	57.02	57.02
02/28/2017	0.57	57.02	57.59
03/31/2017	1.14	57.02	58.16

TOTAL TAXES DUE

\$57.02

Apply For Third Party Notification By: 11/01/2017

Taxes paid by\_\_\_\_\_\_CA CF

CHECK BOX [ ] AND RETURN ENTIRE BILL FOR RECEIPT

Bill No. 000768 2017 TOWN & COUNTY TAXES 046000 45.003-1-25.2 RECEIVER'S STUB Mansfield Town of: 57.02 Bank Code Pay By: 01/31/2017 0.00 57.02 School: Catt-LV Central 02/28/2017 0.57 57.02 57.59 Property Address: W Hill Rd TOTAL TAXES DUE 03/31/2017 1.14 57.02 58.16 \$57.02



\* For Fiscal Year 01/01/2017 to 12/31/2017

\* Warrant Date 01/01/2017

Bill No. Sequence No.

000769 699

Page No. 1 of 1

#### MAKE CHECKS PAYABLE TO:

Betty Jane Horning, Collector Town of Mansfield 7691 Toad Hollow Rd Little Valley, NY 14755 716-938-9360 716-257-9288

#### TO PAY IN PERSON

Monday 9:30AM-3:30PM Thursday 5PM-8PM Saturday 9AM-1PM At Mansfield Town Hall 7691 Toad Hollow Rd

# SWIS S/B/L ADDRESS & LEGAL DESCRIPTION & CK DIGIT

45.003-1-25.5 046000 Address: West Hill Rd Town of: Mansfield Catt-LV Central School:

NYS Tax & Finance School District Code:

311 - Res vac land Roll Sect. 1

Parcel Acreage: 61.20 Account No.

**Bank Code** 

CNTY 21,300,484 **Estimated State Aid:** 

40,100

TOWN 143,891

PROPERTY TAXPAYER'S BILL OF RIGHTS

Schaub Garv F

Schaub Francis R 8 Colonial Manor Ct

West Seneca, NY 14224

The Total Assessed Value of this property is:

The Uniform Percentage of Value used to establish assessments in your municipality was: 100.00 The assessor estimates the Full Market Value of this property as of July 1, 2015 was: 40,100

If you feel your assessment is too high, you have the right to seek a reduction in the future. For further information, please talk to your assessor or go to www.cattco.org/real\_property. Please note that the period for filing complaints

on the above assessment has passed.

For more information, call your assessor at 716/307-3959

Value Tax Purpose Full Value Estimate Value Exemption Exemption Tax Purpose Full Value Estimate Ag Dist 4,315 CO/TOWN/SCH 4,315

PROPERTY TAXES		% Change From	Taxable Assessed Value or Units	Rates per \$1000		
Taxing Purpose	Total Tax Levy	Prior Year		or per Unit	Tax Amount	
County Tax - 2017	54,596,538	2.2	35,785.00	12.855235	460.02	
Town Tax - 2017	609,801	10.4	35,785.00	5.099040	182.47	
L.v. Fire Protection TC	OTAL 21,500	0.0	40,100.00	.696210	27.92	
If 65 or over, and this is your primary residence, you may be						
eligible for a Sr. Citizen exemption. You must apply by 3/1.						

MAY BE SUBJECT TO PAYMENT UNDER AG DIST LAW UNTIL 2020

PENALTY SCHEDULE	Penalty/Interest	Amount	<b>Total Due</b>	TOTAL TAXES DUE	¢ <i>47</i> 0 <i>4</i> 1
Due By: 01/31/2017	0.00	670.41	670.41	IOIAL IAXES DUE	\$670.41
02/28/2017	6.70	670.41	677.11		
03/31/2017	13.41	670.41	683 82		

Apply For Third Party Notification By: 11/01/2017

#### CHECK BOX [ ] AND RETURN ENTIRE BILL FOR RECEIPT

Bill No. 000769 2017 TOWN & COUNTY TAXES 046000 45.003-1-25.5 RECEIVER'S STUB Mansfield Town of: Pay By: 01/31/2017 **Bank Code** 0.00 670.41 670.41 School: Catt-LV Central 02/28/2017 6.70 670.41 677.11 Property Address: West Hill Rd TOTAL TAXES DUE 03/31/2017 670.41 683.82 13.41 \$670.41



\* For Fiscal Year 01/01/2017 to 12/31/2017

\* Warrant Date 01/01/2017

Bill No. Sequence No.

000770

Page No.

700 1 of 1

### MAKE CHECKS PAYABLE TO:

Betty Jane Horning, Collector Town of Mansfield 7691 Toad Hollow Rd Little Valley, NY 14755 716-938-9360 716-257-9288

#### TO PAY IN PERSON

Monday 9:30AM-3:30PM Thursday 5PM-8PM Saturday 9AM-1PM At Mansfield Town Hall 7691 Toad Hollow Rd

Schaub Garv F Schaub Francis R 8 Colonial Manor Ct West Seneca, NY 14224

# SWIS S/B/L ADDRESS & LEGAL DESCRIPTION & CK DIGIT

45.003-1-25.6 046000 Address: West Hill Rd Town of: Mansfield Catt-LV Central School:

NYS Tax & Finance School District Code:

17,700

100.00

17,700

311 - Res vac land Roll Sect. 1 17.70

Parcel Acreage: Account No.

**Estimated State Aid:** 

**Bank Code** 

CNTY 21,300,484

\$305.23

TOWN 143,891

### PROPERTY TAXPAYER'S BILL OF RIGHTS

The Total Assessed Value of this property is:

The Uniform Percentage of Value used to establish assessments in your municipality was: The assessor estimates the Full Market Value of this property as of July 1, 2015 was:

If you feel your assessment is too high, you have the right to seek a reduction in the future. For further information, please talk to your assessor or go to www.cattco.org/real\_property. Please note that the period for filing complaints

on the above assessment has passed.

Value Tax Purpose Full Value Estimate Value Exemption Exemption Tax Purpose Full Value Estimate Ag Dist 1,386 CO/TOWN/SCH 1,386

<u>ount</u>
09.72
83.19
12.32
09.′ 83.

eligible for a Sr. Citizen exemption. You must apply by 3/1. For more information, call your assessor at 716/307-3959

MAY BE SUBJECT TO PAYMENT UNDER AG DIST LAW UNTIL 2020

PENALTY SCHEDULE	Penalty/Interest	Amount	Total Due	TOTAL TAXES DUE	
Due By: 01/31/2017	0.00	305.23	305.23	IOTAL TAXES DUE	
02/28/2017	3.05	305.23	308.28		
03/31/2017	6.10	305.23	311.33		

Apply For Third Party Notification By: 11/01/2017

#### CHECK BOX [ ] AND RETURN ENTIRE BILL FOR RECEIPT

Bill No. 000770 2017 TOWN & COUNTY TAXES 046000 45.003-1-25.6 RECEIVER'S STUB Mansfield Town of: Pay By: 01/31/2017 **Bank Code** 0.00 305.23 305.23 School: Catt-LV Central 02/28/2017 3.05 305.23 308.28 Property Address: West Hill Rd TOTAL TAXES DUE 03/31/2017 305.23 311.33 6.10 \$305.23



\* For Fiscal Year 01/01/2017 to 12/31/2017

\* Warrant Date 01/01/2017

Bill No. Sequence No.

000771 701

Page No.

1 of 1

# MAKE CHECKS PAYABLE TO:

Betty Jane Horning, Collector Town of Mansfield 7691 Toad Hollow Rd Little Valley, NY 14755 716-938-9360 716-257-9288

#### TO PAY IN PERSON

Monday 9:30AM-3:30PM Thursday 5PM-8PM Saturday 9AM-1PM At Mansfield Town Hall 7691 Toad Hollow Rd

Schelble Robert Schelble Audrey 6127 Kahler Hill Rd Little Valley, NY 14755

# SWIS S/B/L ADDRESS & LEGAL DESCRIPTION & CK DIGIT

54.001-3-11.1 046000 Address: 6127 Kahler Hill Rd

Town of: Mansfield Catt-LV Central School:

NYS Tax & Finance School District Code:

115,000

210 - 1 Family Res Roll Sect. 1

Parcel Acreage:

Account No.

**Bank Code** 

CNTY 21,300,484 **Estimated State Aid:** 

5.30

TOWN 143,891

PROPERTY TAXPAYER'S BILL OF RIGHTS

The Total Assessed Value of this property is:

The Uniform Percentage of Value used to establish assessments in your municipality was: 100.00 The assessor estimates the Full Market Value of this property as of July 1, 2015 was: 115,000

If you feel your assessment is too high, you have the right to seek a reduction in the future. For further information, please talk to your assessor or go to www.cattco.org/real\_property. Please note that the period for filing complaints

on the above assessment has passed.

For more information, call your assessor at 716/307-3959

Value Tax Purpose Full Value Estimate Value Exemption Exemption Tax Purpose Full Value Estimate

PROPERTY TAXES		% Change From	Taxable Assessed Value or Units	Rates per \$1000		
Taxing Purpose	Total Tax Levy	Prior Year	Tunuse Tablessed Value of Chills	or per Unit	Tax Amount	
County Tax - 2017	54,596,538	2.2	115,000.00	12.855235	1,478.35	
Town Tax - 2017	609,801	10.4	115,000.00	5.099040	586.39	
L.v. Fire Protection TOTAL	21,500	0.0	115,000.00	.696210	80.06	
If 65 or over, and this is your primary residence, you may be						
eligible for a Sr. Citizen exemption. You must apply by 3/1.						

Property description(s): 57 04 07

PENALTY SCHEDULE	Penaity/Interest	<u>Amount</u>	Total Due
Due By: 01/31/2017	0.00	2,144.80	2,144.80
02/28/2017	21.45	2,144.80	2,166.25
03/31/2017	42.90	2,144.80	2,187.70

TOTAL TAXES DUE

\$2,144.80

Apply For Third Party Notification By: 11/01/2017

### CHECK BOX [ ] AND RETURN ENTIRE BILL FOR RECEIPT

Bill No. 000771 2017 TOWN & COUNTY TAXES 046000 54.001-3-11.1 RECEIVER'S STUB Mansfield Town of: Pay By: 01/31/2017 **Bank Code** 0.00 2.144.80 2.144.80 School: Catt-LV Central 02/28/2017 21.45 2,144.80 2,166.25 Property Address: 6127 Kahler Hill Rd TOTAL TAXES DUE 03/31/2017 42.90 2,144.80 2,187.70 \$2,144.80

Schelble Robert Schelble Audrey 6127 Kahler Hill Rd Little Valley, NY 14755



\* For Fiscal Year 01/01/2017 to 12/31/2017

\* Warrant Date 01/01/2017

Bill No. Sequence No.

000772

Page No.

702 1 of 1

### MAKE CHECKS PAYABLE TO:

Betty Jane Horning, Collector Town of Mansfield 7691 Toad Hollow Rd Little Valley, NY 14755 716-938-9360 716-257-9288

#### TO PAY IN PERSON

Monday 9:30AM-3:30PM Thursday 5PM-8PM Saturday 9AM-1PM At Mansfield Town Hall 7691 Toad Hollow Rd

# SWIS S/B/L ADDRESS & LEGAL DESCRIPTION & CK DIGIT

45.001-2-7 046000 Address: 7391 Wilson Rd Town of: Mansfield Catt-LV Central School:

NYS Tax & Finance School District Code:

61,500

100.00

61.500

240 - Rural res Roll Sect. 1

Parcel Acreage: Account No. 0035

**Bank Code** 

CNTY 21,300,484 **Estimated State Aid:** 

50.29

TOWN 143,891

PROPERTY TAXPAYER'S BILL OF RIGHTS

Scherman Linda

7391 Wilson Rd Little Valley, NY 14755

The Total Assessed Value of this property is:

The Uniform Percentage of Value used to establish assessments in your municipality was:

The assessor estimates the Full Market Value of this property as of July 1, 2015 was:

If you feel your assessment is too high, you have the right to seek a reduction in the future. For further information, please talk to your assessor or go to www.cattco.org/real\_property. Please note that the period for filing complaints on the above assessment has passed.

For more information, call your assessor at 716/307-3959

Exemption	<u>Value</u> <u>Tax Purpose</u>	Full Value Estimate	<u>Exemption</u>	<u>Value</u> <u>Tax Purpose</u>	Full Value Estimate
Aged C/t/s	30,750 COUNTY	30,750	Aged C/t/s	30,750 TOWN	30,750

PROPERTY TAXES Taxing Purpose	<u>s</u>	Total Tax Levy	% Change From <u>Prior Year</u>	Taxable Assessed Value or Units	Rates per \$1000 or per Unit	Tax Amount
County Tax - 2017		54,596,538	2.2	30,750.00	12.855235	395.30
Town Tax - 2017		609,801	10.4	30,750.00	5.099040	156.80
Fire	TOTAL	55,000	1.0	61,500.00	1.249200	76.83
If 65 or over, and this is your primary residence, you may be						
eligible for a Sr. Citizen exemption. You must apply by 3/1.						

Property description(s): 54 04 07

PENALTY SCHEDULE	Penalty/Interest	<b>Amount</b>	<b>Total Due</b>
Due By: 01/31/2017	0.00	628.93	628.93
02/28/2017	6.29	628.93	635.22
03/31/2017	12.58	628.93	641.51

TOTAL TAXES DUE

\$628.93

Apply For Third Party Notification By: 11/01/2017

### CHECK BOX [ ] AND RETURN ENTIRE BILL FOR RECEIPT

Bill No. 000772 2017 TOWN & COUNTY TAXES 046000 RECEIVER'S STUB 45.001-2-7 Mansfield Town of: Pay By: 01/31/2017 **Bank Code** 0.00 628.93 628.93 School: Catt-LV Central 02/28/2017 6.29 628.93 635.22 Property Address: 7391 Wilson Rd TOTAL TAXES DUE 03/31/2017 12.58 628.93 641.51 \$628.93

Scherman Linda 7391 Wilson Rd Little Valley, NY 14755



\* For Fiscal Year 01/01/2017 to 12/31/2017

\* Warrant Date 01/01/2017

Bill No. Sequence No.

000773 703 1 of 1

Page No.

# MAKE CHECKS PAYABLE TO:

Betty Jane Horning, Collector Town of Mansfield 7691 Toad Hollow Rd Little Valley, NY 14755 716-938-9360 716-257-9288

#### TO PAY IN PERSON

Monday 9:30AM-3:30PM Thursday 5PM-8PM Saturday 9AM-1PM At Mansfield Town Hall 7691 Toad Hollow Rd

# SWIS S/B/L ADDRESS & LEGAL DESCRIPTION & CK DIGIT

45.004-1-8 046000 Address: 7964 Watson Rd Town of: Mansfield Ellicottville Cent School:

NYS Tax & Finance School District Code:

260 - Seasonal res Roll Sect. 1

3.90

Parcel Acreage: Account No.

**Bank Code** 

CNTY 21,300,484 **Estimated State Aid:** 

TOWN 143,891 45,000

PROPERTY TAXPAYER'S BILL OF RIGHTS The Total Assessed Value of this property is:

Schmidt Jacquelyn S

Alden, NY 14004

Schmidt Herbert H III 11725 Westwood Rd

The Uniform Percentage of Value used to establish assessments in your municipality was: 100.00 The assessor estimates the Full Market Value of this property as of July 1, 2015 was: 45,000

If you feel your assessment is too high, you have the right to seek a reduction in the future. For further information, please talk to your assessor or go to www.cattco.org/real\_property. Please note that the period for filing complaints on the above assessment has passed.

Value Tax Purpose Full Value Estimate Value Exemption Exemption Tax Purpose Full Value Estimate

PROPERTY TAXES  Taxing Purpose	<u>S</u>	Total Tax Levy	% Change From Prior Year	<b>Taxable Assessed Value or Units</b>	Rates per \$1000 or per Unit	Tax Amount
County Tax - 2017		54.596.538	2.2	45,000.00	12.855235	578.49
Town Tax - 2017		609,801	10.4	45,000.00	5.099040	229.46
Fire	TOTAL	55,000	1.0	45,000.00	1.249200	56.21
If 65 or over, and this is your primary residence, you may be						
eligible for a Sr. Citizen exemption. You must apply by 3/1.						
For more information, call your assessor at 716/307-3959						

Property description(s): 36 04 07

PENALTY SCHEDULE	Penaity/Interest	<u>Amount</u>	Total Due
Due By: 01/31/2017	0.00	864.16	864.16
02/28/2017	8.64	864.16	872.80
03/31/2017	17.28	864.16	881.44

TOTAL TAXES DUE

\$864.16

Apply For Third Party Notification By: 11/01/2017

### CHECK BOX [ ] AND RETURN ENTIRE BILL FOR RECEIPT

Bill No. 000773 2017 TOWN & COUNTY TAXES 046000 RECEIVER'S STUB 45.004-1-8 Mansfield Town of: Pay By: 01/31/2017 **Bank Code** 0.00 864.16 864.16 School: Ellicottville Cent 02/28/2017 8.64 864.16 872.80 Property Address: 7964 Watson Rd TOTAL TAXES DUE 03/31/2017 17.28 864.16 881.44 \$864.16

Schmidt Jacquelyn S Schmidt Herbert H III 11725 Westwood Rd Alden, NY 14004



\* For Fiscal Year 01/01/2017 to 12/31/2017

\* Warrant Date 01/01/2017

Bill No. Sequence No. Page No.

000774 704 1 of 1

### MAKE CHECKS PAYABLE TO:

Betty Jane Horning, Collector Town of Mansfield 7691 Toad Hollow Rd Little Valley, NY 14755 716-938-9360 716-257-9288

#### TO PAY IN PERSON

Monday 9:30AM-3:30PM Thursday 5PM-8PM Saturday 9AM-1PM At Mansfield Town Hall 7691 Toad Hollow Rd

Schmidt Robert A 7492 Hinman Hollow Rd Little Valley, NY 14755

# SWIS S/B/L ADDRESS & LEGAL DESCRIPTION & CK DIGIT

37.003-1-39 046000

Address: 7492 Hinman Hollow Rd

Town of: Mansfield Ellicottville Cent School:

NYS Tax & Finance School District Code:

127,000

210 - 1 Family Res Roll Sect. 1

Parcel Acreage: Account No.

4.05

**Bank Code** 

**Estimated State Aid:** 

CNTY 21,300,484

TOWN 143,891

PROPERTY TAXPAYER'S BILL OF RIGHTS

The Total Assessed Value of this property is:

The Uniform Percentage of Value used to establish assessments in your municipality was:

100.00 The assessor estimates the Full Market Value of this property as of July 1, 2015 was: 127,000

If you feel your assessment is too high, you have the right to seek a reduction in the future. For further information, please talk to your assessor or go to www.cattco.org/real\_property. Please note that the period for filing complaints on the above assessment has passed.

Value Tax Purpose Full Value Estimate Value Exemption Exemption Tax Purpose Full Value Estimate

PROPERTY TAXES		% Change From	Taxable Assessed Value or Units	Rates per \$1000		
Taxing Purpose	Total Tax Levy	Prior Year		or per Unit	Tax Amount	
County Tax - 2017	54,596,538	2.2	127,000.00	12.855235	1,632.61	
Town Tax - 2017	609,801	10.4	127,000.00	5.099040	647.58	
Fire TOTA	AL 55,000	1.0	127,000.00	1.249200	158.65	
If 65 or over, and this is your	If 65 or over, and this is your primary residence, you may be					
eligible for a Sr. Citizen exemption. You must apply by 3/1.						
For more information, call yo	For more information, call your assessor at 716/307-3959					

Property description(s): 23 04 07

PENALTY SCHEDULE	Penaity/Interest	<u>Amount</u>	Total Due
Due By: 01/31/2017	0.00	2,438.84	2,438.84
02/28/2017	24.39	2,438.84	2,463.23
03/31/2017	48.78	2,438.84	2,487.62

TOTAL TAXES DUE

\$2,438.84

Apply For Third Party Notification By: 11/01/2017

### CHECK BOX [ ] AND RETURN ENTIRE BILL FOR RECEIPT

Bill No. 000774 2017 TOWN & COUNTY TAXES 046000 RECEIVER'S STUB 37.003-1-39 Mansfield Town of: Pay By: 01/31/2017 **Bank Code** 0.00 2,438,84 2,438.84 School: Ellicottville Cent 02/28/2017 24.39 2,438.84 2,463.23 Property Address: 7492 Hinman Hollow Rd TOTAL TAXES DUE 03/31/2017 48.78 2,438.84 2,487.62 \$2,438.84

Schmidt Robert A 7492 Hinman Hollow Rd Little Valley, NY 14755



\* For Fiscal Year 01/01/2017 to 12/31/2017

\* Warrant Date 01/01/2017

Bill No. Sequence No.

000775 705

Page No. 1 of 1

### MAKE CHECKS PAYABLE TO:

Betty Jane Horning, Collector Town of Mansfield 7691 Toad Hollow Rd Little Valley, NY 14755 716-938-9360 716-257-9288

#### TO PAY IN PERSON

Monday 9:30AM-3:30PM Thursday 5PM-8PM Saturday 9AM-1PM At Mansfield Town Hall 7691 Toad Hollow Rd

45.001-2-3.5 046000

Address: 7413 Jersey Hollow Rd

Town of: Mansfield Catt-LV Central School:

NYS Tax & Finance School District Code:

101.200

100.00

SWIS S/B/L ADDRESS & LEGAL DESCRIPTION & CK DIGIT

210 - 1 Family Res Roll Sect. 1

Parcel Acreage:

3.45

Account No.

**Bank Code** 

**Estimated State Aid:** 

CNTY 21,300,484

TOWN 143,891

PROPERTY TAXPAYER'S BILL OF RIGHTS

Schmitt Ronald

Schmitt Cindy

7413 Jersey Hollow Rd

Little Valley, NY 14755

The Total Assessed Value of this property is:

The Uniform Percentage of Value used to establish assessments in your municipality was:

The assessor estimates the Full Market Value of this property as of July 1, 2015 was:

101,200 If you feel your assessment is too high, you have the right to seek a reduction in the future. For further information, please talk to your assessor or go to www.cattco.org/real\_property. Please note that the period for filing complaints

on the above assessment has passed.

For more information, call your assessor at 716/307-3959

Value Tax Purpose Full Value Estimate Value Exemption Exemption Tax Purpose Full Value Estimate

PROPERTY TAXE Taxing Purpose	<u>ES</u>	Total Tax Levy	% Change From <u>Prior Year</u>	<b>Taxable Assessed Value or Units</b>	Rates per \$1000 or per Unit	Tax Amount		
County Tax - 2017		54,596,538	2.2	101,200.00	12.855235	1,300.95		
Town Tax - 2017		609,801	10.4	101,200.00	5.099040	516.02		
Fire	TOTAL	55,000	1.0	101,200.00	1.249200	126.42		
If 65 or over, and this is your primary residence, you may be								
eligible for a Sr. Citi	eligible for a Sr. Citizen exemption. You must apply by 3/1.							

Property description(s): 62 04 07

PENALTY SCHEDULE	Penaity/Interest	<u>Amount</u>	Total Due
Due By: 01/31/2017	0.00	1,943.39	1,943.39
02/28/2017	19.43	1,943.39	1,962.82
03/31/2017	38.87	1,943.39	1,982.26

TOTAL TAXES DUE

\$1,943.39

Apply For Third Party Notification By: 11/01/2017

### CHECK BOX [ ] AND RETURN ENTIRE BILL FOR RECEIPT

Bill No. 000775 2017 TOWN & COUNTY TAXES 046000 45.001-2-3.5 RECEIVER'S STUB Mansfield Town of: Pay By: 01/31/2017 **Bank Code** 0.00 1,943.39 1.943.39 School: Catt-LV Central 02/28/2017 19.43 1,943.39 1,962.82 Property Address: TOTAL TAXES DUE 7413 Jersey Hollow Rd 03/31/2017 38.87 1,943.39 1,982.26 \$1,943.39

Schmitt Ronald Schmitt Cindy 7413 Jersey Hollow Rd Little Valley, NY 14755



\* For Fiscal Year 01/01/2017 to 12/31/2017

\* Warrant Date 01/01/2017

Bill No. Sequence No.

000776 706 1 of 1

Page No.

MAKE CHECKS PAYABLE TO:

Betty Jane Horning, Collector Town of Mansfield 7691 Toad Hollow Rd Little Valley, NY 14755 716-938-9360 716-257-9288

#### TO PAY IN PERSON

Monday 9:30AM-3:30PM Thursday 5PM-8PM Saturday 9AM-1PM At Mansfield Town Hall 7691 Toad Hollow Rd

Schreiber Brothers Ltd 50 Brockley Dr Hamilton Ontario, Canada

L8E3P1

# SWIS S/B/L ADDRESS & LEGAL DESCRIPTION & CK DIGIT

55.001-2-29.2 046000 Address: 7352 Bibbs Rd Town of: Mansfield Ellicottville Cent School:

NYS Tax & Finance School District Code:

210 - 1 Family Res Roll Sect. 1 5.13

323,000

100.00

323,000

Parcel Acreage: Account No.

**Bank Code** 

**Estimated State Aid:** 

CNTY 21,300,484

TOWN 143,891

PROPERTY TAXPAYER'S BILL OF RIGHTS

The Total Assessed Value of this property is:

The Uniform Percentage of Value used to establish assessments in your municipality was: The assessor estimates the Full Market Value of this property as of July 1, 2015 was:

If you feel your assessment is too high, you have the right to seek a reduction in the future. For further information, please talk to your assessor or go to www.cattco.org/real\_property. Please note that the period for filing complaints on the above assessment has passed.

Value Tax Purpose Full Value Estimate Value Exemption Exemption Tax Purpose Full Value Estimate

PROPERTY TAXES			% Change From	Taxable Assessed Value or Units	Rates per \$1000			
Taxing Purpose		Total Tax Levy	Prior Year		or per Unit	Tax Amount		
County Tax - 2017		54,596,538	2.2	323,000.00	12.855235	4,152.24		
Town Tax - 2017		609,801	10.4	323,000.00	5.099040	1,646.99		
Evil Fire Protection	TOTAL	24,291	0.0	323,000.00	.525293	169.67		
If 65 or over, and this is your primary residence, you may be								
eligible for a Sr. Citize	eligible for a Sr. Citizen exemption. You must apply by 3/1.							

For more information, call your assessor at 716/307-3959

Property description(s): 02 04 07

Penalty/Interest	<u>Amount</u>	Total Due
0.00	5,968.90	5,968.90
59.69	5,968.90	6,028.59
119.38	5,968.90	6,088.28
	<b>0.00</b> 59.69	<b>0.00 5,968.90</b> 5,968.90

TOTAL TAXES DUE

\$5,968.90

Apply For Third Party Notification By: 11/01/2017

7352 Bibbs Rd

#### CHECK BOX [ ] AND RETURN ENTIRE BILL FOR RECEIPT

2017 TOWN & COUNTY TAXES RECEIVER'S STUB Mansfield Town of: School: Ellicottville Cent

Pay By: 01/31/2017 02/28/2017 03/31/2017

0.00 5,968.90 59.69 5,968.90 119.38 5,968.90 5.968.90 6,028.59 6,088.28

000776 046000 55.001-2-29.2

**Bank Code** 

Bill No.

TOTAL TAXES DUE

\$5,968.90

Schreiber Brothers Ltd 50 Brockley Dr Hamilton Ontario, Canada L8E3P1

Property Address:



\* For Fiscal Year 01/01/2017 to 12/31/2017

\* Warrant Date 01/01/2017

Bill No. Sequence No.

000777 707

Page No. 1 of 1

#### MAKE CHECKS PAYABLE TO:

Betty Jane Horning, Collector Town of Mansfield 7691 Toad Hollow Rd Little Valley, NY 14755 716-938-9360 716-257-9288

#### TO PAY IN PERSON

Monday 9:30AM-3:30PM Thursday 5PM-8PM Saturday 9AM-1PM At Mansfield Town Hall 7691 Toad Hollow Rd

Schulz Mona F 15 Donalbain Cres Thornhill Ontario, Canada

# SWIS S/B/L ADDRESS & LEGAL DESCRIPTION & CK DIGIT

55.001-1-16.14 046000 Address: Dublin Meadows Rd

Town of: Mansfield Ellicottville Cent School:

NYS Tax & Finance School District Code:

210 - 1 Family Res Roll Sect. 1

1.75

Parcel Acreage: Account No.

**Bank Code** 

CNTY 21,300,484 **Estimated State Aid:** 

295,000

100.00

295,000

TOWN 143,891

PROPERTY TAXPAYER'S BILL OF RIGHTS

The Total Assessed Value of this property is:

For more information, call your assessor at 716/307-3959

L3T3S3

The Uniform Percentage of Value used to establish assessments in your municipality was: The assessor estimates the Full Market Value of this property as of July 1, 2015 was:

If you feel your assessment is too high, you have the right to seek a reduction in the future. For further information, please talk to your assessor or go to www.cattco.org/real\_property. Please note that the period for filing complaints on the above assessment has passed.

Value Tax Purpose Full Value Estimate Value Exemption Exemption Tax Purpose Full Value Estimate

PROPERTY TAXES	<u> </u>		% Change From	Taxable Assessed Value or Units	Rates per \$1000	
Taxing Purpose		Total Tax Levy	Prior Year		or per Unit	Tax Amount
County Tax - 2017		54,596,538	2.2	295,000.00	12.855235	3,792.29
Town Tax - 2017		609,801	10.4	295,000.00	5.099040	1,504.22
L.v. Fire Protection	TOTAL	21,500	0.0	295,000.00	.696210	205.38
If 65 or over, and this is your primary residence, you may be						
eligible for a Sr. Citize	en exemption.	You must apply by 3/1.				

Property description(s): 17 04 07

PENALTY SCHEDULE	Penalty/Interest	Amount	<u> 1 otai Due</u>	
Due By: 01/31/2017	0.00	5,501.89	5,501.89	
02/28/2017	55.02	5,501.89	5,556.91	
03/31/2017	110.04	5,501.89	5,611.93	

TOTAL TAXES DUE

\$5,501.89

000777

Apply For Third Party Notification By: 11/01/2017

#### CHECK BOX [ ] AND RETURN ENTIRE BILL FOR RECEIPT

2017 TOWN & COUNTY TAXES RECEIVER'S STUB Mansfield Town of: Pay By: 01/31/2017 0.00 5.501.89 School: Ellicottville Cent 02/28/2017 55.02 5,501.89 Property Address: Dublin Meadows Rd

5,501.89 5,556.91 03/31/2017 110.04 5,501.89 5,611.93

TOTAL TAXES DUE \$5,501.89

046000 55.001-1-16.14

Bill No.

**Bank Code** 

Schulz Mona F 15 Donalbain Cres Thornhill Ontario, Canada L3T3S3



\* For Fiscal Year 01/01/2017 to 12/31/2017

Bill No. Sequence No.

000778 708 1 of 1

Page No.

\* Warrant Date 01/01/2017

#### MAKE CHECKS PAYABLE TO:

Betty Jane Horning, Collector Town of Mansfield 7691 Toad Hollow Rd Little Valley, NY 14755 716-938-9360 716-257-9288

#### TO PAY IN PERSON

Monday 9:30AM-3:30PM Thursday 5PM-8PM Saturday 9AM-1PM At Mansfield Town Hall 7691 Toad Hollow Rd

# SWIS S/B/L ADDRESS & LEGAL DESCRIPTION & CK DIGIT

36.003-2-5 046000 Address: 8525 Moss Rd Town of: Mansfield Catt-LV Central School:

NYS Tax & Finance School District Code:

160,000

100.00

160,000

240 - Rural res Roll Sect. 1

Parcel Acreage:

106.32

Account No. 0362

**Bank Code** 

**Estimated State Aid:** 

CNTY 21,300,484

TOWN 143,891

PROPERTY TAXPAYER'S BILL OF RIGHTS

Schumacher David G

Schumacher Linda 915 US Route 11

Tully, NY 13159

The Total Assessed Value of this property is:

The Uniform Percentage of Value used to establish assessments in your municipality was: The assessor estimates the Full Market Value of this property as of July 1, 2015 was:

If you feel your assessment is too high, you have the right to seek a reduction in the future. For further information, please talk to your assessor or go to www.cattco.org/real\_property. Please note that the period for filing complaints

on the above assessment has passed.

Value Tax Purpose Full Value Estimate Value Exemption Exemption Tax Purpose Full Value Estimate Ag Dist 16,271 CO/TOWN/SCH 16,271

PROPERTY TAXES <u>Taxing Purpose</u>	<u>S</u>	Total Tax Levy	% Change From <u>Prior Year</u>	Taxable Assessed Value or Units	Rates per \$1000 or per Unit	Tax Amount
County Tax - 2017		54,596,538	2.2	143,729.00	12.855235	1,847.67
Town Tax - 2017		609,801	10.4	143,729.00	5.099040	732.88
Fire	TOTAL	55,000	1.0	160,000.00	1.249200	199.87
If 65 or over, and this is your primary residence, you may be						

eligible for a Sr. Citizen exemption. You must apply by 3/1. For more information, call your assessor at 716/307-3959

MAY BE SUBJECT TO PAYMENT UNDER AG DIST LAW UNTIL 2020

Property description(s): 56 04 07

PENALTY SCHEDULE		Penalty/Interest	<u>Amount</u>	Total Due	TOTA
	Due By: 01/31/2017	0.00	2,780.42	2,780.42	TOTA
	02/28/2017	27.80	2,780.42	2,808.22	
	03/31/2017	55.61	2,780.42	2,836.03	

AL TAXES DUE

\$2,780.42

Apply For Third Party Notification By: 11/01/2017

### CHECK BOX [ ] AND RETURN ENTIRE BILL FOR RECEIPT

Bill No. 000778 2017 TOWN & COUNTY TAXES 046000 RECEIVER'S STUB 36.003-2-5 Mansfield Town of: Pay By: 01/31/2017 **Bank Code** 0.00 2,780,42 2,780,42 School: Catt-LV Central 02/28/2017 27.80 2,780.42 2,808.22 Property Address: 8525 Moss Rd TOTAL TAXES DUE 03/31/2017 2,780.42 2,836.03 55.61 \$2,780.42

Schumacher David G Schumacher Linda 915 US Route 11 Tully, NY 13159



\* For Fiscal Year 01/01/2017 to 12/31/2017

\* Warrant Date 01/01/2017

Bill No. Sequence No. Page No.

000779 709

1 of 1

#### MAKE CHECKS PAYABLE TO:

Betty Jane Horning, Collector Town of Mansfield 7691 Toad Hollow Rd Little Valley, NY 14755 716-938-9360 716-257-9288

#### TO PAY IN PERSON

Monday 9:30AM-3:30PM Thursday 5PM-8PM Saturday 9AM-1PM At Mansfield Town Hall 7691 Toad Hollow Rd

# SWIS S/B/L ADDRESS & LEGAL DESCRIPTION & CK DIGIT

45.002-1-12.1 046000 Address: 7420 Barse Rd Town of: Mansfield Catt-LV Central School:

NYS Tax & Finance School District Code:

59,600

100.00

210 - 1 Family Res Roll Sect. 1

Parcel Acreage: 5.80

Account No. 0213

**Estimated State Aid:** 

**Bank Code** 

CNTY 21,300,484

TOWN 143,891

# PROPERTY TAXPAYER'S BILL OF RIGHTS

Schwartz James K

Buffalo, NY 14223

Schwartz Lori A 363 Darlington Dr

The Total Assessed Value of this property is:

The Uniform Percentage of Value used to establish assessments in your municipality was: The assessor estimates the Full Market Value of this property as of July 1, 2015 was:

59,600 If you feel your assessment is too high, you have the right to seek a reduction in the future. For further information, please talk to your assessor or go to www.cattco.org/real\_property. Please note that the period for filing complaints

on the above assessment has passed. Value Tax Purpose Full Value Estimate Value Exemption Exemption Tax Purpose Full Value Estimate

PROPERTY TAXI Taxing Purpose	E <u>S</u>	Total Tax Levy	% Change From <u>Prior Year</u>	Taxable Assessed Value or Units	Rates per \$1000 or per Unit	Tax Amount	
County Tax - 2017		54,596,538	2.2	59,600.00	12.855235	766.17	
Town Tax - 2017		609,801	10.4	59,600.00	5.099040	303.90	
Fire	TOTAL	55,000	1.0	59,600.00	1.249200	74.45	
If 65 or over, and th	If 65 or over, and this is your primary residence, you may be						
eligible for a Sr. Citizen exemption. You must apply by 3/1.							
For more information	For more information, call your assessor at 716/307-3959						

Property description(s): 30 04 07

PENALTY SCHEDULE	renaity/interest	Amount	Total Due
Due By: 01/31/2017	0.00	1,144.52	1,144.52
02/28/2017	11.45	1,144.52	1,155.97
03/31/2017	22.89	1,144.52	1,167.41

TOTAL TAXES DUE

\$1,144.52

Apply For Third Party Notification By: 11/01/2017

# CHECK BOX [ ] AND RETURN ENTIRE BILL FOR RECEIPT

Bill No. 000779 2017 TOWN & COUNTY TAXES 046000 45.002-1-12.1 RECEIVER'S STUB Mansfield Town of: Pay By: 01/31/2017 **Bank Code** 0.00 1.144.52 1.144.52 School: Catt-LV Central 02/28/2017 11.45 1,144.52 1,155.97 Property Address: 7420 Barse Rd TOTAL TAXES DUE 1,144.52 03/31/2017 22.89 1,167.41 \$1,144.52

Schwartz James K Schwartz Lori A 363 Darlington Dr Buffalo, NY 14223



\* For Fiscal Year 01/01/2017 to 12/31/2017

\* Warrant Date 01/01/2017

Bill No. Sequence No. Page No.

000780 710

1 of 1

# MAKE CHECKS PAYABLE TO:

Betty Jane Horning, Collector Town of Mansfield 7691 Toad Hollow Rd Little Valley, NY 14755 716-938-9360 716-257-9288

#### TO PAY IN PERSON

Monday 9:30AM-3:30PM Thursday 5PM-8PM Saturday 9AM-1PM At Mansfield Town Hall 7691 Toad Hollow Rd

# SWIS S/B/L ADDRESS & LEGAL DESCRIPTION & CK DIGIT

45.002-1-47 046000 Address: Barse Rd Town of: Mansfield Catt-LV Central School:

NYS Tax & Finance School District Code:

323 - Vacant rural Roll Sect. 1 11.11

Parcel Acreage: Account No. 0647

**Bank Code** 

CNTY 21,300,484 TOWN 143,891

### PROPERTY TAXPAYER'S BILL OF RIGHTS

Schwartz James K

363 Darlington Drive Buffalo, NY 14223

The Total Assessed Value of this property is:

For more information, call your assessor at 716/307-3959

18,000

100.00

**Estimated State Aid:** 

The Uniform Percentage of Value used to establish assessments in your municipality was: The assessor estimates the Full Market Value of this property as of July 1, 2015 was: 18,000

If you feel your assessment is too high, you have the right to seek a reduction in the future. For further information, please talk to your assessor or go to www.cattco.org/real\_property. Please note that the period for filing complaints on the above assessment has passed.

Value Tax Purpose Full Value Estimate Value Exemption Exemption Tax Purpose Full Value Estimate

PROPERTY T  Taxing Purpose		Total Tax Levy	% Change From <u>Prior Year</u>	Taxable Assessed Value or Units	Rates per \$1000 or per Unit	Tax Amount
County Tax - 20	)17	54,596,538	2.2	18,000.00	12.855235	231.39
Town Tax - 201	7	609,801	10.4	18,000.00	5.099040	91.78
Fire	TOTAL	55,000	1.0	18,000.00	1.249200	22.49
If 65 or over, and this is your primary residence, you may be						
eligible for a Sr	Citizen exemption	You must apply by 3/1				

Property description(s): 39 04 07

PENALTY SCHEDULE	Penaity/Interest	<u>Amount</u>	Total Due
Due By: 01/31/2017	0.00	345.66	345.66
02/28/2017	3.46	345.66	349.12
03/31/2017	6.91	345.66	352.57

TOTAL TAXES DUE

\$345.66

Apply For Third Party Notification By: 11/01/2017

# CHECK BOX [ ] AND RETURN ENTIRE BILL FOR RECEIPT

Bill No. 000780 2017 TOWN & COUNTY TAXES 046000 RECEIVER'S STUB 45.002-1-47 Mansfield Town of: Pay By: 01/31/2017 **Bank Code** 0.00 345.66 345.66 School: Catt-LV Central 02/28/2017 3.46 345.66 349.12 Property Address: Barse Rd TOTAL TAXES DUE 03/31/2017 6.91 345.66 352.57 \$345.66

Schwartz James K 363 Darlington Drive Buffalo, NY 14223



\* For Fiscal Year 01/01/2017 to 12/31/2017

Bill No. Sequence No.

000781 711

Page No. 1 of 1

MAKE CHECKS PAYABLE TO:

\* Warrant Date 01/01/2017

Betty Jane Horning, Collector Town of Mansfield 7691 Toad Hollow Rd Little Valley, NY 14755 716-938-9360 716-257-9288

#### TO PAY IN PERSON

Monday 9:30AM-3:30PM Thursday 5PM-8PM Saturday 9AM-1PM At Mansfield Town Hall 7691 Toad Hollow Rd

# SWIS S/B/L ADDRESS & LEGAL DESCRIPTION & CK DIGIT

046000 45.002-1-18.3 Address: Hollister Hill Rd Town of: Mansfield Ellicottville Cent School:

NYS Tax & Finance School District Code:

311 - Res vac land Roll Sect. 1 **Parcel Dimensions:** 195.00 X 21.00

Account No.

**Bank Code** 

CNTY 21,300,484 **Estimated State Aid:** 1.000

100.00

1.000

TOWN 143,891

PROPERTY TAXPAYER'S BILL OF RIGHTS

Sciarrino Wendy

6945 Rebecca Dr Wheatfield, NY 14304

The Total Assessed Value of this property is:

The Uniform Percentage of Value used to establish assessments in your municipality was:

The assessor estimates the Full Market Value of this property as of July 1, 2015 was:

If you feel your assessment is too high, you have the right to seek a reduction in the future. For further information, please talk to your assessor or go to www.cattco.org/real\_property. Please note that the period for filing complaints on the above assessment has passed.

Value Tax Purpose Full Value Estimate Value Exemption Exemption Tax Purpose Full Value Estimate

PROPERTY TAXES <u>Taxing Purpose</u>	Total Tax Levy	% Change From <u>Prior Year</u>	<b>Taxable Assessed Value or Units</b>	Rates per \$1000 or per Unit	Tax Amount
County Tax - 2017	54,596,538	2.2	1,000.00	12.855235	12.86
Town Tax - 2017	609,801	10.4	1,000.00	5.099040	5.10
School Relevy					9.23
Fire TOTAL	55,000	1.0	1,000.00	1.249200	1.25
If 65 or over, and this is your p	rimary residence, you may be				
eligible for a Sr. Citizen exemp	tion. You must apply by 3/1.				
For more information, call your	n assessment 716/207 2050				

For more information, call your assessor at 716/307-3959 Taxes from one or more prior levies remain due and owing. For payment information contact the County Treasurers

Office at 716/701-3296 or 716/938-2290.

CONTINUED FAILURE TO PAY ALL OF THE TAXES LEVIED AGAINST THE PROPERTY WILL RESULT IN THE LOSS OF YOUR PROPERTY.

PENALTY SCHEDULE	Penalty/Interest	<b>Amount</b>	<b>Total Due</b>	TOTAL TAXES DUE
Due By: 01/31/2017	0.00	28.44	28.44	TOTAL TAXES DUE
02/28/2017	0.28	28.44	28.72	
03/31/2017	0.57	28.44	29.01	

\$28,44

000701

Apply For Third Party Notification By: 11/01/2017

Taxes paid by\_

Bill No

### CHECK BOX [ ] AND RETURN ENTIRE BILL FOR RECEIPT

		2017 10	WN & COUNTY TA	AXES		DIII NO.	000/81
Town of:	Mansfield	RECI	EIVER'S STUB			046000	45.002-1-18.3
School:	Ellicottville Cent	Pay By: 01/31/20	0.00	28.44	28.44	Bank Coo	de
Property Address:	Hollister Hill Rd	02/28/20	0.28	28.44	28.72	TOTAL	TAXES DUE
Troperty reducess. Homster this Ru		03/31/20	0.57	28.44	29.01	TOTAL	\$28.44
Sciarrino Wend	ly					** Prior '	Taxes Due **

Sciarrino Wendy 6945 Rebecca Dr Wheatfield, NY 14304



\* For Fiscal Year 01/01/2017 to 12/31/2017

\* Warrant Date 01/01/2017

Bill No. Sequence No.

000782

Page No.

712 1 of 1

### MAKE CHECKS PAYABLE TO:

Betty Jane Horning, Collector Town of Mansfield 7691 Toad Hollow Rd Little Valley, NY 14755 716-938-9360 716-257-9288

#### TO PAY IN PERSON

Monday 9:30AM-3:30PM Thursday 5PM-8PM Saturday 9AM-1PM At Mansfield Town Hall 7691 Toad Hollow Rd

Sciarrino Wendy 6945 Rebecca Dr Wheatfield, NY 14304

# SWIS S/B/L ADDRESS & LEGAL DESCRIPTION & CK DIGIT

046000 45.002-1-18.4 Address: Hollister Hill Rd Town of: Mansfield Ellicottville Cent School:

NYS Tax & Finance School District Code:

311 - Res vac land Roll Sect. 1 **Parcel Dimensions:** 

100

45.00 X 190.00

Account No. 1154

**Bank Code** 

**Estimated State Aid:** 

CNTY 21,300,484

TOWN 143,891

PROPERTY TAXPAYER'S BILL OF RIGHTS

The Total Assessed Value of this property is:

The Uniform Percentage of Value used to establish assessments in your municipality was: 100.00 The assessor estimates the Full Market Value of this property as of July 1, 2015 was: 100

If you feel your assessment is too high, you have the right to seek a reduction in the future. For further information, please talk to your assessor or go to www.cattco.org/real\_property. Please note that the period for filing complaints on the above assessment has passed.

Value Tax Purpose Exemption

Exemption	Value	Tax Purpose	Full Value Estimate	<b>Exemption</b>	Value	Tax Purpose	Full Value Estimate

PROPERTY TAXES  Taxing Purpose	<u>S</u>	Total Tax Levy	% Change From <u>Prior Year</u>	Taxable Assessed Value or Units	Rates per \$1000 or per Unit	Tax Amount
County Tax - 2017		54,596,538	2.2	100.00	12.855235	1.29
Town Tax - 2017		609,801	10.4	100.00	5.099040	0.51
School Relevy						0.92
Fire	TOTAL	55,000	1.0	100.00	1.249200	0.12
If 65 or over, and this	s is your prima	ry residence, you may be				

eligible for a Sr. Citizen exemption. You must apply by 3/1. For more information, call your assessor at 716/307-3959 Taxes from one or more prior levies remain due and owing. For payment information contact the County Treasurers

Office at 716/701-3296 or 716/938-2290.

CONTINUED FAILURE TO PAY ALL OF THE TAXES LEVIED AGAINST THE PROPERTY WILL RESULT IN THE LOSS OF YOUR PROPERTY.

PENALTY SCHEDULE	Penalty/Interest	<b>Amount</b>	<b>Total Due</b>	TOTAL TAXES DUE
Due By: 01/31/2017	0.00	2.84	2.84	TOTAL TAXES DUE
02/28/2017	0.03	2.84	2.87	
03/31/2017	0.06	2.84	2.90	

\$2.84

Apply For Third Party Notification By: 11/01/2017

# CHECK BOX [ ] AND RETURN ENTIRE BILL FOR RECEIPT

		2017 TOWN & (	COUNTY TAX	XES		Bill No. 000782
Town of:	Mansfield	RECEIVER'S	S STUB			046000 45.002-1-18.4
School:	Ellicottville Cent	Pay By: 01/31/2017	0.00	2.84	2.84	Bank Code
Property Address:	Hollister Hill Rd	02/28/2017	0.03	2.84	2.87	TOTAL TAXES DUE
Property Placess. Hollister Hill Rd	03/31/2017	0.06	2.84	2.90	\$2.84	
Sciarrino Wend	dy					** Prior Taxes Due **

6945 Rebecca Dr Wheatfield, NY 14304



\* For Fiscal Year 01/01/2017 to 12/31/2017

\* Warrant Date 01/01/2017

Bill No. Sequence No.

000784 713

Page No. 1 of 1

### MAKE CHECKS PAYABLE TO:

Betty Jane Horning, Collector Town of Mansfield 7691 Toad Hollow Rd Little Valley, NY 14755 716-938-9360 716-257-9288

#### TO PAY IN PERSON

Monday 9:30AM-3:30PM Thursday 5PM-8PM Saturday 9AM-1PM At Mansfield Town Hall 7691 Toad Hollow Rd

# SWIS S/B/L ADDRESS & LEGAL DESCRIPTION & CK DIGIT

46.001-1-21.3 046000

Address: 7136 Ellicottville-Maples Rd

Town of: Mansfield Ellicottville Cent School:

NYS Tax & Finance School District Code:

125,000

210 - 1 Family Res Roll Sect. 1

Parcel Acreage: 1.15 Account No.

**Bank Code** 

**Estimated State Aid:** 

CNTY 21,300,484

TOWN 143,891

PROPERTY TAXPAYER'S BILL OF RIGHTS

Scoma Peter

Scoma Vivian Marie 19 Chestnut St

Lancaster, NY 14086

The Total Assessed Value of this property is:

The Uniform Percentage of Value used to establish assessments in your municipality was: 100.00 The assessor estimates the Full Market Value of this property as of July 1, 2015 was: 125,000

If you feel your assessment is too high, you have the right to seek a reduction in the future. For further information, please talk to your assessor or go to www.cattco.org/real\_property. Please note that the period for filing complaints

on the above assessment has passed.

For more information, call your assessor at 716/307-3959

Value Tax Purpose Full Value Estimate Value Exemption Exemption Tax Purpose Full Value Estimate

PROPERTY TAXES Taxing Purpose	<u>S</u>	Total Tax Levy	% Change From <u>Prior Year</u>	Taxable Assessed Value or Units	Rates per \$1000 or per Unit	Tax Amount
County Tax - 2017		54,596,538	2.2	125,000.00	12.855235	1,606.90
Town Tax - 2017		609,801	10.4	125,000.00	5.099040	637.38
Fire	TOTAL	55,000	1.0	125,000.00	1.249200	156.15
If 65 or over, and this is your primary residence, you may be						
eligible for a Sr. Citizen exemption. You must apply by 3/1.						

Property description(s): 13 04 07

PENALTY SCHEDULE	Penaity/Interest	<u>Amount</u>	Total Due
Due By: 01/31/2017	0.00	2,400.43	2,400.43
02/28/2017	24.00	2,400.43	2,424.43
03/31/2017	48.01	2,400.43	2,448.44

TOTAL TAXES DUE

\$2,400.43

Apply For Third Party Notification By: 11/01/2017

### CHECK BOX [ ] AND RETURN ENTIRE BILL FOR RECEIPT

Bill No. 000784 2017 TOWN & COUNTY TAXES 046000 46.001-1-21.3 RECEIVER'S STUB Mansfield Town of: Pay By: 01/31/2017 **Bank Code** 0.00 2,400.43 2,400,43 School: Ellicottville Cent 02/28/2017 24.00 2,400.43 2,424.43 Property Address: TOTAL TAXES DUE 7136 Ellicottville-Maples Rd 03/31/2017 48.01 2,400.43 2,448.44 \$2,400.43

Scoma Peter Scoma Vivian Marie 19 Chestnut St Lancaster, NY 14086



\* For Fiscal Year 01/01/2017 to 12/31/2017

\* Warrant Date 01/01/2017

Bill No. Sequence No.

000785 714

Page No.

1 of 1

### MAKE CHECKS PAYABLE TO:

Betty Jane Horning, Collector Town of Mansfield 7691 Toad Hollow Rd Little Valley, NY 14755 716-938-9360 716-257-9288

#### TO PAY IN PERSON

Monday 9:30AM-3:30PM Thursday 5PM-8PM Saturday 9AM-1PM At Mansfield Town Hall 7691 Toad Hollow Rd

# SWIS S/B/L ADDRESS & LEGAL DESCRIPTION & CK DIGIT

36.004-1-32 046000

Address: 7660 Toad Hollow Rd

Town of: Mansfield Catt-LV Central School:

NYS Tax & Finance School District Code:

70,000

100.00

70,000

210 - 1 Family Res Roll Sect. 1

Parcel Acreage: Account No.

**Bank Code** 

CNTY 21,300,484 **Estimated State Aid:** 

1.30

TOWN 143,891

# PROPERTY TAXPAYER'S BILL OF RIGHTS

Scott Bradley G

7660 Toad Hollow Rd Little Valley, NY 14755

The Total Assessed Value of this property is:

The Uniform Percentage of Value used to establish assessments in your municipality was: The assessor estimates the Full Market Value of this property as of July 1, 2015 was:

If you feel your assessment is too high, you have the right to seek a reduction in the future. For further information, please talk to your assessor or go to www.cattco.org/real\_property. Please note that the period for filing complaints

on the above assessment has passed.

<b>Exemption</b>	Value <u>Tax Purpose</u> <u>Full Value Estimate</u>	<u>Exemption</u>	<u>Value</u> <u>Tax Purpose</u>	Full Value Estimate
Vet War Ct	10,500 COUNTY/TOWN 10,500	Aged C/t/s	29,750 COUNTY	29,750
Aged C/t/s	29,750 TOWN 29,750			

PROPERTY TAXE <u>Taxing Purpose</u>	<u>s</u>	Total Tax Levy	% Change From <u>Prior Year</u>	<b>Taxable Assessed Value or Units</b>	Rates per \$1000 or per Unit	Tax Amount	
County Tax - 2017		54,596,538	2.2	29,750.00	12.855235	382.44	
Town Tax - 2017		609,801	10.4	29,750.00	5.099040	151.70	
Fire	TOTAL	55,000	1.0	70,000.00	1.249200	87.44	
If 65 or over, and this is your primary residence, you may be							

eligible for a Sr. Citizen exemption. You must apply by 3/1. For more information, call your assessor at 716/307-3959 Taxes from one or more prior levies remain due and owing. For payment information contact the County Treasurers Office at 716/701-3296 or 716/938-2290.

CONTINUED FAILURE TO PAY ALL OF THE TAXES LEVIED AGAINST THE PROPERTY WILL RESULT IN THE LOSS OF YOUR PROPERTY.

Property description(s): 39 04 07

PENALTY SCHEDULE	Penalty/Interest	Amount	Total Due	$T \cap T$
Due By: 01/31/2017	0.00	621.58	621.58	TOT
02/28/2017	6.22	621.58	627.80	
03/31/2017	12.43	621.58	634.01	

TAL TAXES DUE

\$621.58

000785

\$621.58

36.004-1-32

Apply For Third Party Notification By: 11/01/2017

### CHECK BOX [ ] AND RETURN ENTIRE BILL FOR RECEIPT

Bill No. 2017 TOWN & COUNTY TAXES 046000 RECEIVER'S STUB Mansfield Town of: Pay By: 01/31/2017 **Bank Code** 0.00 621.58 621.58 School: Catt-LV Central 02/28/2017 6.22 621.58 627.80 Property Address: 7660 Toad Hollow Rd

Scott Bradley G 7660 Toad Hollow Rd Little Valley, NY 14755 03/31/2017 634.01 12.43 621.58

TOTAL TAXES DUE

\*\* Prior Taxes Due \*\*



\* For Fiscal Year 01/01/2017 to 12/31/2017

\* Warrant Date 01/01/2017

Bill No. Sequence No.

000786 715

Page No.

1 of 1

# MAKE CHECKS PAYABLE TO:

Betty Jane Horning, Collector Town of Mansfield 7691 Toad Hollow Rd Little Valley, NY 14755 716-938-9360 716-257-9288

#### TO PAY IN PERSON

Monday 9:30AM-3:30PM Thursday 5PM-8PM Saturday 9AM-1PM At Mansfield Town Hall 7691 Toad Hollow Rd

# SWIS S/B/L ADDRESS & LEGAL DESCRIPTION & CK DIGIT

45.003-1-20.1 046000

Address: 6572 Toad Hollow Rd

Town of: Mansfield Catt-LV Central School:

NYS Tax & Finance School District Code:

210 - 1 Family Res Roll Sect. 1

1.15

Parcel Acreage:

Account No.

**Bank Code** 

CNTY 21,300,484 **Estimated State Aid:** 

39,900

100.00

39,900

TOWN 143,891

PROPERTY TAXPAYER'S BILL OF RIGHTS

Scott Bradley G

7660 Toad Hollow Rd Little Valley, NY 14755

The Total Assessed Value of this property is:

For more information, call your assessor at 716/307-3959

The Uniform Percentage of Value used to establish assessments in your municipality was:

The assessor estimates the Full Market Value of this property as of July 1, 2015 was: If you feel your assessment is too high, you have the right to seek a reduction in the future. For further information,

please talk to your assessor or go to www.cattco.org/real\_property. Please note that the period for filing complaints on the above assessment has passed.

Value Tax Purpose Full Value Estimate Value Exemption Exemption Tax Purpose Full Value Estimate

PROPERTY TAXES		% Change From	Taxable Assessed Value or Units	Rates per \$1000			
Taxing Purpose	Total Tax Levy	Prior Year		or per Unit	Tax Amount		
County Tax - 2017	54,596,538	2.2	39,900.00	12.855235	512.92		
Town Tax - 2017	609,801	10.4	39,900.00	5.099040	203.45		
L.v. Fire Protection TOTA	L 21,500	0.0	39,900.00	.696210	27.78		
If 65 or over, and this is your primary residence, you may be							
eligible for a Sr. Citizen exemption. You must apply by 3/1.							

Property description(s): 59 04 07

Penalty/Interest	Amount	<u> 1 otal Due</u>
0.00	744.15	744.15
7.44	744.15	751.59
14.88	744.15	759.03
	<b>0.00</b> 7.44	<b>0.00 744.15</b> 7.44 744.15

TOTAL TAXES DUE

\$744.15

Apply For Third Party Notification By: 11/01/2017

### CHECK BOX [ ] AND RETURN ENTIRE BILL FOR RECEIPT

Bill No. 000786 2017 TOWN & COUNTY TAXES 046000 45.003-1-20.1 RECEIVER'S STUB Mansfield Town of: Pay By: 01/31/2017 **Bank Code** 0.00 744.15 744.15 School: Catt-LV Central 02/28/2017 7.44 744.15 751.59 Property Address: 6572 Toad Hollow Rd TOTAL TAXES DUE 03/31/2017 14.88 744.15 759.03 \$744.15

Scott Bradley G 7660 Toad Hollow Rd Little Valley, NY 14755



\* For Fiscal Year 01/01/2017 to 12/31/2017

\* Warrant Date 01/01/2017

Bill No. Sequence No.

000787 716

Page No.

1 of 1

# MAKE CHECKS PAYABLE TO:

Betty Jane Horning, Collector Town of Mansfield 7691 Toad Hollow Rd Little Valley, NY 14755 716-938-9360 716-257-9288

#### TO PAY IN PERSON

Monday 9:30AM-3:30PM Thursday 5PM-8PM Saturday 9AM-1PM At Mansfield Town Hall 7691 Toad Hollow Rd

46.003-1-21.14 046000 Address: 6558 Plum Creek Rd

Town of: Mansfield Ellicottville Cent School:

NYS Tax & Finance School District Code:

SWIS S/B/L ADDRESS & LEGAL DESCRIPTION & CK DIGIT

210 - 1 Family Res Roll Sect. 1

Parcel Acreage: 5.24

Account No.

**Bank Code** 

CNTY 21,300,484 **Estimated State Aid:** 450,000

TOWN 143,891

PROPERTY TAXPAYER'S BILL OF RIGHTS

Scroxton Bruce

Bemus Point, NY 14712

PO Box 128

The Total Assessed Value of this property is:

The Uniform Percentage of Value used to establish assessments in your municipality was: 100.00 The assessor estimates the Full Market Value of this property as of July 1, 2015 was: 450,000

If you feel your assessment is too high, you have the right to seek a reduction in the future. For further information, please talk to your assessor or go to www.cattco.org/real\_property. Please note that the period for filing complaints

on the above assessment has passed.

For more information, call your assessor at 716/307-3959

Value Tax Purpose Full Value Estimate Value Exemption Exemption Tax Purpose Full Value Estimate

PROPERTY TAXES <u>Taxing Purpose</u>	Total Tax Levy	% Change From <u>Prior Year</u>	Taxable Assessed Value or Units	Rates per \$1000 or per Unit	Tax Amount		
County Tax - 2017	54,596,538	2.2	450,000.00	12.855235	5,784.86		
Town Tax - 2017	609,801	10.4	450,000.00	5.099040	2,294.57		
Evil Fire Protection TOTAL	24,291	0.0	450,000.00	.525293	236.38		
If 65 or over, and this is your primary residence, you may be							
eligible for a Sr. Citizen exemption. You must apply by 3/1.							

Ff 200.00 Property description(s): 03 04 07 Lot 22 Plum Creek N PENALTY SCHEDULE Penalty/Interest Amount **Total Due** Due By: 01/31/2017 0.00 8.315.81 8.315.81 02/28/2017 8.398.97 83.16 8.315.81 03/31/2017 166.32 8,315.81 8,482.13

TOTAL TAXES DUE

\$8,315.81

000787

\$8,315.81

Bill No.

**Bank Code** 

046000 46.003-1-21.14

TOTAL TAXES DUE

Apply For Third Party Notification By: 11/01/2017

6558 Plum Creek Rd

#### CHECK BOX [ ] AND RETURN ENTIRE BILL FOR RECEIPT

2017 TOWN & COUNTY TAXES RECEIVER'S STUB Mansfield Town of: Pay By: 01/31/2017 School: Ellicottville Cent

0.00 8.315.81 8.315.81 02/28/2017 83.16 8,315.81 8,398.97 03/31/2017 166.32 8,315.81 8,482.13

Scroxton Bruce PO Box 128 Bemus Point, NY 14712

Property Address:



\* For Fiscal Year 01/01/2017 to 12/31/2017

\* Warrant Date 01/01/2017

Bill No. Sequence No.

000788 717

Page No.

717 1 of 1

### MAKE CHECKS PAYABLE TO:

Betty Jane Horning, Collector Town of Mansfield 7691 Toad Hollow Rd Little Valley, NY 14755 716-938-9360 716-257-9288

#### TO PAY IN PERSON

Monday 9:30AM-3:30PM Thursday 5PM-8PM Saturday 9AM-1PM At Mansfield Town Hall 7691 Toad Hollow Rd

# SWIS S/B/L ADDRESS & LEGAL DESCRIPTION & CK DIGIT

046000 45.002-1-19

**Address:** 7760 Hollister Hill Rd

**Town of:** Mansfield **School:** Ellicottville Cent

NYS Tax & Finance School District Code:

66,000

100.00

66,000

210 - 1 Family Res Roll Sect. 1
Parcel Acreage: 5.28

Parcel Acreage: Account No. 0187

Bank Code

**Estimated State Aid:** CNTY 21,300,484

TOWN 143,891

PROPERTY TAXPAYER'S BILL OF RIGHTS

Seelev Denise M

Meyer Barbara J 4461 Arondale Dr

The Total Assessed Value of this property is:

The Uniform Percentage of Value used to establish assessments in your municipality was:

Williamsville, NY 14221

The assessor estimates the Full Market Value of this property as of July 1, 2015 was:

If you feel your assessment is too high, you have the right to seek a reduction in the future. For further information, please talk to your assessor or go to www.cattco.org/real\_property. Please note that the period for filing complaints

on the above assessment has passed.

For more information, call your assessor at 716/307-3959

<u>Exemption</u> <u>Value Tax Purpose</u> <u>Full Value Estimate</u> <u>Exemption</u> <u>Value Tax Purpose</u> <u>Full Value Estimate</u>

PROPERTY TAXES	<u>S</u>		% Change From	Taxable Assessed Value or Units	Rates per \$1000			
Taxing Purpose		Total Tax Levy	Prior Year		or per Unit	Tax Amount		
County Tax - 2017		54,596,538	2.2	66,000.00	12.855235	848.45		
Town Tax - 2017		609,801	10.4	66,000.00	5.099040	336.54		
Fire	TOTAL	55,000	1.0	66,000.00	1.249200	82.45		
If 65 or over, and this is your primary residence, you may be								
eligible for a Sr. Citiz	eligible for a Sr. Citizen exemption. You must apply by 3/1.							

Property description(s): 29 04 07

PENALTY SCHEDULE	Penaity/Interest	<u>Amount</u>	Total Due
Due By: 01/31/2017	0.00	1,267.44	1,267.44
02/28/2017	12.67	1,267.44	1,280.11
03/31/2017	25.35	1,267.44	1,292.79

TOTAL TAXES DUE

\$1,267.44

Apply For Third Party Notification By: 11/01/2017

Taxes paid by \_\_\_\_\_CA CH

# CHECK BOX [ ] AND RETURN ENTIRE BILL FOR RECEIPT

Bill No. 000788 2017 TOWN & COUNTY TAXES 046000 RECEIVER'S STUB 45.002-1-19 Mansfield Town of: Pay By: 01/31/2017 **Bank Code** 0.00 1,267,44 1,267,44 School: Ellicottville Cent 02/28/2017 12.67 1,267.44 1,280.11 Property Address: 7760 Hollister Hill Rd TOTAL TAXES DUE 03/31/2017 25.35 1,267.44 1,292.79 \$1,267.44

Seeley Denise M Meyer Barbara J 4461 Arondale Dr Williamsville, NY 14221



\* For Fiscal Year 01/01/2017 to 12/31/2017

\* Warrant Date 01/01/2017

Bill No. Sequence No.

000789 718

Page No. 1 of 1

### MAKE CHECKS PAYABLE TO:

Betty Jane Horning, Collector Town of Mansfield 7691 Toad Hollow Rd Little Valley, NY 14755 716-938-9360 716-257-9288

#### TO PAY IN PERSON

Monday 9:30AM-3:30PM Thursday 5PM-8PM Saturday 9AM-1PM At Mansfield Town Hall 7691 Toad Hollow Rd

# SWIS S/B/L ADDRESS & LEGAL DESCRIPTION & CK DIGIT

55.001-2-16 046000

Address: 6450 Plum Creek Rd

Town of: Mansfield Ellicottville Cent School:

NYS Tax & Finance School District Code:

210 - 1 Family Res Roll Sect. 1

1.55

Parcel Acreage: Account No.

**Bank Code** 

CNTY 21,300,484 **Estimated State Aid:** 

230,000

100.00

230,000

TOWN 143,891

PROPERTY TAXPAYER'S BILL OF RIGHTS

Sellitto Michael D

Lancaster, NY 14086

Sellitto Lynn M 10 Tiffany Ln

The Total Assessed Value of this property is:

For more information, call your assessor at 716/307-3959

The Uniform Percentage of Value used to establish assessments in your municipality was:

The assessor estimates the Full Market Value of this property as of July 1, 2015 was:

If you feel your assessment is too high, you have the right to seek a reduction in the future. For further information, please talk to your assessor or go to www.cattco.org/real\_property. Please note that the period for filing complaints on the above assessment has passed.

Value Tax Purpose Full Value Estimate Value Exemption Exemption Tax Purpose Full Value Estimate

PROPERTY TAXES  Taxing Purpose		Total Tax Levy	% Change From <u>Prior Year</u>	Taxable Assessed Value or Units	Rates per \$1000 or per Unit	Tax Amount	
County Tax - 2017		54,596,538	2.2	230,000.00	12.855235	2,956.70	
Town Tax - 2017		609,801	10.4	230,000.00	5.099040	1,172.78	
Evil Fire Protection	TOTAL	24,291	0.0	230,000.00	.525293	120.82	
If 65 or over, and this is your primary residence, you may be							
eligible for a Sr. Citizen	exemption.	You must apply by 3/1.					

Property description(s): 02 04 07

PENALTY SCHEDULE	Penaity/Interest	<u>Amount</u>	Total Due
Due By: 01/31/2017	0.00	4,250.30	4,250.30
02/28/2017	42.50	4,250.30	4,292.80
03/31/2017	85.01	4,250.30	4,335.31

TOTAL TAXES DUE

\$4,250.30

000789

55.001-2-16

Bill No.

046000

**Bank Code** 

Apply For Third Party Notification By: 11/01/2017

### CHECK BOX [ ] AND RETURN ENTIRE BILL FOR RECEIPT

2017 TOWN & COUNTY TAXES RECEIVER'S STUB Mansfield Town of: Pay By: 01/31/2017 0.00 4.250.30 School: Ellicottville Cent Property Address: 6450 Plum Creek Rd

4.250.30 02/28/2017 42.50 4,250.30 4,292.80 03/31/2017 85.01 4,250.30 4,335.31

TOTAL TAXES DUE \$4,250.30

Sellitto Michael D Sellitto Lynn M 10 Tiffany Ln Lancaster, NY 14086



\* For Fiscal Year 01/01/2017 to 12/31/2017

\* Warrant Date 01/01/2017

Bill No. Sequence No. Page No. 000790 719

719 1 of 1

#### MAKE CHECKS PAYABLE TO:

Betty Jane Horning, Collector Town of Mansfield 7691 Toad Hollow Rd Little Valley, NY 14755 716-938-9360 716-257-9288

#### TO PAY IN PERSON

Monday 9:30AM-3:30PM Thursday 5PM-8PM Saturday 9AM-1PM At Mansfield Town Hall 7691 Toad Hollow Rd

# SWIS S/B/L ADDRESS & LEGAL DESCRIPTION & CK DIGIT

04600045.018-1-62Address:W Hill RdTown of:MansfieldSchool:Catt-LV Central

NYS Tax & Finance School District Code:

10.500

314 - Rural vac<10 **Roll Sect.** 1

Parcel Dimensions: 200.00 X 0.00

Account No. 0526

**Bank Code** 

**Estimated State Aid:** 

CNTY 21,300,484

TOWN 143,891

# PROPERTY TAXPAYER'S BILL OF RIGHTS

Semlitsch Carol A

PO Box 2383 Buffalo, NY 14219

The Total Assessed Value of this property is:

The **Uniform Percentage of Value** used to establish assessments in your municipality was: 100.00
The assessor estimates the **Full Market Value** of this property **as of July 1, 2015 was:** 10,500

If you feel your assessment is too high, you have the right to seek a reduction in the future. For further information, please talk to your assessor or go to www.cattco.org/real\_property. Please note that the period for filing complaints

on the above assessment has passed.

Exemption	Value	Tax Purpose	Full Value Estimate	Exemption	Value	Tax Purpose	Full Value Estimate
Exchiption	v aruc	Tux Turpose	I dii value Estillate	Excliption	v aruc	Tax Turpose	Tull value Estillate

PROPERTY TAXES		% Change From	Taxable Assessed Value or Units	Rates per \$1000		
Taxing Purpose	Total Tax Levy		14.14070 120000000 V 41.40 01 01.100	or per Unit	Tax Amount	
County Tax - 2017	54,596,533	8 2.2	10,500.00	12.855235	134.98	
Town Tax - 2017	609,80	1 10.4	10,500.00	5.099040	53.54	
L.v. Fire Protection T	TOTAL 21,50	0.0	10,500.00	.696210	7.31	
If 65 or over, and this is	your primary residence, you ma	ny be				
eligible for a Sr. Citizen exemption. You must apply by 3/1.						
For more information, ca	all your assessor at 716/307-395	59				

Property description(s): 59 04 07 Indian Village Sub Div

		1 otal Due
0.00	195.83	195.83
1.96	195.83	197.79
3.92	195.83	199.75
	1.96	1.96 195.83

TOTAL TAXES DUE

\$195.83

Apply For Third Party Notification By: 11/01/2017

Taxes paid by \_\_\_\_\_CA CH

### CHECK BOX [ ] AND RETURN ENTIRE BILL FOR RECEIPT

Bill No. 000790 2017 TOWN & COUNTY TAXES 046000 RECEIVER'S STUB 45.018-1-62 Mansfield Town of: Pay By: 01/31/2017 **Bank Code** 0.00 195.83 195.83 School: Catt-LV Central 02/28/2017 1.96 195.83 197.79 Property Address: W Hill Rd TOTAL TAXES DUE 03/31/2017 3.92 195.83 199.75 \$195.83

Semlitsch Carol A PO Box 2383 Buffalo, NY 14219



\* For Fiscal Year 01/01/2017 to 12/31/2017

\* Warrant Date 01/01/2017

Bill No. Sequence No.

000791 720

Page No. 1 of 1

# MAKE CHECKS PAYABLE TO:

Betty Jane Horning, Collector Town of Mansfield 7691 Toad Hollow Rd Little Valley, NY 14755 716-938-9360 716-257-9288

#### TO PAY IN PERSON

Monday 9:30AM-3:30PM Thursday 5PM-8PM Saturday 9AM-1PM At Mansfield Town Hall 7691 Toad Hollow Rd

Seneca Construction Svcs

PO Box 93 Salamanca, NY 14779

# SWIS S/B/L ADDRESS & LEGAL DESCRIPTION & CK DIGIT

54.001-3-28 046000 Address: Co Rd 5 Town of: Mansfield Catt-LV Central School:

NYS Tax & Finance School District Code:

314 - Rural vac<10 Roll Sect. 1 **Parcel Dimensions:** 370.00 X 80.00

Account No.

**Bank Code** 

CNTY 21,300,484 **Estimated State Aid:** 

1.000

1.000

100.00

TOWN 143,891

PROPERTY TAXPAYER'S BILL OF RIGHTS

The Total Assessed Value of this property is:

The Uniform Percentage of Value used to establish assessments in your municipality was: The assessor estimates the Full Market Value of this property as of July 1, 2015 was:

If you feel your assessment is too high, you have the right to seek a reduction in the future. For further information, please talk to your assessor or go to www.cattco.org/real\_property. Please note that the period for filing complaints

on the above assessment has passed.

For more information, call your assessor at 716/307-3959

Value Tax Purpose Full Value Estimate Value Exemption Exemption Tax Purpose Full Value Estimate

PROPERTY TAXES			% Change From	Taxable Assessed Value or Units	Rates per \$1000	
Taxing Purpose		Total Tax Levy	Prior Year	Tunus Tabbesseu Vuide 62 Cinus	or per Unit	Tax Amount
County Tax - 2017		54,596,538	2.2	1,000.00	12.855235	12.86
Town Tax - 2017		609,801	10.4	1,000.00	5.099040	5.10
L.v. Fire Protection	TOTAL	21,500	0.0	1,000.00	.696210	0.70
If 65 or over, and this	is your prima	ry residence, you may be				
eligible for a Sr. Citize	en exemption.	You must apply by 3/1.				

Property description(s): 65 04 07

PENALTY SCHEDULE	Penaity/Interest	<u>Amount</u>	Total Due
Due By: 01/31/2017	0.00	18.66	18.66
02/28/2017	0.19	18.66	18.85
03/31/2017	0.37	18.66	19.03

TOTAL TAXES DUE

\$18.66

Apply For Third Party Notification By: 11/01/2017

### CHECK BOX [ ] AND RETURN ENTIRE BILL FOR RECEIPT

Bill No. 000791 2017 TOWN & COUNTY TAXES 046000 RECEIVER'S STUB 54.001-3-28 Mansfield Town of: Pay By: 01/31/2017 **Bank Code** 0.00 18.66 18.66 School: Catt-LV Central 02/28/2017 0.19 18.66 18.85 Property Address: Co Rd 5 TOTAL TAXES DUE 03/31/2017 0.37 18.66 19.03 \$18.66

Seneca Construction Svcs PO Box 93

Salamanca, NY 14779



\* For Fiscal Year 01/01/2017 to 12/31/2017

\* Warrant Date 01/01/2017

Bill No. Sequence No. Page No.

000792 721

1 of 1

#### MAKE CHECKS PAYABLE TO:

Betty Jane Horning, Collector Town of Mansfield 7691 Toad Hollow Rd Little Valley, NY 14755 716-938-9360 716-257-9288

#### TO PAY IN PERSON

Monday 9:30AM-3:30PM Thursday 5PM-8PM Saturday 9AM-1PM At Mansfield Town Hall 7691 Toad Hollow Rd

# SWIS S/B/L ADDRESS & LEGAL DESCRIPTION & CK DIGIT

54.002-1-11.12 046000 Address: **Dublin** Ter Town of: Mansfield Catt-LV Central School:

NYS Tax & Finance School District Code:

314 - Rural vac<10 Roll Sect. 1 2.00

Parcel Acreage: Account No.

**Bank Code** 

**Estimated State Aid:** 

CNTY 21,300,484

TOWN 143,891

# PROPERTY TAXPAYER'S BILL OF RIGHTS

Shaffer Debra

5095 Old Goodrich Rd Clarence, NY 14031

The Total Assessed Value of this property is:

For more information, call your assessor at 716/307-3959

13,700

The Uniform Percentage of Value used to establish assessments in your municipality was: 100.00 The assessor estimates the Full Market Value of this property as of July 1, 2015 was: 13,700

If you feel your assessment is too high, you have the right to seek a reduction in the future. For further information, please talk to your assessor or go to www.cattco.org/real\_property. Please note that the period for filing complaints on the above assessment has passed.

Value Tax Purpose Full Value Estimate Value Exemption Exemption Tax Purpose Full Value Estimate

PROPERTY TAXES		% Change From	Taxable Assessed Value or Units	Rates per \$1000	
Taxing Purpose	Total Tax Levy	Prior Year		or per Unit	Tax Amount
County Tax - 2017	54,596,538	2.2	13,700.00	12.855235	176.12
Town Tax - 2017	609,801	10.4	13,700.00	5.099040	69.86
L.v. Fire Protection TOTAL	21,500	0.0	13,700.00	.696210	9.54
If 65 or over, and this is your primary residence, you may be					
eligible for a Sr. Citizen exemption. You must apply by 3/1.					

Property description(s): 34 04 07

Penaity/Interest	Amount	<u> 1 otal Due</u>	п
0.00	255.52	255.52	J
2.56	255.52	258.08	
5.11	255.52	260.63	
	<b>0.00</b> 2.56	0.00         255.52           2.56         255.52	0.00         255.52         255.52           2.56         255.52         258.08

TOTAL TAXES DUE

\$255.52

Apply For Third Party Notification By: 11/01/2017

### CHECK BOX [ ] AND RETURN ENTIRE BILL FOR RECEIPT

Bill No. 000792 2017 TOWN & COUNTY TAXES 046000 54.002-1-11.12 RECEIVER'S STUB Mansfield Town of: Pay By: 01/31/2017 **Bank Code** 0.00 255.52 255.52 School: Catt-LV Central 02/28/2017 2.56 255.52 258.08 Property Address: Dublin Ter TOTAL TAXES DUE 03/31/2017 255.52 260.63 5.11 \$255.52

Shaffer Debra 5095 Old Goodrich Rd Clarence, NY 14031



\* For Fiscal Year 01/01/2017 to 12/31/2017

\* Warrant Date 01/01/2017

Bill No. Sequence No. Page No. 000793 722

1 of 1

# SWIS S/B/L ADDRESS & LEGAL DESCRIPTION & CK DIGIT

**MAKE CHECKS PAYABLE TO:** 

Betty Jane Horning, Collector Town of Mansfield 7691 Toad Hollow Rd Little Valley, NY 14755 716-938-9360 716-257-9288 TO PAY IN PERSON

Monday 9:30AM-3:30PM
Thursday 5PM-8PM
Saturday 9AM-1PM
At Mansfield Town Hall
7691 Toad Hollow Rd

Shannon Janis M Shannon William F PO Box 947

PO Box 947 Ellicottville, NY 14731 046000 55.001-1-17.4

Address: 7603 Dublin Hollow Rd

**Town of:** Mansfield **School:** Ellicottville Cent

**Estimated State Aid:** 

NYS Tax & Finance School District Code:

305,400

100.00

305,400

210 - 1 Family Res Roll Sect. 1

Parcel Acreage: 10.00 Account No. 1103

Bank Code

CNTY 21,300,484

TOWN 143,891

PROPERTY TAXPAYER'S BILL OF RIGHTS

The Total Assessed Value of this property is:

For more information, call your assessor at 716/307-3959

The Uniform Percentage of Value used to establish assessments in your municipality was:

The assessor estimates the Full Market Value of this property as of July 1, 2015 was:

If you feel your assessment is too high, you have the right to seek a reduction in the future. For further information, please talk to your assessor or go to www.cattco.org/real\_property. Please note that the period for filing complaints on the above assessment has passed.

Exemption Value Tax Purpose Full Value Estimate Exemption Value Tax Purpose Full Value Estimate

PROPERTY TAXES Taxing Purpose	Total Tax Levy	% Change From Prior Year	Taxable Assessed Value or Units	Rates per \$1000 or per Unit	Tor Amount	
Taxing Purpose	Total Tax Levy	rrior rear		or per Umi	Tax Amount	
County Tax - 2017	54,596,538	2.2	305,400.00	12.855235	3,925.99	
Town Tax - 2017	609,801	10.4	305,400.00	5.099040	1,557.25	
L.v. Fire Protection TOTAL	21,500	0.0	305,400.00	.696210	212.62	
If 65 or over, and this is your primary residence, you may be						
eligible for a Sr. Citizen exemption. You must apply by 3/1.						

Property description(s): 17 04 07

PENALTY SC.	HEDULE	Penaity/Interest	<u>Amount</u>	Total Due
Due By: 01/31	/2017	0.00	5,695.86	5,695.86
02/28	/2017	56.96	5,695.86	5,752.82
03/31	/2017	113.92	5,695.86	5,809.78

TOTAL TAXES DUE

\$5,695.86

Apply For Third Party Notification By: 11/01/2017

Taxes paid by \_\_\_\_\_CA CH

#### CHECK BOX [ ] AND RETURN ENTIRE BILL FOR RECEIPT

Bill No. 000793 2017 TOWN & COUNTY TAXES 046000 55.001-1-17.4 RECEIVER'S STUB Mansfield Town of: Pay By: 01/31/2017 **Bank Code** 0.00 5,695.86 5,695.86 School: Ellicottville Cent 02/28/2017 56.96 5,695.86 5,752.82 Property Address: 7603 Dublin Hollow Rd TOTAL TAXES DUE 113.92 03/31/2017 5,695.86 5,809.78 \$5,695.86

Shannon Janis M Shannon William F PO Box 947 Ellicottville, NY 14731



\* For Fiscal Year 01/01/2017 to 12/31/2017

\* Warrant Date 01/01/2017

Bill No. Sequence No.

000795 723

Page No. 1 of 1

#### MAKE CHECKS PAYABLE TO:

Betty Jane Horning, Collector Town of Mansfield 7691 Toad Hollow Rd Little Valley, NY 14755 716-938-9360 716-257-9288

#### TO PAY IN PERSON

Monday 9:30AM-3:30PM Thursday 5PM-8PM Saturday 9AM-1PM At Mansfield Town Hall 7691 Toad Hollow Rd

# SWIS S/B/L ADDRESS & LEGAL DESCRIPTION & CK DIGIT

54.002-1-19.2 046000 Address: 7704 Dublin Rd Town of: Mansfield Catt-LV Central School:

NYS Tax & Finance School District Code:

311 - Res vac land Roll Sect. 1 **Parcel Dimensions:** 100.00 X 185.75

Account No.

**Bank Code** 

**Estimated State Aid:** 

CNTY 21,300,484

TOWN 143,891

#### PROPERTY TAXPAYER'S BILL OF RIGHTS

Shaul Dianne E

56 Union St Gowanda, NY 14070

The Total Assessed Value of this property is:

12,400 The Uniform Percentage of Value used to establish assessments in your municipality was: 100.00 The assessor estimates the Full Market Value of this property as of July 1, 2015 was: 12,400

If you feel your assessment is too high, you have the right to seek a reduction in the future. For further information, please talk to your assessor or go to www.cattco.org/real\_property. Please note that the period for filing complaints on the above assessment has passed.

Value Tax Purpose Full Value Estimate Value Exemption Exemption Tax Purpose Full Value Estimate

PROPERTY TAXES  Taxing Purpose	Total Tax Levy	% Change From <u>Prior Year</u>	Taxable Assessed Value or Units	Rates per \$1000 or per Unit	Tax Amount
County Tax - 2017	54,596,538	2.2	12,400.00	12.855235	159.40
Town Tax - 2017	609,801	10.4	12,400.00	5.099040	63.23
L.v. Fire Protection TO	TAL 21,500	0.0	12,400.00	.696210	8.63
If 65 or over, and this is your primary residence, you may be					
eligible for a Sr. Citizen exemption. You must apply by 3/1.					
For more information, call your assessor at 716/307-3959					

Property description(s): 25 04 07

PENALTY SCHEDULE	renaity/interest	Amount	Total Due
Due By: 01/31/2017	0.00	231.26	231.26
02/28/2017	2.31	231.26	233.57
03/31/2017	4.63	231.26	235.89

TOTAL TAXES DUE

\$231.26

Apply For Third Party Notification By: 11/01/2017

#### CHECK BOX [ ] AND RETURN ENTIRE BILL FOR RECEIPT

Bill No. 000795 2017 TOWN & COUNTY TAXES 046000 54.002-1-19.2 RECEIVER'S STUB Mansfield Town of: Pay By: 01/31/2017 **Bank Code** 0.00 231.26 231.26 School: Catt-LV Central 02/28/2017 2.31 231.26 233.57 Property Address: 7704 Dublin Rd TOTAL TAXES DUE 231.26 03/31/2017 235.89 4.63 \$231.26

Shaul Dianne E 56 Union St

Gowanda, NY 14070



\* For Fiscal Year 01/01/2017 to 12/31/2017

\* Warrant Date 01/01/2017

Bill No. Sequence No.

000796 724

Page No. 1 of 1

#### MAKE CHECKS PAYABLE TO:

Betty Jane Horning, Collector Town of Mansfield 7691 Toad Hollow Rd Little Valley, NY 14755 716-938-9360 716-257-9288

#### TO PAY IN PERSON

Monday 9:30AM-3:30PM Thursday 5PM-8PM Saturday 9AM-1PM At Mansfield Town Hall 7691 Toad Hollow Rd

# SWIS S/B/L ADDRESS & LEGAL DESCRIPTION & CK DIGIT

45.018-1-57 046000 Address: 6694 W Hill Rd Town of: Mansfield Catt-LV Central School:

NYS Tax & Finance School District Code:

260 - Seasonal res Roll Sect. 1

2.40

Parcel Acreage:

**Estimated State Aid:** 

Account No. 0506

**Bank Code** 

CNTY 21,300,484

TOWN 143,891

# PROPERTY TAXPAYER'S BILL OF RIGHTS

Siatkowski Karol

808 Amherst St Buffalo, NY 14216

The Total Assessed Value of this property is:

35,000 The Uniform Percentage of Value used to establish assessments in your municipality was: 100.00 The assessor estimates the Full Market Value of this property as of July 1, 2015 was: 35,000

If you feel your assessment is too high, you have the right to seek a reduction in the future. For further information, please talk to your assessor or go to www.cattco.org/real\_property. Please note that the period for filing complaints

on the above assessment has passed.

<b>Exemption</b>	Value	Tax Purpose	Full Value Estimate	<b>Exemption</b>	Value	Tax Purpose	Full Value Estimate

<u>S</u>	Total Tax Levy	% Change From <u>Prior Year</u>	Taxable Assessed Value or Units	Rates per \$1000 or per Unit	Tax Amount		
	54,596,538	2.2	35,000.00	12.855235	449.93		
	609,801	10.4	35,000.00	5.099040	178.47		
					558.26		
TOTAL	21,500	0.0	35,000.00	.696210	24.37		
If 65 or over, and this is your primary residence, you may be							
eligible for a Sr. Citizen exemption. You must apply by 3/1.							
, call your asses	sor at 716/307-3959						
	TOTAL is your primary en exemption.	Total Tax Levy 54,596,538 609,801  TOTAL 21,500 is your primary residence, you may be	Total Tax Levy  54,596,538 609,801  TOTAL 21,500 10.0  is your primary residence, you may be en exemption. You must apply by 3/1.	Total Tax Levy  54,596,538 609,801  TOTAL 21,500 10.0  35,000.00  TOTAL 21,500 21,500 35,000.00  TOTAL 21,500 35,000.00  Total Tax Levy  Output  Total Tax Levy  Prior Year  14xable Assessed value of Olits  10.4 35,000.00  35,000.00  35,000.00	Total Tax Levy Prior Year 54,596,538 2.2 35,000.00 12.855235 609,801 10.4 35,000.00 5.099040  TOTAL 21,500 0.0 35,000.00 .696210 is your primary residence, you may be en exemption. You must apply by 3/1.		

Taxes from one or more prior levies remain due and owing. For payment information contact the County Treasurers

Office at 716/701-3296 or 716/938-2290.

CONTINUED FAILURE TO PAY ALL OF THE TAXES LEVIED AGAINST THE

PROPERTY WILL RESULT IN THE LOSS OF YOUR PROPERTY.

Property description(s): 59	04	07	Indian Village Sub Div

PENALTY SCHEDULE	Penalty/Interest	Amount	Total Due
Due By: 01/31/2017	0.00	1,211.03	1,211.03
02/28/2017	12.11	1,211.03	1,223.14
03/31/2017	24.22	1,211.03	1,235.25

## TOTAL TAXES DUE

\$1,211.03

000796

Bill No.

\*\* Prior Taxes Due \*\*

Apply For Third Party Notification By: 11/01/2017

#### CHECK BOX [ ] AND RETURN ENTIRE BILL FOR RECEIPT

2017 TOWN & COUNTY TAXES 046000 RECEIVER'S STUB 45.018-1-57 Mansfield Town of: 1,211.03 Bank Code Pay By: 01/31/2017 0.00 1.211.03 School: Catt-LV Central 02/28/2017 12.11 1,211.03 1,223.14 TOTAL TAXES DUE Property Address: 6694 W Hill Rd 24.22 1,235.25 03/31/2017 1,211.03 \$1,211.03

Siatkowski Karol 808 Amherst St Buffalo, NY 14216



\* For Fiscal Year 01/01/2017 to 12/31/2017

\* Warrant Date 01/01/2017

Bill No. Sequence No.

000798 725

Page No. 1 of 1

MAKE CHECKS PAYABLE TO:

Betty Jane Horning, Collector Town of Mansfield 7691 Toad Hollow Rd Little Valley, NY 14755 716-938-9360 716-257-9288

TO PAY IN PERSON

Monday 9:30AM-3:30PM Thursday 5PM-8PM Saturday 9AM-1PM At Mansfield Town Hall 7691 Toad Hollow Rd

Catt-LV Central School: NYS Tax & Finance School District Code:

36.003-2-9.1

Eddy Rd

Mansfield

314 - Rural vac<10 Roll Sect. 1 Parcel Acreage: 2.80

SWIS S/B/L ADDRESS & LEGAL DESCRIPTION & CK DIGIT

Account No.

**Bank Code** 

046000

Address:

Town of:

CNTY 21,300,484 **Estimated State Aid:** 

12,700

TOWN 143,891

The Total Assessed Value of this property is:

Silver Fox Farms Llc

8 Ethier Dr Troy, NY 12180

PROPERTY TAXPAYER'S BILL OF RIGHTS

The Uniform Percentage of Value used to establish assessments in your municipality was: 100.00 The assessor estimates the Full Market Value of this property as of July 1, 2015 was: 12,700

If you feel your assessment is too high, you have the right to seek a reduction in the future. For further information, please talk to your assessor or go to www.cattco.org/real\_property. Please note that the period for filing complaints on the above assessment has passed.

Value Tax Purpose Full Value Estimate Value Exemption Exemption Tax Purpose Full Value Estimate

PROPERTY TAXE	<u>S</u>		% Change From	Taxable Assessed Value or Units	Rates per \$1000	
Taxing Purpose		Total Tax Levy	Prior Year		or per Unit	Tax Amount
County Tax - 2017		54,596,538	2.2	12,700.00	12.855235	163.26
Town Tax - 2017		609,801	10.4	12,700.00	5.099040	64.76
Fire	TOTAL	55,000	1.0	12,700.00	1.249200	15.86
If 65 or over, and this is your primary residence, you may be						
eligible for a Sr. Citizen exemption. You must apply by 3/1.						
For more information, call your assessor at 716/307-3959						

Property description(s): 54/55 04 07

PENALTY SCHEDULE	Penalty/Interest	Amount	Total Due	
Due By: 01/31/2017	0.00	243.88	243.88	T
02/28/2017	2.44	243.88	246.32	
03/31/2017	4.88	243.88	248.76	

OTAL TAXES DUE

\$243,88

Apply For Third Party Notification By: 11/01/2017

#### CHECK BOX [ ] AND RETURN ENTIRE BILL FOR RECEIPT

Bill No. 000798 2017 TOWN & COUNTY TAXES 046000 36.003-2-9.1 RECEIVER'S STUB Mansfield Town of: Pay By: 01/31/2017 **Bank Code** 0.00 243.88 243.88 School: Catt-LV Central 02/28/2017 2.44 243.88 246.32 Property Address: TOTAL TAXES DUE Eddy Rd 03/31/2017 4.88 243.88 248.76 \$243.88

Silver Fox Farms Llc 8 Ethier Dr Troy, NY 12180



\* For Fiscal Year 01/01/2017 to 12/31/2017

\* Warrant Date 01/01/2017

Bill No. Sequence No.

000799 726

Page No. 1 of 1

## MAKE CHECKS PAYABLE TO:

Betty Jane Horning, Collector Town of Mansfield 7691 Toad Hollow Rd Little Valley, NY 14755 716-938-9360 716-257-9288

#### TO PAY IN PERSON

Monday 9:30AM-3:30PM Thursday 5PM-8PM Saturday 9AM-1PM At Mansfield Town Hall 7691 Toad Hollow Rd

Simonin Kathleen Walsh Patrick & Timothy 69 Thistle Lea Williamsville, NY 14221

#### SWIS S/B/L ADDRESS & LEGAL DESCRIPTION & CK DIGIT

046000 46.001-1-4

Address: 7404 Ellicottville-Maples Rd

**Town of:** Mansfield **School:** Ellicottville Cent

**NYS Tax & Finance School District Code:** 

270 - Mfg housing Roll Sect. 1

Parcel Acreage: 53.30 Account No. 0416

Bank Code

**Estimated State Aid:** CNTY 21,300,484

TOWN 143,891

PROPERTY TAXPAYER'S BILL OF RIGHTS
The Total Assessed Value of this property is:

The Total Assessed Value of this property is:

125,000
The Uniform Percentage of Value used to establish assessments in your municipality was:

100.00
The assessor estimates the Full Market Value of this property as of July 1, 2015 was:

125,000

If you feel your assessment is too high, you have the right to seek a reduction in the future. For further information, please talk to your assessor or go to www.cattco.org/real\_property. Please note that the period for filing complaints on the above assessment has passed.

Exemption Value Tax Purpose Full Value Estimate Exemption Value Tax Purpose Full Value Estimate

PROPERTY TAXE	<u>S</u>		% Change From	Taxable Assessed Value or Units	Rates per \$1000	
Taxing Purpose		Total Tax Levy	Prior Year	Tulium 1 1 1 1 1 1 1 1 1 1 1 1 1 1 1 1 1 1 1	or per Unit	Tax Amount
County Tax - 2017		54,596,538	2.2	125,000.00	12.855235	1,606.90
Town Tax - 2017		609,801	10.4	125,000.00	5.099040	637.38
Fire	TOTAL	55,000	1.0	125,000.00	1.249200	156.15
If 65 or over, and this is your primary residence, you may be						
eligible for a Sr. Citizen exemption. You must apply by 3/1.						

Property description(s): 22 04 07 Ff 498.60

For more information, call your assessor at 716/307-3959

PENALTY SCHEDULE	Penalty/Interest	<b>Amount</b>	Total Due	
Due By: 01/31/2017	0.00	2,400.43	2,400.43	
02/28/2017	24.00	2,400.43	2,424.43	
03/31/2017	48.01	2,400.43	2,448.44	

TOTAL TAXES DUE

\$2,400.43

Apply For Third Party Notification By: 11/01/2017

Taxes paid by\_\_\_\_\_CA\_CI

#### CHECK BOX [ ] AND RETURN ENTIRE BILL FOR RECEIPT

Bill No. 000799 2017 TOWN & COUNTY TAXES 046000 RECEIVER'S STUB 46.001-1-4 Mansfield Town of: Pay By: 01/31/2017 **Bank Code** 0.00 2,400.43 2,400,43 School: Ellicottville Cent 02/28/2017 24.00 2,400.43 2,424.43 Property Address: TOTAL TAXES DUE 7404 Ellicottville-Maples Rd 03/31/2017 48.01 2,400.43 2,448.44 \$2,400.43

Simonin Kathleen Walsh Patrick & Timothy 69 Thistle Lea Williamsville, NY 14221



\* For Fiscal Year 01/01/2017 to 12/31/2017

\* Warrant Date 01/01/2017

Bill No. Sequence No. Page No. 000800 727

1 of 1

**MAKE CHECKS PAYABLE TO:** 

Betty Jane Horning, Collector

716-938-9360 716-257-9288

Town of Mansfield

7691 Toad Hollow Rd

Little Valley, NY 14755

TO PAY IN PERSON

Thursday 5PM-8PM Saturday 9AM-1PM At Mansfield Town Hall

Monday 9:30AM-3:30PM

7691 Toad Hollow Rd

SWIS S/B/L ADDRESS & LEGAL DESCRIPTION & CK DIGIT

046000 54.002-1-11.24

Address: Dublin Ter
Town of: Mansfield
School: Catt-LV Central

NYS Tax & Finance School District Code:

15.000

100.00

15.000

314 - Rural vac<10 **Roll Sect.** 1

2.81

Parcel Acreage:

Account No. 0867

**Bank Code** 

**Estimated State Aid:** CN1

CNTY 21,300,484

TOWN 143,891

PROPERTY TAXPAYER'S BILL OF RIGHTS
The Total Assessed Value of this property is:

Singer Herbert

8680 West Port Dr Niagara Falls, Ont, Canda

The Total Assessed Value of this property is:

For more information, call your assessor at 716/307-3959

L2H 0A3

The Uniform Percentage of Value used to establish assessments in your municipality was:

The assessor estimates the Full Morket Volum of this property as of July 1, 2015 was:

The assessor estimates the Full Market Value of this property as of July 1, 2015 was:

If you feel your assessment is too high, you have the right to seek a reduction in the future. For further information, please talk to your assessor or go to www.cattco.org/real\_property. Please note that the period for filing complaints on the above assessment has passed.

Exemption Value Tax Purpose Full Value Estimate Exemption Value Tax Purpose Full Value Estimate

PROPERTY TAXES <u>Taxing Purpose</u>	Total Tax Levy	% Change From <u>Prior Year</u>	Taxable Assessed Value or Units	Rates per \$1000 or per Unit	Tax Amount	
County Tax - 2017	54,596,538	2.2	15,000.00	12.855235	192.83	
Town Tax - 2017	609,801	10.4	15,000.00	5.099040	76.49	
L.v. Fire Protection TOTAL	21,500	0.0	15,000.00	.696210	10.44	
If 65 or over, and this is your primary residence, you may be						
eligible for a Sr. Citizen exemption	1. You must apply by 3/1.					

Property description(s): 34 04 07

PENALTY SCHEL	OULE <u>Penaity/Interest</u>	<u>Amount</u>	Total Due
Due By: 01/31/2017	0.00	279.76	279.76
02/28/2017	2.80	279.76	282.56
03/31/2017	5.60	279.76	285.36

TOTAL TAXES DUE

\$279.76

Apply For Third Party Notification By: 11/01/2017

Taxes paid by \_\_\_\_\_CA CH

#### CHECK BOX [ ] AND RETURN ENTIRE BILL FOR RECEIPT

Bill No. 000800 2017 TOWN & COUNTY TAXES 046000 54.002-1-11.24 RECEIVER'S STUB Mansfield Town of: Pay By: 01/31/2017 **Bank Code** 0.00 279.76 279.76 School: Catt-LV Central 02/28/2017 2.80 279.76 282.56 Property Address: Dublin Ter TOTAL TAXES DUE 03/31/2017 279.76 285.36 5.60 \$279.76

Singer Herbert 8680 West Port Dr Niagara Falls, Ont, Canda L2H 0A3



\* For Fiscal Year 01/01/2017 to 12/31/2017

\* Warrant Date 01/01/2017

Bill No. Sequence No.

000801 728

Page No. 1 of 1

## MAKE CHECKS PAYABLE TO:

Betty Jane Horning, Collector Town of Mansfield 7691 Toad Hollow Rd Little Valley, NY 14755 716-938-9360 716-257-9288

#### TO PAY IN PERSON

Monday 9:30AM-3:30PM Thursday 5PM-8PM Saturday 9AM-1PM At Mansfield Town Hall 7691 Toad Hollow Rd

# SWIS S/B/L ADDRESS & LEGAL DESCRIPTION & CK DIGIT

54.001-2-6.3 046000

Address: 6368 Kahler Hill Rd

Town of: Mansfield Catt-LV Central School:

NYS Tax & Finance School District Code:

240 - Rural res Roll Sect. 1

62.20

Parcel Acreage: Account No. 1022

**Bank Code** 

CNTY 21,300,484 **Estimated State Aid:** 

129,500

100.00

129,500

TOWN 143,891

PROPERTY TAXPAYER'S BILL OF RIGHTS

For more information, call your assessor at 716/307-3959

144 George St Hamburg, NY 14075

The Total Assessed Value of this property is:

Six in the Sticks LLC

The Uniform Percentage of Value used to establish assessments in your municipality was: The assessor estimates the Full Market Value of this property as of July 1, 2015 was:

If you feel your assessment is too high, you have the right to seek a reduction in the future. For further information, please talk to your assessor or go to www.cattco.org/real\_property. Please note that the period for filing complaints on the above assessment has passed.

Value Tax Purpose Full Value Estimate Value Exemption Exemption Tax Purpose Full Value Estimate

PROPERTY TAXES <u>Taxing Purpose</u>	Total Tax Levy	% Change From <u>Prior Year</u>	Taxable Assessed Value or Units	Rates per \$1000 or per Unit	Tax Amount	
County Tax - 2017	54,596,538	2.2	129,500.00	12.855235	1,664.75	
Town Tax - 2017	609,801	10.4	129,500.00	5.099040	660.33	
L.v. Fire Protection TOTAL	21,500	0.0	129,500.00	.696210	90.16	
If 65 or over, and this is your primary residence, you may be eligible for a Sr. Citizen exemption. You must apply by 3/1.						

Property description(s): 50 04 07

Ff 2010.0

PENALTY SCHEDULE	Penalty/Interest	Amount	<b>Total Due</b>
Due By: 01/31/2017	0.00	2,415.24	2,415.24
02/28/2017	24.15	2,415.24	2,439.39
03/31/2017	48.30	2,415.24	2,463.54

TOTAL TAXES DUE

48.30

\$2,415.24

000801

\$2,415.24

Apply For Third Party Notification By: 11/01/2017

2,463.54

#### CHECK BOX [ ] AND RETURN ENTIRE BILL FOR RECEIPT

Bill No. 2017 TOWN & COUNTY TAXES 046000 54.001-2-6.3 RECEIVER'S STUB Mansfield Town of: Pay By: 01/31/2017 **Bank Code** 0.00 2,415.24 2,415.24 School: Catt-LV Central 02/28/2017 24.15 2,415.24 2,439.39 Property Address: 6368 Kahler Hill Rd TOTAL TAXES DUE

03/31/2017

Six in the Sticks LLC 144 George St Hamburg, NY 14075



2,415.24

\* For Fiscal Year 01/01/2017 to 12/31/2017

\* Warrant Date 01/01/2017

Bill No. Sequence No.

000802 729

Page No. 1 of 1

#### MAKE CHECKS PAYABLE TO:

Betty Jane Horning, Collector Town of Mansfield 7691 Toad Hollow Rd Little Valley, NY 14755 716-938-9360 716-257-9288

#### TO PAY IN PERSON

Monday 9:30AM-3:30PM Thursday 5PM-8PM Saturday 9AM-1PM At Mansfield Town Hall 7691 Toad Hollow Rd

SWIS S/B/L ADDRESS & LEGAL DESCRIPTION & CK DIGIT

36.004-1-2 046000

Address: 8101 Otto-Maples Rd

Town of: Mansfield Catt-LV Central School:

NYS Tax & Finance School District Code:

202,000

112 - Dairy farm Roll Sect. 1

Parcel Acreage: 177.88 Account No. 0372

**Bank Code** 

**Estimated State Aid:** 

CNTY 21,300,484

TOWN 143,891

PROPERTY TAXPAYER'S BILL OF RIGHTS

Skeels Mary Jane

Little Valley, NY 14755

Butler David L 8054 Christ Hart Rd

The Total Assessed Value of this property is:

The Uniform Percentage of Value used to establish assessments in your municipality was:

100.00 The assessor estimates the Full Market Value of this property as of July 1, 2015 was: 202,000

If you feel your assessment is too high, you have the right to seek a reduction in the future. For further information, please talk to your assessor or go to www.cattco.org/real\_property. Please note that the period for filing complaints on the above assessment has passed.

Exemption	<u>Value Tax Purpose</u> <u>Full Value Estimate</u>	<u>Exemption</u>	Value	<u>Tax Purpose</u> <u>Full Value Estimate</u>
Vet C/t	650 COUNTY/TOWN 650	Ag Dist		CO/TOWN/SCH
Silo T/c/s	18 500 CO/TOWN/SCH 18 500			

PROPERTY TAXES	<u>S</u>		% Change From	Taxable Assessed Value or Units	Rates per \$1000	
Taxing Purpose		Total Tax Levy	Prior Year	Tullunio I appendica y unue o a culto	or per Unit	Tax Amount
County Tax - 2017		54,596,538	2.2	182,850.00	12.855235	2,350.58
Town Tax - 2017		609,801	10.4	182,850.00	5.099040	932.36
Fire	TOTAL	55,000	1.0	202,000.00	1.249200	252.34
If 65 or over, and this is your primary residence, you may be						
eligible for a Sr. Citizen exemption. You must apply by 3/1.						

MAY BE SUBJECT TO PAYMENT UNDER AG DIST LAW UNTIL 2020

For more information, call your assessor at 716/307-3959

Property description(s): 40/48 04 07

PENALTY SCHEDULE	renaity/interest	Amount	1 otal Due
Due By: 01/31/2017	0.00	3,535.28	3,535.28
02/28/2017	35.35	3,535.28	3,570.63
03/31/2017	70.71	3,535.28	3,605.99

TOTAL TAXES DUE

\$3,535.28

Apply For Third Party Notification By: 11/01/2017

CHECK BOX [ ] AND RETURN ENTIRE BILL FOR RECEIPT

Bill No. 000802 2017 TOWN & COUNTY TAXES 046000 RECEIVER'S STUB 36.004-1-2 Mansfield Town of: Pay By: 01/31/2017 **Bank Code** 0.00 3,535,28 3,535.28 School: Catt-LV Central 02/28/2017 35.35 3,535.28 3,570.63 Property Address: TOTAL TAXES DUE 8101 Otto-Maples Rd 70.71 3,605.99 03/31/2017 3.535.28 \$3,535.28

Skeels Mary Jane Butler David L 8054 Christ Hart Rd Little Valley, NY 14755



\* For Fiscal Year 01/01/2017 to 12/31/2017

\* Warrant Date 01/01/2017

Bill No. Sequence No. Page No. 000804 730

730 1 of 1

#### **MAKE CHECKS PAYABLE TO:**

Betty Jane Horning, Collector Town of Mansfield 7691 Toad Hollow Rd Little Valley, NY 14755 716-938-9360 716-257-9288

#### TO PAY IN PERSON

Monday 9:30AM-3:30PM Thursday 5PM-8PM Saturday 9AM-1PM At Mansfield Town Hall 7691 Toad Hollow Rd

## SWIS S/B/L ADDRESS & LEGAL DESCRIPTION & CK DIGIT

046000 37.003-1-56

Address: 7681 Ellicottville-Maples Rd

**Town of:** Mansfield **School:** Ellicottville Cent

NYS Tax & Finance School District Code:

85,000

100.00

85,000

210 - 1 Family Res **Roll Sect.** 1 **Parcel Dimensions:** 175.00 X 140.00

Account No. 0376

Bank Code

Estimated State Aid:

CNTY 21,300,484

TOWN 143,891

#### PROPERTY TAXPAYER'S BILL OF RIGHTS

Skiver William

7681 E'ville-Maples Rd

Little Valley, NY 14755

Skiver Ethel

The Total Assessed Value of this property is:

The **Uniform Percentage of Value** used to establish assessments in your municipality was:

The assessor estimates the **Full Market Value** of this property **as of July 1, 2015 was:** 

If you feel your assessment is too high, you have the right to seek a reduction in the future. For further information, please talk to your assessor or go to www.cattco.org/real\_property. Please note that the period for filing complaints

on the above assessment has passed.

For more information, call your assessor at 716/307-3959

**Exemption** Value Tax Purpose Full Value Estimate **Exemption** Value Tax Purpose Full Value Estimate

PROPERTY TAX	<u>ES</u>		% Change From	Taxable Assessed Value or Units	Rates per \$1000	
Taxing Purpose		Total Tax Levy	<u>Prior Year</u>		<u>or per Unit</u>	Tax Amount
County Tax - 2017		54,596,538	2.2	85,000.00	12.855235	1,092.69
Town Tax - 2017		609,801	10.4	85,000.00	5.099040	433.42
Fire	TOTAL	55,000	1.0	85,000.00	1.249200	106.18
If 65 or over, and this is your primary residence, you may be						
eligible for a Sr. Ci	tizen exemption	You must apply by 3/1				

Property description(s): 23 04 07

PENALTY SCHEDULE	Penalty/Interest	<b>Amount</b>	Total Due
Due By: 01/31/2017	0.00	1,632.29	1,632.29
02/28/2017	16.32	1,632.29	1,648.61
03/31/2017	32.65	1.632.29	1.664.94

TOTAL TAXES DUE

\$1,632.29

Apply For Third Party Notification By: 11/01/2017

Taxes paid by \_\_\_\_\_CA CH

#### CHECK BOX [ ] AND RETURN ENTIRE BILL FOR RECEIPT

Bill No. 000804 2017 TOWN & COUNTY TAXES 046000 RECEIVER'S STUB 37.003-1-56 Mansfield Town of: Pay By: 01/31/2017 **Bank Code** 0.00 1,632,29 1.632.29 School: Ellicottville Cent 02/28/2017 16.32 1,632.29 1,648.61 Property Address: TOTAL TAXES DUE 7681 Ellicottville-Maples Rd 03/31/2017 1,632.29 1,664.94 32.65 \$1,632.29

Skiver William Skiver Ethel 7681 E'ville-Maples Rd Little Valley, NY 14755



\* For Fiscal Year 01/01/2017 to 12/31/2017

\* Warrant Date 01/01/2017

Bill No. Sequence No.

000805

731 Page No. 1 of 1

#### MAKE CHECKS PAYABLE TO:

Betty Jane Horning, Collector Town of Mansfield 7691 Toad Hollow Rd Little Valley, NY 14755 716-938-9360 716-257-9288

#### TO PAY IN PERSON

Monday 9:30AM-3:30PM Thursday 5PM-8PM Saturday 9AM-1PM At Mansfield Town Hall 7691 Toad Hollow Rd

# SWIS S/B/L ADDRESS & LEGAL DESCRIPTION & CK DIGIT

37.003-1-51.1 046000

Address: Ellicottville-Maples Rd

Town of: Mansfield Ellicottville Cent School:

NYS Tax & Finance School District Code:

2,800

2,800

100.00

314 - Rural vac<10 Roll Sect. 1

Parcel Acreage: 1.85

Account No. 0126

**Estimated State Aid:** 

**Bank Code** 

CNTY 21,300,484

TOWN 143,891

PROPERTY TAXPAYER'S BILL OF RIGHTS

Skiver Ethel Rfd 1

Skiver William A

Little Valley, NY 14755

The Total Assessed Value of this property is:

The Uniform Percentage of Value used to establish assessments in your municipality was: The assessor estimates the Full Market Value of this property as of July 1, 2015 was:

If you feel your assessment is too high, you have the right to seek a reduction in the future. For further information, please talk to your assessor or go to www.cattco.org/real\_property. Please note that the period for filing complaints

on the above assessment has passed.

on the above assessment	nas passeu.					
Exemption Valu	ie <u>Tax Purpose</u>	Full Value Estimate	<u>Exemption</u>	<u>Value</u>	Tax Purpose	Full Value Estimate

PROPERTY TAXE	<u>'S</u>		% Change From	Taxable Assessed Value or Units	Rates per \$1000	
Taxing Purpose		Total Tax Levy	Prior Year		or per Unit	Tax Amount
County Tax - 2017		54,596,538	2.2	2,800.00	12.855235	35.99
Town Tax - 2017		609,801	10.4	2,800.00	5.099040	14.28
Fire	TOTAL	55,000	1.0	2,800.00	1.249200	3.50
If 65 or over, and this is your primary residence, you may be						
eligible for a Sr. Citizen exemption. You must apply by 3/1.						
For more information, call your assessor at 716/307-3959						

Property description(s): 23 04 07

Penaity/Interest	<u>Amount</u>	<u> 1 otal Due</u>
0.00	53.77	53.77
0.54	53.77	54.31
1.08	53.77	54.85
	<b>0.00</b> 0.54	0.00 53.77 0.54 53.77

TOTAL TAXES DUE

\$53.77

Apply For Third Party Notification By: 11/01/2017

#### CHECK BOX [ ] AND RETURN ENTIRE BILL FOR RECEIPT

Bill No. 000805 2017 TOWN & COUNTY TAXES 046000 37.003-1-51.1 RECEIVER'S STUB Mansfield Town of: Pay By: 01/31/2017 Bank Code 0.00 53.77 53.77 School: Ellicottville Cent 02/28/2017 0.54 53.77 54.31 Property Address: TOTAL TAXES DUE Ellicottville-Maples Rd 1.08 03/31/2017 54.85 53.77 \$53.77

Skiver William A Skiver Ethel Rfd 1 Little Valley, NY 14755



\* For Fiscal Year 01/01/2017 to 12/31/2017

\* Warrant Date 01/01/2017

Bill No. Sequence No.

7.45

000806

Page No.

732 1 of 1

#### MAKE CHECKS PAYABLE TO:

Betty Jane Horning, Collector Town of Mansfield 7691 Toad Hollow Rd Little Valley, NY 14755 716-938-9360 716-257-9288

#### TO PAY IN PERSON

Monday 9:30AM-3:30PM Thursday 5PM-8PM Saturday 9AM-1PM At Mansfield Town Hall 7691 Toad Hollow Rd

# SWIS S/B/L ADDRESS & LEGAL DESCRIPTION & CK DIGIT

54.002-1-17.1 046000 Address: 7614 Windsor Rd Town of: Mansfield Catt-LV Central School:

NYS Tax & Finance School District Code:

72,600

260 - Seasonal res Roll Sect. 1

Parcel Acreage: Account No.

**Bank Code** 

**Estimated State Aid:** 

CNTY 21,300,484

TOWN 143,891

PROPERTY TAXPAYER'S BILL OF RIGHTS

Skrzynski Joseph A Jr

Skrzynski Deborah M 4897 Gerber Pkwy

Hamburg, NY 14075

The Total Assessed Value of this property is:

For more information, call your assessor at 716/307-3959

The Uniform Percentage of Value used to establish assessments in your municipality was:

100.00 The assessor estimates the Full Market Value of this property as of July 1, 2015 was: 72,600

If you feel your assessment is too high, you have the right to seek a reduction in the future. For further information, please talk to your assessor or go to www.cattco.org/real\_property. Please note that the period for filing complaints on the above assessment has passed.

Value Tax Purpose Full Value Estimate Value Exemption Exemption Tax Purpose Full Value Estimate

PROPERTY TAXES		% Change From	Taxable Assessed Value or Units	Rates per \$1000	
Taxing Purpose	Total Tax Levy	Prior Year		or per Unit	Tax Amount
County Tax - 2017	54,596,538	2.2	72,600.00	12.855235	933.29
Town Tax - 2017	609,801	10.4	72,600.00	5.099040	370.19
L.v. Fire Protection TOTAL	21,500	0.0	72,600.00	.696210	50.54
If 65 or over, and this is your primar	ry residence, you may be				
eligible for a Sr. Citizen exemption.	You must apply by 3/1.				

Property description(s): 26 04 07

Penaity/Interest	<u>Amount</u>	<u> 1 otai Due</u>
0.00	1,354.02	1,354.02
13.54	1,354.02	1,367.56
27.08	1,354.02	1,381.10
	<b>0.00</b> 13.54	0.00         1,354.02           13.54         1,354.02

TOTAL TAXES DUE

\$1,354.02

Apply For Third Party Notification By: 11/01/2017

#### CHECK BOX [ ] AND RETURN ENTIRE BILL FOR RECEIPT

Bill No. 000806 2017 TOWN & COUNTY TAXES 046000 54.002-1-17.1 RECEIVER'S STUB Mansfield Town of: 1,354.02 Bank Code Pay By: 01/31/2017 0.00 1.354.02 School: Catt-LV Central 02/28/2017 13.54 1,354.02 1,367.56 Property Address: 7614 Windsor Rd TOTAL TAXES DUE 03/31/2017 27.08 1,354.02 1,381.10 \$1,354.02

Skrzynski Joseph A Jr Skrzynski Deborah M 4897 Gerber Pkwy Hamburg, NY 14075



\* For Fiscal Year 01/01/2017 to 12/31/2017

\* Warrant Date 01/01/2017

Bill No. Sequence No.

000807 733

Page No.

1 of 1

#### MAKE CHECKS PAYABLE TO:

Betty Jane Horning, Collector Town of Mansfield 7691 Toad Hollow Rd Little Valley, NY 14755 716-938-9360 716-257-9288

#### TO PAY IN PERSON

Monday 9:30AM-3:30PM Thursday 5PM-8PM Saturday 9AM-1PM At Mansfield Town Hall 7691 Toad Hollow Rd

Slater Michael J Slater Sandra 181 Main St

St Catharines OntarioCanada

L2N4V7

#### SWIS S/B/L ADDRESS & LEGAL DESCRIPTION & CK DIGIT

46.001-1-15.3 046000

Address: 7070 Hencoop Hollow Rd

Town of: Mansfield Ellicottville Cent School:

NYS Tax & Finance School District Code:

160,000

100.00

160,000

210 - 1 Family Res Roll Sect. 1

Parcel Acreage: Account No.

**Bank Code** 

CNTY 21,300,484 **Estimated State Aid:** 

1.30

TOWN 143,891

PROPERTY TAXPAYER'S BILL OF RIGHTS The Total Assessed Value of this property is:

The Uniform Percentage of Value used to establish assessments in your municipality was:

The assessor estimates the Full Market Value of this property as of July 1, 2015 was:

If you feel your assessment is too high, you have the right to seek a reduction in the future. For further information, please talk to your assessor or go to www.cattco.org/real\_property. Please note that the period for filing complaints

on the above assessment has passed. Value Tay Purnose

For more information, call your assessor at 716/307-3959

on the above asse.	331110110 110	is passeu.					
Exemption	<u>Value</u>	Tax Purpose	Full Value Estimate	Exemption	<u>Value</u>	Tax Purpose	Full Value Estimate

PROPERTY TAXES Taxing Purpose	Total Tax Levy	% Change From Prior Year	Taxable Assessed Value or Units	Rates per \$1000 or per Unit	Toy Amount	
Taxing Purpose	Total Tax Levy	Frior Tear		or per Unit	Tax Amount	
County Tax - 2017	54,596,538	2.2	160,000.00	12.855235	2,056.84	
Town Tax - 2017	609,801	10.4	160,000.00	5.099040	815.85	
Evil Fire Protection TO	OTAL 24,291	0.0	160,000.00	.525293	84.05	
If 65 or over, and this is your primary residence, you may be						
eligible for a Sr. Citizen exemption. You must apply by 3/1.						

Property description(s): 13 04 07

Penalty/Interest	Amount	<u> 1 otal Due</u>
0.00	2,956.74	2,956.74
29.57	2,956.74	2,986.31
59.13	2,956.74	3,015.87
	<b>0.00</b> 29.57	0.00         2,956.74           29.57         2,956.74

TOTAL TAXES DUE

\$2,956.74

Apply For Third Party Notification By: 11/01/2017

#### CHECK BOX [ ] AND RETURN ENTIRE BILL FOR RECEIPT

Bill No. 000807 2017 TOWN & COUNTY TAXES 046000 46.001-1-15.3 RECEIVER'S STUB Mansfield Town of: Pay By: 01/31/2017 **Bank Code** 0.00 2,956,74 2,956,74 School: Ellicottville Cent 02/28/2017 29.57 2,956.74 2,986.31 Property Address: TOTAL TAXES DUE 7070 Hencoop Hollow Rd 59.13 2,956.74 03/31/2017 3,015.87 \$2,956.74

Slater Michael J Slater Sandra 181 Main St St Catharines OntarioCanada L2N4V7



\* For Fiscal Year 01/01/2017 to 12/31/2017

\* Warrant Date 01/01/2017

Bill No. Sequence No.

000808 734

Page No. 1 of 1

## MAKE CHECKS PAYABLE TO:

Betty Jane Horning, Collector Town of Mansfield 7691 Toad Hollow Rd Little Valley, NY 14755 716-938-9360 716-257-9288

#### TO PAY IN PERSON

Monday 9:30AM-3:30PM Thursday 5PM-8PM Saturday 9AM-1PM At Mansfield Town Hall 7691 Toad Hollow Rd

Slisz Ronald W Slisz Lynn F PO Box 1319 Ellicottville, NY 14731

Ellicottville Cent School:

46.003-1-21.22

Mansfield

NYS Tax & Finance School District Code: 210 - 1 Family Res Roll Sect. 1

SWIS S/B/L ADDRESS & LEGAL DESCRIPTION & CK DIGIT

6539 Plum Creek Rd

Parcel Acreage: 5.27 Account No.

**Bank Code** 

046000

Address:

Town of:

CNTY 21,300,484 **Estimated State Aid:** 515,000

TOWN 143,891

PROPERTY TAXPAYER'S BILL OF RIGHTS The Total Assessed Value of this property is:

For more information, call your assessor at 716/307-3959

The Uniform Percentage of Value used to establish assessments in your municipality was: 100.00 The assessor estimates the Full Market Value of this property as of July 1, 2015 was: 515,000

If you feel your assessment is too high, you have the right to seek a reduction in the future. For further information, please talk to your assessor or go to www.cattco.org/real\_property. Please note that the period for filing complaints on the above assessment has passed.

Value Tax Purpose Full Value Estimate Value Exemption Exemption Tax Purpose Full Value Estimate

PROPERTY TAXES			% Change From	Taxable Assessed Value or Units	Rates per \$1000		
Taxing Purpose		Total Tax Levy	Prior Year	Tunus Tabbesseu Vuide 62 Cinus	or per Unit	Tax Amount	
County Tax - 2017		54,596,538	2.2	515,000.00	12.855235	6,620.45	
Town Tax - 2017		609,801	10.4	515,000.00	5.099040	2,626.01	
Evil Fire Protection	TOTAL	24,291	0.0	515,000.00	.525293	270.53	
If 65 or over, and this is your primary residence, you may be							
eligible for a Sr. Citizer	eligible for a Sr. Citizen exemption. You must apply by 3/1.						

Ff 580.00 Property description(s): 03 04 07 Lot 12 Plum Creek N PENALTY SCHEDULE Penalty/Interest Amount **Total Due** Due By: 01/31/2017 9,516.99 9.516.99 0.00 02/28/2017 9,516.99 9,612.16 95.17 03/31/2017 190.34 9,516.99 9,707.33

TOTAL TAXES DUE

\$9,516.99

000808

Apply For Third Party Notification By: 11/01/2017

#### CHECK BOX [ ] AND RETURN ENTIRE BILL FOR RECEIPT

2017 TOWN & COUNTY TAXES RECEIVER'S STUB Mansfield Town of: Pay By: 01/31/2017 0.00 9,516,99 School: Ellicottville Cent Property Address: 6539 Plum Creek Rd

9,516.99 02/28/2017 95.17 9,516.99 9,612.16 03/31/2017 190.34 9,516.99 9,707.33

TOTAL TAXES DUE \$9,516.99

046000 46.003-1-21.22

Bill No.

**Bank Code** 

Slisz Ronald W Slisz Lynn F PO Box 1319 Ellicottville, NY 14731



\* For Fiscal Year 01/01/2017 to 12/31/2017

\* Warrant Date 01/01/2017

Bill No. Sequence No.

000809 735

Page No.

1 of 1

#### MAKE CHECKS PAYABLE TO:

Betty Jane Horning, Collector Town of Mansfield 7691 Toad Hollow Rd Little Valley, NY 14755 716-938-9360 716-257-9288

#### TO PAY IN PERSON

Monday 9:30AM-3:30PM Thursday 5PM-8PM Saturday 9AM-1PM At Mansfield Town Hall 7691 Toad Hollow Rd

SWIS S/B/L ADDRESS & LEGAL DESCRIPTION & CK DIGIT

36.004-1-4.5 046000 Address: Toad Hollow Rd Town of: Mansfield Catt-LV Central School:

NYS Tax & Finance School District Code:

323 - Vacant rural Roll Sect. 1

Parcel Acreage:

64.64

Account No.

**Bank Code** 

CNTY 21,300,484 **Estimated State Aid:** 

38,700

TOWN 143,891

PROPERTY TAXPAYER'S BILL OF RIGHTS The Total Assessed Value of this property is:

Smith Jav B

Smith Barbara J 8215 Crumb Hill Rd

East Otto, NY 14729

The Uniform Percentage of Value used to establish assessments in your municipality was: 100.00 The assessor estimates the Full Market Value of this property as of July 1, 2015 was: 38,700

If you feel your assessment is too high, you have the right to seek a reduction in the future. For further information, please talk to your assessor or go to www.cattco.org/real\_property. Please note that the period for filing complaints

on the above assessment has passed.

Value Tax Purpose Full Value Estimate Value Exemption Exemption Tax Purpose Full Value Estimate Ag Dist 2,147 CO/TOWN/SCH 2,147

PROPERTY TAXE <u>Taxing Purpose</u>	<u>S</u>	Total Tax Levy	% Change From <u>Prior Year</u>	Taxable Assessed Value or Units	Rates per \$1000 or per Unit	Tax Amount
County Tax - 2017		54,596,538	2.2	36,553.00	12.855235	469.90
Town Tax - 2017		609,801	10.4	36,553.00	5.099040	186.39
Fire	TOTAL	55,000	1.0	38,700.00	1.249200	48.34
If 65 or over, and this is your primary residence, you may be						

eligible for a Sr. Citizen exemption. You must apply by 3/1. For more information, call your assessor at 716/307-3959

MAY BE SUBJECT TO PAYMENT UNDER AG DIST LAW UNTIL 2020

Property description(s): 39/40 04 07 Ff 990.00

PENALTY SCHEDULE	Penalty/Interest	<b>Amount</b>	<b>Total Due</b>
Due By: 01/31/2017	0.00	704.63	704.63
02/28/2017	7.05	704.63	711.68
03/31/2017	14.09	704.63	718.72

TOTAL TAXES DUE

\$704.63

Apply For Third Party Notification By: 11/01/2017

Mansfield

Catt-LV Central

Toad Hollow Rd

CHECK BOX [ ] AND RETURN ENTIRE BILL FOR RECEIPT

2017 TOWN & COUNTY TAXES RECEIVER'S STUB

Pay By: 01/31/2017

02/28/2017

03/31/2017

0.00 704.63 7.05 704.63 711.68 14.09 704.63 718.72

Bill No. 000809 046000 36.004-1-4.5

704.63 Bank Code

TOTAL TAXES DUE

\$704.63

Smith Jay B Smith Barbara J 8215 Crumb Hill Rd East Otto, NY 14729

Town of:

School:

Property Address:



\* For Fiscal Year 01/01/2017 to 12/31/2017

Bill No. Sequence No.

000810

Page No.

736 1 of 1

MAKE CHECKS PAYABLE TO:

\* Warrant Date 01/01/2017

Betty Jane Horning, Collector Town of Mansfield 7691 Toad Hollow Rd Little Valley, NY 14755 716-938-9360 716-257-9288

#### TO PAY IN PERSON

Monday 9:30AM-3:30PM Thursday 5PM-8PM Saturday 9AM-1PM At Mansfield Town Hall 7691 Toad Hollow Rd

45.003-1-16.1 046000

Address: Sodum Rd Town of: Mansfield Catt-LV Central School:

NYS Tax & Finance School District Code:

35.500

100.00

35.500

SWIS S/B/L ADDRESS & LEGAL DESCRIPTION & CK DIGIT

323 - Vacant rural Roll Sect. 1

Parcel Acreage: Account No. 0290

65.55

**Bank Code** 

**Estimated State Aid:** 

CNTY 21,300,484

TOWN 143,891

PROPERTY TAXPAYER'S BILL OF RIGHTS

Smith Lerov F

493 Judita Dr Brunswick, OH 44212

The Total Assessed Value of this property is:

The Uniform Percentage of Value used to establish assessments in your municipality was:

The assessor estimates the Full Market Value of this property as of July 1, 2015 was:

If you feel your assessment is too high, you have the right to seek a reduction in the future. For further information, please talk to your assessor or go to www.cattco.org/real\_property. Please note that the period for filing complaints

on the above assessment has passed.

For more information, call your assessor at 716/307-3959

Value Tax Purpose Full Value Estimate Value Exemption Exemption Tax Purpose Full Value Estimate

PROPERTY TAXES Taxing Purpose	Total Tax Levy	% Change From Prior Year	<b>Taxable Assessed Value or Units</b>	Rates per \$1000 or per Unit	Tax Amount	
				<del></del>		
County Tax - 2017	54,596,538	2.2	35,500.00	12.855235	456.36	
Town Tax - 2017	609,801	10.4	35,500.00	5.099040	181.02	
L.v. Fire Protection TO	TAL 21,500	0.0	35,500.00	.696210	24.72	
If 65 or over, and this is your primary residence, you may be						
eligible for a Sr. Citizen ex	emption. You must apply by 3/1.					

Property description(s): 51 04 07

Penalty/Interest	<u>Amount</u>	Total Due
0.00	662.10	662.10
6.62	662.10	668.72
13.24	662.10	675.34
	<b>0.00</b> 6.62	<b>0.00 662.10</b> 6.62 662.10

TOTAL TAXES DUE

13.24

\$662.10

Apply For Third Party Notification By: 11/01/2017

675.34

#### CHECK BOX [ ] AND RETURN ENTIRE BILL FOR RECEIPT

2017 TOWN & COUNTY TAXES RECEIVER'S STUB Mansfield Town of: Pay By: 01/31/2017 0.00 662.10 662.10 School: Catt-LV Central 02/28/2017 6.62 662.10 668.72 Property Address: Sodum Rd

03/31/2017

Smith Leroy F 493 Judita Dr Brunswick, OH 44212

662.10

Bill No. 000810 046000 45.003-1-16.1

**Bank Code** 

TOTAL TAXES DUE

\$662.10

\* For Fiscal Year 01/01/2017 to 12/31/2017

\* Warrant Date 01/01/2017

Bill No. Sequence No.

000811 737

Page No. 1 of 1

## MAKE CHECKS PAYABLE TO:

Betty Jane Horning, Collector Town of Mansfield 7691 Toad Hollow Rd Little Valley, NY 14755 716-938-9360 716-257-9288

#### TO PAY IN PERSON

Monday 9:30AM-3:30PM Thursday 5PM-8PM Saturday 9AM-1PM At Mansfield Town Hall 7691 Toad Hollow Rd

## SWIS S/B/L ADDRESS & LEGAL DESCRIPTION & CK DIGIT

45.002-1-20 046000

Address: 7773 Hollister Hill Rd

Town of: Mansfield Ellicottville Cent School:

NYS Tax & Finance School District Code:

32,300

260 - Seasonal res Roll Sect. 1

56.90

Parcel Acreage: Account No.

**Bank Code** 

**Estimated State Aid:** 

CNTY 21,300,484

TOWN 143,891

PROPERTY TAXPAYER'S BILL OF RIGHTS

Snell Edward

Snell Lynne 32 Molnar Ct

W Seneca, NY 14224

The Total Assessed Value of this property is:

For more information, call your assessor at 716/307-3959

The Uniform Percentage of Value used to establish assessments in your municipality was:

100.00 The assessor estimates the Full Market Value of this property as of July 1, 2015 was: 32,300

If you feel your assessment is too high, you have the right to seek a reduction in the future. For further information, please talk to your assessor or go to www.cattco.org/real\_property. Please note that the period for filing complaints on the above assessment has passed.

Value Tax Purpose Full Value Estimate Value Exemption Exemption Tax Purpose Full Value Estimate

PROPERTY TAXES  Taxing Purpose	Total Tax Levy	% Change From <u>Prior Year</u>	<b>Taxable Assessed Value or Units</b>	Rates per \$1000 or per Unit	Tax Amount	
County Tax - 2017	54,596,538	2.2	32,300.00	12.855235	415.22	
Town Tax - 2017	609,801	10.4	32,300.00	5.099040	164.70	
Fire TO	OTAL 55,000	1.0	32,300.00	1.249200	40.35	
If 65 or over, and this is ye	our primary residence, you may	be				
eligible for a Sr. Citizen exemption. You must apply by 3/1.						

Property description(s): 29 04 07

Penaity/Interest	Amount	<u> 1 otai Due</u>
0.00	620.27	620.27
6.20	620.27	626.47
12.41	620.27	632.68
	<b>0.00</b> 6.20	0.00         620.27           6.20         620.27

TOTAL TAXES DUE

\$620.27

Apply For Third Party Notification By: 11/01/2017

#### CHECK BOX [ ] AND RETURN ENTIRE BILL FOR RECEIPT

Bill No. 000811 2017 TOWN & COUNTY TAXES 046000 RECEIVER'S STUB 45.002-1-20 Mansfield Town of: Pay By: 01/31/2017 **Bank Code** 0.00 620.27 620.27 School: Ellicottville Cent 02/28/2017 6.20 620.27 626.47 Property Address: 7773 Hollister Hill Rd TOTAL TAXES DUE 03/31/2017 12.41 620.27 632.68 \$620.27

Snell Edward Snell Lynne 32 Molnar Ct W Seneca, NY 14224



\* For Fiscal Year 01/01/2017 to 12/31/2017

\* Warrant Date 01/01/2017

Bill No. Sequence No.

000812 738

Page No. 1 of 1

#### MAKE CHECKS PAYABLE TO:

Betty Jane Horning, Collector Town of Mansfield 7691 Toad Hollow Rd Little Valley, NY 14755 716-938-9360 716-257-9288

#### TO PAY IN PERSON

Monday 9:30AM-3:30PM Thursday 5PM-8PM Saturday 9AM-1PM At Mansfield Town Hall 7691 Toad Hollow Rd

Sniezak Lawrence C 7273 Jersey Hollow Rd Little Valley, NY 14755

#### SWIS S/B/L ADDRESS & LEGAL DESCRIPTION & CK DIGIT

45.001-2-4.1 046000

Address: 7273 Jersey Hollow Rd

Town of: Mansfield Catt-LV Central School:

NYS Tax & Finance School District Code:

240 - Rural res Roll Sect. 1

48.00

Parcel Acreage: Account No. 0182

**Estimated State Aid:** 

**Bank Code** 

CNTY 21,300,484

TOWN 143,891

#### PROPERTY TAXPAYER'S BILL OF RIGHTS

The Total Assessed Value of this property is:

275,000 The Uniform Percentage of Value used to establish assessments in your municipality was: 100.00 The assessor estimates the Full Market Value of this property as of July 1, 2015 was: 275,000

If you feel your assessment is too high, you have the right to seek a reduction in the future. For further information, please talk to your assessor or go to www.cattco.org/real\_property. Please note that the period for filing complaints on the above assessment has passed.

Value Tax Purpose Full Value Estimate Value Exemption Exemption Tax Purpose Full Value Estimate

PROPERTY TAXE	<u>S</u>		% Change From	Taxable Assessed Value or Units	Rates per \$1000	
Taxing Purpose		<b>Total Tax Levy</b>	Prior Year		or per Unit	Tax Amount
County Tax - 2017		54,596,538	2.2	275,000.00	12.855235	3,535.19
Town Tax - 2017		609,801	10.4	275,000.00	5.099040	1,402.24
Fire	TOTAL	55,000	1.0	275,000.00	1.249200	343.53
If 65 or over, and this is your primary residence, you may be						
eligible for a Sr. Citizen exemption. You must apply by 3/1.						
For more information, call your assessor at 716/307-3959						

Property description(s): 62 04 07

PENALTY SCH	EDULE <u>Pe</u>	enaity/interest	Amount	Total Due
Due By: 01/31/20	17	0.00	5,280.96	5,280.96
02/28/20	17	52.81	5,280.96	5,333.77
03/31/20	17	105.62	5,280.96	5,386.58

TOTAL TAXES DUE

\$5,280.96

000812

\$5,280.96

046000 45.001-2-4.1

Bill No.

**Bank Code** 

Apply For Third Party Notification By: 11/01/2017

7273 Jersey Hollow Rd

#### CHECK BOX [ ] AND RETURN ENTIRE BILL FOR RECEIPT

2017 TOWN & COUNTY TAXES RECEIVER'S STUB Mansfield Town of: Pay By: 01/31/2017 School: Catt-LV Central

0.00 5,280,96 5,280,96 02/28/2017 52.81 5,280.96 5,333.77 03/31/2017

TOTAL TAXES DUE 105.62 5,280.96 5,386.58

Sniezak Lawrence C 7273 Jersey Hollow Rd Little Valley, NY 14755

Property Address:



\* For Fiscal Year 01/01/2017 to 12/31/2017

\* Warrant Date 01/01/2017

Bill No. Sequence No.

000813 739

Page No. 1 of 1

#### MAKE CHECKS PAYABLE TO:

Betty Jane Horning, Collector Town of Mansfield 7691 Toad Hollow Rd Little Valley, NY 14755 716-938-9360 716-257-9288

#### TO PAY IN PERSON

Monday 9:30AM-3:30PM Thursday 5PM-8PM Saturday 9AM-1PM At Mansfield Town Hall 7691 Toad Hollow Rd

# SWIS S/B/L ADDRESS & LEGAL DESCRIPTION & CK DIGIT

55.001-2-29.26 046000 Address: 6323 Moranda Ln Town of: Mansfield Ellicottville Cent School:

NYS Tax & Finance School District Code:

210 - 1 Family Res Roll Sect. 1 1.14

Parcel Acreage: Account No.

**Bank Code** 

CNTY 21,300,484 **Estimated State Aid:** 580,000

TOWN 143,891

PROPERTY TAXPAYER'S BILL OF RIGHTS

Snyder Bryan

Snyder Renee

4 Woodland Hollow Dr

Bradford, PA 16701

The Total Assessed Value of this property is:

The Uniform Percentage of Value used to establish assessments in your municipality was: 100.00 The assessor estimates the Full Market Value of this property as of July 1, 2015 was: 580,000

If you feel your assessment is too high, you have the right to seek a reduction in the future. For further information, please talk to your assessor or go to www.cattco.org/real\_property. Please note that the period for filing complaints

on the above assessment has passed.

For more information, call your assessor at 716/307-3959

Value Tax Purpose Full Value Estimate Value Exemption Exemption Tax Purpose Full Value Estimate

PROPERTY TAXES		% Change From	Taxable Assessed Value or Units	Rates per \$1000		
Taxing Purpose	Total Tax Levy	Prior Year		or per Unit	Tax Amount	
County Tax - 2017	54,596,538	2.2	580,000.00	12.855235	7,456.04	
Town Tax - 2017	609,801	10.4	580,000.00	5.099040	2,957.44	
Evil Fire Protection TOTAL	24,291	0.0	580,000.00	.525293	304.67	
If 65 or over, and this is your primary residence, you may be						
eligible for a Sr. Citizen exemption. You must apply by 3/1.						

PENALTY SCHEDULE	Penalty/Interest	<u>Amount</u>	Total Due	TOTAL TAVECDIE	¢10 710 15
Due By: 01/31/2017	0.00	10,718.15	10,718.15	TOTAL TAXES DUE	\$10,718.15
02/28/2017	107.18	10,718.15	10,825.33		
03/31/2017	214.36	10.718.15	10.932.51		

Apply For Third Party Notification By: 11/01/2017

#### CHECK BOX [ ] AND RETURN ENTIRE BILL FOR RECEIPT

Bill No. 000813 2017 TOWN & COUNTY TAXES 046000 55.001-2-29.26 RECEIVER'S STUB Mansfield Town of: Pay By: 01/31/2017 **Bank Code** 0.00 10,718.15 10,718.15 School: Ellicottville Cent 02/28/2017 107.18 10,718.15 10,825.33 Property Address: TOTAL TAXES DUE 6323 Moranda Ln 214.36 10,718.15 10,932.51 03/31/2017 \$10,718.15

Snyder Bryan Snyder Renee 4 Woodland Hollow Dr Bradford, PA 16701



\* For Fiscal Year 01/01/2017 to 12/31/2017

Soares Joseph

9472 Concession Rd 3

Caistor Centre, Ont, Canada

Soares Raul

PROPERTY TAXPAYER'S BILL OF RIGHTS

The Total Assessed Value of this property is:

For more information, call your assessor at 716/307-3959

L0R 1E0

MAKE CHECKS PAYABLE TO:

Betty Jane Horning, Collector

716-938-9360 716-257-9288

Town of Mansfield

7691 Toad Hollow Rd

Little Valley, NY 14755

\* Warrant Date 01/01/2017

Bill No. Sequence No.

000814 740

Page No. 1 of 1

# SWIS S/B/L ADDRESS & LEGAL DESCRIPTION & CK DIGIT

046000 46.003-1-8.3

Address: 6773 Hencoop Hollow Rd

**Town of:** Mansfield **School:** Ellicottville Cent

**NYS Tax & Finance School District Code:** 

210 - 1 Family Res Roll Sect. 1 Parcel Acreage: 7.40

Account No. 0740

**Bank Code** 

**Estimated State Aid:** CNTY 21,300,484

TOWN 143,891

133,500

The **Uniform Percentage of Value** used to establish assessments in your municipality was: 100.00
The assessor estimates the **Full Market Value** of this property **as of July 1, 2015 was:** 133,500

TO PAY IN PERSON

Monday 9:30AM-3:30PM

Thursday 5PM-8PM

Saturday 9AM-1PM

At Mansfield Town Hall

7691 Toad Hollow Rd

If you feel your assessment is too high, you have the right to seek a reduction in the future. For further information, please talk to your assessor or go to www.cattco.org/real\_property. Please note that the period for filing complaints on the above assessment has passed.

Exemption Value Tax Purpose Full Value Estimate Exemption Value Tax Purpose Full Value Estimate

PROPERTY TAXES <u>Taxing Purpose</u>	Total Tax Levy	% Change From <u>Prior Year</u>	<b>Taxable Assessed Value or Units</b>	Rates per \$1000 or per Unit	Tax Amount
County Tax - 2017	54,596,538	2.2	133,500.00	12.855235	1,716.17
Town Tax - 2017	609,801	10.4	133,500.00	5.099040	680.72
Evil Fire Protection TOTAL	24,291	0.0	133,500.00	.525293	70.13
If 65 or over, and this is your primary residence, you may be					
eligible for a Sr. Citizen exemption	You must apply by 3/1.				

Property description(s): 12 04 07

PENALTY SCHEDULE	Penalty/Interest	<b>Amount</b>	Total Due	TOTAL TAYES DIE
Due By: 01/31/2017	0.00	2,467.02	2,467.02	TOTAL TAXES DUE
02/28/2017	24.67	2,467.02	2,491.69	
03/31/2017	49.34	2.467.02	2.516.36	

\$2,467.02

Apply For Third Party Notification By: 11/01/2017

Taxes paid by\_\_\_\_\_CA\_CH

#### CHECK BOX [ ] AND RETURN ENTIRE BILL FOR RECEIPT

Bill No. 000814 2017 TOWN & COUNTY TAXES 046000 46.003-1-8.3 RECEIVER'S STUB Mansfield Town of: Pay By: 01/31/2017 **Bank Code** 0.00 2,467.02 2,467.02 School: Ellicottville Cent 02/28/2017 24.67 2,467.02 2,491.69 Property Address: TOTAL TAXES DUE 6773 Hencoop Hollow Rd 03/31/2017 49.34 2,467.02 2,516.36 \$2,467.02

Soares Joseph Soares Raul 9472 Concession Rd 3 Caistor Centre, Ont, Canada LOR 1E0



\* For Fiscal Year 01/01/2017 to 12/31/2017

\* Warrant Date 01/01/2017

Bill No. Sequence No.

000815 741

Page No. 1 of 1

#### MAKE CHECKS PAYABLE TO:

Betty Jane Horning, Collector Town of Mansfield 7691 Toad Hollow Rd Little Valley, NY 14755 716-938-9360 716-257-9288

#### TO PAY IN PERSON

Monday 9:30AM-3:30PM Thursday 5PM-8PM Saturday 9AM-1PM At Mansfield Town Hall 7691 Toad Hollow Rd

# SWIS S/B/L ADDRESS & LEGAL DESCRIPTION & CK DIGIT

45.018-1-18 046000 Address: Toad Hollow Rd Town of: Mansfield Catt-LV Central School:

NYS Tax & Finance School District Code:

314 - Rural vac<10 Roll Sect. 1

3.00

Parcel Acreage: Account No.

**Bank Code** 

CNTY 21,300,484 **Estimated State Aid:** 

4,500

4,500

100.00

TOWN 143,891

PROPERTY TAXPAYER'S BILL OF RIGHTS

Solecki Jeremia

7815 East Flats East Otto, NY 14729

The Total Assessed Value of this property is:

The Uniform Percentage of Value used to establish assessments in your municipality was: The assessor estimates the Full Market Value of this property as of July 1, 2015 was:

If you feel your assessment is too high, you have the right to seek a reduction in the future. For further information, please talk to your assessor or go to www.cattco.org/real\_property. Please note that the period for filing complaints

on the above assessment has passed.

Value Tax Purpose Full Value Estimate Value Exemption Exemption Tax Purpose Full Value Estimate

PROPERTY TAXES			% Change From	Taxable Assessed Value or Units	Rates per \$1000	
Taxing Purpose		<b>Total Tax Levy</b>	Prior Year		or per Unit	Tax Amount
County Tax - 2017		54,596,538	2.2	4,500.00	12.855235	57.85
Town Tax - 2017		609,801	10.4	4,500.00	5.099040	22.95
L.v. Fire Protection	TOTAL	21,500	0.0	4,500.00	.696210	3.13
If 65 or over, and this is your primary residence, you may be						
eligible for a Sr. Citizen exemption. You must apply by 3/1.						
For more information, call your assessor at 716/307-3959						

Property description(s): 59 04 07 Indian Village Sub Div

Penaity/Interest	Amount	1 otai Due
0.00	83.93	83.93
0.84	83.93	84.77
1.68	83.93	85.61
	<b>0.00</b> 0.84	0.00         83.93           0.84         83.93

TOTAL TAXES DUE

\$83.93

Apply For Third Party Notification By: 11/01/2017

#### CHECK BOX [ ] AND RETURN ENTIRE BILL FOR RECEIPT

Bill No. 000815 2017 TOWN & COUNTY TAXES 046000 RECEIVER'S STUB 45.018-1-18 Mansfield Town of: Pay By: 01/31/2017 Bank Code 0.00 83.93 83.93 School: Catt-LV Central 02/28/2017 0.84 83.93 84.77 Property Address: Toad Hollow Rd TOTAL TAXES DUE 03/31/2017 83.93 85.61 1.68 \$83.93

Solecki Jeremia 7815 East Flats East Otto, NY 14729



\* For Fiscal Year 01/01/2017 to 12/31/2017

\* Warrant Date 01/01/2017

Bill No. Sequence No.

000816

Page No.

742 1 of 1

#### MAKE CHECKS PAYABLE TO:

Betty Jane Horning, Collector Town of Mansfield 7691 Toad Hollow Rd Little Valley, NY 14755 716-938-9360 716-257-9288

#### TO PAY IN PERSON

Monday 9:30AM-3:30PM Thursday 5PM-8PM Saturday 9AM-1PM At Mansfield Town Hall 7691 Toad Hollow Rd

Somma Thomas A III 47 Bright St

Cheektowaga, NY 14206

#### SWIS S/B/L ADDRESS & LEGAL DESCRIPTION & CK DIGIT

54.002-1-38.3 046000 Address: 8147 Crandall Rd Town of: Mansfield Catt-LV Central School:

NYS Tax & Finance School District Code:

25,000

100.00

25,000

270 - Mfg housing Roll Sect. 1

20.00

Parcel Acreage: Account No.

**Bank Code** 

**Estimated State Aid:** 

CNTY 21,300,484

TOWN 143,891

PROPERTY TAXPAYER'S BILL OF RIGHTS

The Total Assessed Value of this property is:

The Uniform Percentage of Value used to establish assessments in your municipality was: The assessor estimates the Full Market Value of this property as of July 1, 2015 was:

If you feel your assessment is too high, you have the right to seek a reduction in the future. For further information, please talk to your assessor or go to www.cattco.org/real\_property. Please note that the period for filing complaints

on the above assessment has passed.

For more information, call your assessor at 716/307-3959

Value Tax Purpose Full Value Estimate Value Exemption Exemption Tax Purpose Full Value Estimate

PROPERTY TAXES	<u> </u>		% Change From	Taxable Assessed Value or Units	Rates per \$1000	
Taxing Purpose		Total Tax Levy	Prior Year	Tunus 1255esseu (unue 62 emis	or per Unit	Tax Amount
County Tax - 2017		54,596,538	2.2	25,000.00	12.855235	321.38
Town Tax - 2017		609,801	10.4	25,000.00	5.099040	127.48
L.v. Fire Protection	TOTAL	21,500	0.0	25,000.00	.696210	17.41
If 65 or over, and this is your primary residence, you may be						
eligible for a Sr. Citize	en exemption.	You must apply by 3/1.				

Property description(s): 34/41 04 07

PENALTY SCHEDULE	Penalty/Interest	<b>Amount</b>	<b>Total Due</b>
Due By: 01/31/2017	0.00	466.27	466.27
02/28/2017	4.66	466.27	470.93
03/31/2017	9.33	466.27	475.60

TOTAL TAXES DUE

\$466.27

Apply For Third Party Notification By: 11/01/2017

#### CHECK BOX [ ] AND RETURN ENTIRE BILL FOR RECEIPT

Bill No. 000816 2017 TOWN & COUNTY TAXES 046000 54.002-1-38.3 RECEIVER'S STUB Mansfield Town of: Pay By: 01/31/2017 **Bank Code** 0.00 466.27 466.27 School: Catt-LV Central 02/28/2017 4.66 466.27 470.93 Property Address: 8147 Crandall Rd TOTAL TAXES DUE 03/31/2017 9.33 466.27 475.60 \$466.27

Somma Thomas A III 47 Bright St Cheektowaga, NY 14206

\* For Fiscal Year 01/01/2017 to 12/31/2017

\* Warrant Date 01/01/2017

Bill No. Sequence No.

000817 743

Page No.

1 of 1

#### MAKE CHECKS PAYABLE TO:

Betty Jane Horning, Collector Town of Mansfield 7691 Toad Hollow Rd Little Valley, NY 14755 716-938-9360 716-257-9288

#### TO PAY IN PERSON

Monday 9:30AM-3:30PM Thursday 5PM-8PM Saturday 9AM-1PM At Mansfield Town Hall 7691 Toad Hollow Rd

Songbird Development LLC 8505 Tanglewood Sq Ste T17 Chagrin Falls, OH 44023

#### SWIS S/B/L ADDRESS & LEGAL DESCRIPTION & CK DIGIT

55.001-2-23.2 046000 Address: NYS Rte 242 Town of: Mansfield Ellicottville Cent School:

NYS Tax & Finance School District Code:

314 - Rural vac<10 Roll Sect. 1 1.00

Parcel Acreage: Account No.

**Bank Code** 

CNTY 21,300,484 **Estimated State Aid:** 

90,000

TOWN 143,891

PROPERTY TAXPAYER'S BILL OF RIGHTS

The Total Assessed Value of this property is:

For more information, call your assessor at 716/307-3959

The Uniform Percentage of Value used to establish assessments in your municipality was: 100.00 The assessor estimates the Full Market Value of this property as of July 1, 2015 was: 90,000

If you feel your assessment is too high, you have the right to seek a reduction in the future. For further information, please talk to your assessor or go to www.cattco.org/real\_property. Please note that the period for filing complaints on the above assessment has passed.

Value Tax Purpose Full Value Estimate Value Exemption Exemption Tax Purpose Full Value Estimate

PROPERTY TAXES		% Change From	Taxable Assessed Value or Units	Rates per \$1000		
Taxing Purpose	Total Tax Levy	Prior Year		or per Unit	Tax Amount	
County Tax - 2017	54,596,538	2.2	90,000.00	12.855235	1,156.97	
Town Tax - 2017	609,801	10.4	90,000.00	5.099040	458.91	
Evil Fire Protection TOTAL	24,291	0.0	90,000.00	.525293	47.28	
If 65 or over, and this is your primary residence, you may be						
eligible for a Sr. Citizen exemption. You must apply by 3/1.						

PENALT	Y SCHEDULE	Penalty/Interest	<b>Amount</b>	<b>Total Due</b>
Due By:	01/31/2017	0.00	1,663.16	1,663.16
	02/28/2017	16.63	1,663.16	1,679.79
	03/31/2017	33.26	1,663.16	1,696.42

TOTAL TAXES DUE

\$1,663.16

000817

Apply For Third Party Notification By: 11/01/2017

#### CHECK BOX [ ] AND RETURN ENTIRE BILL FOR RECEIPT

2017 TOWN & COUNTY TAXES RECEIVER'S STUB Mansfield Town of: Pay By: 01/31/2017 0.00 1.663.16 School: Ellicottville Cent 02/28/2017 16.63 1,663.16 Property Address: NYS Rte 242

1,663.16 1,679.79 03/31/2017 1,663.16 1,696.42 33.26

TOTAL TAXES DUE \$1,663.16

046000 55.001-2-23.2

Bill No.

**Bank Code** 

Songbird Development LLC 8505 Tanglewood Sq Ste T17 Chagrin Falls, OH 44023



\* For Fiscal Year 01/01/2017 to 12/31/2017

\* Warrant Date 01/01/2017

Bill No. Sequence No.

000819 744

Page No.

1 of 1

## MAKE CHECKS PAYABLE TO:

Betty Jane Horning, Collector Town of Mansfield 7691 Toad Hollow Rd Little Valley, NY 14755 716-938-9360 716-257-9288

#### TO PAY IN PERSON

Monday 9:30AM-3:30PM Thursday 5PM-8PM Saturday 9AM-1PM At Mansfield Town Hall 7691 Toad Hollow Rd

#### SWIS S/B/L ADDRESS & LEGAL DESCRIPTION & CK DIGIT

45.002-1-37 046000 Address: Kidney Rd Town of: Mansfield Catt-LV Central School:

NYS Tax & Finance School District Code:

33.500

100.00

33.500

323 - Vacant rural Roll Sect. 1

Parcel Acreage: 34.07

Account No.

**Bank Code** 

**Estimated State Aid:** 

CNTY 21,300,484

TOWN 143,891

PROPERTY TAXPAYER'S BILL OF RIGHTS

Stanbro Andrew

35 Fenton Rd Chili, NY 14624

The Total Assessed Value of this property is:

The Uniform Percentage of Value used to establish assessments in your municipality was: The assessor estimates the Full Market Value of this property as of July 1, 2015 was:

If you feel your assessment is too high, you have the right to seek a reduction in the future. For further information, please talk to your assessor or go to www.cattco.org/real\_property. Please note that the period for filing complaints on the above assessment has passed.

Value Tax Purpose Full Value Estimate Value Exemption Exemption Tax Purpose Full Value Estimate

PROPERTY TAXE  Taxing Purpose	<u>S</u>	Total Tax Levy	% Change From <u>Prior Year</u>	<b>Taxable Assessed Value or Units</b>	Rates per \$1000 or per Unit	Tax Amount
County Tax - 2017		54,596,538	2.2	33,500.00	12.855235	430.65
Town Tax - 2017		609,801	10.4	33,500.00	5.099040	170.82
Fire	TOTAL	55,000	1.0	33,500.00	1.249200	41.85
If 65 or over, and this is your primary residence, you may be						
eligible for a Sr. Citizen exemption. You must apply by 3/1.						
For more information, call your assessor at 716/307-3959						

Property description(s): 45 04 07

Penaity/Interest	<u>Amount</u>	<u> 1 otai Due</u>
0.00	643.32	643.32
6.43	643.32	649.75
12.87	643.32	656.19
	<b>0.00</b> 6.43	0.00     643.32       6.43     643.32

TOTAL TAXES DUE

\$643.32

Apply For Third Party Notification By: 11/01/2017

#### CHECK BOX [ ] AND RETURN ENTIRE BILL FOR RECEIPT

Bill No. 000819 2017 TOWN & COUNTY TAXES 046000 RECEIVER'S STUB 45.002-1-37 Mansfield Town of: Pay By: 01/31/2017 **Bank Code** 0.00 643.32 643.32 School: Catt-LV Central 02/28/2017 6.43 643.32 649.75 Property Address: TOTAL TAXES DUE Kidney Rd 03/31/2017 643.32 656.19 12.87 \$643.32

Stanbro Andrew 35 Fenton Rd Chili, NY 14624



\* For Fiscal Year 01/01/2017 to 12/31/2017

\* Warrant Date 01/01/2017

Bill No. Sequence No.

000820 745

Page No.

745 1 of 1

#### MAKE CHECKS PAYABLE TO:

Betty Jane Horning, Collector Town of Mansfield 7691 Toad Hollow Rd Little Valley, NY 14755 716-938-9360 716-257-9288

#### **TO PAY IN PERSON**

Monday 9:30AM-3:30PM Thursday 5PM-8PM Saturday 9AM-1PM At Mansfield Town Hall 7691 Toad Hollow Rd

57-9288 7691 Toad Hollow Stanbro Elizabeth SWIS S/B/L ADDRESS & LEGAL DESCRIPTION & CK DIGIT

04600045.002-1-38Address:7124 Kidney RdTown of:MansfieldSchool:Catt-LV Central

NYS Tax & Finance School District Code:

260 - Seasonal res Roll Sect. 1

31.14

Parcel Acreage: Account No. 0385

Bank Code

**Estimated State Aid:** CNT

100,900

100.00

100,900

CNTY 21,300,484

TOWN 143,891

PROPERTY TAXPAYER'S BILL OF RIGHTS

The Total Assessed Value of this property is:

The Uniform Percentage of Value used to establish assessments in your municipality was:

243 Willow Grove S Tonawanda, NY 14150

The assessor estimates the Full Market Value of this property as of July 1, 2015 was:

If you feel your assessment is too high, you have the right to seek a reduction in the future. For further information, please talk to your assessor or go to www.cattco.org/real\_property. Please note that the period for filing complaints on the charge agreement has passed.

on the above assessment has passed.

For more information, call your assessor at 716/307-3959

Exemption Value Tax Purpose Full Value Estimate Exemption Value Tax Purpose Full Value Estimate

PROPERTY TA Taxing Purpose		Total Tax Levy	% Change From <u>Prior Year</u>	Taxable Assessed Value or Units	Rates per \$1000 or per Unit	Tax Amount	
County Tax - 201	17	54,596,538	2.2	100,900.00	12.855235	1,297.09	
Town Tax - 2017	7	609,801	10.4	100,900.00	5.099040	514.49	
Fire	TOTAL	55,000	1.0	100,900.00	1.249200	126.04	
If 65 or over, and this is your primary residence, you may be							
eligible for a Sr. Citizen exemption. You must apply by 3/1.							

Property description(s): 45 04 07

PENALTY SCHEDULE	Penaity/Interest	Amount	<u> 1 otal Due</u>
Due By: 01/31/2017	0.00	1,937.62	1,937.62
02/28/2017	19.38	1,937.62	1,957.00
03/31/2017	38.75	1,937.62	1,976.37

TOTAL TAXES DUE

\$1,937.62

Apply For Third Party Notification By: 11/01/2017

Taxes paid by \_\_\_\_\_CA CF

#### CHECK BOX [ ] AND RETURN ENTIRE BILL FOR RECEIPT

Bill No. 000820 2017 TOWN & COUNTY TAXES 046000 RECEIVER'S STUB 45.002-1-38 Mansfield Town of: Pay By: 01/31/2017 **Bank Code** 0.00 1.937.62 1.937.62 School: Catt-LV Central 02/28/2017 19.38 1,937.62 1,957.00 Property Address: 7124 Kidney Rd TOTAL TAXES DUE 03/31/2017 38.75 1,937.62 1,976.37 \$1,937.62

Stanbro Elizabeth 243 Willow Grove S Tonawanda, NY 14150



\* For Fiscal Year 01/01/2017 to 12/31/2017

\* Warrant Date 01/01/2017

Bill No. Sequence No.

000821 746

Page No. 1 of 1

#### MAKE CHECKS PAYABLE TO:

Betty Jane Horning, Collector Town of Mansfield 7691 Toad Hollow Rd Little Valley, NY 14755 716-938-9360 716-257-9288

#### TO PAY IN PERSON

Monday 9:30AM-3:30PM Thursday 5PM-8PM Saturday 9AM-1PM At Mansfield Town Hall 7691 Toad Hollow Rd

Stanek James H Mcgurie Rosemarie 114 Country Pkwy Williamsville, NY 14221

#### SWIS S/B/L ADDRESS & LEGAL DESCRIPTION & CK DIGIT

46.003-1-7 046000

Address: 6863 Hencoop Hollow Rd

Town of: Mansfield Ellicottville Cent School:

NYS Tax & Finance School District Code:

150,600

100.00

150,600

240 - Rural res Roll Sect. 1

25.90

Parcel Acreage: Account No. 0429

**Estimated State Aid:** 

**Bank Code** 

CNTY 21,300,484

TOWN 143,891

#### PROPERTY TAXPAYER'S BILL OF RIGHTS

The Total Assessed Value of this property is:

The Uniform Percentage of Value used to establish assessments in your municipality was: The assessor estimates the Full Market Value of this property as of July 1, 2015 was:

If you feel your assessment is too high, you have the right to seek a reduction in the future. For further information, please talk to your assessor or go to www.cattco.org/real\_property. Please note that the period for filing complaints

on the above assessment has passed.

For more information, call your assessor at 716/307-3959

<b>Exemption</b>	Value	Tax Purpose	Full Value Estimate	<b>Exemption</b>	Value	Tax Purpose	Full Value Estimate

PROPERTY TAXES			% Change From	Taxable Assessed Value or Units	Rates per \$1000		
<b>Taxing Purpose</b>		Total Tax Levy	Prior Year	14.14.70 125505504 V 4.140 02 C 12.145	or per Unit	Tax Amount	
County Tax - 2017		54,596,538	2.2	150,600.00	12.855235	1,936.00	
Town Tax - 2017		609,801	10.4	150,600.00	5.099040	767.92	
<b>Evil Fire Protection</b>	TOTAL	24,291	0.0	150,600.00	.525293	79.11	
If 65 or over, and this is your primary residence, you may be							
eligible for a Sr. Citizen exemption. You must apply by 3/1.							

Property description(s): 12/20 04 07

renaity/interest	Amount	<u> 10tai Due</u>
0.00	2,783.03	2,783.03
27.83	2,783.03	2,810.86
55.66	2,783.03	2,838.69
	27.83	0.00         2,783.03           27.83         2,783.03

TOTAL TAXES DUE

\$2,783.03

Apply For Third Party Notification By: 11/01/2017

6863 Hencoop Hollow Rd

#### CHECK BOX [ ] AND RETURN ENTIRE BILL FOR RECEIPT

2017 TOWN & COUNTY TAXES RECEIVER'S STUB Mansfield Town of: School: Ellicottville Cent

Pay By: 01/31/2017 02/28/2017

03/31/2017

0.00 2,783.03 27.83 2,783.03 55.66 2.783.03

2,783.03 2,810.86 2.838.69

Bill No. 000821 046000 46.003-1-7

**Bank Code** 

TOTAL TAXES DUE

\$2,783.03

Stanek James H Mcgurie Rosemarie 114 Country Pkwy Williamsville, NY 14221

Property Address:



\* For Fiscal Year 01/01/2017 to 12/31/2017

\* Warrant Date 01/01/2017

Bill No. Sequence No.

000822 747

Page No. 1 of 1

MAKE CHECKS PAYABLE TO:

Betty Jane Horning, Collector Town of Mansfield 7691 Toad Hollow Rd Little Valley, NY 14755 716-938-9360 716-257-9288

#### TO PAY IN PERSON

Monday 9:30AM-3:30PM Thursday 5PM-8PM Saturday 9AM-1PM At Mansfield Town Hall 7691 Toad Hollow Rd

Stanek Michael McCabe Mary F 50 West Gate Dr East Aurora, NY 14052

#### SWIS S/B/L ADDRESS & LEGAL DESCRIPTION & CK DIGIT

55.001-2-32.13 046000 Address: Westmont Ridge Town of: Mansfield Ellicottville Cent School:

NYS Tax & Finance School District Code:

311 - Res vac land Roll Sect. 1

Parcel Acreage: 0.50 Account No.

**Bank Code** 

CNTY 21,300,484 **Estimated State Aid:** 

136,500

100.00

136,500

TOWN 143,891

#### PROPERTY TAXPAYER'S BILL OF RIGHTS

The Total Assessed Value of this property is:

The Uniform Percentage of Value used to establish assessments in your municipality was:

The assessor estimates the Full Market Value of this property as of July 1, 2015 was:

If you feel your assessment is too high, you have the right to seek a reduction in the future. For further information, please talk to your assessor or go to www.cattco.org/real\_property. Please note that the period for filing complaints

on the above assessment has passed.

For more information, call your assessor at 716/307-3959

Value Tax Purpose Full Value Estimate Value Exemption Exemption Tax Purpose Full Value Estimate

PROPERTY TAXES			% Change From	Taxable Assessed Value or Units	Rates per \$1000		
Taxing Purpose		Total Tax Levy	Prior Year		or per Unit	Tax Amount	
County Tax - 2017		54,596,538	2.2	136,500.00	12.855235	1,754.74	
Town Tax - 2017		609,801	10.4	136,500.00	5.099040	696.02	
Evil Fire Protection T	TOTAL	24,291	0.0	136,500.00	.525293	71.70	
If 65 or over, and this is your primary residence, you may be							
eligible for a Sr. Citizen exemption. You must apply by 3/1.							

PENALTY SCHED	ULE <u>Penalty/Interest</u>	<u>Amount</u>	Total Due
Due By: 01/31/2017	0.00	2,522.46	2,522.46
02/28/2017	25.22	2,522.46	2,547.68
03/31/2017	50.45	2,522.46	2,572.91

TOTAL TAXES DUE

\$2,522.46

000822

\$2,522.46

Bill No.

**Bank Code** 

046000 55.001-2-32.13

Apply For Third Party Notification By: 11/01/2017

#### CHECK BOX [ ] AND RETURN ENTIRE BILL FOR RECEIPT

2017 TOWN & COUNTY TAXES RECEIVER'S STUB Mansfield Town of: School: Ellicottville Cent

Pay By: 01/31/2017 0.00 2,522,46 2,522,46 02/28/2017 25.22 2,522.46

2,547.68 TOTAL TAXES DUE 03/31/2017 50.45 2,522.46 2,572.91

Stanek Michael McCabe Mary F 50 West Gate Dr East Aurora, NY 14052

Westmont Ridge

Property Address:



\* For Fiscal Year 01/01/2017 to 12/31/2017

\* Warrant Date 01/01/2017

Bill No. Sequence No.

000823

748

Page No. 1 of 1

#### MAKE CHECKS PAYABLE TO:

Betty Jane Horning, Collector Town of Mansfield 7691 Toad Hollow Rd Little Valley, NY 14755 716-938-9360 716-257-9288

#### TO PAY IN PERSON

Monday 9:30AM-3:30PM Thursday 5PM-8PM Saturday 9AM-1PM At Mansfield Town Hall 7691 Toad Hollow Rd

# SWIS S/B/L ADDRESS & LEGAL DESCRIPTION & CK DIGIT

36.003-2-10.5 046000

Address: Jersey Hollow Rd (Off)

Town of: Mansfield Catt-LV Central School:

NYS Tax & Finance School District Code:

30,000

260 - Seasonal res Roll Sect. 1

Parcel Acreage: 3.90

Account No.

**Bank Code** 

**Estimated State Aid:** 

CNTY 21,300,484

TOWN 143,891

PROPERTY TAXPAYER'S BILL OF RIGHTS

Stedman Jerry B

West Valley, NY 14171

5906 Cole Rd

The Total Assessed Value of this property is:

For more information, call your assessor at 716/307-3959

The Uniform Percentage of Value used to establish assessments in your municipality was:

100.00 The assessor estimates the Full Market Value of this property as of July 1, 2015 was: 30,000

If you feel your assessment is too high, you have the right to seek a reduction in the future. For further information, please talk to your assessor or go to www.cattco.org/real\_property. Please note that the period for filing complaints on the above assessment has passed.

Value Tax Purpose Full Value Estimate Value Exemption Exemption Tax Purpose Full Value Estimate

PROPERTY TAXES Taxing Purpose	Total Tax Levy	% Change From <u>Prior Year</u>	<b>Taxable Assessed Value or Units</b>	Rates per \$1000 or per Unit	Tax Amount	
County Tax - 2017	54,596,538	2.2	30,000.00	12.855235	385.66	
Town Tax - 2017	609,801	10.4	30,000.00	5.099040	152.97	
Fire TOTA	L 55,000	1.0	30,000.00	1.249200	37.48	
If 65 or over, and this is your primary residence, you may be						
eligible for a Sr. Citizen exemption. You must apply by 3/1.						

Property description(s): 63 04 07

Penalty/Interest	Amount	<u> 1 otal Due</u>
0.00	576.11	576.11
5.76	576.11	581.87
11.52	576.11	587.63
	<b>0.00</b> 5.76	<b>0.00 576.11</b> 5.76 576.11

TOTAL TAXES DUE

\$576.11

Apply For Third Party Notification By: 11/01/2017

#### CHECK BOX [ ] AND RETURN ENTIRE BILL FOR RECEIPT

Bill No. 000823 2017 TOWN & COUNTY TAXES 046000 36.003-2-10.5 RECEIVER'S STUB Mansfield Town of: Pay By: 01/31/2017 **Bank Code** 0.00 576.11 576.11 School: Catt-LV Central 02/28/2017 5.76 576.11 581.87 Property Address: Jersey Hollow Rd (Off) TOTAL TAXES DUE 576.11 03/31/2017 11.52 587.63 \$576.11

Stedman Jerry B 5906 Cole Rd West Valley, NY 14171



\* For Fiscal Year 01/01/2017 to 12/31/2017

Stedman William

Stedman Jennifer 7599 Kent Rd

PROPERTY TAXPAYER'S BILL OF RIGHTS

The Total Assessed Value of this property is:

For more information, call your assessor at 716/307-3959

Little Valley, NY 14755

\* Warrant Date 01/01/2017

Bill No. Sequence No.

000824 749

Page No. 1 of 1

#### **MAKE CHECKS PAYABLE TO:**

Betty Jane Horning, Collector Town of Mansfield 7691 Toad Hollow Rd Little Valley, NY 14755 716-938-9360 716-257-9288

#### TO PAY IN PERSON

Monday 9:30AM-3:30PM Thursday 5PM-8PM Saturday 9AM-1PM At Mansfield Town Hall 7691 Toad Hollow Rd

# SWIS S/B/L ADDRESS & LEGAL DESCRIPTION & CK DIGIT

04600037.003-1-41.4Address:7599 Kent RdTown of:MansfieldSchool:Ellicottville Cent

NYS Tax & Finance School District Code:

240 - Rural res Roll Sect. 1 Parcel Acreage: 29.20

Parcel Acreage: 1037

Bank Code

ank Code

Estimated State Aid: CNTY 21,300,484
TOWN 143,891

165,600

The **Uniform Percentage of Value** used to establish assessments in your municipality was: 100.00

The assessor estimates the **Full Market Value** of this property **as of July 1, 2015 was:** 165,600

If you feel your assessment is too high, you have the right to seek a reduction in the future. For further information, please talk to your assessor or go to www.cattco.org/real\_property. Please note that the period for filing complaints on the above assessment has passed.

<u>Exemption</u> <u>Value Tax Purpose</u> <u>Full Value Estimate</u> <u>Exemption</u> <u>Value Tax Purpose</u> <u>Full Value Estimate</u>

PROPERTY TAXE	<u>S</u>		% Change From	Taxable Assessed Value or Units	Rates per \$1000		
<b>Taxing Purpose</b>		Total Tax Levy	Prior Year	Tunus Tabbesseu Vuide 62 Cinus	or per Unit	Tax Amount	
County Tax - 2017		54,596,538	2.2	165,600.00	12.855235	2,128.83	
Town Tax - 2017		609,801	10.4	165,600.00	5.099040	844.40	
Fire	TOTAL	55,000	1.0	165,600.00	1.249200	206.87	
If 65 or over, and this is your primary residence, you may be							
eligible for a Sr. Citizen exemption. You must apply by 3/1.							

Property description(s): 23 4 7

PENALTY SCHEDULE	Penalty/Interest	<b>Amount</b>	<b>Total Due</b>
Due By: 01/31/2017	0.00	3,180.10	3,180.10
02/28/2017	31.80	3,180.10	3,211.90
03/31/2017	63.60	3,180.10	3,243.70

TOTAL TAXES DUE

\$3,180.10

Apply For Third Party Notification By: 11/01/2017

Taxes paid by \_\_\_\_\_CA CI

#### CHECK BOX [ ] AND RETURN ENTIRE BILL FOR RECEIPT

Bill No. 000824 2017 TOWN & COUNTY TAXES 046000 37.003-1-41.4 RECEIVER'S STUB Mansfield Town of: Pay By: 01/31/2017 **Bank Code** 0.00 3.180.10 3.180.10 School: Ellicottville Cent 02/28/2017 31.80 3,180.10 3,211.90 Property Address: 7599 Kent Rd TOTAL TAXES DUE 03/31/2017 3,180.10 3,243.70 63.60 \$3,180.10

Stedman William Stedman Jennifer 7599 Kent Rd Little Valley, NY 14755



\* For Fiscal Year 01/01/2017 to 12/31/2017

\* Warrant Date 01/01/2017

Bill No. Sequence No. Page No.

000825 750

1 of 1

#### MAKE CHECKS PAYABLE TO:

Betty Jane Horning, Collector Town of Mansfield 7691 Toad Hollow Rd Little Valley, NY 14755 716-938-9360 716-257-9288

#### TO PAY IN PERSON

Monday 9:30AM-3:30PM Thursday 5PM-8PM Saturday 9AM-1PM At Mansfield Town Hall 7691 Toad Hollow Rd

# SWIS S/B/L ADDRESS & LEGAL DESCRIPTION & CK DIGIT

45.018-1-47 046000 Address: 6706 W Hill Rd Town of: Mansfield Catt-LV Central School:

NYS Tax & Finance School District Code:

311 - Res vac land Roll Sect. 1

Parcel Acreage: Account No.

16.20

**Estimated State Aid:** 

**Bank Code** 

CNTY 21,300,484

TOWN 143,891

## PROPERTY TAXPAYER'S BILL OF RIGHTS

Stedman William M

Stedman Jennifer C 7599 Kent Rd

Little Valley, NY 14755

The Total Assessed Value of this property is:

15.300

The Uniform Percentage of Value used to establish assessments in your municipality was: 100.00 The assessor estimates the Full Market Value of this property as of July 1, 2015 was: 15,300

If you feel your assessment is too high, you have the right to seek a reduction in the future. For further information, please talk to your assessor or go to www.cattco.org/real\_property. Please note that the period for filing complaints on the above assessment has passed.

Value Tax Purpose Full Value Estimate Value Exemption Exemption Tax Purpose Full Value Estimate

PROPERTY TAXES		% Change From	Taxable Assessed Value or Units	Rates per \$1000		
Taxing Purpose	Total Tax Levy	Prior Year	Tunus 1255esseu Vuite 62 Cinus	or per Unit	Tax Amount	
County Tax - 2017	54,596,538	2.2	15,300.00	12.855235	196.69	
Town Tax - 2017	609,801	10.4	15,300.00	5.099040	78.02	
L.v. Fire Protection TOTA	L 21,500	0.0	15,300.00	.696210	10.65	
If 65 or over, and this is your primary residence, you may be						
eligible for a Sr. Citizen exem	ption. You must apply by 3/1.					

Property description(s): 59 04 07 Indian Village Sub Div

For more information, call your assessor at 716/307-3959

PENALTY SCHEDULE	Penaity/Interest	<u>Amount</u>	Total Due
Due By: 01/31/2017	0.00	285.36	285.36
02/28/2017	2.85	285.36	288.21
03/31/2017	5.71	285.36	291.07

TOTAL TAXES DUE

\$285.36

Apply For Third Party Notification By: 11/01/2017

#### CHECK BOX [ ] AND RETURN ENTIRE BILL FOR RECEIPT

Bill No. 000825 2017 TOWN & COUNTY TAXES 046000 RECEIVER'S STUB 45.018-1-47 Mansfield Town of: Pay By: 01/31/2017 **Bank Code** 0.00 285.36 285.36 School: Catt-LV Central 02/28/2017 2.85 285.36 288.21 Property Address: 6706 W Hill Rd TOTAL TAXES DUE 03/31/2017 5.71 285.36 291.07 \$285.36

Stedman William M Stedman Jennifer C 7599 Kent Rd Little Valley, NY 14755



\* For Fiscal Year 01/01/2017 to 12/31/2017

MAKE CHECKS PAYABLE TO:

\* Warrant Date 01/01/2017

Bill No. Sequence No.

000827 751

nence No. 751 Page No. 1 of 1

#### TO PAY IN PERSON

Betty Jane Horning, Collector Town of Mansfield 7691 Toad Hollow Rd Little Valley, NY 14755 716-938-9360 716-257-9288 Monday 9:30AM-3:30PM Thursday 5PM-8PM Saturday 9AM-1PM At Mansfield Town Hall 7691 Toad Hollow Rd

School: Catt-LV Central
NYS Tax & Finance School District Code:

49,900

Toad Hollow Rd

SWIS S/B/L ADDRESS & LEGAL DESCRIPTION & CK DIGIT

54.001-3-3.1

Mansfield

323 - Vacant rural Roll Sect. 1
Parcel Acreage: 95.35

Account No. 0255

**Estimated State Aid:** 

**Bank Code** 

046000

Address:

Town of:

CNTY 21,300,484

TOWN 143,891

PROPERTY TAXPAYER'S BILL OF RIGHTS

Steinbroner William P

Steinbroner Michelle K 6415 Toad Hollow Rd

Little Valley, NY 14755

The Total Assessed Value of this property is:

The **Uniform Percentage of Value** used to establish assessments in your municipality was: 100.00
The assessor estimates the **Full Market Value** of this property **as of July 1, 2015 was:** 49,900

If you feel your assessment is too high, you have the right to seek a reduction in the future. For further information, please talk to your assessor or go to www.cattco.org/real\_property. Please note that the period for filing complaints on the above assessment has passed.

 Exemption
 Value
 Tax Purpose
 Full Value Estimate

 Ag Dist
 8,454
 CO/TOWN/SCH
 8,454

PROPERTY TAXES  Taxing Purpose	<u>Total Tax Levy</u>	% Change From <u>Prior Year</u>	Taxable Assessed Value or Units	Rates per \$1000 or per Unit	Tax Amount
County Tax - 2017	54,596,538	2.2	41,446.00	12.855235	532.80
Town Tax - 2017	609,801	10.4	41,446.00	5.099040	211.33
L.v. Fire Protection TO	TAL 21,500	0.0	49,900.00	.696210	34.74
If 65 or over, and this is your primary residence, you may be					
eligible for a Sr. Citizen ex	emption You must apply by 3/1				

MAY BE SUBJECT TO PAYMENT UNDER AG DIST LAW UNTIL 2020

For more information, call your assessor at 716/307-3959

Property description(s): 57/65 04 07

PENALTY SCHEDULE	Penalty/Interest	<b>Amount</b>	Total Due	,
Due By: 01/31/2017	0.00	778.87	778.87	
02/28/2017	7.79	778.87	786.66	
03/31/2017	15.58	778.87	794.45	

TOTAL TAXES DUE

\$778.87

Apply For Third Party Notification By: 11/01/2017

Taxes paid by \_\_\_\_\_CA CI

#### CHECK BOX [ ] AND RETURN ENTIRE BILL FOR RECEIPT

Bill No. 000827 2017 TOWN & COUNTY TAXES 046000 54.001-3-3.1 RECEIVER'S STUB Mansfield Town of: Pay By: 01/31/2017 **Bank Code** 0.00 778.87 778.87 School: Catt-LV Central 02/28/2017 7.79 778.87 786.66 Property Address: Toad Hollow Rd TOTAL TAXES DUE 03/31/2017 15.58 794.45 778.87 \$778.87

Steinbroner William P Steinbroner Michelle K 6415 Toad Hollow Rd Little Valley, NY 14755



\* For Fiscal Year 01/01/2017 to 12/31/2017

\* Warrant Date 01/01/2017

Bill No. Sequence No.

000828 752

Page No.

1 of 1

MAKE CHECKS PAYABLE TO:

Betty Jane Horning, Collector

716-938-9360 716-257-9288

Town of Mansfield

7691 Toad Hollow Rd

Little Valley, NY 14755

TO PAY IN PERSON Monday 9:30AM-3:30PM Thursday 5PM-8PM Saturday 9AM-1PM At Mansfield Town Hall

7691 Toad Hollow Rd

Steinbuhler Jack Steinbuhler Carol PO Box 839

Ellicottville, NY 14731

SWIS S/B/L ADDRESS & LEGAL DESCRIPTION & CK DIGIT

55.001-1-10.1 046000 Address: 7358 Windsor Rd

Town of: Mansfield Ellicottville Cent School:

NYS Tax & Finance School District Code:

275,000

100.00

275,000

210 - 1 Family Res Roll Sect. 1

Parcel Acreage: 5.60 Account No.

**Bank Code** 

**Estimated State Aid:** 

CNTY 21,300,484

TOWN 143,891

PROPERTY TAXPAYER'S BILL OF RIGHTS

For more information, call your assessor at 716/307-3959

The Total Assessed Value of this property is: The Uniform Percentage of Value used to establish assessments in your municipality was:

The assessor estimates the Full Market Value of this property as of July 1, 2015 was:

If you feel your assessment is too high, you have the right to seek a reduction in the future. For further information, please talk to your assessor or go to www.cattco.org/real\_property. Please note that the period for filing complaints on the above assessment has passed.

Value Tax Purpose Full Value Estimate Value Exemption Exemption Tax Purpose Full Value Estimate

PROPERTY TAXES  Taxing Purpose	<u>Total Ta</u>		Change From Prior Year	Taxable Assessed Value or Unit	ts Rates per \$1000 or per Unit	Tax Amount
County Tax - 2017	54,5	596,538	2.2	275,000.00	12.855235	3,535.19
Town Tax - 2017		609,801	10.4	275,000.00	5.099040	1,402.24
L.v. Fire Protection T	OTAL	21,500	0.0	275,000.00	.696210	191.46
If 65 or over, and this is your primary residence, you may be eligible for a Sr. Citizen exemption. You must apply by 3/1.						

Property description(s): 10 04 07

PENALTY SCHEDULE	Penaity/Interest	<u>Amount</u>	Total Due
Due By: 01/31/2017	0.00	5,128.89	5,128.89
02/28/2017	51.29	5,128.89	5,180.18
03/31/2017	102.58	5,128.89	5,231.47

TOTAL TAXES DUE

\$5,128.89

Apply For Third Party Notification By: 11/01/2017

#### CHECK BOX [ ] AND RETURN ENTIRE BILL FOR RECEIPT

Bill No. 000828 2017 TOWN & COUNTY TAXES 046000 55.001-1-10.1 RECEIVER'S STUB Mansfield Town of: Pay By: 01/31/2017 **Bank Code** 0.00 5.128.89 5.128.89 School: Ellicottville Cent 02/28/2017 51.29 5,128.89 5,180.18 Property Address: 7358 Windsor Rd TOTAL TAXES DUE 03/31/2017 102.58 5,128.89 5,231.47 \$5,128.89

Steinbuhler Jack Steinbuhler Carol PO Box 839 Ellicottville, NY 14731



\* For Fiscal Year 01/01/2017 to 12/31/2017

\* Warrant Date 01/01/2017

Bill No. Sequence No.

000829 753

Page No.

1 of 1

#### MAKE CHECKS PAYABLE TO:

Betty Jane Horning, Collector Town of Mansfield 7691 Toad Hollow Rd Little Valley, NY 14755 716-938-9360 716-257-9288

#### TO PAY IN PERSON

Monday 9:30AM-3:30PM Thursday 5PM-8PM Saturday 9AM-1PM At Mansfield Town Hall 7691 Toad Hollow Rd

Stocker Alan F Stocker Hannelore PO Box 665

Ellicottville, NY 14731

#### SWIS S/B/L ADDRESS & LEGAL DESCRIPTION & CK DIGIT

46.003-1-21.18 046000 Address: 7013 Ridge Rd Town of: Mansfield Ellicottville Cent School:

NYS Tax & Finance School District Code:

370,000

100.00

370,000

210 - 1 Family Res Roll Sect. 1 6.24

Parcel Acreage: Account No.

**Bank Code** 

**Estimated State Aid:** 

CNTY 21,300,484

TOWN 143,891

## PROPERTY TAXPAYER'S BILL OF RIGHTS

The Total Assessed Value of this property is:

The Uniform Percentage of Value used to establish assessments in your municipality was: The assessor estimates the Full Market Value of this property as of July 1, 2015 was:

If you feel your assessment is too high, you have the right to seek a reduction in the future. For further information, please talk to your assessor or go to www.cattco.org/real\_property. Please note that the period for filing complaints

on the above assessment has passed.

Value Tax Purpose Full Value Estimate Value Exemption Exemption Tax Purpose Full Value Estimate

PROPERTY TAXES <u>Taxing Purpose</u>	Total Tax Levy	% Change From <u>Prior Year</u>	<b>Taxable Assessed Value or Units</b>	Rates per \$1000 or per Unit	Tax Amount
County Tax - 2017	54,596,538	2.2	370,000.00	12.855235	4,756.44
Town Tax - 2017	609,801	10.4	370,000.00	5.099040	1,886.64
Evil Fire Protection TOTAL	24,291	0.0	370,000.00	.525293	194.36
If 65 or over, and this is your primary residence, you may be					

eligible for a Sr. Citizen exemption. You must apply by 3/1. For more information, call your assessor at 716/307-3959

Ff 725.00 Property description(s): 03 04 07 Lot 18 Plum Creek N PENALTY SCHEDULE Penalty/Interest Amount **Total Due** Due By: 01/31/2017 0.00 6.837.44 6.837.44 02/28/2017 6,837.44 6,905.81 68.37 03/31/2017 136.75 6,837.44 6,974.19

TOTAL TAXES DUE

\$6,837.44

Apply For Third Party Notification By: 11/01/2017

Mansfield

Ellicottville Cent

7013 Ridge Rd

#### CHECK BOX [ ] AND RETURN ENTIRE BILL FOR RECEIPT

2017 TOWN & COUNTY TAXES RECEIVER'S STUB

Pay By: 01/31/2017 0.00 6.837.44 6.837.44 02/28/2017 68.37 6,837.44 6,905.81 6,837.44 03/31/2017 136.75 6,974.19

TOTAL TAXES DUE \$6,837.44

046000 46.003-1-21.18

000829

Bill No.

**Bank Code** 

Stocker Alan F Stocker Hannelore PO Box 665

Town of:

School:

Property Address:

Ellicottville, NY 14731



\* For Fiscal Year 01/01/2017 to 12/31/2017

\* Warrant Date 01/01/2017

Bill No. Sequence No.

000830 754

Page No.

1 of 1 SWIS S/B/L ADDRESS & LEGAL DESCRIPTION & CK DIGIT

#### MAKE CHECKS PAYABLE TO:

Betty Jane Horning, Collector Town of Mansfield 7691 Toad Hollow Rd Little Valley, NY 14755 716-938-9360 716-257-9288

#### TO PAY IN PERSON

Monday 9:30AM-3:30PM Thursday 5PM-8PM Saturday 9AM-1PM At Mansfield Town Hall 7691 Toad Hollow Rd

Ellicottville Cent NYS Tax & Finance School District Code:

6550 Woodard Rd

46.003-1-43.2

Mansfield

240 - Rural res Roll Sect. 1 Parcel Acreage: 14.65

Account No.

**Bank Code** 

046000

Address:

Town of:

School:

**Estimated State Aid:** 

CNTY 21,300,484

TOWN 143,891

PROPERTY TAXPAYER'S BILL OF RIGHTS

Stokes Helen H

Stokes Gerard R PO Box 245

Ellicottville, NY 14731

The Total Assessed Value of this property is:

155,000 The Uniform Percentage of Value used to establish assessments in your municipality was: 100.00 The assessor estimates the Full Market Value of this property as of July 1, 2015 was: 155,000

If you feel your assessment is too high, you have the right to seek a reduction in the future. For further information, please talk to your assessor or go to www.cattco.org/real\_property. Please note that the period for filing complaints

on the above assessment has passed.

For more information, call your assessor at 716/307-3959

Value Tax Purpose Full Value Estimate Value Exemption Exemption Tax Purpose Full Value Estimate

PROPERTY TAXES		% Change From	Taxable Assessed Value or Units	Rates per \$1000		
Taxing Purpose	Total Tax Levy	Prior Year		or per Unit	Tax Amount	
County Tax - 2017	54,596,538	2.2	155,000.00	12.855235	1,992.56	
Town Tax - 2017	609,801	10.4	155,000.00	5.099040	790.35	
Evil Fire Protection TOTAL	24,291	0.0	155,000.00	.525293	81.42	
If 65 or over, and this is your primary residence, you may be						
eligible for a Sr. Citizen exemption. You must apply by 3/1.						

Property description(s): 11/19 04 07

Deed 1006/1127,1129,1164

Penalty/Interest	<u>Amount</u>	Total Due	
0.00	2,864.33	2,864.33	
28.64	2,864.33	2,892.97	
57.29	2,864.33	2,921.62	
	<b>0.00</b> 28.64	0.00     2,864.33       28.64     2,864.33	0.00     2,864.33     2,864.33       28.64     2,864.33     2,892.97

TOTAL TAXES DUE \$2,864.33

Apply For Third Party Notification By: 11/01/2017

#### CHECK BOX [ ] AND RETURN ENTIRE BILL FOR RECEIPT

Bill No. 000830 2017 TOWN & COUNTY TAXES 046000 46.003-1-43.2 RECEIVER'S STUB Mansfield Town of: **Bank Code** Pay By: 01/31/2017 0.00 2.864.33 2,864.33 School: Ellicottville Cent 02/28/2017 28.64 2,864.33 2,892.97 Property Address: 6550 Woodard Rd TOTAL TAXES DUE 03/31/2017 57.29 2,864.33 2,921.62 \$2,864.33

Stokes Helen H Stokes Gerard R PO Box 245 Ellicottville, NY 14731



\* For Fiscal Year 01/01/2017 to 12/31/2017

\* Warrant Date 01/01/2017

Bill No. Sequence No.

000831 755

Page No. 1 of 1

#### MAKE CHECKS PAYABLE TO:

Betty Jane Horning, Collector Town of Mansfield 7691 Toad Hollow Rd Little Valley, NY 14755 716-938-9360 716-257-9288

#### TO PAY IN PERSON

Monday 9:30AM-3:30PM Thursday 5PM-8PM Saturday 9AM-1PM At Mansfield Town Hall 7691 Toad Hollow Rd

## SWIS S/B/L ADDRESS & LEGAL DESCRIPTION & CK DIGIT

54.002-1-14 046000

Address: 7862 Dublin Hollow Rd

Town of: Mansfield Catt-LV Central School:

NYS Tax & Finance School District Code:

50,000

100.00

50,000

321 - Abandoned ag Roll Sect. 1

58.65

Parcel Acreage:

Account No.

**Bank Code** 

CNTY 21,300,484 **Estimated State Aid:** 

TOWN 143,891

PROPERTY TAXPAYER'S BILL OF RIGHTS

Stoll Howard L Jr

Stoll Howard L III 85 Rosedale Ave

Hamburg, NY 14075

The Total Assessed Value of this property is:

The Uniform Percentage of Value used to establish assessments in your municipality was:

The assessor estimates the Full Market Value of this property as of July 1, 2015 was:

If you feel your assessment is too high, you have the right to seek a reduction in the future. For further information, please talk to your assessor or go to www.cattco.org/real\_property. Please note that the period for filing complaints

on the above assessment has passed.

For more information, call your assessor at 716/307-3959

Value Tax Purpose Full Value Estimate Value Exemption Exemption Tax Purpose Full Value Estimate

PROPERTY TAXES		% Change From	Taxable Assessed Value or Units	Rates per \$1000		
Taxing Purpose	Total Tax Levy	Prior Year		or per Unit	Tax Amount	
County Tax - 2017	54,596,538	2.2	50,000.00	12.855235	642.76	
Town Tax - 2017	609,801	10.4	50,000.00	5.099040	254.95	
L.v. Fire Protection TOTAL	21,500	0.0	50,000.00	.696210	34.81	
If 65 or over, and this is your primary residence, you may be						
eligible for a Sr. Citizen exemption. You must apply by 3/1.						

Property description(s): 26 04 07

PENALTY SCHEDULE	Penaity/Interest	<u>Amount</u>	Total Due
Due By: 01/31/2017	0.00	932.52	932.52
02/28/2017	9.33	932.52	941.85
03/31/2017	18.65	932.52	951.17

TOTAL TAXES DUE

\$932.52

Apply For Third Party Notification By: 11/01/2017

#### CHECK BOX [ ] AND RETURN ENTIRE BILL FOR RECEIPT

Bill No. 000831 2017 TOWN & COUNTY TAXES 046000 RECEIVER'S STUB 54.002-1-14 Mansfield Town of: 932.52 Bank Code Pay By: 01/31/2017 0.00 932.52 School: Catt-LV Central 02/28/2017 9.33 932.52 941.85 Property Address: 7862 Dublin Hollow Rd TOTAL TAXES DUE 03/31/2017 18.65 932.52 951.17 \$932.52

Stoll Howard L Jr Stoll Howard L III 85 Rosedale Ave Hamburg, NY 14075



\* For Fiscal Year 01/01/2017 to 12/31/2017

Stone Sandra R

PROPERTY TAXPAYER'S BILL OF RIGHTS

For more information, call your assessor at 716/307-3959

25 Cherry Tree Ln Orchard Park, NY 14127 \* Warrant Date 01/01/2017

Bill No. Sequence No. Page No.

000832 756

1 of 1

#### SWIS S/B/L ADDRESS & LEGAL DESCRIPTION & CK DIGIT TO PAY IN PERSON

046000

Address:

Town of:

School:

MAKE CHECKS PAYABLE TO: Betty Jane Horning, Collector Town of Mansfield 7691 Toad Hollow Rd Little Valley, NY 14755 716-938-9360 716-257-9288

Monday 9:30AM-3:30PM Thursday 5PM-8PM Saturday 9AM-1PM At Mansfield Town Hall 7691 Toad Hollow Rd

Ellicottville Cent NYS Tax & Finance School District Code:

55.001-2-31.1

Nys Rte 242

Mansfield

314 - Rural vac<10 Roll Sect. 1 Parcel Acreage: 2.10

Account No.

**Bank Code** 

CNTY 21,300,484 **Estimated State Aid:** 

TOWN 143,891 60,000

The Total Assessed Value of this property is: The Uniform Percentage of Value used to establish assessments in your municipality was:

100.00 The assessor estimates the Full Market Value of this property as of July 1, 2015 was: 60,000

If you feel your assessment is too high, you have the right to seek a reduction in the future. For further information, please talk to your assessor or go to www.cattco.org/real\_property. Please note that the period for filing complaints on the above assessment has passed.

Value Tax Purpose Full Value Estimate Value Exemption Exemption Tax Purpose Full Value Estimate

PROPERTY TAXES		% Change From	Taxable Assessed Value or Units	Rates per \$1000		
Taxing Purpose	Total Tax Levy	Prior Year		or per Unit	Tax Amount	
County Tax - 2017	54,596,538	2.2	60,000.00	12.855235	771.31	
Town Tax - 2017	609,801	10.4	60,000.00	5.099040	305.94	
Evil Fire Protection TOTAL	24,291	0.0	60,000.00	.525293	31.52	
If 65 or over, and this is your primary residence, you may be						
eligible for a Sr. Citizen exemption. You must apply by 3/1.						

Property description(s): 02 04 07

Penaity/Interest	<u>Amount</u>	<u> 1 otai Due</u>
0.00	1,108.77	1,108.77
11.09	1,108.77	1,119.86
22.18	1,108.77	1,130.95
	<b>0.00</b> 11.09	<b>0.00 1,108.77</b> 11.09 1,108.77

TOTAL TAXES DUE

\$1,108.77

Apply For Third Party Notification By: 11/01/2017

#### CHECK BOX [ ] AND RETURN ENTIRE BILL FOR RECEIPT

Bill No. 000832 2017 TOWN & COUNTY TAXES 046000 55.001-2-31.1 RECEIVER'S STUB Mansfield Town of: Pay By: 01/31/2017 **Bank Code** 0.00 1.108.77 1.108.77 School: Ellicottville Cent 02/28/2017 11.09 1,108.77 1,119.86 Property Address: TOTAL TAXES DUE Nys Rte 242 03/31/2017 22.18 1,108.77 1,130.95 \$1,108.77

Stone Sandra R 25 Cherry Tree Ln Orchard Park, NY 14127



\* For Fiscal Year 01/01/2017 to 12/31/2017

\* Warrant Date 01/01/2017

Bill No. Sequence No.

000833 757

Page No. 1 of 1

#### MAKE CHECKS PAYABLE TO:

Betty Jane Horning, Collector Town of Mansfield 7691 Toad Hollow Rd Little Valley, NY 14755 716-938-9360 716-257-9288

#### TO PAY IN PERSON

Monday 9:30AM-3:30PM Thursday 5PM-8PM Saturday 9AM-1PM At Mansfield Town Hall 7691 Toad Hollow Rd

Stover Andrew

959 W Saint Clair Ave Ste 300

Cleveland, OH 44113

#### SWIS S/B/L ADDRESS & LEGAL DESCRIPTION & CK DIGIT

04600054.002-1-24.2Address:Dublin RdTown of:MansfieldSchool:Catt-LV Central

**NYS Tax & Finance School District Code:** 

19,900

100.00

19,900

314 - Rural vac<10 **Roll Sect.** 1 **Parcel Acreage:** 4.80

Parcel Acreage: Account No. 1072

Bank Code

**Estimated State Aid:** 

CNTY 21,300,484

TOWN 143,891

PROPERTY TAXPAYER'S BILL OF RIGHTS

The Total Assessed Value of this property is:

The **Uniform Percentage of Value** used to establish assessments in your municipality was:

The assessor estimates the **Full Market Value** of this property **as of July 1, 2015 was:** 

If you feel your assessment is too high, you have the right to seek a reduction in the future. For further information, please talk to your assessor or go to www.cattco.org/real\_property. Please note that the period for filing complaints

on the above assessment has passed.

<u>Exemption</u>	<u>Value</u>	Tax Purpose	Full Value Estimate	<b>Exemption</b>	<u>Value</u>	Tax Purpose	Full Value Estimate

PROPERTY TAXES <u>Taxing Purpose</u>	<u>Total Tax Levy</u>	% Change From <u>Prior Year</u>	Taxable Assessed Value or Units	Rates per \$1000 or per Unit	Tax Amount	
County Tax - 2017	54,596,538	2.2	19,900.00	12.855235	255.82	
Town Tax - 2017	609,801	10.4	19,900.00	5.099040	101.47	
School Relevy					317.42	
L.v. Fire Protection TOTAL	21,500	0.0	19,900.00	.696210	13.85	
If 65 or over, and this is your primary residence, you may be						
eligible for a Sr. Citizen exemption. You must apply by 3/1.						

For more information, call your assessor at 716/307-3959
Taxes from one or more prior levies remain due and owing.
For payment information contact the County Treasurers

Office at 716/701-3296 or 716/938-2290.

CONTINUED FAILURE TO PAY ALL OF THE TAXES LEVIED AGAINST THE

PROPERTY WILL RESULT IN THE LOSS OF YOUR PROPERTY.

Property description(s): 25 04 07

PENALTY SCHEDULE	Penaity/Interest	Amount	Total Due	7
Due By: 01/31/2017	0.00	688.56	688.56	I
02/28/2017	6.89	688.56	695.45	
03/31/2017	13.77	688.56	702.33	

TOTAL TAXES DUE

\$688.56

000833

\$688.56

Apply For Third Party Notification By: 11/01/2017

Taxes paid by \_\_\_\_\_CA CH

#### CHECK BOX [ ] AND RETURN ENTIRE BILL FOR RECEIPT

 2017 TOWN & COUNTY TAXES

 Town of:
 Mansfield
 RECEIVER'S STUB

 School:
 Catt-LV Central
 Pay By: 01/31/2017 0.00 6

ay By: 01/31/2017 0.00 688.56 688.56 Bank Code
02/28/2017 6.89 688.56 695.45
03/31/2017 13.77 688.56 702.33

\*\* Prior Taxes Due \*\*

046000 54.002-1-24.2

TOTAL TAXES DUE

Bill No.

Stover Andrew 959 W Saint Clair Ave Ste 300 Cleveland, OH 44113

Dublin Rd

Property Address:



\* For Fiscal Year 01/01/2017 to 12/31/2017

\* Warrant Date 01/01/2017

Bill No. Sequence No.

000834 758

Page No.

1 of 1

### MAKE CHECKS PAYABLE TO:

Betty Jane Horning, Collector Town of Mansfield 7691 Toad Hollow Rd Little Valley, NY 14755 716-938-9360 716-257-9288

#### TO PAY IN PERSON

Monday 9:30AM-3:30PM Thursday 5PM-8PM Saturday 9AM-1PM At Mansfield Town Hall 7691 Toad Hollow Rd

## SWIS S/B/L ADDRESS & LEGAL DESCRIPTION & CK DIGIT

54.002-1-24.19 046000 Address: 12 Dublin Hills Rd Town of: Mansfield Catt-LV Central School:

NYS Tax & Finance School District Code:

345,000

100.00

345,000

210 - 1 Family Res Roll Sect. 1

5.74

Parcel Acreage:

Account No.

**Bank Code** 

CNTY 21,300,484 **Estimated State Aid:** 

TOWN 143,891

PROPERTY TAXPAYER'S BILL OF RIGHTS

Stover Andrew

959 W Saint Clair Ave Cleveland, OH 44113

The Total Assessed Value of this property is:

The Uniform Percentage of Value used to establish assessments in your municipality was: The assessor estimates the Full Market Value of this property as of July 1, 2015 was:

If you feel your assessment is too high, you have the right to seek a reduction in the future. For further information, please talk to your assessor or go to www.cattco.org/real\_property. Please note that the period for filing complaints

on the above assessment has passed.

Value Tax Purpose Full Value Estimate Value Exemption Exemption Tax Purpose Full Value Estimate

PROPERTY TAXES <u>Taxing Purpose</u>	Total Tax Levy	% Change From <u>Prior Year</u>	Taxable Assessed Value or Units	Rates per \$1000 or per Unit	Tax Amount
County Tax - 2017	54,596,538	2.2	345,000.00	12.855235	4,435.06
Town Tax - 2017	609,801	10.4	345,000.00	5.099040	1,759.17
School Relevy					5,502.91
L.v. Fire Protection TOTAL	21,500	0.0	345,000.00	.696210	240.19
If 65 or over, and this is your prim	nary residence, you may be				

eligible for a Sr. Citizen exemption. You must apply by 3/1. For more information, call your assessor at 716/307-3959 Taxes from one or more prior levies remain due and owing. For payment information contact the County Treasurers

Office at 716/701-3296 or 716/938-2290.

CONTINUED FAILURE TO PAY ALL OF THE TAXES LEVIED AGAINST THE

PROPERTY WILL RESULT IN THE LOSS OF YOUR PROPERTY.

PENALTY SCHEDULE		Penalty/Interest	<b>Amount</b>	<b>Total Due</b>	
Due By:	01/31/2017	0.00	11,937.33	11,937.33	
	02/28/2017	119.37	11,937.33	12,056.70	
	03/31/2017	238.75	11,937.33	12,176.08	

### TOTAL TAXES DUE

\$11,937.33

Apply For Third Party Notification By: 11/01/2017

12 Dublin Hills Rd

### CHECK BOX [ ] AND RETURN ENTIRE BILL FOR RECEIPT

2017 TOWN & COUNTY TAXES RECEIVER'S STUB Mansfield Town of: School: Catt-LV Central

Pay By: 01/31/2017 0.00 11.937.33 11,937,33 02/28/2017 119.37 11,937.33 12,056.70 12,176.08 238.75 11,937.33 03/31/2017

TOTAL TAXES DUE \$11.937.33

000834

\*\* Prior Taxes Due \*\*

046000 54.002-1-24.19

Bill No.

**Bank Code** 

Stover Andrew 959 W Saint Clair Ave Cleveland, OH 44113

Property Address:



\* For Fiscal Year 01/01/2017 to 12/31/2017

\* Warrant Date 01/01/2017

Bill No. Sequence No.

000835 759

Page No. 1 of 1

### MAKE CHECKS PAYABLE TO:

Betty Jane Horning, Collector Town of Mansfield 7691 Toad Hollow Rd Little Valley, NY 14755 716-938-9360 716-257-9288

#### TO PAY IN PERSON

Monday 9:30AM-3:30PM Thursday 5PM-8PM Saturday 9AM-1PM At Mansfield Town Hall 7691 Toad Hollow Rd

Stroebel Ronald L Stroebel Marshann M 7672 Harson Rd Little Valley, NY 14755

### SWIS S/B/L ADDRESS & LEGAL DESCRIPTION & CK DIGIT

37.003-1-40 046000 Address: 7672 Harson Rd Town of: Mansfield Ellicottville Cent School:

NYS Tax & Finance School District Code:

210 - 1 Family Res Roll Sect. 1 4.50

Parcel Acreage: Account No.

**Bank Code** 

**Estimated State Aid:** 

100,000

100.00

100,000

CNTY 21,300,484

TOWN 143,891

### PROPERTY TAXPAYER'S BILL OF RIGHTS

The Total Assessed Value of this property is:

For more information, call your assessor at 716/307-3959

The Uniform Percentage of Value used to establish assessments in your municipality was: The assessor estimates the Full Market Value of this property as of July 1, 2015 was:

If you feel your assessment is too high, you have the right to seek a reduction in the future. For further information, please talk to your assessor or go to www.cattco.org/real\_property. Please note that the period for filing complaints on the above assessment has passed.

Value Tax Purpose Full Value Estimate Value Exemption Exemption Tax Purpose Full Value Estimate

PROPERTY TAXE	<u>S</u>		% Change From	Taxable Assessed Value or Units	Rates per \$1000		
Taxing Purpose		Total Tax Levy	Prior Year	Tunus 1255esseu Vuite 62 Cinus	or per Unit	Tax Amount	
County Tax - 2017		54,596,538	2.2	100,000.00	12.855235	1,285.52	
Town Tax - 2017		609,801	10.4	100,000.00	5.099040	509.90	
Fire	TOTAL	55,000	1.0	100,000.00	1.249200	124.92	
If 65 or over, and this is your primary residence, you may be							
eligible for a Sr. Citizen exemption. You must apply by 3/1.							

Property description(s): 23 04 07

Penalty/Interest	<u>Amount</u>	Total Due
0.00	1,920.34	1,920.34
19.20	1,920.34	1,939.54
38.41	1,920.34	1,958.75
	<b>0.00</b> 19.20	0.00         1,920.34           19.20         1,920.34

TOTAL TAXES DUE

\$1,920.34

Apply For Third Party Notification By: 11/01/2017

### CHECK BOX [ ] AND RETURN ENTIRE BILL FOR RECEIPT

Bill No. 000835 2017 TOWN & COUNTY TAXES 046000 RECEIVER'S STUB 37.003-1-40 Mansfield Town of: Pay By: 01/31/2017 **Bank Code** 0.00 1,920.34 1.920.34 School: Ellicottville Cent 02/28/2017 19.20 1,920.34 1,939.54 Property Address: TOTAL TAXES DUE 7672 Harson Rd 03/31/2017 38.41 1,920.34 1,958.75 \$1,920.34

Stroebel Ronald L Stroebel Marshann M 7672 Harson Rd Little Valley, NY 14755



\* For Fiscal Year 01/01/2017 to 12/31/2017

\* Warrant Date 01/01/2017

Bill No. Sequence No.

000836 760

Page No. 760

### **MAKE CHECKS PAYABLE TO:**

Betty Jane Horning, Collector Town of Mansfield 7691 Toad Hollow Rd Little Valley, NY 14755 716-938-9360 716-257-9288

#### TO PAY IN PERSON

Monday 9:30AM-3:30PM Thursday 5PM-8PM Saturday 9AM-1PM At Mansfield Town Hall 7691 Toad Hollow Rd

## SWIS S/B/L ADDRESS & LEGAL DESCRIPTION & CK DIGIT

046000 36.020-1-16

Address: 7671 Toad Hollow Rd

Town of: Mansfield School: Catt-LV Central

**NYS Tax & Finance School District Code:** 

72,000

100.00

72,000

210 - 1 Family Res **Roll Sect.** 1 **Parcel Dimensions:** 135.00 X 110.00

133.00 2

Account No. 0023

**Bank Code** 

**Estimated State Aid:** 

CNTY 21,300,484

TOWN 143,891

PROPERTY TAXPAYER'S BILL OF RIGHTS

Stumpf Bradley

7671 Toad Hollow Rd

Little Valley, NY 14755

Stumpf Jean

The Total Assessed Value of this property is:

The **Uniform Percentage of Value** used to establish assessments in your municipality was:

The assessor estimates the **Full Market Value** of this property **as of July 1, 2015 was:** 

If you feel your assessment is too high, you have the right to seek a reduction in the future. For further information, please talk to your assessor or go to www.cattco.org/real\_property. Please note that the period for filing complaints

on the above assessment has passed.

<b>Exemption</b>	<u>Value</u>	Tax Purpose	Full Value Estimate	<u>Exemption</u>	<u>Value</u>	Tax Purpose	Full Value Estimate

PROPERTY TAX Taxing Purpose	ŒS	Total Tax Levy	% Change From <u>Prior Year</u>	Taxable Assessed Value or Units	Rates per \$1000 or per Unit	Tax Amount
County Tax - 2017		54,596,538	2.2	72,000.00	12.855235	925.58
Town Tax - 2017		609,801	10.4	72,000.00	5.099040	367.13
School Relevy						672.17
Fire	TOTAL	55,000	1.0	72,000.00	1.249200	89.94
If 65 or over, and this is your primary residence, you may be						
eligible for a Sr. Citizen exemption. You must apply by 3/1.						
For more information, call your assessor at 716/307-3959						

Property description(s): 39 04 07

PENALTY SCHEDULE	Penaity/Interest	Amount	<u> 1 otal Due</u>	
Due By: 01/31/2017	0.00	2,054.82	2,054.82	T
02/28/2017	20.55	2,054.82	2,075.37	
03/31/2017	41.10	2,054.82	2,095.92	

TOTAL TAXES DUE

\$2,054.82

Apply For Third Party Notification By: 11/01/2017

Taxes paid by \_\_\_\_\_CA CH

### CHECK BOX [ ] AND RETURN ENTIRE BILL FOR RECEIPT

Bill No. 000836 2017 TOWN & COUNTY TAXES 046000 RECEIVER'S STUB 36.020-1-16 Mansfield Town of: 2,054.82 Bank Code Pay By: 01/31/2017 0.00 2.054.82 School: Catt-LV Central 02/28/2017 20.55 2,054.82 2,075.37 Property Address: 7671 Toad Hollow Rd TOTAL TAXES DUE 03/31/2017 41.10 2,054.82 2,095.92 \$2,054.82

Stumpf Bradley Stumpf Jean 7671 Toad Hollow Rd Little Valley, NY 14755



\* For Fiscal Year 01/01/2017 to 12/31/2017

\* Warrant Date 01/01/2017

Bill No. Sequence No.

000837 761

Page No.

1 of 1

### MAKE CHECKS PAYABLE TO:

Betty Jane Horning, Collector Town of Mansfield 7691 Toad Hollow Rd Little Valley, NY 14755 716-938-9360 716-257-9288

#### TO PAY IN PERSON

Monday 9:30AM-3:30PM Thursday 5PM-8PM Saturday 9AM-1PM At Mansfield Town Hall 7691 Toad Hollow Rd

SWIS S/B/L ADDRESS & LEGAL DESCRIPTION & CK DIGIT

45.001-2-8 046000 Address: 7451 Wilson Rd Town of: Mansfield Catt-LV Central School:

NYS Tax & Finance School District Code:

70,000

100.00

70,000

240 - Rural res Roll Sect. 1

23.92

Parcel Acreage: Account No. 0338

**Bank Code** 

CNTY 21,300,484 **Estimated State Aid:** 

TOWN 143,891

PROPERTY TAXPAYER'S BILL OF RIGHTS

Stypa James F

11120 Westwood Rd Alden, NY 14004

The Total Assessed Value of this property is:

The Uniform Percentage of Value used to establish assessments in your municipality was:

The assessor estimates the Full Market Value of this property as of July 1, 2015 was:

If you feel your assessment is too high, you have the right to seek a reduction in the future. For further information, please talk to your assessor or go to www.cattco.org/real\_property. Please note that the period for filing complaints on the above assessment has passed.

Value Tax Purpose Full Value Estimate Value Exemption Exemption Tax Purpose Full Value Estimate

PROPERTY TAXE	<u>S</u>		% Change From	Taxable Assessed Value or Units	Rates per \$1000	
Taxing Purpose		Total Tax Levy	Prior Year		or per Unit	Tax Amount
County Tax - 2017		54,596,538	2.2	70,000.00	12.855235	899.87
Town Tax - 2017		609,801	10.4	70,000.00	5.099040	356.93
Fire	TOTAL	55,000	1.0	70,000.00	1.249200	87.44
If 65 or over, and this is your primary residence, you may be						
eligible for a Sr. Citizen exemption. You must apply by 3/1.						
For more information, call your assessor at 716/307-3959						

Property description(s): 54 04 07

Penaity/Interest	<u>Amount</u>	<u> 1 otai Due</u>
0.00	1,344.24	1,344.24
13.44	1,344.24	1,357.68
26.88	1,344.24	1,371.12
	<b>0.00</b> 13.44	0.00         1,344.24           13.44         1,344.24

TOTAL TAXES DUE

\$1,344.24

Apply For Third Party Notification By: 11/01/2017

### CHECK BOX [ ] AND RETURN ENTIRE BILL FOR RECEIPT

Bill No. 000837 2017 TOWN & COUNTY TAXES 046000 RECEIVER'S STUB 45.001-2-8 Mansfield Town of: Pay By: 01/31/2017 **Bank Code** 0.00 1.344.24 1,344.24 School: Catt-LV Central 02/28/2017 13.44 1,344.24 1,357.68 Property Address: 7451 Wilson Rd TOTAL TAXES DUE 1,344.24 1,371.12 03/31/2017 26.88 \$1,344.24

Stypa James F 11120 Westwood Rd Alden, NY 14004



\* For Fiscal Year 01/01/2017 to 12/31/2017

\* Warrant Date 01/01/2017

Bill No. Sequence No.

000838 762

Page No.

1 of 1

### MAKE CHECKS PAYABLE TO:

Betty Jane Horning, Collector Town of Mansfield 7691 Toad Hollow Rd Little Valley, NY 14755 716-938-9360 716-257-9288

### TO PAY IN PERSON

Monday 9:30AM-3:30PM Thursday 5PM-8PM Saturday 9AM-1PM At Mansfield Town Hall 7691 Toad Hollow Rd

Suter Roger B Soemann George W Jay L Soemann 963 Sweenev St

PROPERTY TAXPAYER'S BILL OF RIGHTS

For more information, call your assessor at 716/307-3959

North Tonawanda, NY 14120

### SWIS S/B/L ADDRESS & LEGAL DESCRIPTION & CK DIGIT

45.004-1-15 046000 Address: 7778 Watson Rd Town of: Mansfield Ellicottville Cent School:

NYS Tax & Finance School District Code:

260 - Seasonal res Roll Sect. 1 Parcel Acreage: 52.17

Account No. 0271

**Bank Code** 

CNTY 21,300,484 **Estimated State Aid:** 45,000

TOWN 143,891

The Total Assessed Value of this property is: The Uniform Percentage of Value used to establish assessments in your municipality was:

100.00 The assessor estimates the Full Market Value of this property as of July 1, 2015 was: 45,000

If you feel your assessment is too high, you have the right to seek a reduction in the future. For further information, please talk to your assessor or go to www.cattco.org/real\_property. Please note that the period for filing complaints on the above assessment has passed.

Value Tax Purpose Full Value Estimate Value Exemption Exemption Tax Purpose Full Value Estimate

PROPERTY TAX Taxing Purpose		Total Tax Levy	% Change From <u>Prior Year</u>	Taxable Assessed Value or Units	Rates per \$1000 or per Unit	Tax Amount
County Tax - 201	7	54,596,538	2.2	45,000.00	12.855235	578.49
Town Tax - 2017		609,801	10.4	45,000.00	5.099040	229.46
Fire	TOTAL	55,000	1.0	45,000.00	1.249200	56.21
If 65 or over, and this is your primary residence, you may be						
eligible for a Sr. C	itizen exemption	You must apply by 3/1				

Property description(s): 28 04 07

Penalty/Interest	<u>Amount</u>	Total Due
0.00	864.16	864.16
8.64	864.16	872.80
17.28	864.16	881.44
	<b>0.00</b> 8.64	0.00     864.16       8.64     864.16

TOTAL TAXES DUE

\$864.16

Apply For Third Party Notification By: 11/01/2017

### CHECK BOX [ ] AND RETURN ENTIRE BILL FOR RECEIPT

Bill No. 000838 2017 TOWN & COUNTY TAXES 046000 RECEIVER'S STUB 45.004-1-15 Mansfield Town of: Pay By: 01/31/2017 **Bank Code** 0.00 864.16 864.16 School: Ellicottville Cent 02/28/2017 8.64 864.16 872.80 Property Address: 7778 Watson Rd TOTAL TAXES DUE 03/31/2017 17.28 864.16 881.44 \$864.16

Suter Roger B Soemann George W Jay L Soemann 963 Sweeney St North Tonawanda, NY 14120



\* For Fiscal Year 01/01/2017 to 12/31/2017

\* Warrant Date 01/01/2017

Bill No. Sequence No.

000839 763

nence No. 763 Page No. 1 of 1

### **MAKE CHECKS PAYABLE TO:**

Betty Jane Horning, Collector Town of Mansfield 7691 Toad Hollow Rd Little Valley, NY 14755 716-938-9360 716-257-9288

#### TO PAY IN PERSON

Monday 9:30AM-3:30PM Thursday 5PM-8PM Saturday 9AM-1PM At Mansfield Town Hall 7691 Toad Hollow Rd

## SWIS S/B/L ADDRESS & LEGAL DESCRIPTION & CK DIGIT

046000 46.003-1-43.3Address: 7379 Watson RdTown of: MansfieldSchool: Ellicottville Cent

NYS Tax & Finance School District Code:

270,000

100.00

270,000

210 - 1 Family Res Roll Sect. 1 Parcel Acreage: 4.90

Account No. 0950

Bank Code

**Estimated State Aid:** 

CNTY 21,300,484

TOWN 143,891

PROPERTY TAXPAYER'S BILL OF RIGHTS

Swalcy Joseph III

Ellicottville, NY 14731

Swalcy Amy B PO Box 1764

The Total Assessed Value of this property is:

The Uniform Percentage of Value used to establish assessments in your municipality was:

The assessor estimates the **Full Market Value** of this property **as of July 1, 2015 was:** 

If you feel your assessment is too high, you have the right to seek a reduction in the future. For further information, please talk to your assessor or go to www.cattco.org/real\_property. Please note that the period for filing complaints on the above assessment has passed.

Exemption Value Tax Purpose Full Value Estimate Exemption Value Tax Purpose Full Value Estimate

PROPERTY TAXES <u>Taxing Purpose</u>	Total Tax Levy	% Change From <u>Prior Year</u>	<b>Taxable Assessed Value or Units</b>	Rates per \$1000 or per Unit	Tax Amount		
County Tax - 2017	54,596,538	2.2	270,000.00	12.855235	3,470.91		
Town Tax - 2017	609,801	10.4	270,000.00	5.099040	1,376.74		
School Relevy					2,225.72		
Evil Fire Protection TOTAL	24,291	0.0	270,000.00	.525293	141.83		
If 65 or over, and this is your primary residence, you may be							
eligible for a Sr. Citizen exemption. You must apply by 3/1.							

Property description(s): 11 04 07 Ff 320.00

For more information, call your assessor at 716/307-3959

PENALTY SCHEDULE	Penalty/Interest	<b>Amount</b>	Total Due
Due By: 01/31/2017	0.00	7,215.20	7,215.20
02/28/2017	72.15	7,215.20	7,287.35
03/31/2017	144.30	7,215.20	7,359.50

TOTAL TAXES DUE

\$7,215.20

Apply For Third Party Notification By: 11/01/2017

Taxes paid by \_\_\_\_\_CA CH

### CHECK BOX [ ] AND RETURN ENTIRE BILL FOR RECEIPT

Bill No. 000839 2017 TOWN & COUNTY TAXES 046000 46.003-1-43.3 RECEIVER'S STUB Mansfield Town of: Pay By: 01/31/2017 **Bank Code** 0.00 7,215,20 7.215.20 School: Ellicottville Cent 02/28/2017 72.15 7,215.20 7,287.35 Property Address: 7379 Watson Rd TOTAL TAXES DUE 03/31/2017 144.30 7,215.20 7,359.50 \$7,215.20

Swalcy Joseph III Swalcy Amy B PO Box 1764 Ellicottville, NY 14731



\* For Fiscal Year 01/01/2017 to 12/31/2017

\* Warrant Date 01/01/2017

Bill No. Sequence No.

000840 764

Page No.

1 of 1

### MAKE CHECKS PAYABLE TO:

Betty Jane Horning, Collector Town of Mansfield 7691 Toad Hollow Rd Little Valley, NY 14755 716-938-9360 716-257-9288

#### TO PAY IN PERSON

Monday 9:30AM-3:30PM Thursday 5PM-8PM Saturday 9AM-1PM At Mansfield Town Hall 7691 Toad Hollow Rd

### SWIS S/B/L ADDRESS & LEGAL DESCRIPTION & CK DIGIT

54.002-1-11.20 046000 Address: **Dublin** Ter Town of: Mansfield Catt-LV Central School:

NYS Tax & Finance School District Code:

14.300

100.00

314 - Rural vac<10 Roll Sect. 1

Parcel Acreage: 2.34

Account No. 0860

**Bank Code** 

**Estimated State Aid:** 

CNTY 21,300,484

TOWN 143,891

# PROPERTY TAXPAYER'S BILL OF RIGHTS

The Total Assessed Value of this property is:

Swavy Colle 235 N Third St

The Uniform Percentage of Value used to establish assessments in your municipality was:

Swavy Alexander J

Lewiston, NY 14092

The assessor estimates the Full Market Value of this property as of July 1, 2015 was:

14.300 If you feel your assessment is too high, you have the right to seek a reduction in the future. For further information, please talk to your assessor or go to www.cattco.org/real\_property. Please note that the period for filing complaints

on the above assessment has passed.

Value Tax Purpose Full Value Estimate Value Exemption Exemption Tax Purpose Full Value Estimate

PROPERTY TAXES		% Change From	Taxable Assessed Value or Units	Rates per \$1000	
Taxing Purpose	Total Tax Levy	Prior Year		or per Unit	Tax Amount
County Tax - 2017	54,596,538	2.2	14,300.00	12.855235	183.83
Town Tax - 2017	609,801	10.4	14,300.00	5.099040	72.92
L.v. Fire Protection TOTAL	21,500	0.0	14,300.00	.696210	9.96
If 65 or over, and this is your prin	nary residence, you may be				
eligible for a Sr. Citizen exemption. You must apply by 3/1.					
For more information, call your as	ssessor at 716/307-3959				

Property description(s): 34 04 07

renaity/interest	Amount	1 otal Due
0.00	266.71	266.71
2.67	266.71	269.38
5.33	266.71	272.04
	<b>0.00</b> 2.67	0.00         266.71           2.67         266.71

TOTAL TAXES DUE

\$266.71

Apply For Third Party Notification By: 11/01/2017

### CHECK BOX [ ] AND RETURN ENTIRE BILL FOR RECEIPT

Bill No. 000840 2017 TOWN & COUNTY TAXES 046000 54.002-1-11.20 RECEIVER'S STUB Mansfield Town of: Pay By: 01/31/2017 **Bank Code** 0.00 266.71 266.71 School: Catt-LV Central 02/28/2017 2.67 266.71 269.38 Property Address: Dublin Ter TOTAL TAXES DUE 03/31/2017 272.04 5.33 266.71 \$266.71

Swavy Alexander J Swavy Colle 235 N Third St Lewiston, NY 14092



\* For Fiscal Year 01/01/2017 to 12/31/2017

\* Warrant Date 01/01/2017

Bill No. Sequence No.

000842 765

Page No.

765 1 of 1

### MAKE CHECKS PAYABLE TO:

Betty Jane Horning, Collector Town of Mansfield 7691 Toad Hollow Rd Little Valley, NY 14755 716-938-9360 716-257-9288

Ag Dist

#### TO PAY IN PERSON

Monday 9:30AM-3:30PM Thursday 5PM-8PM Saturday 9AM-1PM At Mansfield Town Hall 7691 Toad Hollow Rd

Taapken Reinier Taapken Annet PO Box 416

Salamanca, NY 14779

### SWIS S/B/L ADDRESS & LEGAL DESCRIPTION & CK DIGIT

04600045.003-1-16.5Address:Sodum RdTown of:MansfieldSchool:Catt-LV Central

NYS Tax & Finance School District Code:

26,700

100.00

26,700

323 - Vacant rural Roll Sect. 1

20.30

Parcel Acreage:

Account No. 1105

**Estimated State Aid:** 

Bank Code

CNTY 21,300,484

TOWN 143,891

### PROPERTY TAXPAYER'S BILL OF RIGHTS

The Total Assessed Value of this property is:

The **Uniform Percentage of Value** used to establish assessments in your municipality was: The assessor estimates the **Full Market Value** of this property **as of July 1, 2015 was:** 

11,307 CO/TOWN/SCH

If you feel your assessment is too high, you have the right to seek a reduction in the future. For further information, please talk to your assessor or go to www.cattco.org/real\_property. Please note that the period for filing complaints on the charge agreement has pessed

11,307

on the above assessment has passed.

Exemption Value Tax Purpose Full Value Estimate Exemption Value Tax Purpose Full Value Estimate

PROPERTY TAXES  Taxing Purpose	Total Tax Levy	% Change From <u>Prior Year</u>	Taxable Assessed Value or Units	Rates per \$1000 or per Unit	Tax Amount
County Tax - 2017	54,596,538	2.2	15,393.00	12.855235	197.88
Town Tax - 2017	609,801	10.4	15,393.00	5.099040	78.49
L.v. Fire Protection TOT	TAL 21,500	0.0	26,700.00	.696210	18.59
If 65 or over, and this is you	ir primary residence, you may be				
eligible for a Sr. Citizen exe	emption. You must apply by 3/1.				

MAY BE SUBJECT TO PAYMENT UNDER AG DIST LAW UNTIL 2020

For more information, call your assessor at 716/307-3959

Property description(s): 51 04 07

Penaity/Interest	<u>Amount</u>	<u> 1 otai Due</u>
0.00	294.96	294.96
2.95	294.96	297.91
5.90	294.96	300.86
	<b>0.00</b> 2.95	0.00         294.96           2.95         294.96

TOTAL TAXES DUE

\$294.96

Apply For Third Party Notification By: 11/01/2017

Taxes paid by \_\_\_\_\_CA CH

### CHECK BOX [ ] AND RETURN ENTIRE BILL FOR RECEIPT

Bill No. 000842 2017 TOWN & COUNTY TAXES 046000 45.003-1-16.5 RECEIVER'S STUB Mansfield Town of: Pay By: 01/31/2017 **Bank Code** 0.00 294.96 294.96 School: Catt-LV Central 02/28/2017 2.95 294.96 297.91 Property Address: Sodum Rd TOTAL TAXES DUE 03/31/2017 5.90 294.96 300.86 \$294.96

Taapken Reinier Taapken Annet PO Box 416 Salamanca, NY 14779



\* For Fiscal Year 01/01/2017 to 12/31/2017

\* Warrant Date 01/01/2017

Bill No. Sequence No.

000843 766

Page No. 1 of 1

### MAKE CHECKS PAYABLE TO:

Betty Jane Horning, Collector Town of Mansfield 7691 Toad Hollow Rd Little Valley, NY 14755 716-938-9360 716-257-9288

#### TO PAY IN PERSON

Monday 9:30AM-3:30PM Thursday 5PM-8PM Saturday 9AM-1PM At Mansfield Town Hall 7691 Toad Hollow Rd

### SWIS S/B/L ADDRESS & LEGAL DESCRIPTION & CK DIGIT

45.004-1-25.3 046000 Address: 6970 Kidney Rd Town of: Mansfield Catt-LV Central School:

NYS Tax & Finance School District Code:

210 - 1 Family Res Roll Sect. 1

Parcel Acreage: 66.40

Account No.

**Bank Code** 

CNTY 21,300,484 **Estimated State Aid:** 

890,000

TOWN 143,891

PROPERTY TAXPAYER'S BILL OF RIGHTS

Taapken Reinier

Salamanca, NY 14779

Taapken Annet PO Box 416

The Total Assessed Value of this property is:

The Uniform Percentage of Value used to establish assessments in your municipality was: 100.00 The assessor estimates the Full Market Value of this property as of July 1, 2015 was: 890,000

If you feel your assessment is too high, you have the right to seek a reduction in the future. For further information, please talk to your assessor or go to www.cattco.org/real\_property. Please note that the period for filing complaints

on the above assessment has passed.

For more information, call your assessor at 716/307-3959

Value Tax Purpose Full Value Estimate Exemption Exemption Value Tax Purpose Full Value Estimate 10,941 CO/TOWN/SCH Ag Bldg 250,000 CO/TOWN/SCH 250,000 Ag Dist 10,941

PROPERTY TAXES		% Change From	Taxable Assessed Value or Units	Rates per \$1000	
Taxing Purpose	<b>Total Tax Levy</b>	Prior Year		or per Unit	Tax Amount
County Tax - 2017	54,596,538	2.2	629,059.00	12.855235	8,086.70
Town Tax - 2017	609,801	10.4	629,059.00	5.099040	3,207.60
If 65 or over, and this is your pr	rimary residence, you may be				
eligible for a Sr. Citizen exemp	tion. You must apply by 3/1.				

MAY BE SUBJECT TO PAYMENT UNDER AG DIST LAW UNTIL 2020

Property description(s): 44,52 04 07

PENALTY SCHEDULE	Penaity/Interest	<u>Amount</u>	<u> 1 otai Due</u>
Due By: 01/31/2017	0.00	11,294.30	11,294.30
02/28/2017	112.94	11,294.30	11,407.24
03/31/2017	225.89	11,294.30	11,520.19

TOTAL TAXES DUE

\$11,294.30

Apply For Third Party Notification By: 11/01/2017

### CHECK BOX [ ] AND RETURN ENTIRE BILL FOR RECEIPT

Bill No. 000843 2017 TOWN & COUNTY TAXES 046000 45.004-1-25.3 RECEIVER'S STUB Mansfield Town of: Pay By: 01/31/2017 **Bank Code** 0.00 11,294,30 11,294,30 School: Catt-LV Central 02/28/2017 112.94 11,294.30 11,407.24 Property Address: TOTAL TAXES DUE 6970 Kidney Rd 03/31/2017 225.89 11,294.30 11,520.19 \$11,294.30

Taapken Reinier Taapken Annet PO Box 416 Salamanca, NY 14779



\* For Fiscal Year 01/01/2017 to 12/31/2017

\* Warrant Date 01/01/2017

Bill No. Sequence No.

000844

Page No.

767 1 of 1

### MAKE CHECKS PAYABLE TO:

Betty Jane Horning, Collector Town of Mansfield 7691 Toad Hollow Rd Little Valley, NY 14755 716-938-9360 716-257-9288

#### TO PAY IN PERSON

Monday 9:30AM-3:30PM Thursday 5PM-8PM Saturday 9AM-1PM At Mansfield Town Hall 7691 Toad Hollow Rd

## SWIS S/B/L ADDRESS & LEGAL DESCRIPTION & CK DIGIT

45.004-1-25.11 046000 Address: Kidney Rd Town of: Mansfield Catt-LV Central School:

NYS Tax & Finance School District Code:

314 - Rural vac<10 Roll Sect. 1 Parcel Acreage: 4.50

Account No.

**Bank Code** 

CNTY 21,300,484 **Estimated State Aid:** 

TOWN 143,891

PROPERTY TAXPAYER'S BILL OF RIGHTS

Taapken Reinier

Salamanca, NY 14779

Taapken Annet PO Box 416

The Total Assessed Value of this property is:

15,300 The Uniform Percentage of Value used to establish assessments in your municipality was: 100.00 The assessor estimates the Full Market Value of this property as of July 1, 2015 was: 15,300

If you feel your assessment is too high, you have the right to seek a reduction in the future. For further information, please talk to your assessor or go to www.cattco.org/real\_property. Please note that the period for filing complaints

on the above assessment has passed.

For more information, call your assessor at 716/307-3959

Value Tax Purpose Full Value Estimate Value Exemption Exemption Tax Purpose Full Value Estimate

PROPERTY TAXE Taxing Purpose	<u>S</u>	<u>Total Tax Levy</u>	% Change From <u>Prior Year</u>	Taxable Assessed Value or Units	Rates per \$1000 or per Unit	Tax Amount
County Tax - 2017		54,596,538	2.2	15,300.00	12.855235	196.69
Town Tax - 2017		609,801	10.4	15,300.00	5.099040	78.02
Fire	TOTAL	55,000	1.0	15,300.00	1.249200	19.11
If 65 or over, and this	s is your prima	ry residence, you may be				
eligible for a Sr. Citiz	zen exemption.	You must apply by 3/1.				

Property description(s): 43 04 07

Penalty/Interest	<u>Amount</u>	Total Due
0.00	293.82	293.82
2.94	293.82	296.76
5.88	293.82	299.70
	<b>0.00</b> 2.94	0.00         293.82           2.94         293.82

TOTAL TAXES DUE

\$293.82

Apply For Third Party Notification By: 11/01/2017

### CHECK BOX [ ] AND RETURN ENTIRE BILL FOR RECEIPT

Bill No. 000844 2017 TOWN & COUNTY TAXES 046000 45.004-1-25.11 RECEIVER'S STUB Mansfield Town of: Pay By: 01/31/2017 **Bank Code** 0.00 293.82 293.82 School: Catt-LV Central 02/28/2017 2.94 293.82 296.76 Property Address: TOTAL TAXES DUE Kidney Rd 03/31/2017 5.88 293.82 299.70 \$293.82

Taapken Reinier Taapken Annet PO Box 416 Salamanca, NY 14779



\* For Fiscal Year 01/01/2017 to 12/31/2017

\* Warrant Date 01/01/2017

Bill No. Sequence No.

000845 768

Page No. 768

### MAKE CHECKS PAYABLE TO:

Betty Jane Horning, Collector Town of Mansfield 7691 Toad Hollow Rd Little Valley, NY 14755 716-938-9360 716-257-9288

### **TO PAY IN PERSON**

Monday 9:30AM-3:30PM Thursday 5PM-8PM Saturday 9AM-1PM At Mansfield Town Hall 7691 Toad Hollow Rd

## SWIS S/B/L ADDRESS & LEGAL DESCRIPTION & CK DIGIT

**046000 55.001-1-16.10 Address:** Dublin Meadows Rd

**Town of:** Mansfield Ellicottville Cent

**NYS Tax & Finance School District Code:** 

171.500

100.00

171,500

210 - 1 Family Res Roll Sect. 1
Parcel Acreage: 1.50

Parcel Acreage: Account No. 0679

Bank Code

**Estimated State Aid:** 

CNTY 21,300,484

TOWN 143,891

PROPERTY TAXPAYER'S BILL OF RIGHTS

Taber Charles J

Shank Howard 49 Haines St

Lockport, NY 14094

The Total Assessed Value of this property is:

The **Uniform Percentage of Value** used to establish assessments in your municipality was:

The assessor estimates the **Full Market Value** of this property **as of July 1, 2015 was:** 

If you feel your assessment is too high, you have the right to seek a reduction in the future. For further information, please talk to your assessor or go to www.cattco.org/real\_property. Please note that the period for filing complaints

on the above assessment has passed.

For more information, call your assessor at 716/307-3959

<u>Exemption</u> <u>Value Tax Purpose</u> <u>Full Value Estimate</u> <u>Exemption</u> <u>Value Tax Purpose</u> <u>Full Value Estimate</u>

PROPERTY TAXES <u>Taxing Purpose</u>	Total Tax Levy	% Change From <u>Prior Year</u>	<b>Taxable Assessed Value or Units</b>	Rates per \$1000 or per Unit	Tax Amount
County Tax - 2017	54,596,538	2.2	171,500.00	12.855235	2,204.67
Town Tax - 2017	609,801	10.4	171,500.00	5.099040	874.49
School Relevy					1,583.59
L.v. Fire Protection TOTAL	21,500	0.0	171,500.00	.696210	119.40
If 65 or over, and this is your primar	ry residence, you may be				
eligible for a Sr. Citizen exemption.	You must apply by 3/1.				

Property description(s): 17 04 07

PENALI	Y SCHEDULE	Penaity/Interest	<u>Amount</u>	Total Due
Due By:	01/31/2017	0.00	4,782.15	4,782.15
	02/28/2017	47.82	4,782.15	4,829.97
	03/31/2017	95.64	4,782.15	4,877.79

TOTAL TAXES DUE

\$4,782.15

Apply For Third Party Notification By: 11/01/2017

Taxes paid by \_\_\_\_\_CA CF

### CHECK BOX [ ] AND RETURN ENTIRE BILL FOR RECEIPT

Bill No. 000845 2017 TOWN & COUNTY TAXES 046000 55.001-1-16.10 RECEIVER'S STUB Mansfield Town of: Pay By: 01/31/2017 **Bank Code** 0.00 4.782.15 4.782.15 School: Ellicottville Cent 02/28/2017 47.82 4,782.15 4,829.97 Property Address: TOTAL TAXES DUE Dublin Meadows Rd 03/31/2017 95.64 4,782.15 4,877.79 \$4,782.15

Taber Charles J Shank Howard 49 Haines St Lockport, NY 14094



\* For Fiscal Year 01/01/2017 to 12/31/2017

\* Warrant Date 01/01/2017

Bill No. Sequence No. Page No.

000846 769

1 of 1

MAKE CHECKS PAYABLE TO:

Betty Jane Horning, Collector Town of Mansfield 7691 Toad Hollow Rd Little Valley, NY 14755 716-938-9360 716-257-9288

#### TO PAY IN PERSON

Monday 9:30AM-3:30PM Thursday 5PM-8PM Saturday 9AM-1PM At Mansfield Town Hall 7691 Toad Hollow Rd

SWIS S/B/L ADDRESS & LEGAL DESCRIPTION & CK DIGIT

55.001-2-32.4 046000 Address: 7015 Corduroy Run

Town of: Mansfield Ellicottville Cent School:

NYS Tax & Finance School District Code:

210 - 1 Family Res Roll Sect. 1

0.44

Parcel Acreage: Account No.

**Bank Code** 

**Estimated State Aid:** 

885,300

100.00

CNTY 21,300,484

TOWN 143,891

PROPERTY TAXPAYER'S BILL OF RIGHTS

Tartaglia Joseph A

Tartaglia Christine A

Hamilton, Ont, Canada

The Total Assessed Value of this property is:

7 Elodia Ct

L9C 7R1

The Uniform Percentage of Value used to establish assessments in your municipality was: The assessor estimates the Full Market Value of this property as of July 1, 2015 was:

885,300 If you feel your assessment is too high, you have the right to seek a reduction in the future. For further information, please talk to your assessor or go to www.cattco.org/real\_property. Please note that the period for filing complaints

on the above assessment has passed.

For more information, call your assessor at 716/307-3959

Value Tax Purpose Full Value Estimate Value Exemption Exemption Tax Purpose Full Value Estimate

PROPERTY TAXES		% Change From	Taxable Assessed Value or Units	Rates per \$1000	
Taxing Purpose	Total Tax Levy	Prior Year		or per Unit	Tax Amount
County Tax - 2017	54,596,538	2.2	885,300.00	12.855235	11,380.74
Town Tax - 2017	609,801	10.4	885,300.00	5.099040	4,514.18
Evil Fire Protection TOTAL	24,291	0.0	885,300.00	.525293	465.04
If 65 or over, and this is your pr	imary residence, you may be				
eligible for a Sr. Citizen exemption. You must apply by 3/1.					

PENALTY SCHEDULE		Penalty/Interest	<b>Amount</b>	<b>Total Due</b>
Due By:	01/31/2017	0.00	16,359.96	16,359.96
	02/28/2017	163.60	16,359.96	16,523.56
	03/31/2017	327.20	16,359.96	16,687.16

TOTAL TAXES DUE

\$16,359.96

Apply For Third Party Notification By: 11/01/2017

### CHECK BOX [ ] AND RETURN ENTIRE BILL FOR RECEIPT

Mansfield Town of: School: Ellicottville Cent Property Address: 7015 Corduroy Run

2017 TOWN & COUNTY TAXES RECEIVER'S STUB Pay By: 01/31/2017 0.00

16,359.96 02/28/2017 163.60 16,359.96 03/31/2017 327.20 16,359.96

16,359.96 16,523.56 16,687.16

Bill No. 000846 046000 55.001-2-32.4

**Bank Code** 

TOTAL TAXES DUE

\$16,359.96

Tartaglia Joseph A Tartaglia Christine A 7 Elodia Ct Hamilton, Ont, Canada L9C 7R1



\* For Fiscal Year 01/01/2017 to 12/31/2017

Bill No. Sequence No.

000848 770

Page No.

1 of 1

MAKE CHECKS PAYABLE TO:

\* Warrant Date 01/01/2017

Betty Jane Horning, Collector Town of Mansfield 7691 Toad Hollow Rd Little Valley, NY 14755 716-938-9360 716-257-9288

TO PAY IN PERSON

Monday 9:30AM-3:30PM Thursday 5PM-8PM Saturday 9AM-1PM At Mansfield Town Hall 7691 Toad Hollow Rd

Teeter Kevin Teeter Kristin 404 N Transit St

Lockport, NY 14097

### SWIS S/B/L ADDRESS & LEGAL DESCRIPTION & CK DIGIT

45.018-1-10 046000

Address: 6755 Toad Hollow Rd

Town of: Mansfield Catt-LV Central School:

NYS Tax & Finance School District Code:

314 - Rural vac<10 Roll Sect. 1

2.49

Parcel Acreage:

Account No.

**Bank Code** 

CNTY 21,300,484 **Estimated State Aid:** 12,000

100.00

12,000

TOWN 143,891

PROPERTY TAXPAYER'S BILL OF RIGHTS

The Total Assessed Value of this property is:

The Uniform Percentage of Value used to establish assessments in your municipality was:

The assessor estimates the Full Market Value of this property as of July 1, 2015 was:

If you feel your assessment is too high, you have the right to seek a reduction in the future. For further information, please talk to your assessor or go to www.cattco.org/real\_property. Please note that the period for filing complaints on the above assessment has passed.

Value Tax Purpose Full Value Estimate Value Exemption Exemption Tax Purpose Full Value Estimate

PROPERTY TAXES		% Change From	Taxable Assessed Value or Units	Rates per \$1000			
Taxing Purpose	Total Tax Levy	Prior Year		or per Unit	Tax Amount		
County Tax - 2017	54,596,538	2.2	12,000.00	12.855235	154.26		
Town Tax - 2017	609,801	10.4	12,000.00	5.099040	61.19		
L.v. Fire Protection TOTAL	21,500	0.0	12,000.00	.696210	8.35		
If 65 or over, and this is your primary residence, you may be							
eligible for a Sr. Citizen exemption. You must apply by 3/1.							

Property description(s): 60 04 07 Indian Village Sub Div

For more information, call your assessor at 716/307-3959

_
.80
.04
.28
)

TOTAL TAXES DUE

\$223.80

Apply For Third Party Notification By: 11/01/2017

### CHECK BOX [ ] AND RETURN ENTIRE BILL FOR RECEIPT

Bill No. 000848 2017 TOWN & COUNTY TAXES 046000 RECEIVER'S STUB 45.018-1-10 Mansfield Town of: Pay By: 01/31/2017 **Bank Code** 0.00 223.80 223.80 School: Catt-LV Central 02/28/2017 2.24 223.80 226.04 Property Address: 6755 Toad Hollow Rd TOTAL TAXES DUE 03/31/2017 4.48 223.80 228.28 \$223.80

Teeter Kevin Teeter Kristin 404 N Transit St Lockport, NY 14097



\* For Fiscal Year 01/01/2017 to 12/31/2017

\* Warrant Date 01/01/2017

Bill No. Sequence No.

000849

Page No.

771 1 of 1

### MAKE CHECKS PAYABLE TO:

Betty Jane Horning, Collector Town of Mansfield 7691 Toad Hollow Rd Little Valley, NY 14755 716-938-9360 716-257-9288

#### TO PAY IN PERSON

Monday 9:30AM-3:30PM Thursday 5PM-8PM Saturday 9AM-1PM At Mansfield Town Hall 7691 Toad Hollow Rd

Teeter Kevin Teeter Kristin 404 N Transit St Lockport, NY 14094

### SWIS S/B/L ADDRESS & LEGAL DESCRIPTION & CK DIGIT

45.018-1-11.2 046000

Address: 6749 Toad Hollow Rd

Town of: Mansfield Catt-LV Central School:

NYS Tax & Finance School District Code:

270 - Mfg housing Roll Sect. 1

2.90

Parcel Acreage: Account No.

**Bank Code** 

CNTY 21,300,484 **Estimated State Aid:** 18,000

TOWN 143,891

PROPERTY TAXPAYER'S BILL OF RIGHTS

The Total Assessed Value of this property is:

The Uniform Percentage of Value used to establish assessments in your municipality was: 100.00 The assessor estimates the Full Market Value of this property as of July 1, 2015 was: 18,000

If you feel your assessment is too high, you have the right to seek a reduction in the future. For further information, please talk to your assessor or go to www.cattco.org/real\_property. Please note that the period for filing complaints on the above assessment has passed.

Value Tax Purpose Full Value Estimate Value Exemption Exemption Tax Purpose Full Value Estimate

PROPERTY TAXES		% Change From	Taxable Assessed Value or Units	Rates per \$1000			
Taxing Purpose	Total Tax Levy	Prior Year		or per Unit	Tax Amount		
County Tax - 2017	54,596,538	2.2	18,000.00	12.855235	231.39		
Town Tax - 2017	609,801	10.4	18,000.00	5.099040	91.78		
L.v. Fire Protection TOTAL	21,500	0.0	18,000.00	.696210	12.53		
If 65 or over, and this is your primary residence, you may be							
eligible for a Sr. Citizen exemption. You must apply by 3/1.							

Property description(s): 60 04 07 Indian Village Sub Div

For more information, call your assessor at 716/307-3959

Penaity/Interest	Amount	<u> 1 otai Due</u>
0.00	335.70	335.70
3.36	335.70	339.06
6.71	335.70	342.41
	3.36	0.00         335.70           3.36         335.70

TOTAL TAXES DUE

\$335.70

Apply For Third Party Notification By: 11/01/2017

### CHECK BOX [ ] AND RETURN ENTIRE BILL FOR RECEIPT

Bill No. 000849 2017 TOWN & COUNTY TAXES 046000 45.018-1-11.2 RECEIVER'S STUB Mansfield Town of: Pay By: 01/31/2017 **Bank Code** 0.00 335.70 335.70 School: Catt-LV Central 02/28/2017 3.36 335.70 339.06 Property Address: 6749 Toad Hollow Rd TOTAL TAXES DUE 03/31/2017 6.71 342.41 335.70 \$335.70

Teeter Kevin Teeter Kristin 404 N Transit St Lockport, NY 14094



\* For Fiscal Year 01/01/2017 to 12/31/2017

\* Warrant Date 01/01/2017

Bill No. Sequence No.

000850 772

Page No. 1 of 1

### MAKE CHECKS PAYABLE TO:

Betty Jane Horning, Collector Town of Mansfield 7691 Toad Hollow Rd Little Valley, NY 14755 716-938-9360 716-257-9288

#### TO PAY IN PERSON

Monday 9:30AM-3:30PM Thursday 5PM-8PM Saturday 9AM-1PM At Mansfield Town Hall 7691 Toad Hollow Rd

### SWIS S/B/L ADDRESS & LEGAL DESCRIPTION & CK DIGIT

36.004-1-33.3 046000 Address: Burroughs Rd Town of: Mansfield Catt-LV Central School:

NYS Tax & Finance School District Code:

163,000

100.00

163,000

311 - Res vac land Roll Sect. 1

Parcel Acreage: 264.95

Account No. 1175

**Estimated State Aid:** 

**Bank Code** 

CNTY 21,300,484

TOWN 143,891

### PROPERTY TAXPAYER'S BILL OF RIGHTS

Telaak David

Telaak Joyce 7553 Poverty Hill Rd

Ellicottville, NY 14731

The Total Assessed Value of this property is:

The Uniform Percentage of Value used to establish assessments in your municipality was:

The assessor estimates the Full Market Value of this property as of July 1, 2015 was:

If you feel your assessment is too high, you have the right to seek a reduction in the future. For further information, please talk to your assessor or go to www.cattco.org/real\_property. Please note that the period for filing complaints on the above assessment has passed.

<b>Exemption</b>	Value <u>Tax Purpose</u>	Full Value Estimate	<u>Exemption</u>	Value	Tax Purpose	Full Value Estimate
Ag Dist	44,707 CO/TOWN/SCH	44,707				

PROPERTY TAXES  Taxing Purpose	<u>3</u>	Total Tax Levy	% Change From <u>Prior Year</u>	Taxable Assessed Value or Units	Rates per \$1000 or per Unit	Tax Amount
County Tax - 2017		54,596,538	2.2	118,293.00	12.855235	1,520.68
Town Tax - 2017		609,801	10.4	118,293.00	5.099040	603.18
Fire	TOTAL	55,000	1.0	163,000.00	1.249200	203.62
If 65 or over, and this is your primary residence, you may be						
eligible for a Sr. Citizen exemption. You must apply by 3/1.						

MAY BE SUBJECT TO PAYMENT UNDER AG DIST LAW UNTIL 2020

For more information, call your assessor at 716/307-3959

PENALTY SCHEDULE	Penalty/Interest	Amount	<b>Total Due</b>	TOTAL TAXES DUE	¢2 227 40
Due By: 01/31/2017	0.00	2,327.48	2,327.48	IOIAL IAXES DUE	\$2,327.48
02/28/2017	23.27	2,327.48	2,350.75		
03/31/2017	46.55	2 227 48	2 374 03		

Apply For Third Party Notification By: 11/01/2017

### CHECK BOX [ ] AND RETURN ENTIRE BILL FOR RECEIPT

Bill No. 000850 2017 TOWN & COUNTY TAXES 046000 36.004-1-33.3 RECEIVER'S STUB Mansfield Town of: Pay By: 01/31/2017 **Bank Code** 0.00 2,327,48 2,327,48 School: Catt-LV Central 02/28/2017 23.27 2,327.48 2,350.75 Property Address: TOTAL TAXES DUE Burroughs Rd 03/31/2017 2,374.03 46.55 2.327.48 \$2,327.48

Telaak David Telaak Joyce 7553 Poverty Hill Rd Ellicottville, NY 14731



\* For Fiscal Year 01/01/2017 to 12/31/2017

\* Warrant Date 01/01/2017

Bill No. Sequence No.

000851

773 Page No. 1 of 1

### MAKE CHECKS PAYABLE TO:

Betty Jane Horning, Collector Town of Mansfield 7691 Toad Hollow Rd Little Valley, NY 14755 716-938-9360 716-257-9288

#### TO PAY IN PERSON

Monday 9:30AM-3:30PM Thursday 5PM-8PM Saturday 9AM-1PM At Mansfield Town Hall 7691 Toad Hollow Rd

### SWIS S/B/L ADDRESS & LEGAL DESCRIPTION & CK DIGIT

36.004-1-33.5 046000 Address: Burroughs Rd Town of: Mansfield Catt-LV Central School:

NYS Tax & Finance School District Code:

100

100

100.00

311 - Res vac land Roll Sect. 1 **Parcel Dimensions:** 80.00 X 123.00

Account No.

**Bank Code** 

CNTY 21,300,484 **Estimated State Aid:** 

TOWN 143,891

PROPERTY TAXPAYER'S BILL OF RIGHTS

Telaak David

Telaak Joyce 7553 Poverty Hill Rd

The Total Assessed Value of this property is:

The Uniform Percentage of Value used to establish assessments in your municipality was:

Ellicottville, NY 14731

The assessor estimates the Full Market Value of this property as of July 1, 2015 was:

If you feel your assessment is too high, you have the right to seek a reduction in the future. For further information, please talk to your assessor or go to www.cattco.org/real\_property. Please note that the period for filing complaints on the above assessment has passed.

Value Tax Purpose Full Value Estimate Value Exemption Exemption Tax Purpose Full Value Estimate

PROPERTY TAXI Taxing Purpose	<u>ES</u>	Total Tax Levy	% Change From Prior Year	Taxable Assessed Value or Units	Rates per \$1000 or per Unit	Tax Amount	
County Tax - 2017		54,596,538	2.2	100.00	12.855235	1.29	
Town Tax - 2017		609,801	10.4	100.00	5.099040	0.51	
Fire	TOTAL	55,000	1.0	100.00	1.249200	0.12	
If 65 or over, and this is your primary residence, you may be							
eligible for a Sr. Citizen exemption. You must apply by 3/1.							
For more informatio	For more information, call your assessor at 716/307-3959						


PENALTY SCHEDULE	Penalty/Interest	Amount	<b>Total Due</b>	TOTAL TAXES DUE	\$1.92
Due By: 01/31/2017	0.00	1.92	1.92	IUIAL IAXES DUE	\$1.92
02/28/2017	0.02	1.92	1.94		
03/31/2017	0.04	1.02	1 06		

Apply For Third Party Notification By: 11/01/2017

### CHECK BOX [ ] AND RETURN ENTIRE BILL FOR RECEIPT

Bill No. 000851 2017 TOWN & COUNTY TAXES 046000 36.004-1-33.5 RECEIVER'S STUB Mansfield Town of: 1.92 Bank Code Pay By: 01/31/2017 0.00 1.92 School: Catt-LV Central 02/28/2017 0.02 1.92 1.94 Property Address: Burroughs Rd TOTAL TAXES DUE 03/31/2017 0.04 1.92 1.96 \$1.92

Telaak David Telaak Joyce 7553 Poverty Hill Rd Ellicottville, NY 14731



\* For Fiscal Year 01/01/2017 to 12/31/2017

\* Warrant Date 01/01/2017

Bill No. Sequence No.

000852 774 1 of 1

Page No.

### MAKE CHECKS PAYABLE TO:

Betty Jane Horning, Collector Town of Mansfield 7691 Toad Hollow Rd Little Valley, NY 14755 716-938-9360 716-257-9288

#### TO PAY IN PERSON

Monday 9:30AM-3:30PM Thursday 5PM-8PM Saturday 9AM-1PM At Mansfield Town Hall 7691 Toad Hollow Rd

## SWIS S/B/L ADDRESS & LEGAL DESCRIPTION & CK DIGIT

**046000 36.004-1-7.1 Address:** 7860 Reed Hill Rd

Town of: Mansfield School: Ellicottville Cent

**NYS Tax & Finance School District Code:** 

105 - Vac farmland Roll Sect. 1

39.50

Parcel Acreage: Account No. 0054

**Estimated State Aid:** 

Bank Code

32,000

100.00

32,000

CNTY 21,300,484 TOWN 143,891

PROPERTY TAXPAYER'S BILL OF RIGHTS

Little Valley, NY 14755

The Total Assessed Value of this property is:

Telaak David M

Telaak Donald M 7301 Hinman Valley Rd

The Uniform Percentage of Value used to establish assessments in your municipality was:

The assessor estimates the Full Market Value of this property as of July 1, 2015 was:

If you feel your assessment is too high, you have the right to seek a reduction in the future. For further information, please talk to your assessor or go to www.cattco.org/real\_property. Please note that the period for filing complaints on the above assessment has passed.

 Exemption
 Value
 Tax Purpose
 Full Value Estimate
 Exemption
 Value
 Tax Purpose
 Full Value Estimate

 Ag Dist
 1,154 CO/TOWN/SCH
 1,154

PROPERTY TAXES Taxing Purpose	<u>S</u>	<u>Total Tax Levy</u>	% Change From <u>Prior Year</u>	Taxable Assessed Value or Units	Rates per \$1000 or per Unit	Tax Amount
County Tax - 2017		54,596,538	2.2	30,846.00	12.855235	396.53
Town Tax - 2017		609,801	10.4	30,846.00	5.099040	157.28
Fire	TOTAL	55,000	1.0	32,000.00	1.249200	39.97
If 65 or over, and this is your primary residence, you may be						

If 65 or over, and this is your primary residence, you may be eligible for a Sr. Citizen exemption. You must apply by 3/1. For more information, call your assessor at 716/307-3959

MAY BE SUBJECT TO PAYMENT UNDER AG DIST LAW UNTIL 2020

Property description(s): 32/40 04 07 Ff 1715.0

Penalty/Interest	<u>Amount</u>	Total Due
0.00	593.78	593.78
5.94	593.78	599.72
11.88	593.78	605.66
	<b>0.00</b> 5.94	0.00         593.78           5.94         593.78

TOTAL TAXES DUE

\$593.78

Apply For Third Party Notification By: 11/01/2017

Taxes paid by \_\_\_\_\_CA CH

### CHECK BOX [ ] AND RETURN ENTIRE BILL FOR RECEIPT

Bill No. 000852 2017 TOWN & COUNTY TAXES 046000 36.004-1-7.1 RECEIVER'S STUB Mansfield Town of: Pay By: 01/31/2017 **Bank Code** 0.00 593.78 593.78 School: Ellicottville Cent 02/28/2017 5.94 593.78 599.72 Property Address: 7860 Reed Hill Rd TOTAL TAXES DUE 03/31/2017 593.78 605.66 11.88 \$593.78

Telaak David M Telaak Donald M 7301 Hinman Valley Rd Little Valley, NY 14755



\* For Fiscal Year 01/01/2017 to 12/31/2017

\* Warrant Date 01/01/2017

Bill No. Sequence No.

000853 775

Page No. 1 of 1

MAKE CHECKS PAYABLE TO:

Betty Jane Horning, Collector Town of Mansfield 7691 Toad Hollow Rd Little Valley, NY 14755 716-938-9360 716-257-9288

#### TO PAY IN PERSON

Monday 9:30AM-3:30PM Thursday 5PM-8PM Saturday 9AM-1PM At Mansfield Town Hall 7691 Toad Hollow Rd

### SWIS S/B/L ADDRESS & LEGAL DESCRIPTION & CK DIGIT

36.004-1-7.5 046000 Address: Otto Maples Rd Town of: Mansfield Ellicottville Cent School:

NYS Tax & Finance School District Code:

105 - Vac farmland Roll Sect. 1 91.93

Parcel Acreage: Account No.

**Bank Code** 

**Estimated State Aid:** 

CNTY 21,300,484

TOWN 143,891

PROPERTY TAXPAYER'S BILL OF RIGHTS

Telaak David R

Telaak Donald M 7301 Hinman Valley Rd

Little Valley, NY 14755

The Total Assessed Value of this property is:

78,000 The Uniform Percentage of Value used to establish assessments in your municipality was: 100.00 The assessor estimates the Full Market Value of this property as of July 1, 2015 was: 78,000

If you feel your assessment is too high, you have the right to seek a reduction in the future. For further information, please talk to your assessor or go to www.cattco.org/real\_property. Please note that the period for filing complaints

on the above assessment has passed.

For more information, call your assessor at 716/307-3959

Value Tax Purpose Full Value Estimate Value Exemption Exemption Tax Purpose Full Value Estimate Ag Dist 1,055 CO/TOWN/SCH 1,055

PROPERTY TAXE  Taxing Purpose	<u>S</u>	Total Tax Levy	% Change From <u>Prior Year</u>	Taxable Assessed Value or Units	Rates per \$1000 or per Unit	Tax Amount			
County Tax - 2017		54,596,538	2.2	76,945.00	12.855235	989.15			
Town Tax - 2017		609,801	10.4	76,945.00	5.099040	392.35			
Fire	TOTAL	55,000	1.0	78,000.00	1.249200	97.44			
If 65 or over, and this is your primary residence, you may be									
eligible for a Sr. Citiz	eligible for a Sr. Citizen exemption. You must apply by 3/1.								

MAY BE SUBJECT TO PAYMENT UNDER AG DIST LAW UNTIL 2020

Property description(s): 32 04 07

PENALT	Y SCHEDULE	Penaity/Interest	<u>Amount</u>	Total Due
Due By:	01/31/2017	0.00	1,478.94	1,478.94
	02/28/2017	14.79	1,478.94	1,493.73
	03/31/2017	29.58	1,478.94	1,508.52

TOTAL TAXES DUE

\$1,478.94

Apply For Third Party Notification By: 11/01/2017

### CHECK BOX [ ] AND RETURN ENTIRE BILL FOR RECEIPT

Bill No. 000853 2017 TOWN & COUNTY TAXES 046000 36.004-1-7.5 RECEIVER'S STUB Mansfield Town of: Pay By: 01/31/2017 **Bank Code** 0.00 1,478,94 1,478,94 School: Ellicottville Cent 02/28/2017 14.79 1,478.94 1,493.73 Property Address: TOTAL TAXES DUE Otto Maples Rd 1,478.94 29.58 1,508.52 03/31/2017 \$1,478.94

Telaak David R Telaak Donald M 7301 Hinman Valley Rd Little Valley, NY 14755



\* For Fiscal Year 01/01/2017 to 12/31/2017

\* Warrant Date 01/01/2017

Bill No. Sequence No.

SWIS S/B/L ADDRESS & LEGAL DESCRIPTION & CK DIGIT

37.003-1-41.1

Mansfield

7668 Harson Rd

Ellicottville Cent

NYS Tax & Finance School District Code:

54,400

100.00

54,400

000854 776

Page No.

1 of 1

### MAKE CHECKS PAYABLE TO:

Betty Jane Horning, Collector Town of Mansfield 7691 Toad Hollow Rd Little Valley, NY 14755 716-938-9360 716-257-9288

#### TO PAY IN PERSON

Monday 9:30AM-3:30PM Thursday 5PM-8PM Saturday 9AM-1PM At Mansfield Town Hall 7691 Toad Hollow Rd

112 - Dairy farm

046000

Address:

Town of:

School:

Roll Sect. 1

Parcel Acreage:

71.72

Account No. 0037

**Bank Code** 

**Estimated State Aid:** 

CNTY 21,300,484 TOWN 143,891

PROPERTY TAXPAYER'S BILL OF RIGHTS

Telaak David R

Telaak Donald M 7301 Hinman Hollow Rd

The Total Assessed Value of this property is:

The Uniform Percentage of Value used to establish assessments in your municipality was:

Little Valley, NY 14755

The assessor estimates the Full Market Value of this property as of July 1, 2015 was:

If you feel your assessment is too high, you have the right to seek a reduction in the future. For further information, please talk to your assessor or go to www.cattco.org/real\_property. Please note that the period for filing complaints on the above assessment has passed.

Value Tax Purpose Full Value Estimate Value Exemption Exemption Tax Purpose Full Value Estimate Ag Dist 9,015 CO/TOWN/SCH 9,015

PROPERTY TAXE	<u>S</u>		% Change From	Taxable Assessed Value or Units	Rates per \$1000	
Taxing Purpose		Total Tax Levy	Prior Year		or per Unit	Tax Amount
County Tax - 2017		54,596,538	2.2	45,385.00	12.855235	583.43
Town Tax - 2017		609,801	10.4	45,385.00	5.099040	231.42
Fire	TOTAL	55,000	1.0	54,400.00	1.249200	67.96
If 65 or over, and this is your primary residence, you may be						
eligible for a Sr. Citizen exemption. You must apply by 3/1.						

MAY BE SUBJECT TO PAYMENT UNDER AG DIST LAW UNTIL 2020

For more information, call your assessor at 716/307-3959

Ff 470.00 Property description(s): 23 04 07

PENALTY SCHEDULE	Penalty/Interest	<b>Amount</b>	Total Due	
Due By: 01/31/2017	0.00	882.81	882.81	
02/28/2017	8.83	882.81	891.64	
03/31/2017	17.66	882.81	900.47	

TOTAL TAXES DUE

\$882.81

Apply For Third Party Notification By: 11/01/2017

### CHECK BOX [ ] AND RETURN ENTIRE BILL FOR RECEIPT

Bill No. 000854 2017 TOWN & COUNTY TAXES 046000 37.003-1-41.1 RECEIVER'S STUB Mansfield Town of: Pay By: 01/31/2017 **Bank Code** 0.00 882.81 882.81 School: Ellicottville Cent 02/28/2017 8.83 882.81 891.64 Property Address: 7668 Harson Rd TOTAL TAXES DUE 03/31/2017 882.81 900.47 17.66 \$882.81

Telaak David R Telaak Donald M 7301 Hinman Hollow Rd Little Valley, NY 14755



\* For Fiscal Year 01/01/2017 to 12/31/2017

\* Warrant Date 01/01/2017

Bill No. Sequence No.

000855 777

Page No.

1 of 1

### MAKE CHECKS PAYABLE TO:

Betty Jane Horning, Collector Town of Mansfield 7691 Toad Hollow Rd Little Valley, NY 14755 716-938-9360 716-257-9288

#### TO PAY IN PERSON

Monday 9:30AM-3:30PM Thursday 5PM-8PM Saturday 9AM-1PM At Mansfield Town Hall 7691 Toad Hollow Rd

Telaak Donald Telaak David

Dba Telaak Farm Ptrnshp 7301 Hinman Hollow Rd Little Valley, NY 14755

### SWIS S/B/L ADDRESS & LEGAL DESCRIPTION & CK DIGIT

37.003-1-9.3 046000 Address: Crumb Hill Rd Town of: Mansfield Ellicottville Cent School:

NYS Tax & Finance School District Code:

30,100

100.00

30,100

105 - Vac farmland Roll Sect. 1

52.10

Parcel Acreage:

Account No.

**Estimated State Aid:** 

**Bank Code** 

CNTY 21,300,484

TOWN 143,891

PROPERTY TAXPAYER'S BILL OF RIGHTS

The Total Assessed Value of this property is:

The Uniform Percentage of Value used to establish assessments in your municipality was: The assessor estimates the Full Market Value of this property as of July 1, 2015 was:

If you feel your assessment is too high, you have the right to seek a reduction in the future. For further information, please talk to your assessor or go to www.cattco.org/real\_property. Please note that the period for filing complaints

on the above assessment has passed.

Value Tax Purpose Full Value Estimate Value Exemption Exemption Tax Purpose Full Value Estimate Ag Dist 8,632 CO/TOWN/SCH 8,632

PROPERTY TAX Taxing Purpose	KES	Total Tax Levy	% Change From <u>Prior Year</u>	Taxable Assessed Value or Units	Rates per \$1000 or per Unit	Tax Amount
County Tax - 2017	,	54,596,538	2.2	21,468.00	12.855235	275.98
Town Tax - 2017		609,801	10.4	21,468.00	5.099040	109.47
Fire	TOTAL	55,000	1.0	30,100.00	1.249200	37.60
If 65 or over and t	hie ie vour prima	ru racidanaa wan may ba				

If 65 or over, and this is your primary residence, you may be eligible for a Sr. Citizen exemption. You must apply by 3/1. For more information, call your assessor at 716/307-3959

MAY BE SUBJECT TO PAYMENT UNDER AG DIST LAW UNTIL 2020

Property description(s): 16/24 04 07

Penalty/Interest	<u>Amount</u>	Total Due
0.00	423.05	423.05
4.23	423.05	427.28
8.46	423.05	431.51
	<b>0.00</b> 4.23	0.00     423.05       4.23     423.05

TOTAL TAXES DUE

\$423.05

Apply For Third Party Notification By: 11/01/2017

### CHECK BOX [ ] AND RETURN ENTIRE BILL FOR RECEIPT

Bill No. 000855 2017 TOWN & COUNTY TAXES 046000 37.003-1-9.3 RECEIVER'S STUB Mansfield Town of: Pay By: 01/31/2017 Bank Code 0.00 423.05 423.05 School: Ellicottville Cent 02/28/2017 4.23 423.05 427.28 Property Address: Crumb Hill Rd TOTAL TAXES DUE 03/31/2017 423.05 431.51 8.46 \$423.05

Telaak Donald Telaak David Dba Telaak Farm Ptrnshp 7301 Hinman Hollow Rd Little Valley, NY 14755



\* For Fiscal Year 01/01/2017 to 12/31/2017

\* Warrant Date 01/01/2017

Bill No. Sequence No.

000856 778

Page No.

1 of 1

### MAKE CHECKS PAYABLE TO:

Betty Jane Horning, Collector Town of Mansfield 7691 Toad Hollow Rd Little Valley, NY 14755 716-938-9360 716-257-9288

#### TO PAY IN PERSON

Monday 9:30AM-3:30PM Thursday 5PM-8PM Saturday 9AM-1PM At Mansfield Town Hall 7691 Toad Hollow Rd

Telaak Donald Telaak David Dba Telaak Farm 7301 Hinman Hollow Rd Little Valley, NY 14755

### SWIS S/B/L ADDRESS & LEGAL DESCRIPTION & CK DIGIT

37.003-1-36.1 046000

Address: 7301 Hinman Hollow Rd

Town of: Mansfield Ellicottville Cent School:

NYS Tax & Finance School District Code:

555,000

100.00

555,000

112 - Dairy farm Roll Sect. 1

Parcel Acreage: 232.40 Account No.

**Estimated State Aid:** 

**Bank Code** 

CNTY 21,300,484

TOWN 143,891

### PROPERTY TAXPAYER'S BILL OF RIGHTS

The Total Assessed Value of this property is:

The Uniform Percentage of Value used to establish assessments in your municipality was: The assessor estimates the Full Market Value of this property as of July 1, 2015 was:

If you feel your assessment is too high, you have the right to seek a reduction in the future. For further information, please talk to your assessor or go to www.cattco.org/real\_property. Please note that the period for filing complaints on the above assessment has passed.

Value Tax Purpose Full Value Estimate Value Tax Purpose Exemption Exemption Full Value Estimate 479 CO/TOWN/SCH Ag Bldg 90,000 CO/TOWN/SCH 90,000 Ag Dist 479

PROPERTY TAXE Taxing Purpose	<u> </u>	Total Tax Levy	% Change From <u>Prior Year</u>	Taxable Assessed Value or Units	Rates per \$1000 or per Unit	Tax Amount		
County Tax - 2017		54,596,538	2.2	464,521.00	12.855235	5,971.53		
Town Tax - 2017		609,801	10.4	464,521.00	5.099040	2,368.61		
Fire	TOTAL	55,000	1.0	555,000.00	1.249200	693.31		
If 65 or over, and this is your primary residence, you may be								
eligible for a Sr. Citi	eligible for a Sr. Citizen exemption. You must apply by 3/1.							

For more information, call your assessor at 716/307-3959

MAY BE SUBJECT TO PAYMENT UNDER RPTL 483 UNTIL 2023

Property description(s): 07/15 04 07

PENALTY SCHEDULE		Penalty/Interest	<u>Amount</u>	Total Due
Due By: 01	/31/2017	0.00	9,033.45	9,033.45
02	/28/2017	90.33	9,033.45	9,123.78
03.	/31/2017	180.67	9,033.45	9,214.12

TOTAL TAXES DUE

\$9,033.45

000856

046000 37.003-1-36.1

Bill No.

**Bank Code** 

Apply For Third Party Notification By: 11/01/2017

Ellicottville Cent

7301 Hinman Hollow Rd

### CHECK BOX [ ] AND RETURN ENTIRE BILL FOR RECEIPT

2017 TOWN & COUNTY TAXES RECEIVER'S STUB Mansfield Town of:

Pay By: 01/31/2017 0.00 9.033.45 9.033.45 02/28/2017 90.33 9,033.45 03/31/2017

9,123.78 TOTAL TAXES DUE 180.67 9,033.45 9,214.12 \$9,033.45

Telaak Donald Telaak David Dba Telaak Farm 7301 Hinman Hollow Rd Little Valley, NY 14755

School:

Property Address:



\* For Fiscal Year 01/01/2017 to 12/31/2017

\* Warrant Date 01/01/2017

Bill No. Sequence No.

000857 779

Page No.

1 of 1

### MAKE CHECKS PAYABLE TO:

Betty Jane Horning, Collector Town of Mansfield 7691 Toad Hollow Rd Little Valley, NY 14755 716-938-9360 716-257-9288

#### TO PAY IN PERSON

Monday 9:30AM-3:30PM Thursday 5PM-8PM Saturday 9AM-1PM At Mansfield Town Hall 7691 Toad Hollow Rd

Telaak Donald M Telaak David R Dba Telaak Farm 7301 Hinman Vlv Little Valley, NY 14755

### SWIS S/B/L ADDRESS & LEGAL DESCRIPTION & CK DIGIT

36.004-1-4.1 046000

Address: 7724 Toad Hollow Rd

Town of: Mansfield Catt-LV Central School:

NYS Tax & Finance School District Code:

32,000

100.00

32,000

105 - Vac farmland Roll Sect. 1

62.65

Parcel Acreage: Account No.

**Bank Code** 

**Estimated State Aid:** 

CNTY 21,300,484

TOWN 143,891

PROPERTY TAXPAYER'S BILL OF RIGHTS

The Total Assessed Value of this property is:

The Uniform Percentage of Value used to establish assessments in your municipality was: The assessor estimates the Full Market Value of this property as of July 1, 2015 was:

If you feel your assessment is too high, you have the right to seek a reduction in the future. For further information, please talk to your assessor or go to www.cattco.org/real\_property. Please note that the period for filing complaints on the above assessment has passed.

Value Tax Purpose Full Value Estimate Value Exemption Exemption Tax Purpose Full Value Estimate Ag Dist 616 CO/TOWN/SCH 616

PROPERTY TAXES Taxing Purpose	<u>S</u>	Total Tax Levy	% Change From Prior Year	<b>Taxable Assessed Value or Units</b>	Rates per \$1000 or per Unit	Tax Amount	
County Tax - 2017		54,596,538	2.2	31,384.00	12.855235	403.45	
Town Tax - 2017		609,801	10.4	31,384.00	5.099040	160.03	
Fire	TOTAL	55,000	1.0	32,000.00	1.249200	39.97	
If 65 or over, and this is your primary residence, you may be							

eligible for a Sr. Citizen exemption. You must apply by 3/1. For more information, call your assessor at 716/307-3959

MAY BE SUBJECT TO PAYMENT UNDER AG DIST LAW UNTIL 2020

Property description(s): 39/40 04 07 Ff 2020.00

603.45
609.48
615.52
60

TOTAL TAXES DUE

\$603.45

Apply For Third Party Notification By: 11/01/2017

### CHECK BOX [ ] AND RETURN ENTIRE BILL FOR RECEIPT

Bill No. 000857 2017 TOWN & COUNTY TAXES 046000 36.004-1-4.1 RECEIVER'S STUB Mansfield Town of: Pay By: 01/31/2017 **Bank Code** 0.00 603.45 603.45 School: Catt-LV Central 02/28/2017 6.03 603.45 609.48 Property Address: 7724 Toad Hollow Rd TOTAL TAXES DUE 03/31/2017 603.45 615.52 12.07 \$603.45

Telaak Donald M Telaak David R Dba Telaak Farm 7301 Hinman Vly Little Valley, NY 14755



\* For Fiscal Year 01/01/2017 to 12/31/2017

\* Warrant Date 01/01/2017

Bill No. Sequence No.

000858 780

Page No.

1 of 1

### MAKE CHECKS PAYABLE TO:

Betty Jane Horning, Collector Town of Mansfield 7691 Toad Hollow Rd Little Valley, NY 14755 716-938-9360 716-257-9288

#### TO PAY IN PERSON

Monday 9:30AM-3:30PM Thursday 5PM-8PM Saturday 9AM-1PM At Mansfield Town Hall 7691 Toad Hollow Rd

## SWIS S/B/L ADDRESS & LEGAL DESCRIPTION & CK DIGIT

36.004-1-4.3 046000 Address: Toad Hollow Rd Town of: Mansfield Catt-LV Central School:

NYS Tax & Finance School District Code:

4,400

100.00

105 - Vac farmland Roll Sect. 1 5.70

Parcel Acreage: Account No.

**Bank Code** 

**Estimated State Aid:** 

CNTY 21,300,484

TOWN 143,891

PROPERTY TAXPAYER'S BILL OF RIGHTS

Telaak Donald M

7301 Hinman Valley Rd

Little Valley, NY 14755

Telaak David R Dba Telaak Farm

The Total Assessed Value of this property is:

The Uniform Percentage of Value used to establish assessments in your municipality was:

The assessor estimates the Full Market Value of this property as of July 1, 2015 was: 4,400 If you feel your assessment is too high, you have the right to seek a reduction in the future. For further information,

please talk to your assessor or go to www.cattco.org/real\_property. Please note that the period for filing complaints on the above assessment has passed.

Exemption	<u>Value</u> <u>Tax Purpose</u> <u>Ful</u>	ll Value Estimate	Exemption	Value	Tax Purpose	Full Value Estimate
Ag Dist	75 CO/TOWN/SCH	75				

PROPERTY TAXE	<u>S</u>		% Change From	Taxable Assessed Value or Units	Rates per \$1000	
Taxing Purpose		Total Tax Levy	Prior Year	Tunuse Tablessed Value of Chills	or per Unit	Tax Amount
County Tax - 2017		54,596,538	2.2	4,325.00	12.855235	55.60
Town Tax - 2017		609,801	10.4	4,325.00	5.099040	22.05
Fire	TOTAL	55,000	1.0	4,400.00	1.249200	5.50
If 65 or over, and this is your primary residence, you may be						
eligible for a Sr. Citizen exemption. You must apply by 3/1.						
For more information	n, call your asso	essor at 716/307-3959				

MAY BE SUBJECT TO PAYMENT UNDER AG DIST LAW UNTIL 2020

Property description(s): 39/47 04 07

PENALTY SCHEDULE	Penalty/Interest	<b>Amount</b>	Total Due	TOTAL TAVECDIE
Due By: 01/31/2017	0.00	83.15	83.15	TOTAL TAXES DUE
02/28/2017	0.83	83.15	83.98	
03/31/2017	1.66	83.15	84.81	

\$83.15

Apply For Third Party Notification By: 11/01/2017

### CHECK BOX [ ] AND RETURN ENTIRE BILL FOR RECEIPT

		20	017 TOWN & 0	COUNTY TAX	KES		Bill No.	000858	
Town of:	Mansfield		RECEIVER'S STUB				046000 36.004-1-4		
School:	Catt-LV Central	Pay By:	01/31/2017	0.00	83.15	83.15	Bank Cod	e	
Property Address:	Toad Hollow Rd		02/28/2017	0.83	83.15	83.98	TOTAL	TAXES DUE	
1 ,			03/31/2017	1.66	83.15	84.81		\$83.15	

Telaak Donald M Telaak David R Dba Telaak Farm 7301 Hinman Valley Rd Little Valley, NY 14755



\* For Fiscal Year 01/01/2017 to 12/31/2017

\* Warrant Date 01/01/2017

Bill No. Sequence No.

000859 781

Page No.

1 of 1

### MAKE CHECKS PAYABLE TO:

Betty Jane Horning, Collector Town of Mansfield 7691 Toad Hollow Rd Little Valley, NY 14755 716-938-9360 716-257-9288

#### TO PAY IN PERSON

Monday 9:30AM-3:30PM Thursday 5PM-8PM Saturday 9AM-1PM At Mansfield Town Hall 7691 Toad Hollow Rd

### SWIS S/B/L ADDRESS & LEGAL DESCRIPTION & CK DIGIT

36.004-1-7.6 046000 Address: Otto-Maples Rd Town of: Mansfield Ellicottville Cent School:

NYS Tax & Finance School District Code:

105 - Vac farmland Roll Sect. 1 Parcel Acreage: 51.65

34,000

100.00

34,000

Account No.

**Estimated State Aid:** 

**Bank Code** 

CNTY 21,300,484

TOWN 143,891

### PROPERTY TAXPAYER'S BILL OF RIGHTS

Telaak Donald M

Little Valley, NY 14755

Telaak David R 7301 Hinman Valley Rd

The Total Assessed Value of this property is:

The Uniform Percentage of Value used to establish assessments in your municipality was: The assessor estimates the Full Market Value of this property as of July 1, 2015 was:

If you feel your assessment is too high, you have the right to seek a reduction in the future. For further information, please talk to your assessor or go to www.cattco.org/real\_property. Please note that the period for filing complaints

on the above assessment has passed.

Value Tax Purpose Full Value Estimate Value Exemption Exemption Tax Purpose Full Value Estimate Ag Dist 3,624 CO/TOWN/SCH 3,624

PROPERTY TAXES Taxing Purpose	<u>S</u>	<u>Total Tax Levy</u>	% Change From <u>Prior Year</u>	Taxable Assessed Value or Units	Rates per \$1000 or per Unit	Tax Amount	
County Tax - 2017		54,596,538	2.2	30,376.00	12.855235	390.49	
Town Tax - 2017		609,801	10.4	30,376.00	5.099040	154.89	
Fire	TOTAL	55,000	1.0	34,000.00	1.249200	42.47	
If 65 or over, and this is your primary residence, you may be							

eligible for a Sr. Citizen exemption. You must apply by 3/1. For more information, call your assessor at 716/307-3959

MAY BE SUBJECT TO PAYMENT UNDER AG DIST LAW UNTIL 2020

Property description(s): 31/32 04 07

Penalty/Interest	<u>Amount</u>	Total Due
0.00	587.85	587.85
5.88	587.85	593.73
11.76	587.85	599.61
	<b>0.00</b> 5.88	0.00         587.85           5.88         587.85

TOTAL TAXES DUE

\$587.85

Apply For Third Party Notification By: 11/01/2017

### CHECK BOX [ ] AND RETURN ENTIRE BILL FOR RECEIPT

Bill No. 000859 2017 TOWN & COUNTY TAXES 046000 36.004-1-7.6 RECEIVER'S STUB Mansfield Town of: Pay By: 01/31/2017 **Bank Code** 0.00 587.85 587.85 School: Ellicottville Cent 02/28/2017 5.88 587.85 593.73 Property Address: TOTAL TAXES DUE Otto-Maples Rd 03/31/2017 599.61 11.76 587.85 \$587.85

Telaak Donald M Telaak David R 7301 Hinman Valley Rd Little Valley, NY 14755



\* For Fiscal Year 01/01/2017 to 12/31/2017

MAKE CHECKS PAYABLE TO:

\* Warrant Date 01/01/2017

Bill No. Sequence No.

000860 782

Page No.

1 of 1

#### TO PAY IN PERSON

Betty Jane Horning, Collector Town of Mansfield 7691 Toad Hollow Rd Little Valley, NY 14755 716-938-9360 716-257-9288

Monday 9:30AM-3:30PM Thursday 5PM-8PM Saturday 9AM-1PM At Mansfield Town Hall 7691 Toad Hollow Rd

36.004-1-33.1 Address: 7619 Burroughs Rd

SWIS S/B/L ADDRESS & LEGAL DESCRIPTION & CK DIGIT

Town of: Mansfield Catt-LV Central School:

NYS Tax & Finance School District Code:

98,600

270 - Mfg housing Roll Sect. 1

Parcel Acreage:

Account No. 0056

**Bank Code** 

046000

CNTY 21,300,484 **Estimated State Aid:** 

68.75

TOWN 143,891

PROPERTY TAXPAYER'S BILL OF RIGHTS The Total Assessed Value of this property is:

Telaak Donald M

7301 Hinman Hollow Rd

Little Valley, NY 14755

Telaak David R

The Uniform Percentage of Value used to establish assessments in your municipality was: 100.00 The assessor estimates the Full Market Value of this property as of July 1, 2015 was: 98,600

If you feel your assessment is too high, you have the right to seek a reduction in the future. For further information, please talk to your assessor or go to www.cattco.org/real\_property. Please note that the period for filing complaints

on the above assessment has passed.

Value Tax Purpose Full Value Estimate Value Exemption Exemption Tax Purpose Full Value Estimate Ag Dist 3,839 CO/TOWN/SCH 3,839

PROPERTY TAXES	<u>s</u>		% Change From	Taxable Assessed Value or Units	Rates per \$1000		
Taxing Purpose		Total Tax Levy	Prior Year		or per Unit	Tax Amount	
County Tax - 2017		54,596,538	2.2	94,761.00	12.855235	1,218.17	
Town Tax - 2017		609,801	10.4	94,761.00	5.099040	483.19	
Fire	TOTAL	55,000	1.0	98,600.00	1.249200	123.17	
If 65 or over, and this	If 65 or over, and this is your primary residence, you may be						
eligible for a Sr. Citiz	en exemption.	You must apply by 3/1.					

MAY BE SUBJECT TO PAYMENT UNDER AG DIST LAW UNTIL 2020

For more information, call your assessor at 716/307-3959

Property description(s): 39 04 07

PENALTY SCHEDULE	Penalty/Interest	Amount	<b>Total Due</b>	TOTAL TAXES
Due By: 01/31/2017	0.00	1,824.53	1,824.53	TOTAL TAXES
02/28/2017	18.25	1,824.53	1,842.78	
03/31/2017	36.49	1,824.53	1,861.02	

S DUE \$1,824.53

Apply For Third Party Notification By: 11/01/2017

### CHECK BOX [ ] AND RETURN ENTIRE BILL FOR RECEIPT

Bill No. 000860 2017 TOWN & COUNTY TAXES 046000 36.004-1-33.1 RECEIVER'S STUB Mansfield Town of: Pay By: 01/31/2017 **Bank Code** 0.00 1.824.53 1.824.53 School: Catt-LV Central 02/28/2017 18.25 1,824.53 1,842.78 Property Address: TOTAL TAXES DUE 7619 Burroughs Rd 03/31/2017 36.49 1,824.53 1,861.02 \$1,824.53

Telaak Donald M Telaak David R 7301 Hinman Hollow Rd Little Valley, NY 14755



\* For Fiscal Year 01/01/2017 to 12/31/2017

MAKE CHECKS PAYABLE TO:

\* Warrant Date 01/01/2017

Bill No. Sequence No.

000861

Page No.

783 1 of 1

#### SWIS S/B/L ADDRESS & LEGAL DESCRIPTION & CK DIGIT TO PAY IN PERSON

046000

Address:

Town of:

Betty Jane Horning, Collector Town of Mansfield 7691 Toad Hollow Rd Little Valley, NY 14755 716-938-9360 716-257-9288

Ag Dist

Monday 9:30AM-3:30PM Thursday 5PM-8PM Saturday 9AM-1PM At Mansfield Town Hall 7691 Toad Hollow Rd

Ellicottville Cent School: NYS Tax & Finance School District Code:

36.004-1-36.1

Erdman Rd

Mansfield

105 - Vac farmland Roll Sect. 1 Parcel Acreage: 20.80

Account No.

**Estimated State Aid:** 

**Bank Code** 

CNTY 21,300,484

TOWN 143,891

### PROPERTY TAXPAYER'S BILL OF RIGHTS

Telaak Farms

Telaak Donald M 7301 Hinman Hollow Rd

Little Valley, NY 14755

741 CO/TOWN/SCH

The Total Assessed Value of this property is:

10,400 The Uniform Percentage of Value used to establish assessments in your municipality was: 100.00 The assessor estimates the Full Market Value of this property as of July 1, 2015 was: 10,400

741

If you feel your assessment is too high, you have the right to seek a reduction in the future. For further information, please talk to your assessor or go to www.cattco.org/real\_property. Please note that the period for filing complaints

on the above assessment has passed. Value Tax Purpose Full Value Estimate Value Exemption Exemption Tax Purpose Full Value Estimate

PROPERTY T. Taxing Purpos		Total Tax Levy	% Change From <u>Prior Year</u>	Taxable Assessed Value or Units	Rates per \$1000 or per Unit	Tax Amount		
County Tax - 20	017	54,596,538	2.2	9,659.00	12.855235	124.17		
Town Tax - 201	7	609,801	10.4	9,659.00	5.099040	49.25		
Fire	TOTAL	55,000	1.0	10,400.00	1.249200	12.99		
If 65 or over, an	If 65 or over, and this is your primary residence, you may be							
eligible for a Sr	Citizen evenntion	You must apply by 3/1						

MAY BE SUBJECT TO PAYMENT UNDER AG DIST LAW UNTIL 2020

For more information, call your assessor at 716/307-3959

Property description(s): 32 04 07

PENALTY SCHEDULE	Penalty/Interest	<u>Amount</u>	Total Due
Due By: 01/31/2017	0.00	186.41	186.41
02/28/2017	1.86	186.41	188.27
03/31/2017	3.73	186.41	190.14

TOTAL TAXES DUE

\$186.41

000861

\$186.41

Apply For Third Party Notification By: 11/01/2017

### CHECK BOX [ ] AND RETURN ENTIRE BILL FOR RECEIPT

Bill No. 2017 TOWN & COUNTY TAXES 046000 36.004-1-36.1 RECEIVER'S STUB Mansfield Town of: Pay By: 01/31/2017 **Bank Code** 0.00 186.41 186.41 School: Ellicottville Cent 02/28/2017 1.86 186.41 188.27 Erdman Rd Property Address: TOTAL TAXES DUE 03/31/2017 190.14 3.73 186.41

Telaak Farms Telaak Donald M 7301 Hinman Hollow Rd Little Valley, NY 14755



\* For Fiscal Year 01/01/2017 to 12/31/2017

\* Warrant Date 01/01/2017

Bill No. Sequence No.

000862 784

Page No.

1 of 1

### MAKE CHECKS PAYABLE TO:

Betty Jane Horning, Collector Town of Mansfield 7691 Toad Hollow Rd Little Valley, NY 14755 716-938-9360 716-257-9288

#### TO PAY IN PERSON

Monday 9:30AM-3:30PM Thursday 5PM-8PM Saturday 9AM-1PM At Mansfield Town Hall 7691 Toad Hollow Rd

## SWIS S/B/L ADDRESS & LEGAL DESCRIPTION & CK DIGIT

37.003-1-4.1 046000

Address: Hinman Hollow Rd

Town of: Mansfield Ellicottville Cent School:

NYS Tax & Finance School District Code:

120 - Field crops Roll Sect. 1

Parcel Acreage: Account No. 0036

363.70

**Bank Code** 

**Estimated State Aid:** 

CNTY 21,300,484

TOWN 143,891

### PROPERTY TAXPAYER'S BILL OF RIGHTS

Telaak Farms

Telaak Donald M 7301 Hinman Hollow Rd

Little Valley, NY 14755

The Total Assessed Value of this property is:

429,000

The Uniform Percentage of Value used to establish assessments in your municipality was: 100.00 The assessor estimates the Full Market Value of this property as of July 1, 2015 was: 429,000

If you feel your assessment is too high, you have the right to seek a reduction in the future. For further information, please talk to your assessor or go to www.cattco.org/real\_property. Please note that the period for filing complaints on the above assessment has passed.

<b>Exemption</b>	<u>Value Tax Purpose</u> <u>Full Value Estimate</u>	<b>Exemption</b>	<u>Value</u> <u>Tax Purpose</u> <u>Full Value Estimate</u>
Ag Bldg	180,000 CO/TOWN/SCH 180,000	Ag Dist	29,974 CO/TOWN/SCH 29,974

PROPERTY TAXI Taxing Purpose	<u>ES</u>	Total Tax Levy	% Change From <u>Prior Year</u>	<b>Taxable Assessed Value or Units</b>	Rates per \$1000 or per Unit	Tax Amount			
County Tax - 2017		54,596,538	2.2	219,026.00	12.855235	2,815.63			
Town Tax - 2017		609,801	10.4	219,026.00	5.099040	1,116.82			
Fire	TOTAL	55,000	1.0	429,000.00	1.249200	535.91			
If 65 or over, and th	If 65 or over, and this is your primary residence, you may be								
eligible for a Sr. Cit	eligible for a Sr. Citizen exemption. You must apply by 3/1.								

MAY BE SUBJECT TO PAYMENT UNDER RPTL 483 UNTIL 2025

For more information, call your assessor at 716/307-3959

Property description(s): 23 04 07

Penalty/Interest	<u>Amount</u>	Total Due	
0.00	4,468.36	4,468.36	
44.68	4,468.36	4,513.04	
89.37	4,468.36	4,557.73	
	<b>0.00</b> 44.68	0.00     4,468.36       44.68     4,468.36	

TOTAL TAXES DUE

\$4,468.36

Apply For Third Party Notification By: 11/01/2017

Hinman Hollow Rd

### CHECK BOX [ ] AND RETURN ENTIRE BILL FOR RECEIPT

2017 TOWN & COUNTY TAXES RECEIVER'S STUB Mansfield Town of: Pay By: 01/31/2017 School: Ellicottville Cent

0.00 4,468.36 4,468.36 02/28/2017 44.68 4,468.36 89.37 4,468.36 03/31/2017

4,513.04 4,557.73

Bill No. 000862 046000 37.003-1-4.1

**Bank Code** 

TOTAL TAXES DUE \$4,468.36

Telaak Farms Telaak Donald M 7301 Hinman Hollow Rd Little Valley, NY 14755

Property Address:



\* For Fiscal Year 01/01/2017 to 12/31/2017

Bill No. Sequence No.

000863 785

Page No.

1 of 1

\* Warrant Date 01/01/2017

### MAKE CHECKS PAYABLE TO:

Betty Jane Horning, Collector Town of Mansfield 7691 Toad Hollow Rd Little Valley, NY 14755 716-938-9360 716-257-9288

### TO PAY IN PERSON

Monday 9:30AM-3:30PM Thursday 5PM-8PM Saturday 9AM-1PM At Mansfield Town Hall 7691 Toad Hollow Rd

## SWIS S/B/L ADDRESS & LEGAL DESCRIPTION & CK DIGIT

37.003-1-4.2 046000

Address: Hinman Hollow Rd

Town of: Mansfield Ellicottville Cent School:

NYS Tax & Finance School District Code:

25,800

100.00

312 - Vac w/imprv Roll Sect. 1

Parcel Acreage: Account No.

10.90

**Bank Code** 

**Estimated State Aid:** 

CNTY 21,300,484

TOWN 143,891

PROPERTY TAXPAYER'S BILL OF RIGHTS

Telaak Lvnn E

7696 Harson Rd Little Valley, NY 14755

The Total Assessed Value of this property is:

The Uniform Percentage of Value used to establish assessments in your municipality was:

The assessor estimates the Full Market Value of this property as of July 1, 2015 was:

25,800 If you feel your assessment is too high, you have the right to seek a reduction in the future. For further information, please talk to your assessor or go to www.cattco.org/real\_property. Please note that the period for filing complaints

on the above assessment has passed.

For more information, call your assessor at 716/307-3959

Value Tax Purpose Full Value Estimate Value Exemption Exemption Tax Purpose Full Value Estimate Ag Dist CO/TOWN/SCH

PROPERTY TAXES	<u>S</u>		% Change From	Taxable Assessed Value or Units	Rates per \$1000	
Taxing Purpose		Total Tax Levy	Prior Year		or per Unit	Tax Amount
County Tax - 2017		54,596,538	2.2	25,800.00	12.855235	331.67
Town Tax - 2017		609,801	10.4	25,800.00	5.099040	131.56
Fire	TOTAL	55,000	1.0	25,800.00	1.249200	32.23
If 65 or over, and this is your primary residence, you may be						
eligible for a Sr. Citiz	en exemption.	You must apply by 3/1.				

MAY BE SUBJECT TO PAYMENT UNDER AG DIST LAW UNTIL 2020

Property description(s): 24 04 07

PENALTY SO	CHEDULE	Penaity/Interest	<u>Amount</u>	Total Due
Due By: 01/3	1/2017	0.00	495.46	495.46
02/2	8/2017	4.95	495.46	500.41
03/3	1/2017	9.91	495.46	505.37

TOTAL TAXES DUE

\$495,46

Apply For Third Party Notification By: 11/01/2017

### CHECK BOX [ ] AND RETURN ENTIRE BILL FOR RECEIPT

Bill No. 000863 2017 TOWN & COUNTY TAXES 046000 37.003-1-4.2 RECEIVER'S STUB Mansfield Town of: Pay By: 01/31/2017 **Bank Code** 0.00 495.46 495.46 School: Ellicottville Cent 02/28/2017 4.95 495.46 500.41 Property Address: Hinman Hollow Rd TOTAL TAXES DUE 03/31/2017 9.91 495.46 505.37 \$495.46

Telaak Lynn E 7696 Harson Rd Little Valley, NY 14755



\* For Fiscal Year 01/01/2017 to 12/31/2017

\* Warrant Date 01/01/2017

Bill No. Sequence No. Page No.

000864 786

1 of 1

MAKE CHECKS PAYABLE TO:

Betty Jane Horning, Collector Town of Mansfield 7691 Toad Hollow Rd Little Valley, NY 14755 716-938-9360 716-257-9288

#### TO PAY IN PERSON

Monday 9:30AM-3:30PM Thursday 5PM-8PM Saturday 9AM-1PM At Mansfield Town Hall 7691 Toad Hollow Rd

## SWIS S/B/L ADDRESS & LEGAL DESCRIPTION & CK DIGIT

37.003-1-41.5 046000 Address: Harson Rd Town of: Mansfield Ellicottville Cent School:

NYS Tax & Finance School District Code:

241,100

100.00

210 - 1 Family Res Roll Sect. 1 11.88

Parcel Acreage: Account No.

**Bank Code** 

**Estimated State Aid:** 

CNTY 21,300,484

TOWN 143,891

PROPERTY TAXPAYER'S BILL OF RIGHTS

Telaak Lvnn E

7696 Harson Rd Little Valley, NY 14755

The Total Assessed Value of this property is:

For more information, call your assessor at 716/307-3959

The Uniform Percentage of Value used to establish assessments in your municipality was:

The assessor estimates the Full Market Value of this property as of July 1, 2015 was: 241,100 If you feel your assessment is too high, you have the right to seek a reduction in the future. For further information,

please talk to your assessor or go to www.cattco.org/real\_property. Please note that the period for filing complaints on the above assessment has passed.

Value Tax Purpose Full Value Estimate Value Exemption Exemption Tax Purpose Full Value Estimate

PROPERTY TA		Total Tax Levy	% Change From	Taxable Assessed Value or Units	Rates per \$1000 or per Unit	Tax Amount
Taxing Ful pose	<u> </u>	Total Tax Levy	Prior Year		or per Unit	1 ax Amount
County Tax - 201	17	54,596,538	2.2	241,100.00	12.855235	3,099.40
Town Tax - 2017		609,801	10.4	241,100.00	5.099040	1,229.38
Fire	TOTAL	55,000	1.0	241,100.00	1.249200	301.18
If 65 or over, and	this is your prima	ry residence, you may be				
eligible for a Sr. 0	Citizen exemption.	You must apply by 3/1.				

PENALTY SCHEDULE	Penalty/Interest	<b>Amount</b>	Total Due	
Due By: 01/31/2017	0.00	4,629.96	4,629.96	
02/28/2017	46.30	4,629.96	4,676.26	
03/31/2017	92.60	4,629.96	4,722.56	

TOTAL TAXES DUE

\$4,629.96

Apply For Third Party Notification By: 11/01/2017

### CHECK BOX [ ] AND RETURN ENTIRE BILL FOR RECEIPT

2017 TOWN & COUNTY TAXES RECEIVER'S STUB Mansfield Town of: Pay By: 01/31/2017 0.00 School: Ellicottville Cent

4.629.96 4,629,96 02/28/2017 46.30 4,629.96 4,676.26 03/31/2017 92.60 4,629.96 4,722.56

TOTAL TAXES DUE

046000 37.003-1-41.5

Bill No.

**Bank Code** 

\$4,629.96

000864

Telaak Lynn E 7696 Harson Rd Little Valley, NY 14755

Harson Rd

Property Address:



\* For Fiscal Year 01/01/2017 to 12/31/2017

\* Warrant Date 01/01/2017

Bill No. Sequence No.

Page No.

000867

787 1 of 1

### SWIS S/B/L ADDRESS & LEGAL DESCRIPTION & CK DIGIT

MAKE CHECKS PAYABLE TO: Betty Jane Horning, Collector Town of Mansfield 7691 Toad Hollow Rd Little Valley, NY 14755 716-938-9360 716-257-9288

TO PAY IN PERSON Monday 9:30AM-3:30PM Thursday 5PM-8PM Saturday 9AM-1PM At Mansfield Town Hall 7691 Toad Hollow Rd

Thompson Donald Edward 202 Ninth St Little Valley, NY 14755

45.018-1-40 046000 Address: 6648 W Hill Rd Town of: Mansfield Catt-LV Central School:

NYS Tax & Finance School District Code: Roll Sect. 1

10,600

311 - Res vac land Parcel Acreage: 1.38

Account No.

**Estimated State Aid:** 

**Bank Code** 

CNTY 21,300,484

TOWN 143,891

PROPERTY TAXPAYER'S BILL OF RIGHTS

The Total Assessed Value of this property is:

The Uniform Percentage of Value used to establish assessments in your municipality was: 100.00 The assessor estimates the Full Market Value of this property as of July 1, 2015 was: 10,600

If you feel your assessment is too high, you have the right to seek a reduction in the future. For further information, please talk to your assessor or go to www.cattco.org/real\_property. Please note that the period for filing complaints on the above assessment has passed.

For more information, call your assessor at 716/307-3959

Value Tax Purpose Full Value Estimate Value Exemption Exemption Tax Purpose Full Value Estimate

PROPERTY TAXES <u>Taxing Purpose</u>	Total Tax Levy	% Change From <u>Prior Year</u>	<b>Taxable Assessed Value or Units</b>	Rates per \$1000 or per Unit	Tax Amount
County Tax - 2017	54,596,538	2.2	10,600.00	12.855235	136.27
Town Tax - 2017	609,801	10.4	10,600.00	5.099040	54.05
School Relevy					169.08
L.v. Fire Protection TOTAL	21,500	0.0	10,600.00	.696210	7.38
If 65 or over, and this is your primary residence, you may be					
eligible for a Sr. Citizen exemption.	You must apply by 3/1.				

Property description(s): 59 04 07 Indian Village Sub Div

renaity/interest	Amount	Total Due
0.00	366.78	366.78
3.67	366.78	370.45
7.34	366.78	374.12
	<b>0.00</b> 3.67	3.67 366.78

TOTAL TAXES DUE

\$366.78

Apply For Third Party Notification By: 11/01/2017

### CHECK BOX [ ] AND RETURN ENTIRE BILL FOR RECEIPT

Bill No. 000867 2017 TOWN & COUNTY TAXES 046000 RECEIVER'S STUB 45.018-1-40 Mansfield Town of: 366.78 Bank Code Pay By: 01/31/2017 0.00 366.78 School: Catt-LV Central 02/28/2017 3.67 366.78 370.45 Property Address: 6648 W Hill Rd TOTAL TAXES DUE 03/31/2017 7.34 374.12 366.78 \$366.78

Thompson Donald Edward 202 Ninth St Little Valley, NY 14755



\* For Fiscal Year 01/01/2017 to 12/31/2017

\* Warrant Date 01/01/2017

Bill No. Sequence No.

000868 788

Page No. 1 of 1

MAKE CHECKS PAYABLE TO:

Betty Jane Horning, Collector Town of Mansfield 7691 Toad Hollow Rd Little Valley, NY 14755 716-938-9360 716-257-9288

TO PAY IN PERSON

Monday 9:30AM-3:30PM Thursday 5PM-8PM Saturday 9AM-1PM At Mansfield Town Hall 7691 Toad Hollow Rd

SWIS S/B/L ADDRESS & LEGAL DESCRIPTION & CK DIGIT

55.001-2-15.1 046000

Address: 6490 Plum Creek Rd

Town of: Mansfield Ellicottville Cent School:

NYS Tax & Finance School District Code:

210 - 1 Family Res Roll Sect. 1

5.26

Parcel Acreage: Account No.

**Bank Code** 

CNTY 21,300,484 **Estimated State Aid:** 850,000

100.00

TOWN 143,891

PROPERTY TAXPAYER'S BILL OF RIGHTS The Total Assessed Value of this property is:

L6J 1L5

Thomson Graeme

1255 Lakeshore Rd E Oakville, Ont, Canada

The Uniform Percentage of Value used to establish assessments in your municipality was: The assessor estimates the Full Market Value of this property as of July 1, 2015 was:

850,000 If you feel your assessment is too high, you have the right to seek a reduction in the future. For further information, please talk to your assessor or go to www.cattco.org/real\_property. Please note that the period for filing complaints

on the above assessment has passed.

For more information, call your assessor at 716/307-3959

Value Tax Purpose Full Value Estimate Value Exemption Exemption Tax Purpose Full Value Estimate

PROPERTY TAXES Taxing Purpose	Total Tax Levy	% Change From Prior Year	<b>Taxable Assessed Value or Units</b>	Rates per \$1000 or per Unit	Tax Amount
Taxing Ful pose	Total Tax Levy	riioi ieai		or per cint	1 ax Amount
County Tax - 2017	54,596,538	2.2	850,000.00	12.855235	10,926.95
Town Tax - 2017	609,801	10.4	850,000.00	5.099040	4,334.18
Evil Fire Protection TOTAL	24,291	0.0	850,000.00	.525293	446.50
If 65 or over, and this is your primary residence, you may be					
eligible for a Sr. Citizen exemption	. You must apply by 3/1.				

Property description(s): 02 04 07 Lot 17 Plum Creek N

PENALTY SCHEDULE Penalty/Interest Amount **Total Due** Due By: 01/31/2017 0.00 15,707.63 15,707.63 02/28/2017 157.08 15,707.63 15,864.71 03/31/2017 314.15 15,707.63 16,021.78

TOTAL TAXES DUE

\$15,707.63

Apply For Third Party Notification By: 11/01/2017

Mansfield

Ellicottville Cent

6490 Plum Creek Rd

CHECK BOX [ ] AND RETURN ENTIRE BILL FOR RECEIPT

2017 TOWN & COUNTY TAXES RECEIVER'S STUB

Pay By: 01/31/2017 0.00 02/28/2017

03/31/2017

15,707.63 157.08 15,707.63 314.15 15,707.63 15,707.63 15,864.71 16,021.78

Bill No. 000868 046000 55.001-2-15.1

**Bank Code** 

TOTAL TAXES DUE

\$15,707.63

Thomson Graeme 1255 Lakeshore Rd E Oakville, Ont, Canada L6J 1L5

Town of:

School:

Property Address:



\* For Fiscal Year 01/01/2017 to 12/31/2017

\* Warrant Date 01/01/2017

Bill No. Sequence No.

000869 789

Page No. 1 of 1

#### MAKE CHECKS PAYABLE TO:

Betty Jane Horning, Collector Town of Mansfield 7691 Toad Hollow Rd Little Valley, NY 14755 716-938-9360 716-257-9288

#### TO PAY IN PERSON

Monday 9:30AM-3:30PM Thursday 5PM-8PM Saturday 9AM-1PM At Mansfield Town Hall 7691 Toad Hollow Rd

Tiburon Investments, Inc 7956 Orianna St Brecksville, OH 44107

### SWIS S/B/L ADDRESS & LEGAL DESCRIPTION & CK DIGIT

55.001-2-32.16 046000 Address: Westmont Ridge Town of: Mansfield Ellicottville Cent School:

NYS Tax & Finance School District Code:

311 - Res vac land Roll Sect. 1

Parcel Acreage:

0.45

Account No.

**Bank Code** 

**Estimated State Aid:** 

CNTY 21,300,484 TOWN 143,891

136,500

100.00

PROPERTY TAXPAYER'S BILL OF RIGHTS

The Total Assessed Value of this property is:

The Uniform Percentage of Value used to establish assessments in your municipality was: The assessor estimates the Full Market Value of this property as of July 1, 2015 was:

136,500 If you feel your assessment is too high, you have the right to seek a reduction in the future. For further information, please talk to your assessor or go to www.cattco.org/real\_property. Please note that the period for filing complaints

on the above assessment has passed.

For more information, call your assessor at 716/307-3959

Value Tax Purpose Full Value Estimate Value Exemption Exemption Tax Purpose Full Value Estimate

PROPERTY TAXES	Total Tay Lavy	% Change From	Taxable Assessed Value or Units	Rates per \$1000	Tor Amount
Taxing Purpose	Total Tax Levy	Prior Year		<u>or per Unit</u>	Tax Amount
County Tax - 2017	54,596,538	2.2	136,500.00	12.855235	1,754.74
Town Tax - 2017	609,801	10.4	136,500.00	5.099040	696.02
Evil Fire Protection TOTAL	24,291	0.0	136,500.00	.525293	71.70
If 65 or over, and this is your primary residence, you may be					
eligible for a Sr. Citizen exemption. You must apply by 3/1.					

PENALTY SCHEDULE	Penalty/Interest	Amount	<b>Total Due</b>	TOTAL TAXES DUE
Due By: 01/31/2017	0.00	2,522.46	2,522.46	IOIAL IAXES DUE
02/28/2017	25.22	2,522.46	2,547.68	
03/31/2017	50.45	2 522 46	2 572 91	

\$2,522.46

Apply For Third Party Notification By: 11/01/2017

### CHECK BOX [ ] AND RETURN ENTIRE BILL FOR RECEIPT

Bill No. 000869 2017 TOWN & COUNTY TAXES 046000 55.001-2-32.16 RECEIVER'S STUB Mansfield Town of: Pay By: 01/31/2017 **Bank Code** 0.00 2,522,46 2,522,46 School: Ellicottville Cent 02/28/2017 25.22 2,522.46 2,547.68 Property Address: TOTAL TAXES DUE Westmont Ridge 03/31/2017 50.45 2,522.46 2,572.91 \$2,522.46

Tiburon Investments, Inc 7956 Orianna St Brecksville, OH 44107



\* For Fiscal Year 01/01/2017 to 12/31/2017

\* Warrant Date 01/01/2017

Bill No. Sequence No.

000870 791

Page No. 1 of 1

MAKE CHECKS PAYABLE TO:

Betty Jane Horning, Collector Town of Mansfield 7691 Toad Hollow Rd Little Valley, NY 14755 716-938-9360 716-257-9288

### TO PAY IN PERSON

Monday 9:30AM-3:30PM Thursday 5PM-8PM Saturday 9AM-1PM At Mansfield Town Hall 7691 Toad Hollow Rd

### SWIS S/B/L ADDRESS & LEGAL DESCRIPTION & CK DIGIT

54.002-1-41 046000 Address: Dublin Rd (Off) Town of: Mansfield Catt-LV Central School:

NYS Tax & Finance School District Code:

321 - Abandoned ag Roll Sect. 1

Parcel Acreage: 14.65 Account No.

**Estimated State Aid:** 

**Bank Code** 

CNTY 21,300,484 TOWN 143,891

### PROPERTY TAXPAYER'S BILL OF RIGHTS

Tills Edward F.

239 Watson Road Fairport, NY 14450

The Total Assessed Value of this property is:

7,300 The Uniform Percentage of Value used to establish assessments in your municipality was: 100.00 The assessor estimates the Full Market Value of this property as of July 1, 2015 was: 7,300

If you feel your assessment is too high, you have the right to seek a reduction in the future. For further information, please talk to your assessor or go to www.cattco.org/real\_property. Please note that the period for filing complaints

on the above assessment has passed.

<b>Exemption</b>	<u>Value</u>	Tax Purpose	Full Value Estimate	<b>Exemption</b>	Value	Tax Purpose	Full Value Estimate
------------------	--------------	-------------	---------------------	------------------	-------	-------------	---------------------

PROPERTY TAXES <u>Taxing Purpose</u>	Total Tax Levy	% Change From <u>Prior Year</u>	<b>Taxable Assessed Value or Units</b>	Rates per \$1000 or per Unit	Tax Amount
County Tax - 2017	54,596,538	2.2	7,300.00	12.855235	93.84
Town Tax - 2017	609,801	10.4	7,300.00	5.099040	37.22
School Relevy					116.44
L.v. Fire Protection TOTAL	21,500	0.0	7,300.00	.696210	5.08
If 65 or over, and this is your pr	rimary residence, you may be				
eligible for a Sr. Citizen exemp	tion. You must apply by 3/1.				
For more information, call your	assessor at 716/307-3959				

Property description(s): 41 04 07

PENALTY SCHEDULE	Penaity/Interest	<u>Amount</u>	Total Due
Due By: 01/31/2017	0.00	252.58	252.58
02/28/2017	2.53	252.58	255.11
03/31/2017	5.05	252.58	257.63

TOTAL TAXES DUE

\$252.58

Apply For Third Party Notification By: 11/01/2017

### CHECK BOX [ ] AND RETURN ENTIRE BILL FOR RECEIPT

Bill No. 000870 2017 TOWN & COUNTY TAXES 046000 54.002-1-41 RECEIVER'S STUB Mansfield Town of: Pay By: 01/31/2017 **Bank Code** 0.00 252.58 252.58 School: Catt-LV Central 02/28/2017 2.53 252.58 255.11 Property Address: Dublin Rd (Off) TOTAL TAXES DUE 03/31/2017 5.05 252.58 257.63 \$252.58

Tills Edward F. 239 Watson Road Fairport, NY 14450



\* For Fiscal Year 01/01/2017 to 12/31/2017

\* Warrant Date 01/01/2017

Bill No. Sequence No.

000871

792

Page No. 1 of 1

### MAKE CHECKS PAYABLE TO:

Betty Jane Horning, Collector Town of Mansfield 7691 Toad Hollow Rd Little Valley, NY 14755 716-938-9360 716-257-9288

#### TO PAY IN PERSON

Monday 9:30AM-3:30PM Thursday 5PM-8PM Saturday 9AM-1PM At Mansfield Town Hall 7691 Toad Hollow Rd

Address: 6961 Hencoop Hollow Rd

046000

46.003-1-5

Town of: Mansfield Ellicottville Cent **School:** 

NYS Tax & Finance School District Code:

100.00

SWIS S/B/L ADDRESS & LEGAL DESCRIPTION & CK DIGIT

240 - Rural res Roll Sect. 1

Parcel Acreage: 107.11 0431

Account No.

**Bank Code** 

**Estimated State Aid:** 

CNTY 21,300,484

TOWN 143,891

PROPERTY TAXPAYER'S BILL OF RIGHTS

Timkey Paul D

Timkey Joanne B PO Box 751

Ellicottville, NY 14731

The Total Assessed Value of this property is:

311.200 The Uniform Percentage of Value used to establish assessments in your municipality was: The assessor estimates the Full Market Value of this property as of July 1, 2015 was: 311,200

If you feel your assessment is too high, you have the right to seek a reduction in the future. For further information, please talk to your assessor or go to www.cattco.org/real\_property. Please note that the period for filing complaints

on the above assessment has passed.

For more information, call your assessor at 716/307-3959

Value Tax Purpose Full Value Estimate Value Exemption Exemption Tax Purpose Full Value Estimate

PROPERTY TAXES <u>Taxing Purpose</u>	Total Tax Levy	% Change From <u>Prior Year</u>	Taxable Assessed Value or Units	Rates per \$1000 or per Unit	Tax Amount
County Tax - 2017	54,596,538	2.2	311,200.00	12.855235	4,000.55
Town Tax - 2017	609,801	10.4	311,200.00	5.099040	1,586.82
Evil Fire Protection TOTAL	24,291	0.0	311,200.00	.525293	163.47
If 65 or over, and this is your primary residence, you may be					
eligible for a Sr. Citizen exemption. You must apply by 3/1.					

Property description(s): 12 04 07

Penalty/Interest	<u>Amount</u>	Total Due
0.00	5,750.84	5,750.84
57.51	5,750.84	5,808.35
115.02	5,750.84	5,865.86
	<b>0.00</b> 57.51	0.00         5,750.84           57.51         5,750.84

TOTAL TAXES DUE

\$5,750.84

Apply For Third Party Notification By: 11/01/2017

### CHECK BOX [ ] AND RETURN ENTIRE BILL FOR RECEIPT

Bill No. 000871 2017 TOWN & COUNTY TAXES 046000 RECEIVER'S STUB 46.003-1-5 Mansfield Town of: Pay By: 01/31/2017 **Bank Code** 0.00 5,750.84 5,750.84 School: Ellicottville Cent 02/28/2017 57.51 5,750.84 5,808.35 Property Address: TOTAL TAXES DUE 6961 Hencoop Hollow Rd 03/31/2017 115.02 5,750.84 5,865.86 \$5,750.84

Timkey Paul D Timkey Joanne B PO Box 751 Ellicottville, NY 14731



\* For Fiscal Year 01/01/2017 to 12/31/2017

\* Warrant Date 01/01/2017

Bill No. Sequence No.

000872 793

Page No.

1 of 1

### MAKE CHECKS PAYABLE TO:

Betty Jane Horning, Collector Town of Mansfield 7691 Toad Hollow Rd Little Valley, NY 14755 716-938-9360 716-257-9288

#### TO PAY IN PERSON

Monday 9:30AM-3:30PM Thursday 5PM-8PM Saturday 9AM-1PM At Mansfield Town Hall 7691 Toad Hollow Rd

SWIS S/B/L ADDRESS & LEGAL DESCRIPTION & CK DIGIT

54.002-1-5 046000 Address: 8169 Skinner Rd Town of: Mansfield Catt-LV Central School:

NYS Tax & Finance School District Code:

260 - Seasonal res Roll Sect. 1 Parcel Acreage: 9.00

Account No.

**Bank Code** 

CNTY 21,300,484 **Estimated State Aid:** 

71.500

100.00

71.500

TOWN 143,891

PROPERTY TAXPAYER'S BILL OF RIGHTS

Tinnerman George

339 Broad St Salamanca, NY 14779

The Total Assessed Value of this property is:

For more information, call your assessor at 716/307-3959

The Uniform Percentage of Value used to establish assessments in your municipality was:

The assessor estimates the Full Market Value of this property as of July 1, 2015 was:

If you feel your assessment is too high, you have the right to seek a reduction in the future. For further information, please talk to your assessor or go to www.cattco.org/real\_property. Please note that the period for filing complaints on the above assessment has passed.

Value Tax Purpose Full Value Estimate Value Exemption Exemption Tax Purpose Full Value Estimate

PROPERTY TAXES Taxing Purpose		Total Tax Levy	% Change From <u>Prior Year</u>	Taxable Assessed Value or Units	Rates per \$1000 or per Unit	Tax Amount
County Tax - 2017		54,596,538	2.2	71,500.00	12.855235	919.15
Town Tax - 2017		609,801	10.4	71,500.00	5.099040	364.58
L.v. Fire Protection	TOTAL	21,500	0.0	71,500.00	.696210	49.78
If 65 or over, and this is your primary residence, you may be						
eligible for a Sr. Citizen exemption. You must apply by 3/1.						

Property description(s): 42 04 07 Ff 700.00

PENALTY SCHEDULE	Penalty/Interest	<b>Amount</b>	<b>Total Due</b>	
Due By: 01/31/2017	0.00	1,333.51	1,333.51	
02/28/2017	13.34	1,333.51	1,346.85	
03/31/2017	26.67	1,333.51	1,360.18	

TOTAL TAXES DUE

\$1,333.51

Apply For Third Party Notification By: 11/01/2017

### CHECK BOX [ ] AND RETURN ENTIRE BILL FOR RECEIPT

Bill No. 000872 2017 TOWN & COUNTY TAXES 046000 RECEIVER'S STUB 54.002-1-5 Mansfield Town of: Pay By: 01/31/2017 **Bank Code** 0.00 1.333.51 1.333.51 School: Catt-LV Central 02/28/2017 13.34 1,333.51 1,346.85 Property Address: 8169 Skinner Rd TOTAL TAXES DUE 03/31/2017 26.67 1,333.51 1,360.18 \$1,333.51

Tinnerman George 339 Broad St Salamanca, NY 14779



\* For Fiscal Year 01/01/2017 to 12/31/2017

Bill No. Sequence No.

000873 794

Page No.

1 of 1

\* Warrant Date 01/01/2017

### MAKE CHECKS PAYABLE TO:

Betty Jane Horning, Collector Town of Mansfield 7691 Toad Hollow Rd Little Valley, NY 14755 716-938-9360 716-257-9288

### TO PAY IN PERSON

Monday 9:30AM-3:30PM Thursday 5PM-8PM Saturday 9AM-1PM At Mansfield Town Hall 7691 Toad Hollow Rd

### SWIS S/B/L ADDRESS & LEGAL DESCRIPTION & CK DIGIT

45.002-1-13 046000 Address: 7326 Barse Rd Town of: Mansfield Catt-LV Central School:

NYS Tax & Finance School District Code:

63,400

100.00

63,400

270 - Mfg housing Roll Sect. 1

Parcel Acreage: 44.76

Account No.

**Bank Code** 

CNTY 21,300,484 **Estimated State Aid:** 

TOWN 143,891

PROPERTY TAXPAYER'S BILL OF RIGHTS

6048 Baer Řd Sanborn, NY 14132

Tipton Audy Michele

The Total Assessed Value of this property is:

The Uniform Percentage of Value used to establish assessments in your municipality was: The assessor estimates the Full Market Value of this property as of July 1, 2015 was:

If you feel your assessment is too high, you have the right to seek a reduction in the future. For further information, please talk to your assessor or go to www.cattco.org/real\_property. Please note that the period for filing complaints on the above assessment has passed.

Value Tax Purpose Full Value Estimate Value Exemption Exemption Tax Purpose Full Value Estimate

PROPERTY TAXE	<u>S</u>		% Change From	Taxable Assessed Value or Units	Rates per \$1000	
Taxing Purpose		Total Tax Levy	Prior Year	Tunuse Tablessed Value of Chills	or per Unit	Tax Amount
County Tax - 2017		54,596,538	2.2	63,400.00	12.855235	815.02
Town Tax - 2017		609,801	10.4	63,400.00	5.099040	323.28
Fire	TOTAL	55,000	1.0	63,400.00	1.249200	79.20
If 65 or over, and this is your primary residence, you may be						
eligible for a Sr. Citizen exemption. You must apply by 3/1.						
For more information, call your assessor at 716/307-3959						

Property description(s): 30 04 07

PENALTY SCHEDULE	Penalty/Interest	<u>Amount</u>	Total Due
Due By: 01/31/2017	0.00	1,217.50	1,217.50
02/28/2017	12.18	1,217.50	1,229.68
03/31/2017	24.35	1,217.50	1,241.85

TOTAL TAXES DUE

\$1,217.50

Apply For Third Party Notification By: 11/01/2017

### CHECK BOX [ ] AND RETURN ENTIRE BILL FOR RECEIPT

Bill No. 000873 2017 TOWN & COUNTY TAXES 046000 RECEIVER'S STUB 45.002-1-13 Mansfield Town of: Pay By: 01/31/2017 **Bank Code** 0.00 1.217.50 1.217.50 School: Catt-LV Central 02/28/2017 12.18 1,217.50 1,229.68 Property Address: 7326 Barse Rd TOTAL TAXES DUE 03/31/2017 24.35 1,217.50 1,241.85 \$1,217.50

Tipton Audy Michele 6048 Baer Rd Sanborn, NY 14132



\* For Fiscal Year 01/01/2017 to 12/31/2017

\* Warrant Date 01/01/2017

Bill No. Sequence No.

000874 795

Page No.

1 of 1

# MAKE CHECKS PAYABLE TO:

Betty Jane Horning, Collector Town of Mansfield 7691 Toad Hollow Rd Little Valley, NY 14755 716-938-9360 716-257-9288

#### TO PAY IN PERSON

Monday 9:30AM-3:30PM Thursday 5PM-8PM Saturday 9AM-1PM At Mansfield Town Hall 7691 Toad Hollow Rd

SWIS S/B/L ADDRESS & LEGAL DESCRIPTION & CK DIGIT

55.001-2-26 046000

Address: 7025 Nys Rte 242

Town of: Mansfield Ellicottville Cent School:

NYS Tax & Finance School District Code:

376,100

210 - 1 Family Res Roll Sect. 1

Parcel Acreage:

7.58

Account No.

**Bank Code** 

**Estimated State Aid:** 

CNTY 21,300,484

TOWN 143,891

PROPERTY TAXPAYER'S BILL OF RIGHTS

Abry Carla T

Tirone George Jr

70 Mountain Rd

Rochester, NY 14625

The Total Assessed Value of this property is:

For more information, call your assessor at 716/307-3959

The Uniform Percentage of Value used to establish assessments in your municipality was:

100.00 The assessor estimates the Full Market Value of this property as of July 1, 2015 was: 376,100 If you feel your assessment is too high, you have the right to seek a reduction in the future. For further information,

please talk to your assessor or go to www.cattco.org/real\_property. Please note that the period for filing complaints on the above assessment has passed.

Value Tax Purpose Full Value Estimate Value Exemption Exemption Tax Purpose Full Value Estimate

PROPERTY TAXES		% Change From	Taxable Assessed Value or Units	Rates per \$1000	
Taxing Purpose	Total Tax Levy	Prior Year		or per Unit	Tax Amount
County Tax - 2017	54,596,538	2.2	376,100.00	12.855235	4,834.85
Town Tax - 2017	609,801	10.4	376,100.00	5.099040	1,917.75
Evil Fire Protection TOTAL	24,291	0.0	376,100.00	.525293	197.56
If 65 or over, and this is your prima	ry residence, you may be				
eligible for a Sr. Citizen exemption. You must apply by 3/1.					

Property description(s): 25 04 07

Penaity/Interest	Amount	<u> 1 otai Due</u>
0.00	6,950.16	6,950.16
69.50	6,950.16	7,019.66
139.00	6,950.16	7,089.16
	<b>0.00</b> 69.50	<b>0.00 6,950.16</b> 69.50 6,950.16

TOTAL TAXES DUE

\$6,950.16

000874

55.001-2-26

Apply For Third Party Notification By: 11/01/2017

### CHECK BOX [ ] AND RETURN ENTIRE BILL FOR RECEIPT

2017 TOWN & COUNTY TAXES RECEIVER'S STUB Mansfield Town of: Pay By: 01/31/2017 0.00 School: Ellicottville Cent Property Address: 7025 Nys Rte 242

6.950.16 6.950.16 02/28/2017 69.50 6,950.16 7,019.66 03/31/2017 139.00 6,950.16 7,089.16

TOTAL TAXES DUE \$6,950.16

Bill No.

046000

**Bank Code** 

Tirone George Jr Abry Carla T 70 Mountain Rd Rochester, NY 14625



\* For Fiscal Year 01/01/2017 to 12/31/2017

\* Warrant Date 01/01/2017

Bill No. Sequence No. Page No.

000875 796

1 of 1

MAKE CHECKS PAYABLE TO:

Betty Jane Horning, Collector Town of Mansfield 7691 Toad Hollow Rd Little Valley, NY 14755 716-938-9360 716-257-9288

TO PAY IN PERSON

Monday 9:30AM-3:30PM Thursday 5PM-8PM Saturday 9AM-1PM At Mansfield Town Hall 7691 Toad Hollow Rd

TLH NY LLC

13365 W Hillsborough Ave

Tampa, FL 33635

# SWIS S/B/L ADDRESS & LEGAL DESCRIPTION & CK DIGIT

45.002-1-22 046000 Address: 7030 Barse Rd Town of: Mansfield Ellicottville Cent School:

NYS Tax & Finance School District Code:

260 - Seasonal res Roll Sect. 1

Parcel Acreage: 167.72 Account No. 0117

**Bank Code** 

CNTY 21,300,484 **Estimated State Aid:** 

107,000

100.00

107,000

TOWN 143,891

PROPERTY TAXPAYER'S BILL OF RIGHTS

The Total Assessed Value of this property is:

The Uniform Percentage of Value used to establish assessments in your municipality was: The assessor estimates the Full Market Value of this property as of July 1, 2015 was:

If you feel your assessment is too high, you have the right to seek a reduction in the future. For further information, please talk to your assessor or go to www.cattco.org/real\_property. Please note that the period for filing complaints

on the above assessment has passed.

For more information, call your assessor at 716/307-3959

Value Tax Purpose Full Value Estimate Value Exemption Exemption Tax Purpose Full Value Estimate

PROPERTY TAXES <u>Taxing Purpose</u>	<u>S</u>	Total Tax Levy	% Change From <u>Prior Year</u>	Taxable Assessed Value or Units	Rates per \$1000 or per Unit	Tax Amount
County Tax - 2017		54,596,538	2.2	107,000.00	12.855235	1,375.51
Town Tax - 2017		609,801	10.4	107,000.00	5.099040	545.60
Fire	TOTAL	55,000	1.0	107,000.00	1.249200	133.66
If 65 or over, and this	is your prima	ry residence, you may be				
eligible for a Sr. Citizen exemption. You must apply by 3/1.						

Property description(s): 29 04 07

PENALTY S	CHEDULE <u>I</u>	<u>Penalty/Interest</u>	<u>Amount</u>	Total Due
Due By: 01/	31/2017	0.00	2,054.77	2,054.77
02/	/28/2017	20.55	2,054.77	2,075.32
03/	/31/2017	41.10	2,054.77	2,095.87
			2,054.77	2,075

TOTAL TAXES DUE

\$2,054.77

Apply For Third Party Notification By: 11/01/2017

# CHECK BOX [ ] AND RETURN ENTIRE BILL FOR RECEIPT

Bill No. 000875 2017 TOWN & COUNTY TAXES 046000 RECEIVER'S STUB 45.002-1-22 Mansfield Town of: Pay By: 01/31/2017 **Bank Code** 0.00 2,054,77 2,054,77 School: Ellicottville Cent 02/28/2017 20.55 2,054.77 2,075.32 Property Address: 7030 Barse Rd TOTAL TAXES DUE 03/31/2017 41.10 2,054.77 2,095.87 \$2,054.77

TLH NY LLC 13365 W Hillsborough Ave Tampa, FL 33635



\* For Fiscal Year 01/01/2017 to 12/31/2017

MAKE CHECKS PAYABLE TO:

\* Warrant Date 01/01/2017

Bill No. Sequence No.

000880 797

Page No.

1 of 1

#### TO PAY IN PERSON

Betty Jane Horning, Collector Town of Mansfield 7691 Toad Hollow Rd Little Valley, NY 14755 716-938-9360 716-257-9288

Monday 9:30AM-3:30PM Thursday 5PM-8PM Saturday 9AM-1PM At Mansfield Town Hall 7691 Toad Hollow Rd

Tompkins Daniel C Tompkins Marilyn L 6348 Hencoop Hollow Rd Ellicottville, NY 14731

# SWIS S/B/L ADDRESS & LEGAL DESCRIPTION & CK DIGIT

55.001-2-7.1 046000

Address: 6348 Hencoop Hollow Rd

Town of: Mansfield Ellicottville Cent School:

NYS Tax & Finance School District Code:

340,000

100.00

340,000

210 - 1 Family Res Roll Sect. 1 **Parcel Dimensions:** 

235.00 X 331.28

Account No.

**Bank Code** 

**Estimated State Aid:** 

CNTY 21,300,484

TOWN 143,891

PROPERTY TAXPAYER'S BILL OF RIGHTS

The Total Assessed Value of this property is:

The Uniform Percentage of Value used to establish assessments in your municipality was: The assessor estimates the Full Market Value of this property as of July 1, 2015 was:

If you feel your assessment is too high, you have the right to seek a reduction in the future. For further information, please talk to your assessor or go to www.cattco.org/real\_property. Please note that the period for filing complaints

on the above assessment has passed.

Value Tax Purpose Full Value Estimate Exemption Exemption Value Tax Purpose Full Value Estimate Vet Com Ct 20,000 COUNTY/TOWN 20,000 Vet Dis Ct 40.000 COUNTY/TOWN 40,000

PROPERTY TAXES Taxing Purpose	Total Tax Levy	% Change From Prior Year	Taxable Assessed Value or Units	Rates per \$1000 or per Unit	Tax Amount
Taxing Tur posc	Total Tax Levy	11101 Icai		or per cint	1 ax Amount
County Tax - 2017	54,596,538	2.2	280,000.00	12.855235	3,599.47
Town Tax - 2017	609,801	10.4	280,000.00	5.099040	1,427.73
Evil Fire Protection TOTAL	24,291	0.0	340,000.00	.525293	178.60
If 65 or over, and this is your primary residence, you may be					
eligible for a Sr. Citizen exemption. You must apply by 3/1.					
For more information, call your	assessor at 716/307-3959				

Property description(s): 02 04 07

PENALTY SCHEDULE	Penalty/Interest	<u>Amount</u>	Total Due	
Due By: 01/31/2017	0.00	5,205.80	5,205.80	
02/28/2017	52.06	5,205.80	5,257.86	
03/31/2017	104.12	5,205.80	5,309,92	

TOTAL TAXES DUE

\$5,205.80

Apply For Third Party Notification By: 11/01/2017

### CHECK BOX [ ] AND RETURN ENTIRE BILL FOR RECEIPT

Bill No. 000880 2017 TOWN & COUNTY TAXES 046000 55.001-2-7.1 RECEIVER'S STUB Mansfield Town of: Pay By: 01/31/2017 **Bank Code** 0.00 5.205.80 5,205.80 School: Ellicottville Cent 02/28/2017 52.06 5,205.80 5,257.86 Property Address: TOTAL TAXES DUE 6348 Hencoop Hollow Rd 03/31/2017 104.12 5,205.80 5,309.92 \$5,205.80

Tompkins Daniel C Tompkins Marilyn L 6348 Hencoop Hollow Rd Ellicottville, NY 14731



\* For Fiscal Year 01/01/2017 to 12/31/2017

\* Warrant Date 01/01/2017

Bill No. Sequence No.

000881 798 1 of 1

Page No.

#### MAKE CHECKS PAYABLE TO:

Betty Jane Horning, Collector Town of Mansfield 7691 Toad Hollow Rd Little Valley, NY 14755 716-938-9360 716-257-9288

#### TO PAY IN PERSON

Monday 9:30AM-3:30PM Thursday 5PM-8PM Saturday 9AM-1PM At Mansfield Town Hall 7691 Toad Hollow Rd

# SWIS S/B/L ADDRESS & LEGAL DESCRIPTION & CK DIGIT

55.001-1-3.2 046000 Address: Windsor Rd Town of: Mansfield Ellicottville Cent School:

NYS Tax & Finance School District Code:

21.300

100.00

21.300

314 - Rural vac<10 Roll Sect. 1

Parcel Acreage: 4.41

Account No.

**Bank Code** 

**Estimated State Aid:** 

CNTY 21,300,484

TOWN 143,891

PROPERTY TAXPAYER'S BILL OF RIGHTS

**Tompkins Donald** 

Tompkins Kathleen 5897 Lakecrest Dr

Lakeview, NY 14085

The Total Assessed Value of this property is:

For more information, call your assessor at 716/307-3959

The Uniform Percentage of Value used to establish assessments in your municipality was: The assessor estimates the Full Market Value of this property as of July 1, 2015 was:

If you feel your assessment is too high, you have the right to seek a reduction in the future. For further information, please talk to your assessor or go to www.cattco.org/real\_property. Please note that the period for filing complaints on the above assessment has passed.

Value Tax Purpose Full Value Estimate Value Exemption Exemption Tax Purpose Full Value Estimate

PROPERTY TAXES  Taxing Purpose	Total Tax Levy	% Change From <u>Prior Year</u>	Taxable Assessed Value or Units	Rates per \$1000 or per Unit	Tax Amount
County Tax - 2017	54,596,538	2.2	21,300.00	12.855235	273.82
Town Tax - 2017	609,801	10.4	21,300.00	5.099040	108.61
L.v. Fire Protection TO	TAL 21,500	0.0	21,300.00	.696210	14.83
If 65 or over, and this is yo	ur primary residence, you may be				
eligible for a Sr. Citizen ex	emption You must apply by 3/1				

Property description(s): 18 04 07

Penalty/Interest	<u>Amount</u>	Total Due
0.00	397.26	397.26
3.97	397.26	401.23
7.95	397.26	405.21
	<b>0.00</b> 3.97	0.00         397.26           3.97         397.26

TOTAL TAXES DUE

\$397.26

Apply For Third Party Notification By: 11/01/2017

### CHECK BOX [ ] AND RETURN ENTIRE BILL FOR RECEIPT

Bill No. 000881 2017 TOWN & COUNTY TAXES 046000 55.001-1-3.2 RECEIVER'S STUB Mansfield Town of: Pay By: 01/31/2017 **Bank Code** 0.00 397.26 397.26 School: Ellicottville Cent 02/28/2017 3.97 397.26 401.23 Property Address: Windsor Rd TOTAL TAXES DUE 03/31/2017 7.95 397.26 405.21 \$397.26

Tompkins Donald Tompkins Kathleen 5897 Lakecrest Dr Lakeview, NY 14085



\* For Fiscal Year 01/01/2017 to 12/31/2017

\* Warrant Date 01/01/2017

Bill No. Sequence No.

000884 799

Page No. 1 of 1

# MAKE CHECKS PAYABLE TO:

Betty Jane Horning, Collector Town of Mansfield 7691 Toad Hollow Rd Little Valley, NY 14755 716-938-9360 716-257-9288

#### TO PAY IN PERSON

Monday 9:30AM-3:30PM Thursday 5PM-8PM Saturday 9AM-1PM At Mansfield Town Hall 7691 Toad Hollow Rd

Tripi Paul R Tripi Phyllis 43 Balbach Dr

Cheektowaga, NY 14225

# SWIS S/B/L ADDRESS & LEGAL DESCRIPTION & CK DIGIT

45.018-1-33 046000

Address: 6688 Toad Hollow Rd

Town of: Mansfield Catt-LV Central School:

NYS Tax & Finance School District Code:

270 - Mfg housing Roll Sect. 1

5.90

Parcel Acreage: Account No.

**Bank Code** 

CNTY 21,300,484 **Estimated State Aid:** 

29,500

TOWN 143,891

PROPERTY TAXPAYER'S BILL OF RIGHTS

The Total Assessed Value of this property is:

The Uniform Percentage of Value used to establish assessments in your municipality was: 100.00 The assessor estimates the Full Market Value of this property as of July 1, 2015 was: 29,500

If you feel your assessment is too high, you have the right to seek a reduction in the future. For further information, please talk to your assessor or go to www.cattco.org/real\_property. Please note that the period for filing complaints

on the above assessment has passed.

For more information, call your assessor at 716/307-3959

Value Tax Purpose Full Value Estimate Value Exemption Exemption Tax Purpose Full Value Estimate

PROPERTY TAXES		% Change From	Taxable Assessed Value or Units	Rates per \$1000	
Taxing Purpose	Total Tax Levy	Prior Year	Tunus 1255esseu Vuite 62 Cinus	or per Unit	Tax Amount
County Tax - 2017	54,596,538	2.2	29,500.00	12.855235	379.23
Town Tax - 2017	609,801	10.4	29,500.00	5.099040	150.42
L.v. Fire Protection TOTA	L 21,500	0.0	29,500.00	.696210	20.54
If 65 or over, and this is your	primary residence, you may be				
eligible for a Sr. Citizen exem	nption. You must apply by 3/1.				

Property description(s): 59 04 07 Indian Village Sub Div

PENALTY S	SCHEDULE	Penaity/Interest	Amount	Total Due
Due By: 01	/31/2017	0.00	550.19	550.19
02	/28/2017	5.50	550.19	555.69
03.	/31/2017	11.00	550.19	561.19

TOTAL TAXES DUE

\$550.19

Apply For Third Party Notification By: 11/01/2017

### CHECK BOX [ ] AND RETURN ENTIRE BILL FOR RECEIPT

Bill No. 000884 2017 TOWN & COUNTY TAXES 046000 RECEIVER'S STUB 45.018-1-33 Mansfield Town of: Pay By: 01/31/2017 **Bank Code** 0.00 550.19 550.19 School: Catt-LV Central 02/28/2017 5.50 550.19 555.69 Property Address: 6688 Toad Hollow Rd TOTAL TAXES DUE 03/31/2017 550.19 561.19 11.00 \$550.19

Tripi Paul R Tripi Phyllis 43 Balbach Dr Cheektowaga, NY 14225



\* For Fiscal Year 01/01/2017 to 12/31/2017

\* Warrant Date 01/01/2017

Bill No. Sequence No.

000885 800

1 of 1

Page No.

MAKE CHECKS PAYABLE TO:

Betty Jane Horning, Collector Town of Mansfield 7691 Toad Hollow Rd

Little Valley, NY 14755 716-938-9360 716-257-9288

> Tullett Craig A Tullett Lisa M 262 Royal Albert Ct Oakville, ON, Canada L6H 3A7

TO PAY IN PERSON

Monday 9:30AM-3:30PM Thursday 5PM-8PM Saturday 9AM-1PM At Mansfield Town Hall 7691 Toad Hollow Rd

SWIS S/B/L ADDRESS & LEGAL DESCRIPTION & CK DIGIT

55.001-2-24 046000

Address: 6325 Hencoop Hollow Rd

Town of: Mansfield Ellicottville Cent School:

NYS Tax & Finance School District Code:

210 - 1 Family Res Roll Sect. 1 **Parcel Dimensions:** 360.00 X 185.00

Account No.

**Bank Code** 

CNTY 21,300,484 **Estimated State Aid:** 

TOWN 143,891

PROPERTY TAXPAYER'S BILL OF RIGHTS The Total Assessed Value of this property is:

223,500 The Uniform Percentage of Value used to establish assessments in your municipality was: 100.00 The assessor estimates the Full Market Value of this property as of July 1, 2015 was: 223,500

If you feel your assessment is too high, you have the right to seek a reduction in the future. For further information, please talk to your assessor or go to www.cattco.org/real\_property. Please note that the period for filing complaints

on the above assessment has passed.

For more information, call your assessor at 716/307-3959

Value Tax Purpose Full Value Estimate Value Exemption Exemption Tax Purpose Full Value Estimate

PROPERTY TAXES <u>Taxing Purpose</u>	Total Tax Levy	% Change From <u>Prior Year</u>	Taxable Assessed Value or Units	Rates per \$1000 or per Unit	Tax Amount
County Tax - 2017	54,596,538	2.2	223,500.00	12.855235	2,873.15
Town Tax - 2017	609,801	10.4	223,500.00	5.099040	1,139.64
Evil Fire Protection TOTAL	24,291	0.0	223,500.00	.525293	117.40
If 65 or over, and this is your primar	ry residence, you may be				
eligible for a Sr. Citizen exemption. You must apply by 3/1.					

Property description(s): 02 04 07

PENALTY SCHI	EDULE <u>Penalty/Inte</u>	erest Amount	Total Due
Due By: 01/31/20	0.00	0 4,130.19	4,130.19
02/28/20	017 41.30	0 4,130.19	4,171.49
03/31/20	017 82.60	9 4,130.19	4,212.79

TOTAL TAXES DUE

\$4,130.19

Apply For Third Party Notification By: 11/01/2017

### CHECK BOX [ ] AND RETURN ENTIRE BILL FOR RECEIPT

Bill No. 000885 2017 TOWN & COUNTY TAXES 046000 RECEIVER'S STUB 55.001-2-24 Mansfield Town of: Pay By: 01/31/2017 **Bank Code** 0.00 4.130.19 4.130.19 School: Ellicottville Cent 02/28/2017 41.30 4,130.19 4,171.49 Property Address: TOTAL TAXES DUE 6325 Hencoop Hollow Rd 03/31/2017 82.60 4,130.19 4,212.79 \$4,130.19

Tullett Craig A Tullett Lisa M 262 Royal Albert Ct Oakville, ON, Canada L6H 3A7



\* For Fiscal Year 01/01/2017 to 12/31/2017

\* Warrant Date 01/01/2017

Bill No. Sequence No. Page No.

000886 801

1 of 1

MAKE CHECKS PAYABLE TO:

Betty Jane Horning, Collector

716-938-9360 716-257-9288

Town of Mansfield

7691 Toad Hollow Rd

Little Valley, NY 14755

TO PAY IN PERSON

Monday 9:30AM-3:30PM Thursday 5PM-8PM Saturday 9AM-1PM At Mansfield Town Hall

7691 Toad Hollow Rd

Turco Sam Turco Mary 32 Hoover Pkwy

Lockport, NY 14094-5734

SWIS S/B/L ADDRESS & LEGAL DESCRIPTION & CK DIGIT

55.001-1-10.8 046000

Address: 7344 Nys Rte 242

Town of: Mansfield Ellicottville Cent School:

NYS Tax & Finance School District Code:

260 - Seasonal res Roll Sect. 1

14.02

Parcel Acreage:

Account No. 0668

**Bank Code** 

CNTY 21,300,484 **Estimated State Aid:** 69,000

TOWN 143,891

The Total Assessed Value of this property is:

PROPERTY TAXPAYER'S BILL OF RIGHTS

The Uniform Percentage of Value used to establish assessments in your municipality was: 100.00 The assessor estimates the Full Market Value of this property as of July 1, 2015 was: 69,000

If you feel your assessment is too high, you have the right to seek a reduction in the future. For further information, please talk to your assessor or go to www.cattco.org/real\_property. Please note that the period for filing complaints

on the above assessment has passed.

For more information, call your assessor at 716/307-3959

Value Tax Purpose Full Value Estimate Value Exemption Exemption Tax Purpose Full Value Estimate

PROPERTY TAXES		% Change From	Taxable Assessed Value or Units	Rates per \$1000			
Taxing Purpose	Total Tax Levy	Prior Year		or per Unit	Tax Amount		
County Tax - 2017	54,596,538	2.2	69,000.00	12.855235	887.01		
Town Tax - 2017	609,801	10.4	69,000.00	5.099040	351.83		
L.v. Fire Protection TOTAL	21,500	0.0	69,000.00	.696210	48.04		
If 65 or over, and this is your primary residence, you may be							
eligible for a Sr. Citizen exemption. You must apply by 3/1.							

Property description(s): 09 04 07

Penalty/Interest	<u>Amount</u>	Total Due
0.00	1,286.88	1,286.88
12.87	1,286.88	1,299.75
25.74	1,286.88	1,312.62
	<b>0.00</b> 12.87	0.00         1,286.88           12.87         1,286.88

TOTAL TAXES DUE

\$1,286.88

Apply For Third Party Notification By: 11/01/2017

### CHECK BOX [ ] AND RETURN ENTIRE BILL FOR RECEIPT

Bill No. 000886 2017 TOWN & COUNTY TAXES 046000 55.001-1-10.8 RECEIVER'S STUB Mansfield Town of: Pay By: 01/31/2017 **Bank Code** 0.00 1.286.88 1.286.88 School: Ellicottville Cent 02/28/2017 12.87 1,286.88 1,299.75 Property Address: TOTAL TAXES DUE 7344 Nys Rte 242 03/31/2017 25.74 1,286.88 1,312.62 \$1,286.88

Turco Sam Turco Mary 32 Hoover Pkwy Lockport, NY 14094-5734



\* For Fiscal Year 01/01/2017 to 12/31/2017

\* Warrant Date 01/01/2017

Bill No. Sequence No.

000887 802 1 of 1

Page No.

# MAKE CHECKS PAYABLE TO:

Betty Jane Horning, Collector Town of Mansfield 7691 Toad Hollow Rd Little Valley, NY 14755 716-938-9360 716-257-9288

#### TO PAY IN PERSON

Monday 9:30AM-3:30PM Thursday 5PM-8PM Saturday 9AM-1PM At Mansfield Town Hall 7691 Toad Hollow Rd

# SWIS S/B/L ADDRESS & LEGAL DESCRIPTION & CK DIGIT

45.003-1-23 046000

Address: 6775 W Hill Rd (Off)

Town of: Mansfield Catt-LV Central School:

NYS Tax & Finance School District Code:

260 - Seasonal res Roll Sect. 1

5.00

Parcel Acreage:

Account No.

**Bank Code** 

CNTY 21,300,484 **Estimated State Aid:** 20,000

100.00

20,000

TOWN 143,891

PROPERTY TAXPAYER'S BILL OF RIGHTS

Twardowski Richard A

Twardowski Delores 26 Marion Ave

Buffalo, NY 14207

The Total Assessed Value of this property is:

The Uniform Percentage of Value used to establish assessments in your municipality was: The assessor estimates the Full Market Value of this property as of July 1, 2015 was:

If you feel your assessment is too high, you have the right to seek a reduction in the future. For further information, please talk to your assessor or go to www.cattco.org/real\_property. Please note that the period for filing complaints

on the above assessment has passed.

For more information, call your assessor at 716/307-3959

Value Tax Purpose Full Value Estimate Value Exemption Exemption Tax Purpose Full Value Estimate

PROPERTY TAXES <u>Taxing Purpose</u>	Total Tax Levy	% Change From <u>Prior Year</u>	Taxable Assessed Value or Units	Rates per \$1000 or per Unit	Tax Amount		
County Tax - 2017	54,596,538	2.2	20,000.00	12.855235	257.10		
Town Tax - 2017	609,801	10.4	20,000.00	5.099040	101.98		
L.v. Fire Protection TOTA	AL 21,500	0.0	20,000.00	.696210	13.92		
If 65 or over, and this is your primary residence, you may be							
eligible for a Sr. Citizen exemption. You must apply by 3/1.							

Property description(s): 68 04 07

Penalty/Interest	<u>Amount</u>	Total Due
0.00	373.00	373.00
3.73	373.00	376.73
7.46	373.00	380.46
	<b>0.00</b> 3.73	0.00     373.00       3.73     373.00

TOTAL TAXES DUE

\$373.00

Apply For Third Party Notification By: 11/01/2017

CHECK BOX [ ] AND RETURN ENTIRE BILL FOR RECEIPT

Bill No. 2017 TOWN & COUNTY TAXES 000887 046000 RECEIVER'S STUB 45.003-1-23 Mansfield Town of: Pay By: 01/31/2017 **Bank Code** 0.00 373.00 373.00 School: Catt-LV Central 02/28/2017 3.73 373.00 376.73 Property Address: 6775 W Hill Rd (Off) TOTAL TAXES DUE 03/31/2017 7.46 373.00 380.46 \$373.00

Twardowski Richard A Twardowski Delores 26 Marion Ave Buffalo, NY 14207



\* For Fiscal Year 01/01/2017 to 12/31/2017

\* Warrant Date 01/01/2017

Bill No. Sequence No.

Page No.

SWIS S/B/L ADDRESS & LEGAL DESCRIPTION & CK DIGIT

80.78

#### MAKE CHECKS PAYABLE TO:

Betty Jane Horning, Collector Town of Mansfield 7691 Toad Hollow Rd Little Valley, NY 14755 716-938-9360 716-257-9288

### TO PAY IN PERSON

Monday 9:30AM-3:30PM Thursday 5PM-8PM Saturday 9AM-1PM At Mansfield Town Hall 7691 Toad Hollow Rd

46.001-1-26.1 046000

Address: 7253 Ellicottville-Maples Rd

Town of: Mansfield Ellicottville Cent **School:** 

NYS Tax & Finance School District Code:

240 - Rural res Roll Sect. 1

Parcel Acreage: Account No. 0288

**Bank Code** 

**Estimated State Aid:** 

CNTY 21,300,484

TOWN 143,891

PROPERTY TAXPAYER'S BILL OF RIGHTS

Unified Credit

Levin Peter L Attn: Judith Grundy

730 Parkside Ave

Buffalo, NY 14216

The Total Assessed Value of this property is:

90,000 The Uniform Percentage of Value used to establish assessments in your municipality was: 100.00 The assessor estimates the Full Market Value of this property as of July 1, 2015 was: 90,000

If you feel your assessment is too high, you have the right to seek a reduction in the future. For further information, please talk to your assessor or go to www.cattco.org/real\_property. Please note that the period for filing complaints

on the above assessment has passed.

For more information, call your assessor at 716/307-3959

Value Tax Purpose Full Value Estimate Value Exemption Exemption Tax Purpose Full Value Estimate

PROPERTY TAXE Taxing Purpose	<u> </u>	Total Tax Levy	% Change From <u>Prior Year</u>	Taxable Assessed Value or Units	Rates per \$1000 or per Unit	Tax Amount
County Tax - 2017		54,596,538	2.2	90,000.00	12.855235	1,156.97
Town Tax - 2017		609,801	10.4	90,000.00	5.099040	458.91
Fire	TOTAL	55,000	1.0	90,000.00	1.249200	112.43
If 65 or over, and this is your primary residence, you may be						
eligible for a Sr. Citizen exemption. You must apply by 3/1.						

Property description(s): 21 04 07

PENALTY SCHEDULE	Penalty/Interest	<b>Amount</b>	<b>Total Due</b>
Due By: 01/31/2017	0.00	1,728.31	1,728.31
02/28/2017	17.28	1,728.31	1,745.59
03/31/2017	34.57	1.728.31	1.762.88

TOTAL TAXES DUE

\$1,728.31

Apply For Third Party Notification By: 11/01/2017

### CHECK BOX [ ] AND RETURN ENTIRE BILL FOR RECEIPT

Bill No. 000889 2017 TOWN & COUNTY TAXES 046000 46.001-1-26.1 RECEIVER'S STUB Mansfield Town of: Pay By: 01/31/2017 **Bank Code** 0.00 1,728.31 1.728.31 School: Ellicottville Cent 02/28/2017 17.28 1,728.31 1,745.59 Property Address: 7253 Ellicottville-Maples Rd TOTAL TAXES DUE 03/31/2017 34.57 1,728.31 1,762.88 \$1,728.31

**Unified Credit** Levin Peter L Attn: Judith Grundy 730 Parkside Ave Buffalo, NY 14216



\* For Fiscal Year 01/01/2017 to 12/31/2017

\* Warrant Date 01/01/2017

Bill No. Sequence No. 000890 804 1 of 1

Page No.

### MAKE CHECKS PAYABLE TO:

Betty Jane Horning, Collector Town of Mansfield 7691 Toad Hollow Rd Little Valley, NY 14755 716-938-9360 716-257-9288

#### TO PAY IN PERSON

Monday 9:30AM-3:30PM Thursday 5PM-8PM Saturday 9AM-1PM At Mansfield Town Hall 7691 Toad Hollow Rd

# SWIS S/B/L ADDRESS & LEGAL DESCRIPTION & CK DIGIT

046000 46.001-1-26.2

**Address:** 7303 Ellicottville-Maples Rd

**Town of:** Mansfield **School:** Ellicottville Cent

**NYS Tax & Finance School District Code:** 

210 - 1 Family Res Roll Sect. 1

1.22

Parcel Acreage:

Account No. 0884

Bank Code

**Estimated State Aid:** CNTY 21,300,484

152,000

100.00

152,000

TOWN 143,891

PROPERTY TAXPAYER'S BILL OF RIGHTS

Unified Credit

Levin Peter L Attn: Judith Grundy

730 Parkside Ave

Buffalo, NY 14216

The Total Assessed Value of this property is:

The **Uniform Percentage of Value** used to establish assessments in your municipality was:

The assessor estimates the **Full Market Value** of this property **as of July 1, 2015 was:** 

If you feel your assessment is too high, you have the right to seek a reduction in the future. For further information, please talk to your assessor or go to www.cattco.org/real\_property. Please note that the period for filing complaints

on the above assessment has passed.

<b>Exemption</b>	<u>Value</u>	Tax Purpose	Full Value Estimate	<b>Exemption</b>	Value	Tax Purpose	Full Value Estimate
------------------	--------------	-------------	---------------------	------------------	-------	-------------	---------------------

PROPERTY TAXES Taxing Purpose	<u>S</u>	Total Tax Levy	% Change From Prior Year	<b>Taxable Assessed Value or Units</b>	Rates per \$1000 or per Unit	Tax Amount
		<del></del>				
County Tax - 2017		54,596,538	2.2	152,000.00	12.855235	1,954.00
Town Tax - 2017		609,801	10.4	152,000.00	5.099040	775.05
Fire	TOTAL	55,000	1.0	152,000.00	1.249200	189.88
If 65 or over, and this is your primary residence, you may be						
eligible for a Sr. Citizen exemption. You must apply by 3/1.						
For more information, call your assessor at 716/307-3959						

Property description(s): 21 04 07

Penaity/Interest	Amount	<u> 1 otal Due</u>
0.00	2,918.93	2,918.93
29.19	2,918.93	2,948.12
58.38	2,918.93	2,977.31
	<b>0.00</b> 29.19	0.00         2,918.93           29.19         2,918.93

TOTAL TAXES DUE

\$2,918.93

Apply For Third Party Notification By: 11/01/2017

Taxes paid by \_\_\_\_\_CA CF

### CHECK BOX [ ] AND RETURN ENTIRE BILL FOR RECEIPT

Bill No. 000890 2017 TOWN & COUNTY TAXES 046000 46.001-1-26.2 RECEIVER'S STUB Mansfield Town of: Pay By: 01/31/2017 **Bank Code** 0.00 2,918.93 2,918,93 School: Ellicottville Cent 02/28/2017 29.19 2,918.93 2,948.12 Property Address: TOTAL TAXES DUE 7303 Ellicottville-Maples Rd 03/31/2017 58.38 2,918.93 2,977.31 \$2,918.93

Unified Credit Levin Peter L Attn: Judith Grundy 730 Parkside Ave Buffalo, NY 14216



\* For Fiscal Year 01/01/2017 to 12/31/2017

\* Warrant Date 01/01/2017

Bill No. Sequence No.

Page No.

000891 805

1 of 1

SWIS S/B/L ADDRESS & LEGAL DESCRIPTION & CK DIGIT

46.001-1-28.2

Mansfield

MAKE CHECKS PAYABLE TO:

Betty Jane Horning, Collector Town of Mansfield 7691 Toad Hollow Rd Little Valley, NY 14755 716-938-9360 716-257-9288

TO PAY IN PERSON Monday 9:30AM-3:30PM Thursday 5PM-8PM Saturday 9AM-1PM At Mansfield Town Hall 7691 Toad Hollow Rd

Ellicottville Cent School: NYS Tax & Finance School District Code:

13.300

100.00

13.300

314 - Rural vac<10 Roll Sect. 1 3.20

Ellicottville-Maples Rd

Parcel Acreage: Account No.

**Estimated State Aid:** 

**Bank Code** 

046000

Address:

Town of:

CNTY 21,300,484

TOWN 143,891

Levin-Grundy Judith 357 Pennsylvania St Buffalo, NY 14201

Unified Credit Trust

PROPERTY TAXPAYER'S BILL OF RIGHTS

The Total Assessed Value of this property is:

The Uniform Percentage of Value used to establish assessments in your municipality was: The assessor estimates the Full Market Value of this property as of July 1, 2015 was:

If you feel your assessment is too high, you have the right to seek a reduction in the future. For further information, please talk to your assessor or go to www.cattco.org/real\_property. Please note that the period for filing complaints on the above assessment has passed.

Value Tax Purpose Full Value Estimate Value Exemption Exemption Tax Purpose Full Value Estimate

PROPERTY TAXES		% Change From	Taxable Assessed Value or Units	Rates per \$1000		
Taxing Purpose	Total Tax Levy	Prior Year		or per Unit	Tax Amount	
County Tax - 2017	54,596,538	2.2	13,300.00	12.855235	170.97	
Town Tax - 2017	609,801	10.4	13,300.00	5.099040	67.82	
Fire TOTAL	55,000	1.0	13,300.00	1.249200	16.61	
If 65 or over, and this is your primary residence, you may be						
eligible for a Sr. Citizen exemption. You must apply by 3/1.						
For more information, call your assessor at 716/307-3959						

Ff 440.0 Property description(s): 22 04 07

PENALTY SCHEDULE	Penalty/Interest	<b>Amount</b>	<b>Total Due</b>	
Due By: 01/31/2017	0.00	255.40	255.40	
02/28/2017	2.55	255.40	257.95	
03/31/2017	5.11	255.40	260.51	

TOTAL TAXES DUE

\$255,40

Apply For Third Party Notification By: 11/01/2017

### CHECK BOX [ ] AND RETURN ENTIRE BILL FOR RECEIPT

Bill No. 000891 2017 TOWN & COUNTY TAXES 046000 46.001-1-28.2 RECEIVER'S STUB Mansfield Town of: Pay By: 01/31/2017 **Bank Code** 0.00 255.40 255.40 School: Ellicottville Cent 02/28/2017 2.55 255.40 257.95 Property Address: TOTAL TAXES DUE Ellicottville-Maples Rd 03/31/2017 255.40 260.51 5.11 \$255.40

Unified Credit Trust Levin-Grundy Judith 357 Pennsylvania St Buffalo, NY 14201



\* For Fiscal Year 01/01/2017 to 12/31/2017

\* Warrant Date 01/01/2017

Bill No. Sequence No. Page No.

000893 806

1 of 1

# MAKE CHECKS PAYABLE TO:

Betty Jane Horning, Collector Town of Mansfield 7691 Toad Hollow Rd Little Valley, NY 14755 716-938-9360 716-257-9288

#### TO PAY IN PERSON

Monday 9:30AM-3:30PM Thursday 5PM-8PM Saturday 9AM-1PM At Mansfield Town Hall 7691 Toad Hollow Rd

SWIS S/B/L ADDRESS & LEGAL DESCRIPTION & CK DIGIT

36.004-1-29.9 046000 Address: California Hill Rd Town of: Mansfield Catt-LV Central School:

NYS Tax & Finance School District Code:

42,500

100.00

42,500

323 - Vacant rural Roll Sect. 1 32.65

Parcel Acreage: Account No.

**Estimated State Aid:** 

**Bank Code** 

CNTY 21,300,484 TOWN 143,891

Worthington, MA 01098

PROPERTY TAXPAYER'S BILL OF RIGHTS

PO Box 592

Vacanti Thomas L

The Total Assessed Value of this property is:

The Uniform Percentage of Value used to establish assessments in your municipality was:

The assessor estimates the Full Market Value of this property as of July 1, 2015 was:

If you feel your assessment is too high, you have the right to seek a reduction in the future. For further information, please talk to your assessor or go to www.cattco.org/real\_property. Please note that the period for filing complaints on the above assessment has passed.

Value Tax Purpose Full Value Estimate Value Exemption Exemption Tax Purpose Full Value Estimate

PROPERTY TAXE	<u>S</u>		% Change From	Taxable Assessed Value or Units	Rates per \$1000	
Taxing Purpose		Total Tax Levy	Prior Year	Tunuse Tablessed Value of Chills	or per Unit	Tax Amount
County Tax - 2017		54,596,538	2.2	42,500.00	12.855235	546.35
Town Tax - 2017		609,801	10.4	42,500.00	5.099040	216.71
Fire	TOTAL	55,000	1.0	42,500.00	1.249200	53.09
If 65 or over, and this is your primary residence, you may be						
eligible for a Sr. Citizen exemption. You must apply by 3/1.						
For more information, call your assessor at 716/307-3959						

Property description(s): 38,39 04 07

PENALTY SCHEDU	LE <u>Penaity/Interest</u>	<u>Amount</u>	Total Due
Due By: 01/31/2017	0.00	816.15	816.15
02/28/2017	8.16	816.15	824.31
03/31/2017	16.32	816.15	832.47

TOTAL TAXES DUE

\$816.15

Apply For Third Party Notification By: 11/01/2017

### CHECK BOX [ ] AND RETURN ENTIRE BILL FOR RECEIPT

Bill No. 000893 2017 TOWN & COUNTY TAXES 046000 36.004-1-29.9 RECEIVER'S STUB Mansfield Town of: Pay By: 01/31/2017 **Bank Code** 0.00 816.15 816.15 School: Catt-LV Central 02/28/2017 8.16 816.15 824.31 Property Address: California Hill Rd TOTAL TAXES DUE 03/31/2017 832.47 16.32 816.15 \$816.15

Vacanti Thomas L PO Box 592 Worthington, MA 01098



\* For Fiscal Year 01/01/2017 to 12/31/2017

\* Warrant Date 01/01/2017

Bill No. Sequence No.

000894

Page No.

807

1 of 1

#### MAKE CHECKS PAYABLE TO:

Betty Jane Horning, Collector Town of Mansfield 7691 Toad Hollow Rd Little Valley, NY 14755 716-938-9360 716-257-9288

#### TO PAY IN PERSON

Monday 9:30AM-3:30PM Thursday 5PM-8PM Saturday 9AM-1PM At Mansfield Town Hall 7691 Toad Hollow Rd

# SWIS S/B/L ADDRESS & LEGAL DESCRIPTION & CK DIGIT

55.001-1-9 046000

Address: 7292 Windsor Rd

Town of: Mansfield Ellicottville Cent School:

NYS Tax & Finance School District Code:

270,000

100.00

270,000

210 - 1 Family Res Roll Sect. 1

1.62

Parcel Acreage:

Account No.

**Bank Code** 

**Estimated State Aid:** 

CNTY 21,300,484

TOWN 143,891

PROPERTY TAXPAYER'S BILL OF RIGHTS

PO Box 1845

Van De Wall Laura L

Ellicottville, NY 14731

The Total Assessed Value of this property is:

The Uniform Percentage of Value used to establish assessments in your municipality was: The assessor estimates the Full Market Value of this property as of July 1, 2015 was:

If you feel your assessment is too high, you have the right to seek a reduction in the future. For further information, please talk to your assessor or go to www.cattco.org/real\_property. Please note that the period for filing complaints

on the above assessment has passed.

For more information, call your assessor at 716/307-3959

Value Tax Purpose Full Value Estimate Value Exemption Exemption Tax Purpose Full Value Estimate

PROPERTY TAXES		% Change From	Taxable Assessed Value or Units	Rates per \$1000		
Taxing Purpose	Total Tax Levy	Prior Year		or per Unit	Tax Amount	
County Tax - 2017	54,596,538	2.2	270,000.00	12.855235	3,470.91	
Town Tax - 2017	609,801	10.4	270,000.00	5.099040	1,376.74	
L.v. Fire Protection TO	OTAL 21,500	0.0	270,000.00	.696210	187.98	
If 65 or over, and this is your primary residence, you may be						
eligible for a Sr. Citizen exemption. You must apply by 3/1.						

Property description(s): 10 04 07

PENALTY SCHEDULE	Penaity/Interest	<u>Amount</u>	Total Due
Due By: 01/31/2017	0.00	5,035.63	5,035.63
02/28/2017	50.36	5,035.63	5,085.99
03/31/2017	100.71	5,035.63	5,136.34

TOTAL TAXES DUE

\$5,035.63

Apply For Third Party Notification By: 11/01/2017

### CHECK BOX [ ] AND RETURN ENTIRE BILL FOR RECEIPT

Bill No. 000894 2017 TOWN & COUNTY TAXES 046000 RECEIVER'S STUB 55.001-1-9 Mansfield Town of: Pay By: 01/31/2017 **Bank Code** 0.00 5.035.63 5.035.63 School: Ellicottville Cent 02/28/2017 50.36 5,035.63 5,085.99 Property Address: 7292 Windsor Rd TOTAL TAXES DUE 03/31/2017 100.71 5,035.63 5,136.34 \$5,035.63

Van De Wall Laura L PO Box 1845 Ellicottville, NY 14731



\* For Fiscal Year 01/01/2017 to 12/31/2017

\* Warrant Date 01/01/2017

Bill No. Sequence No.

Page No.

#### SWIS S/B/L ADDRESS & LEGAL DESCRIPTION & CK DIGIT TO PAY IN PERSON

046000

MAKE CHECKS PAYABLE TO: Betty Jane Horning, Collector Town of Mansfield 7691 Toad Hollow Rd Little Valley, NY 14755 716-938-9360 716-257-9288

Monday 9:30AM-3:30PM Thursday 5PM-8PM Saturday 9AM-1PM At Mansfield Town Hall 7691 Toad Hollow Rd

Vari Mary C Vari Vanessa 40 Albion Ave Amherst, NY 14226

46.003-1-17.1 Address: 6910 Ellicottville-Maples Rd Town of: Mansfield

Ellicottville Cent School:

NYS Tax & Finance School District Code:

142,500

100.00

142,500

240 - Rural res Roll Sect. 1 39.84

Parcel Acreage: Account No. 0300

**Bank Code** 

CNTY 21,300,484 **Estimated State Aid:** 

TOWN 143,891

PROPERTY TAXPAYER'S BILL OF RIGHTS

The Total Assessed Value of this property is:

For more information, call your assessor at 716/307-3959

The Uniform Percentage of Value used to establish assessments in your municipality was: The assessor estimates the Full Market Value of this property as of July 1, 2015 was:

If you feel your assessment is too high, you have the right to seek a reduction in the future. For further information, please talk to your assessor or go to www.cattco.org/real\_property. Please note that the period for filing complaints

on the above assessment has passed. Value Tax Purpose Full Value Estimate Value Exemption Exemption Tax Purpose Full Value Estimate

PROPERTY TAXES <u>Taxing Purpose</u>	Total Tax Levy	% Change From <u>Prior Year</u>	<b>Taxable Assessed Value or Units</b>	Rates per \$1000 or per Unit	Tax Amount		
County Tax - 2017	54,596,538	2.2	142,500.00	12.855235	1,831.87		
Town Tax - 2017	609,801	10.4	142,500.00	5.099040	726.61		
Evil Fire Protection TOT	ΓAL 24,291	0.0	142,500.00	.525293	74.85		
If 65 or over, and this is your primary residence, you may be							
eligible for a Sr. Citizen exe	eligible for a Sr. Citizen exemption. You must apply by 3/1.						

Property description(s): 04 04 07

PENALTY SCHEDULE	renaity/interest	Amount	1 otal Due
Due By: 01/31/2017	0.00	2,633.33	2,633.33
02/28/2017	26.33	2,633.33	2,659.66
03/31/2017	52.67	2,633.33	2,686.00

TOTAL TAXES DUE

\$2,633.33

Apply For Third Party Notification By: 11/01/2017

### CHECK BOX [ ] AND RETURN ENTIRE BILL FOR RECEIPT

Bill No. 000895 2017 TOWN & COUNTY TAXES 046000 46.003-1-17.1 RECEIVER'S STUB Mansfield Town of: Pay By: 01/31/2017 **Bank Code** 0.00 2.633.33 2,633,33 School: Ellicottville Cent 02/28/2017 26.33 2,633.33 2,659.66 Property Address: TOTAL TAXES DUE 6910 Ellicottville-Maples Rd 03/31/2017 2,686.00 52.67 2,633.33 \$2,633.33

Vari Mary C Vari Vanessa 40 Albion Ave Amherst, NY 14226



\* For Fiscal Year 01/01/2017 to 12/31/2017

\* Warrant Date 01/01/2017

Bill No. Sequence No.

000896 809

ience No. 809 Page No. 1 of 1

# MAKE CHECKS PAYABLE TO:

Betty Jane Horning, Collector Town of Mansfield 7691 Toad Hollow Rd Little Valley, NY 14755 716-938-9360 716-257-9288 TO PAY IN PERSON

Monday 9:30AM-3:30PM Thursday 5PM-8PM Saturday 9AM-1PM At Mansfield Town Hall 7691 Toad Hollow Rd SWIS S/B/L ADDRESS & LEGAL DESCRIPTION & CK DIGIT

046000 46.003-1-16
Address: 6954 Maples Rd
Town of: Mansfield
School: Ellicottville Cent

NYS Tax & Finance School District Code:

105.800

100.00

105,800

270 - Mfg housing Roll Sect. 1 Parcel Acreage: 6.90

Account No. 0234

Bank Code

**Estimated State Aid:** 

CNTY 21,300,484

TOWN 143,891

PROPERTY TAXPAYER'S BILL OF RIGHTS

Vehovec Michael R

Vehovec Cynthia A 6556 Packard Ct

Mentor, OH 44060

The Total Assessed Value of this property is:

The **Uniform Percentage of Value** used to establish assessments in your municipality was:

The assessor estimates the **Full Market Value** of this property **as of July 1, 2015 was:** 

If you feel your assessment is too high, you have the right to seek a reduction in the future. For further information, please talk to your assessor or go to www.cattco.org/real\_property. Please note that the period for filing complaints

on the above assessment has passed.

For more information, call your assessor at 716/307-3959

**Exemption** Value Tax Purpose Full Value Estimate **Exemption** Value Tax Purpose Full Value Estimate

PROPERTY TAXES			% Change From	Taxable Assessed Value or Units	Rates per \$1000	
Taxing Purpose		Total Tax Levy	Prior Year		or per Unit	Tax Amount
County Tax - 2017		54,596,538	2.2	105,800.00	12.855235	1,360.08
Town Tax - 2017		609,801	10.4	105,800.00	5.099040	539.48
<b>Evil Fire Protection</b>	TOTAL	24,291	0.0	105,800.00	.525293	55.58
If 65 or over, and this is your primary residence, you may be						
eligible for a Sr. Citizen exemption. You must apply by 3/1.						

Property description(s): 04 04 07

PENALTY SCHEDULE	renaity/interest	Amount	Total Due
Due By: 01/31/2017	0.00	1,955.14	1,955.14
02/28/2017	19.55	1,955.14	1,974.69
03/31/2017	39.10	1,955.14	1,994.24

TOTAL TAXES DUE

\$1,955.14

Apply For Third Party Notification By: 11/01/2017

Taxes paid by \_\_\_\_\_CA CH

# CHECK BOX [ ] AND RETURN ENTIRE BILL FOR RECEIPT

Bill No. 000896 2017 TOWN & COUNTY TAXES 046000 RECEIVER'S STUB 46.003-1-16 Mansfield Town of: Pay By: 01/31/2017 **Bank Code** 0.00 1.955.14 1.955.14 School: Ellicottville Cent 02/28/2017 19.55 1,955.14 1,974.69 Property Address: TOTAL TAXES DUE 6954 Maples Rd 03/31/2017 39.10 1,955.14 1,994.24 \$1,955.14

Vehovec Michael R Vehovec Cynthia A 6556 Packard Ct Mentor, OH 44060



\* For Fiscal Year 01/01/2017 to 12/31/2017

\* Warrant Date 01/01/2017

Bill No. Sequence No.

9.99

000897 810

Page No. 1 of 1

# MAKE CHECKS PAYABLE TO:

Betty Jane Horning, Collector Town of Mansfield 7691 Toad Hollow Rd Little Valley, NY 14755 716-938-9360 716-257-9288

#### TO PAY IN PERSON

Monday 9:30AM-3:30PM Thursday 5PM-8PM Saturday 9AM-1PM At Mansfield Town Hall 7691 Toad Hollow Rd

Venis Thomas 10925 Linwood Rd Bowling Green, OH 43042

# SWIS S/B/L ADDRESS & LEGAL DESCRIPTION & CK DIGIT

46.003-1-42 046000

Address: 6559 Woodard Rd

Town of: Mansfield Ellicottville Cent School:

NYS Tax & Finance School District Code:

210 - 1 Family Res Roll Sect. 1

Parcel Acreage: Account No. 0176

**Bank Code** 

CNTY 21,300,484 **Estimated State Aid:** 

185,000

100.00

185,000

TOWN 143,891

# PROPERTY TAXPAYER'S BILL OF RIGHTS

The Total Assessed Value of this property is:

For more information, call your assessor at 716/307-3959

The Uniform Percentage of Value used to establish assessments in your municipality was: The assessor estimates the Full Market Value of this property as of July 1, 2015 was:

If you feel your assessment is too high, you have the right to seek a reduction in the future. For further information, please talk to your assessor or go to www.cattco.org/real\_property. Please note that the period for filing complaints on the above assessment has passed.

Value Tax Purpose Full Value Estimate Value Exemption Exemption Tax Purpose Full Value Estimate

PROPERTY TAXES		% Change From	Taxable Assessed Value or Units	Rates per \$1000		
Taxing Purpose	Total Tax Levy	Prior Year		or per Unit	Tax Amount	
County Tax - 2017	54,596,538	2.2	185,000.00	12.855235	2,378.22	
Town Tax - 2017	609,801	10.4	185,000.00	5.099040	943.32	
Evil Fire Protection TOTAL	24,291	0.0	185,000.00	.525293	97.18	
If 65 or over, and this is your primary residence, you may be						
eligible for a Sr. Citizen exemption. You must apply by 3/1.						

Property description(s): 19 04 07

Ff 310.00

PENALTY SCHEDULE Penalty/Interest Amount **Total Due** Due By: 01/31/2017 3,418.72 3,418.72 0.00 02/28/2017 3,418.72 3,452.91 34.19 03/31/2017 68.37 3,418.72 3,487.09

TOTAL TAXES DUE

\$3,418.72

000897

\$3,418.72

46.003-1-42

TOTAL TAXES DUE

Apply For Third Party Notification By: 11/01/2017

6559 Woodard Rd

### CHECK BOX [ ] AND RETURN ENTIRE BILL FOR RECEIPT

2017 TOWN & COUNTY TAXES RECEIVER'S STUB Mansfield Town of: School: Ellicottville Cent

Pay By: 01/31/2017 0.00 3,418.72 3,418,72 02/28/2017 34.19 3,418.72 3,452.91 03/31/2017 68.37 3,418.72 3,487.09

Venis Thomas 10925 Linwood Rd Bowling Green, OH 43042

Property Address:

Bill No.

046000

**Bank Code** 

\* For Fiscal Year 01/01/2017 to 12/31/2017

\* Warrant Date 01/01/2017

Bill No. Sequence No.

000898 811

nence No. 811 Page No. 1 of 1

#### **MAKE CHECKS PAYABLE TO:**

Betty Jane Horning, Collector Town of Mansfield 7691 Toad Hollow Rd Little Valley, NY 14755 716-938-9360 716-257-9288

#### TO PAY IN PERSON

Monday 9:30AM-3:30PM Thursday 5PM-8PM Saturday 9AM-1PM At Mansfield Town Hall 7691 Toad Hollow Rd

# SWIS S/B/L ADDRESS & LEGAL DESCRIPTION & CK DIGIT

046000 55.001-1-12.3Address: 7439 Nys Rte 242Town of: MansfieldSchool: Ellicottville Cent

**NYS Tax & Finance School District Code:** 

210 - 1 Family Res Roll Sect. 1
Parcel Acreage: 14.30

Parcel Acreage: Account No. 0731

Bank Code

Estimated State Aid: CNTY 21,300,484

240,700

100.00

240,700

TOWN 143,891

PROPERTY TAXPAYER'S BILL OF RIGHTS

Vogt Philip

PO Box 637

Ellicottville, NY 14731

The Total Assessed Value of this property is:

The **Uniform Percentage of Value** used to establish assessments in your municipality was:
The assessor estimates the **Full Market Value** of this property **as of July 1, 2015 was:** 

If you feel your assessment is too high, you have the right to seek a reduction in the future. For further information, please talk to your assessor or go to www.cattco.org/real\_property. Please note that the period for filing complaints

on the above assessment has passed.

For more information, call your assessor at 716/307-3959

**Exemption** Value Tax Purpose Full Value Estimate **Exemption** Value Tax Purpose Full Value Estimate

PROPERTY TAXES <u>Taxing Purpose</u>		Total Tax Levy	% Change From <u>Prior Year</u>	Taxable Assessed Value or Units	Rates per \$1000 or per Unit	Tax Amount		
County Tax - 2017		54,596,538	2.2	240,700.00	12.855235	3,094.26		
Town Tax - 2017		609,801	10.4	240,700.00	5.099040	1,227.34		
L.v. Fire Protection	TOTAL	21,500	0.0	240,700.00	.696210	167.58		
If 65 or over, and this is your primary residence, you may be								
eligible for a Sr. Citizer	eligible for a Sr. Citizen exemption. You must apply by 3/1.							

Property description(s): 09 04 07

PENALTY SCHEDULE	Penalty/Interest	Amount	<u> 1 otal Due</u>
Due By: 01/31/2017	0.00	4,489.18	4,489.18
02/28/2017	44.89	4,489.18	4,534.07
03/31/2017	89.78	4,489.18	4,578.96

TOTAL TAXES DUE

\$4,489.18

Apply For Third Party Notification By: 11/01/2017

Taxes paid by \_\_\_\_\_CA CH

#### CHECK BOX [ ] AND RETURN ENTIRE BILL FOR RECEIPT

Bill No. 000898 2017 TOWN & COUNTY TAXES 046000 55.001-1-12.3 RECEIVER'S STUB Mansfield Town of: Pay By: 01/31/2017 **Bank Code** 0.00 4,489.18 4,489.18 School: Ellicottville Cent 02/28/2017 44.89 4,489.18 4,534.07 Property Address: TOTAL TAXES DUE 7439 Nys Rte 242 03/31/2017 89.78 4,489.18 4,578.96 \$4,489.18

Vogt Philip PO Box 637 Ellicottville, NY 14731



\* For Fiscal Year 01/01/2017 to 12/31/2017

Bill No. Sequence No.

000899

Page No.

812 1 of 1

\* Warrant Date 01/01/2017

#### MAKE CHECKS PAYABLE TO:

Betty Jane Horning, Collector Town of Mansfield 7691 Toad Hollow Rd Little Valley, NY 14755 716-938-9360 716-257-9288

#### TO PAY IN PERSON

Monday 9:30AM-3:30PM Thursday 5PM-8PM Saturday 9AM-1PM At Mansfield Town Hall 7691 Toad Hollow Rd

# SWIS S/B/L ADDRESS & LEGAL DESCRIPTION & CK DIGIT

55.001-1-14.2 046000 Address: Nys Rte 242 (Off) Town of: Mansfield Ellicottville Cent School:

NYS Tax & Finance School District Code:

3,300

3,300

100.00

314 - Rural vac<10 Roll Sect. 1 **Parcel Dimensions:** 170.00 X 240.00

Account No.

**Bank Code** 

**Estimated State Aid:** 

CNTY 21,300,484

TOWN 143,891

PROPERTY TAXPAYER'S BILL OF RIGHTS

Vogt Philip

PO Box 637

Ellicottville, NY 14731

The Total Assessed Value of this property is:

For more information, call your assessor at 716/307-3959

The Uniform Percentage of Value used to establish assessments in your municipality was:

The assessor estimates the Full Market Value of this property as of July 1, 2015 was:

If you feel your assessment is too high, you have the right to seek a reduction in the future. For further information, please talk to your assessor or go to www.cattco.org/real\_property. Please note that the period for filing complaints on the above assessment has passed.

Value Tax Purpose Full Value Estimate Value Exemption Exemption Tax Purpose Full Value Estimate

PROPERTY TAXES			% Change From	Taxable Assessed Value or Units	Rates per \$1000		
Taxing Purpose		Total Tax Levy	Prior Year	Tulium 12 125505500 Vulue 02 Claus	or per Unit	Tax Amount	
County Tax - 2017		54,596,538	2.2	3,300.00	12.855235	42.42	
Town Tax - 2017		609,801	10.4	3,300.00	5.099040	16.83	
L.v. Fire Protection	TOTAL	21,500	0.0	3,300.00	.696210	2.30	
If 65 or over, and this is your primary residence, you may be							
eligible for a Sr. Citize	eligible for a Sr. Citizen exemption. You must apply by 3/1.						

Property description(s): 09 04 07

Penalty/Interest	<u>Amount</u>	Total Due
0.00	61.55	61.55
0.62	61.55	62.17
1.23	61.55	62.78
	<b>0.00</b> 0.62	0.62 61.55

TOTAL TAXES DUE

\$61.55

Apply For Third Party Notification By: 11/01/2017

# CHECK BOX [ ] AND RETURN ENTIRE BILL FOR RECEIPT

Bill No. 000899 2017 TOWN & COUNTY TAXES 046000 55.001-1-14.2 RECEIVER'S STUB Mansfield Town of: Pay By: 01/31/2017 **Bank Code** 0.00 61.55 61.55 School: Ellicottville Cent 02/28/2017 0.62 61.55 62.17 Property Address: TOTAL TAXES DUE Nys Rte 242 (Off) 03/31/2017 1.23 61.55 62.78 \$61.55

Vogt Philip PO Box 637 Ellicottville, NY 14731

\* For Fiscal Year 01/01/2017 to 12/31/2017

\* Warrant Date 01/01/2017

Bill No. Sequence No.

000900 813

Page No.

1 of 1

# MAKE CHECKS PAYABLE TO:

Betty Jane Horning, Collector Town of Mansfield 7691 Toad Hollow Rd Little Valley, NY 14755 716-938-9360 716-257-9288

#### TO PAY IN PERSON

Monday 9:30AM-3:30PM Thursday 5PM-8PM Saturday 9AM-1PM At Mansfield Town Hall 7691 Toad Hollow Rd

SWIS S/B/L ADDRESS & LEGAL DESCRIPTION & CK DIGIT

54.002-1-25 046000

Address: 7983 Dublin Hollow Rd

Town of: Mansfield Catt-LV Central School:

NYS Tax & Finance School District Code:

322 - Rural vac>10 Roll Sect. 1

Parcel Acreage: 102.65

Account No.

**Bank Code** 

CNTY 21,300,484 **Estimated State Aid:** 

71,100

TOWN 143,891

PROPERTY TAXPAYER'S BILL OF RIGHTS The Total Assessed Value of this property is:

Vogt Philip E

Ellicottville, NY 14731

PO Box 637

The Uniform Percentage of Value used to establish assessments in your municipality was: 100.00 The assessor estimates the Full Market Value of this property as of July 1, 2015 was: 71,100

If you feel your assessment is too high, you have the right to seek a reduction in the future. For further information, please talk to your assessor or go to www.cattco.org/real\_property. Please note that the period for filing complaints on the above assessment has passed.

Value Tax Purpose Full Value Estimate Value Exemption Exemption Tax Purpose Full Value Estimate

PROPERTY TAXES		% Change From	Taxable Assessed Value or Units	Rates per \$1000		
Taxing Purpose	Total Tax Levy	Prior Year		or per Unit	Tax Amount	
County Tax - 2017	54,596,538	2.2	71,100.00	12.855235	914.01	
Town Tax - 2017	609,801	10.4	71,100.00	5.099040	362.54	
L.v. Fire Protection TOT	AL 21,500	0.0	71,100.00	.696210	49.50	
If 65 or over, and this is you	If 65 or over, and this is your primary residence, you may be					
eligible for a Sr. Citizen exemption. You must apply by 3/1.						
For more information, call your assessor at 716/307-3959						

Ff 660.0 Property description(s): 33 04 07

PENALTY SCHEDULE	Penalty/Interest	<b>Amount</b>	Total Due	
Due By: 01/31/2017	0.00	1,326.05	1,326.05	
02/28/2017	13.26	1,326.05	1,339.31	
03/31/2017	26.52	1,326.05	1,352.57	

TOTAL TAXES DUE

\$1,326.05

Apply For Third Party Notification By: 11/01/2017

#### CHECK BOX [ ] AND RETURN ENTIRE BILL FOR RECEIPT

Bill No. 000900 2017 TOWN & COUNTY TAXES 046000 RECEIVER'S STUB 54.002-1-25 Mansfield Town of: Pay By: 01/31/2017 **Bank Code** 0.00 1.326.05 1.326.05 School: Catt-LV Central 02/28/2017 13.26 1,326.05 1,339.31 Property Address: 7983 Dublin Hollow Rd TOTAL TAXES DUE 03/31/2017 26.52 1,326.05 1,352.57 \$1,326.05

Vogt Philip E PO Box 637 Ellicottville, NY 14731



\* For Fiscal Year 01/01/2017 to 12/31/2017

\* Warrant Date 01/01/2017

Bill No. Sequence No.

Page No.

000901 814

814 1 of 1

# TO PAY IN PERSON SWIS S/B/L ADDRESS & LEGAL DESCRIPTION & CK DIGIT

MAKE CHECKS PAYABLE TO:

Betty Jane Horning, Collector Town of Mansfield 7691 Toad Hollow Rd Little Valley, NY 14755 716-938-9360 716-257-9288 Monday 9:30AM-3:30PM Thursday 5PM-8PM Saturday 9AM-1PM At Mansfield Town Hall 7691 Toad Hollow Rd

Vosburgh Wade 6071 Toad Hollow Little Valley, NY 14755 046000 54.001-3-17.2

**Address:** 6071 Toad Hollow Rd

**Town of:** Mansfield **School:** Catt-LV Central

**NYS Tax & Finance School District Code:** 

270 - Mfg housing **Roll Sect.** 1

49,700

100.00

49,700

Parcel Acreage: Account No. 0789

Bank Code

**Estimated State Aid:** CNTY 21,300,484

4.80

TOWN 143,891

PROPERTY TAXPAYER'S BILL OF RIGHTS

The Total Assessed Value of this property is:

For more information, call your assessor at 716/307-3959

The **Uniform Percentage of Value** used to establish assessments in your municipality was:

The assessor estimates the **Full Market Value** of this property **as of July 1, 2015 was:** 

If you feel your assessment is too high, you have the right to seek a reduction in the future. For further information, please talk to your assessor or go to www.cattco.org/real\_property. Please note that the period for filing complaints on the above assessment has passed.

**Exemption** Value Tax Purpose Full Value Estimate **Exemption** Value Tax Purpose Full Value Estimate

PROPERTY TAXES  Taxing Purpose	Total Tax Levy	% Change From <u>Prior Year</u>	<b>Taxable Assessed Value or Units</b>	Rates per \$1000 or per Unit	Tax Amount			
County Tax - 2017	54,596,538	2.2	49,700.00	12.855235	638.91			
Town Tax - 2017	609,801	10.4	49,700.00	5.099040	253.42			
School Relevy					316.47			
L.v. Fire Protection TOTAL	21,500	0.0	49,700.00	.696210	34.60			
If 65 or over, and this is your primary residence, you may be								
eligible for a Sr. Citizen exemption	eligible for a Sr. Citizen exemption. You must apply by 3/1.							

Property description(s): 57 04 07

PENALTY SCHEDULE	renaity/interest	Amount	1 otal Due
Due By: 01/31/2017	0.00	1,243.40	1,243.40
02/28/2017	12.43	1,243.40	1,255.83
03/31/2017	24.87	1,243.40	1,268.27

TOTAL TAXES DUE

\$1,243.40

Apply For Third Party Notification By: 11/01/2017

Taxes paid by \_\_\_\_\_CA CH

# CHECK BOX [ ] AND RETURN ENTIRE BILL FOR RECEIPT

Bill No. 000901 2017 TOWN & COUNTY TAXES 046000 54.001-3-17.2 RECEIVER'S STUB Mansfield Town of: Pay By: 01/31/2017 **Bank Code** 0.00 1.243.40 1,243,40 School: Catt-LV Central 02/28/2017 12.43 1,243.40 1,255.83 Property Address: 6071 Toad Hollow Rd TOTAL TAXES DUE 03/31/2017 24.87 1,243.40 1,268.27 \$1,243.40

Vosburgh Wade 6071 Toad Hollow Little Valley, NY 14755



\* For Fiscal Year 01/01/2017 to 12/31/2017

\* Warrant Date 01/01/2017

Bill No. Sequence No. Page No.

000902 815

1 of 1

#### MAKE CHECKS PAYABLE TO:

Betty Jane Horning, Collector Town of Mansfield 7691 Toad Hollow Rd Little Valley, NY 14755 716-938-9360 716-257-9288

#### TO PAY IN PERSON

Monday 9:30AM-3:30PM Thursday 5PM-8PM Saturday 9AM-1PM At Mansfield Town Hall 7691 Toad Hollow Rd

SWIS S/B/L ADDRESS & LEGAL DESCRIPTION & CK DIGIT

55.001-2-29.19 046000

Address: Bibbs Rd Town of: Mansfield Ellicottville Cent School:

NYS Tax & Finance School District Code:

311 - Res vac land Roll Sect. 1

Parcel Acreage:

1.26

Account No.

**Bank Code** 

**Estimated State Aid:** 

23,400

100.00

CNTY 21,300,484

TOWN 143,891

PROPERTY TAXPAYER'S BILL OF RIGHTS

Wagner H. Steven

Wagner Edward J II 66 Beckford Ct

Williamsville, NY 14221

The Total Assessed Value of this property is:

For more information, call your assessor at 716/307-3959

The Uniform Percentage of Value used to establish assessments in your municipality was: The assessor estimates the Full Market Value of this property as of July 1, 2015 was:

23,400 If you feel your assessment is too high, you have the right to seek a reduction in the future. For further information, please talk to your assessor or go to www.cattco.org/real\_property. Please note that the period for filing complaints on the above assessment has passed.

Value Tax Purpose Full Value Estimate Value Exemption Exemption Tax Purpose Full Value Estimate

PROPERTY TAXES	 		% Change From	Taxable Assessed Value or Units	Rates per \$1000		
Taxing Purpose		Total Tax Levy	Prior Year	Tunus Tabbesseu Vunue of China	or per Unit	Tax Amount	
County Tax - 2017		54,596,538	2.2	23,400.00	12.855235	300.81	
Town Tax - 2017		609,801	10.4	23,400.00	5.099040	119.32	
<b>Evil Fire Protection</b>	TOTAL	24,291	0.0	23,400.00	.525293	12.29	
If 65 or over, and this is your primary residence, you may be							
eligible for a Sr. Citize	eligible for a Sr. Citizen exemption. You must apply by 3/1.						

Property description(s): 02 04 07 Ff 390.00

Penalty/Interest	Amount	Total Due
0.00	432.42	432.42
4.32	432.42	436.74
8.65	432.42	441.07
	<b>0.00</b> 4.32	0.00     432.42       4.32     432.42

TOTAL TAXES DUE

\$432,42

Apply For Third Party Notification By: 11/01/2017

### CHECK BOX [ ] AND RETURN ENTIRE BILL FOR RECEIPT

Bill No. 000902 2017 TOWN & COUNTY TAXES 046000 55.001-2-29.19 RECEIVER'S STUB Mansfield Town of: Pay By: 01/31/2017 **Bank Code** 0.00 432.42 432.42 School: Ellicottville Cent 02/28/2017 4.32 432.42 436.74 Property Address: Bibbs Rd TOTAL TAXES DUE 03/31/2017 432.42 441.07 8.65 \$432.42

Wagner H. Steven Wagner Edward J II 66 Beckford Ct Williamsville, NY 14221



\* For Fiscal Year 01/01/2017 to 12/31/2017

Bill No. Sequence No.

000903 816

Page No. 1 of 1

\* Warrant Date 01/01/2017

#### MAKE CHECKS PAYABLE TO:

Betty Jane Horning, Collector Town of Mansfield 7691 Toad Hollow Rd Little Valley, NY 14755 716-938-9360 716-257-9288

#### TO PAY IN PERSON

Monday 9:30AM-3:30PM Thursday 5PM-8PM Saturday 9AM-1PM At Mansfield Town Hall 7691 Toad Hollow Rd

SWIS S/B/L ADDRESS & LEGAL DESCRIPTION & CK DIGIT

55.001-2-29.23 046000 Address: 7300 Bibbs Rd Town of: Mansfield Ellicottville Cent School:

NYS Tax & Finance School District Code:

315,000

100.00

315,000

210 - 1 Family Res Roll Sect. 1

Parcel Acreage: 2.71

Account No.

**Bank Code** 

CNTY 21,300,484 **Estimated State Aid:** 

TOWN 143,891

# PROPERTY TAXPAYER'S BILL OF RIGHTS

Wagner H. Steven

Williamsville, NY 14221

Wagner Ann F 66 Beckford Ct

The Total Assessed Value of this property is:

For more information, call your assessor at 716/307-3959

The Uniform Percentage of Value used to establish assessments in your municipality was: The assessor estimates the Full Market Value of this property as of July 1, 2015 was:

If you feel your assessment is too high, you have the right to seek a reduction in the future. For further information, please talk to your assessor or go to www.cattco.org/real\_property. Please note that the period for filing complaints on the above assessment has passed.

Value Tax Purpose Full Value Estimate Value Exemption Exemption Tax Purpose Full Value Estimate

PROPERTY TAXES  Taxing Purpose		<u>Total Tax Levy</u>	% Change From <u>Prior Year</u>	Taxable Assessed Value or Units	Rates per \$1000 or per Unit	Tax Amount		
County Tax - 2017		54,596,538	2.2	315,000.00	12.855235	4,049.40		
Town Tax - 2017		609,801	10.4	315,000.00	5.099040	1,606.20		
<b>Evil Fire Protection</b>	TOTAL	24,291	0.0	315,000.00	.525293	165.47		
If 65 or over, and this is your primary residence, you may be								
eligible for a Sr. Citizer	eligible for a Sr. Citizen exemption. You must apply by 3/1							

Property description(s): 02 04 07

Ff 370.00

PENALTY SCHEDULE Penalty/Interest Amount **Total Due** Due By: 01/31/2017 0.00 5.821.07 5.821.07 02/28/2017 5,879.28 58.21 5,821.07 03/31/2017 116.42 5,821.07 5,937.49

TOTAL TAXES DUE

\$5,821.07

Apply For Third Party Notification By: 11/01/2017

### CHECK BOX [ ] AND RETURN ENTIRE BILL FOR RECEIPT

Mansfield Town of:

School: Ellicottville Cent Property Address: 7300 Bibbs Rd

RECEIVER'S STUB Pay By: 01/31/2017 02/28/2017 03/31/2017

2017 TOWN & COUNTY TAXES

0.00

58.21

116.42

5.821.07 5,821.07 5.821.07

5.821.07 5,879.28 5,937.49

Bill No. 000903 046000 55.001-2-29.23

**Bank Code** 

TOTAL TAXES DUE \$5,821.07

Wagner H. Steven Wagner Ann F 66 Beckford Ct Williamsville, NY 14221



\* For Fiscal Year 01/01/2017 to 12/31/2017

\* Warrant Date 01/01/2017

Bill No. Sequence No.

000904 817

1 of 1

Page No.

#### MAKE CHECKS PAYABLE TO:

Betty Jane Horning, Collector Town of Mansfield 7691 Toad Hollow Rd Little Valley, NY 14755 716-938-9360 716-257-9288

#### TO PAY IN PERSON

Monday 9:30AM-3:30PM Thursday 5PM-8PM Saturday 9AM-1PM At Mansfield Town Hall 7691 Toad Hollow Rd

Walkowiak John 65 Daunbrook LN Williamsville, NY 14221

# SWIS S/B/L ADDRESS & LEGAL DESCRIPTION & CK DIGIT

54.002-1-22.1 046000 Address: 7835 Dublin Rd Town of: Mansfield Catt-LV Central School:

NYS Tax & Finance School District Code:

210 - 1 Family Res Roll Sect. 1

Parcel Acreage: 1.50 Account No.

**Bank Code** 

CNTY 21,300,484 **Estimated State Aid:** 

TOWN 143,891

# PROPERTY TAXPAYER'S BILL OF RIGHTS

The Total Assessed Value of this property is:

For more information, call your assessor at 716/307-3959

75.500 The Uniform Percentage of Value used to establish assessments in your municipality was: 100.00

The assessor estimates the Full Market Value of this property as of July 1, 2015 was: 75,500 If you feel your assessment is too high, you have the right to seek a reduction in the future. For further information, please talk to your assessor or go to www.cattco.org/real\_property. Please note that the period for filing complaints

on the above assessment has passed. Value Tax Purpose Full Value Estimate Value Exemption Exemption Tax Purpose Full Value Estimate

PROPERTY TAXES <u>Taxing Purpose</u>	Total Tax Levy	% Change From <u>Prior Year</u>	<b>Taxable Assessed Value or Units</b>	Rates per \$1000 or per Unit	Tax Amount		
County Tax - 2017	54,596,538	2.2	75,500.00	12.855235	970.57		
Town Tax - 2017	609,801	10.4	75,500.00	5.099040	384.98		
L.v. Fire Protection TOTAL	21,500	0.0	75,500.00	.696210	52.56		
If 65 or over, and this is your primary residence, you may be							
eligible for a Sr. Citizen exemption	eligible for a Sr. Citizen exemption. You must apply by 3/1.						

Property description(s): 25 04 07

PENALIX	SCHEDULE	renaity/interest	Amount	Total Due
Due By: 0	1/31/2017	0.00	1,408.11	1,408.11
0	2/28/2017	14.08	1,408.11	1,422.19
0	3/31/2017	28.16	1,408.11	1,436.27

TOTAL TAXES DUE

\$1,408.11

000904

Apply For Third Party Notification By: 11/01/2017

### CHECK BOX [ ] AND RETURN ENTIRE BILL FOR RECEIPT

2017 TOWN & COUNTY TAXES RECEIVER'S STUB Mansfield Town of: Pay By: 01/31/2017 School: Catt-LV Central 02/28/2017 Property Address: 7835 Dublin Rd

0.00 1,408.11 1.408.11 14.08 1,408.11 1,422.19 03/31/2017 28.16 1,408.11 1,436.27

TOTAL TAXES DUE \$1,408.11

046000 54.002-1-22.1

Bill No.

**Bank Code** 

Walkowiak John 65 Daunbrook LN Williamsville, NY 14221



\* For Fiscal Year 01/01/2017 to 12/31/2017

\* Warrant Date 01/01/2017

Bill No. Sequence No.

000905 818

Page No. 1 of 1

# MAKE CHECKS PAYABLE TO:

Betty Jane Horning, Collector Town of Mansfield 7691 Toad Hollow Rd Little Valley, NY 14755 716-938-9360 716-257-9288

#### TO PAY IN PERSON

Monday 9:30AM-3:30PM Thursday 5PM-8PM Saturday 9AM-1PM At Mansfield Town Hall 7691 Toad Hollow Rd

# SWIS S/B/L ADDRESS & LEGAL DESCRIPTION & CK DIGIT

55.001-1-10.12 046000 Address: 7289 Nys Rte 242 Town of: Mansfield Ellicottville Cent School:

NYS Tax & Finance School District Code:

210 - 1 Family Res Roll Sect. 1 Parcel Acreage: 1.65

Account No.

**Bank Code** 

CNTY 21,300,484 **Estimated State Aid:** 

195,000

100.00

TOWN 143,891

PROPERTY TAXPAYER'S BILL OF RIGHTS

Ward Daniel F

Ward Katherine L 59 Danbury LN

Kenmore, NY 14217

The Total Assessed Value of this property is:

The Uniform Percentage of Value used to establish assessments in your municipality was: The assessor estimates the Full Market Value of this property as of July 1, 2015 was:

195,000 If you feel your assessment is too high, you have the right to seek a reduction in the future. For further information, please talk to your assessor or go to www.cattco.org/real\_property. Please note that the period for filing complaints

on the above assessment has passed.

For more information, call your assessor at 716/307-3959

Value Tax Purpose Full Value Estimate Value Exemption Exemption Tax Purpose Full Value Estimate

PROPERTY TAXES	<u></u>		% Change From	Taxable Assessed Value or Units	Rates per \$1000		
Taxing Purpose		Total Tax Levy	Prior Year	Tunus Tabbesseu Vuide 62 Cinus	or per Unit	Tax Amount	
County Tax - 2017		54,596,538	2.2	195,000.00	12.855235	2,506.77	
Town Tax - 2017		609,801	10.4	195,000.00	5.099040	994.31	
L.v. Fire Protection	TOTAL	21,500	0.0	195,000.00	.696210	135.76	
If 65 or over, and this is your primary residence, you may be							
eligible for a Sr. Citize	eligible for a Sr. Citizen exemption. You must apply by 3/1.						

Property description(s): 09/10 04 07

PENALTY SCHEI	DULE <u>Penaity/Interest</u>	<u>Amount</u>	Total Due
Due By: 01/31/2017	7 0.00	3,636.84	3,636.84
02/28/2017	7 36.37	3,636.84	3,673.21
03/31/2017	7 72.74	3,636.84	3,709.58

TOTAL TAXES DUE

\$3,636.84

Apply For Third Party Notification By: 11/01/2017

#### CHECK BOX [ ] AND RETURN ENTIRE BILL FOR RECEIPT

Bill No. 000905 2017 TOWN & COUNTY TAXES 046000 55.001-1-10.12 RECEIVER'S STUB Mansfield Town of: Pay By: 01/31/2017 **Bank Code** 0.00 3,636,84 3,636.84 School: Ellicottville Cent 02/28/2017 36.37 3,636.84 3,673.21 Property Address: TOTAL TAXES DUE 7289 Nys Rte 242 03/31/2017 72.74 3,636.84 3,709.58 \$3,636.84

Ward Daniel F Ward Katherine L 59 Danbury LN Kenmore, NY 14217



\* For Fiscal Year 01/01/2017 to 12/31/2017

\* Warrant Date 01/01/2017

Bill No. Sequence No.

000906 819

Page No. 1 of 1

#### MAKE CHECKS PAYABLE TO:

Betty Jane Horning, Collector Town of Mansfield 7691 Toad Hollow Rd Little Valley, NY 14755 716-938-9360 716-257-9288

#### TO PAY IN PERSON

Monday 9:30AM-3:30PM Thursday 5PM-8PM Saturday 9AM-1PM At Mansfield Town Hall 7691 Toad Hollow Rd

SWIS S/B/L ADDRESS & LEGAL DESCRIPTION & CK DIGIT

46.001-1-32.2 046000 Address: 7423 Maples Rd Town of: Mansfield Ellicottville Cent School:

NYS Tax & Finance School District Code:

210 - 1 Family Res Roll Sect. 1 5.90

Parcel Acreage: Account No.

**Bank Code** 

CNTY 21,300,484 **Estimated State Aid:** 

80,000

100.00

80,000

TOWN 143,891

PROPERTY TAXPAYER'S BILL OF RIGHTS

Waters Marc W

7423 Maples Rd Little Valley, NY 14755

The Total Assessed Value of this property is:

The Uniform Percentage of Value used to establish assessments in your municipality was: The assessor estimates the Full Market Value of this property as of July 1, 2015 was:

If you feel your assessment is too high, you have the right to seek a reduction in the future. For further information, please talk to your assessor or go to www.cattco.org/real\_property. Please note that the period for filing complaints

on the above assessment has passed.

For more information, call your assessor at 716/307-3959

Value Tax Purpose Full Value Estimate Value Exemption Exemption Tax Purpose Full Value Estimate

PROPERTY TAXES Taxing Purpose	<u>S</u>	<u>Total Tax Levy</u>	% Change From <u>Prior Year</u>	Taxable Assessed Value or Units	Rates per \$1000 or per Unit	Tax Amount
County Tax - 2017		54,596,538	2.2	80,000.00	12.855235	1,028.42
Town Tax - 2017		609,801	10.4	80,000.00	5.099040	407.92
Fire	TOTAL	55,000	1.0	80,000.00	1.249200	99.94
If 65 or over, and this is your primary residence, you may be eligible for a Sr. Citizen exemption. You must apply by 3/1.						

Ff 200.00 Property description(s): 22 04 07

PENALTY SCHEDULE	Penalty/Interest	<b>Amount</b>	Total Due	
Due By: 01/31/2017	0.00	1,536.28	1,536.28	
02/28/2017	15.36	1,536.28	1,551.64	
03/31/2017	30.73	1,536.28	1,567.01	

TOTAL TAXES DUE

\$1,536.28

Apply For Third Party Notification By: 11/01/2017

# CHECK BOX [ ] AND RETURN ENTIRE BILL FOR RECEIPT

Bill No. 000906 2017 TOWN & COUNTY TAXES 046000 46.001-1-32.2 RECEIVER'S STUB Mansfield Town of: Pay By: 01/31/2017 **Bank Code** 0.00 1.536.28 1,536.28 School: Ellicottville Cent 02/28/2017 15.36 1,536.28 1,551.64 Property Address: TOTAL TAXES DUE 7423 Maples Rd 03/31/2017 30.73 1,536.28 1,567.01 \$1,536.28

Waters Marc W 7423 Maples Rd Little Valley, NY 14755



\* For Fiscal Year 01/01/2017 to 12/31/2017

\* Warrant Date 01/01/2017

Bill No. Sequence No.

000907

Page No.

820 1 of 1

# MAKE CHECKS PAYABLE TO:

Betty Jane Horning, Collector Town of Mansfield 7691 Toad Hollow Rd Little Valley, NY 14755 716-938-9360 716-257-9288

#### TO PAY IN PERSON

Monday 9:30AM-3:30PM Thursday 5PM-8PM Saturday 9AM-1PM At Mansfield Town Hall 7691 Toad Hollow Rd

46.001-1-1 046000

Address: 7529 Ellicottville-Maples Rd

Town of: Mansfield Ellicottville Cent School:

NYS Tax & Finance School District Code:

SWIS S/B/L ADDRESS & LEGAL DESCRIPTION & CK DIGIT

210 - 1 Family Res Roll Sect. 1

Parcel Acreage: 3.50

Account No.

**Bank Code** 

CNTY 21,300,484 **Estimated State Aid:** 

118,500

TOWN 143,891

PROPERTY TAXPAYER'S BILL OF RIGHTS

Waters Richard W

Little Valley, NY 14755

Waters Ann M 7529 Maples Rd

The Total Assessed Value of this property is:

The Uniform Percentage of Value used to establish assessments in your municipality was: 100.00 The assessor estimates the Full Market Value of this property as of July 1, 2015 was: 118,500

If you feel your assessment is too high, you have the right to seek a reduction in the future. For further information, please talk to your assessor or go to www.cattco.org/real\_property. Please note that the period for filing complaints

on the above assessment has passed.

Exemption	<u>Value</u> <u>Tax Purpose</u>	Full Value Estimate	<u>Exemption</u>	<u>Value</u>	Tax Purpose	Full Value Estimate
Vet C/t	817 COUNTY/TOW	N 817	Vet Com Ct	20,000	) COUNTY/TOW	N 20,000

PROPERTY TAXE	<u>S</u>		% Change From	Taxable Assessed Value or Units	Rates per \$1000	
Taxing Purpose		Total Tax Levy	Prior Year		or per Unit	Tax Amount
County Tax - 2017		54,596,538	2.2	97,683.00	12.855235	1,255.74
Town Tax - 2017		609,801	10.4	97,683.00	5.099040	498.09
Fire	TOTAL	55,000	1.0	118,500.00	1.249200	148.03
If 65 or over, and this	If 65 or over, and this is your primary residence, you may be					
eligible for a Sr. Citizen exemption. You must apply by 3/1.						
For more information, call your assessor at 716/307-3959						

Property description(s): 22 04 07

PENALI	SCHEDULE	renaity/interest	Amount	Total Due
Due By:	01/31/2017	0.00	1,901.86	1,901.86
	02/28/2017	19.02	1,901.86	1,920.88
	03/31/2017	38.04	1,901.86	1,939.90

TOTAL TAXES DUE

\$1,901.86

Apply For Third Party Notification By: 11/01/2017

# CHECK BOX [ ] AND RETURN ENTIRE BILL FOR RECEIPT

Bill No. 000907 2017 TOWN & COUNTY TAXES 046000 RECEIVER'S STUB 46.001-1-1 Mansfield Town of: Pay By: 01/31/2017 **Bank Code** 0.00 1.901.86 1.901.86 School: Ellicottville Cent 02/28/2017 19.02 1,901.86 1,920.88 Property Address: TOTAL TAXES DUE 7529 Ellicottville-Maples Rd 38.04 1,901.86 1,939.90 03/31/2017 \$1,901.86

Waters Richard W Waters Ann M 7529 Maples Rd Little Valley, NY 14755



\* For Fiscal Year 01/01/2017 to 12/31/2017

\* Warrant Date 01/01/2017

Bill No. Sequence No.

000908 821 1 of 1

Page No.

### MAKE CHECKS PAYABLE TO:

Betty Jane Horning, Collector Town of Mansfield 7691 Toad Hollow Rd Little Valley, NY 14755 716-938-9360 716-257-9288

#### TO PAY IN PERSON

Monday 9:30AM-3:30PM Thursday 5PM-8PM Saturday 9AM-1PM At Mansfield Town Hall 7691 Toad Hollow Rd

Watkins Robert H 7214 Route 242 W Ellicottville, NY 14731

# SWIS S/B/L ADDRESS & LEGAL DESCRIPTION & CK DIGIT

54.002-1-11.22 046000 Address: **Dublin** Ter Town of: Mansfield Catt-LV Central School:

NYS Tax & Finance School District Code:

314 - Rural vac<10 Roll Sect. 1 3.02

Parcel Acreage: Account No.

**Bank Code** 

CNTY 21,300,484 **Estimated State Aid:** 12,000

100.00

12,000

TOWN 143,891

PROPERTY TAXPAYER'S BILL OF RIGHTS

The Total Assessed Value of this property is:

The Uniform Percentage of Value used to establish assessments in your municipality was: The assessor estimates the Full Market Value of this property as of July 1, 2015 was:

If you feel your assessment is too high, you have the right to seek a reduction in the future. For further information, please talk to your assessor or go to www.cattco.org/real\_property. Please note that the period for filing complaints

on the above assessment has passed.

Value Tax Purpose Full Value Estimate Value Exemption Exemption Tax Purpose Full Value Estimate

PROPERTY TAXES		% Change From	Taxable Assessed Value or Units	Rates per \$1000		
Taxing Purpose	Total Tax Levy	Prior Year		or per Unit	Tax Amount	
County Tax - 2017	54,596,538	2.2	12,000.00	12.855235	154.26	
Town Tax - 2017	609,801	10.4	12,000.00	5.099040	61.19	
L.v. Fire Protection TOTAL	21,500	0.0	12,000.00	.696210	8.35	
If 65 or over, and this is your primary residence, you may be						
eligible for a Sr. Citizen exemption. You must apply by 3/1.						
For more information, call your assessor at 716/307-3959						

Property description(s): 34 04 07

PENALTY SCHEDUL	E <u>Penaity/Interest</u>	<u>Amount</u>	Total Due
Due By: 01/31/2017	0.00	223.80	223.80
02/28/2017	2.24	223.80	226.04
03/31/2017	4.48	223.80	228.28

TOTAL TAXES DUE

\$223.80

Apply For Third Party Notification By: 11/01/2017

#### CHECK BOX [ ] AND RETURN ENTIRE BILL FOR RECEIPT

Bill No. 000908 2017 TOWN & COUNTY TAXES 046000 54.002-1-11.22 RECEIVER'S STUB Mansfield Town of: Pay By: 01/31/2017 **Bank Code** 0.00 223.80 223.80 School: Catt-LV Central 02/28/2017 2.24 223.80 226.04 Property Address: Dublin Ter TOTAL TAXES DUE 03/31/2017 4.48 223.80 228.28 \$223.80

Watkins Robert H 7214 Route 242 W Ellicottville, NY 14731



\* For Fiscal Year 01/01/2017 to 12/31/2017

\* Warrant Date 01/01/2017

Bill No. Sequence No.

000909 822

Page No.

1 of 1

### MAKE CHECKS PAYABLE TO:

Betty Jane Horning, Collector Town of Mansfield 7691 Toad Hollow Rd Little Valley, NY 14755 716-938-9360 716-257-9288

#### TO PAY IN PERSON

Monday 9:30AM-3:30PM Thursday 5PM-8PM Saturday 9AM-1PM At Mansfield Town Hall 7691 Toad Hollow Rd

Watkins Robert H 7214 Nys Rte 242 Ellicottville, NY 14731

# SWIS S/B/L ADDRESS & LEGAL DESCRIPTION & CK DIGIT

55.001-2-1 046000

Address: 7214 Nys Rte 242

Town of: Mansfield Ellicottville Cent School:

NYS Tax & Finance School District Code:

240 - Rural res Roll Sect. 1

Parcel Acreage: 116.25

Account No. 0419

**Bank Code** 

CNTY 21,300,484 **Estimated State Aid:** 140,000

TOWN 143,891

PROPERTY TAXPAYER'S BILL OF RIGHTS The Total Assessed Value of this property is:

The Uniform Percentage of Value used to establish assessments in your municipality was: 100.00 The assessor estimates the Full Market Value of this property as of July 1, 2015 was: 140,000

If you feel your assessment is too high, you have the right to seek a reduction in the future. For further information, please talk to your assessor or go to www.cattco.org/real\_property. Please note that the period for filing complaints on the above assessment has passed.

Value Tax Purpose Full Value Estimate Value Exemption Exemption Tax Purpose Full Value Estimate

PROPERTY TAXES		% Change From	Taxable Assessed Value or Units	Rates per \$1000		
Taxing Purpose	Total Tax Levy	Prior Year		or per Unit	Tax Amount	
County Tax - 2017	54,596,538	2.2	140,000.00	12.855235	1,799.73	
Town Tax - 2017	609,801	10.4	140,000.00	5.099040	713.87	
Evil Fire Protection TOTAL	24,291	0.0	140,000.00	.525293	73.54	
If 65 or over, and this is your primary residence, you may be						
eligible for a Sr. Citizen exemption. You must apply by 3/1.						

Property description(s): 10 04 07 Includes Trailer PENALTY SCHEDULE Penalty/Interest Amount

For more information, call your assessor at 716/307-3959

**Total Due** Due By: 01/31/2017 2,587.14 2.587.14 0.00 02/28/2017 2,587.14 2,613.01 25.87 03/31/2017 51.74 2,587.14 2,638.88

TOTAL TAXES DUE

51.74

\$2,587.14

000909

55.001-2-1

\$2,587.14

Apply For Third Party Notification By: 11/01/2017

#### CHECK BOX [ ] AND RETURN ENTIRE BILL FOR RECEIPT

Bill No. 2017 TOWN & COUNTY TAXES 046000 RECEIVER'S STUB Mansfield Town of: Pay By: 01/31/2017 **Bank Code** 0.00 2,587,14 2,587.14 School: Ellicottville Cent 02/28/2017 25.87 2,587.14 2,613.01 Property Address: TOTAL TAXES DUE 7214 Nys Rte 242 2,638.88

03/31/2017

Watkins Robert H 7214 Nys Rte 242 Ellicottville, NY 14731



2,587.14

\* For Fiscal Year 01/01/2017 to 12/31/2017

\* Warrant Date 01/01/2017

Bill No. Sequence No.

000910 823

Page No. 1 of 1

MAKE CHECKS PAYABLE TO:

Betty Jane Horning, Collector Town of Mansfield 7691 Toad Hollow Rd Little Valley, NY 14755 716-938-9360 716-257-9288

TO PAY IN PERSON

Monday 9:30AM-3:30PM Thursday 5PM-8PM Saturday 9AM-1PM At Mansfield Town Hall 7691 Toad Hollow Rd

Watson James P Watson Holly S 7160 Kent Rd

Little Valley, NY 14755

SWIS S/B/L ADDRESS & LEGAL DESCRIPTION & CK DIGIT

46.001-1-12 046000 Address: 7160 Kent Rd Town of: Mansfield Ellicottville Cent School:

NYS Tax & Finance School District Code:

349,900

100.00

240 - Rural res Roll Sect. 1 37.80

Parcel Acreage: Account No. 0006

**Bank Code** 

**Estimated State Aid:** 

CNTY 21,300,484

TOWN 143,891

PROPERTY TAXPAYER'S BILL OF RIGHTS

The Total Assessed Value of this property is:

The Uniform Percentage of Value used to establish assessments in your municipality was: The assessor estimates the Full Market Value of this property as of July 1, 2015 was:

349,900 If you feel your assessment is too high, you have the right to seek a reduction in the future. For further information, please talk to your assessor or go to www.cattco.org/real\_property. Please note that the period for filing complaints

on the above assessment has passed.

For more information, call your assessor at 716/307-3959

Value Tax Purpose Full Value Estimate Value Exemption Exemption Tax Purpose Full Value Estimate

PROPERTY TAXES	<u>S</u>		% Change From	Taxable Assessed Value or Units	Rates per \$1000	
Taxing Purpose		Total Tax Levy	Prior Year		or per Unit	Tax Amount
County Tax - 2017		54,596,538	2.2	349,900.00	12.855235	4,498.05
Town Tax - 2017		609,801	10.4	349,900.00	5.099040	1,784.15
Fire	TOTAL	55,000	1.0	349,900.00	1.249200	437.10
If 65 or over, and this is your primary residence, you may be						
eligible for a Sr. Citiz	en exemption.	You must apply by 3/1.				

Property description(s): 05/13 04 07

Penaity/Interest	Amount	<u> 1 otai Due</u>
0.00	6,719.30	6,719.30
67.19	6,719.30	6,786.49
134.39	6,719.30	6,853.69
	67.19	<b>0.00 6,719.30</b> 67.19 6,719.30

TOTAL TAXES DUE

134.39

\$6,719.30

000910

\$6,719.30

46.001-1-12

Apply For Third Party Notification By: 11/01/2017

6,853.69

### CHECK BOX [ ] AND RETURN ENTIRE BILL FOR RECEIPT

Bill No. 2017 TOWN & COUNTY TAXES 046000 RECEIVER'S STUB Mansfield Town of: Pay By: 01/31/2017 **Bank Code** 0.00 6.719.30 6.719.30 School: Ellicottville Cent 02/28/2017 67.19 6,719.30 6,786.49 7160 Kent Rd Property Address: TOTAL TAXES DUE

03/31/2017

Watson James P Watson Holly S 7160 Kent Rd Little Valley, NY 14755



6,719.30

\* For Fiscal Year 01/01/2017 to 12/31/2017

\* Warrant Date 01/01/2017

Bill No. Sequence No.

000911 824 1 of 1

Page No.

### MAKE CHECKS PAYABLE TO:

Betty Jane Horning, Collector Town of Mansfield 7691 Toad Hollow Rd Little Valley, NY 14755 716-938-9360 716-257-9288

#### TO PAY IN PERSON

Monday 9:30AM-3:30PM Thursday 5PM-8PM Saturday 9AM-1PM At Mansfield Town Hall 7691 Toad Hollow Rd

# SWIS S/B/L ADDRESS & LEGAL DESCRIPTION & CK DIGIT

37.003-1-53 046000

Address: 7725 Otto-Maples Rd

Town of: Mansfield Ellicottville Cent School:

NYS Tax & Finance School District Code:

85.500

100.00

210 - 1 Family Res Roll Sect. 1

Parcel Acreage: 1.50

**Estimated State Aid:** 

Account No.

**Bank Code** 

CNTY 21,300,484

TOWN 143,891

# PROPERTY TAXPAYER'S BILL OF RIGHTS

Wavman Beatrice

7725 Maples Rd Little Valley, NY 14755

The Total Assessed Value of this property is:

The Uniform Percentage of Value used to establish assessments in your municipality was:

The assessor estimates the Full Market Value of this property as of July 1, 2015 was: 85.500 If you feel your assessment is too high, you have the right to seek a reduction in the future. For further information, please talk to your assessor or go to www.cattco.org/real\_property. Please note that the period for filing complaints

on the above assessment has passed.

Exemption	<u>Value</u> <u>Tax Purpose</u>	Full Value Estimate	<u>Exemption</u>	Value	Tax Purpose	Full Value Estimate
Aged C/t/s	42,750 COUNTY	42,750	Aged C/t/s	42,750	) TOWN	42,750

PROPERTY TAXE	<u>S</u>		% Change From	Taxable Assessed Value or Units	Rates per \$1000	
Taxing Purpose		Total Tax Levy	Prior Year		or per Unit	Tax Amount
County Tax - 2017		54,596,538	2.2	42,750.00	12.855235	549.56
Town Tax - 2017		609,801	10.4	42,750.00	5.099040	217.98
Fire	TOTAL	55,000	1.0	85,500.00	1.249200	106.81
If 65 or over, and this is your primary residence, you may be						
eligible for a Sr. Citizen exemption. You must apply by 3/1.						
For more information, call your assessor at 716/307-3959						

Property description(s): 23 04 07

PENALTY SCHEDULE	Penalty/Interest	<b>Amount</b>	Total Due
Due By: 01/31/2017	0.00	874.35	874.35
02/28/2017	8.74	874.35	883.09
03/31/2017	17.49	874.35	891.84

TOTAL TAXES DUE

\$874.35

Apply For Third Party Notification By: 11/01/2017

# CHECK BOX [ ] AND RETURN ENTIRE BILL FOR RECEIPT

Bill No. 000911 2017 TOWN & COUNTY TAXES 046000 RECEIVER'S STUB 37.003-1-53 Mansfield Town of: Pay By: 01/31/2017 **Bank Code** 0.00 874.35 874.35 School: Ellicottville Cent 02/28/2017 8.74 874.35 883.09 Property Address: 7725 Otto-Maples Rd TOTAL TAXES DUE 03/31/2017 17.49 874.35 891.84 \$874.35

Wayman Beatrice 7725 Maples Rd Little Valley, NY 14755



\* For Fiscal Year 01/01/2017 to 12/31/2017

\* Warrant Date 01/01/2017

Bill No. Sequence No.

000912 825

Page No.

1 of 1

#### MAKE CHECKS PAYABLE TO:

Betty Jane Horning, Collector Town of Mansfield 7691 Toad Hollow Rd Little Valley, NY 14755 716-938-9360 716-257-9288

#### TO PAY IN PERSON

Monday 9:30AM-3:30PM Thursday 5PM-8PM Saturday 9AM-1PM At Mansfield Town Hall 7691 Toad Hollow Rd

# SWIS S/B/L ADDRESS & LEGAL DESCRIPTION & CK DIGIT

46.001-1-13.1 046000 Address: Kent Rd Town of: Mansfield Ellicottville Cent School:

NYS Tax & Finance School District Code:

105 - Vac farmland Roll Sect. 1

8.25

Parcel Acreage: Account No.

**Bank Code** 

CNTY 21,300,484 **Estimated State Aid:** 

3,800

3,800

100.00

TOWN 143,891

PROPERTY TAXPAYER'S BILL OF RIGHTS

Weber Kevin R

41 Rehm Rd Lancaster, NY 14086

The Total Assessed Value of this property is:

The Uniform Percentage of Value used to establish assessments in your municipality was: The assessor estimates the Full Market Value of this property as of July 1, 2015 was:

If you feel your assessment is too high, you have the right to seek a reduction in the future. For further information, please talk to your assessor or go to www.cattco.org/real\_property. Please note that the period for filing complaints

on the above assessment has passed.

For more information, call your assessor at 716/307-3959

Value Tax Purpose Full Value Estimate Value Exemption Exemption Tax Purpose Full Value Estimate

PROPERTY TAXES			% Change From	Taxable Assessed Value or Units	Rates per \$1000	
Taxing Purpose		Total Tax Levy	Prior Year		or per Unit	Tax Amount
County Tax - 2017		54,596,538	2.2	3,800.00	12.855235	48.85
Town Tax - 2017		609,801	10.4	3,800.00	5.099040	19.38
Fire	TOTAL	55,000	1.0	3,800.00	1.249200	4.75
If 65 or over, and this	is your prima	ry residence, you may be				
eligible for a Sr. Citizen exemption. You must apply by 3/1.						

Property description(s): 13 04 07

PENALTY SCHEDULE	Penaity/Interest	<u>Amount</u>	Total Due
Due By: 01/31/2017	0.00	72.98	72.98
02/28/2017	0.73	72.98	73.71
03/31/2017	1.46	72.98	74.44

TOTAL TAXES DUE

\$72.98

Apply For Third Party Notification By: 11/01/2017

# CHECK BOX [ ] AND RETURN ENTIRE BILL FOR RECEIPT

Bill No. 000912 2017 TOWN & COUNTY TAXES 046000 46.001-1-13.1 RECEIVER'S STUB Mansfield Town of: Pay By: 01/31/2017 **Bank Code** 0.00 72.98 72.98 School: Ellicottville Cent 02/28/2017 0.73 72.98 73.71 Property Address: Kent Rd TOTAL TAXES DUE 03/31/2017 72.98 74.44 1.46 \$72.98

Weber Kevin R 41 Rehm Rd Lancaster, NY 14086



\* For Fiscal Year 01/01/2017 to 12/31/2017

\* Warrant Date 01/01/2017

Bill No. Sequence No.

000915 826

1 of 1

Page No. SWIS S/B/L ADDRESS & LEGAL DESCRIPTION & CK DIGIT

### MAKE CHECKS PAYABLE TO:

Betty Jane Horning, Collector Town of Mansfield 7691 Toad Hollow Rd Little Valley, NY 14755 716-938-9360 716-257-9288

TO PAY IN PERSON Monday 9:30AM-3:30PM

Thursday 5PM-8PM Saturday 9AM-1PM At Mansfield Town Hall 7691 Toad Hollow Rd

Webster Dale N 7957 Jersey Hollow Rd Little Valley, NY 14755

36.003-2-3 046000

Address: 7957 Jersey Hollow Rd

Town of: Mansfield Catt-LV Central School:

NYS Tax & Finance School District Code:

135,000

100.00

135,000

112 - Dairy farm Roll Sect. 1

Parcel Acreage: 168.50 Account No.

**Bank Code** 

**Estimated State Aid:** 

CNTY 21,300,484

TOWN 143,891

PROPERTY TAXPAYER'S BILL OF RIGHTS

The Total Assessed Value of this property is:

The Uniform Percentage of Value used to establish assessments in your municipality was: The assessor estimates the Full Market Value of this property as of July 1, 2015 was:

If you feel your assessment is too high, you have the right to seek a reduction in the future. For further information, please talk to your assessor or go to www.cattco.org/real\_property. Please note that the period for filing complaints on the above assessment has passed.

Value Tax Purpose Full Value Estimate Value Full Value Estimate Exemption Exemption Tax Purpose 14,175 COUNTY/TOWN CO/TOWN/SCH Vet Com Ct 14,175 Ag Dist

PROPERTY TAXES	<u>S</u>		% Change From	Taxable Assessed Value or Units	Rates per \$1000	
Taxing Purpose		Total Tax Levy	Prior Year		or per Unit	Tax Amount
County Tax - 2017		54,596,538	2.2	120,825.00	12.855235	1,553.23
Town Tax - 2017		609,801	10.4	120,825.00	5.099040	616.09
Fire	TOTAL	55,000	1.0	135,000.00	1.249200	168.64
If 65 or over, and this	is your prima	ry residence, you may be				

eligible for a Sr. Citizen exemption. You must apply by 3/1. For more information, call your assessor at 716/307-3959

MAY BE SUBJECT TO PAYMENT UNDER AG DIST LAW UNTIL 2020

Property description(s): 64 04 07

y/Interest	<u>Amount</u>	Total Due	,
0.00	2,337.96	2,337.96	
23.38	2,337.96	2,361.34	
46.76	2,337.96	2,384.72	
	<b>0.00</b> 23.38	23.38 2,337.96	0.00         2,337.96         2,337.96           23.38         2,337.96         2,361.34

TOTAL TAXES DUE

\$2,337.96

Apply For Third Party Notification By: 11/01/2017

CHECK BOX [ ] AND RETURN ENTIRE BILL FOR RECEIPT

Bill No. 000915 2017 TOWN & COUNTY TAXES 046000 RECEIVER'S STUB 36.003-2-3 Mansfield Town of: Pay By: 01/31/2017 **Bank Code** 0.00 2,337,96 2,337.96 School: Catt-LV Central 02/28/2017 23.38 2,337.96 2,361.34 Property Address: TOTAL TAXES DUE 7957 Jersey Hollow Rd 03/31/2017 2,337.96 2,384.72 46.76 \$2,337.96

Webster Dale N 7957 Jersey Hollow Rd Little Valley, NY 14755



\* For Fiscal Year 01/01/2017 to 12/31/2017

\* Warrant Date 01/01/2017

Bill No. Sequence No. Page No.

000916 827

1 of 1

# MAKE CHECKS PAYABLE TO:

Betty Jane Horning, Collector Town of Mansfield 7691 Toad Hollow Rd Little Valley, NY 14755 716-938-9360 716-257-9288

#### TO PAY IN PERSON

Monday 9:30AM-3:30PM Thursday 5PM-8PM Saturday 9AM-1PM At Mansfield Town Hall 7691 Toad Hollow Rd

SWIS S/B/L ADDRESS & LEGAL DESCRIPTION & CK DIGIT

36.004-1-16.2 046000 Address: Otto-Maples Rd Town of: Mansfield Ellicottville Cent School:

NYS Tax & Finance School District Code:

11.000

100.00

314 - Rural vac<10 Roll Sect. 1

Parcel Acreage: 1.71 Account No.

**Bank Code** 

**Estimated State Aid:** 

CNTY 21,300,484 TOWN 143,891

PROPERTY TAXPAYER'S BILL OF RIGHTS

Weinheimer Drew A

14031 Taylor Hollow Rd Gowanda, NY 14070

The Total Assessed Value of this property is:

The Uniform Percentage of Value used to establish assessments in your municipality was:

The assessor estimates the Full Market Value of this property as of July 1, 2015 was:

11.000 If you feel your assessment is too high, you have the right to seek a reduction in the future. For further information, please talk to your assessor or go to www.cattco.org/real\_property. Please note that the period for filing complaints

on the above assessment has passed.

For more information, call your assessor at 716/307-3959

Value Tax Purpose Full Value Estimate Value Exemption Exemption Tax Purpose Full Value Estimate

PROPERTY TAX Taxing Purpose	<u>ES</u>	<u>Total Tax Levy</u>	% Change From <u>Prior Year</u>	Taxable Assessed Value or Units	Rates per \$1000 or per Unit	Tax Amount		
County Tax - 2017		54,596,538	2.2	11,000.00	12.855235	141.41		
Town Tax - 2017		609,801	10.4	11,000.00	5.099040	56.09		
Fire	TOTAL	55,000	1.0	11,000.00	1.249200	13.74		
If 65 or over, and the	nis is your prima	ry residence, you may be						
eligible for a Sr. Ci	eligible for a Sr. Citizen exemption. You must apply by 3/1.							

Property description(s): 31 04 07

Penalty/Interest	<u>Amount</u>	Total Due
0.00	211.24	211.24
2.11	211.24	213.35
4.22	211.24	215.46
	<b>0.00</b> 2.11	0.00         211.24           2.11         211.24

TOTAL TAXES DUE

\$211.24

Apply For Third Party Notification By: 11/01/2017

### CHECK BOX [ ] AND RETURN ENTIRE BILL FOR RECEIPT

Bill No. 000916 2017 TOWN & COUNTY TAXES 046000 36.004-1-16.2 RECEIVER'S STUB Mansfield Town of: Pay By: 01/31/2017 **Bank Code** 0.00 211.24 211.24 School: Ellicottville Cent 02/28/2017 2.11 211.24 213.35 Property Address: TOTAL TAXES DUE Otto-Maples Rd 03/31/2017 211.24 215.46 4.22 \$211.24

Weinheimer Drew A 14031 Taylor Hollow Rd Gowanda, NY 14070



\* For Fiscal Year 01/01/2017 to 12/31/2017

\* Warrant Date 01/01/2017

Bill No. Sequence No.

000917 828

Page No. 1 of 1

#### MAKE CHECKS PAYABLE TO:

Betty Jane Horning, Collector Town of Mansfield 7691 Toad Hollow Rd Little Valley, NY 14755 716-938-9360 716-257-9288

#### TO PAY IN PERSON

Monday 9:30AM-3:30PM Thursday 5PM-8PM Saturday 9AM-1PM At Mansfield Town Hall 7691 Toad Hollow Rd

Weinheimer Drew A 14031 Taylor Hollow Rd Gowanda, NY 14070

# SWIS S/B/L ADDRESS & LEGAL DESCRIPTION & CK DIGIT

37.003-1-1 046000 Address: Erdman Hill Rd Town of: Mansfield Ellicottville Cent School:

NYS Tax & Finance School District Code:

20,000

314 - Rural vac<10 Roll Sect. 1 9.19

Parcel Acreage: Account No.

**Estimated State Aid:** 

**Bank Code** 

CNTY 21,300,484

TOWN 143,891

### PROPERTY TAXPAYER'S BILL OF RIGHTS

The Total Assessed Value of this property is:

For more information, call your assessor at 716/307-3959

The Uniform Percentage of Value used to establish assessments in your municipality was:

100.00 The assessor estimates the Full Market Value of this property as of July 1, 2015 was: 20,000

If you feel your assessment is too high, you have the right to seek a reduction in the future. For further information, please talk to your assessor or go to www.cattco.org/real\_property. Please note that the period for filing complaints on the above assessment has passed.

Value Tax Purpose Full Value Estimate Value Exemption Exemption Tax Purpose Full Value Estimate

PROPERTY TAXE	<u>S</u>		% Change From	Taxable Assessed Value or Units	Rates per \$1000		
Taxing Purpose		Total Tax Levy	Prior Year		or per Unit	Tax Amount	
County Tax - 2017		54,596,538	2.2	20,000.00	12.855235	257.10	
Town Tax - 2017		609,801	10.4	20,000.00	5.099040	101.98	
Fire	TOTAL	55,000	1.0	20,000.00	1.249200	24.98	
If 65 or over, and this is your primary residence, you may be							
eligible for a Sr. Citiz	eligible for a Sr. Citizen exemption. You must apply by 3/1.						

Property description(s): 32 04 07

Penalty/Interest	<u>Amount</u>	Total Due
0.00	384.06	384.06
3.84	384.06	387.90
7.68	384.06	391.74
	<b>0.00</b> 3.84	0.00     384.06       3.84     384.06

TOTAL TAXES DUE

\$384.06

Apply For Third Party Notification By: 11/01/2017

# CHECK BOX [ ] AND RETURN ENTIRE BILL FOR RECEIPT

Bill No. 000917 2017 TOWN & COUNTY TAXES 046000 RECEIVER'S STUB 37.003-1-1 Mansfield Town of: Pay By: 01/31/2017 **Bank Code** 0.00 384.06 384.06 School: Ellicottville Cent 02/28/2017 3.84 384.06 387.90 Property Address: Erdman Hill Rd TOTAL TAXES DUE 03/31/2017 7.68 384.06 391.74 \$384.06

Weinheimer Drew A 14031 Taylor Hollow Rd Gowanda, NY 14070



\* For Fiscal Year 01/01/2017 to 12/31/2017

\* Warrant Date 01/01/2017

Bill No. Sequence No.

000918 829

Page No. 1 of 1

### MAKE CHECKS PAYABLE TO:

Betty Jane Horning, Collector Town of Mansfield 7691 Toad Hollow Rd Little Valley, NY 14755 716-938-9360 716-257-9288

#### TO PAY IN PERSON

Monday 9:30AM-3:30PM Thursday 5PM-8PM Saturday 9AM-1PM At Mansfield Town Hall 7691 Toad Hollow Rd

# SWIS S/B/L ADDRESS & LEGAL DESCRIPTION & CK DIGIT

46.003-1-21.16 046000 Address: 7026 Ridge Rd Town of: Mansfield Ellicottville Cent School:

NYS Tax & Finance School District Code:

379,000

100.00

379,000

220 - 2 Family Res Roll Sect. 1 **Parcel Dimensions:** 400.00 X 0.00

Account No.

**Estimated State Aid:** 

**Bank Code** 

CNTY 21,300,484

TOWN 143,891

# PROPERTY TAXPAYER'S BILL OF RIGHTS

Weiss Jon S

Weiss Linda A 9675 Rocky Pt

Clarence, NY 14031

The Total Assessed Value of this property is:

The Uniform Percentage of Value used to establish assessments in your municipality was:

The assessor estimates the Full Market Value of this property as of July 1, 2015 was:

If you feel your assessment is too high, you have the right to seek a reduction in the future. For further information, please talk to your assessor or go to www.cattco.org/real\_property. Please note that the period for filing complaints on the above assessment has passed.

**Total Due** 

7,003.76 7.073.80 7,143.84

Value Tax Purpose Full Value Estimate Value Exemption Exemption Tax Purpose Full Value Estimate

PROPERTY TAXES		% Change From	Taxable Assessed Value or Units	Rates per \$1000		
Taxing Purpose	Total Tax Levy	Prior Year		or per Unit	Tax Amount	
County Tax - 2017	54,596,538	2.2	379,000.00	12.855235	4,872.13	
Town Tax - 2017	609,801	10.4	379,000.00	5.099040	1,932.54	
Evil Fire Protection TOTAL	L 24,291	0.0	379,000.00	.525293	199.09	
If 65 or over, and this is your primary residence, you may be						
eligible for a Sr. Citizen exemp	otion. You must apply by 3/1.					

Property description(s): 03 04 07 Lot 20 Plum Creek N

For more information, call your assessor at 716/307-3959

PENALTY SCHEDULE	Penalty/Interest	Amount
Due By: 01/31/2017	0.00	7,003.76
02/28/2017	70.04	7,003.76
03/31/2017	140.08	7,003.76

TOTAL TAXES DUE

\$7,003.76

000918

Bill No.

**Bank Code** 

046000 46.003-1-21.16

Apply For Third Party Notification By: 11/01/2017

### CHECK BOX [ ] AND RETURN ENTIRE BILL FOR RECEIPT

Mansfield Town of: School: Ellicottville Cent Property Address: 7026 Ridge Rd

2017 TOWN & COUNTY TAXES RECEIVER'S STUB Pay By: 01/31/2017 0.00

7.003.76 7,003.76 02/28/2017 70.04 7,003.76 7,073.80 140.08 03/31/2017 7,003.76

TOTAL TAXES DUE 7,143.84 \$7,003.76

Weiss Jon S Weiss Linda A 9675 Rocky Pt Clarence, NY 14031



\* For Fiscal Year 01/01/2017 to 12/31/2017

\* Warrant Date 01/01/2017

Bill No. Sequence No.

000919 830

Page No.

1 of 1

### MAKE CHECKS PAYABLE TO:

Betty Jane Horning, Collector Town of Mansfield 7691 Toad Hollow Rd Little Valley, NY 14755 716-938-9360 716-257-9288

#### TO PAY IN PERSON

Monday 9:30AM-3:30PM Thursday 5PM-8PM Saturday 9AM-1PM At Mansfield Town Hall 7691 Toad Hollow Rd

Welge Alexander Welge Stephanie PO Box 1276 Bradford, PA 16701

# SWIS S/B/L ADDRESS & LEGAL DESCRIPTION & CK DIGIT

54.002-1-24.13 046000

Address: Dublin Rd (Off) Lot 15

Town of: Mansfield Catt-LV Central School:

NYS Tax & Finance School District Code:

315,700

100.00

210 - 1 Family Res Roll Sect. 1

Parcel Acreage:

Account No.

**Bank Code** 

CNTY 21,300,484 **Estimated State Aid:** 

6.44

TOWN 143,891

PROPERTY TAXPAYER'S BILL OF RIGHTS

The Total Assessed Value of this property is:

For more information, call your assessor at 716/307-3959

The Uniform Percentage of Value used to establish assessments in your municipality was:

The assessor estimates the Full Market Value of this property as of July 1, 2015 was: 315,700

If you feel your assessment is too high, you have the right to seek a reduction in the future. For further information, please talk to your assessor or go to www.cattco.org/real\_property. Please note that the period for filing complaints on the above assessment has passed.

Value Tax Purpose Full Value Estimate Value Exemption Exemption Tax Purpose Full Value Estimate

PROPERTY TAXES Taxing Purpose	Total Tax Levy	% Change From <u>Prior Year</u>	<b>Taxable Assessed Value or Units</b>	Rates per \$1000 or per Unit	Tax Amount			
County Tax - 2017	54,596,538	2.2	315,700.00	12.855235	4,058.40			
Town Tax - 2017	609,801	10.4	315,700.00	5.099040	1,609.77			
School Relevy					5,035.57			
L.v. Fire Protection TOTAL	21,500	0.0	315,700.00	.696210	219.79			
If 65 or over, and this is your primary residence, you may be								
eligible for a Sr. Citizen exemption.	eligible for a Sr. Citizen exemption. You must apply by 3/1.							

Property description(s): 25 04 07

PENALI	Y SCHEDULE	Penalty/Interest	<u>Amount</u>	Total Due
Due By:	01/31/2017	0.00	10,923.53	10,923.53
	02/28/2017	109.24	10,923.53	11,032.77
	03/31/2017	218.47	10,923.53	11,142.00

TOTAL TAXES DUE

\$10,923.53

Apply For Third Party Notification By: 11/01/2017

Dublin Rd (Off) Lot 15

#### CHECK BOX [ ] AND RETURN ENTIRE BILL FOR RECEIPT

2017 TOWN & COUNTY TAXES RECEIVER'S STUB Mansfield Town of: School: Catt-LV Central

Pay By: 01/31/2017 0.00 02/28/2017

03/31/2017

10,923.53 109.24 10,923.53 10,923.53 218.47

10,923,53 11,032.77 11,142.00

Bill No. 000919 046000 54.002-1-24.13

**Bank Code** 

TOTAL TAXES DUE

\$10,923.53

Welge Alexander Welge Stephanie PO Box 1276 Bradford, PA 16701

Property Address:



\* For Fiscal Year 01/01/2017 to 12/31/2017

\* Warrant Date 01/01/2017

Bill No. Sequence No.

000920 831

ience No. 831 Page No. 1 of 1

# MAKE CHECKS PAYABLE TO:

Betty Jane Horning, Collector Town of Mansfield 7691 Toad Hollow Rd Little Valley, NY 14755 716-938-9360 716-257-9288

#### TO PAY IN PERSON

Monday 9:30AM-3:30PM Thursday 5PM-8PM Saturday 9AM-1PM At Mansfield Town Hall 7691 Toad Hollow Rd SWIS S/B/L ADDRESS & LEGAL DESCRIPTION & CK DIGIT

046000 45.004-1-25.2

**Address:** 6699 Schuppenhauer Rd

**Town of:** Mansfield **School:** Catt-LV Central

NYS Tax & Finance School District Code:

130,000

100.00

130,000

210 - 1 Family Res Roll Sect. 1

Parcel Acreage:

29.60

Account No. 1040

Bank Code

**Estimated State Aid:** 

CNTY 21,300,484

TOWN 143,891

Salamanca, NY 14779

Welker David

Welker Nancy

6699 Shuppenhouer Rd

PROPERTY TAXPAYER'S BILL OF RIGHTS

The Total Assessed Value of this property is:

The Uniform Percentage of Value used to establish assessments in your municipality was:

The assessor estimates the Full Market Value of this property as of July 1, 2015 was:

If you feel your assessment is too high, you have the right to seek a reduction in the future. For further information, please talk to your assessor or go to www.cattco.org/real\_property. Please note that the period for filing complaints on the above assessment has passed.

Exemption Value Tax Purpose Full Value Estimate Exemption Value Tax Purpose Full Value Estimate

PROPERTY TAXE	<u>S</u>		% Change From	Taxable Assessed Value or Units	Rates per \$1000	
<b>Taxing Purpose</b>		Total Tax Levy	Prior Year		or per Unit	Tax Amount
County Tax - 2017		54,596,538	2.2	130,000.00	12.855235	1,671.18
Town Tax - 2017		609,801	10.4	130,000.00	5.099040	662.88
Fire	TOTAL	55,000	1.0	130,000.00	1.249200	162.40
If 65 or over, and this is your primary residence, you may be						
eligible for a Sr. Citizen exemption. You must apply by 3/1.						
For more information	n, call your asso	essor at 716/307-3959				

Property description(s): 43 44 4 7

Penalty/Interest	<u>Amount</u>	Total Due
0.00	2,496.46	2,496.46
24.96	2,496.46	2,521.42
49.93	2,496.46	2,546.39
	<b>0.00</b> 24.96	0.00         2,496.46           24.96         2,496.46

TOTAL TAXES DUE

\$2,496.46

Apply For Third Party Notification By: 11/01/2017

Taxes paid by \_\_\_\_\_CA CF

#### CHECK BOX [ ] AND RETURN ENTIRE BILL FOR RECEIPT

Bill No. 000920 2017 TOWN & COUNTY TAXES 046000 45.004-1-25.2 RECEIVER'S STUB Mansfield Town of: Pay By: 01/31/2017 **Bank Code** 0.00 2,496,46 2,496,46 School: Catt-LV Central 02/28/2017 24.96 2,496.46 2,521.42 Property Address: TOTAL TAXES DUE 6699 Schuppenhauer Rd 03/31/2017 49.93 2,496.46 2,546.39 \$2,496.46

Welker David Welker Nancy 6699 Shuppenhouer Rd Salamanca, NY 14779



\* For Fiscal Year 01/01/2017 to 12/31/2017

\* Warrant Date 01/01/2017

Bill No. Sequence No.

000921 832 1 of 1

Page No.

#### MAKE CHECKS PAYABLE TO:

Betty Jane Horning, Collector Town of Mansfield 7691 Toad Hollow Rd Little Valley, NY 14755 716-938-9360 716-257-9288

#### TO PAY IN PERSON

Monday 9:30AM-3:30PM Thursday 5PM-8PM Saturday 9AM-1PM At Mansfield Town Hall 7691 Toad Hollow Rd

# SWIS S/B/L ADDRESS & LEGAL DESCRIPTION & CK DIGIT

54.001-2-11.7 046000 Address: Off Hart Rd Town of: Mansfield Catt-LV Central School:

NYS Tax & Finance School District Code:

910 - Priv forest Roll Sect. 1

Parcel Acreage: 53.07

Account No.

**Bank Code** 

CNTY 21,300,484 **Estimated State Aid:** 40,100

TOWN 143,891

PROPERTY TAXPAYER'S BILL OF RIGHTS The Total Assessed Value of this property is:

Wellsville Timber Corp

C/O Stuart Bauer PO Box 515

Fredonia, NY 14063

The Uniform Percentage of Value used to establish assessments in your municipality was: 100.00 The assessor estimates the Full Market Value of this property as of July 1, 2015 was: 40,100

If you feel your assessment is too high, you have the right to seek a reduction in the future. For further information, please talk to your assessor or go to www.cattco.org/real\_property. Please note that the period for filing complaints

on the above assessment has passed.

Value Tax Purpose Full Value Estimate Value Exemption Exemption Tax Purpose Full Value Estimate 23,200 CO/TOWN/SCH Forest/a74 23,200

PROPERTY TAXES <u>Taxing Purpose</u>	Total Tax Levy	% Change From <u>Prior Year</u>	Taxable Assessed Value or Units	Rates per \$1000 or per Unit	Tax Amount		
County Tax - 2017	54,596,538	2.2	16,900.00	12.855235	217.25		
Town Tax - 2017	609,801	10.4	16,900.00	5.099040	86.17		
L.v. Fire Protection TOTAL	21,500	0.0	40,100.00	.696210	27.92		
If 65 or over, and this is your primar	ry residence, you may be						
eligible for a Sr. Citizen exemption.	eligible for a Sr. Citizen exemption. You must apply by 3/1.						

MAY BE SUBJECT TO PAYMENT UNDER RPTL 480-A UNTIL 2025

For more information, call your assessor at 716/307-3959

Property description(s): 58 4 7

Penaity/Interest	Amount	<u> 1 otai Due</u>
0.00	331.34	331.34
3.31	331.34	334.65
6.63	331.34	337.97
	3.31	0.00         331.34           3.31         331.34

TOTAL TAXES DUE

\$331.34

Apply For Third Party Notification By: 11/01/2017

#### CHECK BOX [ ] AND RETURN ENTIRE BILL FOR RECEIPT

Bill No. 000921 2017 TOWN & COUNTY TAXES 046000 54.001-2-11.7 RECEIVER'S STUB Mansfield Town of: Pay By: 01/31/2017 Bank Code 0.00 331.34 331.34 School: Catt-LV Central 02/28/2017 3.31 331.34 334.65 Property Address: Off Hart Rd TOTAL TAXES DUE 03/31/2017 331.34 337.97 6.63 \$331.34

Wellsville Timber Corp C/O Stuart Bauer PO Box 515 Fredonia, NY 14063



\* For Fiscal Year 01/01/2017 to 12/31/2017

Bill No. Sequence No.

44.29

000922

Page No. 1 of 1

833

MAKE CHECKS PAYABLE TO:

\* Warrant Date 01/01/2017

Betty Jane Horning, Collector Town of Mansfield 7691 Toad Hollow Rd Little Valley, NY 14755 716-938-9360 716-257-9288

#### TO PAY IN PERSON

Monday 9:30AM-3:30PM Thursday 5PM-8PM Saturday 9AM-1PM At Mansfield Town Hall 7691 Toad Hollow Rd

Welsh Daniel F Welsh Nicholas E 10710 Applewood Rd North Collins, NY 14111

## SWIS S/B/L ADDRESS & LEGAL DESCRIPTION & CK DIGIT

45.003-1-2 046000 Address: 6948 W Hill Rd Town of: Mansfield Catt-LV Central School:

NYS Tax & Finance School District Code:

70,000

260 - Seasonal res Roll Sect. 1

Parcel Acreage: Account No.

**Bank Code** 

**Estimated State Aid:** 

CNTY 21,300,484

TOWN 143,891

PROPERTY TAXPAYER'S BILL OF RIGHTS

The Total Assessed Value of this property is:

The Uniform Percentage of Value used to establish assessments in your municipality was: 100.00 The assessor estimates the Full Market Value of this property as of July 1, 2015 was: 70,000

If you feel your assessment is too high, you have the right to seek a reduction in the future. For further information, please talk to your assessor or go to www.cattco.org/real\_property. Please note that the period for filing complaints on the above assessment has passed.

For more information, call your assessor at 716/307-3959

Value Tax Purpose Full Value Estimate Value Exemption Exemption Tax Purpose Full Value Estimate

PROPERTY TAXES Taxing Purpose	<u>S</u>	Total Tax Levy	% Change From <u>Prior Year</u>	Taxable Assessed Value or Units	Rates per \$1000 or per Unit	Tax Amount
County Tax - 2017		54,596,538	2.2	70,000.00	12.855235	899.87
Town Tax - 2017		609,801	10.4	70,000.00	5.099040	356.93
L.v. Fire Protection	TOTAL	21,500	0.0	70,000.00	.696210	48.73
If 65 or over, and this is your primary residence, you may be						
eligible for a Sr. Citiz	en exemption	You must apply by 3/1				

Property description(s): 68 04 07

PENALTY SCHEDULE	Penalty/Interest	<b>Amount</b>	Total Due
Due By: 01/31/2017	0.00	1,305.53	1,305.53
02/28/2017	13.06	1,305.53	1,318.59
03/31/2017	26.11	1,305.53	1,331.64

TOTAL TAXES DUE

\$1,305.53

Apply For Third Party Notification By: 11/01/2017

#### CHECK BOX [ ] AND RETURN ENTIRE BILL FOR RECEIPT

Bill No. 000922 2017 TOWN & COUNTY TAXES 046000 RECEIVER'S STUB 45.003-1-2 Mansfield Town of: Pay By: 01/31/2017 **Bank Code** 0.00 1.305.53 1.305.53 School: Catt-LV Central 02/28/2017 13.06 1,305.53 1,318.59 Property Address: 6948 W Hill Rd TOTAL TAXES DUE 03/31/2017 1,305.53 1,331.64 26.11 \$1,305.53

Welsh Daniel F Welsh Nicholas E 10710 Applewood Rd North Collins, NY 14111



\* For Fiscal Year 01/01/2017 to 12/31/2017

\* Warrant Date 01/01/2017

Bill No. Sequence No.

000923 834

Page No.

1 of 1

MAKE CHECKS PAYABLE TO:

Betty Jane Horning, Collector Town of Mansfield 7691 Toad Hollow Rd Little Valley, NY 14755 716-938-9360 716-257-9288

#### TO PAY IN PERSON

Monday 9:30AM-3:30PM Thursday 5PM-8PM Saturday 9AM-1PM At Mansfield Town Hall 7691 Toad Hollow Rd

Westendorf Esther Westendorf Neal 4710 Abbott Rd Orchard Park, NY 14127

## SWIS S/B/L ADDRESS & LEGAL DESCRIPTION & CK DIGIT

54.002-1-15 046000

Address: 7828 Dublin Hollow Rd

Town of: Mansfield Catt-LV Central School:

NYS Tax & Finance School District Code:

240 - Rural res Roll Sect. 1

95.00

Parcel Acreage: Account No.

**Bank Code** 

CNTY 21,300,484 **Estimated State Aid:** 

119,800

100.00

119,800

TOWN 143,891

PROPERTY TAXPAYER'S BILL OF RIGHTS

The Total Assessed Value of this property is:

For more information, call your assessor at 716/307-3959

The Uniform Percentage of Value used to establish assessments in your municipality was: The assessor estimates the Full Market Value of this property as of July 1, 2015 was:

If you feel your assessment is too high, you have the right to seek a reduction in the future. For further information, please talk to your assessor or go to www.cattco.org/real\_property. Please note that the period for filing complaints on the above assessment has passed.

Value Tax Purpose Full Value Estimate Value Exemption Exemption Tax Purpose Full Value Estimate

PROPERTY TAXES			% Change From	Taxable Assessed Value or Units	Rates per \$1000	
Taxing Purpose		Total Tax Levy	Prior Year		or per Unit	Tax Amount
County Tax - 2017		54,596,538	2.2	119,800.00	12.855235	1,540.06
Town Tax - 2017		609,801	10.4	119,800.00	5.099040	610.86
L.v. Fire Protection	TOTAL	21,500	0.0	119,800.00	.696210	83.41
If 65 or over, and this is your primary residence, you may be						
eligible for a Sr. Citize	n exemption.	You must apply by 3/1.				

Property description(s): 26 04 07

Penaity/Interest	<u>Amount</u>	<u> 1 otai Due</u>
0.00	2,234.33	2,234.33
22.34	2,234.33	2,256.67
44.69	2,234.33	2,279.02
	<b>0.00</b> 22.34	0.00     2,234.33       22.34     2,234.33

TOTAL TAXES DUE

\$2,234.33

Apply For Third Party Notification By: 11/01/2017

#### CHECK BOX [ ] AND RETURN ENTIRE BILL FOR RECEIPT

Bill No. 000923 2017 TOWN & COUNTY TAXES 046000 RECEIVER'S STUB 54.002-1-15 Mansfield Town of: Pay By: 01/31/2017 **Bank Code** 0.00 2,234,33 2,234,33 School: Catt-LV Central 02/28/2017 22.34 2,234.33 2,256.67 Property Address: 7828 Dublin Hollow Rd TOTAL TAXES DUE 03/31/2017 44.69 2,234.33 2,279.02 \$2,234.33

Westendorf Esther Westendorf Neal 4710 Abbott Rd Orchard Park, NY 14127



\* For Fiscal Year 01/01/2017 to 12/31/2017

Bill No. Sequence No.

000924

Page No.

835 1 of 1

MAKE CHECKS PAYABLE TO:

\* Warrant Date 01/01/2017

Betty Jane Horning, Collector Town of Mansfield 7691 Toad Hollow Rd Little Valley, NY 14755 716-938-9360 716-257-9288

#### TO PAY IN PERSON

Monday 9:30AM-3:30PM Thursday 5PM-8PM Saturday 9AM-1PM At Mansfield Town Hall 7691 Toad Hollow Rd

Westmont Ridge Homeowners Asso 6921 Route 242 PO Box 279

Ellicottville, NY 14731

## SWIS S/B/L ADDRESS & LEGAL DESCRIPTION & CK DIGIT

55.001-2-32.2 046000 Address: Westmont Ridge Town of: Mansfield Ellicottville Cent School:

NYS Tax & Finance School District Code:

81.000

100.00

81.000

311 - Res vac land Roll Sect. 1 8.10

Parcel Acreage: Account No.

**Bank Code** 

**Estimated State Aid:** 

CNTY 21,300,484

TOWN 143,891

PROPERTY TAXPAYER'S BILL OF RIGHTS

The Total Assessed Value of this property is:

The Uniform Percentage of Value used to establish assessments in your municipality was: The assessor estimates the Full Market Value of this property as of July 1, 2015 was:

If you feel your assessment is too high, you have the right to seek a reduction in the future. For further information, please talk to your assessor or go to www.cattco.org/real\_property. Please note that the period for filing complaints

on the above assessment has passed.

For more information, call your assessor at 716/307-3959

Value Tax Purpose Full Value Estimate Value Exemption Exemption Tax Purpose Full Value Estimate

PROPERTY TAXES  Taxing Purpose	Total Tax Levy	% Change From <u>Prior Year</u>	Taxable Assessed Value or Units	Rates per \$1000 or per Unit	Tax Amount
County Tax - 2017	54,596,538	2.2	81,000.00	12.855235	1,041.27
Town Tax - 2017	609,801	10.4	81,000.00	5.099040	413.02
Evil Fire Protection TOTAL	24,291	0.0	81,000.00	.525293	42.55
If 65 or over, and this is your primary residence, you may be					
eligible for a Sr. Citizen exemption.	You must apply by 3/1.				

PENALTY SCHEDULE	Penalty/Interest	<b>Amount</b>	<b>Total Due</b>
Due By: 01/31/2017	0.00	1,496.84	1,496.84
02/28/2017	14.97	1,496.84	1,511.81
03/31/2017	29.94	1,496.84	1,526.78

TOTAL TAXES DUE

\$1,496.84

Apply For Third Party Notification By: 11/01/2017

#### CHECK BOX [ ] AND RETURN ENTIRE BILL FOR RECEIPT

Mansfield Town of: School: Ellicottville Cent Property Address: Westmont Ridge

RECEIVER'S STUB Pay By: 01/31/2017 0.00 02/28/2017 14.97

03/31/2017

2017 TOWN & COUNTY TAXES

29.94

1,496.84 1,496.84 1,496.84 1.496.84 1,511.81 1,526.78

Bill No. 000924 046000 55.001-2-32.2

**Bank Code** 

TOTAL TAXES DUE

\$1,496.84

Westmont Ridge Homeowners Asso 6921 Route 242 PO Box 279 Ellicottville, NY 14731



\* For Fiscal Year 01/01/2017 to 12/31/2017

\* Warrant Date 01/01/2017

Bill No. Sequence No.

000925 836

Page No.

1 of 1

#### MAKE CHECKS PAYABLE TO:

Betty Jane Horning, Collector Town of Mansfield 7691 Toad Hollow Rd Little Valley, NY 14755 716-938-9360 716-257-9288

#### TO PAY IN PERSON

Monday 9:30AM-3:30PM Thursday 5PM-8PM Saturday 9AM-1PM At Mansfield Town Hall 7691 Toad Hollow Rd

# SWIS S/B/L ADDRESS & LEGAL DESCRIPTION & CK DIGIT

46.003-1-4.4 046000

Address: 7479 Boyce Hill Rd

Town of: Mansfield Ellicottville Cent School:

NYS Tax & Finance School District Code:

210 - 1 Family Res Roll Sect. 1

2.84

Parcel Acreage:

Account No.

**Bank Code** 

CNTY 21,300,484 **Estimated State Aid:** 

TOWN 143,891

PROPERTY TAXPAYER'S BILL OF RIGHTS The Total Assessed Value of this property is:

Whaley Melissa L

Ellicottville, NY 14731

PO Box 1714

255,000 The Uniform Percentage of Value used to establish assessments in your municipality was: 100.00 The assessor estimates the Full Market Value of this property as of July 1, 2015 was: 255,000

If you feel your assessment is too high, you have the right to seek a reduction in the future. For further information, please talk to your assessor or go to www.cattco.org/real\_property. Please note that the period for filing complaints

on the above assessment has passed.

For more information, call your assessor at 716/307-3959

Value Tax Purpose Full Value Estimate Value Exemption Exemption Tax Purpose Full Value Estimate

PROPERTY TAXES			% Change From	Taxable Assessed Value or Units	Rates per \$1000	
Taxing Purpose		Total Tax Levy	Prior Year		or per Unit	Tax Amount
County Tax - 2017		54,596,538	2.2	255,000.00	12.855235	3,278.08
Town Tax - 2017		609,801	10.4	255,000.00	5.099040	1,300.26
Fire	TOTAL	55,000	1.0	255,000.00	1.249200	318.55
If 65 or over, and this	is your prima	ry residence, you may be				
eligible for a Sr. Citizen exemption. You must apply by 3/1.						

Property description(s): 12,20 04 07

Penalty/Interest	<u>Amount</u>	Total Due
0.00	4,896.89	4,896.89
48.97	4,896.89	4,945.86
97.94	4,896.89	4,994.83
	<b>0.00</b> 48.97	<b>0.00 4,896.89</b> 48.97 4,896.89

TOTAL TAXES DUE

\$4,896.89

Apply For Third Party Notification By: 11/01/2017

#### CHECK BOX [ ] AND RETURN ENTIRE BILL FOR RECEIPT

Bill No. 000925 2017 TOWN & COUNTY TAXES 046000 46.003-1-4.4 RECEIVER'S STUB Mansfield Town of: Pay By: 01/31/2017 **Bank Code** 0.00 4.896.89 4.896.89 School: Ellicottville Cent 02/28/2017 48.97 4,896.89 4,945.86 Property Address: 7479 Boyce Hill Rd TOTAL TAXES DUE 97.94 03/31/2017 4,896.89 4,994.83 \$4,896.89

Whaley Melissa L PO Box 1714 Ellicottville, NY 14731



\* For Fiscal Year 01/01/2017 to 12/31/2017

\* Warrant Date 01/01/2017

Bill No. Sequence No.

000926 837

Page No. 837

## MAKE CHECKS PAYABLE TO:

Betty Jane Horning, Collector Town of Mansfield 7691 Toad Hollow Rd Little Valley, NY 14755 716-938-9360 716-257-9288

#### TO PAY IN PERSON

Monday 9:30AM-3:30PM Thursday 5PM-8PM Saturday 9AM-1PM At Mansfield Town Hall 7691 Toad Hollow Rd

# SWIS S/B/L ADDRESS & LEGAL DESCRIPTION & CK DIGIT

046000 37.003-1-17Address: 7230 Plato RdTown of: MansfieldSchool: Ellicottville Cent

NYS Tax & Finance School District Code:

120,000

100.00

120,000

210 - 1 Family Res Roll Sect. 1

Parcel Acreage: 2.66

Account No. 0427

Bank Code

**Estimated State Aid:** 

CNTY 21,300,484

TOWN 143,891

PROPERTY TAXPAYER'S BILL OF RIGHTS

Wheaton Charles

Wheaton Carol A 7230 Plato Rd

East Otto, NY 14729

The Total Assessed Value of this property is:

The **Uniform Percentage of Value** used to establish assessments in your municipality was:

The assessor estimates the **Full Market Value** of this property **as of July 1, 2015 was:** 

If you feel your assessment is too high, you have the right to seek a reduction in the future. For further information, please talk to your assessor or go to www.cattco.org/real\_property. Please note that the period for filing complaints

on the above assessment has passed.

For more information, call your assessor at 716/307-3959

**Exemption** Value Tax Purpose Full Value Estimate **Exemption** Value Tax Purpose Full Value Estimate

PROPERTY TAXE	<u>S</u>		% Change From	Taxable Assessed Value or Units	Rates per \$1000		
Taxing Purpose		Total Tax Levy	Prior Year		or per Unit	Tax Amount	
County Tax - 2017		54,596,538	2.2	120,000.00	12.855235	1,542.63	
Town Tax - 2017		609,801	10.4	120,000.00	5.099040	611.88	
Fire	TOTAL	55,000	1.0	120,000.00	1.249200	149.90	
If 65 or over, and this is your primary residence, you may be							
eligible for a Sr. Citizen exemption. You must apply by 3/1.							

Property description(s): 16 04 07

PENALTY SCHEDULE	renaity/interest	Amount	10tai Due
Due By: 01/31/2017	0.00	2,304.41	2,304.41
02/28/2017	23.04	2,304.41	2,327.45
03/31/2017	46.09	2,304.41	2,350.50
05/51/2017	40.07	2,304.41	2,330

TOTAL TAXES DUE

\$2,304.41

Apply For Third Party Notification By: 11/01/2017

Taxes paid by \_\_\_\_\_CA CF

#### CHECK BOX [ ] AND RETURN ENTIRE BILL FOR RECEIPT

Bill No. 000926 2017 TOWN & COUNTY TAXES 046000 RECEIVER'S STUB 37.003-1-17 Mansfield Town of: Pay By: 01/31/2017 **Bank Code** 0.00 2.304.41 2,304,41 School: Ellicottville Cent 02/28/2017 23.04 2,304.41 2,327.45 7230 Plato Rd Property Address: TOTAL TAXES DUE 03/31/2017 46.09 2,304.41 2,350.50 \$2,304.41

Wheaton Charles Wheaton Carol A 7230 Plato Rd East Otto, NY 14729



\* For Fiscal Year 01/01/2017 to 12/31/2017

\* Warrant Date 01/01/2017

Bill No. Sequence No.

000927 838

Page No.

1 of 1

## MAKE CHECKS PAYABLE TO:

Betty Jane Horning, Collector Town of Mansfield 7691 Toad Hollow Rd Little Valley, NY 14755 716-938-9360 716-257-9288

#### TO PAY IN PERSON

Monday 9:30AM-3:30PM Thursday 5PM-8PM Saturday 9AM-1PM At Mansfield Town Hall 7691 Toad Hollow Rd

Whelan Gregory F Whelan Nancy S 5299-F Chestnut Ridge Rd Orchard Park, NY 14127

## SWIS S/B/L ADDRESS & LEGAL DESCRIPTION & CK DIGIT

46.003-1-43.13 046000 Address: 7463 Watson Rd Town of: Mansfield Ellicottville Cent School:

NYS Tax & Finance School District Code:

210 - 1 Family Res Roll Sect. 1

Parcel Acreage: 5.20

Account No.

**Bank Code** 

CNTY 21,300,484 **Estimated State Aid:** 212,000

100.00

212,000

TOWN 143,891

PROPERTY TAXPAYER'S BILL OF RIGHTS

The Total Assessed Value of this property is:

For more information, call your assessor at 716/307-3959

The Uniform Percentage of Value used to establish assessments in your municipality was: The assessor estimates the Full Market Value of this property as of July 1, 2015 was:

If you feel your assessment is too high, you have the right to seek a reduction in the future. For further information, please talk to your assessor or go to www.cattco.org/real\_property. Please note that the period for filing complaints on the above assessment has passed.

Value Tax Purpose Full Value Estimate Value Exemption Exemption Tax Purpose Full Value Estimate

PROPERTY TAXES		% Change From	Taxable Assessed Value or Units	Rates per \$1000				
Taxing Purpose	Total Tax Levy	Prior Year	Tunusci i zisesseu Vuitue or einius	or per Unit	Tax Amount			
County Tax - 2017	54,596,538	2.2	212,000.00	12.855235	2,725.31			
Town Tax - 2017	609,801	10.4	212,000.00	5.099040	1,081.00			
Evil Fire Protection TOTAL	24,291	0.0	212,000.00	.525293	111.36			
If 65 or over, and this is your primary residence, you may be								
eligible for a Sr. Citizen exemption. You must apply by 3/1.								

Property description(s): 19 04 07

Penaity/Interest	Amount	<u> 1 otai Due</u>
0.00	3,917.67	3,917.67
39.18	3,917.67	3,956.85
78.35	3,917.67	3,996.02
	<b>0.00</b> 39.18	0.00     3,917.67       39.18     3,917.67

TOTAL TAXES DUE

\$3,917.67

Apply For Third Party Notification By: 11/01/2017

#### CHECK BOX [ ] AND RETURN ENTIRE BILL FOR RECEIPT

Bill No. 000927 2017 TOWN & COUNTY TAXES 046000 46.003-1-43.13 RECEIVER'S STUB Mansfield Town of: Pay By: 01/31/2017 **Bank Code** 0.00 3.917.67 3.917.67 School: Ellicottville Cent 02/28/2017 39.18 3,917.67 3,956.85 Property Address: 7463 Watson Rd TOTAL TAXES DUE 03/31/2017 78.35 3,917.67 3,996.02 \$3,917.67

Whelan Gregory F Whelan Nancy S 5299-F Chestnut Ridge Rd Orchard Park, NY 14127



\* For Fiscal Year 01/01/2017 to 12/31/2017

\* Warrant Date 01/01/2017

Bill No. Sequence No.

000928 839

Page No. 1 of 1

## MAKE CHECKS PAYABLE TO:

Betty Jane Horning, Collector Town of Mansfield 7691 Toad Hollow Rd Little Valley, NY 14755 716-938-9360 716-257-9288

#### TO PAY IN PERSON

Monday 9:30AM-3:30PM Thursday 5PM-8PM Saturday 9AM-1PM At Mansfield Town Hall 7691 Toad Hollow Rd

Whelan Gregory F Whelan Nancy S 5299-F Chestnut Ridge Rd Orchard Park, NY 14127

## SWIS S/B/L ADDRESS & LEGAL DESCRIPTION & CK DIGIT

46.003-1-43.15 046000 Address: Watson Rd Town of: Mansfield Ellicottville Cent School:

NYS Tax & Finance School District Code:

25,900

311 - Res vac land Roll Sect. 1

Parcel Acreage: 4.90 Account No.

**Bank Code** 

**Estimated State Aid:** 

CNTY 21,300,484

TOWN 143,891

PROPERTY TAXPAYER'S BILL OF RIGHTS The Total Assessed Value of this property is:

The Uniform Percentage of Value used to establish assessments in your municipality was: 100.00 The assessor estimates the Full Market Value of this property as of July 1, 2015 was: 25,900

If you feel your assessment is too high, you have the right to seek a reduction in the future. For further information, please talk to your assessor or go to www.cattco.org/real\_property. Please note that the period for filing complaints on the above assessment has passed.

Exemption	Value	Tax Purpose	Full Value Estimate	<u>Exemption</u>	Value	Tax Purpose	Full Value Estimate
-----------	-------	-------------	---------------------	------------------	-------	-------------	---------------------

PROPERTY TAXES		% Change From	Taxable Assessed Value or Units	Rates per \$1000				
Taxing Purpose	Total Tax Levy	Prior Year		or per Unit	Tax Amount			
County Tax - 2017	54,596,538	2.2	25,900.00	12.855235	332.95			
Town Tax - 2017	609,801	10.4	25,900.00	5.099040	132.07			
Evil Fire Protection TOTAL	24,291	0.0	25,900.00	.525293	13.61			
If 65 or over, and this is your primary residence, you may be								
eligible for a Sr. Citizen exemption. You must apply by 3/1.								
For more information, call your assessor at 716/307-3959								

Property description(s): 19 04 07

Penaity/Interest	<u>Amount</u>	<u> 1 otai Due</u>
0.00	478.63	478.63
4.79	478.63	483.42
9.57	478.63	488.20
	<b>0.00</b> 4.79	<b>0.00 478.63</b> 4.79 478.63

TOTAL TAXES DUE

\$478.63

Apply For Third Party Notification By: 11/01/2017

#### CHECK BOX [ ] AND RETURN ENTIRE BILL FOR RECEIPT

Bill No. 000928 2017 TOWN & COUNTY TAXES 046000 46.003-1-43.15 RECEIVER'S STUB Mansfield Town of: Pay By: 01/31/2017 **Bank Code** 0.00 478.63 478.63 School: Ellicottville Cent 02/28/2017 4.79 478.63 483.42 Property Address: Watson Rd TOTAL TAXES DUE 03/31/2017 9.57 478.63 488.20 \$478.63

Whelan Gregory F Whelan Nancy S 5299-F Chestnut Ridge Rd Orchard Park, NY 14127



\* For Fiscal Year 01/01/2017 to 12/31/2017

\* Warrant Date 01/01/2017

Bill No. Sequence No.

000929 840

Page No.

1 of 1

#### MAKE CHECKS PAYABLE TO:

Betty Jane Horning, Collector Town of Mansfield 7691 Toad Hollow Rd Little Valley, NY 14755 716-938-9360 716-257-9288

#### TO PAY IN PERSON

Monday 9:30AM-3:30PM Thursday 5PM-8PM Saturday 9AM-1PM At Mansfield Town Hall 7691 Toad Hollow Rd

Whelan Nancy S 5299-F Chestnut Ridge Rd Orchard Park, NY 14127

## SWIS S/B/L ADDRESS & LEGAL DESCRIPTION & CK DIGIT

46.003-1-43.9 046000 Address: Watson Rd Town of: Mansfield Ellicottville Cent School:

NYS Tax & Finance School District Code:

314 - Rural vac<10 Roll Sect. 1 5.00

Parcel Acreage: Account No.

**Estimated State Aid:** 

**Bank Code** 

CNTY 21,300,484

TOWN 143,891

### PROPERTY TAXPAYER'S BILL OF RIGHTS

The Total Assessed Value of this property is:

For more information, call your assessor at 716/307-3959

30,000 The Uniform Percentage of Value used to establish assessments in your municipality was: 100.00 The assessor estimates the Full Market Value of this property as of July 1, 2015 was: 30,000

If you feel your assessment is too high, you have the right to seek a reduction in the future. For further information, please talk to your assessor or go to www.cattco.org/real\_property. Please note that the period for filing complaints on the above assessment has passed.

Value Tax Purpose Full Value Estimate Value Exemption Exemption Tax Purpose Full Value Estimate

PROPERTY TAXES  Taxing Purpose		Total Tax Levy	% Change From <u>Prior Year</u>	Taxable Assessed Value or Units	Rates per \$1000 or per Unit	Tax Amount	
County Tax - 2017		54,596,538	2.2	30,000.00	12.855235	385.66	
Town Tax - 2017		609,801	10.4	30,000.00	5.099040	152.97	
Evil Fire Protection	TOTAL	24,291	0.0	30,000.00	.525293	15.76	
If 65 or over, and this is your primary residence, you may be eligible for a Sr. Citizen exemption. You must apply by 3/1.							

Property description(s): 19 04 07 Ff 420.00

Penalty/Interest	Amount	<u> 1 otal Due</u>
0.00	554.39	554.39
5.54	554.39	559.93
11.09	554.39	565.48
	<b>0.00</b> 5.54	0.00     554.39       5.54     554.39

TOTAL TAXES DUE

\$554.39

Apply For Third Party Notification By: 11/01/2017

#### CHECK BOX [ ] AND RETURN ENTIRE BILL FOR RECEIPT

Bill No. 000929 2017 TOWN & COUNTY TAXES 046000 46.003-1-43.9 RECEIVER'S STUB Mansfield Town of: Pay By: 01/31/2017 **Bank Code** 0.00 554.39 554.39 School: Ellicottville Cent 02/28/2017 5.54 554.39 559.93 Property Address: Watson Rd TOTAL TAXES DUE 03/31/2017 11.09 554.39 565.48 \$554.39

Whelan Nancy S 5299-F Chestnut Ridge Rd Orchard Park, NY 14127



\* For Fiscal Year 01/01/2017 to 12/31/2017

\* Warrant Date 01/01/2017

Bill No. Sequence No.

000930 841

Page No.

1 of 1

.20

# MAKE CHECKS PAYABLE TO:

Betty Jane Horning, Collector Town of Mansfield 7691 Toad Hollow Rd Little Valley, NY 14755 716-938-9360 716-257-9288

#### TO PAY IN PERSON

Monday 9:30AM-3:30PM Thursday 5PM-8PM Saturday 9AM-1PM At Mansfield Town Hall 7691 Toad Hollow Rd

55.001-1-4.19 046000

Address: Watson Rd Town of: Mansfield Ellicottville Cent School:

NYS Tax & Finance School District Code:

36,700

100.00

36,700

311 - Res vac land Roll Sect. 1 5.17

SWIS S/B/L ADDRESS & LEGAL DESCRIPTION & CK DIGIT

Parcel Acreage: Account No. 1134

**Estimated State Aid:** 

**Bank Code** 

CNTY 21,300,484

TOWN 143,891

Whistler Susan C Whistler Thomas P PO Box 569

Ellicottville, NY 14731

PROPERTY TAXPAYER'S BILL OF RIGHTS

The Total Assessed Value of this property is:

The Uniform Percentage of Value used to establish assessments in your municipality was:

The assessor estimates the Full Market Value of this property as of July 1, 2015 was:

If you feel your assessment is too high, you have the right to seek a reduction in the future. For further information, please talk to your assessor or go to www.cattco.org/real\_property. Please note that the period for filing complaints on the above assessment has passed.

Value Tax Purpose Full Value Estimate Value Exemption Exemption Tax Purpose Full Value Estimate

PROPERTY TAXES		% Change From	Taxable Assessed Value or Units	Rates per \$1000				
Taxing Purpose	Total Tax Levy	Prior Year		or per Unit	Tax Amount			
County Tax - 2017	54,596,538	2.2	36,700.00	12.855235	471.79			
Town Tax - 2017	609,801	10.4	36,700.00	5.099040	187.13			
Evil Fire Protection TOTAL	24,291	0.0	36,700.00	.525293	19.28			
If 65 or over, and this is your primary residence, you may be								
eligible for a Sr. Citizen exemption. You must apply by 3/1.								
For more information, call your assessor at 716/307-3959								

PENALTY SCHEDULE	Penalty/Interest	Amount	<b>Total Due</b>	TOTAL TAXES DIE	¢./70
Due By: 01/31/2017	0.00	678.20	678.20	TOTAL TAXES DUE	<b>\$678.</b>
02/28/2017	6.78	678.20	684.98		
03/31/2017	13.56	678.20	691.76		

Apply For Third Party Notification By: 11/01/2017

CHECK BOX [ ] AND RETURN ENTIRE BILL FOR RECEIPT

Bill No. 000930 2017 TOWN & COUNTY TAXES 046000 55.001-1-4.19 RECEIVER'S STUB Mansfield Town of: Pay By: 01/31/2017 **Bank Code** 0.00 678.20 678.20 School: Ellicottville Cent 02/28/2017 6.78 678.20 684.98 Property Address: Watson Rd TOTAL TAXES DUE 678.20 691.76 03/31/2017 13.56 \$678.20

Whistler Susan C Whistler Thomas P PO Box 569 Ellicottville, NY 14731



\* For Fiscal Year 01/01/2017 to 12/31/2017

\* Warrant Date 01/01/2017

Bill No. Sequence No. Page No.

000932

1 of 1

842

#### MAKE CHECKS PAYABLE TO:

Betty Jane Horning, Collector Town of Mansfield 7691 Toad Hollow Rd Little Valley, NY 14755 716-938-9360 716-257-9288

#### TO PAY IN PERSON

Monday 9:30AM-3:30PM Thursday 5PM-8PM Saturday 9AM-1PM At Mansfield Town Hall 7691 Toad Hollow Rd

Widger D Travis Widger Laura M 7452 Boyce Hill Rd Ellicottville, NY 14731

## SWIS S/B/L ADDRESS & LEGAL DESCRIPTION & CK DIGIT

46.001-1-15.8 046000

Address: 7452 Boyce Hill Rd

Town of: Mansfield Ellicottville Cent **School:** 

NYS Tax & Finance School District Code:

260 - Seasonal res Roll Sect. 1

Parcel Acreage:

11.20

Account No. 1179

**Bank Code** 

CNTY 21,300,484 **Estimated State Aid:** 

TOWN 143,891

#### PROPERTY TAXPAYER'S BILL OF RIGHTS

The Total Assessed Value of this property is:

87,250 The Uniform Percentage of Value used to establish assessments in your municipality was: 100.00 The assessor estimates the Full Market Value of this property as of July 1, 2015 was: 87,250

If you feel your assessment is too high, you have the right to seek a reduction in the future. For further information, please talk to your assessor or go to www.cattco.org/real\_property. Please note that the period for filing complaints

on the above assessment has passed. Value Tax Purpose Full Value Estimate Exemption

Value Tax Purpose Full Value Estimate

Ag Dist CO/TOWN/SCH

For more information, call your assessor at 716/307-3959

PROPERTY T Taxing Purpo		Total Tax Levy	% Change From <u>Prior Year</u>	Taxable Assessed Value or Units	Rates per \$1000 or per Unit	Tax Amount	
County Tax - 2	017	54,596,538	2.2	87,250.00	12.855235	1,121.62	
Town Tax - 20	17	609,801	10.4	87,250.00	5.099040	444.89	
Fire	TOTAL	55,000	1.0	87,250.00	1.249200	108.99	
If 65 or over, and this is your primary residence, you may be							
eligible for a Sr. Citizen evernation. You must apply by 3/1							

MAY BE SUBJECT TO PAYMENT UNDER AG DIST LAW UNTIL 2020

PENALTY SCHEDULE		Penalty/Interest	Amount	<b>Total Due</b>	
Due By:	01/31/2017	0.00	1,675.50	1,675.50	
	02/28/2017	16.76	1,675.50	1,692.26	
	03/31/2017	33.51	1,675.50	1,709.01	

TOTAL TAXES DUE

Exemption

\$1,675.50

Apply For Third Party Notification By: 11/01/2017

7452 Boyce Hill Rd

#### CHECK BOX [ ] AND RETURN ENTIRE BILL FOR RECEIPT

2017 TOWN & COUNTY TAXES RECEIVER'S STUB Mansfield Town of: Pay By: 01/31/2017 School: Ellicottville Cent

0.00 1.675.50 1,675.50 02/28/2017 16.76 1,675.50 1,675.50 03/31/2017 33.51

1,692.26 1,709.01

046000 46.001-1-15.8

**Bank Code** 

Bill No.

TOTAL TAXES DUE \$1,675.50

000932

Widger D Travis Widger Laura M 7452 Boyce Hill Rd Ellicottville, NY 14731

Property Address:



\* For Fiscal Year 01/01/2017 to 12/31/2017

\* Warrant Date 01/01/2017

Bill No. Sequence No.

000933 843

Page No.

1 of 1

#### MAKE CHECKS PAYABLE TO:

Betty Jane Horning, Collector Town of Mansfield 7691 Toad Hollow Rd Little Valley, NY 14755 716-938-9360 716-257-9288

#### TO PAY IN PERSON

Monday 9:30AM-3:30PM Thursday 5PM-8PM Saturday 9AM-1PM At Mansfield Town Hall 7691 Toad Hollow Rd

SWIS S/B/L ADDRESS & LEGAL DESCRIPTION & CK DIGIT

46.001-1-15.1 046000

Address: 7446 Boyce Hill Rd

Town of: Mansfield Ellicottville Cent **School:** 

NYS Tax & Finance School District Code:

98,300

100.00

98,300

260 - Seasonal res Roll Sect. 1

Parcel Acreage: 35.15

Account No. 0141

**Bank Code** 

**Estimated State Aid:** 

CNTY 21,300,484

TOWN 143,891

PROPERTY TAXPAYER'S BILL OF RIGHTS

Widger G Peter

Widger Carolyn S PO Box 675

Ellicottville, NY 14731

The Total Assessed Value of this property is:

The Uniform Percentage of Value used to establish assessments in your municipality was: The assessor estimates the Full Market Value of this property as of July 1, 2015 was:

If you feel your assessment is too high, you have the right to seek a reduction in the future. For further information, please talk to your assessor or go to www.cattco.org/real\_property. Please note that the period for filing complaints

on the above assessment has passed.

Value Tax Purpose Full Value Estimate Value Exemption Exemption Tax Purpose Full Value Estimate Ag Dist 3,096 CO/TOWN/SCH 3,096

PROPERTY TAXES		% Change From	Taxable Assessed Value or Units	Rates per \$1000	
Taxing Purpose	Total Tax Levy	Prior Year		or per Unit	Tax Amount
County Tax - 2017	54,596,538	2.2	95,204.00	12.855235	1,223.87
Town Tax - 2017	609,801	10.4	95,204.00	5.099040	485.45
Evil Fire Protection TOTAL	24,291	0.0	98,300.00	.525293	51.64
If 65 or over, and this is your primary residence, you may be					

eligible for a Sr. Citizen exemption. You must apply by 3/1. For more information, call your assessor at 716/307-3959

MAY BE SUBJECT TO PAYMENT UNDER AG DIST LAW UNTIL 2020

Property description(s): 13 04 07

PENALTY SCHEDULE	Penalty/Interest	<b>Amount</b>	<b>Total Due</b>	TOTAL TAVECDIE
Due By: 01/31/2017	0.00	1,760.96	1,760.96	TOTAL TAXES DUE
02/28/2017	17.61	1,760.96	1,778.57	
03/31/2017	35.22	1,760.96	1,796.18	

\$1,760.96

Apply For Third Party Notification By: 11/01/2017

#### CHECK BOX [ ] AND RETURN ENTIRE BILL FOR RECEIPT

Bill No. 000933 2017 TOWN & COUNTY TAXES 046000 46.001-1-15.1 RECEIVER'S STUB Mansfield Town of: Pay By: 01/31/2017 **Bank Code** 0.00 1.760.96 1.760.96 School: Ellicottville Cent 02/28/2017 17.61 1,760.96 1,778.57 Property Address: TOTAL TAXES DUE 7446 Boyce Hill Rd 03/31/2017 1,760.96 1,796.18 35.22 \$1,760.96

Widger G Peter Widger Carolyn S PO Box 675 Ellicottville, NY 14731



\* For Fiscal Year 01/01/2017 to 12/31/2017

\* Warrant Date 01/01/2017

Bill No. Sequence No.

000934 844

Page No. 1 of 1

MAKE CHECKS PAYABLE TO:

Betty Jane Horning, Collector Town of Mansfield 7691 Toad Hollow Rd Little Valley, NY 14755 716-938-9360 716-257-9288

#### TO PAY IN PERSON

Monday 9:30AM-3:30PM Thursday 5PM-8PM Saturday 9AM-1PM At Mansfield Town Hall 7691 Toad Hollow Rd

Widger Michael Widger Annie BW 7067 Hencoop Hollow Rd Ellicottville, NY 14731

## SWIS S/B/L ADDRESS & LEGAL DESCRIPTION & CK DIGIT

46.003-1-10.1 046000

Address: 6990 Hencoop Hollow Rd

Town of: Mansfield Ellicottville Cent School:

NYS Tax & Finance School District Code:

311 - Res vac land Roll Sect. 1

Parcel Acreage: Account No.

47.65

**Bank Code** 

CNTY 21,300,484 **Estimated State Aid:** 

44,900

100.00

44,900

TOWN 143,891

PROPERTY TAXPAYER'S BILL OF RIGHTS

The Total Assessed Value of this property is:

The Uniform Percentage of Value used to establish assessments in your municipality was:

The assessor estimates the Full Market Value of this property as of July 1, 2015 was: If you feel your assessment is too high, you have the right to seek a reduction in the future. For further information, please talk to your assessor or go to www.cattco.org/real\_property. Please note that the period for filing complaints

on the above assessment has passed.

For more information, call your assessor at 716/307-3959

Value Tax Purpose Full Value Estimate Value Exemption Exemption Tax Purpose Full Value Estimate

PROPERTY TAXES Taxing Purpose		Total Tax Levy	% Change From <u>Prior Year</u>	<b>Taxable Assessed Value or Units</b>	Rates per \$1000 or per Unit	Tax Amount	
County Tax - 2017		54,596,538	2.2	44,900.00	12.855235	577.20	
Town Tax - 2017		609,801	10.4	44,900.00	5.099040	228.95	
<b>Evil Fire Protection</b>	TOTAL	24,291	0.0	44,900.00	.525293	23.59	
If 65 or over, and this is your primary residence, you may be							
eligible for a Sr. Citizen exemption. You must apply by 3/1.							

Property description(s): 04/12 04 07

Penalty/Interest	<u>Amount</u>	Total Due
0.00	829.74	829.74
8.30	829.74	838.04
16.59	829.74	846.33
	<b>0.00</b> 8.30	0.00         829.74           8.30         829.74

TOTAL TAXES DUE

\$829.74

Apply For Third Party Notification By: 11/01/2017

#### CHECK BOX [ ] AND RETURN ENTIRE BILL FOR RECEIPT

Bill No. 000934 2017 TOWN & COUNTY TAXES 046000 46.003-1-10.1 RECEIVER'S STUB Mansfield Town of: Pay By: 01/31/2017 **Bank Code** 0.00 829.74 829.74 School: Ellicottville Cent 02/28/2017 8.30 829.74 838.04 Property Address: TOTAL TAXES DUE 6990 Hencoop Hollow Rd 03/31/2017 16.59 829.74 846.33 \$829.74

Widger Michael Widger Annie BW 7067 Hencoop Hollow Rd Ellicottville, NY 14731



\* For Fiscal Year 01/01/2017 to 12/31/2017

\* Warrant Date 01/01/2017

Bill No. Sequence No.

2.10

000935 845

Page No.

1 of 1

## MAKE CHECKS PAYABLE TO:

Betty Jane Horning, Collector Town of Mansfield 7691 Toad Hollow Rd Little Valley, NY 14755 716-938-9360 716-257-9288

#### TO PAY IN PERSON

Monday 9:30AM-3:30PM Thursday 5PM-8PM Saturday 9AM-1PM At Mansfield Town Hall 7691 Toad Hollow Rd

Widger Michael P Widger Annie 7067 Hencoop Rd Ellicottville, NY 14731

## SWIS S/B/L ADDRESS & LEGAL DESCRIPTION & CK DIGIT

46.001-1-15.5 046000

Address: 7067 Boyce Hill Rd

Town of: Mansfield Ellicottville Cent School:

NYS Tax & Finance School District Code:

210 - 1 Family Res Roll Sect. 1

Parcel Acreage: Account No.

**Bank Code** 

CNTY 21,300,484 **Estimated State Aid:** 

86,000

100.00

86,000

TOWN 143,891

### PROPERTY TAXPAYER'S BILL OF RIGHTS

The Total Assessed Value of this property is:

For more information, call your assessor at 716/307-3959

The Uniform Percentage of Value used to establish assessments in your municipality was:

The assessor estimates the Full Market Value of this property as of July 1, 2015 was:

If you feel your assessment is too high, you have the right to seek a reduction in the future. For further information, please talk to your assessor or go to www.cattco.org/real\_property. Please note that the period for filing complaints on the above assessment has passed.

Value Tax Purpose Full Value Estimate Value Exemption Exemption Tax Purpose Full Value Estimate

PROPERTY TAXES <u>Taxing Purpose</u>	Total Tax Levy	% Change From <u>Prior Year</u>	Taxable Assessed Value or Units	Rates per \$1000 or per Unit	Tax Amount	
County Tax - 2017	54,596,538	2.2	86,000.00	12.855235	1,105.55	
Town Tax - 2017	609,801	10.4	86,000.00	5.099040	438.52	
Evil Fire Protection TOTAL	24,291	0.0	86,000.00	.525293	45.18	
If 65 or over, and this is your primary residence, you may be						
eligible for a Sr. Citizen exemption. You must apply by 3/1.						

Property description(s): 13 04 07

PENALT	Y SCHEDULE	Penaity/Interest	<u>Amount</u>	Total Due
Due By:	01/31/2017	0.00	1,589.25	1,589.25
	02/28/2017	15.89	1,589.25	1,605.14
	03/31/2017	31.79	1,589.25	1,621.04

TOTAL TAXES DUE

\$1,589.25

Apply For Third Party Notification By: 11/01/2017

#### CHECK BOX [ ] AND RETURN ENTIRE BILL FOR RECEIPT

Bill No. 000935 2017 TOWN & COUNTY TAXES 046000 46.001-1-15.5 RECEIVER'S STUB Mansfield Town of: Pay By: 01/31/2017 **Bank Code** 0.00 1.589.25 1,589.25 School: Ellicottville Cent 02/28/2017 15.89 1,589.25 1,605.14 Property Address: 7067 Boyce Hill Rd TOTAL TAXES DUE 03/31/2017 31.79 1,589.25 1,621.04 \$1,589.25

Widger Michael P Widger Annie 7067 Hencoop Rd Ellicottville, NY 14731



\* For Fiscal Year 01/01/2017 to 12/31/2017

\* Warrant Date 01/01/2017

Bill No. Sequence No.

000936

Page No.

846 1 of 1

MAKE CHECKS PAYABLE TO:

Betty Jane Horning, Collector Town of Mansfield 7691 Toad Hollow Rd Little Valley, NY 14755 716-938-9360 716-257-9288

#### TO PAY IN PERSON

Monday 9:30AM-3:30PM Thursday 5PM-8PM Saturday 9AM-1PM At Mansfield Town Hall 7691 Toad Hollow Rd

Widger Michael P Widger Annie 7067 Hencoop Rd Ellicottville, NY 14731

## SWIS S/B/L ADDRESS & LEGAL DESCRIPTION & CK DIGIT

46.001-1-15.7 046000 Address: Hencoop Holw Town of: Mansfield Ellicottville Cent School:

NYS Tax & Finance School District Code:

28,000

100.00

28,000

321 - Abandoned ag Roll Sect. 1

40.94

Parcel Acreage: Account No.

**Estimated State Aid:** 

**Bank Code** 

CNTY 21,300,484

TOWN 143,891

## PROPERTY TAXPAYER'S BILL OF RIGHTS

The Total Assessed Value of this property is:

The Uniform Percentage of Value used to establish assessments in your municipality was:

The assessor estimates the Full Market Value of this property as of July 1, 2015 was:

If you feel your assessment is too high, you have the right to seek a reduction in the future. For further information, please talk to your assessor or go to www.cattco.org/real\_property. Please note that the period for filing complaints on the above assessment has passed.

Value Tax Purpose Full Value Estimate Value Exemption Exemption Tax Purpose Full Value Estimate Ag Dist CO/TOWN/SCH

PROPERTY TAXES  Taxing Purpose	Total Tax Levy	% Change From <u>Prior Year</u>	<b>Taxable Assessed Value or Units</b>	Rates per \$1000 or per Unit	Tax Amount	
County Tax - 2017	54,596,538	2.2	28,000.00	12.855235	359.95	
Town Tax - 2017	609,801	10.4	28,000.00	5.099040	142.77	
Evil Fire Protection TOTAL	24,291	0.0	28,000.00	.525293	14.71	
If 65 or over, and this is your primary residence, you may be						
eligible for a Sr. Citizen exemption. You must apply by 3/1.						

MAY BE SUBJECT TO PAYMENT UNDER AG DIST LAW UNTIL 2020

For more information, call your assessor at 716/307-3959

Property description(s): 13 04 07

PENALTY SCHEDU	LE <u>Penalty/Interest</u>	<u>Amount</u>	Total Due
Due By: 01/31/2017	0.00	517.43	517.43
02/28/2017	5.17	517.43	522.60
03/31/2017	10.35	517.43	527.78

TOTAL TAXES DUE

\$517.43

Apply For Third Party Notification By: 11/01/2017

#### CHECK BOX [ ] AND RETURN ENTIRE BILL FOR RECEIPT

Bill No. 000936 2017 TOWN & COUNTY TAXES 046000 46.001-1-15.7 RECEIVER'S STUB Mansfield Town of: Pay By: 01/31/2017 **Bank Code** 0.00 517.43 517.43 School: Ellicottville Cent 02/28/2017 5.17 517.43 522.60 Property Address: TOTAL TAXES DUE Hencoop Holw 03/31/2017 10.35 527.78 517.43 \$517.43

Widger Michael P Widger Annie 7067 Hencoop Rd Ellicottville, NY 14731



\* For Fiscal Year 01/01/2017 to 12/31/2017

\* Warrant Date 01/01/2017

Bill No. Sequence No.

000937 847

1 of 1

Page No.

#### MAKE CHECKS PAYABLE TO:

Betty Jane Horning, Collector Town of Mansfield 7691 Toad Hollow Rd Little Valley, NY 14755 716-938-9360 716-257-9288

#### TO PAY IN PERSON

Monday 9:30AM-3:30PM Thursday 5PM-8PM Saturday 9AM-1PM At Mansfield Town Hall 7691 Toad Hollow Rd

SWIS S/B/L ADDRESS & LEGAL DESCRIPTION & CK DIGIT

55.001-1-7.2 046000 Address: 7240 Nys Rte 242 Town of: Mansfield Ellicottville Cent School:

NYS Tax & Finance School District Code:

482 - Det row bldg Roll Sect. 1 1.75

Parcel Acreage: Account No.

**Estimated State Aid:** 

**Bank Code** 

CNTY 21,300,484

TOWN 143,891

## PROPERTY TAXPAYER'S BILL OF RIGHTS

Widger Michael P

7067 Hencoop Rd Ellicottville, NY 14731

The Total Assessed Value of this property is:

102,600 The Uniform Percentage of Value used to establish assessments in your municipality was: 100.00 The assessor estimates the Full Market Value of this property as of July 1, 2015 was: 102,600

If you feel your assessment is too high, you have the right to seek a reduction in the future. For further information, please talk to your assessor or go to www.cattco.org/real\_property. Please note that the period for filing complaints

on the above assessment has passed.

For more information, call your assessor at 716/307-3959

Value Tax Purpose Full Value Estimate Value Exemption Exemption Tax Purpose Full Value Estimate

PROPERTY TAXES  Taxing Purpose		<u>Total Tax Levy</u>	% Change From <u>Prior Year</u>	Taxable Assessed Value or Units	Rates per \$1000 or per Unit	Tax Amount		
County Tax - 2017		54,596,538	2.2	102,600.00	12.855235	1,318.95		
Town Tax - 2017		609,801	10.4	102,600.00	5.099040	523.16		
Evil Fire Protection	TOTAL	24,291	0.0	102,600.00	.525293	53.90		
If 65 or over, and this is your primary residence, you may be								
eligible for a Sr. Citizer	eligible for a Sr. Citizen exemption. You must apply by 3/1							

Property description(s): 10 04 07

PENALTY SCHEDULE	renaity/interest	Amount	<u> 1 otai Due</u>
Due By: 01/31/2017	0.00	1,896.01	1,896.01
02/28/2017	18.96	1,896.01	1,914.97
03/31/2017	37.92	1,896.01	1,933.93

TOTAL TAXES DUE

\$1,896.01

Apply For Third Party Notification By: 11/01/2017

#### CHECK BOX [ ] AND RETURN ENTIRE BILL FOR RECEIPT

Bill No. 000937 2017 TOWN & COUNTY TAXES 046000 55.001-1-7.2 RECEIVER'S STUB Mansfield Town of: Pay By: 01/31/2017 **Bank Code** 0.00 1.896.01 1.896.01 School: Ellicottville Cent 02/28/2017 18.96 1,896.01 1,914.97 Property Address: 7240 Nys Rte 242 TOTAL TAXES DUE 03/31/2017 37.92 1,896.01 1,933.93 \$1,896.01

Widger Michael P 7067 Hencoop Rd Ellicottville, NY 14731



\* For Fiscal Year 01/01/2017 to 12/31/2017

\* Warrant Date 01/01/2017

Bill No. Sequence No.

000938 848

Page No. 1 of 1

#### MAKE CHECKS PAYABLE TO:

Betty Jane Horning, Collector Town of Mansfield 7691 Toad Hollow Rd Little Valley, NY 14755 716-938-9360 716-257-9288

#### TO PAY IN PERSON

Monday 9:30AM-3:30PM Thursday 5PM-8PM Saturday 9AM-1PM At Mansfield Town Hall 7691 Toad Hollow Rd

Widger Tobia James Lawton J 10418 Houser Rd Ava. NY 13303

# SWIS S/B/L ADDRESS & LEGAL DESCRIPTION & CK DIGIT

55.001-1-7.1 046000 Address: Woodard Rd Town of: Mansfield Ellicottville Cent School:

NYS Tax & Finance School District Code:

28,400

314 - Rural vac<10 Roll Sect. 1 **Parcel Dimensions:** 530.00 X 0.00

Account No.

**Bank Code** 

CNTY 21,300,484 **Estimated State Aid:** 

TOWN 143,891

### PROPERTY TAXPAYER'S BILL OF RIGHTS

The Total Assessed Value of this property is:

The Uniform Percentage of Value used to establish assessments in your municipality was: 100.00 The assessor estimates the Full Market Value of this property as of July 1, 2015 was: 28,400

If you feel your assessment is too high, you have the right to seek a reduction in the future. For further information, please talk to your assessor or go to www.cattco.org/real\_property. Please note that the period for filing complaints on the above assessment has passed.

Value Tax Purpose Full Value Estimate Value Exemption Exemption Tax Purpose Full Value Estimate

PROPERTY TAXES		% Change From	Taxable Assessed Value or Units	Rates per \$1000		
Taxing Purpose	Total Tax Levy	Prior Year		or per Unit	Tax Amount	
County Tax - 2017	54,596,538	2.2	28,400.00	12.855235	365.09	
Town Tax - 2017	609,801	10.4	28,400.00	5.099040	144.81	
Evil Fire Protection TOTA	AL 24,291	0.0	28,400.00	.525293	14.92	
If 65 or over, and this is your primary residence, you may be						
eligible for a Sr. Citizen exemption. You must apply by 3/1.						
For more information, call your assessor at 716/307-3959						

Property description(s): 10 04 07

Penaity/Interest	<u>Amount</u>	<u> 1 otai Due</u>
0.00	524.82	524.82
5.25	524.82	530.07
10.50	524.82	535.32
	<b>0.00</b> 5.25	0.00     524.82       5.25     524.82

TOTAL TAXES DUE

\$524.82

Apply For Third Party Notification By: 11/01/2017

## CHECK BOX [ ] AND RETURN ENTIRE BILL FOR RECEIPT

Bill No. 000938 2017 TOWN & COUNTY TAXES 046000 55.001-1-7.1 RECEIVER'S STUB Mansfield Town of: 524.82 Bank Code Pay By: 01/31/2017 0.00 524.82 School: Ellicottville Cent 02/28/2017 5.25 524.82 530.07 Property Address: Woodard Rd TOTAL TAXES DUE 03/31/2017 10.50 524.82 535.32 \$524.82

Widger Tobia James Lawton J 10418 Houser Rd Ava. NY 13303



\* For Fiscal Year 01/01/2017 to 12/31/2017

\* Warrant Date 01/01/2017

Bill No. Sequence No.

000939 849

Page No. 1 of 1 SWIS S/B/L ADDRESS & LEGAL DESCRIPTION & CK DIGIT

#### MAKE CHECKS PAYABLE TO:

Betty Jane Horning, Collector Town of Mansfield 7691 Toad Hollow Rd Little Valley, NY 14755 716-938-9360 716-257-9288

County Tax - 2017

Town Tax - 2017

#### TO PAY IN PERSON

Monday 9:30AM-3:30PM Thursday 5PM-8PM Saturday 9AM-1PM At Mansfield Town Hall 7691 Toad Hollow Rd

Ellicottville Cent **School:** NYS Tax & Finance School District Code:

36.004-1-7.3

Mansfield

Otto-Maples Rd

240 - Rural res Roll Sect. 1 Parcel Acreage: 66.80

Account No. 1011

**Bank Code** 

046000

Address:

Town of:

CNTY 21,300,484 **Estimated State Aid:** 

168,800

100.00

168,800

12.855235

5.099040

1.249200

TOWN 143,891

PROPERTY TAXPAYER'S BILL OF RIGHTS

Williams Jeffrey J

Williams Vicky L 7860 Otto Maples Rd

Little Valley, NY 14755

The Total Assessed Value of this property is:

The Uniform Percentage of Value used to establish assessments in your municipality was: The assessor estimates the Full Market Value of this property as of July 1, 2015 was:

54,596,538

609,801

If you feel your assessment is too high, you have the right to seek a reduction in the future. For further information, please talk to your assessor or go to www.cattco.org/real\_property. Please note that the period for filing complaints

on the above assessment has passed. Exemption <u>Value</u> <u>Tax Purpose</u> Full Value Estimate Exemption Tax Purpose Full Value Estimate Vet Com Ct 20,000 COUNTY/TOWN 20,000 Vet Dis Ct 39.200 COUNTY/TOWN 39,200

Silo T/c/s	12,000 CO/TOWN/SCH	12,000			
PROPERTY TAXES  Taxing Purpose	Total Tax Levy	% Change From <u>Prior Year</u>	Taxable Assessed Value or Units	Rates per \$1000 or per Unit	Tax Amount

2.2

104

1.0

TOTAL Fire 55,000 If 65 or over, and this is your primary residence, you may be eligible for a Sr. Citizen exemption. You must apply by 3/1. For more information, call your assessor at 716/307-3959

Property description(s): 32/40 04 07 Ff 2300.00

Penalty/Interest	<u>Amount</u>	Total Due
0.00	1,963.20	1,963.20
19.63	1,963.20	1,982.83
39.26	1,963.20	2,002.46
	<b>0.00</b> 19.63	0.00     1,963.20       19.63     1,963.20

## TOTAL TAXES DUE

39.26

97,600.00

97,600.00

168,800.00

\$1,963.20

000939

\$1,963.20

36.004-1-7.3

1,254.67

497.67

210.86

Apply For Third Party Notification By: 11/01/2017

2,002.46

#### CHECK BOX [ ] AND RETURN ENTIRE BILL FOR RECEIPT

Bill No. 2017 TOWN & COUNTY TAXES 046000 RECEIVER'S STUB Mansfield Town of: Pay By: 01/31/2017 **Bank Code** 0.00 1.963.20 1.963.20 School: Ellicottville Cent 02/28/2017 19.63 1,963.20 1,982.83 Property Address: TOTAL TAXES DUE Otto-Maples Rd

03/31/2017

Williams Jeffrey J Williams Vicky L 7860 Otto Maples Rd Little Valley, NY 14755



1,963.20

\* For Fiscal Year 01/01/2017 to 12/31/2017

\* Warrant Date 01/01/2017

Bill No. Sequence No.

000940 850

Page No.

1 of 1

#### MAKE CHECKS PAYABLE TO:

Betty Jane Horning, Collector Town of Mansfield 7691 Toad Hollow Rd Little Valley, NY 14755 716-938-9360 716-257-9288

#### TO PAY IN PERSON

Monday 9:30AM-3:30PM Thursday 5PM-8PM Saturday 9AM-1PM At Mansfield Town Hall 7691 Toad Hollow Rd

Wilson Susan Wilson Scott PO Box 455

Ellicottville, NY 14731

## SWIS S/B/L ADDRESS & LEGAL DESCRIPTION & CK DIGIT

46.003-1-21.7 046000

Address: 6643 Plum Creek Rd

Town of: Mansfield Ellicottville Cent School:

NYS Tax & Finance School District Code:

210 - 1 Family Res Roll Sect. 1

6.60

Parcel Acreage:

Account No.

**Bank Code** 

**Estimated State Aid:** 

199,000

100.00

199,000

CNTY 21,300,484

TOWN 143,891

PROPERTY TAXPAYER'S BILL OF RIGHTS The Total Assessed Value of this property is:

The Uniform Percentage of Value used to establish assessments in your municipality was: The assessor estimates the Full Market Value of this property as of July 1, 2015 was:

If you feel your assessment is too high, you have the right to seek a reduction in the future. For further information, please talk to your assessor or go to www.cattco.org/real\_property. Please note that the period for filing complaints

on the above assessment has passed.

For more information, call your assessor at 716/307-3959

Value Tax Purpose Full Value Estimate Value Exemption Exemption Tax Purpose Full Value Estimate

PROPERTY TAXES			% Change From	Taxable Assessed Value or Units	Rates per \$1000	
Taxing Purpose		Total Tax Levy	Prior Year		or per Unit	Tax Amount
County Tax - 2017		54,596,538	2.2	199,000.00	12.855235	2,558.19
Town Tax - 2017		609,801	10.4	199,000.00	5.099040	1,014.71
Evil Fire Protection	TOTAL	24,291	0.0	199,000.00	.525293	104.53
If 65 or over, and this is your primary residence, you may be						
eligible for a Sr. Citizen exemption. You must apply by 3/1.						

Property of	description(s): 03	04	07	Lot	8 Plum Creek	N F	f 510.00
PENALT	Y SCHEDULE	Pe	nalty/Inter	est	<b>Amount</b>		<b>Total Due</b>
Due By:	01/31/2017		0.00		3,677.43	3	3,677.43
	02/28/2017		36.77		3,677.43	3	3,714.20
	03/31/2017		73.55		3,677.43	3	3,750.98

TOTAL TAXES DUE

\$3,677.43

000940

Apply For Third Party Notification By: 11/01/2017

6643 Plum Creek Rd

#### CHECK BOX [ ] AND RETURN ENTIRE BILL FOR RECEIPT

2017 TOWN & COUNTY TAXES RECEIVER'S STUB Mansfield Town of: School: Ellicottville Cent

Pay By: 01/31/2017 0.00 3,677,43 3,677,43 02/28/2017 36.77 3,677.43 3,714.20 03/31/2017 3,677.43 73.55

**Bank Code** TOTAL TAXES DUE 3,750.98 \$3,677.43

046000 46.003-1-21.7

Bill No.

Wilson Susan Wilson Scott PO Box 455

Property Address:

Ellicottville, NY 14731



\* For Fiscal Year 01/01/2017 to 12/31/2017

\* Warrant Date 01/01/2017

Bill No. Sequence No.

000941 851

Page No. 1 of 1

#### MAKE CHECKS PAYABLE TO:

Betty Jane Horning, Collector Town of Mansfield 7691 Toad Hollow Rd Little Valley, NY 14755 716-938-9360 716-257-9288

Exemption

#### TO PAY IN PERSON

Monday 9:30AM-3:30PM Thursday 5PM-8PM Saturday 9AM-1PM At Mansfield Town Hall 7691 Toad Hollow Rd

Full Value Estimate

SWIS S/B/L ADDRESS & LEGAL DESCRIPTION & CK DIGIT

55.001-2-34.2 046000

Address: 539 Mutton Hollow Rd

Town of: Mansfield Ellicottville Cent School:

NYS Tax & Finance School District Code:

323 - Vacant rural Roll Sect. 1

Parcel Acreage:

43.00

Account No.

**Bank Code** 

**Estimated State Aid:** 

Value

CNTY 21,300,484 TOWN 143,891

PROPERTY TAXPAYER'S BILL OF RIGHTS

PO Box 370

Win-Sum Ski Corp

Ellicottville, NY 14731

The Total Assessed Value of this property is:

on the above assessment has passed.

For more information, call your assessor at 716/307-3959

Value

The Uniform Percentage of Value used to establish assessments in your municipality was:

Tax Purpose

The assessor estimates the Full Market Value of this property as of July 1, 2015 was:

If you feel your assessment is too high, you have the right to seek a reduction in the future. For further information, please talk to your assessor or go to www.cattco.org/real\_property. Please note that the period for filing complaints

100.00 92,000

92,000

Tax Purpose

Full Value Estimate

PROPERTY TAXES			% Change From	Taxable Assessed Value or Units	Rates per \$1000	
Taxing Purpose		Total Tax Levy	Prior Year	Tunus Tabbesseu Vunue of Chins	or per Unit	Tax Amount
County Tax - 2017		54,596,538	2.2	92,000.00	12.855235	1,182.68
Town Tax - 2017		609,801	10.4	92,000.00	5.099040	469.11
<b>Evil Fire Protection</b>	TOTAL	24,291	0.0	92,000.00	.525293	48.33
If 65 or over, and this is your primary residence, you may be						
eligible for a Sr. Citize	en exemption.	You must apply by 3/1.				

Property description(s): 01 04 07

otal Due
1,700.12
1,717.12
1,734.12

TOTAL TAXES DUE

Exemption

\$1,700.12

Apply For Third Party Notification By: 11/01/2017

Ellicottville Cent

539 Mutton Hollow Rd

CHECK BOX [ ] AND RETURN ENTIRE BILL FOR RECEIPT

2017 TOWN & COUNTY TAXES RECEIVER'S STUB Mansfield

Pay By: 01/31/2017

02/28/2017

03/31/2017

0.00 1,700.12 17.00 1,700.12 34.00 1,700.12 1,717.12 1,734.12 Bill No. 000941 046000 55.001-2-34.2

1,700.12 Bank Code

TOTAL TAXES DUE \$1,700.12

Win-Sum Ski Corp PO Box 370 Ellicottville, NY 14731

Town of:

School:

Property Address:



\* For Fiscal Year 01/01/2017 to 12/31/2017

MAKE CHECKS PAYABLE TO:

Betty Jane Horning, Collector

716-938-9360 716-257-9288

Town of Mansfield

7691 Toad Hollow Rd

Little Valley, NY 14755

\* Warrant Date 01/01/2017

Bill No. Sequence No.

82.90

000942 852

Page No.

1 of 1

SWIS S/B/L ADDRESS & LEGAL DESCRIPTION & CK DIGIT

TO PAY IN PERSON Monday 9:30AM-3:30PM

Thursday 5PM-8PM Saturday 9AM-1PM At Mansfield Town Hall

7691 Toad Hollow Rd

Windsor Woodard Estates, Inc.

12 Huttonville Dr Brampton, Ont, Canada

L6X 0C1

55.001-1-3.4 046000

Address: 7462 Windsor Rd

Town of: Mansfield Ellicottville Cent School:

NYS Tax & Finance School District Code:

302,000

100.00

302,000

240 - Rural res Roll Sect. 1

Parcel Acreage:

Account No. 0673

**Estimated State Aid:** 

**Bank Code** 

CNTY 21,300,484

TOWN 143,891

PROPERTY TAXPAYER'S BILL OF RIGHTS The Total Assessed Value of this property is:

The Uniform Percentage of Value used to establish assessments in your municipality was:

The assessor estimates the Full Market Value of this property as of July 1, 2015 was: If you feel your assessment is too high, you have the right to seek a reduction in the future. For further information,

please talk to your assessor or go to www.cattco.org/real\_property. Please note that the period for filing complaints on the above assessment has passed.

Value Tax Purpose Full Value Estimate Value Exemption Exemption Tax Purpose Full Value Estimate

PROPERTY TAXES <u>Taxing Purpose</u>	Total Tax Levy	% Change From <u>Prior Year</u>	<b>Taxable Assessed Value or Units</b>	Rates per \$1000 or per Unit	Tax Amount
County Tax - 2017	54,596,538	2.2	302,000.00	12.855235	3,882.28
Town Tax - 2017	609,801	10.4	302,000.00	5.099040	1,539.91
L.v. Fire Protection TO	TAL 21,500	0.0	302,000.00	.696210	210.26
If 65 or over, and this is yo	our primary residence, you may be				

eligible for a Sr. Citizen exemption. You must apply by 3/1. For more information, call your assessor at 716/307-3959

Property description(s): 18 04 07

PENALTY SCHEDULE	Penalty/Interest	<b>Amount</b>	<b>Total Due</b>
Due By: 01/31/2017	0.00	5,632.45	5,632.45
02/28/2017	56.32	5,632.45	5,688.77
03/31/2017	112.65	5,632.45	5,745.10

TOTAL TAXES DUE

\$5,632.45

Apply For Third Party Notification By: 11/01/2017

CHECK BOX [ ] AND RETURN ENTIRE BILL FOR RECEIPT

2017 TOWN & COUNTY TAXES

03/31/2017

RECEIVER'S STUB Pay By: 01/31/2017 0.00 5.632.45 02/28/2017 56.32

112.65

5,632,45 5,632.45 5,688.77 5,632.45 5,745.10

Bill No. 000942 046000 55.001-1-3.4

**Bank Code** 

TOTAL TAXES DUE \$5,632.45

Windsor Woodard Estates, Inc. 12 Huttonville Dr

Town of:

School:

Property Address:

Brampton, Ont, Canada L6X 0C1

Mansfield

Ellicottville Cent

7462 Windsor Rd



\* For Fiscal Year 01/01/2017 to 12/31/2017

\* Warrant Date 01/01/2017

Bill No. Sequence No.

000943 853

Page No. 1 of 1

MAKE CHECKS PAYABLE TO:

Betty Jane Horning, Collector Town of Mansfield 7691 Toad Hollow Rd Little Valley, NY 14755 716-938-9360 716-257-9288

#### TO PAY IN PERSON

Monday 9:30AM-3:30PM Thursday 5PM-8PM Saturday 9AM-1PM At Mansfield Town Hall 7691 Toad Hollow Rd

Wingerter Arthur 27 Darwin Dr Amherst, NY 14226

## SWIS S/B/L ADDRESS & LEGAL DESCRIPTION & CK DIGIT

046000 46.003-1-28.1

Address: 6506 Hencoop Hollow Rd

**Town of:** Mansfield **School:** Ellicottville Cent

**NYS Tax & Finance School District Code:** 

210 - 1 Family Res Roll Sect. 1

1.40

Parcel Acreage: Account No. 0281

Account No. 0281

**Bank Code** 

**Estimated State Aid:** CNTY 21,300,484

165,000

TOWN 143,891

PROPERTY TAXPAYER'S BILL OF RIGHTS
The Total Assessed Value of this property is:

The **Uniform Percentage of Value** used to establish assessments in your municipality was: 100.00

The assessor estimates the **Full Market Value** of this property **as of July 1, 2015 was:** 165,000

If you feel your assessment is too high, you have the right to seek a reduction in the future. For further information, please talk to your assessor or go to www.cattco.org/real\_property. Please note that the period for filing complaints

on the above assessment has passed.

For more information, call your assessor at 716/307-3959

<u>Exemption</u> <u>Value Tax Purpose</u> <u>Full Value Estimate</u> <u>Exemption</u> <u>Value Tax Purpose</u> <u>Full Value Estimate</u>

PROPERTY TAXES Taxing Purpose	Total Tax Levy	% Change From Prior Year	Taxable Assessed Value or Units	Rates per \$1000 or per Unit	Tax Amount
				<u></u>	<del></del>
County Tax - 2017	54,596,538	2.2	165,000.00	12.855235	2,121.11
Town Tax - 2017	609,801	10.4	165,000.00	5.099040	841.34
Evil Fire Protection TOTAL	24,291	0.0	165,000.00	.525293	86.67
If 65 or over, and this is your primary residence, you may be					
eligible for a Sr. Citizen exemption. You must apply by 3/1.					

Property description(s): 03 04 07

renaity/interest	Amount	1 otai Due
0.00	3,049.12	3,049.12
30.49	3,049.12	3,079.61
60.98	3,049.12	3,110.10
	<b>0.00</b> 30.49	0.00     3,049.12       30.49     3,049.12

TOTAL TAXES DUE

\$3,049.12

Apply For Third Party Notification By: 11/01/2017

Taxes paid by \_\_\_\_\_CA CH

#### CHECK BOX [ ] AND RETURN ENTIRE BILL FOR RECEIPT

Bill No. 000943 2017 TOWN & COUNTY TAXES 046000 46.003-1-28.1 RECEIVER'S STUB Mansfield Town of: 3,049.12 Bank Code Pay By: 01/31/2017 0.00 3.049.12 School: Ellicottville Cent 02/28/2017 30.49 3,049.12 3,079.61 Property Address: TOTAL TAXES DUE 6506 Hencoop Hollow Rd 3,049.12 03/31/2017 60.98 3,110.10 \$3,049.12

Wingerter Arthur 27 Darwin Dr Amherst, NY 14226



\* For Fiscal Year 01/01/2017 to 12/31/2017

\* Warrant Date 01/01/2017

Bill No. Sequence No.

000945 854

Page No. 1 of 1

#### MAKE CHECKS PAYABLE TO:

Betty Jane Horning, Collector Town of Mansfield 7691 Toad Hollow Rd Little Valley, NY 14755 716-938-9360 716-257-9288

#### TO PAY IN PERSON

Monday 9:30AM-3:30PM Thursday 5PM-8PM Saturday 9AM-1PM At Mansfield Town Hall 7691 Toad Hollow Rd

Winterhalter Jacqueline L 5312 Coyote Ct Williamsville, NY 14221

## SWIS S/B/L ADDRESS & LEGAL DESCRIPTION & CK DIGIT

55.001-2-35.2 046000 Address: Bibbs Rd Town of: Mansfield Ellicottville Cent School:

NYS Tax & Finance School District Code:

60,000

100.00

60,000

311 - Res vac land Roll Sect. 1 2.55

Parcel Acreage:

Account No.

**Estimated State Aid:** 

**Bank Code** 

CNTY 21,300,484

TOWN 143,891

### PROPERTY TAXPAYER'S BILL OF RIGHTS

The Total Assessed Value of this property is:

For more information, call your assessor at 716/307-3959

The Uniform Percentage of Value used to establish assessments in your municipality was: The assessor estimates the Full Market Value of this property as of July 1, 2015 was:

If you feel your assessment is too high, you have the right to seek a reduction in the future. For further information, please talk to your assessor or go to www.cattco.org/real\_property. Please note that the period for filing complaints on the above assessment has passed.

Value Tax Purpose Full Value Estimate Value Exemption Exemption Tax Purpose Full Value Estimate

PROPERTY TAXES		% Change From	Taxable Assessed Value or Units	Rates per \$1000	
Taxing Purpose	Total Tax Levy	Prior Year		or per Unit	Tax Amount
County Tax - 2017	54,596,538	2.2	60,000.00	12.855235	771.31
Town Tax - 2017	609,801	10.4	60,000.00	5.099040	305.94
Evil Fire Protection TOTAL	24,291	0.0	60,000.00	.525293	31.52
If 65 or over, and this is your prima	ry residence, you may be				
eligible for a Sr. Citizen exemption	. You must apply by 3/1.				

Property description(s): 02 04 07

PENALT	Y SCHEDULE	Penalty/Interest	<u>Amount</u>	Total Due
Due By:	01/31/2017	0.00	1,108.77	1,108.77
	02/28/2017	11.09	1,108.77	1,119.86
	03/31/2017	22.18	1,108.77	1,130.95

TOTAL TAXES DUE

\$1,108.77

Apply For Third Party Notification By: 11/01/2017

#### CHECK BOX [ ] AND RETURN ENTIRE BILL FOR RECEIPT

Bill No. 000945 2017 TOWN & COUNTY TAXES 046000 55.001-2-35.2 RECEIVER'S STUB Mansfield Town of: Pay By: 01/31/2017 **Bank Code** 0.00 1.108.77 1.108.77 School: Ellicottville Cent 02/28/2017 11.09 1,108.77 1,119.86 Property Address: Bibbs Rd TOTAL TAXES DUE 03/31/2017 22.18 1,108.77 1,130.95 \$1,108.77

Winterhalter Jacqueline L 5312 Coyote Ct Williamsville, NY 14221



\* For Fiscal Year 01/01/2017 to 12/31/2017

\* Warrant Date 01/01/2017

Bill No. Sequence No.

000946

Page No.

855 1 of 1

#### MAKE CHECKS PAYABLE TO:

Betty Jane Horning, Collector Town of Mansfield 7691 Toad Hollow Rd Little Valley, NY 14755 716-938-9360 716-257-9288

#### TO PAY IN PERSON

Monday 9:30AM-3:30PM Thursday 5PM-8PM Saturday 9AM-1PM At Mansfield Town Hall 7691 Toad Hollow Rd

SWIS S/B/L ADDRESS & LEGAL DESCRIPTION & CK DIGIT

54.002-1-39.2 046000 Address: 8198 Crandall Rd Town of: Mansfield Catt-LV Central School:

NYS Tax & Finance School District Code:

237,700

210 - 1 Family Res Roll Sect. 1 57.35

Parcel Acreage: Account No.

**Bank Code** 

**Estimated State Aid:** 

CNTY 21,300,484

TOWN 143,891

PROPERTY TAXPAYER'S BILL OF RIGHTS

Wiswall C. Gil

8198 Crandall Rd Salamanca, NY 14779

The Total Assessed Value of this property is:

For more information, call your assessor at 716/307-3959

The Uniform Percentage of Value used to establish assessments in your municipality was: The assessor estimates the Full Market Value of this property as of July 1, 2015 was:

100.00 237,700

If you feel your assessment is too high, you have the right to seek a reduction in the future. For further information, please talk to your assessor or go to www.cattco.org/real\_property. Please note that the period for filing complaints on the above assessment has passed.

Value Tax Purpose Full Value Estimate Value Exemption Exemption Tax Purpose Full Value Estimate

PROPERTY TAXES		% Change From	Taxable Assessed Value or Units	Rates per \$1000		
Taxing Purpose	Total Tax Levy	Prior Year		or per Unit	Tax Amount	
County Tax - 2017	54,596,538	2.2	237,700.00	12.855235	3,055.69	
Town Tax - 2017	609,801	10.4	237,700.00	5.099040	1,212.04	
L.v. Fire Protection TOTAL	21,500	0.0	237,700.00	.696210	165.49	
If 65 or over, and this is your primary residence, you may be						
eligible for a Sr. Citizen exemption. You must apply by 3/1.						

PENALTY SCHEDULE	Penalty/Interest	<b>Amount</b>	<b>Total Due</b>	TOTAL
Due By: 01/31/2017	0.00	4,433.22	4,433.22	TOTAL '
02/28/2017	44.33	4,433.22	4,477.55	
03/31/2017	88.66	4,433.22	4,521.88	

\$4,433.22

Apply For Third Party Notification By: 11/01/2017

TAXES DUE

#### CHECK BOX [ ] AND RETURN ENTIRE BILL FOR RECEIPT

2017 TOWN & COUNTY TAXES RECEIVER'S STUB Mansfield Town of: Pay By: 01/31/2017 0.00 School: Catt-LV Central 02/28/2017 44.33 Property Address: 8198 Crandall Rd

Bill No. 000946 046000 54.002-1-39.2 **Bank Code** 

4,433,22 4,433,22 4,433.22 4,477.55 03/31/2017 88.66 4,433.22 4,521.88

TOTAL TAXES DUE

\$4,433.22

Wiswall C. Gil 8198 Crandall Rd Salamanca, NY 14779



\* For Fiscal Year 01/01/2017 to 12/31/2017

\* Warrant Date 01/01/2017

Bill No. Sequence No.

000947 856

Page No. 1 of 1

# MAKE CHECKS PAYABLE TO:

Betty Jane Horning, Collector Town of Mansfield 7691 Toad Hollow Rd Little Valley, NY 14755 716-938-9360 716-257-9288

#### TO PAY IN PERSON

Monday 9:30AM-3:30PM Thursday 5PM-8PM Saturday 9AM-1PM At Mansfield Town Hall 7691 Toad Hollow Rd

# SWIS S/B/L ADDRESS & LEGAL DESCRIPTION & CK DIGIT

46.003-1-9 046000

Address: 6966 Hencoop Hollow Rd

Town of: Mansfield Ellicottville Cent School:

NYS Tax & Finance School District Code:

210 - 1 Family Res Roll Sect. 1

1.87

Parcel Acreage: Account No.

**Bank Code** 

CNTY 21,300,484 **Estimated State Aid:** 

118,000

100.00

118,000

TOWN 143,891

PROPERTY TAXPAYER'S BILL OF RIGHTS The Total Assessed Value of this property is:

For more information, call your assessor at 716/307-3959

2826 Fix Rd

Wittmann F Craig

Wittmann Christine N

Grand Island, NY 14072

The Uniform Percentage of Value used to establish assessments in your municipality was:

The assessor estimates the Full Market Value of this property as of July 1, 2015 was:

If you feel your assessment is too high, you have the right to seek a reduction in the future. For further information, please talk to your assessor or go to www.cattco.org/real\_property. Please note that the period for filing complaints on the above assessment has passed.

Value Tax Purpose Full Value Estimate Value Exemption Exemption Tax Purpose Full Value Estimate

PROPERTY TAXES Taxing Purpose	Total Tax Levy	% Change From Prior Year	Taxable Assessed Value or Units	Rates per \$1000 or per Unit	Tax Amount	
County Tax - 2017	54,596,538	2.2	118,000.00	12.855235	1,516.92	
Town Tax - 2017	609,801	10.4	118,000.00	5.099040	601.69	
Evil Fire Protection TOTAL	24,291	0.0	118,000.00	.525293	61.98	
If 65 or over, and this is your primary residence, you may be						
eligible for a Sr. Citizen exemption. You must apply by 3/1.						

Property description(s): 12 04 07

PENALTY SCHEDULE	Penalty/Interest	<u>Amount</u>	Total Due
Due By: 01/31/2017	0.00	2,180.59	2,180.59
02/28/2017	21.81	2,180.59	2,202.40
03/31/2017	43.61	2,180.59	2,224.20

TOTAL TAXES DUE

\$2,180.59

Apply For Third Party Notification By: 11/01/2017

#### CHECK BOX [ ] AND RETURN ENTIRE BILL FOR RECEIPT

Bill No. 000947 2017 TOWN & COUNTY TAXES 046000 RECEIVER'S STUB 46.003-1-9 Mansfield Town of: Pay By: 01/31/2017 **Bank Code** 0.00 2.180.59 2.180.59 School: Ellicottville Cent 02/28/2017 21.81 2,180.59 2,202.40 Property Address: TOTAL TAXES DUE 6966 Hencoop Hollow Rd 03/31/2017 2,180.59 2,224.20 43.61 \$2,180.59

Wittmann F Craig Wittmann Christine N 2826 Fix Rd Grand Island, NY 14072



\* For Fiscal Year 01/01/2017 to 12/31/2017

\* Warrant Date 01/01/2017

Bill No. Sequence No.

000948

Page No.

857 1 of 1

## MAKE CHECKS PAYABLE TO:

Betty Jane Horning, Collector Town of Mansfield 7691 Toad Hollow Rd Little Valley, NY 14755 716-938-9360 716-257-9288

#### TO PAY IN PERSON

Monday 9:30AM-3:30PM Thursday 5PM-8PM Saturday 9AM-1PM At Mansfield Town Hall 7691 Toad Hollow Rd

Wodo Marian J Jr 5235 Isherwood Dr Niagara Falls, NY 14305

## SWIS S/B/L ADDRESS & LEGAL DESCRIPTION & CK DIGIT

45.014-1-1 046000

Address: 6821 Toad Hollow Rd

Town of: Mansfield Catt-LV Central School:

NYS Tax & Finance School District Code:

260 - Seasonal res Roll Sect. 1

6.50

Parcel Acreage: Account No.

**Bank Code** 

CNTY 21,300,484 **Estimated State Aid:** 

26,000

100.00

26,000

TOWN 143,891

PROPERTY TAXPAYER'S BILL OF RIGHTS

The Total Assessed Value of this property is:

The Uniform Percentage of Value used to establish assessments in your municipality was: The assessor estimates the Full Market Value of this property as of July 1, 2015 was:

If you feel your assessment is too high, you have the right to seek a reduction in the future. For further information, please talk to your assessor or go to www.cattco.org/real\_property. Please note that the period for filing complaints on the above assessment has passed.

<b>Exemption</b>	<u>Value</u>	Tax Purpose	Full Value Estimate	<b>Exemption</b>	Value	Tax Purpose	Full Value Estimate
------------------	--------------	-------------	---------------------	------------------	-------	-------------	---------------------

PROPERTY TAXES		% Change From	Taxable Assessed Value or Units	Rates per \$1000		
Taxing Purpose	Total Tax Levy	Prior Year		or per Unit	Tax Amount	
County Tax - 2017	54,596,538	2.2	26,000.00	12.855235	334.24	
Town Tax - 2017	609,801	10.4	26,000.00	5.099040	132.58	
L.v. Fire Protection TOTAL	21,500	0.0	26,000.00	.696210	18.10	
If 65 or over, and this is your primary residence, you may be						
eligible for a Sr. Citizen exemption. You must apply by 3/1.						
For more information, call your asse	ssor at 716/307-3959					

Property description(s): 60 04 07 Indian Village Sub Div

PENALTY SCHEDULE	Penalty/Interest	<u>Amount</u>	Total Due
Due By: 01/31/2017	0.00	484.92	484.92
02/28/2017	4.85	484.92	489.77
03/31/2017	9.70	484.92	494.62
v=			

TOTAL TAXES DUE

\$484.92

Apply For Third Party Notification By: 11/01/2017

## CHECK BOX [ ] AND RETURN ENTIRE BILL FOR RECEIPT

Bill No. 000948 2017 TOWN & COUNTY TAXES 046000 RECEIVER'S STUB 45.014-1-1 Mansfield Town of: 484.92 Bank Code Pay By: 01/31/2017 0.00 484.92 School: Catt-LV Central 02/28/2017 4.85 484.92 489.77 Property Address: 6821 Toad Hollow Rd TOTAL TAXES DUE 03/31/2017 9.70 484.92 494.62 \$484.92

Wodo Marian J Jr 5235 Isherwood Dr Niagara Falls, NY 14305



\* For Fiscal Year 01/01/2017 to 12/31/2017

\* Warrant Date 01/01/2017

Bill No. Sequence No. Page No.

000950 858

1 of 1

SWIS S/B/L ADDRESS & LEGAL DESCRIPTION & CK DIGIT

MAKE CHECKS PAYABLE TO:

Betty Jane Horning, Collector Town of Mansfield 7691 Toad Hollow Rd Little Valley, NY 14755 716-938-9360 716-257-9288

TO PAY IN PERSON

Monday 9:30AM-3:30PM Thursday 5PM-8PM Saturday 9AM-1PM At Mansfield Town Hall 7691 Toad Hollow Rd

Wolford Joseph Wolford John 4798 Route 353 Salamanca, NY 14779

45.014-1-13 046000

Address: Toad Hollow Rd/sodum Rd

Town of: Mansfield Catt-LV Central School:

NYS Tax & Finance School District Code:

2,700

Tax Purpose

314 - Rural vac<10 Roll Sect. 1

Parcel Acreage: Account No.

2.55

**Bank Code** 

**Estimated State Aid:** 

CNTY 21,300,484

Full Value Estimate

TOWN 143,891

PROPERTY TAXPAYER'S BILL OF RIGHTS

The Total Assessed Value of this property is:

The Uniform Percentage of Value used to establish assessments in your municipality was: 100.00 The assessor estimates the Full Market Value of this property as of July 1, 2015 was: 2,700

If you feel your assessment is too high, you have the right to seek a reduction in the future. For further information, please talk to your assessor or go to www.cattco.org/real\_property. Please note that the period for filing complaints on the above assessment has passed.

Value Tax Purpose Full Value Estimate Value Exemption Exemption

PROPERTY TAXES <u>Taxing Purpose</u>	Total Tax Levy	% Change From <u>Prior Year</u>	<b>Taxable Assessed Value or Units</b>	Rates per \$1000 or per Unit	Tax Amount
County Tax - 2017	54,596,538	2.2	2,700.00	12.855235	34.71
Town Tax - 2017	609,801	10.4	2,700.00	5.099040	13.77
School Relevy					43.07
L.v. Fire Protection TOTAL	21,500	0.0	2,700.00	.696210	1.88
If 65 or over, and this is your prima	ary residence, you may be				
eligible for a Sr. Citizen exemption	You must apply by 3/1.				

Property description(s): 52 04 07 Indian Village Sub Div

For more information, call your assessor at 716/307-3959

PENALTY SCHEDULE	Penalty/Interest	<b>Amount</b>	<b>Total Due</b>
Due By: 01/31/2017	0.00	93.43	93.43
02/28/2017	0.93	93.43	94.36
03/31/2017	1.87	93.43	95.30

TOTAL TAXES DUE

\$93.43

Apply For Third Party Notification By: 11/01/2017

## CHECK BOX [ ] AND RETURN ENTIRE BILL FOR RECEIPT

Bill No. 000950 2017 TOWN & COUNTY TAXES 046000 RECEIVER'S STUB 45.014-1-13 Mansfield Town of: Pay By: 01/31/2017 Bank Code 0.00 93.43 93.43 School: Catt-LV Central 02/28/2017 0.93 93.43 94.36 Property Address: Toad Hollow Rd/sodum Rd TOTAL TAXES DUE 95.30 03/31/2017 1.87 93.43 \$93.43

Wolford Joseph Wolford John 4798 Route 353 Salamanca, NY 14779



\* For Fiscal Year 01/01/2017 to 12/31/2017

\* Warrant Date 01/01/2017

Bill No. Sequence No.

000952 859

nence No. 859
Page No. 1 of 1

#### MAKE CHECKS PAYABLE TO:

Betty Jane Horning, Collector Town of Mansfield 7691 Toad Hollow Rd Little Valley, NY 14755 716-938-9360 716-257-9288

#### TO PAY IN PERSON

Monday 9:30AM-3:30PM Thursday 5PM-8PM Saturday 9AM-1PM At Mansfield Town Hall 7691 Toad Hollow Rd

Worley Debra Fox Pamela 41 Bert Rd

Cheektowaga, NY 14225

## SWIS S/B/L ADDRESS & LEGAL DESCRIPTION & CK DIGIT

046000 45.018-1-30.1
Address: Toad Hollow Rd
Mansfield
School: Catt-LV Central

NYS Tax & Finance School District Code:

9,100

100.00

311 - Res vac land Roll Sect. 1

3.00

Parcel Acreage:

Account No. 0467

**Estimated State Aid:** 

**Bank Code** 

CNTY 21,300,484

TOWN 143,891

### PROPERTY TAXPAYER'S BILL OF RIGHTS

The Total Assessed Value of this property is:

The **Uniform Percentage of Value** used to establish assessments in your municipality was:

The assessor estimates the **Full Market Value** of this property **as of July 1, 2015 was:** 9,100 **If you feel your assessment is too high, you have the right to seek a reduction in the future. For further information,** 

please talk to your assessment is too high, you have the right to seek a reduction in the future. For further information, please talk to your assessor or go to www.cattco.org/real\_property. Please note that the period for filing complaints on the above assessment has passed.

**Exemption** Value Tax Purpose Full Value Estimate **Exemption** Value Tax Purpose Full Value Estimate

PROPERTY TAXES		% Change From	Taxable Assessed Value or Units	Rates per \$1000	
Taxing Purpose	Total Tax Levy	Prior Year		or per Unit	Tax Amount
County Tax - 2017	54,596,538	2.2	9,100.00	12.855235	116.98
Town Tax - 2017	609,801	10.4	9,100.00	5.099040	46.40
L.v. Fire Protection TOTAL	21,500	0.0	9,100.00	.696210	6.34
If 65 or over, and this is your primary residence, you may be					
eligible for a Sr. Citizen exemption	. You must apply by 3/1.				

Property description(s): 59 04 07 Indain Village Sub Div

For more information, call your assessor at 716/307-3959

PENALTY SCHEDULE	Penaity/Interest	<u>Amount</u>	Total Due
Due By: 01/31/2017	0.00	169.72	169.72
02/28/2017	1.70	169.72	171.42
03/31/2017	3.39	169.72	173.11

TOTAL TAXES DUE

\$169.72

Apply For Third Party Notification By: 11/01/2017

Taxes paid by \_\_\_\_\_CA CI

#### CHECK BOX [ ] AND RETURN ENTIRE BILL FOR RECEIPT

Bill No. 000952 2017 TOWN & COUNTY TAXES 046000 45.018-1-30.1 RECEIVER'S STUB Mansfield Town of: 169.72 Bank Code Pay By: 01/31/2017 0.00 169.72 School: Catt-LV Central 02/28/2017 1.70 169.72 171.42 Property Address: Toad Hollow Rd TOTAL TAXES DUE 03/31/2017 169.72 173.11 3.39 \$169.72

Worley Debra Fox Pamela 41 Bert Rd Cheektowaga, NY 14225



\* For Fiscal Year 01/01/2017 to 12/31/2017

\* Warrant Date 01/01/2017

Bill No. Sequence No.

000953 860

Page No.

1 of 1

#### MAKE CHECKS PAYABLE TO:

Betty Jane Horning, Collector Town of Mansfield 7691 Toad Hollow Rd Little Valley, NY 14755 716-938-9360 716-257-9288

#### TO PAY IN PERSON

Monday 9:30AM-3:30PM Thursday 5PM-8PM Saturday 9AM-1PM At Mansfield Town Hall 7691 Toad Hollow Rd

Worley Paul Worley Derek 625 Cayuga Creek Rd

Cheektowaga, NY 14227

## SWIS S/B/L ADDRESS & LEGAL DESCRIPTION & CK DIGIT

45.018-1-24 046000

Address: Toad Hollow Rd (Off)

Town of: Mansfield Catt-LV Central School:

NYS Tax & Finance School District Code:

3,800

3,800

100.00

314 - Rural vac<10 Roll Sect. 1

2.56

Parcel Acreage: Account No.

**Estimated State Aid:** 

**Bank Code** 

CNTY 21,300,484

TOWN 143,891

### PROPERTY TAXPAYER'S BILL OF RIGHTS

The Total Assessed Value of this property is:

The Uniform Percentage of Value used to establish assessments in your municipality was:

The assessor estimates the Full Market Value of this property as of July 1, 2015 was:

If you feel your assessment is too high, you have the right to seek a reduction in the future. For further information, please talk to your assessor or go to www.cattco.org/real\_property. Please note that the period for filing complaints

on the above assessment has passed.

Value Tax Purpose Full Value Estimate Value Exemption Exemption Tax Purpose Full Value Estimate

PROPERTY TAXES		% Change From	Taxable Assessed Value or Units	Rates per \$1000		
Taxing Purpose	Total Tax Levy	Prior Year		or per Unit	Tax Amount	
County Tax - 2017	54,596,538	2.2	3,800.00	12.855235	48.85	
Town Tax - 2017	609,801	10.4	3,800.00	5.099040	19.38	
L.v. Fire Protection TOTAL	21,500	0.0	3,800.00	.696210	2.65	
If 65 or over, and this is your primary residence, you may be						
eligible for a Sr. Citizen exemption. You must apply by 3/1.						
For more information, call your assessor at 716/307-3959						

Property description(s): 59 04 07 Indian Village Sub Div

PENALTY SCHEDULE	Penalty/Interest	<b>Amount</b>	<b>Total Due</b>	
Due By: 01/31/2017	0.00	70.88	70.88	
02/28/2017	0.71	70.88	71.59	
03/31/2017	1.42	70.88	72.30	

TOTAL TAXES DUE

\$70.88

\$70.88

Apply For Third Party Notification By: 11/01/2017

#### CHECK BOX [ ] AND RETURN ENTIRE BILL FOR RECEIPT

Bill No. 000953 2017 TOWN & COUNTY TAXES 046000 RECEIVER'S STUB 45.018-1-24 Mansfield Town of: Pay By: 01/31/2017 **Bank Code** 0.00 70.88 70.88 School: Catt-LV Central 02/28/2017 0.71 70.88 71.59 Property Address: Toad Hollow Rd (Off) TOTAL TAXES DUE 03/31/2017 1.42 70.88 72.30

Worley Paul Worley Derek 625 Cayuga Creek Rd Cheektowaga, NY 14227



\* For Fiscal Year 01/01/2017 to 12/31/2017

\* Warrant Date 01/01/2017

Bill No. Sequence No.

2.42

000954 861 1 of 1

Page No.

#### **MAKE CHECKS PAYABLE TO:**

Betty Jane Horning, Collector Town of Mansfield 7691 Toad Hollow Rd Little Valley, NY 14755 716-938-9360 716-257-9288

#### TO PAY IN PERSON

Monday 9:30AM-3:30PM Thursday 5PM-8PM Saturday 9AM-1PM At Mansfield Town Hall 7691 Toad Hollow Rd

# SWIS S/B/L ADDRESS & LEGAL DESCRIPTION & CK DIGIT

046000 45.018-1-25

Address: 6690 Toad Hollow Rd (Off)

**Town of:** Mansfield **School:** Catt-LV Central

NYS Tax & Finance School District Code:

19,000

100.00

19,000

260 - Seasonal res Roll Sect. 1

Parcel Acreage: Account No. 0529

**Estimated State Aid:** 

Bank Code

CNTY 21,300,484

TOWN 143,891

Folck Joann Attn: Pamela Fox 346 Kennedy Rd Angola, NY 14006

PROPERTY TAXPAYER'S BILL OF RIGHTS

Worley Paul

The Total Assessed Value of this property is:

The Uniform Percentage of Value used to establish assessments in your municipality was:

The assessor estimates the **Full Market Value** of this property **as of July 1, 2015 was:** 

If you feel your assessment is too high, you have the right to seek a reduction in the future. For further information, please talk to your assessor or go to www.cattco.org/real\_property. Please note that the period for filing complaints on the above assessment has passed.

Exemption Value Tax Purpose Full Value Estimate Exemption Value Tax Purpose Full Value Estimate

PROPERTY TAXES  Taxing Purpose	Total Tax Levy	% Change From <u>Prior Year</u>	Taxable Assessed Value or Units	Rates per \$1000 or per Unit	Tax Amount
County Tax - 2017	54,596,538	2.2	19,000.00	12.855235	244.25
Town Tax - 2017	609,801	10.4	19,000.00	5.099040	96.88
L.v. Fire Protection TO	TAL 21,500	0.0	19,000.00	.696210	13.23
If 65 or over, and this is you	ar primary residence, you may be				
eligible for a Sr. Citizen exe	emption. You must apply by 3/1.				

Property description(s): 59 04 07 Indian Village Sub Div

For more information, call your assessor at 716/307-3959

PENALTY SCHEDULE	Penalty/Interest	<u>Amount</u>	Total Due
Due By: 01/31/2017	0.00	354.36	354.36
02/28/2017	3.54	354.36	357.90
03/31/2017	7.09	354.36	361.45

TOTAL TAXES DUE

\$354.36

Apply For Third Party Notification By: 11/01/2017

Taxes paid by \_\_\_\_\_CA CH

#### CHECK BOX [ ] AND RETURN ENTIRE BILL FOR RECEIPT

Bill No. 000954 2017 TOWN & COUNTY TAXES 046000 RECEIVER'S STUB 45.018-1-25 Mansfield Town of: Pay By: 01/31/2017 **Bank Code** 0.00 354.36 354.36 School: Catt-LV Central 02/28/2017 3.54 354.36 357.90 Property Address: 6690 Toad Hollow Rd (Off) TOTAL TAXES DUE 03/31/2017 7.09 354.36 361.45 \$354.36

Worley Paul Folck Joann Attn: Pamela Fox 346 Kennedy Rd Angola, NY 14006



\* For Fiscal Year 01/01/2017 to 12/31/2017

\* Warrant Date 01/01/2017

Bill No. Sequence No.

000955 862

Page No.

1 of 1

## MAKE CHECKS PAYABLE TO:

Betty Jane Horning, Collector Town of Mansfield 7691 Toad Hollow Rd Little Valley, NY 14755 716-938-9360 716-257-9288

#### TO PAY IN PERSON

Monday 9:30AM-3:30PM Thursday 5PM-8PM Saturday 9AM-1PM At Mansfield Town Hall 7691 Toad Hollow Rd

# SWIS S/B/L ADDRESS & LEGAL DESCRIPTION & CK DIGIT

45.018-1-21 046000

Address: Toad Hollow Rd (Off)

Town of: Mansfield Catt-LV Central School:

NYS Tax & Finance School District Code:

2,500

2,500

100.00

314 - Rural vac<10 Roll Sect. 1

Parcel Acreage:

2.38

Account No.

**Bank Code** 

**Estimated State Aid:** 

CNTY 21,300,484

TOWN 143,891

PROPERTY TAXPAYER'S BILL OF RIGHTS

Worley Paul H

Worley Derek J 12712 Broadway

Alden, NY 14004

The Total Assessed Value of this property is:

The Uniform Percentage of Value used to establish assessments in your municipality was: The assessor estimates the Full Market Value of this property as of July 1, 2015 was:

If you feel your assessment is too high, you have the right to seek a reduction in the future. For further information, please talk to your assessor or go to www.cattco.org/real\_property. Please note that the period for filing complaints

on the above assessment has passed.

Value Tax Purpose Full Value Estimate Value Exemption Exemption Tax Purpose Full Value Estimate

PROPERTY TAXES			% Change From	Taxable Assessed Value or Units	Rates per \$1000	
Taxing Purpose		Total Tax Levy	Prior Year		or per Unit	Tax Amount
County Tax - 2017		54,596,538	2.2	2,500.00	12.855235	32.14
Town Tax - 2017		609,801	10.4	2,500.00	5.099040	12.75
L.v. Fire Protection	TOTAL	21,500	0.0	2,500.00	.696210	1.74
If 65 or over, and this is your primary residence, you may be						
eligible for a Sr. Citizen	exemption.	You must apply by 3/1.				
For more information, c	all your asse	essor at 716/307-3959				

Property description(s): 59 04 07 Indian Village Sub Div

PENALTY SCHEDULE	Penaity/Interest	<u>Amount</u>	Total Due
Due By: 01/31/2017	0.00	46.63	46.63
02/28/2017	0.47	46.63	47.10
03/31/2017	0.93	46.63	47.56

## TOTAL TAXES DUE

\$46.63

Apply For Third Party Notification By: 11/01/2017

#### CHECK BOX [ ] AND RETURN ENTIRE BILL FOR RECEIPT

Bill No. 000955 2017 TOWN & COUNTY TAXES 046000 RECEIVER'S STUB 45.018-1-21 Mansfield Town of: Pay By: 01/31/2017 Bank Code 0.00 46.63 46.63 School: Catt-LV Central 02/28/2017 0.47 46.63 47.10 Property Address: Toad Hollow Rd (Off) TOTAL TAXES DUE 03/31/2017 0.93 46.63 47.56 \$46.63

Worley Paul H Worley Derek J 12712 Broadway Alden, NY 14004



\* For Fiscal Year 01/01/2017 to 12/31/2017

\* Warrant Date 01/01/2017

Bill No. Sequence No.

000956 863

Page No.

1 of 1

#### MAKE CHECKS PAYABLE TO:

Betty Jane Horning, Collector Town of Mansfield 7691 Toad Hollow Rd Little Valley, NY 14755 716-938-9360 716-257-9288

#### TO PAY IN PERSON

Monday 9:30AM-3:30PM Thursday 5PM-8PM Saturday 9AM-1PM At Mansfield Town Hall 7691 Toad Hollow Rd

Yantomasi Dominic J Yantomasi Debra 6745 Hencoop Hollow Rd Ellicottville, NY 14731

## SWIS S/B/L ADDRESS & LEGAL DESCRIPTION & CK DIGIT

46.003-1-38.1 046000

Address: 6745 Hencoop Hollow Rd

Town of: Mansfield Ellicottville Cent School:

NYS Tax & Finance School District Code:

211,200

240 - Rural res Roll Sect. 1

29.70

Parcel Acreage: Account No. 0346

**Bank Code** 

CNTY 21,300,484 **Estimated State Aid:** 

TOWN 143,891

PROPERTY TAXPAYER'S BILL OF RIGHTS The Total Assessed Value of this property is:

For more information, call your assessor at 716/307-3959

The Uniform Percentage of Value used to establish assessments in your municipality was: 100.00 The assessor estimates the Full Market Value of this property as of July 1, 2015 was: 211,200

If you feel your assessment is too high, you have the right to seek a reduction in the future. For further information, please talk to your assessor or go to www.cattco.org/real\_property. Please note that the period for filing complaints on the above assessment has passed.

Value Tax Purpose Full Value Estimate Value Exemption Exemption Tax Purpose Full Value Estimate

PROPERTY TAXES <u>Taxing Purpose</u>	Total Tax Levy	% Change From <u>Prior Year</u>	Taxable Assessed Value or Units	Rates per \$1000 or per Unit	Tax Amount
County Tax - 2017	54,596,538	2.2	211,200.00	12.855235	2,715.03
Town Tax - 2017	609,801	10.4	211,200.00	5.099040	1,076.92
School Relevy					1,950.17
Evil Fire Protection TOTAL	24,291	0.0	211,200.00	.525293	110.94
If 65 or over, and this is your primar	y residence, you may be				
eligible for a Sr. Citizen exemption.	You must apply by 3/1.				

Property description(s): 11 04 07

Penalty/Interest	<u>Amount</u>	Total Due
0.00	5,853.06	5,853.06
58.53	5,853.06	5,911.59
117.06	5,853.06	5,970.12
	58.53	0.00     5,853.06       58.53     5,853.06

TOTAL TAXES DUE

\$5,853.06

Apply For Third Party Notification By: 11/01/2017

#### CHECK BOX [ ] AND RETURN ENTIRE BILL FOR RECEIPT

Bill No. 000956 2017 TOWN & COUNTY TAXES 046000 46.003-1-38.1 RECEIVER'S STUB Mansfield Town of: Pay By: 01/31/2017 **Bank Code** 0.00 5.853.06 5,853.06 School: Ellicottville Cent 02/28/2017 58.53 5,853.06 5,911.59 Property Address: TOTAL TAXES DUE 6745 Hencoop Hollow Rd 117.06 5,970.12 03/31/2017 5.853.06 \$5,853.06

Yantomasi Dominic J Yantomasi Debra 6745 Hencoop Hollow Rd Ellicottville, NY 14731



\* For Fiscal Year 01/01/2017 to 12/31/2017

\* Warrant Date 01/01/2017

Bill No. Sequence No. Page No.

000957 864

1 of 1

SWIS S/B/L ADDRESS & LEGAL DESCRIPTION & CK DIGIT

MAKE CHECKS PAYABLE TO:

Betty Jane Horning, Collector Town of Mansfield 7691 Toad Hollow Rd Little Valley, NY 14755 716-938-9360 716-257-9288

TO PAY IN PERSON

Monday 9:30AM-3:30PM Thursday 5PM-8PM Saturday 9AM-1PM At Mansfield Town Hall 7691 Toad Hollow Rd

Catt-LV Central NYS Tax & Finance School District Code:

6408 Bedient Hill Rd

Roll Sect. 1

113 - Cattle farm Parcel Acreage: 168.35

54.002-1-3.1

Mansfield

Account No.

**Bank Code** 

046000

Address:

Town of:

School:

**Estimated State Aid:** 

143,400

100.00

143,400

CNTY 21,300,484 TOWN 143,891

PROPERTY TAXPAYER'S BILL OF RIGHTS The Total Assessed Value of this property is:

Yehl Madalvn C

Golley Judith L 6408 Bedient Hill Rd

Salamanca, NY 14779

The Uniform Percentage of Value used to establish assessments in your municipality was: The assessor estimates the Full Market Value of this property as of July 1, 2015 was:

If you feel your assessment is too high, you have the right to seek a reduction in the future. For further information, please talk to your assessor or go to www.cattco.org/real\_property. Please note that the period for filing complaints

on the above assessment has passed.

Exemption	<u>Value</u> <u>Tax Purpose</u>	Full Value Estimate	<u>Exemption</u>	Value	Tax Purpose	Full Value Estimate
Aged C/t/s	71,700 COUNTY	71,700	Aged C/t/s	71,700	) TOWN	71,700

PROPERTY TAXES		% Change From	Taxable Assessed Value or Units	Rates per \$1000		
Taxing Purpose	Total Tax Levy		Tunasie inssessed value of Chill	or per Unit	Tax Amount	
County Tax - 2017	54,596,538	3.2	71,700.00	12.855235	921.72	
Town Tax - 2017	609,801	10.4	71,700.00	5.099040	365.60	
L.v. Fire Protection 7	TOTAL 21,500	0.0	143,400.00	.696210	99.84	
If 65 or over, and this is your primary residence, you may be						
eligible for a Sr. Citizen	exemption. You must apply by	3/1.				
For more information, call your assessor at 716/307-3959						

Property description(s): 34/42 04 07

Penalty/Interest	Amount	<u> 1 otal Due</u>
0.00	1,387.16	1,387.16
13.87	1,387.16	1,401.03
27.74	1,387.16	1,414.90
	<b>0.00</b> 13.87	0.00 1,387.16 13.87 1,387.16

TOTAL TAXES DUE

\$1,387.16

Apply For Third Party Notification By: 11/01/2017

#### CHECK BOX [ ] AND RETURN ENTIRE BILL FOR RECEIPT

Bill No. 000957 2017 TOWN & COUNTY TAXES 046000 54.002-1-3.1 RECEIVER'S STUB Mansfield Town of: Pay By: 01/31/2017 **Bank Code** 0.00 1.387.16 1.387.16 School: Catt-LV Central 02/28/2017 13.87 1,387.16 1,401.03 Property Address: 6408 Bedient Hill Rd TOTAL TAXES DUE 27.74 1,387.16 1,414.90 03/31/2017 \$1,387.16

Yehl Madalyn C Gollev Judith L 6408 Bedient Hill Rd Salamanca, NY 14779



\* For Fiscal Year 01/01/2017 to 12/31/2017

\* Warrant Date 01/01/2017

Bill No. Sequence No.

000958 865 1 of 1

Page No.

#### MAKE CHECKS PAYABLE TO:

Betty Jane Horning, Collector Town of Mansfield 7691 Toad Hollow Rd Little Valley, NY 14755 716-938-9360 716-257-9288

#### TO PAY IN PERSON

Monday 9:30AM-3:30PM Thursday 5PM-8PM Saturday 9AM-1PM At Mansfield Town Hall 7691 Toad Hollow Rd

## SWIS S/B/L ADDRESS & LEGAL DESCRIPTION & CK DIGIT

54.002-1-7.1 046000

Address: 6306 Bedient Hill Rd

Town of: Mansfield Catt-LV Central School:

NYS Tax & Finance School District Code:

75,000

75,000

210 - 1 Family Res Roll Sect. 1

5.80

Parcel Acreage:

**Estimated State Aid:** 

Account No.

**Bank Code** 

CNTY 21,300,484

TOWN 143,891

# PROPERTY TAXPAYER'S BILL OF RIGHTS

Yehl Madalvn C

6408 Bedient Hill Rd Salamanca, NY 14779

The Total Assessed Value of this property is:

The Uniform Percentage of Value used to establish assessments in your municipality was: 100.00 The assessor estimates the Full Market Value of this property as of July 1, 2015 was:

If you feel your assessment is too high, you have the right to seek a reduction in the future. For further information, please talk to your assessor or go to www.cattco.org/real\_property. Please note that the period for filing complaints

on the above assessment has passed.

<b>Exemption</b>	<u>Value</u>	Tax Purpose	Full Value Estimate	<b>Exemption</b>	Value	Tax Purpose	Full Value Estimate
------------------	--------------	-------------	---------------------	------------------	-------	-------------	---------------------

PROPERTY TAXES		% Change From	Taxable Assessed Value or Units	Rates per \$1000			
Taxing Purpose	Total Tax Levy	Prior Year		or per Unit	Tax Amount		
County Tax - 2017	54,596,538	2.2	75,000.00	12.855235	964.14		
Town Tax - 2017	609,801	10.4	75,000.00	5.099040	382.43		
L.v. Fire Protection TOTA	AL 21,500	0.0	75,000.00	.696210	52.22		
If 65 or over, and this is your primary residence, you may be							
eligible for a Sr. Citizen exemption. You must apply by 3/1.							
For more information, call your assessor at 716/307-3959							

Property description(s): 42 04 07

864/1120

PENALTY SCHEDU	LE <u>Penaity/Interest</u>	<u>Amount</u>	Total Due
Due By: 01/31/2017	0.00	1,398.79	1,398.79
02/28/2017	13.99	1,398.79	1,412.78
03/31/2017	27.98	1,398.79	1,426.77

TOTAL TAXES DUE

\$1,398.79

Apply For Third Party Notification By: 11/01/2017

#### CHECK BOX [ ] AND RETURN ENTIRE BILL FOR RECEIPT

Bill No. 000958 2017 TOWN & COUNTY TAXES 046000 54.002-1-7.1 RECEIVER'S STUB Mansfield Town of: Pay By: 01/31/2017 **Bank Code** 0.00 1.398.79 1,398,79 School: Catt-LV Central 02/28/2017 13.99 1,398.79 1,412.78 Property Address: 6306 Bedient Hill Rd TOTAL TAXES DUE 03/31/2017 27.98 1,398.79 1,426.77 \$1,398.79

Yehl Madalyn C 6408 Bedient Hill Rd Salamanca, NY 14779



\* For Fiscal Year 01/01/2017 to 12/31/2017

Bill No. Sequence No.

000960 866

Page No. 1 of 1

MAKE CHECKS PAYABLE TO:

\* Warrant Date 01/01/2017

Betty Jane Horning, Collector Town of Mansfield 7691 Toad Hollow Rd Little Valley, NY 14755 716-938-9360 716-257-9288

#### TO PAY IN PERSON

Monday 9:30AM-3:30PM Thursday 5PM-8PM Saturday 9AM-1PM At Mansfield Town Hall 7691 Toad Hollow Rd

Zale Karen J 2361 Lyndon Rd Franklinville, NY 14737

## SWIS S/B/L ADDRESS & LEGAL DESCRIPTION & CK DIGIT

45.004-1-22 046000

Address: 6706 Schuppenhauer Rd

Town of: Mansfield School: Catt-LV Central

NYS Tax & Finance School District Code:

62,000

100.00

62,000

311 - Res vac land Roll Sect. 1

Parcel Acreage: 101.48 Account No.

**Bank Code** 

**Estimated State Aid:** 

CNTY 21,300,484

TOWN 143,891

PROPERTY TAXPAYER'S BILL OF RIGHTS

The Total Assessed Value of this property is:

The Uniform Percentage of Value used to establish assessments in your municipality was: The assessor estimates the Full Market Value of this property as of July 1, 2015 was:

If you feel your assessment is too high, you have the right to seek a reduction in the future. For further information, please talk to your assessor or go to www.cattco.org/real\_property. Please note that the period for filing complaints on the above assessment has passed.

Value Tax Purpose Full Value Estimate Value Exemption Exemption Tax Purpose Full Value Estimate

PROPERTY TAXES Taxing Purpose	<u> </u>	Total Tax Levy	% Change From Prior Year	Taxable Assessed Value or Units	Rates per \$1000 or per Unit	Tax Amount		
Taxing Turpose		Total Tax Levy	<u>11101 1 ear</u>		or per cint	1 ax Amount		
County Tax - 2017		54,596,538	2.2	62,000.00	12.855235	797.02		
Town Tax - 2017		609,801	10.4	62,000.00	5.099040	316.14		
Fire	TOTAL	55,000	1.0	62,000.00	1.249200	77.45		
If 65 or over, and this is your primary residence, you may be								
eligible for a Sr. Citizen exemption. You must apply by 3/1.								

Property description(s): 43 04 07 Life Use - John PENALTY SCHEDULE Penalty/Interest Amount

Mansfield

Catt-LV Central

6706 Schuppenhauer Rd

For more information, call your assessor at 716/307-3959

**Total Due** Due By: 01/31/2017 0.00 1.190.61 1.190.61 02/28/2017 1,190.61 1,202.52 11.91 03/31/2017 23.81 1,190.61 1,214.42

TOTAL TAXES DUE

\$1,190.61

000960

45.004-1-22

Bill No.

046000

Apply For Third Party Notification By: 11/01/2017

#### CHECK BOX [ ] AND RETURN ENTIRE BILL FOR RECEIPT

2017 TOWN & COUNTY TAXES RECEIVER'S STUB Pay By: 01/31/2017 0.00 1.190.61

**Bank Code** 1.190.61 02/28/2017 11.91 1,190.61 1,202.52 TOTAL TAXES DUE 03/31/2017 1,190.61 1,214.42 23.81 \$1,190.61

Zale Karen J 2361 Lyndon Rd Franklinville, NY 14737

Town of:

School:

Property Address:



\* For Fiscal Year 01/01/2017 to 12/31/2017

\* Warrant Date 01/01/2017

Bill No. Sequence No.

9.30

000961 867

Page No.

1 of 1

#### MAKE CHECKS PAYABLE TO:

Betty Jane Horning, Collector Town of Mansfield 7691 Toad Hollow Rd Little Valley, NY 14755 716-938-9360 716-257-9288

#### TO PAY IN PERSON

Monday 9:30AM-3:30PM Thursday 5PM-8PM Saturday 9AM-1PM At Mansfield Town Hall 7691 Toad Hollow Rd

Zeigler Janice Calkins F Wetmore James C Silvers Joan S 25 Cole Ave Bradford, PA 16701

# SWIS S/B/L ADDRESS & LEGAL DESCRIPTION & CK DIGIT

54.002-1-34.1 046000

Address: 6115 Dublin Hollow Rd

Town of: Mansfield Catt-LV Central School:

NYS Tax & Finance School District Code:

29,700

100.00

29,700

312 - Vac w/imprv Roll Sect. 1

Parcel Acreage:

Account No.

**Bank Code** 

**Estimated State Aid:** 

CNTY 21,300,484

TOWN 143,891

PROPERTY TAXPAYER'S BILL OF RIGHTS

The Total Assessed Value of this property is:

The Uniform Percentage of Value used to establish assessments in your municipality was: The assessor estimates the Full Market Value of this property as of July 1, 2015 was:

If you feel your assessment is too high, you have the right to seek a reduction in the future. For further information, please talk to your assessor or go to www.cattco.org/real\_property. Please note that the period for filing complaints on the above assessment has passed.

Value Tax Purpose Full Value Estimate Value Exemption Exemption Tax Purpose Full Value Estimate

PROPERTY TAXES			% Change From	Taxable Assessed Value or Units	Rates per \$1000	
Taxing Purpose	-	<u> Fotal Tax Levy</u>	<u>Prior Year</u>		<u>or per Unit</u>	Tax Amount
County Tax - 2017		54,596,538	2.2	29,700.00	12.855235	381.80
Town Tax - 2017		609,801	10.4	29,700.00	5.099040	151.44
L.v. Fire Protection 7	ΓOTAL	21,500	0.0	29,700.00	.696210	20.68
If 65 or over, and this is	your primary re	sidence, you may be				
eligible for a Sr. Citizen	exemption. Yo	u must apply by 3/1.				
For more information, ca	all your assessor	at 716/307-3959				

Property description(s): 33 04 07

renaity/interest	Amount	Total Due
0.00	553.92	553.92
5.54	553.92	559.46
11.08	553.92	565.00
	5.54	0.00     553.92       5.54     553.92

TOTAL TAXES DUE

\$553.92

Apply For Third Party Notification By: 11/01/2017

### CHECK BOX [ ] AND RETURN ENTIRE BILL FOR RECEIPT

Bill No. 000961 2017 TOWN & COUNTY TAXES 046000 54.002-1-34.1 RECEIVER'S STUB Mansfield Town of: Pay By: 01/31/2017 **Bank Code** 0.00 553.92 553.92 School: Catt-LV Central 02/28/2017 5.54 553.92 559.46 Property Address: 6115 Dublin Hollow Rd TOTAL TAXES DUE 03/31/2017 11.08 553.92 565.00 \$553.92

Zeigler Janice Calkins F Wetmore James C Silvers Joan S 25 Cole Ave Bradford, PA 16701



\* For Fiscal Year 01/01/2017 to 12/31/2017

\* Warrant Date 01/01/2017

Bill No. Sequence No. Page No.

000963 868

1 of 1

### MAKE CHECKS PAYABLE TO:

Betty Jane Horning, Collector Town of Mansfield 7691 Toad Hollow Rd Little Valley, NY 14755 716-938-9360 716-257-9288

#### TO PAY IN PERSON

Monday 9:30AM-3:30PM Thursday 5PM-8PM Saturday 9AM-1PM At Mansfield Town Hall 7691 Toad Hollow Rd

# SWIS S/B/L ADDRESS & LEGAL DESCRIPTION & CK DIGIT

55.001-1-16.22 046000

Address: 24 Dublin Meadows Rd

Town of: Mansfield Ellicottville Cent School:

NYS Tax & Finance School District Code:

109,400

100.00

210 - 1 Family Res Roll Sect. 1

1.80

Parcel Acreage: Account No.

**Estimated State Aid:** 

**Bank Code** 

CNTY 21,300,484

TOWN 143,891

482 Linwood Ave Buffalo, NY 14209

PROPERTY TAXPAYER'S BILL OF RIGHTS

Zenger Stephen R

Zenger Julie S

The Total Assessed Value of this property is:

The Uniform Percentage of Value used to establish assessments in your municipality was: The assessor estimates the Full Market Value of this property as of July 1, 2015 was:

109,400 If you feel your assessment is too high, you have the right to seek a reduction in the future. For further information, please talk to your assessor or go to www.cattco.org/real\_property. Please note that the period for filing complaints

on the above assessment has passed.

For more information, call your assessor at 716/307-3959

Value Tax Purpose Full Value Estimate Value Exemption Exemption Tax Purpose Full Value Estimate

PROPERTY TAXES <u>Taxing Purpose</u>	Total Tax Levy	% Change From <u>Prior Year</u>	Taxable Assessed Value or Units	Rates per \$1000 or per Unit	Tax Amount	
County Tax - 2017	54,596,538	2.2	109,400.00	12.855235	1,406.36	
Town Tax - 2017	609,801	10.4	109,400.00	5.099040	557.83	
L.v. Fire Protection TOTAL	L 21,500	0.0	109,400.00	.696210	76.17	
If 65 or over, and this is your p	orimary residence, you may be					
eligible for a Sr. Citizen exemption. You must apply by 3/1.						

Property description(s): 17 04 07

Penalty/Interest	<u>Amount</u>	Total Due
0.00	2,040.36	2,040.36
20.40	2,040.36	2,060.76
40.81	2,040.36	2,081.17
	<b>0.00</b> 20.40	0.00         2,040.36           20.40         2,040.36

TOTAL TAXES DUE

40.81

\$2,040.36

000963

\$2,040.36

Apply For Third Party Notification By: 11/01/2017

2,081.17

### CHECK BOX [ ] AND RETURN ENTIRE BILL FOR RECEIPT

Bill No. 2017 TOWN & COUNTY TAXES 046000 55.001-1-16.22 RECEIVER'S STUB Mansfield Town of: Pay By: 01/31/2017 **Bank Code** 0.00 2.040.36 2,040.36 School: Ellicottville Cent 02/28/2017 20.40 2,040.36 2,060.76 Property Address: 24 Dublin Meadows Rd TOTAL TAXES DUE

03/31/2017

Zenger Stephen R Zenger Julie S 482 Linwood Ave Buffalo, NY 14209



2,040.36

\* For Fiscal Year 01/01/2017 to 12/31/2017

\* Warrant Date 01/01/2017

Bill No. Sequence No. Page No.

000964 1 of 1

869

#### MAKE CHECKS PAYABLE TO:

Betty Jane Horning, Collector Town of Mansfield 7691 Toad Hollow Rd Little Valley, NY 14755 716-938-9360 716-257-9288

#### TO PAY IN PERSON

Monday 9:30AM-3:30PM Thursday 5PM-8PM Saturday 9AM-1PM At Mansfield Town Hall 7691 Toad Hollow Rd

# SWIS S/B/L ADDRESS & LEGAL DESCRIPTION & CK DIGIT

54.002-1-4 046000 Address: 8203 Skinner Rd Town of: Mansfield Catt-LV Central School:

NYS Tax & Finance School District Code:

270 - Mfg housing Roll Sect. 1 Parcel Acreage: 4.50

Account No.

**Bank Code** 

CNTY 21,300,484 **Estimated State Aid:** 

33,700

100.00

33,700

TOWN 143,891

PROPERTY TAXPAYER'S BILL OF RIGHTS

Ziccarelli Anthony J

Ziccarelli Margaret 132 Swan St

Lackawanna, NY 14218

The Total Assessed Value of this property is:

The Uniform Percentage of Value used to establish assessments in your municipality was: The assessor estimates the Full Market Value of this property as of July 1, 2015 was:

If you feel your assessment is too high, you have the right to seek a reduction in the future. For further information, please talk to your assessor or go to www.cattco.org/real\_property. Please note that the period for filing complaints

on the above assessment has passed.

For more information, call your assessor at 716/307-3959

Value Tax Purpose Full Value Estimate Value Exemption Exemption Tax Purpose Full Value Estimate 5,000 COUNTY/TOWN Vet C/t 5,000

PROPERTY TAXES Taxing Purpose		Total Tax Levy	% Change From <u>Prior Year</u>	Taxable Assessed Value or Units	Rates per \$1000 or per Unit	Tax Amount
County Tax - 2017		54,596,538	2.2	28,700.00	12.855235	368.95
Town Tax - 2017		609,801	10.4	28,700.00	5.099040	146.34
L.v. Fire Protection	TOTAL	21,500	0.0	33,700.00	.696210	23.46
If 65 or over, and this i	is your primar	y residence, you may be				
eligible for a Sr. Citize	n exemption.	You must apply by 3/1.				

Property description(s): 42 04 07

Penalty/Interest	Amount	<u> 1 otal Due</u>
0.00	538.75	538.75
5.39	538.75	544.14
10.78	538.75	549.53
	<b>0.00</b> 5.39	0.00     538.75       5.39     538.75

TOTAL TAXES DUE

\$538.75

Apply For Third Party Notification By: 11/01/2017

#### CHECK BOX [ ] AND RETURN ENTIRE BILL FOR RECEIPT

Bill No. 000964 2017 TOWN & COUNTY TAXES 046000 RECEIVER'S STUB 54.002-1-4 Mansfield Town of: Pay By: 01/31/2017 **Bank Code** 0.00 538.75 538.75 School: Catt-LV Central 02/28/2017 5.39 538.75 544.14 Property Address: 8203 Skinner Rd TOTAL TAXES DUE 538.75 549.53 03/31/2017 10.78 \$538.75

Ziccarelli Anthony J Ziccarelli Margaret 132 Swan St Lackawanna, NY 14218



\* For Fiscal Year 01/01/2017 to 12/31/2017

\* Warrant Date 01/01/2017

Bill No. Sequence No. Page No.

000965 870

1 of 1

### MAKE CHECKS PAYABLE TO:

Betty Jane Horning, Collector Town of Mansfield 7691 Toad Hollow Rd Little Valley, NY 14755 716-938-9360 716-257-9288

#### TO PAY IN PERSON

Monday 9:30AM-3:30PM Thursday 5PM-8PM Saturday 9AM-1PM At Mansfield Town Hall 7691 Toad Hollow Rd

SWIS S/B/L ADDRESS & LEGAL DESCRIPTION & CK DIGIT

45.001-2-12.3 046000 Address: Jersey Hollow Rd Town of: Mansfield Catt-LV Central

NYS Tax & Finance School District Code:

210 - 1 Family Res Roll Sect. 1 Parcel Acreage: 110.65

Account No.

**Bank Code** 

School:

**Estimated State Aid:** 

204,800

100.00

204,800

CNTY 21,300,484 TOWN 143,891

PROPERTY TAXPAYER'S BILL OF RIGHTS

Zielin Ronald M

Hoelscher Lauren 25 Pinyon St

Orchard Park, NY 14127

The Total Assessed Value of this property is:

For more information, call your assessor at 716/307-3959

The Uniform Percentage of Value used to establish assessments in your municipality was:

The assessor estimates the Full Market Value of this property as of July 1, 2015 was:

If you feel your assessment is too high, you have the right to seek a reduction in the future. For further information, please talk to your assessor or go to www.cattco.org/real\_property. Please note that the period for filing complaints on the above assessment has passed.

Value Tax Purpose Full Value Estimate Value Exemption Exemption Tax Purpose Full Value Estimate

PROPERTY TAXES	<u>S</u>		% Change From	Taxable Assessed Value or Units	Rates per \$1000	
Taxing Purpose		Total Tax Levy	Prior Year		or per Unit	Tax Amount
County Tax - 2017		54,596,538	2.2	204,800.00	12.855235	2,632.75
Town Tax - 2017		609,801	10.4	204,800.00	5.099040	1,044.28
Fire	TOTAL	55,000	1.0	204,800.00	1.249200	255.84
If 65 or over, and this	is your prima	ry residence, you may be				
eligible for a Sr. Citiz	en exemption.	You must apply by 3/1.				

Property description(s): 53/54/62 04 07

PENALTY SCHEDULE	Penaity/Interest	<u>Amount</u>	Total Due
Due By: 01/31/2017	0.00	3,932.87	3,932.87
02/28/2017	39.33	3,932.87	3,972.20
03/31/2017	78.66	3,932.87	4,011.53

TOTAL TAXES DUE

\$3,932.87

000965

046000 45.001-2-12.3

Bill No.

**Bank Code** 

Apply For Third Party Notification By: 11/01/2017

### CHECK BOX [ ] AND RETURN ENTIRE BILL FOR RECEIPT

2017 TOWN & COUNTY TAXES RECEIVER'S STUB Mansfield Town of: Pay By: 01/31/2017 School: Catt-LV Central Property Address: Jersey Hollow Rd

0.00 3.932.87 3.932.87 02/28/2017 39.33 3,932.87 3,972.20 03/31/2017 3.932.87

TOTAL TAXES DUE 78.66 4,011.53 \$3,932.87

Zielin Ronald M Hoelscher Lauren 25 Pinvon St Orchard Park, NY 14127



\* For Fiscal Year 01/01/2017 to 12/31/2017

\* Warrant Date 01/01/2017

Bill No. Sequence No.

000021

Page No.

871 1 of 1

# MAKE CHECKS PAYABLE TO:

Betty Jane Horning, Collector Town of Mansfield 7691 Toad Hollow Rd Little Valley, NY 14755 716-938-9360 716-257-9288

#### TO PAY IN PERSON

Monday 9:30AM-3:30PM Thursday 5PM-8PM Saturday 9AM-1PM At Mansfield Town Hall 7691 Toad Hollow Rd

Aldrich Daniel Jr 7684 Hinman Hollow Rd Little Valley, NY 14755

# SWIS S/B/L ADDRESS & LEGAL DESCRIPTION & CK DIGIT

37.003-1-61 046000

Address: 7684 Hinman Hollow Rd

Town of: Mansfield Ellicottville Cent School:

NYS Tax & Finance School District Code:

210 - 1 Family Res Roll Sect. 1 **Parcel Dimensions:** 107.50 X 140.00

Account No. 0247 **Bank Code** 017

**Estimated State Aid:** 

99,000

100.00

99,000

CNTY 21,300,484

TOWN 143,891

PROPERTY TAXPAYER'S BILL OF RIGHTS

The Total Assessed Value of this property is:

For more information, call your assessor at 716/307-3959

The Uniform Percentage of Value used to establish assessments in your municipality was: The assessor estimates the Full Market Value of this property as of July 1, 2015 was:

If you feel your assessment is too high, you have the right to seek a reduction in the future. For further information, please talk to your assessor or go to www.cattco.org/real\_property. Please note that the period for filing complaints on the above assessment has passed.

Value Tax Purpose Full Value Estimate Value Exemption Exemption Tax Purpose Full Value Estimate

PROPERTY TAXES <u>Taxing Purpose</u>	<u>S</u>	Total Tax Levy	% Change From <u>Prior Year</u>	Taxable Assessed Value or Units	Rates per \$1000 or per Unit	Tax Amount
County Tax - 2017		54,596,538	2.2	99,000.00	12.855235	1,272.67
Town Tax - 2017		609,801	10.4	99,000.00	5.099040	504.80
Fire	TOTAL	55,000	1.0	99,000.00	1.249200	123.67
If 65 or over, and this	is your prima	ry residence, you may be				
eligible for a Sr. Citizen exemption. You must apply by 3/1.						

Property description(s): 23 04 07

Penaity/Interest	Amount	<u> 1 otal Due</u>
0.00	1,901.14	1,901.14
19.01	1,901.14	1,920.15
38.02	1,901.14	1,939.16
	<b>0.00</b> 19.01	0.00 1,901.14 19.01 1,901.14

TOTAL TAXES DUE

\$1,901.14

Apply For Third Party Notification By: 11/01/2017

# CHECK BOX [ ] AND RETURN ENTIRE BILL FOR RECEIPT

Bill No. 000021 2017 TOWN & COUNTY TAXES 046000 RECEIVER'S STUB 37.003-1-61 Mansfield Town of: Pay By: 01/31/2017 Bank Code 017 0.00 1.901.14 1.901.14 School: Ellicottville Cent 02/28/2017 19.01 1,901.14 1,920.15 Property Address: 7684 Hinman Hollow Rd TOTAL TAXES DUE 38.02 1,901.14 1,939.16 03/31/2017 \$1,901.14

Aldrich Daniel Jr 7684 Hinman Hollow Rd Little Valley, NY 14755



\* For Fiscal Year 01/01/2017 to 12/31/2017

MAKE CHECKS PAYABLE TO:

\* Warrant Date 01/01/2017

Bill No. Sequence No.

000028 872 1 of 1

Page No.

TO PAY IN PERSON

Betty Jane Horning, Collector Town of Mansfield 7691 Toad Hollow Rd Little Valley, NY 14755 716-938-9360 716-257-9288 Monday 9:30AM-3:30PM Thursday 5PM-8PM Saturday 9AM-1PM At Mansfield Town Hall 7691 Toad Hollow Rd SWIS S/B/L ADDRESS & LEGAL DESCRIPTION & CK DIGIT

046000 46.003-1-8.11

**Address:** 7339 Mountain Gate Dr

**Town of:** Mansfield **School:** Ellicottville Cent

NYS Tax & Finance School District Code:

305,000

100.00

305,000

210 - 1 Family Res **Roll Sect.** 1

Parcel Acreage: 5.04 Account No. 0846 Bank Code 017

**Estimated State Aid:** 

CNTY 21,300,484

TOWN 143,891

PROPERTY TAXPAYER'S BILL OF RIGHTS

Anain Karen 15 Woodhaven Rd

Anain Joseph M Jr

Amherst, NY 14226

The Total Assessed Value of this property is:

The **Uniform Percentage of Value** used to establish assessments in your municipality was:

The assessor estimates the **Full Market Value** of this property **as of July 1, 2015 was:** 

If you feel your assessment is too high, you have the right to seek a reduction in the future. For further information, please talk to your assessor or go to www.cattco.org/real\_property. Please note that the period for filing complaints

on the above assessment has passed.

For more information, call your assessor at 716/307-3959

**Exemption** Value Tax Purpose Full Value Estimate **Exemption** Value Tax Purpose Full Value Estimate

PROPERTY TAXES			% Change From	Taxable Assessed Value or Units	Rates per \$1000	
Taxing Purpose		Total Tax Levy	Prior Year		or per Unit	Tax Amount
County Tax - 2017		54,596,538	2.2	305,000.00	12.855235	3,920.85
Town Tax - 2017		609,801	10.4	305,000.00	5.099040	1,555.21
Evil Fire Protection	TOTAL	24,291	0.0	305,000.00	.525293	160.21
If 65 or over, and this is	s your prima	ry residence, you may be				
eligible for a Sr. Citizer	n exemption.	You must apply by 3/1.				

Property description(s): 11/12 04 07

PENALTY SCHEDULE	Penalty/Interest	<b>Amount</b>	Total Due	
Due By: 01/31/2017	0.00	5,636.27	5,636.27	
02/28/2017	56.36	5,636.27	5,692.63	
03/31/2017	112.73	5,636.27	5,749.00	

Lot 8 Mountain Gate Est

TOTAL TAXES DUE

\$5,636.27

Apply For Third Party Notification By: 11/01/2017

Taxes paid by \_\_\_\_\_CA CH

#### CHECK BOX [ ] AND RETURN ENTIRE BILL FOR RECEIPT

Bill No. 000028 2017 TOWN & COUNTY TAXES 046000 46.003-1-8.11 RECEIVER'S STUB Mansfield Town of: Pay By: 01/31/2017 Bank Code 017 0.00 5,636,27 5,636.27 School: Ellicottville Cent 02/28/2017 56.36 5,636.27 5,692.63 Property Address: TOTAL TAXES DUE 7339 Mountain Gate Dr 03/31/2017 112.73 5,749.00 5.636.27 \$5,636.27

Anain Joseph M Jr Anain Karen 15 Woodhaven Rd Amherst, NY 14226



\* For Fiscal Year 01/01/2017 to 12/31/2017

\* Warrant Date 01/01/2017

Bill No. Sequence No.

000036

Page No.

873

1 of 1

# MAKE CHECKS PAYABLE TO:

Betty Jane Horning, Collector Town of Mansfield 7691 Toad Hollow Rd Little Valley, NY 14755 716-938-9360 716-257-9288

#### TO PAY IN PERSON

Monday 9:30AM-3:30PM Thursday 5PM-8PM Saturday 9AM-1PM At Mansfield Town Hall 7691 Toad Hollow Rd

Arieno Garv L Arieno Maria 176 Clearvale Dr Cheektowaga, NY 14225

# SWIS S/B/L ADDRESS & LEGAL DESCRIPTION & CK DIGIT

46.003-1-34 046000

Address: 6766 Hencoop Hollow Rd

Town of: Mansfield Ellicottville Cent School:

NYS Tax & Finance School District Code:

184,300

100.00

184,300

210 - 1 Family Res Roll Sect. 1

Parcel Acreage: 1.10 Account No. 0107 **Bank Code** 017

**Estimated State Aid:** 

CNTY 21,300,484

TOWN 143,891

PROPERTY TAXPAYER'S BILL OF RIGHTS

The Total Assessed Value of this property is:

The Uniform Percentage of Value used to establish assessments in your municipality was: The assessor estimates the Full Market Value of this property as of July 1, 2015 was:

If you feel your assessment is too high, you have the right to seek a reduction in the future. For further information, please talk to your assessor or go to www.cattco.org/real\_property. Please note that the period for filing complaints on the above assessment has passed.

For more information, call your assessor at 716/307-3959

Value Tax Purpose Full Value Estimate Value Exemption Exemption Tax Purpose Full Value Estimate

PROPERTY TAXES Taxing Purpose	Total Tax Levy	% Change From Prior Year	Taxable Assessed Value or Units	Rates per \$1000 or per Unit	Tax Amount		
Turing Turpose	Total Tax Devy	<u> </u>		or per eme	Tun minount		
County Tax - 2017	54,596,538	2.2	184,300.00	12.855235	2,369.22		
Town Tax - 2017	609,801	10.4	184,300.00	5.099040	939.75		
Evil Fire Protection TOTAL	24,291	0.0	184,300.00	.525293	96.81		
If 65 or over, and this is your pr	rimary residence, you may be						
eligible for a Sr. Citizen exemption. You must apply by 3/1.							

Property description(s): 11 04 07

Penalty/Interest	Amount	<u> 1 otal Due</u>
0.00	3,405.78	3,405.78
34.06	3,405.78	3,439.84
68.12	3,405.78	3,473.90
	34.06	0.00     3,405.78       34.06     3,405.78

TOTAL TAXES DUE

\$3,405.78

Apply For Third Party Notification By: 11/01/2017

### CHECK BOX [ ] AND RETURN ENTIRE BILL FOR RECEIPT

Bill No. 000036 2017 TOWN & COUNTY TAXES 046000 RECEIVER'S STUB 46.003-1-34 Mansfield Town of: Pay By: 01/31/2017 Bank Code 017 0.00 3,405.78 3,405.78 School: Ellicottville Cent 02/28/2017 34.06 3,405.78 3,439.84 Property Address: TOTAL TAXES DUE 6766 Hencoop Hollow Rd 03/31/2017 68.12 3,405.78 3,473.90 \$3,405.78

Arieno Gary L Arieno Maria 176 Clearvale Dr Cheektowaga, NY 14225



\* For Fiscal Year 01/01/2017 to 12/31/2017

\* Warrant Date 01/01/2017

Bill No. Sequence No.

000048 874

nence No. 874
Page No. 1 of 1

MAKE CHECKS PAYABLE TO:

Betty Jane Horning, Collector

716-938-9360 716-257-9288

Town of Mansfield

7691 Toad Hollow Rd

Little Valley, NY 14755

**BL** 

TO PAY IN PERSON

Monday 9:30AM-3:30PM Thursday 5PM-8PM Saturday 9AM-1PM At Mansfield Town Hall 7691 Toad Hollow Rd

Baldwin John J Baldwin Amy J 841 E Filmore Ave East Aurora, NY 14052 SWIS S/B/L ADDRESS & LEGAL DESCRIPTION & CK DIGIT

046000 46.003-1-8.4

Address: 6787 Hencoop Hollow Rd

Town of: Mansfield School: Ellicottville Cent

NYS Tax & Finance School District Code:

150,000

210 - 1 Family Res Roll Sect. 1

Parcel Acreage: 5.05 Account No. 0803 Bank Code 017

**Estimated State Aid:** 

CNTY 21,300,484

TOWN 143,891

PROPERTY TAXPAYER'S BILL OF RIGHTS

The Total Assessed Value of this property is:

For more information, call your assessor at 716/307-3959

The **Uniform Percentage of Value** used to establish assessments in your municipality was: 100.00

The assessor estimates the **Full Market Value** of this property **as of July 1, 2015 was:** 150,000

If you feel your assessment is too high, you have the right to seek a reduction in the future. For further information, please talk to your assessor or go to www.cattco.org/real\_property. Please note that the period for filing complaints on the above assessment has passed.

<u>Exemption</u> <u>Value</u> <u>Tax Purpose</u> <u>Full Value Estimate</u> <u>Exemption</u> <u>Value</u> <u>Tax Purpose</u> <u>Full Value Estimate</u>

PROPERTY TAXES Taxing Purpose	Total Tax Levy	% Change From Prior Year	Taxable Assessed Value or Units	Rates per \$1000 or per Unit	Tax Amount	
Taxing Turpose	Total Tax Levy	THOI TCUI		or per eme	<u> 1 ax 7 mount</u>	
County Tax - 2017	54,596,538	2.2	150,000.00	12.855235	1,928.29	
Town Tax - 2017	609,801	10.4	150,000.00	5.099040	764.86	
Evil Fire Protection TOT	TAL 24,291	0.0	150,000.00	.525293	78.79	
If 65 or over, and this is your primary residence, you may be						
eligible for a Sr. Citizen exe	emption. You must apply by 3/1.					

Property description(s): 12 04 07

Penalty/Interest	<u>Amount</u>	Total Due
0.00	2,771.94	2,771.94
27.72	2,771.94	2,799.66
55.44	2,771.94	2,827.38
	<b>0.00</b> 27.72	0.00     2,771.94       27.72     2,771.94

TOTAL TAXES DUE

\$2,771.94

Apply For Third Party Notification By: 11/01/2017

Taxes paid by \_\_\_\_\_CA CH

# CHECK BOX [ ] AND RETURN ENTIRE BILL FOR RECEIPT

Bill No. 000048 2017 TOWN & COUNTY TAXES 046000 46.003-1-8.4 RECEIVER'S STUB Mansfield Town of: Pay By: 01/31/2017 Bank Code 017 0.00 2,771.94 2,771.94 School: Ellicottville Cent 02/28/2017 27.72 2,771.94 2,799.66 Property Address: TOTAL TAXES DUE 6787 Hencoop Hollow Rd 03/31/2017 55.44 2.771.94 2,827.38 \$2,771.94

Baldwin John J Baldwin Amy J 841 E Filmore Ave East Aurora, NY 14052



\* For Fiscal Year 01/01/2017 to 12/31/2017

\* Warrant Date 01/01/2017

Bill No. Sequence No.

000061 875

Page No.

1 of 1

# MAKE CHECKS PAYABLE TO:

Betty Jane Horning, Collector Town of Mansfield 7691 Toad Hollow Rd Little Valley, NY 14755 716-938-9360 716-257-9288

#### TO PAY IN PERSON

Monday 9:30AM-3:30PM Thursday 5PM-8PM Saturday 9AM-1PM At Mansfield Town Hall 7691 Toad Hollow Rd

SWIS S/B/L ADDRESS & LEGAL DESCRIPTION & CK DIGIT

46.001-1-7 046000 Address: 7330 Kent Rd Town of: Mansfield Ellicottville Cent School:

NYS Tax & Finance School District Code:

185,000

100.00

240 - Rural res Roll Sect. 1

Parcel Acreage: 132.79 Account No. 0039 **Bank Code** 017

**Estimated State Aid:** 

CNTY 21,300,484

TOWN 143,891

# PROPERTY TAXPAYER'S BILL OF RIGHTS

Barren Ann 7330 Kent Rd

Barren Raymond G Jr

Little Valley, NY 14755

The Total Assessed Value of this property is:

The Uniform Percentage of Value used to establish assessments in your municipality was: The assessor estimates the Full Market Value of this property as of July 1, 2015 was:

185,000 If you feel your assessment is too high, you have the right to seek a reduction in the future. For further information, please talk to your assessor or go to www.cattco.org/real\_property. Please note that the period for filing complaints

on the above assessment has passed.

For more information, call your assessor at 716/307-3959

Value Tax Purpose Full Value Estimate Value Exemption Exemption Tax Purpose Full Value Estimate Vet Com Ct 19,425 COUNTY/TOWN 19,425

PROPERTY TAXES	<u>S</u>		% Change From	Taxable Assessed Value or Units	Rates per \$1000	
Taxing Purpose		Total Tax Levy	Prior Year	Tulium 12 125505500 Vulue 02 Claus	or per Unit	Tax Amount
County Tax - 2017		54,596,538	2.2	165,575.00	12.855235	2,128.51
Town Tax - 2017		609,801	10.4	165,575.00	5.099040	844.27
Fire	TOTAL	55,000	1.0	185,000.00	1.249200	231.10
If 65 or over, and this is your primary residence, you may be						
eligible for a Sr. Citizen exemption. You must apply by 3/1.						

Property description(s): 14 04 07

PENALTY SCHEDULE	Penaity/Interest	<u>Amount</u>	Total Due
Due By: 01/31/2017	0.00	3,203.88	3,203.88
02/28/2017	32.04	3,203.88	3,235.92
03/31/2017	64.08	3,203.88	3,267.96

TOTAL TAXES DUE

\$3,203.88

Apply For Third Party Notification By: 11/01/2017

# CHECK BOX [ ] AND RETURN ENTIRE BILL FOR RECEIPT

Bill No. 000061 2017 TOWN & COUNTY TAXES 046000 RECEIVER'S STUB 46.001-1-7 Mansfield Town of: Pay By: 01/31/2017 Bank Code 017 0.00 3.203.88 3,203.88 School: Ellicottville Cent 02/28/2017 32.04 3,203.88 3,235.92 Property Address: 7330 Kent Rd TOTAL TAXES DUE 03/31/2017 64.08 3,203.88 3,267.96 \$3,203.88

Barren Raymond G Jr Barren Ann 7330 Kent Rd Little Valley, NY 14755



\* For Fiscal Year 01/01/2017 to 12/31/2017

\* Warrant Date 01/01/2017

Bill No. Sequence No.

000062 876

Page No.

CNTY 21,300,484

TOWN 143,891

1 of 1

SWIS S/B/L ADDRESS & LEGAL DESCRIPTION & CK DIGIT

MAKE CHECKS PAYABLE TO:

Betty Jane Horning, Collector Town of Mansfield 7691 Toad Hollow Rd Little Valley, NY 14755 716-938-9360 716-257-9288

TO PAY IN PERSON

Monday 9:30AM-3:30PM Thursday 5PM-8PM Saturday 9AM-1PM At Mansfield Town Hall 7691 Toad Hollow Rd

Catt-LV Central School: NYS Tax & Finance School District Code:

Cross Rd (Off)

45.002-1-44

Mansfield

046000

Address:

Town of:

314 - Rural vac<10 Roll Sect. 1 8.72

Parcel Acreage: Account No. 0783 017

**Estimated State Aid:** 

**Bank Code** 

10,700

100.00

10,700

7947 Cross Rd Little Valley, NY 14755

Barrett Wade

Barrett Tina

PROPERTY TAXPAYER'S BILL OF RIGHTS

The Total Assessed Value of this property is:

For more information, call your assessor at 716/307-3959

The Uniform Percentage of Value used to establish assessments in your municipality was: The assessor estimates the Full Market Value of this property as of July 1, 2015 was:

If you feel your assessment is too high, you have the right to seek a reduction in the future. For further information, please talk to your assessor or go to www.cattco.org/real\_property. Please note that the period for filing complaints on the above assessment has passed.

Value Tax Purpose Full Value Estimate Value Exemption Exemption Tax Purpose Full Value Estimate

PROPERTY TAXES	<u>S</u>		% Change From	Taxable Assessed Value or Units	Rates per \$1000	
Taxing Purpose		Total Tax Levy	Prior Year		or per Unit	Tax Amount
County Tax - 2017		54,596,538	2.2	10,700.00	12.855235	137.55
Town Tax - 2017		609,801	10.4	10,700.00	5.099040	54.56
Fire	TOTAL	55,000	1.0	10,700.00	1.249200	13.37
If 65 or over, and this	is your prima	ry residence, you may be				
eligible for a Sr. Citizen exemption. You must apply by 3/1.						

Property description(s): 39 04 07

PENALTY SCHEDULE	Penaity/Interest	<u>Amount</u>	Total Due
Due By: 01/31/2017	0.00	205.48	205.48
02/28/2017	2.05	205.48	207.53
03/31/2017	4.11	205.48	209.59

TOTAL TAXES DUE

\$205.48

Apply For Third Party Notification By: 11/01/2017

### CHECK BOX [ ] AND RETURN ENTIRE BILL FOR RECEIPT

Bill No. 000062 2017 TOWN & COUNTY TAXES 046000 RECEIVER'S STUB 45.002-1-44 Mansfield Town of: Pay By: 01/31/2017 Bank Code 017 0.00 205.48 205.48 School: Catt-LV Central 02/28/2017 2.05 205.48 207.53 Property Address: Cross Rd (Off) TOTAL TAXES DUE 03/31/2017 205.48 209.59 4.11 \$205.48

Barrett Wade Barrett Tina 7947 Cross Rd Little Valley, NY 14755



\* For Fiscal Year 01/01/2017 to 12/31/2017

\* Warrant Date 01/01/2017

Bill No. Sequence No.

000063 877

877 1 of 1

Page No.

#### **MAKE CHECKS PAYABLE TO:**

Betty Jane Horning, Collector Town of Mansfield 7691 Toad Hollow Rd Little Valley, NY 14755 716-938-9360 716-257-9288

#### TO PAY IN PERSON

Monday 9:30AM-3:30PM Thursday 5PM-8PM Saturday 9AM-1PM At Mansfield Town Hall 7691 Toad Hollow Rd

Barrett Wade Barrett Tina 7947 Cross Rd

Little Valley, NY 14755

# SWIS S/B/L ADDRESS & LEGAL DESCRIPTION & CK DIGIT

**046000 45.002-1-45.1 Address:** 7947 Cross Rd Rd **Town of:** Mansfield

School: Mansfield Catt-LV Central

**NYS Tax & Finance School District Code:** 

108,700

100.00

108,700

240 - Rural res Roll Sect. 1

Parcel Acreage: 14.65 Account No. 0784 Bank Code 017

**Estimated State Aid:** 

CNTY 21,300,484

TOWN 143,891

PROPERTY TAXPAYER'S BILL OF RIGHTS
The Total Assessed Value of this property is:

For more information, call your assessor at 716/307-3959

The Uniform Percentage of Value used to establish assessments in your municipality was:

The assessor estimates the **Full Market Value** of this property **as of July 1, 2015 was:** 

If you feel your assessment is too high, you have the right to seek a reduction in the future. For further information, please talk to your assessor or go to www.cattco.org/real\_property. Please note that the period for filing complaints on the above assessment has passed.

Exemption Value Tax Purpose Full Value Estimate Exemption Value Tax Purpose Full Value Estimate

PROPERTY TAX Taxing Purpose	<u>KES</u>	Total Tax Levy	% Change From <u>Prior Year</u>	<b>Taxable Assessed Value or Units</b>	Rates per \$1000 or per Unit	Tax Amount
County Tax - 2017	,	54,596,538	2.2	108,700.00	12.855235	1,397.36
Town Tax - 2017		609,801	10.4	108,700.00	5.099040	554.27
Fire	TOTAL	55,000	1.0	108,700.00	1.249200	135.79
If 65 or over, and this is your primary residence, you may be						
eligible for a Sr. C	itizen exemption	You must apply by 3/1.				

Property description(s): 39 04 07

PENALT	Y SCHEDULE	Penaity/Interest	<u>Amount</u>	Total Due
Due By:	01/31/2017	0.00	2,087.42	2,087.42
	02/28/2017	20.87	2,087.42	2,108.29
	03/31/2017	41.75	2,087.42	2,129.17

TOTAL TAXES DUE

\$2,087.42

Apply For Third Party Notification By: 11/01/2017

Taxes paid by \_\_\_\_\_CA CI

# CHECK BOX [ ] AND RETURN ENTIRE BILL FOR RECEIPT

Bill No. 000063 2017 TOWN & COUNTY TAXES 046000 45.002-1-45.1 RECEIVER'S STUB Mansfield Town of: Pay By: 01/31/2017 Bank Code 017 0.00 2.087.42 2,087,42 School: Catt-LV Central 02/28/2017 20.87 2,087.42 2,108.29 Property Address: 7947 Cross Rd Rd TOTAL TAXES DUE 2,087.42 2,129.17 03/31/2017 41.75 \$2,087.42

Barrett Wade Barrett Tina 7947 Cross Rd Little Valley, NY 14755



\* For Fiscal Year 01/01/2017 to 12/31/2017

\* Warrant Date 01/01/2017

Bill No. Sequence No.

000117

Page No.

878 1 of 1

#### MAKE CHECKS PAYABLE TO:

Betty Jane Horning, Collector Town of Mansfield 7691 Toad Hollow Rd Little Valley, NY 14755 716-938-9360 716-257-9288

#### TO PAY IN PERSON

Monday 9:30AM-3:30PM Thursday 5PM-8PM Saturday 9AM-1PM At Mansfield Town Hall 7691 Toad Hollow Rd

Bridenbaker Ronald E II 7189 Jersey Hollow Rd Little Valley, NY 14755

# SWIS S/B/L ADDRESS & LEGAL DESCRIPTION & CK DIGIT

45.001-2-21.2 046000

Address: 7189 Jersey Hollow Rd

Town of: Mansfield Catt-LV Central School:

NYS Tax & Finance School District Code:

69,000

210 - 1 Family Res Roll Sect. 1

Parcel Acreage: 3.60 Account No. 0919 **Bank Code** 017

**Estimated State Aid:** 

CNTY 21,300,484

TOWN 143,891

PROPERTY TAXPAYER'S BILL OF RIGHTS

The Total Assessed Value of this property is:

The Uniform Percentage of Value used to establish assessments in your municipality was: 100.00 The assessor estimates the Full Market Value of this property as of July 1, 2015 was: 69,000

If you feel your assessment is too high, you have the right to seek a reduction in the future. For further information, please talk to your assessor or go to www.cattco.org/real\_property. Please note that the period for filing complaints on the above assessment has passed.

Value Tax Purpose Full Value Estimate Value Exemption Exemption Tax Purpose Full Value Estimate

PROPERTY TAXES Taxing Purpose		Total Tax Levy	% Change From <u>Prior Year</u>	Taxable Assessed Value or Units	Rates per \$1000 or per Unit	Tax Amount
County Tax - 2017		54,596,538	2.2	69,000.00	12.855235	887.01
Town Tax - 2017		609,801	10.4	69,000.00	5.099040	351.83
Fire	TOTAL	55,000	1.0	69,000.00	1.249200	86.19
If 65 or over, and this is	s your primary r	esidence, you may be				
eligible for a Sr. Citizen exemption. You must apply by 3/1.						

Property description(s): 61 04 07 Life Use - Martha

For more information, call your assessor at 716/307-3959

DULE <u>renanty/interest</u>	Amount	10tai Due
7 0.00	1,325.03	1,325.03
7 13.25	1,325.03	1,338.28
7 26.50	1,325.03	1,351.53
	<b>0.00</b> 7 13.25	7 <b>0.00 1,325.03</b> 7 13.25 1,325.03

TOTAL TAXES DUE

\$1,325.03

Apply For Third Party Notification By: 11/01/2017

### CHECK BOX [ ] AND RETURN ENTIRE BILL FOR RECEIPT

Bill No. 000117 2017 TOWN & COUNTY TAXES 046000 45.001-2-21.2 RECEIVER'S STUB Mansfield Town of: Pay By: 01/31/2017 Bank Code 017 0.00 1.325.03 1,325.03 School: Catt-LV Central 02/28/2017 13.25 1,325.03 1,338.28 Property Address: 7189 Jersey Hollow Rd TOTAL TAXES DUE 03/31/2017 26.50 1,325.03 1,351.53 \$1,325.03

Bridenbaker Ronald E II 7189 Jersey Hollow Rd Little Valley, NY 14755



\* For Fiscal Year 01/01/2017 to 12/31/2017

\* Warrant Date 01/01/2017

Bill No. Sequence No.

000123 879

Page No.

1 of 1

### MAKE CHECKS PAYABLE TO:

Betty Jane Horning, Collector Town of Mansfield 7691 Toad Hollow Rd Little Valley, NY 14755 716-938-9360 716-257-9288

#### TO PAY IN PERSON

Monday 9:30AM-3:30PM Thursday 5PM-8PM Saturday 9AM-1PM At Mansfield Town Hall 7691 Toad Hollow Rd

SWIS S/B/L ADDRESS & LEGAL DESCRIPTION & CK DIGIT

54.002-1-27 046000 Address: 7970 Dublin Rd Town of: Mansfield Catt-LV Central School:

NYS Tax & Finance School District Code:

210 - 1 Family Res Roll Sect. 1 **Parcel Dimensions:** 315.00 X 180.00

Account No. 0045 **Bank Code** 017

CNTY 21,300,484 **Estimated State Aid:** 

61.000

100.00

61.000

TOWN 143,891

PROPERTY TAXPAYER'S BILL OF RIGHTS

Brown Marilyn

7970 Dublin Rd Salamanca, NY 14779

The Total Assessed Value of this property is: The Uniform Percentage of Value used to establish assessments in your municipality was:

The assessor estimates the Full Market Value of this property as of July 1, 2015 was:

If you feel your assessment is too high, you have the right to seek a reduction in the future. For further information, please talk to your assessor or go to www.cattco.org/real\_property. Please note that the period for filing complaints on the above assessment has passed.

Value Tax Purpose Full Value Estimate Value Exemption Exemption Tax Purpose Full Value Estimate

PROPERTY TAXES			% Change From	Taxable Assessed Value or Units	Rates per \$1000	
Taxing Purpose		<b>Total Tax Levy</b>	Prior Year		or per Unit	Tax Amount
County Tax - 2017		54,596,538	2.2	61,000.00	12.855235	784.17
Town Tax - 2017		609,801	10.4	61,000.00	5.099040	311.04
L.v. Fire Protection	TOTAL	21,500	0.0	61,000.00	.696210	42.47
If 65 or over, and this is your primary residence, you may be						
eligible for a Sr. Citizen exemption. You must apply by 3/1.						
For more information, call your assessor at 716/307-3959						

Property description(s): 33 04 07

PENALTY SCHEDULE	renaity/interest	Amount	1 otai Due
Due By: 01/31/2017	0.00	1,137.68	1,137.68
02/28/2017	11.38	1,137.68	1,149.06
03/31/2017	22.75	1,137.68	1,160.43

TOTAL TAXES DUE

\$1,137.68

Apply For Third Party Notification By: 11/01/2017

# CHECK BOX [ ] AND RETURN ENTIRE BILL FOR RECEIPT

Bill No. 000123 2017 TOWN & COUNTY TAXES 046000 54.002-1-27 RECEIVER'S STUB Mansfield Town of: Pay By: 01/31/2017 Bank Code 017 0.00 1.137.68 1.137.68 School: Catt-LV Central 02/28/2017 11.38 1,137.68 1,149.06 Property Address: 7970 Dublin Rd TOTAL TAXES DUE 03/31/2017 22.75 1,137.68 1,160.43 \$1,137.68

Brown Marilyn 7970 Dublin Rd Salamanca, NY 14779



\* For Fiscal Year 01/01/2017 to 12/31/2017

\* Warrant Date 01/01/2017

Bill No. Sequence No.

000129 880

Page No.

1 of 1

# MAKE CHECKS PAYABLE TO:

Betty Jane Horning, Collector Town of Mansfield 7691 Toad Hollow Rd Little Valley, NY 14755 716-938-9360 716-257-9288

#### TO PAY IN PERSON

Monday 9:30AM-3:30PM Thursday 5PM-8PM Saturday 9AM-1PM At Mansfield Town Hall 7691 Toad Hollow Rd

# SWIS S/B/L ADDRESS & LEGAL DESCRIPTION & CK DIGIT

45.001-2-4.2 046000

Address: 7245 Jersey Hollow Rd

Town of: Mansfield Catt-LV Central School:

NYS Tax & Finance School District Code:

76,500

100.00

76,500

270 - Mfg housing Roll Sect. 1

Parcel Acreage: 3.86 Account No. 0825 **Bank Code** 017

**Estimated State Aid:** 

CNTY 21,300,484

TOWN 143,891

PROPERTY TAXPAYER'S BILL OF RIGHTS

For more information, call your assessor at 716/307-3959

Brvant Joshua P

Bryant Sarah A 42 Lake St

The Total Assessed Value of this property is:

Hamburg, NY 14075

The Uniform Percentage of Value used to establish assessments in your municipality was: The assessor estimates the Full Market Value of this property as of July 1, 2015 was:

If you feel your assessment is too high, you have the right to seek a reduction in the future. For further information, please talk to your assessor or go to www.cattco.org/real\_property. Please note that the period for filing complaints on the above assessment has passed.

Value Tax Purpose Full Value Estimate Value Exemption Exemption Tax Purpose Full Value Estimate

PROPERTY TAXE	<u>S</u>		% Change From	Taxable Assessed Value or Units	Rates per \$1000	
<b>Taxing Purpose</b>		Total Tax Levy	Prior Year	Tunus Tabbesseu Vuide 62 Cinus	or per Unit	Tax Amount
County Tax - 2017		54,596,538	2.2	76,500.00	12.855235	983.43
Town Tax - 2017		609,801	10.4	76,500.00	5.099040	390.08
Fire	TOTAL	55,000	1.0	76,500.00	1.249200	95.56
If 65 or over, and this	s is your prima	ry residence, you may be				
eligible for a Sr. Citiz	en exemption.	You must apply by 3/1.				

Property description(s): 62 04 07

Penalty/Interest	<u>Amount</u>	Total Due
0.00	1,469.07	1,469.07
14.69	1,469.07	1,483.76
29.38	1,469.07	1,498.45
	<b>0.00</b> 14.69	<b>0.00 1,469.07</b> 14.69 1,469.07

TOTAL TAXES DUE

\$1,469.07

Apply For Third Party Notification By: 11/01/2017

### CHECK BOX [ ] AND RETURN ENTIRE BILL FOR RECEIPT

Bill No. 000129 2017 TOWN & COUNTY TAXES 046000 45.001-2-4.2 RECEIVER'S STUB Mansfield Town of: Pay By: 01/31/2017 Bank Code 017 0.00 1,469.07 1,469.07 School: Catt-LV Central 02/28/2017 14.69 1,469.07 1,483.76 Property Address: TOTAL TAXES DUE 7245 Jersey Hollow Rd 03/31/2017 29.38 1,469.07 1,498.45 \$1,469.07

Bryant Joshua P Bryant Sarah A 42 Lake St Hamburg, NY 14075



\* For Fiscal Year 01/01/2017 to 12/31/2017

\* Warrant Date 01/01/2017

Bill No. Sequence No. Page No.

000162 881

1 of 1

Roll Sect. 1

CNTY 21,300,484

TOWN 143,891

# SWIS S/B/L ADDRESS & LEGAL DESCRIPTION & CK DIGIT

7424 Nys Rte 242

55.001-1-12.6

Mansfield

046000

Address:

Town of:

MAKE CHECKS PAYABLE TO: Betty Jane Horning, Collector Town of Mansfield 7691 Toad Hollow Rd Little Valley, NY 14755

716-938-9360 716-257-9288

TO PAY IN PERSON Monday 9:30AM-3:30PM Thursday 5PM-8PM Saturday 9AM-1PM At Mansfield Town Hall 7691 Toad Hollow Rd

Ellicottville Cent School: NYS Tax & Finance School District Code:

243,800

210 - 1 Family Res 320.00 X 0.00

Account No. 0807 017

**Parcel Dimensions:** 

**Bank Code** 

**Estimated State Aid:** 

PROPERTY TAXPAYER'S BILL OF RIGHTS

The Total Assessed Value of this property is:

Casev Evan

4889 Clifton Pkwy Hamburg, NY 14075

The Uniform Percentage of Value used to establish assessments in your municipality was:

100.00 The assessor estimates the Full Market Value of this property as of July 1, 2015 was: 243,800

If you feel your assessment is too high, you have the right to seek a reduction in the future. For further information, please talk to your assessor or go to www.cattco.org/real\_property. Please note that the period for filing complaints on the above assessment has passed.

Value Tax Purpose Full Value Estimate Value Exemption Exemption Tax Purpose Full Value Estimate

PROPERTY TAXES		% Change From	Taxable Assessed Value or Units	Rates per \$1000	
Taxing Purpose	Total Tax Levy	Prior Year		or per Unit	Tax Amount
County Tax - 2017	54,596,538	2.2	243,800.00	12.855235	3,134.11
Town Tax - 2017	609,801	10.4	243,800.00	5.099040	1,243.15
L.v. Fire Protection TOTA	AL 21,500	0.0	243,800.00	.696210	169.74
If 65 or over, and this is your	primary residence, you may be				
eligible for a Sr. Citizen exer	nption. You must apply by 3/1.				
For more information, call yo	our assessor at 716/307-3959				

Property description(s): 09 04 07

PENALTY SCHEDULE	Penalty/Interest	<u>Amount</u>	Total Due
Due By: 01/31/2017	0.00	4,547.00	4,547.00
02/28/2017	45.47	4,547.00	4,592.47
03/31/2017	90.94	4,547.00	4,637.94

TOTAL TAXES DUE

\$4,547.00

Apply For Third Party Notification By: 11/01/2017

### CHECK BOX [ ] AND RETURN ENTIRE BILL FOR RECEIPT

Bill No. 000162 2017 TOWN & COUNTY TAXES 046000 55.001-1-12.6 RECEIVER'S STUB Mansfield Town of: Pay By: 01/31/2017 Bank Code 017 0.00 4.547.00 4,547.00 School: Ellicottville Cent 02/28/2017 45.47 4,547.00 4,592.47 Property Address: 7424 Nys Rte 242 TOTAL TAXES DUE 03/31/2017 90.94 4,547.00 4,637.94 \$4,547.00

Casey Evan 4889 Clifton Pkwy Hamburg, NY 14075



\* For Fiscal Year 01/01/2017 to 12/31/2017

\* Warrant Date 01/01/2017

Bill No. Sequence No.

000185 882

Page No.

1 of 1

# MAKE CHECKS PAYABLE TO:

Betty Jane Horning, Collector Town of Mansfield 7691 Toad Hollow Rd Little Valley, NY 14755 716-938-9360 716-257-9288

#### TO PAY IN PERSON

Monday 9:30AM-3:30PM Thursday 5PM-8PM Saturday 9AM-1PM At Mansfield Town Hall 7691 Toad Hollow Rd

Clendening John Clendening Linda 6671 Sodum Rd Little Valley, NY 14755

# SWIS S/B/L ADDRESS & LEGAL DESCRIPTION & CK DIGIT

45.003-1-17.1 046000 Address: 6671 Sodum Rd Town of: Mansfield Catt-LV Central School:

NYS Tax & Finance School District Code:

141,600

100.00

141,600

240 - Rural res Roll Sect. 1

Parcel Acreage: 27.90 Account No. 0244 **Bank Code** 017

**Estimated State Aid:** 

CNTY 21,300,484

TOWN 143,891

PROPERTY TAXPAYER'S BILL OF RIGHTS

For more information, call your assessor at 716/307-3959

The Total Assessed Value of this property is: The Uniform Percentage of Value used to establish assessments in your municipality was:

The assessor estimates the Full Market Value of this property as of July 1, 2015 was:

If you feel your assessment is too high, you have the right to seek a reduction in the future. For further information, please talk to your assessor or go to www.cattco.org/real\_property. Please note that the period for filing complaints on the above assessment has passed.

Value Tax Purpose Full Value Estimate Value Exemption Exemption Tax Purpose Full Value Estimate

PROPERTY TAXES	<u> </u>		% Change From	Taxable Assessed Value or Units	Rates per \$1000	
Taxing Purpose		Total Tax Levy	Prior Year	Tunus Tabbesseu Vuide 62 Cinus	or per Unit	Tax Amount
County Tax - 2017		54,596,538	2.2	141,600.00	12.855235	1,820.30
Town Tax - 2017		609,801	10.4	141,600.00	5.099040	722.02
L.v. Fire Protection	TOTAL	21,500	0.0	141,600.00	.696210	98.58
If 65 or over, and this	is your prima	ry residence, you may be				
eligible for a Sr. Citize	en exemption	You must apply by 3/1.				

Property description(s): 51 04 07

PENALTY SCHEDULE	Penaity/Interest	<u>Amount</u>	Total Due
Due By: 01/31/2017	0.00	2,640.90	2,640.90
02/28/2017	26.41	2,640.90	2,667.31
03/31/2017	52.82	2,640.90	2,693.72

TOTAL TAXES DUE

\$2,640.90

Apply For Third Party Notification By: 11/01/2017

### CHECK BOX [ ] AND RETURN ENTIRE BILL FOR RECEIPT

Bill No. 000185 2017 TOWN & COUNTY TAXES 046000 45.003-1-17.1 RECEIVER'S STUB Mansfield Town of: Pay By: 01/31/2017 Bank Code 017 0.00 2,640.90 2,640.90 School: Catt-LV Central 02/28/2017 26.41 2,640.90 2,667.31 Property Address: 6671 Sodum Rd TOTAL TAXES DUE 52.82 2,640.90 2,693.72 03/31/2017 \$2,640.90

Clendening John Clendening Linda 6671 Sodum Rd Little Valley, NY 14755



\* For Fiscal Year 01/01/2017 to 12/31/2017

\* Warrant Date 01/01/2017

Bill No. Sequence No.

000224

Roll Sect. 1

Page No.

CNTY 21,300,484

TOWN 143,891

883 1 of 1

# MAKE CHECKS PAYABLE TO:

Betty Jane Horning, Collector Town of Mansfield 7691 Toad Hollow Rd Little Valley, NY 14755 716-938-9360 716-257-9288

#### TO PAY IN PERSON

Monday 9:30AM-3:30PM Thursday 5PM-8PM Saturday 9AM-1PM At Mansfield Town Hall 7691 Toad Hollow Rd

# SWIS S/B/L ADDRESS & LEGAL DESCRIPTION & CK DIGIT

46.001-1-27.4 046000 Address: 7349 Kent Rd (Off)

Town of: Mansfield Ellicottville Cent School:

**Estimated State Aid:** 

NYS Tax & Finance School District Code:

210 - 1 Family Res Parcel Acreage: 6.00 Account No. 0773

268,000

100.00

268,000

**Bank Code** 017

# PROPERTY TAXPAYER'S BILL OF RIGHTS

Decinque Gregory T

Little Valley, NY 14755

Decinque Laura L 7349 Kent Rd

The Total Assessed Value of this property is:

The Uniform Percentage of Value used to establish assessments in your municipality was: The assessor estimates the Full Market Value of this property as of July 1, 2015 was:

If you feel your assessment is too high, you have the right to seek a reduction in the future. For further information, please talk to your assessor or go to www.cattco.org/real\_property. Please note that the period for filing complaints on the above assessment has passed.

Value Tax Purpose Full Value Estimate Value Exemption Exemption Tax Purpose Full Value Estimate

PROPERTY TAXES Taxing Purpose	<u>S</u>	<u>Total Tax Levy</u>	% Change From <u>Prior Year</u>	Taxable Assessed Value or Units	Rates per \$1000 or per Unit	Tax Amount
County Tax - 2017		54,596,538	2.2	268,000.00	12.855235	3,445.20
Town Tax - 2017		609,801	10.4	268,000.00	5.099040	1,366.54
Fire	TOTAL	55,000	1.0	268,000.00	1.249200	334.79
If 65 or over, and this is your primary residence, you may be eligible for a Sr. Citizen exemption. You must apply by 3/1.						

Log Cabin Property description(s): 22 04 07

For more information, call your assessor at 716/307-3959

Penalty/Interest	<u>Amount</u>	Total Due
0.00	5,146.53	5,146.53
51.47	5,146.53	5,198.00
102.93	5,146.53	5,249.46
	<b>0.00</b> 51.47	0.00     5,146.53       51.47     5,146.53

TOTAL TAXES DUE

\$5,146.53

Apply For Third Party Notification By: 11/01/2017

### CHECK BOX [ ] AND RETURN ENTIRE BILL FOR RECEIPT

Bill No. 000224 2017 TOWN & COUNTY TAXES 046000 46.001-1-27.4 RECEIVER'S STUB Mansfield Town of: Pay By: 01/31/2017 Bank Code 017 0.00 5.146.53 5.146.53 School: Ellicottville Cent 02/28/2017 51.47 5,146.53 5,198.00 Property Address: 7349 Kent Rd (Off) TOTAL TAXES DUE 03/31/2017 102.93 5,146.53 5,249.46 \$5,146.53

Decinque Gregory T Decinque Laura L 7349 Kent Rd Little Valley, NY 14755



\* For Fiscal Year 01/01/2017 to 12/31/2017

\* Warrant Date 01/01/2017

Bill No. Sequence No.

000255 884

Page No.

1 of 1

# MAKE CHECKS PAYABLE TO:

Betty Jane Horning, Collector Town of Mansfield 7691 Toad Hollow Rd Little Valley, NY 14755 716-938-9360 716-257-9288

#### TO PAY IN PERSON

Monday 9:30AM-3:30PM Thursday 5PM-8PM Saturday 9AM-1PM At Mansfield Town Hall 7691 Toad Hollow Rd

Dunkleman Janelle Dunkleman Taylor 215 Old Quarry Rd Feura Bush, NY 12067

# SWIS S/B/L ADDRESS & LEGAL DESCRIPTION & CK DIGIT

45.001-2-21.3 046000

Address: 7192 Jersey Hollow Rd

Town of: Mansfield Catt-LV Central School:

NYS Tax & Finance School District Code:

72,300

270 - Mfg housing Roll Sect. 1

Parcel Acreage: 7.80 Account No. **Bank Code** 017

**Estimated State Aid:** 

CNTY 21,300,484

TOWN 143,891

PROPERTY TAXPAYER'S BILL OF RIGHTS

The Total Assessed Value of this property is:

For more information, call your assessor at 716/307-3959

The Uniform Percentage of Value used to establish assessments in your municipality was: 100.00 The assessor estimates the Full Market Value of this property as of July 1, 2015 was: 72,300

If you feel your assessment is too high, you have the right to seek a reduction in the future. For further information, please talk to your assessor or go to www.cattco.org/real\_property. Please note that the period for filing complaints on the above assessment has passed.

Value Tax Purpose Full Value Estimate Value Exemption Exemption Tax Purpose Full Value Estimate

PROPERTY TAXE	<u>S</u>		% Change From	Taxable Assessed Value or Units	Rates per \$1000	
Taxing Purpose		Total Tax Levy	Prior Year		or per Unit	Tax Amount
County Tax - 2017		54,596,538	2.2	72,300.00	12.855235	929.43
Town Tax - 2017		609,801	10.4	72,300.00	5.099040	368.66
Fire	TOTAL	55,000	1.0	72,300.00	1.249200	90.32
If 65 or over, and this	s is your prima	ry residence, you may be				
eligible for a Sr. Citiz	zen exemption.	You must apply by 3/1.				

Property description(s): 61 04 07 Ff 520.00

PENALTY SCHEDULE	Penalty/Interest Amount		Total Due	
Due By: 01/31/2017	0.00	1,388.41	1,388.41	
02/28/2017	13.88	1,388.41	1,402.29	
03/31/2017	27.77	1,388.41	1,416.18	

TOTAL TAXES DUE

\$1,388.41

Apply For Third Party Notification By: 11/01/2017

# CHECK BOX [ ] AND RETURN ENTIRE BILL FOR RECEIPT

Bill No. 000255 2017 TOWN & COUNTY TAXES 046000 45.001-2-21.3 RECEIVER'S STUB Mansfield Town of: Pay By: 01/31/2017 Bank Code 017 0.00 1.388.41 1.388.41 School: Catt-LV Central 02/28/2017 13.88 1,388.41 1,402.29 Property Address: TOTAL TAXES DUE 7192 Jersey Hollow Rd 03/31/2017 27.77 1,388.41 1,416.18 \$1,388.41

Dunkleman Janelle **Dunkleman Taylor** 215 Old Quarry Rd Feura Bush, NY 12067



\* For Fiscal Year 01/01/2017 to 12/31/2017

\* Warrant Date 01/01/2017

Bill No. Sequence No.

000257 885

Page No. 1 of 1

### MAKE CHECKS PAYABLE TO:

Betty Jane Horning, Collector Town of Mansfield 7691 Toad Hollow Rd Little Valley, NY 14755 716-938-9360 716-257-9288

#### TO PAY IN PERSON

Monday 9:30AM-3:30PM Thursday 5PM-8PM Saturday 9AM-1PM At Mansfield Town Hall 7691 Toad Hollow Rd

# SWIS S/B/L ADDRESS & LEGAL DESCRIPTION & CK DIGIT

36.004-1-12.1 046000

Address: 7915 Erdman Hill Rd

Town of: Mansfield Ellicottville Cent School:

NYS Tax & Finance School District Code:

210 - 1 Family Res Roll Sect. 1 **Parcel Dimensions:** 125.00 X 300.00

TOWN 143,891

Account No. 0156

CNTY 21,300,484

**Bank Code** 017

**Estimated State Aid:** 

### PROPERTY TAXPAYER'S BILL OF RIGHTS

**Dunkleman Russell** 

**Dunkleman Tracey** 7915 Erdman Hill Rd

Little Valley, NY 14755

The Total Assessed Value of this property is:

For more information, call your assessor at 716/307-3959

115,000 The Uniform Percentage of Value used to establish assessments in your municipality was: 100.00 The assessor estimates the Full Market Value of this property as of July 1, 2015 was: 115,000

If you feel your assessment is too high, you have the right to seek a reduction in the future. For further information, please talk to your assessor or go to www.cattco.org/real\_property. Please note that the period for filing complaints on the above assessment has passed.

Value Tax Purpose Full Value Estimate Value Exemption Exemption Tax Purpose Full Value Estimate

PROPERTY TA Taxing Purpose		Total Tax Levy	% Change From <u>Prior Year</u>	Taxable Assessed Value or Units	Rates per \$1000 or per Unit	Tax Amount
County Tax - 20	17	54,596,538	2.2	115,000.00	12.855235	1,478.35
Town Tax - 2017	7	609,801	10.4	115,000.00	5.099040	586.39
Fire	TOTAL	55,000	1.0	115,000.00	1.249200	143.66
If 65 or over, and this is your primary residence, you may be						
eligible for a Sr. Citizen exemption. You must apply by 3/1						

Property description(s): 24/32 04 07

Penalty/Interest	<u>Amount</u>	Total Due
0.00	2,208.40	2,208.40
22.08	2,208.40	2,230.48
44.17	2,208.40	2,252.57
	<b>0.00</b> 22.08	0.00         2,208.40           22.08         2,208.40

TOTAL TAXES DUE

\$2,208.40

Apply For Third Party Notification By: 11/01/2017

### CHECK BOX [ ] AND RETURN ENTIRE BILL FOR RECEIPT

Bill No. 000257 2017 TOWN & COUNTY TAXES 046000 36.004-1-12.1 RECEIVER'S STUB Mansfield Town of: Pay By: 01/31/2017 Bank Code 017 0.00 2,208,40 2,208,40 School: Ellicottville Cent 02/28/2017 22.08 2,208.40 2,230.48 Property Address: 7915 Erdman Hill Rd TOTAL TAXES DUE 44.17 2,208.40 2,252.57 03/31/2017 \$2,208.40

Dunkleman Russell **Dunkleman Tracey** 7915 Erdman Hill Rd Little Valley, NY 14755



\* For Fiscal Year 01/01/2017 to 12/31/2017

Frech Steven K

36 Fosh Court

PROPERTY TAXPAYER'S BILL OF RIGHTS

L2S 4A9

Bedard Frech Kimberly J

St. Catherines, ONT, Canada

\* Warrant Date 01/01/2017

Bill No. Sequence No.

000300 886

Roll Sect. 1

Page No.

1 of 1

MAKE CHECKS PAYABLE TO:

Betty Jane Horning, Collector

716-938-9360 716-257-9288

Town of Mansfield

7691 Toad Hollow Rd

Little Valley, NY 14755

TO PAY IN PERSON Monday 9:30AM-3:30PM Thursday 5PM-8PM Saturday 9AM-1PM At Mansfield Town Hall 7691 Toad Hollow Rd

SWIS S/B/L ADDRESS & LEGAL DESCRIPTION & CK DIGIT

36.004-1-5.5 046000 Address: 7995 Reed Hill Rd Town of: Mansfield

Catt-LV Central School:

NYS Tax & Finance School District Code:

210 - 1 Family Res Parcel Acreage: 2.84

Account No. 1028 **Bank Code** 017

CNTY 21,300,484 **Estimated State Aid:** 

TOWN 143,891

The Total Assessed Value of this property is: 175,000 The Uniform Percentage of Value used to establish assessments in your municipality was: 100.00 The assessor estimates the Full Market Value of this property as of July 1, 2015 was: 175,000

If you feel your assessment is too high, you have the right to seek a reduction in the future. For further information, please talk to your assessor or go to www.cattco.org/real\_property. Please note that the period for filing complaints on the above assessment has passed.

Value Tax Purpose Full Value Estimate Value Exemption Exemption Tax Purpose Full Value Estimate

PROPERTY TAXE	<u>S</u>		% Change From	Taxable Assessed Value or Units	Rates per \$1000	
Taxing Purpose		Total Tax Levy	Prior Year		or per Unit	Tax Amount
County Tax - 2017		54,596,538	2.2	175,000.00	12.855235	2,249.67
Town Tax - 2017		609,801	10.4	175,000.00	5.099040	892.33
Fire	TOTAL	55,000	1.0	175,000.00	1.249200	218.61
If 65 or over, and this is your primary residence, you may be						
eligible for a Sr. Citizen exemption. You must apply by 3/1.						
For more information, call your assessor at 716/307-3959						

Property description(s): 40 04 07

PENALTY SCHEDULE	Penalty/Interest	Amount	Total Due	
Due By: 01/31/2017	0.00	3,360.61	3,360.61	
02/28/2017	33.61	3,360.61	3,394.22	
03/31/2017	67.21	3,360.61	3,427.82	

TOTAL TAXES DUE

\$3,360.61

Apply For Third Party Notification By: 11/01/2017

CHECK BOX [ ] AND RETURN ENTIRE BILL FOR RECEIPT

Bill No. 000300 2017 TOWN & COUNTY TAXES 046000 36.004-1-5.5 RECEIVER'S STUB Mansfield Town of: Pay By: 01/31/2017 Bank Code 017 0.00 3.360.61 3.360.61 School: Catt-LV Central 02/28/2017 33.61 3,360.61 3,394.22 Property Address: 7995 Reed Hill Rd TOTAL TAXES DUE 67.21 3,360.61 3,427.82 03/31/2017 \$3,360.61

Frech Steven K Bedard Frech Kimberly J 36 Fosh Court St. Catherines, ONT, Canada L2S 4A9



\* For Fiscal Year 01/01/2017 to 12/31/2017

\* Warrant Date 01/01/2017

Bill No. Sequence No.

000305 887

Page No.

887 1 of 1

# MAKE CHECKS PAYABLE TO:

Betty Jane Horning, Collector Town of Mansfield 7691 Toad Hollow Rd Little Valley, NY 14755 716-938-9360 716-257-9288

#### TO PAY IN PERSON

Monday 9:30AM-3:30PM Thursday 5PM-8PM Saturday 9AM-1PM At Mansfield Town Hall 7691 Toad Hollow Rd SWIS S/B/L ADDRESS & LEGAL DESCRIPTION & CK DIGIT

046000 46.001-1-8.2Address: 7273 Kent RdTown of: MansfieldSchool: Ellicottville Cent

NYS Tax & Finance School District Code:

105,000

100.00

240 - Rural res Roll Sect. 1

Parcel Acreage: 26.65 Account No. 1055 Bank Code 017

**Estimated State Aid:** 

CNTY 21,300,484

TOWN 143,891

PROPERTY TAXPAYER'S BILL OF RIGHTS

Fuller Justin A

Weisedel Brandy L 7273 Kent Rd

Little Valley, NY 14755

The Total Assessed Value of this property is:

The **Uniform Percentage of Value** used to establish assessments in your municipality was: The assessor estimates the **Full Market Value** of this property **as of July 1, 2015 was:** 

The assessor estimates the **Full Market Value** of this property **as of July 1, 2015 was:** 105,000

If you feel your assessment is too high, you have the right to seek a reduction in the future. For further information, please talk to your assessor or go to www.cattco.org/real\_property. Please note that the period for filing complaints

on the above assessment has passed.

For more information, call your assessor at 716/307-3959

**Exemption** Value Tax Purpose Full Value Estimate **Exemption** Value Tax Purpose Full Value Estimate

PROPERTY TAXE Taxing Purpose	<u>S</u>	Total Tax Levy	% Change From Prior Year	Taxable Assessed Value or Units	Rates per \$1000 or per Unit	Tax Amount
		<del></del>	<del></del>			<del></del>
County Tax - 2017		54,596,538	2.2	105,000.00	12.855235	1,349.80
Town Tax - 2017		609,801	10.4	105,000.00	5.099040	535.40
Fire	TOTAL	55,000	1.0	105,000.00	1.249200	131.17
If 65 or over, and this is your primary residence, you may be						
eligible for a Sr. Citizen exemption. You must apply by 3/1.						

Property description(s): 13 04 07

Penaity/Interest	Amount	<u> 1 otai Due</u>
0.00	2,016.37	2,016.37
20.16	2,016.37	2,036.53
40.33	2,016.37	2,056.70
	<b>0.00</b> 20.16	0.00         2,016.37           20.16         2,016.37

TOTAL TAXES DUE

\$2,016.37

Apply For Third Party Notification By: 11/01/2017

Taxes paid by \_\_\_\_\_CA CH

### CHECK BOX [ ] AND RETURN ENTIRE BILL FOR RECEIPT

Bill No. 000305 2017 TOWN & COUNTY TAXES 046000 46.001-1-8.2 RECEIVER'S STUB Mansfield Town of: Pay By: 01/31/2017 Bank Code 017 0.00 2.016.37 2.016.37 School: Ellicottville Cent 02/28/2017 20.16 2,016.37 2,036.53 7273 Kent Rd Property Address: TOTAL TAXES DUE 03/31/2017 40.33 2,016.37 2,056.70 \$2,016.37

Fuller Justin A Weisedel Brandy L 7273 Kent Rd Little Valley, NY 14755



\* For Fiscal Year 01/01/2017 to 12/31/2017

\* Warrant Date 01/01/2017

Bill No. Sequence No. Page No.

000329 888

1 of 1

#### MAKE CHECKS PAYABLE TO:

Betty Jane Horning, Collector Town of Mansfield 7691 Toad Hollow Rd Little Valley, NY 14755 716-938-9360 716-257-9288

#### TO PAY IN PERSON

Monday 9:30AM-3:30PM Thursday 5PM-8PM Saturday 9AM-1PM At Mansfield Town Hall 7691 Toad Hollow Rd

# SWIS S/B/L ADDRESS & LEGAL DESCRIPTION & CK DIGIT

45.003-1-17.2 046000 Address: 6623 Sodum Rd Town of: Mansfield Catt-LV Central School:

NYS Tax & Finance School District Code:

84.800

100.00

84.800

210 - 1 Family Res Roll Sect. 1 Parcel Acreage: 4.84

Account No. 0953 **Bank Code** 017

**Estimated State Aid:** 

CNTY 21,300,484

TOWN 143,891

PROPERTY TAXPAYER'S BILL OF RIGHTS

Goldfus Brian

6623 Sodum Rd Little Valley, NY 14755

The Total Assessed Value of this property is:

The Uniform Percentage of Value used to establish assessments in your municipality was: The assessor estimates the Full Market Value of this property as of July 1, 2015 was:

If you feel your assessment is too high, you have the right to seek a reduction in the future. For further information, please talk to your assessor or go to www.cattco.org/real\_property. Please note that the period for filing complaints on the above assessment has passed.

Value Tax Purpose Full Value Estimate Value Exemption Exemption Tax Purpose Full Value Estimate

PROPERTY TAXES	T-4-1 T I	% Change From	Taxable Assessed Value or Units	Rates per \$1000	T A	
Taxing Purpose	Total Tax Levy	<u>Prior Year</u>		<u>or per Unit</u>	Tax Amount	
County Tax - 2017	54,596,538	2.2	84,800.00	12.855235	1,090.12	
Town Tax - 2017	609,801	10.4	84,800.00	5.099040	432.40	
L.v. Fire Protection TOTAL	21,500	0.0	84,800.00	.696210	59.04	
If 65 or over, and this is your primary residence, you may be						
eligible for a Sr. Citizen exemption. You must apply by 3/1.						
For more information, call your assessor at 716/307-3959						

Property description(s): 51 04 07

PENALTY SCHEDULE	renaity/interest	Amount	<u> 10tai Due</u>	
Due By: 01/31/2017	0.00	1,581.56	1,581.56	
02/28/2017	15.82	1,581.56	1,597.38	
03/31/2017	31.63	1,581.56	1,613.19	

TOTAL TAXES DUE

\$1,581.56

Apply For Third Party Notification By: 11/01/2017

# CHECK BOX [ ] AND RETURN ENTIRE BILL FOR RECEIPT

Bill No. 000329 2017 TOWN & COUNTY TAXES 046000 45.003-1-17.2 RECEIVER'S STUB Mansfield Town of: Pay By: 01/31/2017 Bank Code 017 0.00 1.581.56 1.581.56 School: Catt-LV Central 02/28/2017 15.82 1,581.56 1,597.38 Property Address: 6623 Sodum Rd TOTAL TAXES DUE 03/31/2017 1,581.56 1,613.19 31.63 \$1,581.56

Goldfus Brian 6623 Sodum Rd Little Valley, NY 14755



\* For Fiscal Year 01/01/2017 to 12/31/2017

\* Warrant Date 01/01/2017

Bill No. Sequence No. Page No.

000339 889

1 of 1

# MAKE CHECKS PAYABLE TO:

Betty Jane Horning, Collector Town of Mansfield 7691 Toad Hollow Rd Little Valley, NY 14755 716-938-9360 716-257-9288

#### TO PAY IN PERSON

Monday 9:30AM-3:30PM Thursday 5PM-8PM Saturday 9AM-1PM At Mansfield Town Hall 7691 Toad Hollow Rd

Graham Linda Graham Paula 2899 Rockefeller Rd Willoughby Hills, OH 44092

# SWIS S/B/L ADDRESS & LEGAL DESCRIPTION & CK DIGIT

54.002-1-24.9 046000 Address: 6214 Dublin Rd Town of: Mansfield Catt-LV Central School:

NYS Tax & Finance School District Code:

210 - 1 Family Res Roll Sect. 1 Parcel Acreage: 3.11

Account No. 1077 **Bank Code** 017

CNTY 21,300,484 **Estimated State Aid:** 

TOWN 143,891

PROPERTY TAXPAYER'S BILL OF RIGHTS The Total Assessed Value of this property is:

238,100 The Uniform Percentage of Value used to establish assessments in your municipality was: 100.00 The assessor estimates the Full Market Value of this property as of July 1, 2015 was: 238,100

If you feel your assessment is too high, you have the right to seek a reduction in the future. For further information, please talk to your assessor or go to www.cattco.org/real\_property. Please note that the period for filing complaints on the above assessment has passed.

For more information, call your assessor at 716/307-3959

Value Tax Purpose Full Value Estimate Value Exemption Exemption Tax Purpose Full Value Estimate

PROPERTY TAXES	<u> </u>		% Change From	Taxable Assessed Value or Units	Rates per \$1000	
Taxing Purpose		Total Tax Levy	Prior Year	Tunus Tabbesseu Vuide 62 Cinus	or per Unit	Tax Amount
County Tax - 2017		54,596,538	2.2	238,100.00	12.855235	3,060.83
Town Tax - 2017		609,801	10.4	238,100.00	5.099040	1,214.08
L.v. Fire Protection	TOTAL	21,500	0.0	238,100.00	.696210	165.77
If 65 or over, and this is your primary residence, you may be						
eligible for a Sr. Citizen exemption. You must apply by 3/1.						

Property description(s): 25 04 07

PENALI	Y SCHEDULE	Penalty/Interest	<u>Amount</u>	Total Due
Due By:	01/31/2017	0.00	4,440.68	4,440.68
	02/28/2017	44.41	4,440.68	4,485.09
	03/31/2017	88.81	4,440.68	4,529.49

TOTAL TAXES DUE

\$4,440.68

Apply For Third Party Notification By: 11/01/2017

#### CHECK BOX [ ] AND RETURN ENTIRE BILL FOR RECEIPT

Bill No. 000339 2017 TOWN & COUNTY TAXES 046000 54.002-1-24.9 RECEIVER'S STUB Mansfield Town of: Pay By: 01/31/2017 Bank Code 017 0.00 4,440.68 4,440.68 School: Catt-LV Central 02/28/2017 44.41 4,440.68 4,485.09 Property Address: 6214 Dublin Rd TOTAL TAXES DUE 03/31/2017 88.81 4,440.68 4,529.49 \$4,440.68

Graham Linda Graham Paula 2899 Rockefeller Rd Willoughby Hills, OH 44092



\* For Fiscal Year 01/01/2017 to 12/31/2017

\* Warrant Date 01/01/2017

Bill No. Sequence No.

000347

Page No.

890 1 of 1

#### MAKE CHECKS PAYABLE TO:

Betty Jane Horning, Collector Town of Mansfield 7691 Toad Hollow Rd Little Valley, NY 14755 716-938-9360 716-257-9288

#### TO PAY IN PERSON

Monday 9:30AM-3:30PM Thursday 5PM-8PM Saturday 9AM-1PM At Mansfield Town Hall 7691 Toad Hollow Rd

Green Daniel W

7020 Hinman Hollow Rd Ellicottville, NY 14731

# SWIS S/B/L ADDRESS & LEGAL DESCRIPTION & CK DIGIT

37.003-1-31.1 046000

Address: 7020 Hinman Hollow Rd

Town of: Mansfield Ellicottville Cent School:

NYS Tax & Finance School District Code:

30,000

210 - 1 Family Res Roll Sect. 1

Parcel Acreage: 2.80 Account No. 0193 **Bank Code** 017

**Estimated State Aid:** 

CNTY 21,300,484

TOWN 143,891

PROPERTY TAXPAYER'S BILL OF RIGHTS

The Total Assessed Value of this property is:

The Uniform Percentage of Value used to establish assessments in your municipality was: 100.00 The assessor estimates the Full Market Value of this property as of July 1, 2015 was: 30,000

If you feel your assessment is too high, you have the right to seek a reduction in the future. For further information, please talk to your assessor or go to www.cattco.org/real\_property. Please note that the period for filing complaints on the above assessment has passed.

Value Tax Purpose Full Value Estimate Value Exemption Exemption Tax Purpose Full Value Estimate

PROPERTY TAXES Taxing Purpose	<u>S</u>	<u>Total Tax Levy</u>	% Change From <u>Prior Year</u>	Taxable Assessed Value or Units	Rates per \$1000 or per Unit	Tax Amount
County Tax - 2017		54,596,538	2.2	30,000.00	12.855235	385.66
Town Tax - 2017		609,801	10.4	30,000.00	5.099040	152.97
Fire	TOTAL	55,000	1.0	30,000.00	1.249200	37.48
If 65 or over, and this is your primary residence, you may be eligible for a Sr. Citizen exemption. You must apply by 3/1.						

Property description(s): 07 04 07

For more information, call your assessor at 716/307-3959

PENALTY SCHEDULE	Penaity/Interest	<u>Amount</u>	Total Due
Due By: 01/31/2017	0.00	576.11	576.11
02/28/2017	5.76	576.11	581.87
03/31/2017	11.52	576.11	587.63

TOTAL TAXES DUE

\$576.11

Apply For Third Party Notification By: 11/01/2017

### CHECK BOX [ ] AND RETURN ENTIRE BILL FOR RECEIPT

Bill No. 000347 2017 TOWN & COUNTY TAXES 046000 37.003-1-31.1 RECEIVER'S STUB Mansfield Town of: Pay By: 01/31/2017 Bank Code 017 0.00 576.11 576.11 School: Ellicottville Cent 02/28/2017 5.76 576.11 581.87 Property Address: 7020 Hinman Hollow Rd TOTAL TAXES DUE 576.11 03/31/2017 11.52 587.63 \$576.11

Green Daniel W 7020 Hinman Hollow Rd Ellicottville, NY 14731



\* For Fiscal Year 01/01/2017 to 12/31/2017

\* Warrant Date 01/01/2017

Bill No. Sequence No.

000360 891

Page No.

1 of 1

### MAKE CHECKS PAYABLE TO:

Betty Jane Horning, Collector Town of Mansfield 7691 Toad Hollow Rd Little Valley, NY 14755 716-938-9360 716-257-9288

#### TO PAY IN PERSON

Monday 9:30AM-3:30PM Thursday 5PM-8PM Saturday 9AM-1PM At Mansfield Town Hall 7691 Toad Hollow Rd

Hadley Richard E Hadley Sally 7975 Christ Hart Rd

Little Valley, NY 14755-9788

# SWIS S/B/L ADDRESS & LEGAL DESCRIPTION & CK DIGIT

36.004-1-1.2 046000

Address: 7975 Christ Hart Rd

Town of: Mansfield Catt-LV Central School:

NYS Tax & Finance School District Code:

178,000

100.00

178,000

210 - 1 Family Res Roll Sect. 1

Parcel Acreage: 2.00 Account No. 0809 **Bank Code** 017

**Estimated State Aid:** 

CNTY 21,300,484

TOWN 143,891

PROPERTY TAXPAYER'S BILL OF RIGHTS The Total Assessed Value of this property is:

The Uniform Percentage of Value used to establish assessments in your municipality was: The assessor estimates the Full Market Value of this property as of July 1, 2015 was:

If you feel your assessment is too high, you have the right to seek a reduction in the future. For further information, please talk to your assessor or go to www.cattco.org/real\_property. Please note that the period for filing complaints

on the above assessment has passed.

For more information, call your assessor at 716/307-3959

Value Tax Purpose Full Value Estimate Value Exemption Exemption Tax Purpose Full Value Estimate

PROPERTY TAXE	<u>S</u>		% Change From	Taxable Assessed Value or Units	Rates per \$1000	
Taxing Purpose		Total Tax Levy	Prior Year		or per Unit	Tax Amount
County Tax - 2017		54,596,538	2.2	178,000.00	12.855235	2,288.23
Town Tax - 2017		609,801	10.4	178,000.00	5.099040	907.63
Fire	TOTAL	55,000	1.0	178,000.00	1.249200	222.36
If 65 or over, and this is your primary residence, you may be						
eligible for a Sr. Citiz	zen exemption.	You must apply by 3/1.				

Property description(s): 48 04 07

PENALI	Y SCHEDULE	Penaity/Interest	<u>Amount</u>	Total Due
Due By:	01/31/2017	0.00	3,418.22	3,418.22
	02/28/2017	34.18	3,418.22	3,452.40
	03/31/2017	68.36	3,418.22	3,486.58

TOTAL TAXES DUE

\$3,418.22

Apply For Third Party Notification By: 11/01/2017

#### CHECK BOX [ ] AND RETURN ENTIRE BILL FOR RECEIPT

Bill No. 000360 2017 TOWN & COUNTY TAXES 046000 36.004-1-1.2 RECEIVER'S STUB Mansfield Town of: Pay By: 01/31/2017 Bank Code 017 0.00 3,418.22 3,418.22 School: Catt-LV Central 02/28/2017 34.18 3,418.22 3,452.40 Property Address: 7975 Christ Hart Rd TOTAL TAXES DUE 03/31/2017 68.36 3,418.22 3,486.58 \$3,418.22

Hadley Richard E Hadley Sally 7975 Christ Hart Rd Little Valley, NY 14755-9788



\* For Fiscal Year 01/01/2017 to 12/31/2017

\* Warrant Date 01/01/2017

Bill No. Sequence No.

000369 892

Page No. 1 of 1

#### MAKE CHECKS PAYABLE TO:

Betty Jane Horning, Collector Town of Mansfield 7691 Toad Hollow Rd Little Valley, NY 14755 716-938-9360 716-257-9288

#### TO PAY IN PERSON

Monday 9:30AM-3:30PM Thursday 5PM-8PM Saturday 9AM-1PM At Mansfield Town Hall 7691 Toad Hollow Rd

Halterman John W Halterman Liane 8348 Eddy Rd Little Valley, NY 14755 NYS Tax & Finance School District Code:

SWIS S/B/L ADDRESS & LEGAL DESCRIPTION & CK DIGIT

36.003-2-9.3

Mansfield

8348 Eddy Rd

046000

Address:

Town of:

School:

210 - 1 Family Res 4.80

158,000

Catt-LV Central

Roll Sect. 1

Parcel Acreage: Account No. 1010 **Bank Code** 017

**Estimated State Aid:** 

CNTY 21,300,484

TOWN 143,891

PROPERTY TAXPAYER'S BILL OF RIGHTS

The Total Assessed Value of this property is:

For more information, call your assessor at 716/307-3959

The Uniform Percentage of Value used to establish assessments in your municipality was:

100.00 The assessor estimates the Full Market Value of this property as of July 1, 2015 was: 158,000

If you feel your assessment is too high, you have the right to seek a reduction in the future. For further information, please talk to your assessor or go to www.cattco.org/real\_property. Please note that the period for filing complaints on the above assessment has passed.

Value Tax Purpose Full Value Estimate Value Exemption Exemption Tax Purpose Full Value Estimate

PROPERTY TAXES <u>Taxing Purpose</u>		Total Tax Levy	% Change From <u>Prior Year</u>	Taxable Assessed Value or Units	Rates per \$1000 or per Unit	Tax Amount
County Tax - 2017		54,596,538	2.2	158,000.00	12.855235	2,031.13
Town Tax - 2017		609,801	10.4	158,000.00	5.099040	805.65
Fire	TOTAL	55,000	1.0	158,000.00	1.249200	197.37
If 65 or over, and this is your primary residence, you may be						
eligible for a Sr. Citizen exemption. You must apply by 3/1.						

Property description(s): 55 04 07

Ff 395.00

PENALTY SCHEDULE Penalty/Interest Amount **Total Due** Due By: 01/31/2017 0.00 3.034.15 3.034.15 02/28/2017 30.34 3,034.15 3,064.49 03/31/2017 60.68 3,034.15 3,094.83

TOTAL TAXES DUE

2017 TOWN & COUNTY TAXES

\$3,034.15

Apply For Third Party Notification By: 11/01/2017

### CHECK BOX [ ] AND RETURN ENTIRE BILL FOR RECEIPT

Mansfield Town of: School: Catt-LV Central Property Address: 8348 Eddy Rd


RECEIVER'S STUB Pay By: 01/31/2017 02/28/2017 03/31/2017

0.00 3.034.15 30.34 3,034.15 60.68 3,034.15 3.034.15 3,064.49 3,094.83

Bill No. 000369 046000 36.003-2-9.3 Bank Code 017

TOTAL TAXES DUE \$3,034.15

Halterman John W Halterman Liane 8348 Eddy Rd Little Valley, NY 14755



\* For Fiscal Year 01/01/2017 to 12/31/2017

\* Warrant Date 01/01/2017

Bill No. Sequence No.

000370 893 1 of 1

Page No.

# MAKE CHECKS PAYABLE TO:

Betty Jane Horning, Collector Town of Mansfield 7691 Toad Hollow Rd Little Valley, NY 14755 716-938-9360 716-257-9288

#### TO PAY IN PERSON

Monday 9:30AM-3:30PM Thursday 5PM-8PM Saturday 9AM-1PM At Mansfield Town Hall 7691 Toad Hollow Rd

Town of: Mansfield

45.003-1-16.4 046000 Address: 6755 Sodum Rd Catt-LV Central School:

NYS Tax & Finance School District Code:

SWIS S/B/L ADDRESS & LEGAL DESCRIPTION & CK DIGIT

210 - 1 Family Res

105,000

100.00

105,000

Roll Sect. 1 7.10

Parcel Acreage: Account No. 1070 **Bank Code** 017

**Estimated State Aid:** 

CNTY 21,300,484

TOWN 143,891

PROPERTY TAXPAYER'S BILL OF RIGHTS

Hamlett Nathaniel P

Little Valley, NY 14755

Hamlett Tracey L 6755 Sodum Řd

The Total Assessed Value of this property is:

The Uniform Percentage of Value used to establish assessments in your municipality was: The assessor estimates the Full Market Value of this property as of July 1, 2015 was:

If you feel your assessment is too high, you have the right to seek a reduction in the future. For further information, please talk to your assessor or go to www.cattco.org/real\_property. Please note that the period for filing complaints

on the above assessment has passed.

For more information, call your assessor at 716/307-3959

Value Tax Purpose Full Value Estimate Value Exemption Exemption Tax Purpose Full Value Estimate

PROPERTY TAXES		% Change From	Taxable Assessed Value or Units	Rates per \$1000				
Taxing Purpose	Total Tax Levy	Prior Year		or per Unit	Tax Amount			
County Tax - 2017	54,596,538	2.2	105,000.00	12.855235	1,349.80			
Town Tax - 2017	609,801	10.4	105,000.00	5.099040	535.40			
L.v. Fire Protection TOTAL	21,500	0.0	105,000.00	.696210	73.10			
If 65 or over, and this is your primary residence, you may be								
eligible for a Sr. Citizen exemption.	eligible for a Sr. Citizen exemption. You must apply by 3/1.							

Property description(s): 51 04 07

PENALTY SCHEDULE	Penaity/Interest	<u>Amount</u>	<u> 1 otal Due</u>
Due By: 01/31/2017	0.00	1,958.30	1,958.30
02/28/2017	19.58	1,958.30	1,977.88
03/31/2017	39.17	1,958.30	1,997.47

TOTAL TAXES DUE

\$1,958.30

Apply For Third Party Notification By: 11/01/2017

# CHECK BOX [ ] AND RETURN ENTIRE BILL FOR RECEIPT

Bill No. 000370 2017 TOWN & COUNTY TAXES 046000 45.003-1-16.4 RECEIVER'S STUB Mansfield Town of: Pay By: 01/31/2017 Bank Code 017 0.00 1.958.30 1.958.30 School: Catt-LV Central 02/28/2017 19.58 1,958.30 1,977.88 Property Address: TOTAL TAXES DUE 6755 Sodum Rd 03/31/2017 39.17 1,958.30 1,997.47 \$1,958.30

Hamlett Nathaniel P Hamlett Tracey L 6755 Sodum Rd Little Valley, NY 14755



\* For Fiscal Year 01/01/2017 to 12/31/2017

\* Warrant Date 01/01/2017

Bill No. Sequence No.

Page No.

000392 894

894 1 of 1

### MAKE CHECKS PAYABLE TO:

Betty Jane Horning, Collector Town of Mansfield 7691 Toad Hollow Rd Little Valley, NY 14755 716-938-9360 716-257-9288

#### TO PAY IN PERSON

Monday 9:30AM-3:30PM Thursday 5PM-8PM Saturday 9AM-1PM At Mansfield Town Hall 7691 Toad Hollow Rd SWIS S/B/L ADDRESS & LEGAL DESCRIPTION & CK DIGIT

046000 46.003-1-8.7

Address: 7324 Mountain Gate Dr

**Town of:** Mansfield **School:** Ellicottville Cent

NYS Tax & Finance School District Code:

175,000

210 - 1 Family Res Roll Sect. 1

Parcel Acreage: 3.65 Account No. 0842 Bank Code 017

**Estimated State Aid:** 

CNTY 21,300,484

TOWN 143,891

PROPERTY TAXPAYER'S BILL OF RIGHTS

Heeb Jeffrev A

Ellicottville, NY 14731

PO Box 1642

The Total Assessed Value of this property is:

The **Uniform Percentage of Value** used to establish assessments in your municipality was: 100.00

The assessor estimates the **Full Market Value** of this property **as of July 1, 2015 was:** 175,000

If you feel your assessment is too high, you have the right to seek a reduction in the future. For further information, please talk to your assessor or go to www.cattco.org/real\_property. Please note that the period for filing complaints

on the above assessment has passed.

<u>Exemption</u> <u>Value</u> <u>Tax Purpose</u> <u>Full Value Estimate</u> <u>Exemption</u> <u>Value</u> <u>Tax Purpose</u> <u>Full Value Estimate</u>

PROPERTY TAXES		% Change From	Taxable Assessed Value or Units	Rates per \$1000		
Taxing Purpose	Total Tax Levy	Prior Year		or per Unit	Tax Amount	
County Tax - 2017	54,596,538	2.2	175,000.00	12.855235	2,249.67	
Town Tax - 2017	609,801	10.4	175,000.00	5.099040	892.33	
Evil Fire Protection TOTAL	24,291	0.0	175,000.00	.525293	91.93	
If 65 or over, and this is your primary residence, you may be						
eligible for a Sr. Citizen exemption. You must apply by 3/1.						
For more information, call your as	ssessor at 716/307-3959					

Property description(s): 12 04 07 Lot 3 Mountain Gate Est

PENALTY SCHEDULE	Penalty/Interest	<b>Amount</b>	Total Due	
Due By: 01/31/2017	0.00	3,233.93	3,233.93	
02/28/2017	32.34	3,233.93	3,266.27	
03/31/2017	64.68	3,233.93	3,298.61	

TOTAL TAXES DUE

\$3,233.93

Apply For Third Party Notification By: 11/01/2017

Taxes paid by \_\_\_\_\_CA CH

#### CHECK BOX [ ] AND RETURN ENTIRE BILL FOR RECEIPT

Bill No. 000392 2017 TOWN & COUNTY TAXES 046000 46.003-1-8.7 RECEIVER'S STUB Mansfield Town of: Pay By: 01/31/2017 Bank Code 017 0.00 3.233.93 3,233,93 School: Ellicottville Cent 02/28/2017 32.34 3,233.93 3,266.27 Property Address: 7324 Mountain Gate Dr TOTAL TAXES DUE 03/31/2017 64.68 3,233.93 3,298.61 \$3,233.93

Heeb Jeffrey A PO Box 1642 Ellicottville, NY 14731



\* For Fiscal Year 01/01/2017 to 12/31/2017

\* Warrant Date 01/01/2017

Bill No. Sequence No.

000394

895

Page No. 1 of 1

CNTY 21,300,484

TOWN 143,891

### MAKE CHECKS PAYABLE TO:

Betty Jane Horning, Collector Town of Mansfield 7691 Toad Hollow Rd Little Valley, NY 14755 716-938-9360 716-257-9288

#### TO PAY IN PERSON

Monday 9:30AM-3:30PM Thursday 5PM-8PM Saturday 9AM-1PM At Mansfield Town Hall 7691 Toad Hollow Rd

46.003-1-31 046000

Address: 6692 Hencoop Hollow Rd Town of: Mansfield Ellicottville Cent School:

NYS Tax & Finance School District Code:

SWIS S/B/L ADDRESS & LEGAL DESCRIPTION & CK DIGIT

210 - 1 Family Res Roll Sect. 1

Parcel Acreage: 1.00 Account No. 0395 **Bank Code** 017

**Estimated State Aid:** 

PROPERTY TAXPAYER'S BILL OF RIGHTS

Heine Bruce

12 Front St

Silver Creek, NY 14136

The Total Assessed Value of this property is:

For more information, call your assessor at 716/307-3959

337,000 The Uniform Percentage of Value used to establish assessments in your municipality was: 100.00 The assessor estimates the Full Market Value of this property as of July 1, 2015 was: 337,000

If you feel your assessment is too high, you have the right to seek a reduction in the future. For further information, please talk to your assessor or go to www.cattco.org/real\_property. Please note that the period for filing complaints on the above assessment has passed.

Value Tax Purpose Full Value Estimate Value Exemption Exemption Tax Purpose Full Value Estimate

PROPERTY TAXES  Taxing Purpose		Total Tax Levy	% Change From <u>Prior Year</u>	Taxable Assessed Value or Units	Rates per \$1000 or per Unit	Tax Amount
County Tax - 2017		54,596,538	2.2	337,000.00	12.855235	4,332.21
Town Tax - 2017		609,801	10.4	337,000.00	5.099040	1,718.38
Evil Fire Protection T	ΓΟΤΑL	24,291	0.0	337,000.00	.525293	177.02
If 65 or over, and this is your primary residence, you may be eligible for a Sr. Citizen exemption. You must apply by 3/1.						

Property description(s): 11 04 07

PENALTY SCHEDULE	renaity/interest	Amount	Total Due
Due By: 01/31/2017	0.00	6,227.61	6,227.61
02/28/2017	62.28	6,227.61	6,289.89
03/31/2017	124.55	6,227.61	6,352.16

TOTAL TAXES DUE

\$6,227.61

Apply For Third Party Notification By: 11/01/2017

# CHECK BOX [ ] AND RETURN ENTIRE BILL FOR RECEIPT

Bill No. 000394 2017 TOWN & COUNTY TAXES 046000 RECEIVER'S STUB 46.003-1-31 Mansfield Town of: Pay By: 01/31/2017 Bank Code 017 0.00 6,227.61 6,227.61 School: Ellicottville Cent 02/28/2017 62.28 6,227.61 6,289.89 Property Address: TOTAL TAXES DUE 6692 Hencoop Hollow Rd 03/31/2017 124.55 6,227.61 6,352.16 \$6,227.61

Heine Bruce 12 Front St Silver Creek, NY 14136



\* For Fiscal Year 01/01/2017 to 12/31/2017

\* Warrant Date 01/01/2017

Bill No. Sequence No.

000395

Page No.

896 1 of 1

# MAKE CHECKS PAYABLE TO:

Betty Jane Horning, Collector Town of Mansfield 7691 Toad Hollow Rd Little Valley, NY 14755 716-938-9360 716-257-9288

#### TO PAY IN PERSON

Monday 9:30AM-3:30PM Thursday 5PM-8PM Saturday 9AM-1PM At Mansfield Town Hall 7691 Toad Hollow Rd

SWIS S/B/L ADDRESS & LEGAL DESCRIPTION & CK DIGIT

55.001-2-18 046000

Address: 6434 Plum Creek Rd

Town of: Mansfield Ellicottville Cent School:

NYS Tax & Finance School District Code:

210 - 1 Family Res Roll Sect. 1 **Parcel Dimensions:** 165.00 X 180.00

Account No. 0398 **Bank Code** 017

**Estimated State Aid:** 

305,000

100.00

CNTY 21,300,484

TOWN 143,891

PROPERTY TAXPAYER'S BILL OF RIGHTS

Heisey Matthew D

Cleveland, OH 44102

Kasinec Mark J 1429 W 114th St

The Total Assessed Value of this property is:

The Uniform Percentage of Value used to establish assessments in your municipality was: The assessor estimates the Full Market Value of this property as of July 1, 2015 was:

305,000 If you feel your assessment is too high, you have the right to seek a reduction in the future. For further information, please talk to your assessor or go to www.cattco.org/real\_property. Please note that the period for filing complaints

on the above assessment has passed.

Value Tax Purpose Full Value Estimate Value Exemption Exemption Tax Purpose Full Value Estimate

PROPERTY TAXES <u>Taxing Purpose</u>		Total Tax Levy	% Change From <u>Prior Year</u>	Taxable Assessed Value or Units	Rates per \$1000 or per Unit	Tax Amount
County Tax - 2017		54,596,538	2.2	305,000.00	12.855235	3,920.85
Town Tax - 2017		609,801	10.4	305,000.00	5.099040	1,555.21
Evil Fire Protection To	OTAL	24,291	0.0	305,000.00	.525293	160.21
If 65 or over, and this is your primary residence, you may be						

eligible for a Sr. Citizen exemption. You must apply by 3/1. For more information, call your assessor at 716/307-3959

Property description(s): 02 04 07

PENALTY SCHEDULE	Penaity/Interest	<u>Amount</u>	Total Due
Due By: 01/31/2017	0.00	5,636.27	5,636.27
02/28/2017	56.36	5,636.27	5,692.63
03/31/2017	112.73	5,636.27	5,749.00

TOTAL TAXES DUE

\$5,636.27

000395

55.001-2-18

Apply For Third Party Notification By: 11/01/2017

6434 Plum Creek Rd

#### CHECK BOX [ ] AND RETURN ENTIRE BILL FOR RECEIPT

2017 TOWN & COUNTY TAXES RECEIVER'S STUB Mansfield Town of: Pay By: 01/31/2017 0.00 School: Ellicottville Cent

5,636,27 5,636,27 02/28/2017 56.36 5,636.27 5,692.63 03/31/2017 112.73 5,749.00 5.636.27

TOTAL TAXES DUE \$5,636.27

Bill No.

046000

Bank Code 017

Heisey Matthew D Kasinec Mark J 1429 W 114th St Cleveland, OH 44102

Property Address:



\* For Fiscal Year 01/01/2017 to 12/31/2017

\* Warrant Date 01/01/2017

Bill No. Sequence No.

000401

Page No.

897 1 of 1

#### MAKE CHECKS PAYABLE TO:

Betty Jane Horning, Collector Town of Mansfield 7691 Toad Hollow Rd Little Valley, NY 14755 716-938-9360 716-257-9288

#### TO PAY IN PERSON

Monday 9:30AM-3:30PM Thursday 5PM-8PM Saturday 9AM-1PM At Mansfield Town Hall 7691 Toad Hollow Rd

Herrick Carianne Swarthout Thomas W 3011 Cloverbank #5 Rd Hamburg, NY 14075

# SWIS S/B/L ADDRESS & LEGAL DESCRIPTION & CK DIGIT

54.002-1-3.2 046000

Address: 6422 California Hill Rd

Town of: Mansfield Catt-LV Central School:

NYS Tax & Finance School District Code:

158.500

210 - 1 Family Res Roll Sect. 1

Parcel Acreage: 14.80 Account No. 0759 **Bank Code** 017

**Estimated State Aid:** 

CNTY 21,300,484

TOWN 143,891

PROPERTY TAXPAYER'S BILL OF RIGHTS

The Total Assessed Value of this property is:

For more information, call your assessor at 716/307-3959

The Uniform Percentage of Value used to establish assessments in your municipality was: 100.00 The assessor estimates the Full Market Value of this property as of July 1, 2015 was: 158,500

If you feel your assessment is too high, you have the right to seek a reduction in the future. For further information, please talk to your assessor or go to www.cattco.org/real\_property. Please note that the period for filing complaints on the above assessment has passed.

Value Tax Purpose Full Value Estimate Value Exemption Exemption Tax Purpose Full Value Estimate

PROPERTY TAXES Taxing Purpose	<u>S</u>	<u>Total Tax Levy</u>	% Change From <u>Prior Year</u>	Taxable Assessed Value or Units	Rates per \$1000 or per Unit	Tax Amount		
County Tax - 2017		54,596,538	2.2	158,500.00	12.855235	2,037.55		
Town Tax - 2017		609,801	10.4	158,500.00	5.099040	808.20		
Fire	TOTAL	55,000	1.0	158,500.00	1.249200	198.00		
If 65 or over, and this is your primary residence, you may be								
eligible for a Sr. Citiz	eligible for a Sr. Citizen exemption. You must apply by 3/1.							

Property description(s): 34 04 07

OULE <u>Penaity/Interest</u>	<u>Amount</u>	<u> 1 otai Due</u>
0.00	3,043.75	3,043.75
30.44	3,043.75	3,074.19
60.88	3,043.75	3,104.63
	<b>0.00</b> 30.44	0.00         3,043.75           30.44         3,043.75

TOTAL TAXES DUE

\$3,043.75

Apply For Third Party Notification By: 11/01/2017

### CHECK BOX [ ] AND RETURN ENTIRE BILL FOR RECEIPT

Bill No. 000401 2017 TOWN & COUNTY TAXES 046000 54.002-1-3.2 RECEIVER'S STUB Mansfield Town of: Pay By: 01/31/2017 Bank Code 017 0.00 3.043.75 3.043.75 School: Catt-LV Central 02/28/2017 30.44 3,043.75 3,074.19 Property Address: 6422 California Hill Rd TOTAL TAXES DUE 60.88 3,043.75 3,104.63 03/31/2017 \$3,043.75

Herrick Carianne Swarthout Thomas W 3011 Cloverbank #5 Rd Hamburg, NY 14075



\* For Fiscal Year 01/01/2017 to 12/31/2017

\* Warrant Date 01/01/2017

Bill No. Sequence No.

000440

Page No.

898 1 of 1

#### MAKE CHECKS PAYABLE TO:

Betty Jane Horning, Collector Town of Mansfield 7691 Toad Hollow Rd Little Valley, NY 14755 716-938-9360 716-257-9288

#### TO PAY IN PERSON

Monday 9:30AM-3:30PM Thursday 5PM-8PM Saturday 9AM-1PM At Mansfield Town Hall 7691 Toad Hollow Rd

# SWIS S/B/L ADDRESS & LEGAL DESCRIPTION & CK DIGIT

45.004-1-13.2 046000 Address: 7802 Watson Rd Town of: Mansfield Ellicottville Cent School:

NYS Tax & Finance School District Code:

210 - 1 Family Res Roll Sect. 1 Parcel Acreage: 1.50

Account No. 0772 **Bank Code** 017

CNTY 21,300,484 **Estimated State Aid:** 

67.500

100.00

67.500

TOWN 143,891

PROPERTY TAXPAYER'S BILL OF RIGHTS

Hurley Bradley

7802 Watson Rd Salamanca, NY 14779

The Total Assessed Value of this property is:

The Uniform Percentage of Value used to establish assessments in your municipality was: The assessor estimates the Full Market Value of this property as of July 1, 2015 was:

If you feel your assessment is too high, you have the right to seek a reduction in the future. For further information, please talk to your assessor or go to www.cattco.org/real\_property. Please note that the period for filing complaints on the above assessment has passed.

Value Tax Purpose Full Value Estimate Value Exemption Exemption Tax Purpose Full Value Estimate

PROPERTY TAXE	<u>S</u>		% Change From	Taxable Assessed Value or Units	Rates per \$1000	
Taxing Purpose		Total Tax Levy	Prior Year	Tunusci i zisesseu Vuitue or einius	or per Unit	Tax Amount
County Tax - 2017		54,596,538	2.2	67,500.00	12.855235	867.73
Town Tax - 2017		609,801	10.4	67,500.00	5.099040	344.19
Fire	TOTAL	55,000	1.0	67,500.00	1.249200	84.32
If 65 or over, and this is your primary residence, you may be						
eligible for a Sr. Citizen exemption. You must apply by 3/1.						
For more information, call your assessor at 716/307-3959						

Property description(s): 28 04 07

PENALTY SC	HEDULE	Penaity/Interest	<u>Amount</u>	Total Due
Due By: 01/31	1/2017	0.00	1,296.24	1,296.24
02/28	8/2017	12.96	1,296.24	1,309.20
03/31	1/2017	25.92	1,296.24	1,322.16

TOTAL TAXES DUE

\$1,296.24

Apply For Third Party Notification By: 11/01/2017

### CHECK BOX [ ] AND RETURN ENTIRE BILL FOR RECEIPT

Bill No. 000440 2017 TOWN & COUNTY TAXES 046000 45.004-1-13.2 RECEIVER'S STUB Mansfield Town of: Pay By: 01/31/2017 Bank Code 017 0.00 1,296,24 1,296,24 School: Ellicottville Cent 02/28/2017 12.96 1,296.24 1,309.20 Property Address: 7802 Watson Rd TOTAL TAXES DUE 03/31/2017 25.92 1,296.24 1,322.16 \$1,296.24

Hurley Bradley 7802 Watson Rd Salamanca, NY 14779



\* For Fiscal Year 01/01/2017 to 12/31/2017

\* Warrant Date 01/01/2017

Bill No. Sequence No.

000447

Page No.

899 1 of 1

MAKE CHECKS PAYABLE TO:

Betty Jane Horning, Collector Town of Mansfield 7691 Toad Hollow Rd Little Valley, NY 14755 716-938-9360 716-257-9288

#### TO PAY IN PERSON

Monday 9:30AM-3:30PM Thursday 5PM-8PM Saturday 9AM-1PM At Mansfield Town Hall 7691 Toad Hollow Rd

## 37.003-1-47.2

SWIS S/B/L ADDRESS & LEGAL DESCRIPTION & CK DIGIT

046000 Address: 7732 Cross Rd Town of: Mansfield Ellicottville Cent School:

NYS Tax & Finance School District Code:

90,200

270 - Mfg housing Roll Sect. 1 Parcel Acreage: 3.34

Account No. 1036 **Bank Code** 017

**Estimated State Aid:** 

CNTY 21,300,484

TOWN 143,891

PROPERTY TAXPAYER'S BILL OF RIGHTS

Jennings Michael

Jennings Michelle 7732 Čross Rd

Little Valley, NY 14755

The Total Assessed Value of this property is:

For more information, call your assessor at 716/307-3959

The Uniform Percentage of Value used to establish assessments in your municipality was: 100.00 The assessor estimates the Full Market Value of this property as of July 1, 2015 was: 90,200

If you feel your assessment is too high, you have the right to seek a reduction in the future. For further information, please talk to your assessor or go to www.cattco.org/real\_property. Please note that the period for filing complaints on the above assessment has passed.

Value Tax Purpose Full Value Estimate Value Exemption Exemption Tax Purpose Full Value Estimate

PROPERTY T.  Taxing Purpos		Total Tax Levy	% Change From <u>Prior Year</u>	Taxable Assessed Value or Units	Rates per \$1000 or per Unit	Tax Amount
County Tax - 20	017	54,596,538	2.2	90,200.00	12.855235	1,159.54
Town Tax - 201	7	609,801	10.4	90,200.00	5.099040	459.93
Fire	TOTAL	55,000	1.0	90,200.00	1.249200	112.68
If 65 or over, an	d this is your prima	ry residence, you may be				
eligible for a Sr.	Citizen exemption	You must apply by 3/1.				

Property description(s): 23 04 07

Penalty/Interest	<u>Amount</u>	Total Due
0.00	1,732.15	1,732.15
17.32	1,732.15	1,749.47
34.64	1,732.15	1,766.79
	<b>0.00</b> 17.32	0.00         1,732.15           17.32         1,732.15

TOTAL TAXES DUE

\$1,732.15

Apply For Third Party Notification By: 11/01/2017

### CHECK BOX [ ] AND RETURN ENTIRE BILL FOR RECEIPT

Bill No. 000447 2017 TOWN & COUNTY TAXES 046000 37.003-1-47.2 RECEIVER'S STUB Mansfield Town of: Pay By: 01/31/2017 Bank Code 017 0.00 1.732.15 1.732.15 School: Ellicottville Cent 02/28/2017 17.32 1,732.15 1,749.47 7732 Cross Rd Property Address: TOTAL TAXES DUE 03/31/2017 1,732.15 1,766.79 34.64 \$1,732.15

Jennings Michael Jennings Michelle 7732 Cross Rd Little Valley, NY 14755



\* For Fiscal Year 01/01/2017 to 12/31/2017

\* Warrant Date 01/01/2017

Bill No. Sequence No.

000455

Page No.

900 1 of 1

### MAKE CHECKS PAYABLE TO:

Betty Jane Horning, Collector Town of Mansfield 7691 Toad Hollow Rd Little Valley, NY 14755 716-938-9360 716-257-9288

#### TO PAY IN PERSON

Monday 9:30AM-3:30PM Thursday 5PM-8PM Saturday 9AM-1PM At Mansfield Town Hall 7691 Toad Hollow Rd

Kandefer Thomas M 61 Hirschfield Dr Williamsville, NY 14221

# SWIS S/B/L ADDRESS & LEGAL DESCRIPTION & CK DIGIT

46.003-1-13.2 046000

Address: 7032 Ellicottville-Maples Rd

Town of: Mansfield Ellicottville Cent School:

NYS Tax & Finance School District Code:

199,900

100.00

199,900

210 - 1 Family Res Roll Sect. 1

Parcel Acreage: 1.20 0849 Account No. **Bank Code** 017

**Estimated State Aid:** 

CNTY 21,300,484

TOWN 143,891

PROPERTY TAXPAYER'S BILL OF RIGHTS

The Total Assessed Value of this property is:

For more information, call your assessor at 716/307-3959

The Uniform Percentage of Value used to establish assessments in your municipality was: The assessor estimates the Full Market Value of this property as of July 1, 2015 was:

If you feel your assessment is too high, you have the right to seek a reduction in the future. For further information, please talk to your assessor or go to www.cattco.org/real\_property. Please note that the period for filing complaints on the above assessment has passed.

Value Tax Purpose Full Value Estimate Value Exemption Exemption Tax Purpose Full Value Estimate

PROPERTY TAXES			% Change From	Taxable Assessed Value or Units	Rates per \$1000	
Taxing Purpose		Total Tax Levy	Prior Year		or per Unit	Tax Amount
County Tax - 2017		54,596,538	2.2	199,900.00	12.855235	2,569.76
Town Tax - 2017		609,801	10.4	199,900.00	5.099040	1,019.30
<b>Evil Fire Protection</b>	TOTAL	24,291	0.0	199,900.00	.525293	105.01
If 65 or over, and this	is your prima	ry residence, you may be				
eligible for a Sr. Citize	en exemption.	You must apply by 3/1.				

Property description(s): 04 04 07

Hwy Approp 1016/1153

**Total Due** 

3,694.07

3,731.01

3,767.95

PENALTY SCHEDULE Penalty/Interest Amount Due By: 01/31/2017 3,694.07 0.00 3,694.07 02/28/2017 36.94 03/31/2017 73.88 3,694.07

TOTAL TAXES DUE

\$3,694.07

Apply For Third Party Notification By: 11/01/2017

7032 Ellicottville-Maples Rd

### CHECK BOX [ ] AND RETURN ENTIRE BILL FOR RECEIPT

2017 TOWN & COUNTY TAXES RECEIVER'S STUB

Pay By: 01/31/2017 0.00 3,694.07 3,694.07 02/28/2017 36.94 3,694.07 03/31/2017 73.88 3,694.07

Bank Code 017 3,731.01 TOTAL TAXES DUE 3,767.95

Bill No.

\$3,694.07

000455

046000 46.003-1-13.2

Kandefer Thomas M 61 Hirschfield Dr Williamsville, NY 14221

Town of:

School:

Property Address:

Mansfield

Ellicottville Cent



\* For Fiscal Year 01/01/2017 to 12/31/2017

\* Warrant Date 01/01/2017

Bill No. Sequence No. Page No.

000457 901

1 of 1

SWIS S/B/L ADDRESS & LEGAL DESCRIPTION & CK DIGIT

MAKE CHECKS PAYABLE TO:

Betty Jane Horning, Collector Town of Mansfield 7691 Toad Hollow Rd Little Valley, NY 14755 716-938-9360 716-257-9288

TO PAY IN PERSON

Monday 9:30AM-3:30PM Thursday 5PM-8PM Saturday 9AM-1PM At Mansfield Town Hall 7691 Toad Hollow Rd

Kasprzak Andrew Scharf Brooke N 7286 Maples Rd Little Valley, NY 14755

46.001-1-25.2 046000

Address: 7286 Ellicottville-Maples Rd Town of: Mansfield

Ellicottville Cent School:

NYS Tax & Finance School District Code:

94,500

100.00

94,500

210 - 1 Family Res Roll Sect. 1

Parcel Acreage: 3.35 Account No. 1089 **Bank Code** 017

**Estimated State Aid:** 

CNTY 21,300,484

TOWN 143,891

PROPERTY TAXPAYER'S BILL OF RIGHTS

The Total Assessed Value of this property is:

The Uniform Percentage of Value used to establish assessments in your municipality was: The assessor estimates the Full Market Value of this property as of July 1, 2015 was:

If you feel your assessment is too high, you have the right to seek a reduction in the future. For further information, please talk to your assessor or go to www.cattco.org/real\_property. Please note that the period for filing complaints on the above assessment has passed.

For more information, call your assessor at 716/307-3959

Value Tax Purpose Full Value Estimate Value Exemption Exemption Tax Purpose Full Value Estimate

PROPERTY TAXE Taxing Purpose	<u>S</u>	Total Tax Levy	% Change From <u>Prior Year</u>	<b>Taxable Assessed Value or Units</b>	Rates per \$1000 or per Unit	Tax Amount
County Tax - 2017		54,596,538	2.2	94,500.00	12.855235	1,214.82
Town Tax - 2017		609,801	10.4	94,500.00	5.099040	481.86
Fire	TOTAL	55,000	1.0	94,500.00	1.249200	118.05
If 65 or over, and this	s is your prima	ary residence, you may be				
eligible for a Sr. Citiz	zen exemption	. You must apply by 3/1.				

Property description(s): 21,22 04 06

Penaity/Interest	Amount	<u> 1 otal Due</u>
0.00	1,814.73	1,814.73
18.15	1,814.73	1,832.88
36.29	1,814.73	1,851.02
	18.15	0.00         1,814.73           18.15         1,814.73

TOTAL TAXES DUE

\$1,814.73

Apply For Third Party Notification By: 11/01/2017

### CHECK BOX [ ] AND RETURN ENTIRE BILL FOR RECEIPT

Bill No. 000457 2017 TOWN & COUNTY TAXES 046000 46.001-1-25.2 RECEIVER'S STUB Mansfield Town of: Pay By: 01/31/2017 Bank Code 017 0.00 1.814.73 1.814.73 School: Ellicottville Cent 02/28/2017 18.15 1,814.73 1,832.88 Property Address: 7286 Ellicottville-Maples Rd TOTAL TAXES DUE 03/31/2017 1,814.73 1,851.02 36.29 \$1,814.73

Kasprzak Andrew Scharf Brooke N 7286 Maples Rd Little Valley, NY 14755



\* For Fiscal Year 01/01/2017 to 12/31/2017

\* Warrant Date 01/01/2017

Bill No. Sequence No.

000463 902 1 of 1

Page No.

#### MAKE CHECKS PAYABLE TO:

Betty Jane Horning, Collector Town of Mansfield 7691 Toad Hollow Rd Little Valley, NY 14755 716-938-9360 716-257-9288

#### TO PAY IN PERSON

Monday 9:30AM-3:30PM Thursday 5PM-8PM Saturday 9AM-1PM At Mansfield Town Hall 7691 Toad Hollow Rd

# SWIS S/B/L ADDRESS & LEGAL DESCRIPTION & CK DIGIT

046000 45.002-1-33.1

**Address:** 7159 California Hill Rd

**Town of:** Mansfield **School:** Ellicottville Cent

NYS Tax & Finance School District Code:

169,200

100.00

169,200

240 - Rural res Roll Sect. 1

Parcel Acreage: 15.80 Account No. 0072 Bank Code 017

**Estimated State Aid:** 

CNTY 21,300,484

TOWN 143,891

PROPERTY TAXPAYER'S BILL OF RIGHTS

Kennedy David

7159 California Hill Rd Little Valley, NY 14755

The Total Assessed Value of this property is:

For more information, call your assessor at 716/307-3959

The Uniform Percentage of Value used to establish assessments in your municipality was:

The assessor estimates the Full Market Value of this property as of July 1, 2015 was:

If you feel your assessment is too high, you have the right to seek a reduction in the future. For further information, please talk to your assessor or go to www.cattco.org/real\_property. Please note that the period for filing complaints on the above assessment has passed.

Exemption Value Tax Purpose Full Value Estimate Exemption Value Tax Purpose Full Value Estimate

Vet War Ct 12,000 COUNTY/TOWN 12,000

PROPERTY TAXES	<u>S</u>		% Change From	Taxable Assessed Value or Units	Rates per \$1000	
Taxing Purpose		Total Tax Levy	Prior Year	Tunus Tabbesseu Vuide 62 Cinus	or per Unit	Tax Amount
County Tax - 2017		54,596,538	2.2	157,200.00	12.855235	2,020.84
Town Tax - 2017		609,801	10.4	157,200.00	5.099040	801.57
Fire	TOTAL	55,000	1.0	169,200.00	1.249200	211.36
If 65 or over, and this is your primary residence, you may be						
eligible for a Sr. Citiz	en exemption.	You must apply by 3/1.				

Property description(s): 37 04 07

PENALTY	SCHEDULE	Penaity/Interest	<u>Amount</u>	Total Due
Due By: 01	1/31/2017	0.00	3,033.77	3,033.77
02	2/28/2017	30.34	3,033.77	3,064.11
03	3/31/2017	60.68	3,033.77	3,094.45

TOTAL TAXES DUE

\$3,033.77

Apply For Third Party Notification By: 11/01/2017

Taxes paid by\_\_\_\_\_\_CA\_CH

# CHECK BOX [ ] AND RETURN ENTIRE BILL FOR RECEIPT

Bill No. 000463 2017 TOWN & COUNTY TAXES 046000 45.002-1-33.1 RECEIVER'S STUB Mansfield Town of: Pay By: 01/31/2017 Bank Code 017 0.00 3.033.77 3.033.77 School: Ellicottville Cent 02/28/2017 30.34 3,033.77 3,064.11 Property Address: 7159 California Hill Rd TOTAL TAXES DUE 03/31/2017 60.68 3,094.45 3.033.77 \$3,033.77

Kennedy David 7159 California Hill Rd Little Valley, NY 14755



\* For Fiscal Year 01/01/2017 to 12/31/2017

\* Warrant Date 01/01/2017

Bill No. Sequence No. Page No.

000470 903

1 of 1

MAKE CHECKS PAYABLE TO:

Betty Jane Horning, Collector Town of Mansfield 7691 Toad Hollow Rd Little Valley, NY 14755 716-938-9360 716-257-9288

TO PAY IN PERSON

Monday 9:30AM-3:30PM Thursday 5PM-8PM Saturday 9AM-1PM At Mansfield Town Hall 7691 Toad Hollow Rd

Kent Michael L Kent Marlene 7445 Boyce Hill Rd Ellicottville, NY 14731 SWIS S/B/L ADDRESS & LEGAL DESCRIPTION & CK DIGIT

46.003-1-4.3 046000

Address: 7445 Boyce Hill Rd

Town of: Mansfield Ellicottville Cent School:

NYS Tax & Finance School District Code:

129,000

100.00

210 - 1 Family Res Roll Sect. 1 **Parcel Dimensions:** 175.00 X 225.00

Account No. 0918 **Bank Code** 017

**Estimated State Aid:** 

CNTY 21,300,484

TOWN 143,891

PROPERTY TAXPAYER'S BILL OF RIGHTS

The Total Assessed Value of this property is:

For more information, call your assessor at 716/307-3959

The Uniform Percentage of Value used to establish assessments in your municipality was: The assessor estimates the Full Market Value of this property as of July 1, 2015 was: 129,000

If you feel your assessment is too high, you have the right to seek a reduction in the future. For further information, please talk to your assessor or go to www.cattco.org/real\_property. Please note that the period for filing complaints on the above assessment has passed.

Value Tax Purpose Full Value Estimate Value Exemption Exemption Tax Purpose Full Value Estimate

PROPERTY TAXE Taxing Purpose	<u>S</u>	<u>Total Tax Levy</u>	% Change From <u>Prior Year</u>	Taxable Assessed Value or Units	Rates per \$1000 or per Unit	Tax Amount		
County Tax - 2017		54,596,538	2.2	129,000.00	12.855235	1,658.33		
Town Tax - 2017		609,801	10.4	129,000.00	5.099040	657.78		
Fire	TOTAL	55,000	1.0	129,000.00	1.249200	161.15		
If 65 or over, and this	s is your prima	ry residence, you may be						
eligible for a Sr. Citiz	eligible for a Sr. Citizen exemption. You must apply by 3/1.							

Property description(s): 12 04 07

PENALTY SCHEDULE	renaity/interest	Amount	Total Due
Due By: 01/31/2017	0.00	2,477.26	2,477.26
02/28/2017	24.77	2,477.26	2,502.03
03/31/2017	49.55	2,477.26	2,526.81

TOTAL TAXES DUE

\$2,477.26

Apply For Third Party Notification By: 11/01/2017

# CHECK BOX [ ] AND RETURN ENTIRE BILL FOR RECEIPT

Bill No. 000470 2017 TOWN & COUNTY TAXES 046000 46.003-1-4.3 RECEIVER'S STUB Mansfield Town of: Pay By: 01/31/2017 Bank Code 017 0.00 2,477.26 2,477.26 School: Ellicottville Cent 02/28/2017 24.77 2,477.26 2,502.03 Property Address: TOTAL TAXES DUE 7445 Boyce Hill Rd 03/31/2017 49.55 2,526.81 2,477,26 \$2,477.26

Kent Michael L Kent Marlene 7445 Boyce Hill Rd Ellicottville, NY 14731



\* For Fiscal Year 01/01/2017 to 12/31/2017

\* Warrant Date 01/01/2017

Bill No. Sequence No.

000500 904 1 of 1

Page No.

# MAKE CHECKS PAYABLE TO:

Betty Jane Horning, Collector Town of Mansfield 7691 Toad Hollow Rd Little Valley, NY 14755 716-938-9360 716-257-9288

#### TO PAY IN PERSON

Monday 9:30AM-3:30PM Thursday 5PM-8PM Saturday 9AM-1PM At Mansfield Town Hall 7691 Toad Hollow Rd

Kudrin Lisa M 1555 Lake Breeze Rd Sheffield Village, OH 44054

# SWIS S/B/L ADDRESS & LEGAL DESCRIPTION & CK DIGIT

04600054.002-1-11.29Address:16 Dublin Ter ETown of:MansfieldSchool:Catt-LV Central

NYS Tax & Finance School District Code:

210 - 1 Family Res **Roll Sect.** 1

Parcel Acreage: 2.46 Account No. 0872 Bank Code 017

Estimated State Aid: CN

249,000

100.00

249,000

CNTY 21,300,484

TOWN 143,891

PROPERTY TAXPAYER'S BILL OF RIGHTS
The Total Assessed Value of this property is:

The Uniform Percentage of Value used to establish assessments in your municipality was:

For more information, call your assessor at 716/307-3959

The assessor estimates the **Full Market Value** of this property **as of July 1, 2015 was:** 

If you feel your assessment is too high, you have the right to seek a reduction in the future. For further information, please talk to your assessor or go to www.cattco.org/real\_property. Please note that the period for filing complaints on the above assessment has passed.

Exemption Value Tax Purpose Full Value Estimate Exemption Value Tax Purpose Full Value Estimate

PROPERTY TAXES			% Change From	Taxable Assessed Value or Units	Rates per \$1000	
Taxing Purpose	<u>1</u>	<u> Otal Tax Levy</u>	Prior Year		or per Unit	Tax Amount
County Tax - 2017		54,596,538	2.2	249,000.00	12.855235	3,200.95
Town Tax - 2017		609,801	10.4	249,000.00	5.099040	1,269.66
L.v. Fire Protection To	OTAL	21,500	0.0	249,000.00	.696210	173.36
If 65 or over, and this is your primary residence, you may be						
eligible for a Sr. Citizen e	exemption. You	u must apply by 3/1.				

Property description(s): 34 04 07

Penaity/Interest	<u>Amount</u>	<u> 1 otai Due</u>
0.00	4,643.97	4,643.97
46.44	4,643.97	4,690.41
92.88	4,643.97	4,736.85
	<b>0.00</b> 46.44	46.44 4,643.97

TOTAL TAXES DUE

\$4,643.97

Apply For Third Party Notification By: 11/01/2017

Taxes paid by \_\_\_\_\_CA CH

#### CHECK BOX [ ] AND RETURN ENTIRE BILL FOR RECEIPT

Bill No. 000500 2017 TOWN & COUNTY TAXES 046000 54.002-1-11.29 RECEIVER'S STUB Mansfield Town of: Pay By: 01/31/2017 Bank Code 017 0.00 4,643,97 4,643,97 School: Catt-LV Central 02/28/2017 46.44 4,643.97 4,690.41 Property Address: 16 Dublin Ter E TOTAL TAXES DUE 03/31/2017 92.88 4,643.97 4,736.85 \$4,643.97

Kudrin Lisa M 1555 Lake Breeze Rd Sheffield Village, OH 44054



\* For Fiscal Year 01/01/2017 to 12/31/2017

Betty Jane Horning, Collector

716-938-9360 716-257-9288

Town of Mansfield

7691 Toad Hollow Rd

Little Valley, NY 14755

\* Warrant Date 01/01/2017

Bill No. Sequence No.

Page No.

MAKE CHECKS PAYABLE TO:

TO PAY IN PERSON Monday 9:30AM-3:30PM Thursday 5PM-8PM

Saturday 9AM-1PM At Mansfield Town Hall 7691 Toad Hollow Rd

Logel Kimberly A 6692 Hencoop Hollow Rd Ellicottville, NY 14731

# SWIS S/B/L ADDRESS & LEGAL DESCRIPTION & CK DIGIT

46.003-1-21.15 046000 Address: 6542 Plum Creek Rd

Town of: Mansfield Ellicottville Cent School:

NYS Tax & Finance School District Code:

950,000

210 - 1 Family Res Roll Sect. 1 **Parcel Dimensions:** 200.00 X 0.00

Account No. 0633 **Bank Code** 017

**Estimated State Aid:** 

CNTY 21,300,484

TOWN 143,891

PROPERTY TAXPAYER'S BILL OF RIGHTS The Total Assessed Value of this property is:

The Uniform Percentage of Value used to establish assessments in your municipality was: 100.00 The assessor estimates the Full Market Value of this property as of July 1, 2015 was: 950,000

If you feel your assessment is too high, you have the right to seek a reduction in the future. For further information, please talk to your assessor or go to www.cattco.org/real\_property. Please note that the period for filing complaints on the above assessment has passed.

Value Tax Purpose Full Value Estimate Value Exemption Exemption Tax Purpose Full Value Estimate

PROPERTY TAXES  Taxing Purpose		Total Tax Levy	% Change From <u>Prior Year</u>	Taxable Assessed Value or Units	Rates per \$1000 or per Unit	Tax Amount
County Tax - 2017		54,596,538	2.2	950,000.00	12.855235	12,212.47
Town Tax - 2017		609,801	10.4	950,000.00	5.099040	4,844.09
Evil Fire Protection	TOTAL	24,291	0.0	950,000.00	.525293	499.03
If 65 or over, and this is your primary residence, you may be						
eligible for a Sr. Citizen	exemption.	You must apply by 3/1.				

Property description(s): 03 04 07 Lot 21 Plum Creek N

For more information, call your assessor at 716/307-3959

renaity/interest	Amount	<u> 1 otai Due</u>
0.00	17,555.59	17,555.59
175.56	17,555.59	17,731.15
351.11	17,555.59	17,906.70
	<b>0.00</b> 175.56	0.00         17,555.59           175.56         17,555.59

TOTAL TAXES DUE

\$17,555.59

Apply For Third Party Notification By: 11/01/2017

### CHECK BOX [ ] AND RETURN ENTIRE BILL FOR RECEIPT

Bill No. 000545 2017 TOWN & COUNTY TAXES 046000 46.003-1-21.15 RECEIVER'S STUB Mansfield Town of: Pay By: 01/31/2017 Bank Code 017 0.00 17.555.59 17,555,59 School: Ellicottville Cent 02/28/2017 175.56 17,555.59 17,731.15 Property Address: 6542 Plum Creek Rd TOTAL TAXES DUE 351.11 17,555.59 17,906.70 03/31/2017 \$17,555.59

Logel Kimberly A 6692 Hencoop Hollow Rd Ellicottville, NY 14731



\* For Fiscal Year 01/01/2017 to 12/31/2017

\* Warrant Date 01/01/2017

Bill No. Sequence No.

000551 906

Page No. 1 of 1

# MAKE CHECKS PAYABLE TO:

Betty Jane Horning, Collector Town of Mansfield 7691 Toad Hollow Rd Little Valley, NY 14755 716-938-9360 716-257-9288

#### TO PAY IN PERSON

Monday 9:30AM-3:30PM Thursday 5PM-8PM Saturday 9AM-1PM At Mansfield Town Hall 7691 Toad Hollow Rd

Lyford Joseph C Lyford Amy M 6685 Hencoop Hollow Rd Ellicottville, NY 14731

# SWIS S/B/L ADDRESS & LEGAL DESCRIPTION & CK DIGIT

46.003-1-37.2 046000

Address: 6685 Hencoop Hollow Rd

Town of: Mansfield Ellicottville Cent School:

NYS Tax & Finance School District Code:

161,600

100.00

161,600

210 - 1 Family Res Roll Sect. 1

Parcel Acreage: 20.10 Account No. 1018 **Bank Code** 017

**Estimated State Aid:** 

CNTY 21,300,484

TOWN 143,891

PROPERTY TAXPAYER'S BILL OF RIGHTS

The Total Assessed Value of this property is:

The Uniform Percentage of Value used to establish assessments in your municipality was: The assessor estimates the Full Market Value of this property as of July 1, 2015 was:

If you feel your assessment is too high, you have the right to seek a reduction in the future. For further information, please talk to your assessor or go to www.cattco.org/real\_property. Please note that the period for filing complaints on the above assessment has passed.

For more information, call your assessor at 716/307-3959

Value Tax Purpose Full Value Estimate Value Exemption Exemption Tax Purpose Full Value Estimate

PROPERTY TAXES <u>Taxing Purpose</u>	Total Tax Levy	% Change From <u>Prior Year</u>	Taxable Assessed Value or Units	Rates per \$1000 or per Unit	Tax Amount
County Tax - 2017	54,596,538	2.2	161,600.00	12.855235	2,077.41
Town Tax - 2017	609,801	10.4	161,600.00	5.099040	824.00
Evil Fire Protection TOTAL	24,291	0.0	161,600.00	.525293	84.89
If 65 or over, and this is your primar	ry residence, you may be				
eligible for a Sr. Citizen exemption.	You must apply by 3/1.				

Property description(s): 11 04 07

PENALTY SCHEDULE	Penalty/Interest	Amount	<u> 1 otal Due</u>
Due By: 01/31/2017	0.00	2,986.30	2,986.30
02/28/2017	29.86	2,986.30	3,016.16
03/31/2017	59.73	2,986.30	3,046.03

TOTAL TAXES DUE

\$2,986.30

Apply For Third Party Notification By: 11/01/2017

# CHECK BOX [ ] AND RETURN ENTIRE BILL FOR RECEIPT

Bill No. 000551 2017 TOWN & COUNTY TAXES 046000 46.003-1-37.2 RECEIVER'S STUB Mansfield Town of: Pay By: 01/31/2017 Bank Code 017 0.00 2,986.30 2,986.30 School: Ellicottville Cent 02/28/2017 29.86 2,986.30 3,016.16 Property Address: TOTAL TAXES DUE 6685 Hencoop Hollow Rd 03/31/2017 59.73 2,986.30 3,046.03 \$2,986.30

Lyford Joseph C Lyford Amy M 6685 Hencoop Hollow Rd Ellicottville, NY 14731



\* For Fiscal Year 01/01/2017 to 12/31/2017

\* Warrant Date 01/01/2017

Bill No. Sequence No.

000558

907

Page No. 1 of 1

#### MAKE CHECKS PAYABLE TO:

Betty Jane Horning, Collector Town of Mansfield 7691 Toad Hollow Rd Little Valley, NY 14755 716-938-9360 716-257-9288

#### TO PAY IN PERSON

Monday 9:30AM-3:30PM Thursday 5PM-8PM Saturday 9AM-1PM At Mansfield Town Hall 7691 Toad Hollow Rd

# SWIS S/B/L ADDRESS & LEGAL DESCRIPTION & CK DIGIT

55.001-2-4.1 046000 Address: 7096 Nys Rte 242 Town of: Mansfield Ellicottville Cent School:

NYS Tax & Finance School District Code:

210 - 1 Family Res Roll Sect. 1

Parcel Acreage: Account No. 0323

1.14

**Bank Code** 017

CNTY 21,300,484 **Estimated State Aid:** 180,000

100.00

180,000

TOWN 143,891

PROPERTY TAXPAYER'S BILL OF RIGHTS

PO Box 492

Mahonev Geri Anne

Ellicottville, NY 14731

The Total Assessed Value of this property is:

The Uniform Percentage of Value used to establish assessments in your municipality was: The assessor estimates the Full Market Value of this property as of July 1, 2015 was:

If you feel your assessment is too high, you have the right to seek a reduction in the future. For further information, please talk to your assessor or go to www.cattco.org/real\_property. Please note that the period for filing complaints on the above assessment has passed.

Value Tax Purpose Full Value Estimate Value Exemption Exemption Tax Purpose Full Value Estimate

PROPERTY TAXES		% Change From	Taxable Assessed Value or Units	Rates per \$1000	
Taxing Purpose	Total Tax Levy	Prior Year		or per Unit	Tax Amount
County Tax - 2017	54,596,538	2.2	180,000.00	12.855235	2,313.94
Town Tax - 2017	609,801	10.4	180,000.00	5.099040	917.83
Evil Fire Protection TOTAL	24,291	0.0	180,000.00	.525293	94.55
If 65 or over, and this is your prin	nary residence, you may be				
eligible for a Sr. Citizen exemption. You must apply by 3/1.					
For more information, call your a	ssessor at 716/307-3959				

Property description(s): 02 04 07

Penaity/Interest	<u>Amount</u>	<u> 1 otai Due</u>
0.00	3,326.32	3,326.32
33.26	3,326.32	3,359.58
66.53	3,326.32	3,392.85
	<b>0.00</b> 33.26	0.00     3,326.32       33.26     3,326.32

TOTAL TAXES DUE

\$3,326.32

Apply For Third Party Notification By: 11/01/2017

### CHECK BOX [ ] AND RETURN ENTIRE BILL FOR RECEIPT

Bill No. 000558 2017 TOWN & COUNTY TAXES 046000 55.001-2-4.1 RECEIVER'S STUB Mansfield Town of: Pay By: 01/31/2017 Bank Code 017 0.00 3,326,32 3,326,32 School: Ellicottville Cent 02/28/2017 33.26 3,326.32 3,359.58 Property Address: TOTAL TAXES DUE 7096 Nys Rte 242 03/31/2017 66.53 3,326.32 3,392.85 \$3,326.32

Mahoney Geri Anne PO Box 492 Ellicottville, NY 14731



\* For Fiscal Year 01/01/2017 to 12/31/2017

\* Warrant Date 01/01/2017

Bill No. Sequence No.

000563

Page No.

908 1 of 1

# MAKE CHECKS PAYABLE TO:

Betty Jane Horning, Collector Town of Mansfield 7691 Toad Hollow Rd Little Valley, NY 14755 716-938-9360 716-257-9288

#### TO PAY IN PERSON

Monday 9:30AM-3:30PM Thursday 5PM-8PM Saturday 9AM-1PM At Mansfield Town Hall 7691 Toad Hollow Rd

# SWIS S/B/L ADDRESS & LEGAL DESCRIPTION & CK DIGIT

54.001-3-7.1 046000

Address: 6228 Kahler Hill Rd

Town of: Mansfield Catt-LV Central School:

NYS Tax & Finance School District Code:

102,000

100.00

102,000

210 - 1 Family Res Roll Sect. 1

Parcel Acreage: 6.90 Account No. 0403 **Bank Code** 017

**Estimated State Aid:** 

CNTY 21,300,484

TOWN 143,891

PROPERTY TAXPAYER'S BILL OF RIGHTS

Manka David V

Manka David A 6228 Kahler Hill Rd

Little Valley, NY 14755

The Total Assessed Value of this property is:

For more information, call your assessor at 716/307-3959

The Uniform Percentage of Value used to establish assessments in your municipality was:

The assessor estimates the Full Market Value of this property as of July 1, 2015 was:

If you feel your assessment is too high, you have the right to seek a reduction in the future. For further information, please talk to your assessor or go to www.cattco.org/real\_property. Please note that the period for filing complaints on the above assessment has passed.

Full Value Estimate Value Tax Purpose Exemption Value Tax Purpose Exemption Full Value Estimate Aged C/t/s 51,000 COUNTY 51,000 Aged C/t/s 51.000 TOWN 51,000

PROPERTY TAXES		% Change From	Taxable Assessed Value or Units	Rates per \$1000	
Taxing Purpose	Total Tax Levy	Prior Year	Tunus 1255esseu Vuite 62 Cinus	or per Unit	Tax Amount
County Tax - 2017	54,596,538	2.2	51,000.00	12.855235	655.62
Town Tax - 2017	609,801	10.4	51,000.00	5.099040	260.05
L.v. Fire Protection TOT	TAL 21,500	0.0	102,000.00	.696210	71.01
If 65 or over, and this is you	r primary residence, you may be				
eligible for a Sr. Citizen exe	emption. You must apply by 3/1.				

Property description(s): 49 04 07

Penalty/Interest	<u>Amount</u>	Total Due
0.00	986.68	986.68
9.87	986.68	996.55
19.73	986.68	1,006.41
	<b>0.00</b> 9.87	9.87 986.68

TOTAL TAXES DUE

\$986.68

Apply For Third Party Notification By: 11/01/2017

# CHECK BOX [ ] AND RETURN ENTIRE BILL FOR RECEIPT

Bill No. 000563 2017 TOWN & COUNTY TAXES 046000 54.001-3-7.1 RECEIVER'S STUB Mansfield Town of: Pay By: 01/31/2017 Bank Code 017 0.00 986.68 986.68 School: Catt-LV Central 02/28/2017 9.87 986.68 996.55 Property Address: 6228 Kahler Hill Rd TOTAL TAXES DUE 03/31/2017 19.73 986.68 1,006.41 \$986.68

Manka David V Manka David A 6228 Kahler Hill Rd Little Valley, NY 14755



\* For Fiscal Year 01/01/2017 to 12/31/2017

\* Warrant Date 01/01/2017

Bill No. Sequence No.

000579 909

Page No. 1 of 1

Roll Sect. 1

### MAKE CHECKS PAYABLE TO:

Betty Jane Horning, Collector Town of Mansfield 7691 Toad Hollow Rd Little Valley, NY 14755 716-938-9360 716-257-9288

#### TO PAY IN PERSON

Monday 9:30AM-3:30PM Thursday 5PM-8PM Saturday 9AM-1PM At Mansfield Town Hall 7691 Toad Hollow Rd

# SWIS S/B/L ADDRESS & LEGAL DESCRIPTION & CK DIGIT

54.002-1-40.2 046000

Address: 6081 Dublin Hollow Rd

Town of: Mansfield Catt-LV Central School:

NYS Tax & Finance School District Code:

210 - 1 Family Res Parcel Acreage: 1.65 1059

Account No. **Bank Code** 017

**Estimated State Aid:** 

CNTY 21,300,484

TOWN 143,891

PROPERTY TAXPAYER'S BILL OF RIGHTS

Martin Kerri

Martin Brenden L

6081 Dublin Rd

Salamanca, NY 14779

The Total Assessed Value of this property is:

For more information, call your assessor at 716/307-3959

110,000 The Uniform Percentage of Value used to establish assessments in your municipality was: 100.00 The assessor estimates the Full Market Value of this property as of July 1, 2015 was: 110,000

If you feel your assessment is too high, you have the right to seek a reduction in the future. For further information, please talk to your assessor or go to www.cattco.org/real\_property. Please note that the period for filing complaints on the above assessment has passed.

Value Tax Purpose Full Value Estimate Value Exemption Exemption Tax Purpose Full Value Estimate

PROPERTY TAXES			% Change From	Taxable Assessed Value or Units	Rates per \$1000	
Taxing Purpose		Total Tax Levy	Prior Year		or per Unit	Tax Amount
County Tax - 2017		54,596,538	2.2	110,000.00	12.855235	1,414.08
Town Tax - 2017		609,801	10.4	110,000.00	5.099040	560.89
L.v. Fire Protection	TOTAL	21,500	0.0	110,000.00	.696210	76.58
If 65 or over, and this is your primary residence, you may be						
eligible for a Sr. Citizen exemption. You must apply by 3/1.						

Property description(s): 33 04 07

Penaity/Interest	Amount	<u> 1 otal Due</u>
0.00	2,051.55	2,051.55
20.52	2,051.55	2,072.07
41.03	2,051.55	2,092.58
	<b>0.00</b> 20.52	0.00         2,051.55           20.52         2,051.55

TOTAL TAXES DUE

\$2,051.55

Apply For Third Party Notification By: 11/01/2017

### CHECK BOX [ ] AND RETURN ENTIRE BILL FOR RECEIPT

Bill No. 000579 2017 TOWN & COUNTY TAXES 046000 54.002-1-40.2 RECEIVER'S STUB Mansfield Town of: Pay By: 01/31/2017 Bank Code 017 0.00 2.051.55 2.051.55 School: Catt-LV Central 02/28/2017 20.52 2,051.55 2,072.07 Property Address: 6081 Dublin Hollow Rd TOTAL TAXES DUE 03/31/2017 41.03 2,051.55 2,092.58 \$2,051.55

Martin Brenden L Martin Kerri 6081 Dublin Rd Salamanca, NY 14779



\* For Fiscal Year 01/01/2017 to 12/31/2017

\* Warrant Date 01/01/2017

Bill No. Sequence No.

000595 910

Page No. 1 of 1

### MAKE CHECKS PAYABLE TO:

Betty Jane Horning, Collector Town of Mansfield 7691 Toad Hollow Rd Little Valley, NY 14755 716-938-9360 716-257-9288

#### TO PAY IN PERSON

Monday 9:30AM-3:30PM Thursday 5PM-8PM Saturday 9AM-1PM At Mansfield Town Hall 7691 Toad Hollow Rd

# SWIS S/B/L ADDRESS & LEGAL DESCRIPTION & CK DIGIT

046000 36.020-1-7

**Address:** 7656 California Hill Rd

Town of: Mansfield School: Catt-LV Central

NYS Tax & Finance School District Code:

62,000

100.00

62,000

210 - 1 Family Res **Roll Sect.** 1 **Parcel Dimensions:** 107.00 X 160.00

**Account No.** 0053 **Bank Code** 017

Estimated State Aid:

CNTY 21,300,484

TOWN 143,891

PROPERTY TAXPAYER'S BILL OF RIGHTS

Mcandrew Maureen J

7656 California Hill Rd Little Valley, NY 14755

The Total Assessed Value of this property is:

For more information, call your assessor at 716/307-3959

The **Uniform Percentage of Value** used to establish assessments in your municipality was:

The assessor estimates the **Full Market Value** of this property **as of July 1, 2015 was:** 

If you feel your assessment is too high, you have the right to seek a reduction in the future. For further information, please talk to your assessor or go to www.cattco.org/real\_property. Please note that the period for filing complaints on the above assessment has passed.

Exemption Value Tax Purpose Full Value Estimate Exemption Value Tax Purpose Full Value Estimate

PROPERTY TAXES Taxing Purpose		Total Tax Levy	% Change From <u>Prior Year</u>	<b>Taxable Assessed Value or Units</b>	Rates per \$1000 or per Unit	Tax Amount
County Tax - 2017		54,596,538	2.2	62,000.00	12.855235	797.02
•		<i>'</i>		•		
Town Tax - 2017		609,801	10.4	62,000.00	5.099040	316.14
Fire	TOTAL	55,000	1.0	62,000.00	1.249200	77.45
If 65 or over, and this is your primary residence, you may be						
eligible for a Sr. Citizen exemption. You must apply by 3/1.						

Property description(s): 39 04 07

Penaity/Interest	Amount	<u> 1 otai Due</u>
0.00	1,190.61	1,190.61
11.91	1,190.61	1,202.52
23.81	1,190.61	1,214.42
	<b>0.00</b> 11.91	11.91 1,190.61

TOTAL TAXES DUE

\$1,190.61

Apply For Third Party Notification By: 11/01/2017

Taxes paid by \_\_\_\_\_CA CF

# CHECK BOX [ ] AND RETURN ENTIRE BILL FOR RECEIPT

Bill No. 000595 2017 TOWN & COUNTY TAXES 046000 RECEIVER'S STUB 36.020-1-7 Mansfield Town of: Pay By: 01/31/2017 Bank Code 017 0.00 1.190.61 1.190.61 School: Catt-LV Central 02/28/2017 11.91 1,190.61 1,202.52 Property Address: 7656 California Hill Rd TOTAL TAXES DUE 1,190.61 1,214.42 03/31/2017 23.81 \$1,190.61

Mcandrew Maureen J 7656 California Hill Rd Little Valley, NY 14755



\* For Fiscal Year 01/01/2017 to 12/31/2017

\* Warrant Date 01/01/2017

Bill No. Sequence No.

000600 911

Page No.

1 of 1

#### MAKE CHECKS PAYABLE TO:

Betty Jane Horning, Collector Town of Mansfield 7691 Toad Hollow Rd Little Valley, NY 14755 716-938-9360 716-257-9288

#### TO PAY IN PERSON

Monday 9:30AM-3:30PM Thursday 5PM-8PM Saturday 9AM-1PM At Mansfield Town Hall 7691 Toad Hollow Rd

McCracken Robert W 7720 Erdman Hill Rd Little Valley, NY 14755

# SWIS S/B/L ADDRESS & LEGAL DESCRIPTION & CK DIGIT

37.003-1-63 046000

Address: 7720 Erdman Hill Rd

Town of: Mansfield Ellicottville Cent School:

NYS Tax & Finance School District Code:

78,000

210 - 1 Family Res Roll Sect. 1

Parcel Acreage: 1.23 Account No. 0218 **Bank Code** 017

**Estimated State Aid:** 

CNTY 21,300,484

TOWN 143,891

PROPERTY TAXPAYER'S BILL OF RIGHTS

The Total Assessed Value of this property is:

For more information, call your assessor at 716/307-3959

The Uniform Percentage of Value used to establish assessments in your municipality was: 100.00 The assessor estimates the Full Market Value of this property as of July 1, 2015 was: 78,000

If you feel your assessment is too high, you have the right to seek a reduction in the future. For further information, please talk to your assessor or go to www.cattco.org/real\_property. Please note that the period for filing complaints on the above assessment has passed.

Value Tax Purpose Full Value Estimate Value Exemption Exemption Tax Purpose Full Value Estimate

PROPERTY TAXE Taxing Purpose	<u>ES</u>	<u>Total Tax Levy</u>	% Change From <u>Prior Year</u>	Taxable Assessed Value or Units	Rates per \$1000 or per Unit	Tax Amount
County Tax - 2017		54,596,538	2.2	78,000.00	12.855235	1,002.71
Town Tax - 2017		609,801	10.4	78,000.00	5.099040	397.73
Fire	TOTAL	55,000	1.0	78,000.00	1.249200	97.44
If 65 or over, and this is your primary residence, you may be						
eligible for a Sr. Citizen exemption. You must apply by 3/1.						

Property description(s): 23 04 07 L/u William-Florence PENALTY SCHEDULE Penalty/Interest Amount **Total Due** Due By: 01/31/2017 0.00 1,497.88 1,497.88 02/28/2017 14.98 1,497.88 1,512.86 03/31/2017 29.96 1,497.88 1,527.84

TOTAL TAXES DUE

\$1,497.88

Apply For Third Party Notification By: 11/01/2017

### CHECK BOX [ ] AND RETURN ENTIRE BILL FOR RECEIPT

Bill No. 000600 2017 TOWN & COUNTY TAXES 046000 RECEIVER'S STUB 37.003-1-63 Mansfield Town of: Pay By: 01/31/2017 Bank Code 017 0.00 1,497.88 1,497.88 School: Ellicottville Cent 02/28/2017 14.98 1,497.88 1,512.86 Property Address: 7720 Erdman Hill Rd TOTAL TAXES DUE 03/31/2017 29.96 1,497.88 1,527.84 \$1,497.88

McCracken Robert W 7720 Erdman Hill Rd Little Valley, NY 14755



\* For Fiscal Year 01/01/2017 to 12/31/2017

\* Warrant Date 01/01/2017

Bill No. Sequence No.

000609 912

Page No.

1 of 1

# MAKE CHECKS PAYABLE TO:

Betty Jane Horning, Collector Town of Mansfield 7691 Toad Hollow Rd Little Valley, NY 14755 716-938-9360 716-257-9288

#### TO PAY IN PERSON

Monday 9:30AM-3:30PM Thursday 5PM-8PM Saturday 9AM-1PM At Mansfield Town Hall 7691 Toad Hollow Rd

# SWIS S/B/L ADDRESS & LEGAL DESCRIPTION & CK DIGIT

46.003-1-21.11 046000 Address: 6590 Plum Creek Rd

Town of: Mansfield Ellicottville Cent School:

NYS Tax & Finance School District Code:

210 - 1 Family Res Roll Sect. 1 **Parcel Dimensions:** 330.00 X 0.00

Account No. 0616 **Bank Code** 017

CNTY 21,300,484 **Estimated State Aid:** 

329,000

100.00

329,000

TOWN 143,891

PROPERTY TAXPAYER'S BILL OF RIGHTS

McFadden William P

76 Summerdale Ln Eden, NY 14057

The Total Assessed Value of this property is:

The Uniform Percentage of Value used to establish assessments in your municipality was: The assessor estimates the Full Market Value of this property as of July 1, 2015 was:

If you feel your assessment is too high, you have the right to seek a reduction in the future. For further information, please talk to your assessor or go to www.cattco.org/real\_property. Please note that the period for filing complaints

on the above assessment has passed. Value Tax Purpose Full Value Estimate Value Exemption Exemption Tax Purpose Full Value Estimate

PROPERTY TAXES	<u> </u>		% Change From	Taxable Assessed Value or Units	Rates per \$1000	
Taxing Purpose		Total Tax Levy	Prior Year	Tunus Tabbesseu Vuide 62 Cinus	or per Unit	Tax Amount
County Tax - 2017		54,596,538	2.2	329,000.00	12.855235	4,229.37
Town Tax - 2017		609,801	10.4	329,000.00	5.099040	1,677.58
<b>Evil Fire Protection</b>	TOTAL	24,291	0.0	329,000.00	.525293	172.82
If 65 or over, and this is your primary residence, you may be						
eligible for a Sr. Citizen exemption. You must apply by 3/1.						

Property description(s): 03 04 07 Lot 25 Plum Creek N

For more information, call your assessor at 716/307-3959

PENALTY SCHEDULE Penalty/Interest Amount Due By: 01/31/2017 0.00 6,079.77 02/28/2017 6,079.77 60.80 03/31/2017 121.60 6,079.77

TOTAL TAXES DUE

\$6,079.77

000609

\$6,079.77

Apply For Third Party Notification By: 11/01/2017

#### CHECK BOX [ ] AND RETURN ENTIRE BILL FOR RECEIPT

Bill No. 2017 TOWN & COUNTY TAXES 046000 46.003-1-21.11 RECEIVER'S STUB Mansfield Town of: Pay By: 01/31/2017 Bank Code 017 0.00 6,079.77 6.079.77 School: Ellicottville Cent 02/28/2017 60.80 6,079.77 6,140.57 Property Address: 6590 Plum Creek Rd TOTAL TAXES DUE 03/31/2017 121.60 6,079.77 6,201.37

**Total Due** 

6.079.77

6,140.57

6,201.37

McFadden William P 76 Summerdale Ln Eden, NY 14057



\* For Fiscal Year 01/01/2017 to 12/31/2017

\* Warrant Date 01/01/2017

Bill No. Sequence No.

000612 913

Page No.

1 of 1

#### MAKE CHECKS PAYABLE TO:

Betty Jane Horning, Collector Town of Mansfield 7691 Toad Hollow Rd Little Valley, NY 14755 716-938-9360 716-257-9288

#### TO PAY IN PERSON

Monday 9:30AM-3:30PM Thursday 5PM-8PM Saturday 9AM-1PM At Mansfield Town Hall 7691 Toad Hollow Rd

McKale Christian K McKale-Cook Janenne M 7064 Hinman Hollow Rd Ellicottville, NY 14731

# SWIS S/B/L ADDRESS & LEGAL DESCRIPTION & CK DIGIT

37.003-1-28 046000

Address: 7633 Tough Row Hill Rd

Town of: Mansfield Ellicottville Cent School:

NYS Tax & Finance School District Code:

185,600

100.00

185,600

240 - Rural res Roll Sect. 1

Parcel Acreage: 154.85 Account No. 0283 **Bank Code** 017

**Estimated State Aid:** 

CNTY 21,300,484

TOWN 143,891

PROPERTY TAXPAYER'S BILL OF RIGHTS

The Total Assessed Value of this property is:

For more information, call your assessor at 716/307-3959

The Uniform Percentage of Value used to establish assessments in your municipality was: The assessor estimates the Full Market Value of this property as of July 1, 2015 was:

If you feel your assessment is too high, you have the right to seek a reduction in the future. For further information, please talk to your assessor or go to www.cattco.org/real\_property. Please note that the period for filing complaints on the above assessment has passed.

Value Tax Purpose Full Value Estimate Value Exemption Exemption Tax Purpose Full Value Estimate

PROPERTY TAXE Taxing Purpose	<u>ES</u>	Total Tax Levy	% Change From <u>Prior Year</u>	<b>Taxable Assessed Value or Units</b>	Rates per \$1000 or per Unit	Tax Amount
County Tax - 2017		54,596,538	2.2	185,600.00	12.855235	2,385.93
Town Tax - 2017		609,801	10.4	185,600.00	5.099040	946.38
Fire	TOTAL	55,000	1.0	185,600.00	1.249200	231.85
If 65 or over, and this is your primary residence, you may be						
eligible for a Sr. Citi	izen exemption	You must apply by 3/1.				

Property description(s): 07 04 07

PENALTY SCHEDULE	Penalty/Interest	<u>Amount</u>	Total Due
Due By: 01/31/2017	0.00	3,564.16	3,564.16
02/28/2017	35.64	3,564.16	3,599.80
03/31/2017	71.28	3,564.16	3,635.44

TOTAL TAXES DUE

\$3,564.16

Apply For Third Party Notification By: 11/01/2017

### CHECK BOX [ ] AND RETURN ENTIRE BILL FOR RECEIPT

Bill No. 000612 2017 TOWN & COUNTY TAXES 046000 RECEIVER'S STUB 37.003-1-28 Mansfield Town of: Pay By: 01/31/2017 Bank Code 017 0.00 3,564.16 3,564.16 School: Ellicottville Cent 02/28/2017 35.64 3,564.16 3,599.80 Property Address: 7633 Tough Row Hill Rd TOTAL TAXES DUE 03/31/2017 71.28 3,564.16 3,635.44 \$3,564.16

McKale Christian K McKale-Cook Janenne M 7064 Hinman Hollow Rd Ellicottville, NY 14731



\* For Fiscal Year 01/01/2017 to 12/31/2017

MAKE CHECKS PAYABLE TO:

\* Warrant Date 01/01/2017

Bill No. Sequence No. Page No.

CNTY 21,300,484

TOWN 143,891

000613 914

1 of 1

#### TO PAY IN PERSON

Betty Jane Horning, Collector Town of Mansfield 7691 Toad Hollow Rd Little Valley, NY 14755 716-938-9360 716-257-9288

Monday 9:30AM-3:30PM Thursday 5PM-8PM Saturday 9AM-1PM At Mansfield Town Hall 7691 Toad Hollow Rd

Ellicottville Cent School: NYS Tax & Finance School District Code:

SWIS S/B/L ADDRESS & LEGAL DESCRIPTION & CK DIGIT

210 - 1 Family Res Roll Sect. 1

7064 Hinman Hollow Rd

Parcel Acreage: 0104

37.003-1-35

Mansfield

046000

Address:

Town of:

13.77

Account No. **Bank Code** 017

**Estimated State Aid:** 

PROPERTY TAXPAYER'S BILL OF RIGHTS

McKale Christian K

7064 Hinman Hollow Rd Ellicottville, NY 14731

The Total Assessed Value of this property is:

120,000 The Uniform Percentage of Value used to establish assessments in your municipality was: 100.00 The assessor estimates the Full Market Value of this property as of July 1, 2015 was: 120,000

If you feel your assessment is too high, you have the right to seek a reduction in the future. For further information, please talk to your assessor or go to www.cattco.org/real\_property. Please note that the period for filing complaints

on the above assessment has passed.

For more information, call your assessor at 716/307-3959

Value Tax Purpose Full Value Estimate Value Exemption Exemption Tax Purpose Full Value Estimate

PROPERTY TAX	<u>ŒS</u>		% Change From	Taxable Assessed Value or Units	Rates per \$1000	
Taxing Purpose		Total Tax Levy	Prior Year		<u>or per Unit</u>	Tax Amount
County Tax - 2017		54,596,538	2.2	120,000.00	12.855235	1,542.63
Town Tax - 2017		609,801	10.4	120,000.00	5.099040	611.88
Fire	TOTAL	55,000	1.0	120,000.00	1.249200	149.90
If 65 or over, and this is your primary residence, you may be						
eligible for a Sr. Citizen exemption. You must apply by 3/1						

Property description(s): 07 04 07

Penaity/Interest	Amount	<u> 1 otai Due</u>
0.00	2,304.41	2,304.41
23.04	2,304.41	2,327.45
46.09	2,304.41	2,350.50
	<b>0.00</b> 23.04	0.00         2,304.41           23.04         2,304.41

TOTAL TAXES DUE

\$2,304.41

Apply For Third Party Notification By: 11/01/2017

#### CHECK BOX [ ] AND RETURN ENTIRE BILL FOR RECEIPT

Bill No. 000613 2017 TOWN & COUNTY TAXES 046000 RECEIVER'S STUB 37.003-1-35 Mansfield Town of: Pay By: 01/31/2017 Bank Code 017 0.00 2.304.41 2,304,41 School: Ellicottville Cent 02/28/2017 23.04 2,304.41 2,327.45 Property Address: 7064 Hinman Hollow Rd TOTAL TAXES DUE 46.09 2,304.41 2,350.50 03/31/2017 \$2,304.41

McKale Christian K 7064 Hinman Hollow Rd Ellicottville, NY 14731



\* For Fiscal Year 01/01/2017 to 12/31/2017

\* Warrant Date 01/01/2017

Bill No. Sequence No.

000617 915

Page No. 915 Page No. 1 of 1

# MAKE CHECKS PAYABLE TO:

Betty Jane Horning, Collector Town of Mansfield 7691 Toad Hollow Rd Little Valley, NY 14755 716-938-9360 716-257-9288

#### TO PAY IN PERSON

Monday 9:30AM-3:30PM Thursday 5PM-8PM Saturday 9AM-1PM At Mansfield Town Hall 7691 Toad Hollow Rd

Town of: Mansfield
School: Catt-LV Central

54.002-1-24.7

41 Dublin Hills

046000

Address:

NYS Tax & Finance School District Code: 210 - 1 Family Res Roll S

SWIS S/B/L ADDRESS & LEGAL DESCRIPTION & CK DIGIT

Roll Sect. 1

Parcel Acreage: 6.05 Account No. 0984 Bank Code 017

**Estimated State Aid:** 

CNTY 21,300,484 TOWN 143,891

TO CNI

173,900

100.00

173,900

PROPERTY TAXPAYER'S BILL OF RIGHTS

Meagher James P

Meagher Alison K 36 Grosvenor Rd

Tonawanda, NY 14223

The Total Assessed Value of this property is:

The **Uniform Percentage of Value** used to establish assessments in your municipality was:

The assessor estimates the **Full Market Value** of this property **as of July 1, 2015 was:** 

If you feel your assessment is too high, you have the right to seek a reduction in the future. For further information, please talk to your assessor or go to www.cattco.org/real\_property. Please note that the period for filing complaints

on the above assessment has passed.

For more information, call your assessor at 716/307-3959

Exemption Value Tax Purpose Full Value Estimate Exemption Value Tax Purpose Full Value Estimate

PROPERTY TAXES		% Change From	Taxable Assessed Value or Units	Rates per \$1000		
Taxing Purpose	Total Tax Lev	<u>Prior Year</u>		or per Unit	Tax Amount	
County Tax - 2017	54,596,53	8 2.2	173,900.00	12.855235	2,235.53	
Town Tax - 2017	609,80	1 10.4	173,900.00	5.099040	886.72	
L.v. Fire Protection To	OTAL 21,50	0.0	173,900.00	.696210	121.07	
If 65 or over, and this is your primary residence, you may be						
eligible for a Sr. Citizen exemption. You must apply by 3/1.						

Property description(s): 25 04 07

PENALTY SCHEDULE	renaity/interest	Amount	Total Due
Due By: 01/31/2017	0.00	3,243.32	3,243.32
02/28/2017	32.43	3,243.32	3,275.75
03/31/2017	64.87	3,243.32	3,308.19

TOTAL TAXES DUE

\$3,243.32

Apply For Third Party Notification By: 11/01/2017

Taxes paid by \_\_\_\_\_CA CI

### CHECK BOX [ ] AND RETURN ENTIRE BILL FOR RECEIPT

Bill No. 000617 2017 TOWN & COUNTY TAXES 046000 54.002-1-24.7 RECEIVER'S STUB Mansfield Town of: Pay By: 01/31/2017 Bank Code 017 0.00 3,243,32 3,243,32 School: Catt-LV Central 02/28/2017 32.43 3,243.32 3,275.75 Property Address: 41 Dublin Hills TOTAL TAXES DUE 03/31/2017 64.87 3,243.32 3,308.19 \$3,243.32

Meagher James P Meagher Alison K 36 Grosvenor Rd Tonawanda, NY 14223



\* For Fiscal Year 01/01/2017 to 12/31/2017

\* Warrant Date 01/01/2017

Bill No. Sequence No.

000627 916

Page No. 916

#### **MAKE CHECKS PAYABLE TO:**

Betty Jane Horning, Collector Town of Mansfield 7691 Toad Hollow Rd Little Valley, NY 14755 716-938-9360 716-257-9288

#### TO PAY IN PERSON

Monday 9:30AM-3:30PM Thursday 5PM-8PM Saturday 9AM-1PM At Mansfield Town Hall 7691 Toad Hollow Rd

# SWIS S/B/L ADDRESS & LEGAL DESCRIPTION & CK DIGIT

046000 46.003-1-40.2Address: 7349 Watson RdTown of: MansfieldSchool: Ellicottville Cent

NYS Tax & Finance School District Code:

215,000

100.00

215,000

210 - 1 Family Res Roll Sect. 1 Parcel Acreage: 5.15

Account No. 0866
Bank Code 017

**Estimated State Aid:** 

CNTY 21,300,484

TOWN 143,891

PROPERTY TAXPAYER'S BILL OF RIGHTS

372 Arden St. Columbus, OH 43214

Mever Trust Susan S

The Total Assessed Value of this property is:

The **Uniform Percentage of Value** used to establish assessments in your municipality was:

The assessor estimates the **Full Market Value** of this property **as of July 1, 2015 was:** 

If you feel your assessment is too high, you have the right to seek a reduction in the future. For further information, please talk to your assessor or go to www.cattco.org/real\_property. Please note that the period for filing complaints

on the above assessment has passed.

For more information, call your assessor at 716/307-3959

<u>Exemption</u> <u>Value Tax Purpose</u> <u>Full Value Estimate</u> <u>Exemption</u> <u>Value Tax Purpose</u> <u>Full Value Estimate</u>

PROPERTY TAXES			% Change From	Taxable Assessed Value or Units	Rates per \$1000	
Taxing Purpose		Total Tax Levy	Prior Year	Tunus Tabbesseu Vuide 62 Cinus	or per Unit	Tax Amount
County Tax - 2017		54,596,538	2.2	215,000.00	12.855235	2,763.88
Town Tax - 2017		609,801	10.4	215,000.00	5.099040	1,096.29
<b>Evil Fire Protection</b>	TOTAL	24,291	0.0	215,000.00	.525293	112.94
If 65 or over, and this i	is your prima	ry residence, you may be				
eligible for a Sr. Citize	n exemption.	You must apply by 3/1.				

Property description(s): 11 04 07

Penaity/Interest	Amount	<u> 1 otal Due</u>
0.00	3,973.11	3,973.11
39.73	3,973.11	4,012.84
79.46	3,973.11	4,052.57
	<b>0.00</b> 39.73	0.00     3,973.11       39.73     3,973.11

TOTAL TAXES DUE

\$3,973.11

Apply For Third Party Notification By: 11/01/2017

Taxes paid by \_\_\_\_\_CA CH

### CHECK BOX [ ] AND RETURN ENTIRE BILL FOR RECEIPT

Bill No. 000627 2017 TOWN & COUNTY TAXES 046000 46.003-1-40.2 RECEIVER'S STUB Mansfield Town of: Pay By: 01/31/2017 Bank Code 017 0.00 3.973.11 3.973.11 School: Ellicottville Cent 02/28/2017 39.73 3,973.11 4,012.84 Property Address: 7349 Watson Rd TOTAL TAXES DUE 03/31/2017 79.46 3,973.11 4,052.57 \$3,973.11

Meyer Trust Susan S 372 Arden St. Columbus, OH 43214



\* For Fiscal Year 01/01/2017 to 12/31/2017

\* Warrant Date 01/01/2017

Bill No. Sequence No.

000631 917

Page No. 917

# MAKE CHECKS PAYABLE TO:

Betty Jane Horning, Collector Town of Mansfield 7691 Toad Hollow Rd Little Valley, NY 14755 716-938-9360 716-257-9288

#### TO PAY IN PERSON

Monday 9:30AM-3:30PM Thursday 5PM-8PM Saturday 9AM-1PM At Mansfield Town Hall 7691 Toad Hollow Rd

# SWIS S/B/L ADDRESS & LEGAL DESCRIPTION & CK DIGIT

046000 45.004-1-5.2

Address: 8175 Meacham Hill Rd

**Town of:** Mansfield **School:** Ellicottville Cent

NYS Tax & Finance School District Code:

148,600

100.00

148,600

210 - 1 Family Res Roll Sect. 1

Parcel Acreage: 9.65 Account No. 0802 Bank Code 017

**Estimated State Aid:** 

CNTY 21,300,484

TOWN 143,891

# PROPERTY TAXPAYER'S BILL OF RIGHTS

Miller James Sr

8175 Meacham Hill Rd

Salamanca, NY 14779

Miller Patrici

The Total Assessed Value of this property is:

The **Uniform Percentage of Value** used to establish assessments in your municipality was:

The assessor estimates the **Full Market Value** of this property **as of July 1, 2015 was:** 

If you feel your assessment is too high, you have the right to seek a reduction in the future. For further information, please talk to your assessor or go to www.cattco.org/real\_property. Please note that the period for filing complaints

on the above assessment has passed.

For more information, call your assessor at 716/307-3959

<u>Exemption</u> <u>Value Tax Purpose</u> <u>Full Value Estimate</u> <u>Exemption</u> <u>Value Tax Purpose</u> <u>Full Value Estimate</u>

PROPERTY TAXES	<u>S</u>		% Change From	Taxable Assessed Value or Units	Rates per \$1000	
Taxing Purpose		Total Tax Levy	Prior Year		or per Unit	Tax Amount
County Tax - 2017		54,596,538	2.2	148,600.00	12.855235	1,910.29
Town Tax - 2017		609,801	10.4	148,600.00	5.099040	757.72
Fire	TOTAL	55,000	1.0	148,600.00	1.249200	185.63
If 65 or over, and this is your primary residence, you may be						
eligible for a Sr. Citiz	en exemption.	You must apply by 3/1.				

Property description(s): 44 04 07

Ff 635 00

53.64
82.18
10.71
;

TOTAL TAXES DUE

\$2,853.64

000631

Apply For Third Party Notification By: 11/01/2017

8175 Meacham Hill Rd

Taxes paid by \_\_\_\_\_CA CH

### CHECK BOX [ ] AND RETURN ENTIRE BILL FOR RECEIPT

Town of: Mansfield RECEIVER'S STUB
School: Ellicottville Cent Pay By: 01/31/2017 0.00 2,8

 Pay By:
 01/31/2017
 0.00
 2,853.64
 2,853.64

 02/28/2017
 28.54
 2,853.64
 2,882.18

 03/31/2017
 57.07
 2,853.64
 2,910.71

TOTAL TAXES DUE \$2,853.64

Bank Code 017

046000 45.004-1-5.2

Bill No.

Miller James Sr Miller Patrici 8175 Meacham Hill Rd Salamanca, NY 14779

Property Address:



\* For Fiscal Year 01/01/2017 to 12/31/2017

\* Warrant Date 01/01/2017

Bill No. Sequence No.

000651

Page No.

918 1 of 1

#### MAKE CHECKS PAYABLE TO:

Betty Jane Horning, Collector Town of Mansfield 7691 Toad Hollow Rd Little Valley, NY 14755 716-938-9360 716-257-9288

#### TO PAY IN PERSON

Monday 9:30AM-3:30PM Thursday 5PM-8PM Saturday 9AM-1PM At Mansfield Town Hall 7691 Toad Hollow Rd

Moss Linda L PO Box 805

Ellicottville, NY 14731

# SWIS S/B/L ADDRESS & LEGAL DESCRIPTION & CK DIGIT

37.003-1-27.1 046000

Address: Tough Row Hill Rd

Town of: Mansfield Ellicottville Cent School:

NYS Tax & Finance School District Code:

188,600

100.00

188,600

280 - Res Multiple Roll Sect. 1

Parcel Acreage: 16.05 Account No. 0317 **Bank Code** 017

**Estimated State Aid:** 

CNTY 21,300,484

TOWN 143,891

PROPERTY TAXPAYER'S BILL OF RIGHTS

The Total Assessed Value of this property is:

The Uniform Percentage of Value used to establish assessments in your municipality was: The assessor estimates the Full Market Value of this property as of July 1, 2015 was:

If you feel your assessment is too high, you have the right to seek a reduction in the future. For further information, please talk to your assessor or go to www.cattco.org/real\_property. Please note that the period for filing complaints

on the above assessment has passed.

For more information, call your assessor at 716/307-3959

Value Tax Purpose Full Value Estimate Value Exemption Exemption Tax Purpose Full Value Estimate

PROPERTY TAXE	<u>S</u>		% Change From	Taxable Assessed Value or Units	Rates per \$1000	
Taxing Purpose		Total Tax Levy	Prior Year		or per Unit	Tax Amount
County Tax - 2017		54,596,538	2.2	188,600.00	12.855235	2,424.50
Town Tax - 2017		609,801	10.4	188,600.00	5.099040	961.68
Fire	TOTAL	55,000	1.0	188,600.00	1.249200	235.60
If 65 or over, and this	s is your prima	ry residence, you may be				
eligible for a Sr. Citiz	zen exemption.	You must apply by 3/1.				

Property description(s): 8 4 7

Penaity/Interest	Amount	<u> 1 otai Due</u>
0.00	3,621.78	3,621.78
36.22	3,621.78	3,658.00
72.44	3,621.78	3,694.22
	<b>0.00</b> 36.22	0.00     3,621.78       36.22     3,621.78

TOTAL TAXES DUE

\$3,621.78

Apply For Third Party Notification By: 11/01/2017

### CHECK BOX [ ] AND RETURN ENTIRE BILL FOR RECEIPT

Bill No. 000651 2017 TOWN & COUNTY TAXES 046000 37.003-1-27.1 RECEIVER'S STUB Mansfield Town of: Pay By: 01/31/2017 Bank Code 017 0.00 3.621.78 3,621.78 School: Ellicottville Cent 02/28/2017 36.22 3,621.78 3,658.00 Property Address: Tough Row Hill Rd TOTAL TAXES DUE 03/31/2017 72.44 3,694.22 3.621.78 \$3,621.78

Moss Linda L PO Box 805 Ellicottville, NY 14731



\* For Fiscal Year 01/01/2017 to 12/31/2017

\* Warrant Date 01/01/2017

Bill No. Sequence No.

000659 919

Page No. 919
1 of 1

#### MAKE CHECKS PAYABLE TO:

Betty Jane Horning, Collector Town of Mansfield 7691 Toad Hollow Rd Little Valley, NY 14755 716-938-9360 716-257-9288

#### TO PAY IN PERSON

Monday 9:30AM-3:30PM Thursday 5PM-8PM Saturday 9AM-1PM At Mansfield Town Hall 7691 Toad Hollow Rd

Neumann Gary H 921 Lakeshore Rd E Port Colborne, Ont, Canada L3B 3V6

# SWIS S/B/L ADDRESS & LEGAL DESCRIPTION & CK DIGIT

046000 55.001-1-16.4

Address: 7533 Dublin Hollow Rd

**Town of:** Mansfield **School:** Ellicottville Cent

**NYS Tax & Finance School District Code:** 

227,500

100.00

227,500

210 - 1 Family Res Roll Sect. 1
Parcel Acreage: 1.60

Parcel Acreage: 1584
Account No. 0584
Bank Code 017

**Estimated State Aid:** 

CNTY 21,300,484

TOWN 143,891

PROPERTY TAXPAYER'S BILL OF RIGHTS

The Total Assessed Value of this property is:

For more information, call your assessor at 716/307-3959

The **Uniform Percentage of Value** used to establish assessments in your municipality was:

The assessor estimates the **Full Market Value** of this property **as of July 1, 2015 was:** 

If you feel your assessment is too high, you have the right to seek a reduction in the future. For further information, please talk to your assessor or go to www.cattco.org/real\_property. Please note that the period for filing complaints on the above assessment has passed.

Exemption Value Tax Purpose Full Value Estimate Exemption Value Tax Purpose Full Value Estimate

PROPERTY TAXES			% Change From	Taxable Assessed Value or Units	Rates per \$1000		
Taxing Purpose		Total Tax Levy	Prior Year		or per Unit	Tax Amount	
County Tax - 2017		54,596,538	2.2	227,500.00	12.855235	2,924.57	
Town Tax - 2017		609,801	10.4	227,500.00	5.099040	1,160.03	
L.v. Fire Protection	TOTAL	21,500	0.0	227,500.00	.696210	158.39	
If 65 or over, and this is your primary residence, you may be							
eligible for a Sr. Citizen	n exemption.	You must apply by 3/1.					

Property description(s): 17 04 07

PENALTY SCHEDULE	Penalty/Interest	<u>Amount</u>	Total Due
Due By: 01/31/2017	0.00	4,242.99	4,242.99
02/28/2017	42.43	4,242.99	4,285.42
03/31/2017	84.86	4,242.99	4,327.85

TOTAL TAXES DUE

\$4,242.99

Apply For Third Party Notification By: 11/01/2017

Taxes paid by\_\_\_\_\_

CHECK BOX [ ] AND RETURN ENTIRE BILL FOR RECEIPT

Bill No. 000659 2017 TOWN & COUNTY TAXES 046000 55.001-1-16.4 RECEIVER'S STUB Mansfield Town of: Pay By: 01/31/2017 Bank Code 017 0.00 4,242,99 4,242,99 School: Ellicottville Cent 02/28/2017 42.43 4,242.99 4,285.42 Property Address: 7533 Dublin Hollow Rd TOTAL TAXES DUE 4,327.85 03/31/2017 84.86 4.242.99 \$4,242.99

Neumann Gary H 921 Lakeshore Rd E Port Colborne, Ont, Canada L3B 3V6



\* For Fiscal Year 01/01/2017 to 12/31/2017

Bill No. Sequence No.

000704 920

Page No.

1 of 1

MAKE CHECKS PAYABLE TO:

\* Warrant Date 01/01/2017

Betty Jane Horning, Collector Town of Mansfield 7691 Toad Hollow Rd Little Valley, NY 14755 716-938-9360 716-257-9288

#### TO PAY IN PERSON

Monday 9:30AM-3:30PM Thursday 5PM-8PM Saturday 9AM-1PM At Mansfield Town Hall 7691 Toad Hollow Rd

Perks Brenda L 7079 California Hill Rd Salamanca, NY 14779

# SWIS S/B/L ADDRESS & LEGAL DESCRIPTION & CK DIGIT

45.002-1-35 046000

Address: 7079 California Hill Rd

Town of: Mansfield Ellicottville Cent School:

NYS Tax & Finance School District Code:

118,000

100.00

118,000

240 - Rural res Roll Sect. 1

Parcel Acreage: 18.55 Account No. 0361 **Bank Code** 017

**Estimated State Aid:** 

CNTY 21,300,484

TOWN 143,891

PROPERTY TAXPAYER'S BILL OF RIGHTS

The Total Assessed Value of this property is:

The Uniform Percentage of Value used to establish assessments in your municipality was: The assessor estimates the Full Market Value of this property as of July 1, 2015 was:

If you feel your assessment is too high, you have the right to seek a reduction in the future. For further information, please talk to your assessor or go to www.cattco.org/real\_property. Please note that the period for filing complaints

on the above assessment has passed.

For more information, call your assessor at 716/307-3959

Exemption	Value	Tax Purpose	Full Value Estimate	Exemption	Value	Tax Purpose	Full Value Estimate
Exchiption	v aruc	Tux Turpose	I dii value Estillate	Excliption	v aruc	Tax Turpose	Tull value Estillate

PROPERTY TAXES	<u>S</u>		% Change From	Taxable Assessed Value or Units	Rates per \$1000	
<b>Taxing Purpose</b>		Total Tax Levy	Prior Year		or per Unit	Tax Amount
County Tax - 2017		54,596,538	2.2	118,000.00	12.855235	1,516.92
Town Tax - 2017		609,801	10.4	118,000.00	5.099040	601.69
Fire	TOTAL	55,000	1.0	118,000.00	1.249200	147.41
If 65 or over, and this	is your prima	ry residence, you may be				
eligible for a Sr. Citiz	en exemption.	You must apply by 3/1.				

Property description(s): 37 04 07

Penalty/Interest	<u>Amount</u>	Total Due
0.00	2,266.02	2,266.02
22.66	2,266.02	2,288.68
45.32	2,266.02	2,311.34
	<b>0.00</b> 22.66	0.00     2,266.02       22.66     2,266.02

TOTAL TAXES DUE

\$2,266.02

Apply For Third Party Notification By: 11/01/2017

# CHECK BOX [ ] AND RETURN ENTIRE BILL FOR RECEIPT

Bill No. 000704 2017 TOWN & COUNTY TAXES 046000 RECEIVER'S STUB 45.002-1-35 Mansfield Town of: Pay By: 01/31/2017 Bank Code 017 0.00 2,266.02 2,266.02 School: Ellicottville Cent 02/28/2017 22.66 2,266.02 2,288.68 Property Address: 7079 California Hill Rd TOTAL TAXES DUE 45.32 2,266.02 2,311.34 03/31/2017 \$2,266.02

Perks Brenda L 7079 California Hill Rd Salamanca, NY 14779



\* For Fiscal Year 01/01/2017 to 12/31/2017

\* Warrant Date 01/01/2017

Bill No. Sequence No.

000753 921

Page No.

1 of 1

# MAKE CHECKS PAYABLE TO:

Betty Jane Horning, Collector Town of Mansfield 7691 Toad Hollow Rd Little Valley, NY 14755 716-938-9360 716-257-9288

#### TO PAY IN PERSON

Monday 9:30AM-3:30PM Thursday 5PM-8PM Saturday 9AM-1PM At Mansfield Town Hall 7691 Toad Hollow Rd

Rushwin Suzette Rushwin David 7498 Barse Road Mansfield, NY 14755

# SWIS S/B/L ADDRESS & LEGAL DESCRIPTION & CK DIGIT

45.002-1-15 046000 Address: 7498 Barse Rd Town of: Mansfield Catt-LV Central School:

NYS Tax & Finance School District Code:

260 - Seasonal res Roll Sect. 1

Parcel Acreage: 25.39 Account No. 0451 **Bank Code** 017

**Estimated State Aid:** 

CNTY 21,300,484

TOWN 143,891

### PROPERTY TAXPAYER'S BILL OF RIGHTS

The Total Assessed Value of this property is:

110,000 The Uniform Percentage of Value used to establish assessments in your municipality was: 100.00 The assessor estimates the Full Market Value of this property as of July 1, 2015 was: 110,000

If you feel your assessment is too high, you have the right to seek a reduction in the future. For further information, please talk to your assessor or go to www.cattco.org/real\_property. Please note that the period for filing complaints

on the above assessment has passed.

<b>Exemption</b>	<u>Value</u>	Tax Purpose	Full Value Estimate	<b>Exemption</b>	Value	Tax Purpose	Full Value Estimate
------------------	--------------	-------------	---------------------	------------------	-------	-------------	---------------------

PROPERTY TAXE Taxing Purpose	<u>S</u>	Total Tax Levy	% Change From <u>Prior Year</u>	Taxable Assessed Value or Units	Rates per \$1000 or per Unit	Tax Amount
County Tax - 2017		54,596,538	2.2	110,000.00	12.855235	1,414.08
Town Tax - 2017		609,801	10.4	110,000.00	5.099040	560.89
Fire	TOTAL	55,000	1.0	110,000.00	1.249200	137.41
If 65 or over, and this is your primary residence, you may be						
eligible for a Sr. Citizen exemption. You must apply by 3/1.						
For more information, call your assessor at 716/307-3959						

Property description(s): 30 04 07

PENALTY SCHEDULE	Penalty/Interest	<u>Amount</u>	Total Due	TO
Due By: 01/31/2017	0.00	2,112.38	2,112.38	TO
02/28/2017	21.12	2,112.38	2,133.50	
03/31/2017	42.25	2,112.38	2,154.63	

TAL TAXES DUE

\$2,112.38

Apply For Third Party Notification By: 11/01/2017

# CHECK BOX [ ] AND RETURN ENTIRE BILL FOR RECEIPT

Bill No. 000753 2017 TOWN & COUNTY TAXES 046000 RECEIVER'S STUB 45.002-1-15 Mansfield Town of: Pay By: 01/31/2017 Bank Code 017 0.00 2.112.38 2.112.38 School: Catt-LV Central 02/28/2017 21.12 2,112.38 2,133.50 Property Address: 7498 Barse Rd TOTAL TAXES DUE 03/31/2017 42.25 2,154.63 2.112.38 \$2,112.38

Rushwin Suzette Rushwin David 7498 Barse Road Mansfield, NY 14755



\* For Fiscal Year 01/01/2017 to 12/31/2017

\* Warrant Date 01/01/2017

Bill No. Sequence No. Page No.

000764 922

1 of 1

Roll Sect. 1

SWIS S/B/L ADDRESS & LEGAL DESCRIPTION & CK DIGIT

MAKE CHECKS PAYABLE TO:

Betty Jane Horning, Collector Town of Mansfield 7691 Toad Hollow Rd Little Valley, NY 14755 716-938-9360 716-257-9288

TO PAY IN PERSON

Monday 9:30AM-3:30PM Thursday 5PM-8PM Saturday 9AM-1PM At Mansfield Town Hall 7691 Toad Hollow Rd

Sawyer Codv Clees Pamela

7377 Barse Rd Little Valley, NY 14755

45.002-1-10 046000

Address: 7377 Barse Rd Town of: Mansfield Catt-LV Central School:

NYS Tax & Finance School District Code:

210 - 1 Family Res

Parcel Acreage: 5.45 0015

90,000

Account No. **Bank Code** 017

**Estimated State Aid:** 

CNTY 21,300,484

TOWN 143,891

PROPERTY TAXPAYER'S BILL OF RIGHTS

The Total Assessed Value of this property is:

The Uniform Percentage of Value used to establish assessments in your municipality was: 100.00 The assessor estimates the Full Market Value of this property as of July 1, 2015 was: 90,000

If you feel your assessment is too high, you have the right to seek a reduction in the future. For further information, please talk to your assessor or go to www.cattco.org/real\_property. Please note that the period for filing complaints

on the above assessment has passed.

For more information, call your assessor at 716/307-3959

Value Tax Purpose Full Value Estimate Value Exemption Exemption Tax Purpose Full Value Estimate

PROPERTY TAXE	<u>S</u>		% Change From	Taxable Assessed Value or Units	Rates per \$1000	
Taxing Purpose		Total Tax Levy	Prior Year	Tunus 1255esseu Vuite 02 emis	or per Unit	Tax Amount
County Tax - 2017		54,596,538	2.2	90,000.00	12.855235	1,156.97
Town Tax - 2017		609,801	10.4	90,000.00	5.099040	458.91
Fire	TOTAL	55,000	1.0	90,000.00	1.249200	112.43
If 65 or over, and this is your primary residence, you may be						
eligible for a Sr. Citizen exemption. You must apply by 3/1.						

Property description(s): 30 04 07

enaity/interest	Amount	Total Due
0.00	1,728.31	1,728.31
17.28	1,728.31	1,745.59
34.57	1,728.31	1,762.88
	<b>0.00</b> 17.28	17.28 1,728.31

TOTAL TAXES DUE

\$1,728.31

Apply For Third Party Notification By: 11/01/2017

Catt-LV Central

7377 Barse Rd

### CHECK BOX [ ] AND RETURN ENTIRE BILL FOR RECEIPT

2017 TOWN & COUNTY TAXES RECEIVER'S STUB Mansfield

Pay By: 01/31/2017 0.00 1,728.31 1,728.31 02/28/2017 17.28 1,728.31 03/31/2017 34.57 1,728.31

1,745.59 1,762.88

Bill No.

046000

Bank Code 017 TOTAL TAXES DUE

\$1,728.31

000764

45.002-1-10

Sawyer Cody Clees Pamela 7377 Barse Rd Little Valley, NY 14755

Town of:

School:

Property Address:



\* For Fiscal Year 01/01/2017 to 12/31/2017

\* Warrant Date 01/01/2017

Bill No. Sequence No.

000783 923 1 of 1

Page No.

### MAKE CHECKS PAYABLE TO:

Betty Jane Horning, Collector Town of Mansfield 7691 Toad Hollow Rd Little Valley, NY 14755 716-938-9360 716-257-9288

#### TO PAY IN PERSON

Monday 9:30AM-3:30PM Thursday 5PM-8PM Saturday 9AM-1PM At Mansfield Town Hall 7691 Toad Hollow Rd

# SWIS S/B/L ADDRESS & LEGAL DESCRIPTION & CK DIGIT

046000 46.001-1-29

**Address:** 7602 Hollister Hill Rd

**Town of:** Mansfield **School:** Ellicottville Cent

NYS Tax & Finance School District Code:

109,000

260 - Seasonal res Roll Sect. 1

Parcel Acreage: 1.11 Account No. 0214 Bank Code 017

**Estimated State Aid:** 

CNTY 21,300,484

TOWN 143,891

PROPERTY TAXPAYER'S BILL OF RIGHTS

Sciarrino Wendy

7602 Hollister Hill Rd Little Valley, NY 14755

The Total Assessed Value of this property is:

The **Uniform Percentage of Value** used to establish assessments in your municipality was: 100.00
The assessor estimates the **Full Market Value** of this property **as of July 1, 2015 was:** 109,000

If you feel your assessment is too high, you have the right to seek a reduction in the future. For further information, please talk to your assessor or go to www.cattco.org/real\_property. Please note that the period for filing complaints

on the above assessment has passed.

For more information, call your assessor at 716/307-3959

<u>Exemption</u> <u>Value Tax Purpose</u> <u>Full Value Estimate</u> <u>Exemption</u> <u>Value Tax Purpose</u> <u>Full Value Estimate</u>

PROPERTY TAXES Taxing Purpose		Total Tax Levy	% Change From Prior Year	<b>Taxable Assessed Value or Units</b>	Rates per \$1000 or per Unit	Tax Amount
Turning Turpose		<u> </u>	11101 1011		or per critic	
County Tax - 2017		54,596,538	2.2	109,000.00	12.855235	1,401.22
Town Tax - 2017		609,801	10.4	109,000.00	5.099040	555.80
Fire	TOTAL	55,000	1.0	109,000.00	1.249200	136.16
If 65 or over, and this is your primary residence, you may be						
eligible for a Sr. Citizen exemption. You must apply by 3/1.						

Property description(s): 22 04 07

Penaity/Interest	Amount	<u> 1 otai Due</u>
0.00	2,093.18	2,093.18
20.93	2,093.18	2,114.11
41.86	2,093.18	2,135.04
	<b>0.00</b> 20.93	0.00     2,093.18       20.93     2,093.18

TOTAL TAXES DUE

\$2,093.18

Apply For Third Party Notification By: 11/01/2017

Taxes paid by \_\_\_\_\_CA CH

### CHECK BOX [ ] AND RETURN ENTIRE BILL FOR RECEIPT

Bill No. 000783 2017 TOWN & COUNTY TAXES 046000 RECEIVER'S STUB 46.001-1-29 Mansfield Town of: Pay By: 01/31/2017 Bank Code 017 0.00 2.093.18 2.093.18 School: Ellicottville Cent 02/28/2017 20.93 2,093.18 2,114.11 Property Address: 7602 Hollister Hill Rd TOTAL TAXES DUE 41.86 2,093.18 2,135.04 03/31/2017 \$2,093.18

Sciarrino Wendy 7602 Hollister Hill Rd Little Valley, NY 14755



\* For Fiscal Year 01/01/2017 to 12/31/2017

\* Warrant Date 01/01/2017

Bill No. Sequence No.

000794 924

Page No. 924 Page No. 1 of 1

#### **MAKE CHECKS PAYABLE TO:**

Betty Jane Horning, Collector Town of Mansfield 7691 Toad Hollow Rd Little Valley, NY 14755 716-938-9360 716-257-9288

#### TO PAY IN PERSON

Monday 9:30AM-3:30PM Thursday 5PM-8PM Saturday 9AM-1PM At Mansfield Town Hall 7691 Toad Hollow Rd

Shantler Thomas Shantler Diane 320 Reist St

Williamsville, NY 14221

# SWIS S/B/L ADDRESS & LEGAL DESCRIPTION & CK DIGIT

046000 46.001-1-21.2

Address: 7140 Ellicottville-Maples Rd

**Town of:** Mansfield **School:** Ellicottville Cent

NYS Tax & Finance School District Code:

97,300

100.00

97,300

270 - Mfg housing Roll Sect. 1

Parcel Acreage: 1.20 Account No. 0737 Bank Code 017

**Estimated State Aid:** 

CNTY 21,300,484

TOWN 143,891

PROPERTY TAXPAYER'S BILL OF RIGHTS
The Total Assessed Value of this property is:

For more information, call your assessor at 716/307-3959

The Uniform Percentage of Value used to establish assessments in your municipality was:
The assessor estimates the Full Market Value of this property as of July 1, 2015 was:

If you feel your assessment is too high, you have the right to seek a reduction in the future. For further information, please talk to your assessor or go to www.cattco.org/real\_property. Please note that the period for filing complaints on the above assessment has passed.

Exemption Value Tax Purpose Full Value Estimate Exemption Value Tax Purpose Full Value Estimate

PROPERTY TAXES	<u>S</u>		% Change From	Taxable Assessed Value or Units	Rates per \$1000	
Taxing Purpose		Total Tax Levy	Prior Year	Tulium 1 1 1 1 1 1 1 1 1 1 1 1 1 1 1 1 1 1 1	or per Unit	Tax Amount
County Tax - 2017		54,596,538	2.2	97,300.00	12.855235	1,250.81
Town Tax - 2017		609,801	10.4	97,300.00	5.099040	496.14
Fire	TOTAL	55,000	1.0	97,300.00	1.249200	121.55
If 65 or over, and this is your primary residence, you may be						
eligible for a Sr. Citizen exemption. You must apply by 3/1.						

Property description(s): 13 04 07

PENALTY SCHEDULE	renaity/interest	Amount	Total Due
Due By: 01/31/2017	0.00	1,868.50	1,868.50
02/28/2017	18.69	1,868.50	1,887.19
03/31/2017	37.37	1,868.50	1,905.87

TOTAL TAXES DUE

\$1,868.50

Apply For Third Party Notification By: 11/01/2017

Taxes paid by \_\_\_\_\_CA CF

### CHECK BOX [ ] AND RETURN ENTIRE BILL FOR RECEIPT

Bill No. 000794 2017 TOWN & COUNTY TAXES 046000 46.001-1-21.2 RECEIVER'S STUB Mansfield Town of: Pay By: 01/31/2017 Bank Code 017 0.00 1.868.50 1.868.50 School: Ellicottville Cent 02/28/2017 18.69 1,868.50 1,887.19 Property Address: TOTAL TAXES DUE 7140 Ellicottville-Maples Rd 03/31/2017 37.37 1,868.50 1,905.87 \$1,868.50

Shantler Thomas Shantler Diane 320 Reist St Williamsville, NY 14221



\* For Fiscal Year 01/01/2017 to 12/31/2017

Sieminski Jon

PROPERTY TAXPAYER'S BILL OF RIGHTS

For more information, call your assessor at 716/307-3959

Sieminski Islay 7385 Toad Hollow Rd

Little Valley, NY 14755

\* Warrant Date 01/01/2017

Bill No. Sequence No. Page No. 000797 925

925 1 of 1

Roll Sect. 1

#### MAKE CHECKS PAYABLE TO: TO PAY IN PERSON

Betty Jane Horning, Collector Town of Mansfield 7691 Toad Hollow Rd Little Valley, NY 14755 716-938-9360 716-257-9288 Monday 9:30AM-3:30PM Thursday 5PM-8PM Saturday 9AM-1PM At Mansfield Town Hall 7691 Toad Hollow Rd

School: Catt-LV Central
NYS Tax & Finance School District Code:

45.002-1-3.1

Mansfield

046000

Address:

Town of:

SWIS S/B/L ADDRESS & LEGAL DESCRIPTION & CK DIGIT

7385 Toad Hollow Rd

Parcel Acreage: 62.75 Account No. 0242

Account No. 0242 Bank Code 017

240 - Rural res

Estimated State Aid: CNTY 21,300,484
TOWN 143,891

91.900 TOWN 143,891

The Total Assessed Value of this property is:

91,900
The Uniform Percentage of Value used to establish assessments in your municipality was:

100.00
The assessor estimates the Full Market Value of this property as of July 1, 2015 was:

91,900

If you feel your assessment is too high, you have the right to seek a reduction in the future. For further information, please talk to your assessor or go to www.cattco.org/real\_property. Please note that the period for filing complaints on the above assessment has passed.

**Exemption** Value Tax Purpose Full Value Estimate **Exemption** Value Tax Purpose Full Value Estimate

PROPERTY TA Taxing Purpose		Total Tax Levy	% Change From <u>Prior Year</u>	Taxable Assessed Value or Units	Rates per \$1000 or per Unit	Tax Amount
County Tax - 201	7	54,596,538	2.2	91,900.00	12.855235	1,181.40
Town Tax - 2017		609,801	10.4	91,900.00	5.099040	468.60
Fire	TOTAL	55,000	1.0	91,900.00	1.249200	114.80
If 65 or over, and this is your primary residence, you may be						
eligible for a Sr. Citizen exemption. You must apply by 3/1.						

Property description(s): 46 04 07

PENALTY SCHEDULE	Penaity/Interest	<u>Amount</u>	Total Due
Due By: 01/31/2017	0.00	1,764.80	1,764.80
02/28/2017	17.65	1,764.80	1,782.45
03/31/2017	35.30	1,764.80	1,800.10

TOTAL TAXES DUE

\$1,764.80

Apply For Third Party Notification By: 11/01/2017

Taxes paid by \_\_\_\_\_CA CH

#### CHECK BOX [ ] AND RETURN ENTIRE BILL FOR RECEIPT

Bill No. 000797 2017 TOWN & COUNTY TAXES 046000 45.002-1-3.1 RECEIVER'S STUB Mansfield Town of: Pay By: 01/31/2017 Bank Code 017 0.00 1.764.80 1.764.80 School: Catt-LV Central 02/28/2017 17.65 1,764.80 1,782.45 Property Address: 7385 Toad Hollow Rd TOTAL TAXES DUE 03/31/2017 35.30 1,764.80 1,800.10 \$1,764.80

Sieminski Jon Sieminski Islay 7385 Toad Hollow Rd Little Valley, NY 14755



\* For Fiscal Year 01/01/2017 to 12/31/2017

\* Warrant Date 01/01/2017

Bill No. Sequence No.

000803 926

Page No.

926 1 of 1

### MAKE CHECKS PAYABLE TO:

Betty Jane Horning, Collector Town of Mansfield 7691 Toad Hollow Rd Little Valley, NY 14755 716-938-9360 716-257-9288

#### TO PAY IN PERSON

Monday 9:30AM-3:30PM Thursday 5PM-8PM Saturday 9AM-1PM At Mansfield Town Hall 7691 Toad Hollow Rd

# SWIS S/B/L ADDRESS & LEGAL DESCRIPTION & CK DIGIT

046000 54.002-1-1

Address: 8221 Skinner Rd (Off)

Town of: Mansfield School: Catt-LV Central

**NYS Tax & Finance School District Code:** 

172,600

100.00

240 - Rural res Roll Sect. 1

Parcel Acreage: 100.00 Account No. 0374 Bank Code 017

**Estimated State Aid:** 

CNTY 21,300,484

TOWN 143,891

PROPERTY TAXPAYER'S BILL OF RIGHTS

Skinner Bruce

Skinner Burma J 8221 Skinner Rd

Salamanca, NY 14779

The Total Assessed Value of this property is:

The **Uniform Percentage of Value** used to establish assessments in your municipality was:

The assessor estimates the **Full Market Value** of this property **as of July 1, 2015 was:** 

The assessor estimates the **Full Market Value** of this property **as of July 1, 2015 was:** 172,600

If you feel your assessment is too high, you have the right to seek a reduction in the future. For further information, please talk to your assessor or go to www.cattco.org/real\_property. Please note that the period for filing complaints

on the above assessment has passed.

<u>Exemption</u>	Value Tax Purpose Full Value Estimate	<u>Exemption</u>	Value Tax Purpose Full Value Estimate
Vet Com Ct	20,000 COUNTY/TOWN 20,000	Vet Dis Ct	40,000 COUNTY/TOWN 40,000

PROPERTY TAXES		% Change From	Taxable Assessed Value or Units	Rates per \$1000		
Taxing Purpose	Total Tax Levy	Prior Year		or per Unit	Tax Amount	
County Tax - 2017	54,596,538	2.2	112,600.00	12.855235	1,447.50	
Town Tax - 2017	609,801	10.4	112,600.00	5.099040	574.15	
L.v. Fire Protection TO	OTAL 21,500	0.0	172,600.00	.696210	120.17	
If 65 or over, and this is your primary residence, you may be						
eligible for a Sr. Citizen exemption. You must apply by 3/1.						
For more information, call your assessor at 716/307-3959						

Property description(s): 42 04 07

PENALTY SCHEDULE	Penalty/Interest	<b>Amount</b>	<b>Total Due</b>	TOTAL TAVECDUE
Due By: 01/31/2017	0.00	2,141.82	2,141.82	TOTAL TAXES DUE
02/28/2017	21.42	2,141.82	2,163.24	
03/31/2017	42.84	2,141.82	2,184.66	

\$2,141.82

Apply For Third Party Notification By: 11/01/2017

Taxes paid by \_\_\_\_\_CA CH

### CHECK BOX [ ] AND RETURN ENTIRE BILL FOR RECEIPT

		2017 TOWN &	COUNTY TA	AXES		Bill No.	000803
Town of:	Mansfield	RECEIVER	'S STUB			046000	54.002-1-1
School:	Catt-LV Central	Pay By: 01/31/2017	0.00	2,141.82	2,141.82	Bank Code	017
Property Address:	8221 Skinner Rd (Off)	02/28/2017	21.42	2,141.82	2,163.24	TOTAL T	AXES DUE
Troperty Fluctions.	0221 Skillier Ru (Oli)	03/31/2017	42.84	2,141.82	2,184.66		\$2 1/1 82

Skinner Bruce Skinner Burma J 8221 Skinner Rd Salamanca, NY 14779



\* For Fiscal Year 01/01/2017 to 12/31/2017

\* Warrant Date 01/01/2017

Bill No. Sequence No.

000818 927

Page No.

927 1 of 1

# MAKE CHECKS PAYABLE TO:

Betty Jane Horning, Collector Town of Mansfield 7691 Toad Hollow Rd Little Valley, NY 14755 716-938-9360 716-257-9288

#### TO PAY IN PERSON

Monday 9:30AM-3:30PM Thursday 5PM-8PM Saturday 9AM-1PM At Mansfield Town Hall 7691 Toad Hollow Rd

St John Wayne H St John Jane M 7561 Barse Rd Little Valley, NY 14755

# SWIS S/B/L ADDRESS & LEGAL DESCRIPTION & CK DIGIT

04600045.002-1-45.2Address:7561 Barse RdTown of:MansfieldSchool:Catt-LV Central

NYS Tax & Finance School District Code:

153,600

210 - 1 Family Res Roll Sect. 1
Parcel Acreage: 5.00

Account No. 1180
Bank Code 017

**Estimated State Aid:** 

CNTY 21,300,484

TOWN 143,891

PROPERTY TAXPAYER'S BILL OF RIGHTS

The Total Assessed Value of this property is:

For more information, call your assessor at 716/307-3959

The **Uniform Percentage of Value** used to establish assessments in your municipality was: 100.00

The assessor estimates the **Full Market Value** of this property **as of July 1, 2015 was:** 153,600

If you feel your assessment is too high, you have the right to seek a reduction in the future. For further information, please talk to your assessor or go to www.cattco.org/real\_property. Please note that the period for filing complaints on the above assessment has passed.

**Exemption** Value Tax Purpose Full Value Estimate **Exemption** Value Tax Purpose Full Value Estimate

PROPERTY TAXES <u>Taxing Purpose</u> <u>Total Tax I</u>			% Change From	Taxable Assessed Value or Units	Rates per \$1000				
		Total Tax Levy	Prior Year		or per Unit	Tax Amount			
County Tax - 20	17	54,596,538	2.2	153,600.00	12.855235	1,974.56			
Town Tax - 2017	7	609,801	10.4	153,600.00	5.099040	783.21			
Fire	TOTAL	55,000	1.0	153,600.00	1.249200	191.88			
If 65 or over, and	If 65 or over, and this is your primary residence, you may be								
eligible for a Sr.	Citizen exemption.	You must apply by 3/1.							

PENALTY SCHEDULE	Penalty/Interest	<b>Amount</b>	<b>Total Due</b>	TOTAL TAXES DUE
Due By: 01/31/2017	0.00	2,949.65	2,949.65	TOTAL TAXES DUE
02/28/2017	29.50	2,949.65	2,979.15	
03/31/2017	58 99	2 949 65	3 008 64	

\$2,949.65

Apply For Third Party Notification By: 11/01/2017

Taxes paid by\_\_\_\_\_

exes paid by \_\_\_\_\_CA CH

CHECK BOX [ ] AND RETURN ENTIRE BILL FOR RECEIPT

Bill No. 000818 2017 TOWN & COUNTY TAXES 046000 45.002-1-45.2 RECEIVER'S STUB Mansfield Town of: Pay By: 01/31/2017 Bank Code 017 0.00 2,949.65 2,949.65 School: Catt-LV Central 02/28/2017 29.50 2,949.65 2,979.15 Property Address: 7561 Barse Rd TOTAL TAXES DUE 03/31/2017 58.99 2,949.65 3,008.64 \$2,949.65

St John Wayne H St John Jane M 7561 Barse Rd Little Valley, NY 14755



\* For Fiscal Year 01/01/2017 to 12/31/2017

\* Warrant Date 01/01/2017

Bill No. Sequence No.

000826 928

Page No.

1 of 1

#### MAKE CHECKS PAYABLE TO:

Betty Jane Horning, Collector Town of Mansfield 7691 Toad Hollow Rd Little Valley, NY 14755 716-938-9360 716-257-9288

#### TO PAY IN PERSON

Monday 9:30AM-3:30PM Thursday 5PM-8PM Saturday 9AM-1PM At Mansfield Town Hall 7691 Toad Hollow Rd

# SWIS S/B/L ADDRESS & LEGAL DESCRIPTION & CK DIGIT

54.001-2-2.2 046000

Address: 6415 Toad Hollow Rd

Town of: Mansfield Catt-LV Central School:

NYS Tax & Finance School District Code:

210 - 1 Family Res Roll Sect. 1

Parcel Acreage: 246.75 Account No. 0793 **Bank Code** 017

**Estimated State Aid:** 

CNTY 21,300,484

TOWN 143,891

### PROPERTY TAXPAYER'S BILL OF RIGHTS

Steinbroner William P

Steinbroner Michelle K 6415 Toad Hollow Rd

Little Valley, NY 14755

The Total Assessed Value of this property is:

350,000 The Uniform Percentage of Value used to establish assessments in your municipality was: 100.00 The assessor estimates the Full Market Value of this property as of July 1, 2015 was: 350,000

If you feel your assessment is too high, you have the right to seek a reduction in the future. For further information, please talk to your assessor or go to www.cattco.org/real\_property. Please note that the period for filing complaints

on the above assessment has passed.

For more information, call your assessor at 716/307-3959

<b>Exemption</b>	<u>Value</u> <u>Tax Purpose</u> <u>Full Value Estimate</u>	<u>Exemption</u> <u>Val</u>	lue <u>Tax Purpose</u> <u>Full Value Estimate</u>
Vet Com Ct	20,000 COUNTY/TOWN 20,000	Ag Dist 5	5,495 CO/TOWN/SCH 5,495

PROPERTY TAXES		% Change From	Taxable Assessed Value or Units	Rates per \$1000			
Taxing Purpose		Total Tax Levy	Prior Year		or per Unit	Tax Amount	
County Tax - 2017		54,596,538	2.2	324,505.00	12.855235	4,171.59	
Town Tax - 2017		609,801	10.4	324,505.00	5.099040	1,654.66	
L.v. Fire Protection	TOTAL	21,500	0.0	350,000.00	.696210	243.67	
If 65 or over, and this is your primary residence, you may be							
eligible for a Sr. Citizen	exemption	You must apply by 3/1					

MAY BE SUBJECT TO PAYMENT UNDER AG DIST LAW UNTIL 2020

Property description(s): 66 04 07

Penalty/Interest	<u>Amount</u>	Total Due
0.00	6,069.92	6,069.92
60.70	6,069.92	6,130.62
121.40	6,069.92	6,191.32
	<b>0.00</b> 60.70	0.00         6,069.92           60.70         6,069.92

TOTAL TAXES DUE

\$6,069.92

000826

Apply For Third Party Notification By: 11/01/2017

### CHECK BOX [ ] AND RETURN ENTIRE BILL FOR RECEIPT

2017 TOWN & COUNTY TAXES RECEIVER'S STUB Mansfield Town of: Pay By: 01/31/2017 0.00 6.069.92 School: Catt-LV Central Property Address: 6415 Toad Hollow Rd

6.069.92 Bank Code 017 02/28/2017 60.70 6,069.92 6,130.62 121.40 6,069.92 6,191.32 03/31/2017

TOTAL TAXES DUE \$6,069.92

046000 54.001-2-2.2

Bill No.

Steinbroner William P Steinbroner Michelle K 6415 Toad Hollow Rd Little Valley, NY 14755



\* For Fiscal Year 01/01/2017 to 12/31/2017

\* Warrant Date 01/01/2017

Bill No. Sequence No.

000841

Page No.

929 1 of 1

#### MAKE CHECKS PAYABLE TO:

Betty Jane Horning, Collector Town of Mansfield 7691 Toad Hollow Rd Little Valley, NY 14755 716-938-9360 716-257-9288

#### TO PAY IN PERSON

Monday 9:30AM-3:30PM Thursday 5PM-8PM Saturday 9AM-1PM At Mansfield Town Hall 7691 Toad Hollow Rd

Szarzanowicz Thaddeus E Penque Michelle D 150 Beard Ave Buffalo, NY 14214

# SWIS S/B/L ADDRESS & LEGAL DESCRIPTION & CK DIGIT

55.001-1-15.3 046000 Address: 7447 Dublin Rd Town of: Mansfield Ellicottville Cent School:

NYS Tax & Finance School District Code:

210 - 1 Family Res Roll Sect. 1 Parcel Acreage: 9.50

555,000

100.00

555,000

Account No. 1135 **Bank Code** 017

**Estimated State Aid:** 

CNTY 21,300,484

TOWN 143,891

PROPERTY TAXPAYER'S BILL OF RIGHTS The Total Assessed Value of this property is:

For more information, call your assessor at 716/307-3959

The Uniform Percentage of Value used to establish assessments in your municipality was:

The assessor estimates the Full Market Value of this property as of July 1, 2015 was:

If you feel your assessment is too high, you have the right to seek a reduction in the future. For further information, please talk to your assessor or go to www.cattco.org/real\_property. Please note that the period for filing complaints on the above assessment has passed.

Value Tax Purpose Full Value Estimate Value Exemption Exemption Tax Purpose Full Value Estimate

PROPERTY TAXES <u>Taxing Purpose</u>	Total Tax Levy	% Change From <u>Prior Year</u>	<b>Taxable Assessed Value or Units</b>	Rates per \$1000 or per Unit	Tax Amount			
County Tax - 2017	54,596,538	2.2	555,000.00	12.855235	7,134.66			
Town Tax - 2017	609,801	10.4	555,000.00	5.099040	2,829.97			
L.v. Fire Protection TOTAL	21,500	0.0	555,000.00	.696210	386.40			
If 65 or over, and this is your primary residence, you may be								
eligible for a Sr. Citizen exemption	n. You must apply by 3/1.							

PENALTY SCHEDULE	Penalty/Interest	<b>Amount</b>	Total Due	TOTAL TAVECDUE	<b>¢1</b>
Due By: 01/31/2017	0.00	10,351.03	10,351.03	TOTAL TAXES DUE	<b>\$1</b>
02/28/2017	103.51	10,351.03	10,454.54		
03/31/2017	207.02	10,351.03	10,558.05		

10,351.03

Apply For Third Party Notification By: 11/01/2017

# CHECK BOX [ ] AND RETURN ENTIRE BILL FOR RECEIPT

Bill No. 000841 2017 TOWN & COUNTY TAXES 046000 55.001-1-15.3 RECEIVER'S STUB Mansfield Town of: Pay By: 01/31/2017 Bank Code 017 0.00 10,351.03 10,351.03 School: Ellicottville Cent 02/28/2017 103.51 10,351.03 10,454.54 Property Address: 7447 Dublin Rd TOTAL TAXES DUE 207.02 10,351.03 10,558.05 03/31/2017 \$10,351.03

Szarzanowicz Thaddeus E Penque Michelle D 150 Beard Ave Buffalo, NY 14214



\* For Fiscal Year 01/01/2017 to 12/31/2017

\* Warrant Date 01/01/2017

Bill No. Sequence No.

000847

Page No.

930 1 of 1

### MAKE CHECKS PAYABLE TO:

Betty Jane Horning, Collector Town of Mansfield 7691 Toad Hollow Rd Little Valley, NY 14755 716-938-9360 716-257-9288

#### TO PAY IN PERSON

Monday 9:30AM-3:30PM Thursday 5PM-8PM Saturday 9AM-1PM At Mansfield Town Hall 7691 Toad Hollow Rd

# SWIS S/B/L ADDRESS & LEGAL DESCRIPTION & CK DIGIT

45.002-1-2.9 046000

Address: 7258 Toad Hollow Rd

Town of: Mansfield Catt-LV Central School:

NYS Tax & Finance School District Code:

210 - 1 Family Res Roll Sect. 1

Parcel Acreage: 32.15 1048

Account No. **Bank Code** 017

**Estimated State Aid:** 

CNTY 21,300,484

TOWN 143,891

### PROPERTY TAXPAYER'S BILL OF RIGHTS

Tatlow Gerald E Jr

7258 Toad Hollow Rd Little Valley, NY 14755

The Total Assessed Value of this property is:

155.500 The Uniform Percentage of Value used to establish assessments in your municipality was: 100.00 The assessor estimates the Full Market Value of this property as of July 1, 2015 was: 155,500

If you feel your assessment is too high, you have the right to seek a reduction in the future. For further information, please talk to your assessor or go to www.cattco.org/real\_property. Please note that the period for filing complaints

on the above assessment has passed.

For more information, call your assessor at 716/307-3959

Value Exemption Value Tax Purpose Full Value Estimate Exemption Tax Purpose Full Value Estimate Ag Dist 8,609 CO/TOWN/SCH 8,609

PROPERTY TAXES Taxing Purpose Total Tax Levy		% Change From	Taxable Assessed Value or Units	Rates per \$1000			
		Total Tax Levy	Prior Year		or per Unit	Tax Amount	
County Tax - 2017		54,596,538	2.2	146,891.00	12.855235	1,888.32	
Town Tax - 2017		609,801	10.4	146,891.00	5.099040	749.00	
Fire	TOTAL	55,000	1.0	155,500.00	1.249200	194.25	
If 65 or over, and this is your primary residence, you may be							
eligible for a Sr. Citi	zen exemption	You must apply by 3/1					

MAY BE SUBJECT TO PAYMENT UNDER AG DIST LAW UNTIL 2020

Property description(s): 45/46 04 07 Ff 200.00 Kidney Rd Ff 410.00 Toad Hollow Rd

PENALTY SCHEDULE	Penalty/Interest	<u>Amount</u>	Total Due	TOTAL TAVECDIE
Due By: 01/31/2017	0.00	2,831.57	2,831.57	TOTAL TAXES DUE
02/28/2017	28.32	2,831.57	2,859.89	
03/31/2017	56.63	2.831.57	2.888.20	

\$2,831.57

Apply For Third Party Notification By: 11/01/2017

### CHECK BOX [ ] AND RETURN ENTIRE BILL FOR RECEIPT

Bill No. 000847 2017 TOWN & COUNTY TAXES 046000 45.002-1-2.9 RECEIVER'S STUB Mansfield Town of: Pay By: 01/31/2017 Bank Code 017 0.00 2.831.57 2.831.57 School: Catt-LV Central 02/28/2017 28.32 2,831.57 2,859.89 Property Address: TOTAL TAXES DUE 7258 Toad Hollow Rd 03/31/2017 2,831.57 2,888.20 56.63 \$2,831.57

Tatlow Gerald E Jr 7258 Toad Hollow Rd Little Valley, NY 14755



\* For Fiscal Year 01/01/2017 to 12/31/2017

\* Warrant Date 01/01/2017

Bill No. Sequence No.

000877

Page No.

931 1 of 1

# MAKE CHECKS PAYABLE TO:

Betty Jane Horning, Collector Town of Mansfield 7691 Toad Hollow Rd Little Valley, NY 14755 716-938-9360 716-257-9288

#### TO PAY IN PERSON

Monday 9:30AM-3:30PM Thursday 5PM-8PM Saturday 9AM-1PM At Mansfield Town Hall 7691 Toad Hollow Rd

Tocha Family Revocable Trust 6864 Sodum Rd

Little Valley, NY 14755

# SWIS S/B/L ADDRESS & LEGAL DESCRIPTION & CK DIGIT

45.003-1-10.2 046000 Address: 6864 Sodum Rd Town of: Mansfield Catt-LV Central School:

NYS Tax & Finance School District Code:

210 - 1 Family Res Roll Sect. 1

Parcel Acreage: 125.47 Account No. 1171

100.00

277,800

**Bank Code** 017

**Estimated State Aid:** 

CNTY 21,300,484

TOWN 143,891 277,800

PROPERTY TAXPAYER'S BILL OF RIGHTS

The Total Assessed Value of this property is: The Uniform Percentage of Value used to establish assessments in your municipality was:

The assessor estimates the Full Market Value of this property as of July 1, 2015 was:

If you feel your assessment is too high, you have the right to seek a reduction in the future. For further information, please talk to your assessor or go to www.cattco.org/real\_property. Please note that the period for filing complaints on the above assessment has passed.

<b>Exemption</b>	<u>Value</u> <u>Tax Purpose</u> I	Full Value Estimate	<u>Exemption</u>	Value	Tax Purpose	Full Value Estimate
Ag Bldg	52,500 CO/TOWN/SCH	52,500	Ag Dist	13,28	0 CO/TOWN/SCI	H 13,280

PROPERTY TAXES		% Change From	Taxable Assessed Value or Units	Rates per \$1000			
Taxing Purpose	Total Tax Levy			or per Unit	Tax Amount		
County Tax - 2017	54,596,53	8 2.2	212,020.00	12.855235	2,725.57		
Town Tax - 2017	609,80	1 10.4	212,020.00	5.099040	1,081.10		
L.v. Fire Protection 7	TOTAL 21,50	0.0	277,800.00	.696210	193.41		
If 65 or over, and this is	If 65 or over, and this is your primary residence, you may be						
eligible for a Sr. Citizen	eligible for a Sr. Citizen exemption. You must apply by 3/1.						
For more information, ca	all your assessor at 716/307-39	59					

MAY BE SUBJECT TO PAYMENT UNDER RPTL 483 UNTIL 2023

PENALTY SCHEDULE	Penalty/Interest	Amount	<b>Total Due</b>	TOTAL TAXES DUE	\$4,000.08
Due By: 01/31/2017	0.00	4,000.08	4,000.08	TOTAL TAXES DUE	\$4,000.08
02/28/2017	40.00	4,000.08	4,040.08		
03/31/2017	80.00	4 000 08	4.080.08		

Apply For Third Party Notification By: 11/01/2017

#### CHECK BOX [ ] AND RETURN ENTIRE BILL FOR RECEIPT

Bill No. 000877 2017 TOWN & COUNTY TAXES 046000 45.003-1-10.2 RECEIVER'S STUB Mansfield Town of: Pay By: 01/31/2017 Bank Code 017 0.00 4,000.08 4.000.08 School: Catt-LV Central 02/28/2017 40.00 4,000.08 4,040.08 Property Address: 6864 Sodum Rd TOTAL TAXES DUE 80.00 4,000.08 4,080.08 03/31/2017 \$4,000.08

Tocha Family Revocable Trust 6864 Sodum Rd Little Valley, NY 14755



\* For Fiscal Year 01/01/2017 to 12/31/2017

\* Warrant Date 01/01/2017

Bill No. Sequence No.

000879 932

Page No.

# 1 of 1

#### MAKE CHECKS PAYABLE TO:

Betty Jane Horning, Collector Town of Mansfield 7691 Toad Hollow Rd Little Valley, NY 14755 716-938-9360 716-257-9288

#### TO PAY IN PERSON

Monday 9:30AM-3:30PM Thursday 5PM-8PM Saturday 9AM-1PM At Mansfield Town Hall 7691 Toad Hollow Rd

Tomczak Kenneth J 6122 Dublin Hollow Rd Salamanca, NY 14779

# SWIS S/B/L ADDRESS & LEGAL DESCRIPTION & CK DIGIT

54.002-1-33 046000

Address: 6122 Dublin Hollow Rd

Town of: Mansfield Catt-LV Central School:

NYS Tax & Finance School District Code:

85,000

210 - 1 Family Res Roll Sect. 1

Parcel Acreage: 1.90 Account No. 0122 **Bank Code** 017

**Estimated State Aid:** 

CNTY 21,300,484

TOWN 143,891

PROPERTY TAXPAYER'S BILL OF RIGHTS

The Total Assessed Value of this property is:

The Uniform Percentage of Value used to establish assessments in your municipality was: 100.00 The assessor estimates the Full Market Value of this property as of July 1, 2015 was: 85,000

If you feel your assessment is too high, you have the right to seek a reduction in the future. For further information, please talk to your assessor or go to www.cattco.org/real\_property. Please note that the period for filing complaints

on the above assessment has passed.

For more information, call your assessor at 716/307-3959

Value Tax Purpose Full Value Estimate Value Exemption Exemption Tax Purpose Full Value Estimate

PROPERTY TAXES		% Change From	<b>Taxable Assessed Value or Units</b>	Rates per \$1000			
Taxing Purpose	Total Tax Levy	<u>Prior Year</u>		<u>or per Unit</u>	Tax Amount		
County Tax - 2017	54,596,538	2.2	85,000.00	12.855235	1,092.69		
Town Tax - 2017	609,801	10.4	85,000.00	5.099040	433.42		
L.v. Fire Protection TO	OTAL 21,500	0.0	85,000.00	.696210	59.18		
If 65 or over, and this is your primary residence, you may be							
eligible for a Sr. Citizen e	eligible for a Sr. Citizen exemption. You must apply by 3/1.						

Property description(s): 33 04 07

PENALTY SCHEDULE	renaity/interest	Amount	Total Due
Due By: 01/31/2017	0.00	1,585.29	1,585.29
02/28/2017	15.85	1,585.29	1,601.14
03/31/2017	31.71	1,585.29	1,617.00

TOTAL TAXES DUE

\$1,585.29

Apply For Third Party Notification By: 11/01/2017

### CHECK BOX [ ] AND RETURN ENTIRE BILL FOR RECEIPT

Bill No. 000879 2017 TOWN & COUNTY TAXES 046000 RECEIVER'S STUB 54.002-1-33 Mansfield Town of: Pay By: 01/31/2017 Bank Code 017 0.00 1.585.29 1.585.29 School: Catt-LV Central 02/28/2017 15.85 1,585.29 1,601.14 Property Address: 6122 Dublin Hollow Rd TOTAL TAXES DUE 03/31/2017 1,585.29 1,617.00 31.71 \$1,585.29

Tomczak Kenneth J 6122 Dublin Hollow Rd Salamanca, NY 14779



\* For Fiscal Year 01/01/2017 to 12/31/2017

\* Warrant Date 01/01/2017

Bill No. Sequence No.

Page No.

# MAKE CHECKS PAYABLE TO:

Betty Jane Horning, Collector Town of Mansfield 7691 Toad Hollow Rd Little Valley, NY 14755 716-938-9360 716-257-9288

#### TO PAY IN PERSON

Monday 9:30AM-3:30PM Thursday 5PM-8PM Saturday 9AM-1PM At Mansfield Town Hall 7691 Toad Hollow Rd

# SWIS S/B/L ADDRESS & LEGAL DESCRIPTION & CK DIGIT

046000 36.004-1-15

Address: 7756 Otto-Maples Rd

**Town of:** Mansfield **School:** Ellicottville Cent

NYS Tax & Finance School District Code:

210 - 1 Family Res Roll Sect. 1

Parcel Acreage: 1.19 Account No. 0581 Bank Code 017

**Estimated State Aid:** 

CNTY 21,300,484 TOWN 143,891

CNTV 2

### PROPERTY TAXPAYER'S BILL OF RIGHTS

Toth Arthur C

Toth Barbara 7752 Otto-Maples Rd

Little Valley, NY 14755

The Total Assessed Value of this property is:

For more information, call your assessor at 716/307-3959

145,000 100.00

The **Uniform Percentage of Value** used to establish assessments in your municipality was: 100.00
The assessor estimates the **Full Market Value** of this property **as of July 1, 2015 was:** 145,000

If you feel your assessment is too high, you have the right to seek a reduction in the future. For further information, please talk to your assessor or go to www.cattco.org/real\_property. Please note that the period for filing complaints on the above assessment has passed.

Exemption	<u>Value</u> <u>Tax Purpose</u>	Full Value Estimate	<u>Exemption</u>	Value	Tax Purpose	Full Value Estimate
Vet War Ct	12,000 COUNTY/TOV	VN 12,000				

PROPERTY TAXES Taxing Purpose		Total Tax Levy	% Change From Prior Year	Taxable Assessed Value or Units	Rates per \$1000 or per Unit	Tax Amount
			<del></del>			<del></del>
County Tax - 2017		54,596,538	2.2	133,000.00	12.855235	1,709.75
Town Tax - 2017		609,801	10.4	133,000.00	5.099040	678.17
Fire	TOTAL	55,000	1.0	145,000.00	1.249200	181.13
If 65 or over, and this is your primary residence, you may be						
eligible for a Sr. Citizen exemption. You must apply by 3/1.						

Property description(s): 34 02 07

PENALTY SCHEDULE	Penaity/Interest	<u>Amount</u>	Total Due
Due By: 01/31/2017	0.00	2,569.05	2,569.05
02/28/2017	25.69	2,569.05	2,594.74
03/31/2017	51.38	2,569.05	2,620.43

TOTAL TAXES DUE

\$2,569.05

Apply For Third Party Notification By: 11/01/2017

Taxes paid by \_\_\_\_\_CA CH

### CHECK BOX [ ] AND RETURN ENTIRE BILL FOR RECEIPT

Bill No. 000882 2017 TOWN & COUNTY TAXES 046000 RECEIVER'S STUB 36.004-1-15 Mansfield Town of: Pay By: 01/31/2017 Bank Code 017 0.00 2,569.05 2,569.05 School: Ellicottville Cent 02/28/2017 25.69 2,569.05 2,594.74 Property Address: 7756 Otto-Maples Rd TOTAL TAXES DUE 03/31/2017 51.38 2,569.05 2,620.43 \$2,569.05

Toth Arthur C Toth Barbara 7752 Otto-Maples Rd Little Valley, NY 14755



\* For Fiscal Year 01/01/2017 to 12/31/2017

\* Warrant Date 01/01/2017

Bill No. Sequence No. Page No.

000888 934

1 of 1

### MAKE CHECKS PAYABLE TO:

Betty Jane Horning, Collector Town of Mansfield 7691 Toad Hollow Rd Little Valley, NY 14755 716-938-9360 716-257-9288

#### TO PAY IN PERSON

Monday 9:30AM-3:30PM Thursday 5PM-8PM Saturday 9AM-1PM At Mansfield Town Hall 7691 Toad Hollow Rd

# SWIS S/B/L ADDRESS & LEGAL DESCRIPTION & CK DIGIT

37.003-1-52.1 046000

Address: 7731 Otto-Maples Rd

Town of: Mansfield Ellicottville Cent School:

NYS Tax & Finance School District Code:

116,700

210 - 1 Family Res Roll Sect. 1

Parcel Acreage: 6.75 Account No. 0355

**Bank Code** 017

**Estimated State Aid:** 

CNTY 21,300,484

TOWN 143,891

PROPERTY TAXPAYER'S BILL OF RIGHTS

Uhrinek James M

Little Valley, NY 14755

**Uhrinek Connie** 7731 Otto-Maples Rd

The Total Assessed Value of this property is:

For more information, call your assessor at 716/307-3959

The Uniform Percentage of Value used to establish assessments in your municipality was:

100.00 The assessor estimates the Full Market Value of this property as of July 1, 2015 was: 116,700

If you feel your assessment is too high, you have the right to seek a reduction in the future. For further information, please talk to your assessor or go to www.cattco.org/real\_property. Please note that the period for filing complaints on the above assessment has passed.

Value Tax Purpose Full Value Estimate Value Exemption Exemption Tax Purpose Full Value Estimate

PROPERTY TAXES	<u>S</u>		% Change From	Taxable Assessed Value or Units	Rates per \$1000		
Taxing Purpose		Total Tax Levy	Prior Year		or per Unit	Tax Amount	
County Tax - 2017		54,596,538	2.2	116,700.00	12.855235	1,500.21	
Town Tax - 2017		609,801	10.4	116,700.00	5.099040	595.06	
Fire	TOTAL	55,000	1.0	116,700.00	1.249200	145.78	
If 65 or over, and this is your primary residence, you may be							
eligible for a Sr. Citiz	eligible for a Sr. Citizen exemption. You must apply by 3/1.						

L/u - Helen Sanders Property description(s): 32 04 07 Lot 5 PENALTY SCHEDULE Penalty/Interest Amount **Total Due** Due By: 01/31/2017 0.00 2,241.05 2,241.05 02/28/2017 2,241.05 2,263.46 22.41 03/31/2017 44.82 2,241.05 2,285.87

TOTAL TAXES DUE

\$2,241.05

Apply For Third Party Notification By: 11/01/2017

# CHECK BOX [ ] AND RETURN ENTIRE BILL FOR RECEIPT

Bill No. 000888 2017 TOWN & COUNTY TAXES 046000 37.003-1-52.1 RECEIVER'S STUB Mansfield Town of: Pay By: 01/31/2017 Bank Code 017 0.00 2,241.05 2,241.05 School: Ellicottville Cent 02/28/2017 22.41 2,241.05 2,263.46 Property Address: TOTAL TAXES DUE 7731 Otto-Maples Rd 03/31/2017 44.82 2,241.05 2,285.87 \$2,241.05

Uhrinek James M Uhrinek Connie 7731 Otto-Maples Rd Little Valley, NY 14755



\* For Fiscal Year 01/01/2017 to 12/31/2017

\* Warrant Date 01/01/2017

Bill No. Sequence No.

Roll Sect. 1

Page No.

MAKE CHECKS PAYABLE TO:

TO PAY IN PERSON

Betty Jane Horning, Collector Town of Mansfield 7691 Toad Hollow Rd Little Valley, NY 14755 716-938-9360 716-257-9288

Monday 9:30AM-3:30PM Thursday 5PM-8PM Saturday 9AM-1PM At Mansfield Town Hall 7691 Toad Hollow Rd

Vacanti Russell Vacanti Thomas 1241 Somerset Rd Raleigh, NC 27610

# SWIS S/B/L ADDRESS & LEGAL DESCRIPTION & CK DIGIT

36.004-1-29.8 046000 Address: 7999 Cross Rd Town of: Mansfield Catt-LV Central School:

NYS Tax & Finance School District Code:

210 - 1 Family Res Parcel Acreage: 1.90 0946

69,000

Account No. **Bank Code** 017

**Estimated State Aid:** 

CNTY 21,300,484

TOWN 143,891

PROPERTY TAXPAYER'S BILL OF RIGHTS

The Total Assessed Value of this property is:

The Uniform Percentage of Value used to establish assessments in your municipality was: 100.00 The assessor estimates the Full Market Value of this property as of July 1, 2015 was: 69,000

If you feel your assessment is too high, you have the right to seek a reduction in the future. For further information, please talk to your assessor or go to www.cattco.org/real\_property. Please note that the period for filing complaints on the above assessment has passed.

Value Tax Purpose Full Value Estimate Value Exemption Exemption Tax Purpose Full Value Estimate

PROPERTY TAXE	<u>S</u>		% Change From	Taxable Assessed Value or Units	Rates per \$1000		
Taxing Purpose		Total Tax Levy	Prior Year	Tunusci i zisesseu Vuitue or einius	or per Unit	Tax Amount	
County Tax - 2017		54,596,538	2.2	69,000.00	12.855235	887.01	
Town Tax - 2017		609,801	10.4	69,000.00	5.099040	351.83	
Fire	TOTAL	55,000	1.0	69,000.00	1.249200	86.19	
If 65 or over, and this	If 65 or over, and this is your primary residence, you may be						
eligible for a Sr. Citi:	eligible for a Sr. Citizen exemption. You must apply by 3/1.						
For more information	ı, call your asso	essor at 716/307-3959					

Property description(s): 39 04 07

PENALTY SCHEDU	LE <u>Penaity/Interest</u>	Amount	Total Due
Due By: 01/31/2017	0.00	1,325.03	1,325.03
02/28/2017	13.25	1,325.03	1,338.28
03/31/2017	26.50	1,325.03	1,351.53

TOTAL TAXES DUE

\$1,325.03

Apply For Third Party Notification By: 11/01/2017

# CHECK BOX [ ] AND RETURN ENTIRE BILL FOR RECEIPT

Bill No. 000892 2017 TOWN & COUNTY TAXES 046000 36.004-1-29.8 RECEIVER'S STUB Mansfield Town of: Pay By: 01/31/2017 Bank Code 017 0.00 1.325.03 1,325.03 School: Catt-LV Central 02/28/2017 13.25 1,325.03 1,338.28 Property Address: 7999 Cross Rd TOTAL TAXES DUE 03/31/2017 26.50 1,325.03 1,351.53 \$1,325.03

Vacanti Russell Vacanti Thomas 1241 Somerset Rd Raleigh, NC 27610



\* For Fiscal Year 01/01/2017 to 12/31/2017

\* Warrant Date 01/01/2017

Bill No. Sequence No.

000931 936

Page No. 1 of 1

# MAKE CHECKS PAYABLE TO:

Betty Jane Horning, Collector Town of Mansfield 7691 Toad Hollow Rd Little Valley, NY 14755 716-938-9360 716-257-9288

#### TO PAY IN PERSON

Monday 9:30AM-3:30PM Thursday 5PM-8PM Saturday 9AM-1PM At Mansfield Town Hall 7691 Toad Hollow Rd

Whited Kevin C Whited Rebecca S 7684 Toad Hollow Rd Little Valley, NY 14755

# SWIS S/B/L ADDRESS & LEGAL DESCRIPTION & CK DIGIT

36.020-1-3 046000

Address: 7684 Toad Hollow Rd

Town of: Mansfield Catt-LV Central School:

NYS Tax & Finance School District Code:

119,000

210 - 1 Family Res Roll Sect. 1

Parcel Acreage: 4.08 Account No. 0423 **Bank Code** 017

**Estimated State Aid:** 

CNTY 21,300,484

TOWN 143,891

PROPERTY TAXPAYER'S BILL OF RIGHTS

The Total Assessed Value of this property is:

The Uniform Percentage of Value used to establish assessments in your municipality was: 100.00 The assessor estimates the Full Market Value of this property as of July 1, 2015 was: 119,000

If you feel your assessment is too high, you have the right to seek a reduction in the future. For further information, please talk to your assessor or go to www.cattco.org/real\_property. Please note that the period for filing complaints

on the above assessment has passed.

For more information, call your assessor at 716/307-3959

Value Tax Purpose Full Value Estimate Value Exemption Exemption Tax Purpose Full Value Estimate

PROPERTY TAXE	<u>S</u>		% Change From	Taxable Assessed Value or Units	Rates per \$1000	
Taxing Purpose		Total Tax Levy	Prior Year		or per Unit	Tax Amount
County Tax - 2017		54,596,538	2.2	119,000.00	12.855235	1,529.77
Town Tax - 2017		609,801	10.4	119,000.00	5.099040	606.79
Fire	TOTAL	55,000	1.0	119,000.00	1.249200	148.65
If 65 or over, and this is your primary residence, you may be						
eligible for a Sr. Citi	zen exemption.	You must apply by 3/1.				

Property description(s): 39 04 07

PENALTI SCHEDULE	r enalty/interest	Amount	Total Due
Due By: 01/31/2017	0.00	2,285.21	2,285.21
02/28/2017	22.85	2,285.21	2,308.06
03/31/2017	45.70	2,285.21	2,330.91

TOTAL TAXES DUE

\$2,285.21

Apply For Third Party Notification By: 11/01/2017

### CHECK BOX [ ] AND RETURN ENTIRE BILL FOR RECEIPT

Bill No. 000931 2017 TOWN & COUNTY TAXES 046000 RECEIVER'S STUB 36.020-1-3 Mansfield Town of: Pay By: 01/31/2017 Bank Code 017 0.00 2.285.21 2,285,21 School: Catt-LV Central 02/28/2017 22.85 2,285.21 2,308.06 Property Address: 7684 Toad Hollow Rd TOTAL TAXES DUE 03/31/2017 45.70 2,285.21 2,330.91 \$2,285.21

Whited Kevin C Whited Rebecca S 7684 Toad Hollow Rd Little Valley, NY 14755



\* For Fiscal Year 01/01/2017 to 12/31/2017

\* Warrant Date 01/01/2017

Bill No. Sequence No.

2.75

000944

Page No.

937 1 of 1

# MAKE CHECKS PAYABLE TO:

Betty Jane Horning, Collector Town of Mansfield 7691 Toad Hollow Rd Little Valley, NY 14755 716-938-9360 716-257-9288

#### TO PAY IN PERSON

Monday 9:30AM-3:30PM Thursday 5PM-8PM Saturday 9AM-1PM At Mansfield Town Hall 7691 Toad Hollow Rd

Winship Maxeen A 6663 West Hill Rd Little Valley, NY 14755

# SWIS S/B/L ADDRESS & LEGAL DESCRIPTION & CK DIGIT

45.018-1-53 046000

Address: 6663 W Hill Rd (Off)

Town of: Mansfield Catt-LV Central School:

NYS Tax & Finance School District Code:

37,000

100.00

37,000

270 - Mfg housing

Roll Sect. 1

Parcel Acreage:

0142

Account No. **Bank Code** 017

**Estimated State Aid:** 

CNTY 21,300,484

TOWN 143,891

PROPERTY TAXPAYER'S BILL OF RIGHTS

The Total Assessed Value of this property is:

The Uniform Percentage of Value used to establish assessments in your municipality was:

The assessor estimates the Full Market Value of this property as of July 1, 2015 was:

If you feel your assessment is too high, you have the right to seek a reduction in the future. For further information, please talk to your assessor or go to www.cattco.org/real\_property. Please note that the period for filing complaints

on the above assessment has passed.

For more information, call your assessor at 716/307-3959

Value Tax Purpose Full Value Estimate Value Exemption Exemption Tax Purpose Full Value Estimate

PROPERTY TAXES <u>Taxing Purpose</u>	Total Tax Levy	% Change From <u>Prior Year</u>	Taxable Assessed Value or Units	Rates per \$1000 or per Unit	Tax Amount		
County Tax - 2017	54,596,538	2.2	37,000.00	12.855235	475.64		
Town Tax - 2017	609,801	10.4	37,000.00	5.099040	188.66		
L.v. Fire Protection TOTAL	21,500	0.0	37,000.00	.696210	25.76		
If 65 or over, and this is your primary residence, you may be							
eligible for a Sr. Citizen exemption. You must apply by 3/1.							

Property description(s): 59 04 07 Indian Village Sub Div

Penaity/Interest	Amount	<u> 1 otai Due</u>
0.00	690.06	690.06
6.90	690.06	696.96
13.80	690.06	703.86
	<b>0.00</b> 6.90	<b>0.00 690.06</b> 6.90 690.06

TOTAL TAXES DUE

\$690.06

Apply For Third Party Notification By: 11/01/2017

# CHECK BOX [ ] AND RETURN ENTIRE BILL FOR RECEIPT

Bill No. 000944 2017 TOWN & COUNTY TAXES 046000 RECEIVER'S STUB 45.018-1-53 Mansfield Town of: Pay By: 01/31/2017 Bank Code 017 0.00 690.06 690.06 School: Catt-LV Central 02/28/2017 6.90 690.06 696.96 Property Address: 6663 W Hill Rd (Off) TOTAL TAXES DUE 03/31/2017 13.80 690.06 703.86 \$690.06

Winship Maxeen A 6663 West Hill Rd Little Valley, NY 14755



\* For Fiscal Year 01/01/2017 to 12/31/2017

\* Warrant Date 01/01/2017

Bill No. Sequence No. Page No.

000951

1 of 1

938

### MAKE CHECKS PAYABLE TO:

Betty Jane Horning, Collector Town of Mansfield 7691 Toad Hollow Rd Little Valley, NY 14755 716-938-9360 716-257-9288

#### TO PAY IN PERSON

Monday 9:30AM-3:30PM Thursday 5PM-8PM Saturday 9AM-1PM At Mansfield Town Hall 7691 Toad Hollow Rd

Woodarek William R Woodarek Mary 7364 California Hill Rd Little Valley, NY 14755

# SWIS S/B/L ADDRESS & LEGAL DESCRIPTION & CK DIGIT

45.002-1-8.1 046000

Address: 7364 California Hill Rd

Town of: Mansfield Catt-LV Central School:

NYS Tax & Finance School District Code:

135,400

100.00

135,400

210 - 1 Family Res Roll Sect. 1

Parcel Acreage: 4.75 Account No. 0387 **Bank Code** 017

**Estimated State Aid:** 

CNTY 21,300,484

TOWN 143,891

PROPERTY TAXPAYER'S BILL OF RIGHTS

The Total Assessed Value of this property is:

For more information, call your assessor at 716/307-3959

The Uniform Percentage of Value used to establish assessments in your municipality was: The assessor estimates the Full Market Value of this property as of July 1, 2015 was:

If you feel your assessment is too high, you have the right to seek a reduction in the future. For further information, please talk to your assessor or go to www.cattco.org/real\_property. Please note that the period for filing complaints on the above assessment has passed.

Value Tax Purpose Full Value Estimate Value Exemption Exemption Tax Purpose Full Value Estimate

PROPERTY TAX Taxing Purpose	<u>ES</u>	Total Tax Levy	% Change From <u>Prior Year</u>	Taxable Assessed Value or Units	Rates per \$1000 or per Unit	Tax Amount
County Tax - 2017		54,596,538	2.2	135,400.00	12.855235	1,740.60
Town Tax - 2017		609,801	10.4	135,400.00	5.099040	690.41
Fire	TOTAL	55,000	1.0	135,400.00	1.249200	169.14
If 65 or over, and this is your primary residence, you may be						
eligible for a Sr. Citizen exemption. You must apply by 3/1.						

Property description(s): 38 04 07

Penalty/Interest	<u>Amount</u>	Total Due
0.00	2,600.15	2,600.15
26.00	2,600.15	2,626.15
52.00	2,600.15	2,652.15
	<b>0.00</b> 26.00	0.00     2,600.15       26.00     2,600.15

TOTAL TAXES DUE

\$2,600.15

Apply For Third Party Notification By: 11/01/2017

### CHECK BOX [ ] AND RETURN ENTIRE BILL FOR RECEIPT

Bill No. 000951 2017 TOWN & COUNTY TAXES 046000 45.002-1-8.1 RECEIVER'S STUB Mansfield Town of: Pay By: 01/31/2017 Bank Code 017 0.00 2,600.15 2,600.15 School: Catt-LV Central 02/28/2017 26.00 2,600.15 2,626.15 Property Address: 7364 California Hill Rd TOTAL TAXES DUE 03/31/2017 52.00 2,600.15 2,652.15 \$2,600.15

Woodarek William R Woodarek Mary 7364 California Hill Rd Little Valley, NY 14755



\* For Fiscal Year 01/01/2017 to 12/31/2017

\* Warrant Date 01/01/2017

Bill No. Sequence No.

000962

Page No.

939 1 of 1

#### MAKE CHECKS PAYABLE TO:

Betty Jane Horning, Collector Town of Mansfield 7691 Toad Hollow Rd Little Valley, NY 14755 716-938-9360 716-257-9288

#### TO PAY IN PERSON

Monday 9:30AM-3:30PM Thursday 5PM-8PM Saturday 9AM-1PM At Mansfield Town Hall 7691 Toad Hollow Rd

Zelman Deborah J 3909 Witmer Rd PO Box 165

Niagara Falls, NY 14305

#### SWIS S/B/L ADDRESS & LEGAL DESCRIPTION & CK DIGIT

55.001-2-29.16 046000 Address: 7120 Nys Rte 242 Town of: Mansfield

Ellicottville Cent School: NYS Tax & Finance School District Code:

> 210 - 1 Family Res Roll Sect. 1

Parcel Acreage: 4.75 Account No. 0758 **Bank Code** 017

**Estimated State Aid:** 

443,900

100.00

443,900

CNTY 21,300,484

TOWN 143,891

PROPERTY TAXPAYER'S BILL OF RIGHTS

The Total Assessed Value of this property is:

For more information, call your assessor at 716/307-3959

The Uniform Percentage of Value used to establish assessments in your municipality was: The assessor estimates the Full Market Value of this property as of July 1, 2015 was:

If you feel your assessment is too high, you have the right to seek a reduction in the future. For further information, please talk to your assessor or go to www.cattco.org/real\_property. Please note that the period for filing complaints

on the above assessment has passed. Value Tax Purpose Full Value Estimate Value Exemption Exemption Tax Purpose Full Value Estimate

PROPERTY TAXES  Taxing Purpose	Total Tax Levy	% Change From <u>Prior Year</u>	Taxable Assessed Value or Units	Rates per \$1000 or per Unit	Tax Amount	
County Tax - 2017	54,596,538	2.2	443,900.00	12.855235	5,706.44	
Town Tax - 2017	609,801	10.4	443,900.00	5.099040	2,263.46	
Evil Fire Protection TOTAL	24,291	0.0	443,900.00	.525293	233.18	
If 65 or over, and this is your primary residence, you may be						
eligible for a Sr. Citizen exemption. You must apply by 3/1.						

Property description(s): 02 04 07

PENALTY SC.	HEDULE <u>P</u>	enalty/Interest	<u>Amount</u>	Total Due
Due By: 01/31	/2017	0.00	8,203.08	8,203.08
02/28	/2017	82.03	8,203.08	8,285.11
03/31	/2017	164.06	8,203.08	8,367.14

TOTAL TAXES DUE

\$8,203.08

Apply For Third Party Notification By: 11/01/2017

#### CHECK BOX [ ] AND RETURN ENTIRE BILL FOR RECEIPT

Bill No. 000962 2017 TOWN & COUNTY TAXES 046000 55.001-2-29.16 RECEIVER'S STUB Mansfield Town of: Pay By: 01/31/2017 Bank Code 017 0.00 8,203.08 8,203.08 School: Ellicottville Cent 02/28/2017 82.03 8,203.08 8,285.11 Property Address: 7120 Nys Rte 242 TOTAL TAXES DUE 03/31/2017 164.06 8,203.08 8,367.14 \$8,203.08

Zelman Deborah J 3909 Witmer Rd PO Box 165 Niagara Falls, NY 14305



\* For Fiscal Year 01/01/2017 to 12/31/2017

\* Warrant Date 01/01/2017

Bill No. Sequence No.

000966 940

o. 940 o. 1 of 1

Page No.

# MAKE CHECKS PAYABLE TO:

Betty Jane Horning, Collector Town of Mansfield 7691 Toad Hollow Rd Little Valley, NY 14755 716-938-9360 716-257-9288

#### TO PAY IN PERSON

Monday 9:30AM-3:30PM Thursday 5PM-8PM Saturday 9AM-1PM At Mansfield Town Hall 7691 Toad Hollow Rd

Zuercher Thomas J Zuercher Diane B 8204 Riverview Rd Brescksville, OH 44141

#### SWIS S/B/L ADDRESS & LEGAL DESCRIPTION & CK DIGIT

04600054.002-1-11.27Address:12 Dublin Ter ETown of:MansfieldSchool:Catt-LV Central

NYS Tax & Finance School District Code:

213,100

100.00

213,100

210 - 1 Family Res Roll Sect. 1
Parcel Acreage: 3.17

Parcel Acreage: 3 Account No. 0870 Bank Code 017

**Estimated State Aid:** 

CNTY 21,300,484

TOWN 143,891

PROPERTY TAXPAYER'S BILL OF RIGHTS

For more information, call your assessor at 716/307-3959

The Total Assessed Value of this property is:
The **Uniform Percentage of Value** used to establish assessments in your municipality was:

The assessor estimates the Full Market Value of this property as of July 1, 2015 was:

If you feel your assessment is too high, you have the right to seek a reduction in the future. For further information, please talk to your assessor or go to www.cattco.org/real\_property. Please note that the period for filing complaints on the above assessment has passed.

Exemption Value Tax Purpose Full Value Estimate Exemption Value Tax Purpose Full Value Estimate

PROPERTY TAXES  Taxing Purpose	Total Tax Levy	% Change From <u>Prior Year</u>	Taxable Assessed Value or Units	Rates per \$1000 or per Unit	<u>Tax Amount</u>
County Tax - 2017	54,596,538	2.2	213,100.00	12.855235	2,739.45
Town Tax - 2017	609,801	10.4	213,100.00	5.099040	1,086.61
L.v. Fire Protection TOTAL	21,500	0.0	213,100.00	.696210	148.36
If 65 or over, and this is your primary residence, you may be					
eligible for a Sr. Citizen exemption	n You must apply by 3/1				

Property description(s): 34 04 07

PENALTY SCHEDULE	renaity/interest	Amount	1 otai Due
Due By: 01/31/2017	0.00	3,974.42	3,974.42
02/28/2017	39.74	3,974.42	4,014.16
03/31/2017	79.49	3,974.42	4,053.91

TOTAL TAXES DUE

\$3,974.42

Apply For Third Party Notification By: 11/01/2017

Taxes paid by \_\_\_\_\_CA CH

#### CHECK BOX [ ] AND RETURN ENTIRE BILL FOR RECEIPT

Bill No. 000966 2017 TOWN & COUNTY TAXES 046000 54.002-1-11.27 RECEIVER'S STUB Mansfield Town of: Pay By: 01/31/2017 Bank Code 017 0.00 3.974.42 3,974,42 School: Catt-LV Central 02/28/2017 39.74 3,974.42 4,014.16 Property Address: 12 Dublin Ter E TOTAL TAXES DUE 03/31/2017 79.49 3,974.42 4,053.91 \$3,974.42

Zuercher Thomas J Zuercher Diane B 8204 Riverview Rd Brescksville, OH 44141



\* For Fiscal Year 01/01/2017 to 12/31/2017

\* Warrant Date 01/01/2017

Bill No. Sequence No.

000014 941

Page No.

1 of 1

### MAKE CHECKS PAYABLE TO:

Betty Jane Horning, Collector Town of Mansfield 7691 Toad Hollow Rd Little Valley, NY 14755 716-938-9360 716-257-9288

#### TO PAY IN PERSON

Monday 9:30AM-3:30PM Thursday 5PM-8PM Saturday 9AM-1PM At Mansfield Town Hall 7691 Toad Hollow Rd

SWIS S/B/L ADDRESS & LEGAL DESCRIPTION & CK DIGIT

45.002-1-2.6 046000

Address: 7180 Toad Hollow Rd

Town of: Mansfield Catt-LV Central School:

NYS Tax & Finance School District Code:

215,000

100.00

215,000

210 - 1 Family Res Roll Sect. 1

Parcel Acreage: 3.05 Account No. 0831 **Bank Code** 032

**Estimated State Aid:** 

CNTY 21,300,484

TOWN 143,891

PROPERTY TAXPAYER'S BILL OF RIGHTS

The Total Assessed Value of this property is:

Advmv John J III

Adymy Ciindy L 7180 Ťoad Hollow Rd

Little Valley, NY 14755

The Uniform Percentage of Value used to establish assessments in your municipality was: The assessor estimates the Full Market Value of this property as of July 1, 2015 was:

If you feel your assessment is too high, you have the right to seek a reduction in the future. For further information, please talk to your assessor or go to www.cattco.org/real\_property. Please note that the period for filing complaints on the above assessment has passed.

Value Tax Purpose Full Value Estimate Value Exemption Exemption Tax Purpose Full Value Estimate

PROPERTY TAXES	<u>S</u>		% Change From	Taxable Assessed Value or Units	Rates per \$1000	
Taxing Purpose		Total Tax Levy	Prior Year	Tunus Tabbesseu Vuide 62 Cinus	or per Unit	Tax Amount
County Tax - 2017		54,596,538	2.2	215,000.00	12.855235	2,763.88
Town Tax - 2017		609,801	10.4	215,000.00	5.099040	1,096.29
Fire	TOTAL	55,000	1.0	215,000.00	1.249200	268.58
If 65 or over, and this is your primary residence, you may be						
eligible for a Sr. Citizen exemption. You must apply by 3/1.						

Property description(s): 45 04 07 Ff 243.7

For more information, call your assessor at 716/307-3959

PENALTY SCHEDULE Penalty/Interest Amount **Total Due** Due By: 01/31/2017 4.128.75 0.00 4,128.75 4,170.04 02/28/2017 41.29 4,128.75 03/31/2017 82.58 4,128.75 4,211.33

TOTAL TAXES DUE

\$4,128.75

Apply For Third Party Notification By: 11/01/2017

#### CHECK BOX [ ] AND RETURN ENTIRE BILL FOR RECEIPT

Bill No. 000014 2017 TOWN & COUNTY TAXES 046000 45.002-1-2.6 RECEIVER'S STUB Mansfield Town of: Pay By: 01/31/2017 Bank Code 032 0.00 4.128.75 4.128.75 School: Catt-LV Central 02/28/2017 41.29 4,128.75 4,170.04 Property Address: 7180 Toad Hollow Rd TOTAL TAXES DUE 03/31/2017 82.58 4,128.75 4,211.33 \$4,128.75

Adymy John J III Adymy Ciindy L 7180 Toad Hollow Rd Little Valley, NY 14755



\* For Fiscal Year 01/01/2017 to 12/31/2017

\* Warrant Date 01/01/2017

Bill No. Sequence No.

000064

Page No.

942 1 of 1

#### MAKE CHECKS PAYABLE TO:

Betty Jane Horning, Collector Town of Mansfield 7691 Toad Hollow Rd Little Valley, NY 14755 716-938-9360 716-257-9288

#### TO PAY IN PERSON

Monday 9:30AM-3:30PM Thursday 5PM-8PM Saturday 9AM-1PM At Mansfield Town Hall 7691 Toad Hollow Rd

SWIS S/B/L ADDRESS & LEGAL DESCRIPTION & CK DIGIT

36.004-1-13 046000

Address: 7895 Erdman Hill Rd

Town of: Mansfield Ellicottville Cent School:

NYS Tax & Finance School District Code:

185,000

100.00

185,000

240 - Rural res Roll Sect. 1

Parcel Acreage: 62.90 Account No. 0222 **Bank Code** 032

**Estimated State Aid:** 

CNTY 21,300,484

TOWN 143,891

PROPERTY TAXPAYER'S BILL OF RIGHTS

Barry John

Barry Mary

7895 Erdman Hill Rd

Little Valley, NY 14755

The Total Assessed Value of this property is:

The Uniform Percentage of Value used to establish assessments in your municipality was: The assessor estimates the Full Market Value of this property as of July 1, 2015 was:

If you feel your assessment is too high, you have the right to seek a reduction in the future. For further information, please talk to your assessor or go to www.cattco.org/real\_property. Please note that the period for filing complaints

on the above assessment has passed.

For more information, call your assessor at 716/307-3959

Value Tax Purpose Full Value Estimate Value Exemption Exemption Tax Purpose Full Value Estimate

PROPERTY TAXES Taxing Purpose	<u>S</u>	Total Tax Levy	% Change From <u>Prior Year</u>	Taxable Assessed Value or Units	Rates per \$1000 or per Unit	Tax Amount
County Tax - 2017		54,596,538	2.2	185,000.00	12.855235	2,378.22
Town Tax - 2017		609,801	10.4	185,000.00	5.099040	943.32
Fire	TOTAL	55,000	1.0	185,000.00	1.249200	231.10
If 65 or over, and this is your primary residence, you may be						
eligible for a Sr. Citizen exemption. You must apply by 3/1.						

Property description(s): 32 04 07

Penaity/Interest	<u>Amount</u>	<u> 1 otai Due</u>
0.00	3,552.64	3,552.64
35.53	3,552.64	3,588.17
71.05	3,552.64	3,623.69
	<b>0.00</b> 35.53	0.00     3,552.64       35.53     3,552.64

TOTAL TAXES DUE

\$3,552.64

Apply For Third Party Notification By: 11/01/2017

#### CHECK BOX [ ] AND RETURN ENTIRE BILL FOR RECEIPT

Bill No. 000064 2017 TOWN & COUNTY TAXES 046000 RECEIVER'S STUB 36.004-1-13 Mansfield Town of: Pay By: 01/31/2017 Bank Code 032 0.00 3,552,64 3,552.64 School: Ellicottville Cent 02/28/2017 35.53 3,552.64 3,588.17 Property Address: 7895 Erdman Hill Rd TOTAL TAXES DUE 03/31/2017 71.05 3,552.64 3,623.69 \$3,552.64

Barry John Barry Mary 7895 Erdman Hill Rd Little Valley, NY 14755



\* For Fiscal Year 01/01/2017 to 12/31/2017

\* Warrant Date 01/01/2017

Bill No. Sequence No.

000086

Page No.

943

1 of 1

#### MAKE CHECKS PAYABLE TO:

Betty Jane Horning, Collector Town of Mansfield 7691 Toad Hollow Rd Little Valley, NY 14755 716-938-9360 716-257-9288

#### TO PAY IN PERSON

Monday 9:30AM-3:30PM Thursday 5PM-8PM Saturday 9AM-1PM At Mansfield Town Hall 7691 Toad Hollow Rd

Biersbach Jav Biersbach Melissa 6901 Delamater Rd Derby, NY 14047

#### SWIS S/B/L ADDRESS & LEGAL DESCRIPTION & CK DIGIT

46.003-1-8.5 046000

Address: 6841 Hencoop Hollow Rd

Town of: Mansfield Ellicottville Cent School:

NYS Tax & Finance School District Code:

187,200

210 - 1 Family Res Roll Sect. 1

Parcel Acreage: 2.20 Account No. 0840 **Bank Code** 032

**Estimated State Aid:** 

CNTY 21,300,484

TOWN 143,891

PROPERTY TAXPAYER'S BILL OF RIGHTS

The Total Assessed Value of this property is:

The Uniform Percentage of Value used to establish assessments in your municipality was: 100.00 The assessor estimates the Full Market Value of this property as of July 1, 2015 was: 187,200

If you feel your assessment is too high, you have the right to seek a reduction in the future. For further information, please talk to your assessor or go to www.cattco.org/real\_property. Please note that the period for filing complaints on the above assessment has passed.

For more information, call your assessor at 716/307-3959

Value Tax Purpose Full Value Estimate Value Exemption Exemption Tax Purpose Full Value Estimate

PROPERTY TAXES		% Change From	Taxable Assessed Value or Units	Rates per \$1000		
Taxing Purpose	Total Tax Levy	Prior Year		<u>or per Unit</u>	Tax Amount	
County Tax - 2017	54,596,538	2.2	187,200.00	12.855235	2,406.50	
Town Tax - 2017	609,801	10.4	187,200.00	5.099040	954.54	
Evil Fire Protection TOTAL	24,291	0.0	187,200.00	.525293	98.33	
If 65 or over, and this is your primary residence, you may be						
eligible for a Sr. Citizen exempt	ion. You must apply by 3/1.					

Property description(s): 12 04 07 Lot 2 Mountain Gate Est

PENALTY SCHEDULE	Penalty/Interest	<u>Amount</u>	Total Due	
Due By: 01/31/2017	0.00	3,459.37	3,459.37	
02/28/2017	34.59	3,459.37	3,493.96	
03/31/2017	69.19	3,459,37	3.528.56	

TOTAL TAXES DUE

\$3,459.37

Apply For Third Party Notification By: 11/01/2017

#### CHECK BOX [ ] AND RETURN ENTIRE BILL FOR RECEIPT

Bill No. 000086 2017 TOWN & COUNTY TAXES 046000 46.003-1-8.5 RECEIVER'S STUB Mansfield Town of: Pay By: 01/31/2017 Bank Code 032 0.00 3,459,37 3,459,37 School: Ellicottville Cent 02/28/2017 34.59 3,459.37 3,493.96 Property Address: TOTAL TAXES DUE 6841 Hencoop Hollow Rd 03/31/2017 69.19 3,459.37 3,528.56 \$3,459.37

Biersbach Jay Biersbach Melissa 6901 Delamater Rd Derby, NY 14047



\* For Fiscal Year 01/01/2017 to 12/31/2017

\* Warrant Date 01/01/2017

Bill No. Sequence No.

000091

Page No.

944 1 of 1

### MAKE CHECKS PAYABLE TO:

Betty Jane Horning, Collector Town of Mansfield 7691 Toad Hollow Rd Little Valley, NY 14755 716-938-9360 716-257-9288

#### TO PAY IN PERSON

Monday 9:30AM-3:30PM Thursday 5PM-8PM Saturday 9AM-1PM At Mansfield Town Hall 7691 Toad Hollow Rd

Bissonnette Scott Bissonnette Tammy 6896 Sodum Rd Little Valley, NY 14755

#### SWIS S/B/L ADDRESS & LEGAL DESCRIPTION & CK DIGIT

45.003-1-7.9 046000 Address: 6896 Sodum Rd Town of: Mansfield Catt-LV Central School:

NYS Tax & Finance School District Code:

104,000

210 - 1 Family Res Roll Sect. 1

Parcel Acreage: 9.75 Account No. 1174 **Bank Code** 032

**Estimated State Aid:** 

CNTY 21,300,484

TOWN 143,891

PROPERTY TAXPAYER'S BILL OF RIGHTS

The Total Assessed Value of this property is:

The Uniform Percentage of Value used to establish assessments in your municipality was: 100.00 The assessor estimates the Full Market Value of this property as of July 1, 2015 was: 104,000

If you feel your assessment is too high, you have the right to seek a reduction in the future. For further information, please talk to your assessor or go to www.cattco.org/real\_property. Please note that the period for filing complaints on the above assessment has passed.

For more information, call your assessor at 716/307-3959

Value Tax Purpose Full Value Estimate Value Exemption Exemption Tax Purpose Full Value Estimate

PROPERTY TAXES <u>Taxing Purpose</u>	Total Tax Levy	% Change From <u>Prior Year</u>	Taxable Assessed Value or Units	Rates per \$1000 or per Unit	Tax Amount	
County Tax - 2017	54,596,538	2.2	104,000.00	12.855235	1,336.94	
Town Tax - 2017	609,801	10.4	104,000.00	5.099040	530.30	
L.v. Fire Protection TOTAL	21,500	0.0	104,000.00	.696210	72.41	
If 65 or over, and this is your primary residence, you may be						
eligible for a Sr. Citizen exemption. You must apply by 3/1.						

PENALT	Y SCHEDULE	Penalty/Interest	<b>Amount</b>	<b>Total Due</b>
Due By:	01/31/2017	0.00	1,939.65	1,939.65
	02/28/2017	19.40	1,939.65	1,959.05
	03/31/2017	38.79	1,939.65	1,978.44

TOTAL TAXES DUE

\$1,939.65

Apply For Third Party Notification By: 11/01/2017

#### CHECK BOX [ ] AND RETURN ENTIRE BILL FOR RECEIPT

Bill No. 000091 2017 TOWN & COUNTY TAXES 046000 45.003-1-7.9 RECEIVER'S STUB Mansfield Town of: Pay By: 01/31/2017 Bank Code 032 0.00 1,939.65 1.939.65 School: Catt-LV Central 02/28/2017 19.40 1,939.65 1,959.05 Property Address: 6896 Sodum Rd TOTAL TAXES DUE 03/31/2017 38.79 1,939.65 1,978.44 \$1,939.65

Bissonnette Scott Bissonnette Tammy 6896 Sodum Rd Little Valley, NY 14755



\* For Fiscal Year 01/01/2017 to 12/31/2017

\* Warrant Date 01/01/2017

Bill No. Sequence No.

000132

945

Page No. 1 of 1

#### MAKE CHECKS PAYABLE TO:

Betty Jane Horning, Collector Town of Mansfield 7691 Toad Hollow Rd Little Valley, NY 14755 716-938-9360 716-257-9288

#### TO PAY IN PERSON

Monday 9:30AM-3:30PM Thursday 5PM-8PM Saturday 9AM-1PM At Mansfield Town Hall 7691 Toad Hollow Rd

**Buckley Glenn** PO Box 23866

Ft. Lauderdale, FL 33307-3866

## SWIS S/B/L ADDRESS & LEGAL DESCRIPTION & CK DIGIT

46.003-1-43.7 046000 Address: 6624 Woodard Rd Town of: Mansfield

Ellicottville Cent School:

NYS Tax & Finance School District Code:

210 - 1 Family Res Roll Sect. 1 Parcel Acreage: 11.10

Account No. 1006 **Bank Code** 032

**Estimated State Aid:** 

CNTY 21,300,484

TOWN 143,891

PROPERTY TAXPAYER'S BILL OF RIGHTS The Total Assessed Value of this property is:

358,000 The Uniform Percentage of Value used to establish assessments in your municipality was: 100.00 The assessor estimates the Full Market Value of this property as of July 1, 2015 was: 358,000

If you feel your assessment is too high, you have the right to seek a reduction in the future. For further information, please talk to your assessor or go to www.cattco.org/real\_property. Please note that the period for filing complaints

on the above assessment has passed.

For more information, call your assessor at 716/307-3959

Value Tax Purpose Full Value Estimate Value Exemption Exemption Tax Purpose Full Value Estimate

PROPERTY TAXES		% Change From	Taxable Assessed Value or Units	Rates per \$1000		
Taxing Purpose	Total Tax Levy	Prior Year		or per Unit	Tax Amount	
County Tax - 2017	54,596,538	2.2	358,000.00	12.855235	4,602.17	
Town Tax - 2017	609,801	10.4	358,000.00	5.099040	1,825.46	
Evil Fire Protection TOTA	L 24,291	0.0	358,000.00	.525293	188.05	
If 65 or over, and this is your primary residence, you may be						
eligible for a Sr. Citizen exemption. You must apply by 3/1.						

Property description(s): 19 04 07

Ff 860.00

PENALTY SCHEDULE Penalty/Interest Amount **Total Due** Due By: 01/31/2017 6.615.68 0.00 6.615.68 02/28/2017 6,681.84 66.16 6,615.68 03/31/2017 132.31 6,615.68 6,747.99

TOTAL TAXES DUE

\$6,615.68

000132

Apply For Third Party Notification By: 11/01/2017

6624 Woodard Rd

#### CHECK BOX [ ] AND RETURN ENTIRE BILL FOR RECEIPT

2017 TOWN & COUNTY TAXES RECEIVER'S STUB Mansfield Town of: Pay By: 01/31/2017 0.00 School: Ellicottville Cent

6,615.68 6.615.68 02/28/2017 66.16 6,615.68 6,681.84 6,747.99 03/31/2017 132.31 6,615.68

Bank Code 032 TOTAL TAXES DUE \$6,615.68

046000 46.003-1-43.7

Bill No.

Buckley Glenn PO Box 23866

Property Address:

Ft. Lauderdale, FL 33307-3866



\* For Fiscal Year 01/01/2017 to 12/31/2017

\* Warrant Date 01/01/2017

Bill No. Sequence No.

000272 946

Page No. 1 of 1

MAKE CHECKS PAYABLE TO:

Betty Jane Horning, Collector Town of Mansfield 7691 Toad Hollow Rd Little Valley, NY 14755 716-938-9360 716-257-9288

TO PAY IN PERSON

Monday 9:30AM-3:30PM Thursday 5PM-8PM Saturday 9AM-1PM At Mansfield Town Hall 7691 Toad Hollow Rd

SWIS S/B/L ADDRESS & LEGAL DESCRIPTION & CK DIGIT

36.020-1-10 046000 Address: 8006 Cross Rd Town of: Mansfield Catt-LV Central School:

NYS Tax & Finance School District Code:

230 - 3 Family Res Roll Sect. 1 **Parcel Dimensions:** 82.00 X 110.00

Account No. 0297 **Bank Code** 032

CNTY 21,300,484 **Estimated State Aid:** 146,600

100.00

TOWN 143,891

PROPERTY TAXPAYER'S BILL OF RIGHTS The Total Assessed Value of this property is:

For more information, call your assessor at 716/307-3959

Elizondo James E

Elizondo Mary Ellen 2205 Braemar Dr

Ft. Wayne, IN 46814

The Uniform Percentage of Value used to establish assessments in your municipality was: The assessor estimates the Full Market Value of this property as of July 1, 2015 was: 146,600

If you feel your assessment is too high, you have the right to seek a reduction in the future. For further information, please talk to your assessor or go to www.cattco.org/real\_property. Please note that the period for filing complaints on the above assessment has passed.

Value Tax Purpose Full Value Estimate Value Full Value Estimate Exemption Exemption Tax Purpose

PROPERTY TAXE	<u>S</u>		% Change From	Taxable Assessed Value or Units	Rates per \$1000	
Taxing Purpose		Total Tax Levy	Prior Year		or per Unit	Tax Amount
County Tax - 2017		54,596,538	2.2	146,600.00	12.855235	1,884.58
Town Tax - 2017		609,801	10.4	146,600.00	5.099040	747.52
Fire	TOTAL	55,000	1.0	146,600.00	1.249200	183.13
If 65 or over, and this is your primary residence, you may be						
eligible for a Sr. Citiz	zen exemption	. You must apply by 3/1.				

Property description(s): 39 04 07

Penaity/Interest	Amount	<u> 1 otal Due</u>
0.00	2,815.23	2,815.23
28.15	2,815.23	2,843.38
56.30	2,815.23	2,871.53
	<b>0.00</b> 28.15	0.00         2,815.23           28.15         2,815.23

TOTAL TAXES DUE

\$2,815.23

Apply For Third Party Notification By: 11/01/2017

#### CHECK BOX [ ] AND RETURN ENTIRE BILL FOR RECEIPT

		20	017 TOWN &	COUNTY TA	XES		Bill No.	000272
Town of:	Mansfield		<b>RECEIVER'</b>	'S STUB			046000	36.020-1-10
School:	Catt-LV Central	Pay By:	01/31/2017	0.00	2,815.23	2,815.23	Bank Code	032
Property Address:	8006 Cross Rd		02/28/2017	28.15	2,815.23	2,843.38	TOTAL T	AXES DUE
			03/31/2017	56.30	2,815.23	2,871.53	-	\$2,815.23

Elizondo James E Elizondo Mary Ellen 2205 Braemar Dr Ft. Wayne, IN 46814



\* For Fiscal Year 01/01/2017 to 12/31/2017

\* Warrant Date 01/01/2017

Bill No. Sequence No.

000301 947

Page No.

947 1 of 1

#### MAKE CHECKS PAYABLE TO:

Betty Jane Horning, Collector Town of Mansfield 7691 Toad Hollow Rd Little Valley, NY 14755 716-938-9360 716-257-9288

#### TO PAY IN PERSON

Monday 9:30AM-3:30PM Thursday 5PM-8PM Saturday 9AM-1PM At Mansfield Town Hall 7691 Toad Hollow Rd

Freeman Howard Freeman Sandra 6260 Woodard Rd Ellicottville, NY 14731

#### SWIS S/B/L ADDRESS & LEGAL DESCRIPTION & CK DIGIT

046000 55.001-1-7.3

Address: 6260 Woodard Rd Rd

**Town of:** Mansfield **School:** Ellicottville Cent

NYS Tax & Finance School District Code:

133,300

210 - 1 Family Res Roll Sect. 1

Parcel Acreage: 1.00 Account No. 0920 Bank Code 032

**Estimated State Aid:** 

CNTY 21,300,484

TOWN 143,891

PROPERTY TAXPAYER'S BILL OF RIGHTS

The Uniform Percentage of Value used to estable

The **Uniform Percentage of Value** used to establish assessments in your municipality was: 100.00
The assessor estimates the **Full Market Value** of this property **as of July 1, 2015 was:** 133,300

If you feel your assessment is too high, you have the right to seek a reduction in the future. For further information, please talk to your assessor or go to www.cattco.org/real\_property. Please note that the period for filing complaints on the above assessment has passed.

 Exemption
 Value
 Tax Purpose
 Full Value Estimate
 Exemption
 Value
 Tax Purpose
 Full Value Estimate

 Vet War Ct
 12,000 COUNTY/TOWN
 12,000
 Vet Dis Ct
 40,000 COUNTY/TOWN
 40,000

PROPERTY TAXES Taxing Purpose	Total Tax Levy	% Change From Prior Year	Taxable Assessed Value or Units	Rates per \$1000 or per Unit	Tax Amount			
Tuxing Turpose	Total Tax Levy	THOI Tear		or per eme	1 da 11 mount			
County Tax - 2017	54,596,538	2.2	81,300.00	12.855235	1,045.13			
Town Tax - 2017	609,801	10.4	81,300.00	5.099040	414.55			
Evil Fire Protection TOTAL	24,291	0.0	133,300.00	.525293	70.02			
If 65 or over, and this is your primary residence, you may be								
eligible for a Sr. Citizen exemption.	eligible for a Sr. Citizen exemption. You must apply by 3/1.							

Property description(s): 10 04 07 Ff 230.00

For more information, call your assessor at 716/307-3959

PENALTY SCHEDULE	Penalty/Interest	<u>Amount</u>	Total Due
Due By: 01/31/2017	0.00	1,529.70	1,529.70
02/28/2017	15.30	1,529.70	1,545.00
03/31/2017	30.59	1,529.70	1,560.29

TOTAL TAXES DUE

\$1,529.70

Apply For Third Party Notification By: 11/01/2017

Taxes paid by \_\_\_\_\_CA CH

#### CHECK BOX [ ] AND RETURN ENTIRE BILL FOR RECEIPT

Bill No. 000301 2017 TOWN & COUNTY TAXES 046000 55.001-1-7.3 RECEIVER'S STUB Mansfield Town of: Pay By: 01/31/2017 Bank Code 032 0.00 1,529,70 1,529.70 School: Ellicottville Cent 02/28/2017 15.30 1,529.70 1,545.00 Property Address: 6260 Woodard Rd Rd TOTAL TAXES DUE 03/31/2017 30.59 1,529.70 1,560.29 \$1,529.70

Freeman Howard Freeman Sandra 6260 Woodard Rd Ellicottville, NY 14731



\* For Fiscal Year 01/01/2017 to 12/31/2017

\* Warrant Date 01/01/2017

Bill No. Sequence No.

000445

Page No.

948 1 of 1

### MAKE CHECKS PAYABLE TO:

Betty Jane Horning, Collector Town of Mansfield 7691 Toad Hollow Rd Little Valley, NY 14755 716-938-9360 716-257-9288

#### TO PAY IN PERSON

Monday 9:30AM-3:30PM Thursday 5PM-8PM Saturday 9AM-1PM At Mansfield Town Hall 7691 Toad Hollow Rd

# SWIS S/B/L ADDRESS & LEGAL DESCRIPTION & CK DIGIT

37.003-1-4.3 046000

Address: 7654 Hinman Hollow Rd

Town of: Mansfield Ellicottville Cent School:

NYS Tax & Finance School District Code:

81.000

100.00

81.000

210 - 1 Family Res Roll Sect. 1 **Parcel Dimensions:** 211.40 X 140.00

Account No. 1176 **Bank Code** 032

**Estimated State Aid:** 

CNTY 21,300,484

TOWN 143,891

PROPERTY TAXPAYER'S BILL OF RIGHTS

Jacobson Timothy R

Little Valley, NY 14755

Jacobson Michelle 7654 Hinman Hollow Rd

The Total Assessed Value of this property is:

For more information, call your assessor at 716/307-3959

The Uniform Percentage of Value used to establish assessments in your municipality was:

The assessor estimates the Full Market Value of this property as of July 1, 2015 was:

If you feel your assessment is too high, you have the right to seek a reduction in the future. For further information, please talk to your assessor or go to www.cattco.org/real\_property. Please note that the period for filing complaints on the above assessment has passed.

Value Tax Purpose Full Value Estimate Exemption Exemption Value Tax Purpose Full Value Estimate Vet Com Ct 20,000 COUNTY/TOWN 20,000 Vet Dis Ct 24.300 COUNTY/TOWN 24,300

PROPERTY TAXES Taxing Purpose	Total Tax Levy	% Change From <u>Prior Year</u>	<b>Taxable Assessed Value or Units</b>	Rates per \$1000 or per Unit	Tax Amount		
County Tax - 2017	54,596,538	2.2	36,700.00	12.855235	471.79		
Town Tax - 2017	609,801	10.4	36,700.00	5.099040	187.13		
Fire TOT	AL 55,000	1.0	81,000.00	1.249200	101.19		
If 65 or over, and this is your primary residence, you may be							
eligible for a Sr. Citizen exemption. You must apply by 3/1.							

PENALTY SCHEDULE	Penalty/Interest	Amount	<b>Total Due</b>	TOTAL TAXES DUE	\$760.11
Due By: 01/31/2017	0.00	760.11	760.11	TOTAL TAXES DUE	\$700.11
02/28/2017	7.60	760.11	767.71		
03/31/2017	15.20	760 11	775 31		

Apply For Third Party Notification By: 11/01/2017

CHECK BOX [ ] AND RETURN ENTIRE BILL FOR RECEIPT

Bill No. 000445 2017 TOWN & COUNTY TAXES 046000 37.003-1-4.3 RECEIVER'S STUB Mansfield Town of: Pay By: 01/31/2017 Bank Code 032 0.00 760.11 760.11 School: Ellicottville Cent 02/28/2017 7.60 760.11 767.71 Property Address: 7654 Hinman Hollow Rd TOTAL TAXES DUE 03/31/2017 760.11 775.31 15.20 \$760.11

Jacobson Timothy R Jacobson Michelle 7654 Hinman Hollow Rd Little Valley, NY 14755



\* For Fiscal Year 01/01/2017 to 12/31/2017

Maguda Christopher L

Little Valley, NY 14755

Maguda Audrey M 6081 Kahler Hill Rd

PROPERTY TAXPAYER'S BILL OF RIGHTS

\* Warrant Date 01/01/2017

Bill No. Sequence No.

000557 949

Page No. 949

MAKE CHECKS PAYABLE TO:

Betty Jane Horning, Collector

716-938-9360 716-257-9288

Town of Mansfield

7691 Toad Hollow Rd

Little Valley, NY 14755

TO PAY IN PERSON
Monday 9:30AM-3:30PM
Thursday 5PM-8PM
Saturday 9AM-1PM
At Mansfield Town Hall
7691 Toad Hollow Rd

SWIS S/B/L ADDRESS & LEGAL DESCRIPTION & CK DIGIT

**046000 54.001-3-12.2 Address:** 6081 Kahler Hill Rd

**Town of:** Mansfield **School:** Catt-LV Central

**NYS Tax & Finance School District Code:** 

210 - 1 Family Res Roll Sect. 1
Parcel Acreage: 1.45

Account No. 1027
Bank Code 032

Estimated State Aid: CNTY 21,300,484

TOWN 143,891

The Total Assessed Value of this property is:

The Uniform Percentage of Value used to establish assessments in your municipality was:

111,000
The assessor estimates the Full Market Value of this property as of July 1, 2015 was:

111,000

If you feel your assessment is too high, you have the right to seek a reduction in the future. For further information, please talk to your assessor or go to www.cattco.org/real\_property. Please note that the period for filing complaints on the above assessment has passed.

<u>Exemption</u> <u>Value Tax Purpose</u> <u>Full Value Estimate</u> <u>Exemption</u> <u>Value Tax Purpose</u> <u>Full Value Estimate</u>

PROPERTY TAXES		% Change From	Taxable Assessed Value or Units	Rates per \$1000		
Taxing Purpose	Total Tax Levy	Prior Year		or per Unit	Tax Amount	
County Tax - 2017	54,596,538	2.2	111,000.00	12.855235	1,426.93	
Town Tax - 2017	609,801	10.4	111,000.00	5.099040	565.99	
L.v. Fire Protection TOTAL	21,500	0.0	111,000.00	.696210	77.28	
If 65 or over, and this is your primary residence, you may be						
eligible for a Sr. Citizen exempti	on. You must apply by 3/1.					

Property description(s): 57 04 07 Ff 695.00

For more information, call your assessor at 716/307-3959

 PENALTY SCHEDULE
 Penalty/Interest
 Amount
 Total Due

 Due By:
 01/31/2017
 0.00
 2,070.20
 2,070.20

 02/28/2017
 20.70
 2,070.20
 2,090.90

 03/31/2017
 41.40
 2,070.20
 2,111.60

TOTAL TAXES DUE \$2,070.20

Apply For Third Party Notification By: 11/01/2017

Taxes paid by CA CH

CHECK BOX [ ] AND RETURN ENTIRE BILL FOR RECEIPT

Bill No. 000557 2017 TOWN & COUNTY TAXES 046000 54.001-3-12.2 RECEIVER'S STUB Mansfield Town of: Pay By: 01/31/2017 Bank Code 032 0.00 2,070.20 2,070.20 School: Catt-LV Central 02/28/2017 20.70 2,070.20 2,090.90 Property Address: 6081 Kahler Hill Rd TOTAL TAXES DUE 03/31/2017 41.40 2,070.20 2,111.60 \$2,070.20

Maguda Christopher L Maguda Audrey M 6081 Kahler Hill Rd Little Valley, NY 14755



\* For Fiscal Year 01/01/2017 to 12/31/2017

Bill No. Sequence No.

5.35

000718

950

Page No. 1 of 1

MAKE CHECKS PAYABLE TO:

\* Warrant Date 01/01/2017

Betty Jane Horning, Collector Town of Mansfield 7691 Toad Hollow Rd Little Valley, NY 14755 716-938-9360 716-257-9288

#### TO PAY IN PERSON

Monday 9:30AM-3:30PM Thursday 5PM-8PM Saturday 9AM-1PM At Mansfield Town Hall 7691 Toad Hollow Rd

# SWIS S/B/L ADDRESS & LEGAL DESCRIPTION & CK DIGIT

45.002-1-12.2 046000 Address: 7436 Barse Rd Town of: Mansfield Catt-LV Central School:

NYS Tax & Finance School District Code:

100,000

240 - Rural res

Roll Sect. 1

Parcel Acreage:

Account No. 1151 **Bank Code** 032

**Estimated State Aid:** 

CNTY 21,300,484

TOWN 143,891

#### PROPERTY TAXPAYER'S BILL OF RIGHTS

Polly Steven C

Polly Sarah L 19764 Riverview Ave

Rocky River, OH 44116

The Total Assessed Value of this property is:

For more information, call your assessor at 716/307-3959

The Uniform Percentage of Value used to establish assessments in your municipality was:

100.00 The assessor estimates the Full Market Value of this property as of July 1, 2015 was: 100,000

If you feel your assessment is too high, you have the right to seek a reduction in the future. For further information, please talk to your assessor or go to www.cattco.org/real\_property. Please note that the period for filing complaints on the above assessment has passed.

Value Tax Purpose Full Value Estimate Value Exemption Exemption Tax Purpose Full Value Estimate

PROPERTY TAXE	<u>S</u>		% Change From	Taxable Assessed Value or Units	Rates per \$1000	
Taxing Purpose		Total Tax Levy	Prior Year		<u>or per Unit</u>	Tax Amount
County Tax - 2017		54,596,538	2.2	100,000.00	12.855235	1,285.52
Town Tax - 2017		609,801	10.4	100,000.00	5.099040	509.90
Fire	TOTAL	55,000	1.0	100,000.00	1.249200	124.92
If 65 or over, and this is your primary residence, you may be						
eligible for a Sr. Citiz	zen exemption.	You must apply by 3/1.				

PENALTY SCHEDULE	Penalty/Interest	Amount	<b>Total Due</b>	TO
Due By: 01/31/2017	0.00	1,920.34	1,920.34	TO
02/28/2017	19.20	1,920.34	1,939.54	
03/31/2017	38.41	1,920.34	1,958.75	

DTAL TAXES DUE

\$1,920.34

000718

Apply For Third Party Notification By: 11/01/2017

#### CHECK BOX [ ] AND RETURN ENTIRE BILL FOR RECEIPT

RECEIVER'S STUB Mansfield Town of: Pay By: 01/31/2017 School: Catt-LV Central 02/28/2017 Property Address: 7436 Barse Rd

0.00 1,920.34 1,920,34 19.20 1,920.34 1,939.54 03/31/2017 38.41 1,920.34 1,958.75

2017 TOWN & COUNTY TAXES

Bank Code 032 TOTAL TAXES DUE \$1,920.34

046000 45.002-1-12.2

Bill No.

Polly Steven C Polly Sarah L 19764 Riverview Ave Rocky River, OH 44116



\* For Fiscal Year 01/01/2017 to 12/31/2017

\* Warrant Date 01/01/2017

Bill No. Sequence No.

000883 951

Page No. 1 of 1

#### MAKE CHECKS PAYABLE TO:

Betty Jane Horning, Collector Town of Mansfield 7691 Toad Hollow Rd Little Valley, NY 14755 716-938-9360 716-257-9288

#### TO PAY IN PERSON

Monday 9:30AM-3:30PM Thursday 5PM-8PM Saturday 9AM-1PM At Mansfield Town Hall 7691 Toad Hollow Rd

# SWIS S/B/L ADDRESS & LEGAL DESCRIPTION & CK DIGIT

54.001-3-2 046000

Address: 6253 Toad Hollow Rd

Town of: Mansfield Catt-LV Central School:

NYS Tax & Finance School District Code:

79,000

210 - 1 Family Res Roll Sect. 1

Parcel Acreage: 3.92 Account No. 0049 **Bank Code** 032

**Estimated State Aid:** 

CNTY 21,300,484

TOWN 143,891

PROPERTY TAXPAYER'S BILL OF RIGHTS

Tredo Lindsev C

6253 Toad Hollow Rd Little Valley, NY 14755

The Total Assessed Value of this property is:

For more information, call your assessor at 716/307-3959

The Uniform Percentage of Value used to establish assessments in your municipality was:

100.00 The assessor estimates the Full Market Value of this property as of July 1, 2015 was: 79,000

If you feel your assessment is too high, you have the right to seek a reduction in the future. For further information, please talk to your assessor or go to www.cattco.org/real\_property. Please note that the period for filing complaints on the above assessment has passed.

Value Tax Purpose Full Value Estimate Value Exemption Exemption Tax Purpose Full Value Estimate

PROPERTY TAXES			% Change From	Taxable Assessed Value or Units	Rates per \$1000		
Taxing Purpose		Total Tax Levy	Prior Year		or per Unit	Tax Amount	
County Tax - 2017		54,596,538	2.2	79,000.00	12.855235	1,015.56	
Town Tax - 2017		609,801	10.4	79,000.00	5.099040	402.82	
L.v. Fire Protection	TOTAL	21,500	0.0	79,000.00	.696210	55.00	
If 65 or over, and this is your primary residence, you may be							
eligible for a Sr. Citizer	n exemption.	You must apply by 3/1.					

Property description(s): 65/66 04 07

PENALTY SCHEDULE	Penaity/Interest	<u>Amount</u>	Total Due
Due By: 01/31/2017	0.00	1,473.38	1,473.38
02/28/2017	14.73	1,473.38	1,488.11
03/31/2017	29.47	1,473.38	1,502.85

TOTAL TAXES DUE

\$1,473.38

Apply For Third Party Notification By: 11/01/2017

#### CHECK BOX [ ] AND RETURN ENTIRE BILL FOR RECEIPT

Bill No. 000883 2017 TOWN & COUNTY TAXES 046000 RECEIVER'S STUB 54.001-3-2 Mansfield Town of: Pay By: 01/31/2017 Bank Code 032 0.00 1.473.38 1,473.38 School: Catt-LV Central 02/28/2017 14.73 1,473.38 1,488.11 Property Address: TOTAL TAXES DUE 6253 Toad Hollow Rd 29.47 1,473.38 1,502.85 03/31/2017 \$1,473.38

Tredo Lindsey C 6253 Toad Hollow Rd Little Valley, NY 14755



\* For Fiscal Year 01/01/2017 to 12/31/2017

\* Warrant Date 01/01/2017

Bill No. Sequence No. Page No.

000949 952

1 of 1

#### MAKE CHECKS PAYABLE TO:

Betty Jane Horning, Collector Town of Mansfield 7691 Toad Hollow Rd Little Valley, NY 14755 716-938-9360 716-257-9288

#### TO PAY IN PERSON

Monday 9:30AM-3:30PM Thursday 5PM-8PM Saturday 9AM-1PM At Mansfield Town Hall 7691 Toad Hollow Rd

Wolf Andrew J Emborsky Christy M 7590 Toad Hollow Rd Little Valley, NY 14755

#### SWIS S/B/L ADDRESS & LEGAL DESCRIPTION & CK DIGIT

36.004-1-31 046000

Address: 7590 Toad Hollow Rd

Town of: Mansfield Catt-LV Central School:

NYS Tax & Finance School District Code:

76,000

270 - Mfg housing Roll Sect. 1

Parcel Acreage: 14.80 Account No. 0422 **Bank Code** 032

**Estimated State Aid:** 

CNTY 21,300,484

TOWN 143,891

PROPERTY TAXPAYER'S BILL OF RIGHTS

The Total Assessed Value of this property is:

The Uniform Percentage of Value used to establish assessments in your municipality was: 100.00 The assessor estimates the Full Market Value of this property as of July 1, 2015 was: 76,000

If you feel your assessment is too high, you have the right to seek a reduction in the future. For further information, please talk to your assessor or go to www.cattco.org/real\_property. Please note that the period for filing complaints on the above assessment has passed.

For more information, call your assessor at 716/307-3959

Value Tax Purpose Full Value Estimate Value Exemption Exemption Tax Purpose Full Value Estimate

PROPERTY TAXES Taxing Purpose	Tota	al Tax Levy	% Change From <u>Prior Year</u>	Taxable Assessed Value or Units	Rates per \$1000 or per Unit	Tax Amount
County Tax - 2017		54,596,538	2.2	76,000.00	12.855235	977.00
•				*		
Town Tax - 2017		609,801	10.4	76,000.00	5.099040	387.53
Fire To	OTAL	55,000	1.0	76,000.00	1.249200	94.94
If 65 or over, and this is your primary residence, you may be						
eligible for a Sr. Citizen exemption. You must apply by 3/1.						

Property description(s): 39 04 07

PENALTY SCHEDULE	renaity/interest	Amount	Total Due
Due By: 01/31/2017	0.00	1,459.47	1,459.47
02/28/2017	14.59	1,459.47	1,474.06
03/31/2017	29.19	1,459.47	1,488.66

TOTAL TAXES DUE

\$1,459.47

Apply For Third Party Notification By: 11/01/2017

#### CHECK BOX [ ] AND RETURN ENTIRE BILL FOR RECEIPT

Bill No. 000949 2017 TOWN & COUNTY TAXES 046000 RECEIVER'S STUB 36.004-1-31 Mansfield Town of: Pay By: 01/31/2017 Bank Code 032 0.00 1,459,47 1,459,47 School: Catt-LV Central 02/28/2017 14.59 1,459.47 1,474.06 Property Address: 7590 Toad Hollow Rd TOTAL TAXES DUE 03/31/2017 29.19 1,459.47 1,488.66 \$1,459.47

Wolf Andrew J Emborsky Christy M 7590 Toad Hollow Rd Little Valley, NY 14755



\* For Fiscal Year 01/01/2017 to 12/31/2017

MAKE CHECKS PAYABLE TO:

\* Warrant Date 01/01/2017

Bill No. Sequence No.

Page No.

#### TO PAY IN PERSON

Betty Jane Horning, Collector Town of Mansfield 7691 Toad Hollow Rd Little Valley, NY 14755 716-938-9360 716-257-9288 Monday 9:30AM-3:30PM Thursday 5PM-8PM Saturday 9AM-1PM At Mansfield Town Hall 7691 Toad Hollow Rd

Yoo Steven R Yoo Jennifer A 28928 Millard Dr Bay Village, OH 44140

## SWIS S/B/L ADDRESS & LEGAL DESCRIPTION & CK DIGIT

046000 55.001-1-16.20

Address: 13 Dublin Meadows Rd

**Town of:** Mansfield **School:** Ellicottville Cent

**NYS Tax & Finance School District Code:** 

127,000

210 - 1 Family Res **Roll Sect.** 1

Parcel Acreage: 1.00 Account No. 0732 Bank Code 032

**Estimated State Aid:** 

CNTY 21,300,484

TOWN 143,891

PROPERTY TAXPAYER'S BILL OF RIGHTS

The Total Assessed Value of this property is:

For more information, call your assessor at 716/307-3959

The **Uniform Percentage of Value** used to establish assessments in your municipality was: 100.00
The assessor estimates the **Full Market Value** of this property **as of July 1, 2015 was:** 127,000

If you feel your assessment is too high, you have the right to seek a reduction in the future. For further information, please talk to your assessor or go to www.cattco.org/real\_property. Please note that the period for filing complaints on the above assessment has passed.

**Exemption** Value Tax Purpose Full Value Estimate **Exemption** Value Tax Purpose Full Value Estimate

PROPERTY TAXES Taxing Purpose	Total Tax Levy	% Change From Prior Year	<b>Taxable Assessed Value or Units</b>	Rates per \$1000 or per Unit	Tax Amount
County Tax - 2017	54,596,538	2.2	127,000.00	12.855235	1,632.61
Town Tax - 2017	609,801	10.4	127,000.00	5.099040	647.58
L.v. Fire Protection TOTAL	21,500	0.0	127,000.00	.696210	88.42
If 65 or over, and this is your prima	ry residence, you may be				
eligible for a Sr. Citizen exemption.	You must apply by 3/1.				

Property description(s): 17 04 07

renaity/interest	Amount	1 otal Due
0.00	2,368.61	2,368.61
23.69	2,368.61	2,392.30
47.37	2,368.61	2,415.98
	<b>0.00</b> 23.69	0.00         2,368.61           23.69         2,368.61

TOTAL TAXES DUE

\$2,368.61

Apply For Third Party Notification By: 11/01/2017

Taxes paid by \_\_\_\_\_CA CI

#### CHECK BOX [ ] AND RETURN ENTIRE BILL FOR RECEIPT

Bill No. 000959 2017 TOWN & COUNTY TAXES 046000 55.001-1-16.20 RECEIVER'S STUB Mansfield Town of: Pay By: 01/31/2017 Bank Code 032 0.00 2.368.61 2,368.61 School: Ellicottville Cent 02/28/2017 23.69 2,368.61 2,392.30 Property Address: 13 Dublin Meadows Rd TOTAL TAXES DUE 03/31/2017 47.37 2,368.61 2,415.98 \$2,368.61

Yoo Steven R Yoo Jennifer A 28928 Millard Dr Bay Village, OH 44140



\* For Fiscal Year 01/01/2017 to 12/31/2017

\* Warrant Date 01/01/2017

Bill No. Sequence No.

000026 954

Page No.

1 of 1

### MAKE CHECKS PAYABLE TO:

Betty Jane Horning, Collector Town of Mansfield 7691 Toad Hollow Rd Little Valley, NY 14755 716-938-9360 716-257-9288

#### TO PAY IN PERSON

Monday 9:30AM-3:30PM Thursday 5PM-8PM Saturday 9AM-1PM At Mansfield Town Hall 7691 Toad Hollow Rd

Allegany Mountain Resort Llc 1005 Pinnacle Way Greensburg, PA 15601

#### SWIS S/B/L ADDRESS & LEGAL DESCRIPTION & CK DIGIT

37.003-1-22 046000 Address: Plato Rd Town of: Mansfield Ellicottville Cent School:

NYS Tax & Finance School District Code:

7,500

7,500

582 - Camping park Roll Sect. 1 Parcel Acreage: 0.50

Account No. 0344 **Bank Code** 055

**Estimated State Aid:** 

CNTY 21,300,484

TOWN 143,891

PROPERTY TAXPAYER'S BILL OF RIGHTS The Total Assessed Value of this property is:

For more information, call your assessor at 716/307-3959

The Uniform Percentage of Value used to establish assessments in your municipality was: 100.00 The assessor estimates the Full Market Value of this property as of July 1, 2015 was:

If you feel your assessment is too high, you have the right to seek a reduction in the future. For further information, please talk to your assessor or go to www.cattco.org/real\_property. Please note that the period for filing complaints on the above assessment has passed.

Value Tax Purpose Full Value Estimate Value Exemption Exemption Tax Purpose Full Value Estimate

PROPERTY TAXES  Taxing Purpose		Total Tax Levy	% Change From <u>Prior Year</u>	Taxable Assessed Value or Units	Rates per \$1000 or per Unit	Tax Amount
County Tax - 2017		54,596,538	2.2	7,500.00	12.855235	96.41
Town Tax - 2017		609,801	10.4	7,500.00	5.099040	38.24
Fire	TOTAL	55,000	1.0	7,500.00	1.249200	9.37
If 65 or over, and this is	your primary	residence, you may be				
eligible for a Sr. Citizen exemption. You must apply by 3/1.						

Property description(s): 16 04 07

PENALTY SCHEDULE	Penaity/Interest	<u>Amount</u>	Total Due	
Due By: 01/31/2017	0.00	144.02	144.02	
02/28/2017	1.44	144.02	145.46	
03/31/2017	2.88	144.02	146.90	

TOTAL TAXES DUE

\$144.02

Apply For Third Party Notification By: 11/01/2017

#### CHECK BOX [ ] AND RETURN ENTIRE BILL FOR RECEIPT

Bill No. 000026 2017 TOWN & COUNTY TAXES 046000 RECEIVER'S STUB 37.003-1-22 Mansfield Town of: 144.02 Bank Code 055 Pay By: 01/31/2017 0.00 144.02 School: Ellicottville Cent 02/28/2017 1.44 144.02 145.46 Property Address: Plato Rd TOTAL TAXES DUE 03/31/2017 2.88 144.02 146.90 \$144.02

Allegany Mountain Resort Llc 1005 Pinnacle Way Greensburg, PA 15601



\* For Fiscal Year 01/01/2017 to 12/31/2017

\* Warrant Date 01/01/2017

Bill No. Sequence No. Page No.

000170

955 1 of 1

MAKE CHECKS PAYABLE TO:

Town of Mansfield

Betty Jane Horning, Collector 7691 Toad Hollow Rd Little Valley, NY 14755 716-938-9360 716-257-9288

TO PAY IN PERSON

Monday 9:30AM-3:30PM Thursday 5PM-8PM Saturday 9AM-1PM At Mansfield Town Hall 7691 Toad Hollow Rd

Chan Arthur Chan Shirley 5871 Selby Ct East Amherst, NY 14051 SWIS S/B/L ADDRESS & LEGAL DESCRIPTION & CK DIGIT

55.001-1-4.13 046000 Address: 6497 Watson Rd Town of: Mansfield Ellicottville Cent School:

NYS Tax & Finance School District Code:

210 - 1 Family Res Roll Sect. 1

428,100

Parcel Acreage: 5.77

Account No. 1060 **Bank Code** 055

**Estimated State Aid:** 

CNTY 21,300,484

TOWN 143,891

PROPERTY TAXPAYER'S BILL OF RIGHTS The Total Assessed Value of this property is:

For more information, call your assessor at 716/307-3959

The Uniform Percentage of Value used to establish assessments in your municipality was: 100.00 The assessor estimates the Full Market Value of this property as of July 1, 2015 was: 428,100

If you feel your assessment is too high, you have the right to seek a reduction in the future. For further information, please talk to your assessor or go to www.cattco.org/real\_property. Please note that the period for filing complaints on the above assessment has passed.

Value Tax Purpose Full Value Estimate Value Exemption Exemption Tax Purpose Full Value Estimate

PROPERTY TAXES <u>Taxing Purpose</u>	Total Tax Levy	% Change From <u>Prior Year</u>	Taxable Assessed Value or Units	Rates per \$1000 or per Unit	Tax Amount
County Tax - 2017	54,596,538	2.2	428,100.00	12.855235	5,503.33
Town Tax - 2017	609,801	10.4	428,100.00	5.099040	2,182.90
Evil Fire Protection TOTAL	24,291	0.0	428,100.00	.525293	224.88
If 65 or over, and this is your primary residence, you may be					
eligible for a Sr. Citizen exempti	on. You must apply by 3/1.				

Property description(s): 11 04 07

Penalty/Interest	<u>Amount</u>	Total Due
0.00	7,911.11	7,911.11
79.11	7,911.11	7,990.22
158.22	7,911.11	8,069.33
	<b>0.00</b> 79.11	<b>0.00 7,911.11</b> 79.11 7,911.11

TOTAL TAXES DUE

\$7,911.11

Apply For Third Party Notification By: 11/01/2017

#### CHECK BOX [ ] AND RETURN ENTIRE BILL FOR RECEIPT

Bill No. 000170 2017 TOWN & COUNTY TAXES 046000 55.001-1-4.13 RECEIVER'S STUB Mansfield Town of: Pay By: 01/31/2017 Bank Code 055 0.00 7.911.11 7.911.11 School: Ellicottville Cent 02/28/2017 79.11 7,911.11 7,990.22 6497 Watson Rd Property Address: TOTAL TAXES DUE 03/31/2017 158.22 7,911.11 8,069.33 \$7,911.11

Chan Arthur Chan Shirley 5871 Selby Ct East Amherst, NY 14051



\* For Fiscal Year 01/01/2017 to 12/31/2017

\* Warrant Date 01/01/2017

Bill No. Sequence No.

000258 956

Page No.

1 of 1

#### MAKE CHECKS PAYABLE TO:

Betty Jane Horning, Collector Town of Mansfield 7691 Toad Hollow Rd Little Valley, NY 14755 716-938-9360 716-257-9288

#### TO PAY IN PERSON

Monday 9:30AM-3:30PM Thursday 5PM-8PM Saturday 9AM-1PM At Mansfield Town Hall 7691 Toad Hollow Rd

**Dunkleman Russell** Dunkleman Trace 7939 Erdman Hill Rd Little Valley, NY 14755

#### SWIS S/B/L ADDRESS & LEGAL DESCRIPTION & CK DIGIT

36.004-1-12.3 046000

Address: 7939 Erdman Hill Rd

Town of: Mansfield Ellicottville Cent School:

NYS Tax & Finance School District Code:

190,000

100.00

210 - 1 Family Res Roll Sect. 1

Parcel Acreage: 10.00 Account No. 0957 **Bank Code** 081

**Estimated State Aid:** 

CNTY 21,300,484

TOWN 143,891

PROPERTY TAXPAYER'S BILL OF RIGHTS The Total Assessed Value of this property is:

The Uniform Percentage of Value used to establish assessments in your municipality was:

The assessor estimates the Full Market Value of this property as of July 1, 2015 was: 190,000 If you feel your assessment is too high, you have the right to seek a reduction in the future. For further information, please talk to your assessor or go to www.cattco.org/real\_property. Please note that the period for filing complaints

on the above assessment has passed.

For more information, call your assessor at 716/307-3959

Value Tax Purpose Full Value Estimate Value Exemption Exemption Tax Purpose Full Value Estimate

PROPERTY TAXES <u>Taxing Purpose</u>		Total Tax Levy	% Change From <u>Prior Year</u>	Taxable Assessed Value or Units	Rates per \$1000 or per Unit	Tax Amount
County Tax - 2017		54,596,538	2.2	190,000.00	12.855235	2,442.49
Town Tax - 2017		609,801	10.4	190,000.00	5.099040	968.82
Fire	TOTAL	55,000	1.0	190,000.00	1.249200	237.35
If 65 or over, and this is	s your primar	y residence, you may be				
eligible for a Sr. Citizen exemption. You must apply by 3/1.						

Property description(s): 24/32 04 07

PENALTY SCHEDULE	Penaity/Interest	<u>Amount</u>	Total Due
Due By: 01/31/2017	0.00	3,648.66	3,648.66
02/28/2017	36.49	3,648.66	3,685.15
03/31/2017	72.97	3,648.66	3,721.63

TOTAL TAXES DUE

\$3,648.66

Apply For Third Party Notification By: 11/01/2017

#### CHECK BOX [ ] AND RETURN ENTIRE BILL FOR RECEIPT

Bill No. 000258 2017 TOWN & COUNTY TAXES 046000 36.004-1-12.3 RECEIVER'S STUB Mansfield Town of: Pay By: 01/31/2017 Bank Code 081 0.00 3,648.66 3,648.66 School: Ellicottville Cent 02/28/2017 36.49 3,648.66 3,685.15 Property Address: 7939 Erdman Hill Rd TOTAL TAXES DUE 03/31/2017 72.97 3,648.66 3,721.63 \$3,648.66

Dunkleman Russell **Dunkleman Trace** 7939 Erdman Hill Rd Little Valley, NY 14755



\* For Fiscal Year 01/01/2017 to 12/31/2017

\* Warrant Date 01/01/2017

Bill No. Sequence No.

000389 957

Page No. 1 of 1

Roll Sect. 1

#### MAKE CHECKS PAYABLE TO:

Betty Jane Horning, Collector Town of Mansfield 7691 Toad Hollow Rd Little Valley, NY 14755 716-938-9360 716-257-9288

#### TO PAY IN PERSON

Monday 9:30AM-3:30PM Thursday 5PM-8PM Saturday 9AM-1PM At Mansfield Town Hall 7691 Toad Hollow Rd

SWIS S/B/L ADDRESS & LEGAL DESCRIPTION & CK DIGIT

45.004-1-11.1 046000 Address: 7880 Watson Rd Town of: Mansfield Ellicottville Cent School:

NYS Tax & Finance School District Code:

210 - 1 Family Res Parcel Acreage: 1.60 0211

91,500

100.00

91,500

Account No. **Bank Code** 081

**Estimated State Aid:** 

CNTY 21,300,484

TOWN 143,891

PROPERTY TAXPAYER'S BILL OF RIGHTS

Hasper Larry J

Hasper Donna J 7880 Watson Rd

Salamanca, NY 14779

The Total Assessed Value of this property is:

The Uniform Percentage of Value used to establish assessments in your municipality was: The assessor estimates the Full Market Value of this property as of July 1, 2015 was:

If you feel your assessment is too high, you have the right to seek a reduction in the future. For further information, please talk to your assessor or go to www.cattco.org/real\_property. Please note that the period for filing complaints

on the above assessment has passed.

For more information, call your assessor at 716/307-3959

Value Tax Purpose Full Value Estimate Value Exemption Exemption Tax Purpose Full Value Estimate

PROPERTY TAXES  Taxing Purpose	<u>Total Tax Levy</u>	% Change From <u>Prior Year</u>	<b>Taxable Assessed Value or Units</b>	Rates per \$1000 or per Unit	Tax Amount
County Tax - 2017	54,596,538	2.2	91,500.00	12.855235	1,176.25
Town Tax - 2017	609,801	10.4	91,500.00	5.099040	466.56
Fire TO	TAL 55,000	1.0	91,500.00	1.249200	114.30
If 65 or over, and this is your primary residence, you may be					
eligible for a Sr. Citizen exemption. You must apply by 3/1.					

Property description(s): 28 04 07

PENALTY SCHEDULE	renaity/interest	Amount	<u> 1 otai Due</u>
Due By: 01/31/2017	0.00	1,757.11	1,757.11
02/28/2017	17.57	1,757.11	1,774.68
03/31/2017	35.14	1,757.11	1,792.25

TOTAL TAXES DUE

\$1,757.11

Apply For Third Party Notification By: 11/01/2017

#### CHECK BOX [ ] AND RETURN ENTIRE BILL FOR RECEIPT

Bill No. 000389 2017 TOWN & COUNTY TAXES 046000 45.004-1-11.1 RECEIVER'S STUB Mansfield Town of: Pay By: 01/31/2017 Bank Code 081 0.00 1.757.11 1.757.11 School: Ellicottville Cent 02/28/2017 17.57 1,757.11 1,774.68 Property Address: 7880 Watson Rd TOTAL TAXES DUE 1,757.11 03/31/2017 35.14 1,792.25 \$1,757.11

Hasper Larry J Hasper Donna J 7880 Watson Rd Salamanca, NY 14779



\* For Fiscal Year 01/01/2017 to 12/31/2017

\* Warrant Date 01/01/2017

Bill No. Sequence No.

000514 958

1 of 1

Page No.

#### MAKE CHECKS PAYABLE TO:

Betty Jane Horning, Collector Town of Mansfield 7691 Toad Hollow Rd Little Valley, NY 14755 716-938-9360 716-257-9288

#### TO PAY IN PERSON

Monday 9:30AM-3:30PM Thursday 5PM-8PM Saturday 9AM-1PM At Mansfield Town Hall 7691 Toad Hollow Rd

# SWIS S/B/L ADDRESS & LEGAL DESCRIPTION & CK DIGIT

45.004-1-16.3 046000 Address: 7620 Watson Rd Town of: Mansfield Ellicottville Cent School:

NYS Tax & Finance School District Code:

154,000

100.00

210 - 1 Family Res Roll Sect. 1

Parcel Acreage: 5.15 Account No. 1122 **Bank Code** 081

**Estimated State Aid:** 

CNTY 21,300,484

TOWN 143,891

#### PROPERTY TAXPAYER'S BILL OF RIGHTS

Lafollette Caroline A

7620 Watson Rd Ellicottville, NY 14731

The Total Assessed Value of this property is:

The Uniform Percentage of Value used to establish assessments in your municipality was:

The assessor estimates the Full Market Value of this property as of July 1, 2015 was: 154,000 If you feel your assessment is too high, you have the right to seek a reduction in the future. For further information, please talk to your assessor or go to www.cattco.org/real\_property. Please note that the period for filing complaints

on the above assessment has passed.

For more information, call your assessor at 716/307-3959

Value Tax Purpose Full Value Estimate Value Exemption Exemption Tax Purpose Full Value Estimate

PROPERTY TAXE	<u>S</u>		% Change From	Taxable Assessed Value or Units	Rates per \$1000	
Taxing Purpose		Total Tax Levy	Prior Year		or per Unit	Tax Amount
County Tax - 2017		54,596,538	2.2	154,000.00	12.855235	1,979.71
Town Tax - 2017		609,801	10.4	154,000.00	5.099040	785.25
Fire	TOTAL	55,000	1.0	154,000.00	1.249200	192.38
If 65 or over, and this is your primary residence, you may be						
eligible for a Sr. Citizen exemption. You must apply by 3/1.						

PENALTY SCHEDULE		Penalty/Interest	Amount	<b>Total Due</b>	
Due By:	01/31/2017	0.00	2,957.34	2,957.34	
	02/28/2017	29.57	2,957.34	2,986.91	
	03/31/2017	59.15	2,957.34	3,016.49	

TOTAL TAXES DUE

\$2,957.34

Apply For Third Party Notification By: 11/01/2017

7620 Watson Rd

#### CHECK BOX [ ] AND RETURN ENTIRE BILL FOR RECEIPT

2017 TOWN & COUNTY TAXES RECEIVER'S STUB Mansfield Town of: School: Ellicottville Cent

Pay By: 01/31/2017 0.00 2,957,34 02/28/2017 29.57 2,957.34 03/31/2017 59.15 2,957.34

Bank Code 081 2,957.34 2,986.91 3,016.49

Bill No.

TOTAL TAXES DUE \$2,957.34

046000 45.004-1-16.3

000514

Lafollette Caroline A 7620 Watson Rd Ellicottville, NY 14731

Property Address:



\* For Fiscal Year 01/01/2017 to 12/31/2017

Bill No. Sequence No. Page No.

000580 959

1 of 1

Roll Sect. 1

\* Warrant Date 01/01/2017

#### MAKE CHECKS PAYABLE TO:

Betty Jane Horning, Collector Town of Mansfield 7691 Toad Hollow Rd Little Valley, NY 14755 716-938-9360 716-257-9288

#### TO PAY IN PERSON

Monday 9:30AM-3:30PM Thursday 5PM-8PM Saturday 9AM-1PM At Mansfield Town Hall 7691 Toad Hollow Rd

Martin Hans Martin Elizabeth 4009 Summit Ct

Mississauga Ontario, Canada

L5L 3C2

#### SWIS S/B/L ADDRESS & LEGAL DESCRIPTION & CK DIGIT

54.002-1-11.30 046000 Address: 6 Dublin Ter Town of: Mansfield Catt-LV Central School:

NYS Tax & Finance School District Code:

210 - 1 Family Res

295,000

100.00

295,000

Parcel Acreage: 5.29 Account No. 0889 **Bank Code** 081

**Estimated State Aid:** 

CNTY 21,300,484

TOWN 143,891

PROPERTY TAXPAYER'S BILL OF RIGHTS

The Total Assessed Value of this property is:

The Uniform Percentage of Value used to establish assessments in your municipality was: The assessor estimates the Full Market Value of this property as of July 1, 2015 was:

If you feel your assessment is too high, you have the right to seek a reduction in the future. For further information, please talk to your assessor or go to www.cattco.org/real\_property. Please note that the period for filing complaints

on the above assessment has passed.

For more information, call your assessor at 716/307-3959

Value Tax Purpose Full Value Estimate Value Exemption Exemption Tax Purpose Full Value Estimate

PROPERTY TAXES <u>Taxing Purpose</u>	Total Tax Levy	% Change From <u>Prior Year</u>	Taxable Assessed Value or Units	Rates per \$1000 or per Unit	Tax Amount	
County Tax - 2017	54,596,538	2.2	295,000.00	12.855235	3,792.29	
Town Tax - 2017	609,801	10.4	295,000.00	5.099040	1,504.22	
L.v. Fire Protection TOTAL	21,500	0.0	295,000.00	.696210	205.38	
If 65 or over, and this is your primary residence, you may be						
eligible for a Sr. Citizen exemption. You must apply by 3/1.						

Property description(s): 34 04 07

r enanty/interest	Amount	<u> 1 otai Due</u>
0.00	5,501.89	5,501.89
55.02	5,501.89	5,556.91
110.04	5,501.89	5,611.93
	<b>0.00</b> 55.02	55.02 5,501.89

TOTAL TAXES DUE

\$5,501.89

Apply For Third Party Notification By: 11/01/2017

#### CHECK BOX [ ] AND RETURN ENTIRE BILL FOR RECEIPT

Bill No. 000580 2017 TOWN & COUNTY TAXES 046000 54.002-1-11.30 RECEIVER'S STUB Mansfield Town of: Pay By: 01/31/2017 Bank Code 081 0.00 5.501.89 5,501.89 School: Catt-LV Central 02/28/2017 55.02 5,501.89 5,556.91 Property Address: 6 Dublin Ter TOTAL TAXES DUE 03/31/2017 110.04 5,611.93 5.501.89 \$5,501.89

Martin Hans Martin Elizabeth 4009 Summit Ct Mississauga Ontario, Canada L5L 3C2



\* For Fiscal Year 01/01/2017 to 12/31/2017

\* Warrant Date 01/01/2017

Bill No. Sequence No.

Page No.

000602

1 of 1

Roll Sect. 1

960

### MAKE CHECKS PAYABLE TO:

Betty Jane Horning, Collector Town of Mansfield 7691 Toad Hollow Rd Little Valley, NY 14755 716-938-9360 716-257-9288

#### TO PAY IN PERSON

Monday 9:30AM-3:30PM Thursday 5PM-8PM Saturday 9AM-1PM At Mansfield Town Hall 7691 Toad Hollow Rd

Town of: Mansfield

55.001-1-10.13

Ellicottville Cent School:

046000

Address:

NYS Tax & Finance School District Code:

6391 Woodard Rd

SWIS S/B/L ADDRESS & LEGAL DESCRIPTION & CK DIGIT

210 - 1 Family Res Parcel Acreage: 3.80 0805

Account No. **Bank Code** 081

CNTY 21,300,484 **Estimated State Aid:** 208,000

100.00

208,000

TOWN 143,891

PROPERTY TAXPAYER'S BILL OF RIGHTS

McCusker Brian E

McCusker Julia A 223 Toles Rd

Coudersport, PA 16915

The Total Assessed Value of this property is:

The Uniform Percentage of Value used to establish assessments in your municipality was: The assessor estimates the Full Market Value of this property as of July 1, 2015 was:

If you feel your assessment is too high, you have the right to seek a reduction in the future. For further information, please talk to your assessor or go to www.cattco.org/real\_property. Please note that the period for filing complaints

on the above assessment has passed.

Value Tax Purpose Full Value Estimate Value Exemption Exemption Tax Purpose Full Value Estimate

PROPERTY TAXES <u>Taxing Purpose</u>		Total Tax Levy	% Change From <u>Prior Year</u>	Taxable Assessed Value or Units	Rates per \$1000 or per Unit	Tax Amount
County Tax - 2017		54,596,538	2.2	208,000.00	12.855235	2,673.89
Town Tax - 2017		609,801	10.4	208,000.00	5.099040	1,060.60
Evil Fire Protection T	OTAL	24,291	0.0	208,000.00	.525293	109.26
If 65 or over, and this is your primary residence, you may be						

eligible for a Sr. Citizen exemption. You must apply by 3/1. For more information, call your assessor at 716/307-3959

Property description(s): 18 04 07

Ff 348.54

PENALTY SCHEDULE		Penalty/Interest	<u>Amount</u>	Total Due
Due By:	01/31/2017	0.00	3,843.75	3,843.75
	02/28/2017	38.44	3,843.75	3,882.19
	03/31/2017	76.88	3,843.75	3,920.63

TOTAL TAXES DUE

\$3,843.75

Apply For Third Party Notification By: 11/01/2017

6391 Woodard Rd

#### CHECK BOX [ ] AND RETURN ENTIRE BILL FOR RECEIPT

2017 TOWN & COUNTY TAXES RECEIVER'S STUB Mansfield Town of: School: Ellicottville Cent

Pay By: 01/31/2017 02/28/2017 03/31/2017

0.00 3.843.75 38.44 3,843.75 76.88 3.843.75

3.843.75 3,882.19 3,920.63

Bill No. 000602 046000 55.001-1-10.13 Bank Code 081

TOTAL TAXES DUE \$3,843.75

McCusker Brian E McCusker Julia A 223 Toles Rd Coudersport, PA 16915

Property Address:



\* For Fiscal Year 01/01/2017 to 12/31/2017

\* Warrant Date 01/01/2017

Bill No. Sequence No.

000660

Page No.

961 1 of 1

#### MAKE CHECKS PAYABLE TO:

Betty Jane Horning, Collector Town of Mansfield 7691 Toad Hollow Rd Little Valley, NY 14755 716-938-9360 716-257-9288

#### TO PAY IN PERSON

Monday 9:30AM-3:30PM Thursday 5PM-8PM Saturday 9AM-1PM At Mansfield Town Hall 7691 Toad Hollow Rd

Nichols Jack L Nichols Kathryn J 50898 Rothbury Dr Granger, IN 46530-6837

#### SWIS S/B/L ADDRESS & LEGAL DESCRIPTION & CK DIGIT

46.003-1-21.25 046000 Address: 6617 Plum Creek Rd

Town of: Mansfield Ellicottville Cent School:

NYS Tax & Finance School District Code:

320,000

100.00

320,000

210 - 1 Family Res Roll Sect. 1

Parcel Acreage: 5.09 0649 Account No. **Bank Code** 081

**Estimated State Aid:** 

CNTY 21,300,484

TOWN 143,891

PROPERTY TAXPAYER'S BILL OF RIGHTS

The Total Assessed Value of this property is:

For more information, call your assessor at 716/307-3959

The Uniform Percentage of Value used to establish assessments in your municipality was: The assessor estimates the Full Market Value of this property as of July 1, 2015 was:

If you feel your assessment is too high, you have the right to seek a reduction in the future. For further information, please talk to your assessor or go to www.cattco.org/real\_property. Please note that the period for filing complaints on the above assessment has passed.

Value Tax Purpose Full Value Estimate Value Exemption Exemption Tax Purpose Full Value Estimate

PROPERTY TAXES <u>Taxing Purpose</u>	Total Tax Levy	% Change From <u>Prior Year</u>	Taxable Assessed Value or Units	Rates per \$1000 or per Unit	Tax Amount	
County Tax - 2017	54,596,538	2.2	320,000.00	12.855235	4,113.68	
Town Tax - 2017	609,801	10.4	320,000.00	5.099040	1,631.69	
Evil Fire Protection TOTAL	24,291	0.0	320,000.00	.525293	168.09	
If 65 or over, and this is your primar	ry residence, you may be					
eligible for a Sr. Citizen exemption. You must apply by 3/1.						

Property description(s): 03	04 07 Lot	9 Plum Creek N	Ff 390.00
PENALTY SCHEDULE	Penalty/Interest	<b>Amount</b>	<b>Total Due</b>
Due By: 01/31/2017	0.00	5,913.46	5,913.46
02/28/2017	59.13	5,913.46	5,972.59
03/31/2017	118.27	5,913.46	6,031.73

TOTAL TAXES DUE

\$5,913.46

Apply For Third Party Notification By: 11/01/2017

#### CHECK BOX [ ] AND RETURN ENTIRE BILL FOR RECEIPT

Bill No. 000660 2017 TOWN & COUNTY TAXES 046000 46.003-1-21.25 RECEIVER'S STUB Mansfield Town of: Pay By: 01/31/2017 Bank Code 081 0.00 5.913.46 5.913.46 School: Ellicottville Cent 02/28/2017 59.13 5,913.46 5,972.59 Property Address: 6617 Plum Creek Rd TOTAL TAXES DUE 118.27 5,913.46 6,031.73 03/31/2017 \$5,913.46

Nichols Jack L Nichols Kathrvn J 50898 Rothbury Dr Granger, IN 46530-6837



\* For Fiscal Year 01/01/2017 to 12/31/2017

MAKE CHECKS PAYABLE TO:

\* Warrant Date 01/01/2017

Bill No. Sequence No.

000665

Page No.

962 1 of 1

#### SWIS S/B/L ADDRESS & LEGAL DESCRIPTION & CK DIGIT TO PAY IN PERSON

Betty Jane Horning, Collector Town of Mansfield 7691 Toad Hollow Rd Little Valley, NY 14755 716-938-9360 716-257-9288

Monday 9:30AM-3:30PM Thursday 5PM-8PM Saturday 9AM-1PM At Mansfield Town Hall 7691 Toad Hollow Rd

Northrup John D Northrup Anne 97 Elizabeth St Ellicottville, NY 14731

55.001-1-6 046000 Address: Woodard Rd Town of: Mansfield Ellicottville Cent School:

NYS Tax & Finance School District Code:

323 - Vacant rural 40.00

100.00

64,700

Roll Sect. 1

Parcel Acreage: Account No. 0430 **Bank Code** 081

**Estimated State Aid:** 

CNTY 21,300,484

TOWN 143,891 64,700

PROPERTY TAXPAYER'S BILL OF RIGHTS The Total Assessed Value of this property is:

For more information, call your assessor at 716/307-3959

The Uniform Percentage of Value used to establish assessments in your municipality was: The assessor estimates the Full Market Value of this property as of July 1, 2015 was:

If you feel your assessment is too high, you have the right to seek a reduction in the future. For further information, please talk to your assessor or go to www.cattco.org/real\_property. Please note that the period for filing complaints on the above assessment has passed.

Value Tax Purpose Full Value Estimate Value Exemption Exemption Tax Purpose Full Value Estimate

PROPERTY TAXES	<u>}</u>		% Change From	Taxable Assessed Value or Units	Rates per \$1000	
Taxing Purpose		Total Tax Levy	Prior Year		or per Unit	Tax Amount
County Tax - 2017		54,596,538	2.2	64,700.00	12.855235	831.73
Town Tax - 2017		609,801	10.4	64,700.00	5.099040	329.91
<b>Evil Fire Protection</b>	TOTAL	24,291	0.0	64,700.00	.525293	33.99
If 65 or over, and this is your primary residence, you may be						
eligible for a Sr. Citizen exemption. You must apply by 3/1.						

Property description(s): 10 04 07

Penalty/Interest	Amount	<u> 1 otal Due</u>
0.00	1,195.63	1,195.63
11.96	1,195.63	1,207.59
23.91	1,195.63	1,219.54
	<b>0.00</b> 11.96	0.00     1,195.63       11.96     1,195.63

TOTAL TAXES DUE

\$1,195.63

Apply For Third Party Notification By: 11/01/2017

#### CHECK BOX [ ] AND RETURN ENTIRE BILL FOR RECEIPT

Bill No. 000665 2017 TOWN & COUNTY TAXES 046000 RECEIVER'S STUB 55.001-1-6 Mansfield Town of: Pay By: 01/31/2017 Bank Code 081 0.00 1.195.63 1.195.63 School: Ellicottville Cent 02/28/2017 11.96 1,195.63 1,207.59 Property Address: Woodard Rd TOTAL TAXES DUE 03/31/2017 1,195.63 1,219.54 23.91 \$1,195.63

Northrup John D Northrup Anne 97 Elizabeth St Ellicottville, NY 14731



\* For Fiscal Year 01/01/2017 to 12/31/2017

\* Warrant Date 01/01/2017

Bill No. Sequence No.

000667 963

nence No. 963 Page No. 1 of 1

### MAKE CHECKS PAYABLE TO:

Betty Jane Horning, Collector Town of Mansfield 7691 Toad Hollow Rd Little Valley, NY 14755 716-938-9360 716-257-9288

#### TO PAY IN PERSON

Monday 9:30AM-3:30PM Thursday 5PM-8PM Saturday 9AM-1PM At Mansfield Town Hall 7691 Toad Hollow Rd

# SWIS S/B/L ADDRESS & LEGAL DESCRIPTION & CK DIGIT

046000 55.001-1-17.10

Address: 7624 Dublin Hollow Rd

**Town of:** Mansfield **School:** Ellicottville Cent

NYS Tax & Finance School District Code:

176,000

100.00

210 - 1 Family Res **Roll Sect.** 1

Parcel Acreage: 6.50 Account No. 1116 Bank Code 081

**Estimated State Aid:** 

CNTY 21,300,484

TOWN 143,891

PROPERTY TAXPAYER'S BILL OF RIGHTS

Northrup Karl W

7624 Dublin Rd Salamanca, NY 14779

The Total Assessed Value of this property is:

The Uniform Percentage of Value used to establish assessments in your municipality was:

The assessor estimates the **Full Market Value** of this property **as of July 1, 2015 was:** 176,000 **If you feel your assessment is too high, you have the right to seek a reduction in the future. For further information,** 

If you feel your assessment is too high, you have the right to seek a reduction in the future. For further information, please talk to your assessor or go to www.cattco.org/real\_property. Please note that the period for filing complaints on the above assessment has passed.

<u>Exemption</u> <u>Value</u> <u>Tax Purpose</u> <u>Full Value Estimate</u> <u>Exemption</u> <u>Value</u> <u>Tax Purpose</u> <u>Full Value Estimate</u>

PROPERTY TAXES		% Change From	Taxable Assessed Value or Units	Rates per \$1000		
Taxing Purpose	Total Tax Levy	Prior Year		or per Unit	Tax Amount	
County Tax - 2017	54,596,538	2.2	176,000.00	12.855235	2,262.52	
Town Tax - 2017	609,801	10.4	176,000.00	5.099040	897.43	
L.v. Fire Protection TOTA	AL 21,500	0.0	176,000.00	.696210	122.53	
If 65 or over, and this is your primary residence, you may be						
eligible for a Sr. Citizen exemption. You must apply by 3/1.						
For more information, call your assessor at 716/307-3959						

PENALTY SCHEDULE	Penalty/Interest	<b>Amount</b>	<b>Total Due</b>	TOTAL TAVECDIE
Due By: 01/31/2017	0.00	3,282.48	3,282.48	TOTAL TAXES DUE
02/28/2017	32.82	3,282.48	3,315.30	
03/31/2017	65.65	3,282.48	3,348.13	

\$3,282.48

Apply For Third Party Notification By: 11/01/2017

Taxes paid by \_\_\_\_\_CA CH

#### CHECK BOX [ ] AND RETURN ENTIRE BILL FOR RECEIPT

Bill No. 000667 2017 TOWN & COUNTY TAXES 046000 55.001-1-17.10 RECEIVER'S STUB Mansfield Town of: Pay By: 01/31/2017 Bank Code 081 0.00 3,282,48 3,282,48 School: Ellicottville Cent 02/28/2017 32.82 3,282.48 3,315.30 Property Address: 7624 Dublin Hollow Rd TOTAL TAXES DUE 03/31/2017 65.65 3,282.48 3,348.13 \$3,282.48

Northrup Karl W 7624 Dublin Rd Salamanca, NY 14779



\* For Fiscal Year 01/01/2017 to 12/31/2017

\* Warrant Date 01/01/2017

Bill No. Sequence No.

000865 964

Page No.

1 of 1

### MAKE CHECKS PAYABLE TO:

Betty Jane Horning, Collector Town of Mansfield 7691 Toad Hollow Rd Little Valley, NY 14755 716-938-9360 716-257-9288

#### TO PAY IN PERSON

Monday 9:30AM-3:30PM Thursday 5PM-8PM Saturday 9AM-1PM At Mansfield Town Hall 7691 Toad Hollow Rd

SWIS S/B/L ADDRESS & LEGAL DESCRIPTION & CK DIGIT

45.018-1-13.1 046000

Address: 6730 Toad Hollow Rd

Town of: Mansfield Catt-LV Central School:

NYS Tax & Finance School District Code:

260 - Seasonal res Roll Sect. 1

Parcel Acreage: 9.25 Account No. 0493

**Bank Code** 081

43,200

**Estimated State Aid:** 

CNTY 21,300,484

TOWN 143,891

PROPERTY TAXPAYER'S BILL OF RIGHTS

Teller Stephen T

Cheektowaga, NY 14227

Teller Jill 79 Constance

The Total Assessed Value of this property is:

The Uniform Percentage of Value used to establish assessments in your municipality was: 100.00 The assessor estimates the Full Market Value of this property as of July 1, 2015 was: 43,200

If you feel your assessment is too high, you have the right to seek a reduction in the future. For further information, please talk to your assessor or go to www.cattco.org/real\_property. Please note that the period for filing complaints

on the above assessment has passed.

For more information, call your assessor at 716/307-3959

Value Tax Purpose Full Value Estimate Value Exemption Exemption Tax Purpose Full Value Estimate

PROPERTY TAXES <u>Taxing Purpose</u>	Total Tax Levy	% Change From <u>Prior Year</u>	Taxable Assessed Value or Units	Rates per \$1000 or per Unit	Tax Amount
County Tax - 2017	54,596,538	2.2	43,200.00	12.855235	555.35
Town Tax - 2017	609,801	10.4	43,200.00	5.099040	220.28
L.v. Fire Protection TOTAL	21,500	0.0	43,200.00	.696210	30.08
If 65 or over, and this is your prima	ary residence, you may be				
eligible for a Sr. Citizen exemption	1. You must apply by 3/1.				

Property description(s): 59 04 07 Indian Village Sub Div

PENALTY SCHEDULE	Penalty/Interest	<u>Amount</u>	Total Due
Due By: 01/31/2017	0.00	805.71	805.71
02/28/2017	8.06	805.71	813.77
03/31/2017	16.11	805.71	821.82

TOTAL TAXES DUE

\$805.71

Apply For Third Party Notification By: 11/01/2017

#### CHECK BOX [ ] AND RETURN ENTIRE BILL FOR RECEIPT

Bill No. 000865 2017 TOWN & COUNTY TAXES 046000 45.018-1-13.1 RECEIVER'S STUB Mansfield Town of: 805.71 Bank Code 081 Pay By: 01/31/2017 0.00 805.71 School: Catt-LV Central 02/28/2017 8.06 805.71 813.77 Property Address: 6730 Toad Hollow Rd TOTAL TAXES DUE 03/31/2017 805.71 821.82 16.11 \$805.71

Teller Stephen T Teller Jill 79 Constance Cheektowaga, NY 14227



\* For Fiscal Year 01/01/2017 to 12/31/2017

\* Warrant Date 01/01/2017

Bill No. Sequence No.

000866 965

Page No.

1 of 1

MAKE CHECKS PAYABLE TO:

Betty Jane Horning, Collector Town of Mansfield 7691 Toad Hollow Rd Little Valley, NY 14755 716-938-9360 716-257-9288

TO PAY IN PERSON

Monday 9:30AM-3:30PM Thursday 5PM-8PM Saturday 9AM-1PM At Mansfield Town Hall 7691 Toad Hollow Rd

Teller Stephen T Teller Jill 79 Constance

Cheektowaga, NY 14227

SWIS S/B/L ADDRESS & LEGAL DESCRIPTION & CK DIGIT

45.018-1-28 046000

Address: 6724 Toad Hollow Rd

Town of: Mansfield Catt-LV Central School:

NYS Tax & Finance School District Code:

12,000

260 - Seasonal res Roll Sect. 1

Parcel Acreage: 3.05 Account No. 0474 **Bank Code** 081

**Estimated State Aid:** 

CNTY 21,300,484

TOWN 143,891

PROPERTY TAXPAYER'S BILL OF RIGHTS

The Total Assessed Value of this property is:

The Uniform Percentage of Value used to establish assessments in your municipality was: 100.00 The assessor estimates the Full Market Value of this property as of July 1, 2015 was: 12,000

If you feel your assessment is too high, you have the right to seek a reduction in the future. For further information, please talk to your assessor or go to www.cattco.org/real\_property. Please note that the period for filing complaints on the above assessment has passed.

For more information, call your assessor at 716/307-3959

Value Tax Purpose Full Value Estimate Value Exemption Exemption Tax Purpose Full Value Estimate

PROPERTY TAXES <u>Taxing Purpose</u>	Total Tax Levy	% Change From <u>Prior Year</u>	<b>Taxable Assessed Value or Units</b>	Rates per \$1000 or per Unit	Tax Amount
County Tax - 2017	54,596,538	2.2	12,000.00	12.855235	154.26
Town Tax - 2017	609,801	10.4	12,000.00	5.099040	61.19
L.v. Fire Protection TOTAL	21,500	0.0	12,000.00	.696210	8.35
If 65 or over, and this is your prim	ary residence, you may be				
eligible for a Sr. Citizen exemption	n. You must apply by 3/1.				

Property description(s): 59 04 07 Indain Village Sub Div

PENALTY SCHEDULE	Penalty/Interest	<u>Amount</u>	Total Due
Due By: 01/31/2017	0.00	223.80	223.80
02/28/2017	2.24	223.80	226.04
03/31/2017	4.48	223.80	228.28

TOTAL TAXES DUE

\$223.80

Apply For Third Party Notification By: 11/01/2017

#### CHECK BOX [ ] AND RETURN ENTIRE BILL FOR RECEIPT

Bill No. 000866 2017 TOWN & COUNTY TAXES 046000 RECEIVER'S STUB 45.018-1-28 Mansfield Town of: Pay By: 01/31/2017 Bank Code 081 0.00 223.80 223.80 School: Catt-LV Central 02/28/2017 2.24 223.80 226.04 Property Address: 6724 Toad Hollow Rd TOTAL TAXES DUE 03/31/2017 4.48 223.80 228.28 \$223.80

Teller Stephen T Teller Jill 79 Constance Cheektowaga, NY 14227



\* For Fiscal Year 01/01/2017 to 12/31/2017

\* Warrant Date 01/01/2017

Bill No. Sequence No.

000876 966

1 of 1

Page No.

#### MAKE CHECKS PAYABLE TO:

Betty Jane Horning, Collector Town of Mansfield 7691 Toad Hollow Rd Little Valley, NY 14755 716-938-9360 716-257-9288

#### TO PAY IN PERSON

Monday 9:30AM-3:30PM Thursday 5PM-8PM Saturday 9AM-1PM At Mansfield Town Hall 7691 Toad Hollow Rd

Tocha Chester J Tocha Cecilia B 6964 Toad Hollow Rd

Little Valley, NY 14755

#### SWIS S/B/L ADDRESS & LEGAL DESCRIPTION & CK DIGIT

45.003-1-5 046000

Address: 6964 Toad Hollow Rd

Town of: Mansfield Catt-LV Central School:

NYS Tax & Finance School District Code:

52,000

210 - 1 Family Res Roll Sect. 1

Parcel Acreage: 2.69 Account No. 0411 **Bank Code** 081

**Estimated State Aid:** 

CNTY 21,300,484

TOWN 143,891

PROPERTY TAXPAYER'S BILL OF RIGHTS

The Total Assessed Value of this property is:

The Uniform Percentage of Value used to establish assessments in your municipality was: 100.00 The assessor estimates the Full Market Value of this property as of July 1, 2015 was: 52,000

If you feel your assessment is too high, you have the right to seek a reduction in the future. For further information, please talk to your assessor or go to www.cattco.org/real\_property. Please note that the period for filing complaints on the above assessment has passed.

For more information, call your assessor at 716/307-3959

Value Tax Purpose Full Value Estimate Value Exemption Exemption Tax Purpose Full Value Estimate

PROPERTY TAXES			% Change From	Taxable Assessed Value or Units	Rates per \$1000	
Taxing Purpose		Total Tax Levy	Prior Year		or per Unit	Tax Amount
County Tax - 2017		54,596,538	2.2	52,000.00	12.855235	668.47
Town Tax - 2017		609,801	10.4	52,000.00	5.099040	265.15
L.v. Fire Protection	TOTAL	21,500	0.0	52,000.00	.696210	36.20
If 65 or over, and this i	is your prima	ry residence, you may be				
eligible for a Sr. Citize	n exemption.	You must apply by 3/1.				

Property description(s): 52 04 07

PENALI	Y SCHEDULE	Penalty/Interest	<u>Amount</u>	Total Due
Due By:	01/31/2017	0.00	969.82	969.82
	02/28/2017	9.70	969.82	979.52
	03/31/2017	19.40	969.82	989.22

TOTAL TAXES DUE

\$969.82

Apply For Third Party Notification By: 11/01/2017

#### CHECK BOX [ ] AND RETURN ENTIRE BILL FOR RECEIPT

Bill No. 000876 2017 TOWN & COUNTY TAXES 046000 RECEIVER'S STUB 45.003-1-5 Mansfield Town of: Pay By: 01/31/2017 Bank Code 081 0.00 969.82 969.82 School: Catt-LV Central 02/28/2017 9.70 969.82 979.52 Property Address: 6964 Toad Hollow Rd TOTAL TAXES DUE 19.40 969.82 989.22 03/31/2017 \$969.82

Tocha Chester J Tocha Cecilia B 6964 Toad Hollow Rd Little Valley, NY 14755



\* For Fiscal Year 01/01/2017 to 12/31/2017

\* Warrant Date 01/01/2017

Bill No. Sequence No.

000878 967

Page No.

1 of 1

#### MAKE CHECKS PAYABLE TO:

Betty Jane Horning, Collector Town of Mansfield 7691 Toad Hollow Rd Little Valley, NY 14755 716-938-9360 716-257-9288

#### TO PAY IN PERSON

Monday 9:30AM-3:30PM Thursday 5PM-8PM Saturday 9AM-1PM At Mansfield Town Hall 7691 Toad Hollow Rd

#### SWIS S/B/L ADDRESS & LEGAL DESCRIPTION & CK DIGIT

54.002-1-24.18 046000 Address: Dublin Hills Rd Town of: Mansfield Catt-LV Central School:

NYS Tax & Finance School District Code:

99,500

100.00

99,500

210 - 1 Family Res Roll Sect. 1 Parcel Acreage: 6.19

Account No. 1054 **Bank Code** 081

**Estimated State Aid:** 

CNTY 21,300,484

TOWN 143,891

PROPERTY TAXPAYER'S BILL OF RIGHTS

Tomblin Cristal D

Schaeffer Matthew S 172 Elm Street

Oberlin, OH 44074

The Total Assessed Value of this property is:

For more information, call your assessor at 716/307-3959

The Uniform Percentage of Value used to establish assessments in your municipality was: The assessor estimates the Full Market Value of this property as of July 1, 2015 was:

If you feel your assessment is too high, you have the right to seek a reduction in the future. For further information, please talk to your assessor or go to www.cattco.org/real\_property. Please note that the period for filing complaints on the above assessment has passed.

Value Tax Purpose Full Value Estimate Value Exemption Exemption Tax Purpose Full Value Estimate

PROPERTY TAXES			% Change From	Taxable Assessed Value or Units	Rates per \$1000	
Taxing Purpose		Total Tax Levy	Prior Year	Tunus 1255esseu Vuite 62 Cinus	or per Unit	Tax Amount
County Tax - 2017		54,596,538	2.2	99,500.00	12.855235	1,279.10
Town Tax - 2017		609,801	10.4	99,500.00	5.099040	507.35
L.v. Fire Protection	TOTAL	21,500	0.0	99,500.00	.696210	69.27
If 65 or over, and this is your primary residence, you may be						
eligible for a Sr. Citize	n exemption.	You must apply by 3/1.				

Property description(s): 25 04 07

<u>Penaity/Interest</u>	Amount	<u> 1 otai Due</u>
0.00	1,855.72	1,855.72
18.56	1,855.72	1,874.28
37.11	1,855.72	1,892.83
	<b>0.00</b> 18.56	0.00         1,855.72           18.56         1,855.72

TOTAL TAXES DUE

\$1,855.72

Apply For Third Party Notification By: 11/01/2017

#### CHECK BOX [ ] AND RETURN ENTIRE BILL FOR RECEIPT

Bill No. 000878 2017 TOWN & COUNTY TAXES 046000 54.002-1-24.18 RECEIVER'S STUB Mansfield Town of: Pay By: 01/31/2017 Bank Code 081 0.00 1.855.72 1.855.72 School: Catt-LV Central 02/28/2017 18.56 1,855.72 1,874.28 Dublin Hills Rd Property Address: TOTAL TAXES DUE 37.11 1,855.72 1,892.83 03/31/2017 \$1,855.72

Tomblin Cristal D Schaeffer Matthew S 172 Elm Street Oberlin, OH 44074



\* For Fiscal Year 01/01/2017 to 12/31/2017

\* Warrant Date 01/01/2017

Bill No. Sequence No. Page No.

000913 968

1 of 1

#### MAKE CHECKS PAYABLE TO:

Betty Jane Horning, Collector Town of Mansfield 7691 Toad Hollow Rd Little Valley, NY 14755 716-938-9360 716-257-9288

#### TO PAY IN PERSON

Monday 9:30AM-3:30PM Thursday 5PM-8PM Saturday 9AM-1PM At Mansfield Town Hall 7691 Toad Hollow Rd

Weber Michael K Weber Elizabeth M 7399 Windsor Rd Ellicottville, NY 14731

#### SWIS S/B/L ADDRESS & LEGAL DESCRIPTION & CK DIGIT

55.001-1-3.8 046000 Address: 7399 Windsor Rd Town of: Mansfield Ellicottville Cent School:

NYS Tax & Finance School District Code:

125,000

210 - 1 Family Res Roll Sect. 1 1.10

Parcel Acreage: 0879 Account No. **Bank Code** 081

**Estimated State Aid:** 

CNTY 21,300,484

TOWN 143,891

PROPERTY TAXPAYER'S BILL OF RIGHTS

The Total Assessed Value of this property is:

For more information, call your assessor at 716/307-3959

The Uniform Percentage of Value used to establish assessments in your municipality was: 100.00 The assessor estimates the Full Market Value of this property as of July 1, 2015 was: 125,000

If you feel your assessment is too high, you have the right to seek a reduction in the future. For further information, please talk to your assessor or go to www.cattco.org/real\_property. Please note that the period for filing complaints on the above assessment has passed.

Value Tax Purpose Full Value Estimate Value Exemption Exemption Tax Purpose Full Value Estimate

PROPERTY TAXES Taxing Purpose	<u>S</u>	Total Tax Levy	% Change From <u>Prior Year</u>	Taxable Assessed Value or Units	Rates per \$1000 or per Unit	Tax Amount
County Tax - 2017		54,596,538	2.2	125,000.00	12.855235	1,606.90
Town Tax - 2017		609,801	10.4	125,000.00	5.099040	637.38
L.v. Fire Protection	TOTAL	21,500	0.0	125,000.00	.696210	87.03
If 65 or over, and this	is your prima	ry residence, you may be				
eligible for a Sr. Citiz	en exemption.	You must apply by 3/1.				

Property description(s): 18 04 07

2 climity/ 2liter est	Amount	Total Due
0.00	2,331.31	2,331.31
23.31	2,331.31	2,354.62
46.63	2,331.31	2,377.94
	23.31	0.00         2,331.31           23.31         2,331.31

TOTAL TAXES DUE

\$2,331.31

Apply For Third Party Notification By: 11/01/2017

#### CHECK BOX [ ] AND RETURN ENTIRE BILL FOR RECEIPT

Bill No. 000913 2017 TOWN & COUNTY TAXES 046000 55.001-1-3.8 RECEIVER'S STUB Mansfield Town of: Pay By: 01/31/2017 Bank Code 081 0.00 2.331.31 2,331.31 School: Ellicottville Cent 02/28/2017 23.31 2,331.31 2,354.62 Property Address: 7399 Windsor Rd TOTAL TAXES DUE 03/31/2017 2,377.94 46.63 2,331.31 \$2,331.31

Weber Michael K Weber Elizabeth M 7399 Windsor Rd Ellicottville, NY 14731



\* For Fiscal Year 01/01/2017 to 12/31/2017

\* Warrant Date 01/01/2017

Bill No. Sequence No.

000914 969

Page No.

1 of 1

#### MAKE CHECKS PAYABLE TO:

Betty Jane Horning, Collector Town of Mansfield 7691 Toad Hollow Rd Little Valley, NY 14755 716-938-9360 716-257-9288

#### TO PAY IN PERSON

Monday 9:30AM-3:30PM Thursday 5PM-8PM Saturday 9AM-1PM At Mansfield Town Hall 7691 Toad Hollow Rd

Weber Michael K Weber Elizabeth M 7399 Windsor Rd Ellicottville, NY 14731

#### SWIS S/B/L ADDRESS & LEGAL DESCRIPTION & CK DIGIT

55.001-1-16.3 046000 Address: Dublin Hollow Rd Town of: Mansfield

School:

Ellicottville Cent NYS Tax & Finance School District Code:

24,100

100.00

24,100

311 - Res vac land Roll Sect. 1

Parcel Acreage: 11.85 Account No. 0188 **Bank Code** 081

**Estimated State Aid:** 

CNTY 21,300,484

TOWN 143,891

PROPERTY TAXPAYER'S BILL OF RIGHTS

The Total Assessed Value of this property is:

For more information, call your assessor at 716/307-3959

The Uniform Percentage of Value used to establish assessments in your municipality was: The assessor estimates the Full Market Value of this property as of July 1, 2015 was:

If you feel your assessment is too high, you have the right to seek a reduction in the future. For further information, please talk to your assessor or go to www.cattco.org/real\_property. Please note that the period for filing complaints on the above assessment has passed.

Value Tax Purpose Full Value Estimate Value Exemption Exemption Tax Purpose Full Value Estimate

PROPERTY TAXES		% Change From	Taxable Assessed Value or Units	Rates per \$1000	
Taxing Purpose	Total Tax Levy	Prior Year		or per Unit	Tax Amount
County Tax - 2017	54,596,538	2.2	24,100.00	12.855235	309.81
Town Tax - 2017	609,801	10.4	24,100.00	5.099040	122.89
L.v. Fire Protection TO	OTAL 21,500	0.0	24,100.00	.696210	16.78
If 65 or over, and this is your primary residence, you may be					
eligible for a Sr. Citizen e	xemption. You must apply by 3/1	l.			

Property description(s): 17 04 07

Penalty/Interest	<u>Amount</u>	Total Due
0.00	449.48	449.48
4.49	449.48	453.97
8.99	449.48	458.47
	<b>0.00</b> 4.49	0.00     449.48       4.49     449.48

TOTAL TAXES DUE

\$449,48

Apply For Third Party Notification By: 11/01/2017

#### CHECK BOX [ ] AND RETURN ENTIRE BILL FOR RECEIPT

Bill No. 000914 2017 TOWN & COUNTY TAXES 046000 55.001-1-16.3 RECEIVER'S STUB Mansfield Town of: Pay By: 01/31/2017 Bank Code 081 0.00 449.48 449.48 School: Ellicottville Cent 02/28/2017 4.49 449.48 453.97 Property Address: Dublin Hollow Rd TOTAL TAXES DUE 03/31/2017 8.99 449.48 458.47 \$449.48

Weber Michael K Weber Elizabeth M 7399 Windsor Rd Ellicottville, NY 14731



\* For Fiscal Year 01/01/2017 to 12/31/2017

\* Warrant Date 01/01/2017

Bill No. Sequence No.

000967

Page No.

970 1 of 1

### MAKE CHECKS PAYABLE TO:

Betty Jane Horning, Collector Town of Mansfield 7691 Toad Hollow Rd Little Valley, NY 14755 716-938-9360 716-257-9288

#### TO PAY IN PERSON

Monday 9:30AM-3:30PM Thursday 5PM-8PM Saturday 9AM-1PM At Mansfield Town Hall 7691 Toad Hollow Rd

Mcelhaney Richard & Alber 7594 Wilson Rd Little Valley, NY 14755

#### SWIS S/B/L ADDRESS & LEGAL DESCRIPTION & CK DIGIT

36.003-2-8./1 046000 Address: 13537 Folkes #1 Town of: Mansfield Catt-LV Central School:

NYS Tax & Finance School District Code:

733 - Gas well Roll Sect. 1 0.01

Parcel Acreage: Account No. 0821

**Bank Code** 

CNTY 21,300,484 **Estimated State Aid:** 

100.00

0

TOWN 143,891

PROPERTY TAXPAYER'S BILL OF RIGHTS

The Total Assessed Value of this property is:

For more information, call your assessor at 716/307-3959

The Uniform Percentage of Value used to establish assessments in your municipality was: The assessor estimates the Full Market Value of this property as of July 1, 2015 was:

If you feel your assessment is too high, you have the right to seek a reduction in the future. For further information, please talk to your assessor or go to www.cattco.org/real\_property. Please note that the period for filing complaints on the above assessment has passed.

Value Tax Purpose Full Value Estimate Value Exemption Exemption Tax Purpose Full Value Estimate

PROPERTY TAXE	E <u>S</u>		% Change From	Taxable Assessed Value or Units	Rates per \$1000	
Taxing Purpose		Total Tax Levy	Prior Year		or per Unit	Tax Amount
County Tax - 2017		54,596,538	2.2	0.00	12.855235	0.00
Town Tax - 2017		609,801	10.4	0.00	5.099040	0.00
Fire	TOTAL	55,000	1.0	0.00	1.249200	0.00
If 65 or over, and this is your primary residence, you may be						
eligible for a Sr. Citi	izen exemption.	You must apply by 3/1.				

Property description(s): 0 Mcf

Personal Use

PENALTY SCHEDULE Penalty/Interest

Due By:

Amount **Total Due** 

TOTAL TAXES DUE

\$0.00

Apply For Third Party Notification By: 11/01/2017

#### CHECK BOX [ ] AND RETURN ENTIRE BILL FOR RECEIPT

2017 TOWN & COUNTY TAXES RECEIVER'S STUB

Mansfield Town of: School: Catt-LV Central

Property Address:

Pay By: 13537 Folkes #1

Bill No. 000967 046000 36.003-2-8./1

**Bank Code** 

TOTAL TAXES DUE

\$0.00

Mcelhaney Richard & Alber 7594 Wilson Rd Little Valley, NY 14755



\* For Fiscal Year 01/01/2017 to 12/31/2017

\* Warrant Date 01/01/2017

Bill No. Sequence No.

000968

Page No. 1 of 1

971

#### MAKE CHECKS PAYABLE TO:

Betty Jane Horning, Collector Town of Mansfield 7691 Toad Hollow Rd Little Valley, NY 14755 716-938-9360 716-257-9288

# TO PAY IN PERSON

Monday 9:30AM-3:30PM Thursday 5PM-8PM Saturday 9AM-1PM At Mansfield Town Hall 7691 Toad Hollow Rd

#### SWIS S/B/L ADDRESS & LEGAL DESCRIPTION & CK DIGIT

560.000-9904-631.900/288 046000

Address: Special Franchise Town of: Mansfield Catt-LV Central **School:** 

NYS Tax & Finance School District Code:

867 - Misc franchs Roll Sect. 5 0.01

Parcel Acreage: Account No.

**Bank Code** 

CNTY 21,300,484 **Estimated State Aid:** 

250,494

100.00

250,494

TOWN 143,891

PROPERTY TAXPAYER'S BILL OF RIGHTS

ION Holdco LLC

80 State St #700 Albany, NY 12207

The Total Assessed Value of this property is:

The Uniform Percentage of Value used to establish assessments in your municipality was: The assessor estimates the Full Market Value of this property as of July 1, 2015 was:

If you feel your assessment is too high, you have the right to seek a reduction in the future. For further information, please talk to your assessor or go to www.cattco.org/real\_property. Please note that the period for filing complaints

on the above assessment has passed.

For more information, call your assessor at 716/307-3959

Value Tax Purpose Full Value Estimate Value Exemption Exemption Tax Purpose Full Value Estimate

PROPERTY TAXES <u>Taxing Purpose</u>	Total Tax Levy	% Change From <u>Prior Year</u>	<b>Taxable Assessed Value or Units</b>	Rates per \$1000 or per Unit	Tax Amount
County Tax - 2017	54,596,538	2.2	250,494.00	12.855235	3,220.16
Town Tax - 2017	609,801	10.4	250,494.00	5.099040	1,277.28
If 65 or over, and this is your p	orimary residence, you may be				
eligible for a Sr. Citizen exemp	otion. You must apply by 3/1.				

PENALTY SCHEDULE		Penalty/Interest	Amount	<b>Total Due</b>
Due By: 0	1/31/2017	0.00	4,497.44	4,497.44
0	2/28/2017	44.97	4,497.44	4,542.41
0	3/31/2017	89.95	4,497.44	4,587.39

TOTAL TAXES DUE

\$4,497.44

Apply For Third Party Notification By: 11/01/2017

#### CHECK BOX [ ] AND RETURN ENTIRE BILL FOR RECEIPT

Bill No. 000968 2017 TOWN & COUNTY TAXES 560.000-9904-631.900/288 RECEIVER'S STUB 046000 Mansfield Town of: Pay By: 01/31/2017 Bank Code 0.00 4,497,44 4,497,44 School: Catt-LV Central 02/28/2017 44.97 4,497.44 4,542.41 Property Address: TOTAL TAXES DUE Special Franchise 4,497.44 03/31/2017 89.95 4,587.39 \$4,497.44

ION Holdco LLC 80 State St #700 Albany, NY 12207



\* For Fiscal Year 01/01/2017 to 12/31/2017

\* Warrant Date 01/01/2017

Bill No. Sequence No.

000969 972

Page No.

1 of 1

MAKE CHECKS PAYABLE TO:

Betty Jane Horning, Collector Town of Mansfield 7691 Toad Hollow Rd Little Valley, NY 14755 716-938-9360 716-257-9288

#### TO PAY IN PERSON

Monday 9:30AM-3:30PM Thursday 5PM-8PM Saturday 9AM-1PM At Mansfield Town Hall 7691 Toad Hollow Rd

National Fuel Gas Dist Attn: Real Property Tax Servic 6363 Main St Williamsville, NY 14221-5887

SWIS S/B/L ADDRESS & LEGAL DESCRIPTION & CK DIGIT

560.000-9906-123.700/288 046000

Address: Special Franchise Town of: Mansfield Ellicottville Cent School:

NYS Tax & Finance School District Code:

861 - Elec & gas Roll Sect. 5

0.01

Parcel Acreage: Account No.

**Bank Code** 

CNTY 21,300,484 **Estimated State Aid:** 

3.317

3.317

100.00

TOWN 143,891

PROPERTY TAXPAYER'S BILL OF RIGHTS

The Total Assessed Value of this property is:

The Uniform Percentage of Value used to establish assessments in your municipality was: The assessor estimates the Full Market Value of this property as of July 1, 2015 was:

If you feel your assessment is too high, you have the right to seek a reduction in the future. For further information, please talk to your assessor or go to www.cattco.org/real\_property. Please note that the period for filing complaints on the above assessment has passed.

Value Tax Purpose Full Value Estimate Exemption

Value Exemption Tax Purpose Full Value Estimate

PROPERTY TAXE <u>Taxing Purpose</u>	<u>S</u>	Total Tax Levy	% Change From <u>Prior Year</u>	<b>Taxable Assessed Value or Units</b>	Rates per \$1000 or per Unit	Tax Amount
County Tax - 2017		54,596,538	2.2	3,317.00	12.855235	42.64
Town Tax - 2017		609,801	10.4	3,317.00	5.099040	16.91
Fire	TOTAL	55,000	1.0	3,317.00	1.249200	4.14
If 65 or over, and this is your primary residence, you may be						

eligible for a Sr. Citizen exemption. You must apply by 3/1. For more information, call your assessor at 716/307-3959

0.0500 Ellicottville Property description(s): Town Of Mansfield

PENALTY SCHEDULE	Penalty/Interest	<b>Amount</b>	Total Due	,
Due By: 01/31/2017	0.00	63.69	63.69	
02/28/2017	0.64	63.69	64.33	
03/31/2017	1.27	63.69	64.96	

TOTAL TAXES DUE

1.27

\$63.69

\$63.69

Apply For Third Party Notification By: 11/01/2017

64.96

CHECK BOX [ ] AND RETURN ENTIRE BILL FOR RECEIPT

Bill No. 000969 2017 TOWN & COUNTY TAXES 560.000-9906-123.700/288 RECEIVER'S STUB 046000 Mansfield Town of: Pay By: 01/31/2017 **Bank Code** 0.00 63.69 63.69 School: Ellicottville Cent 02/28/2017 0.64 63.69 64.33 Property Address: TOTAL TAXES DUE Special Franchise

03/31/2017

National Fuel Gas Dist Attn: Real Property Tax Servic 6363 Main St Williamsville, NY 14221-5887



63.69

\* For Fiscal Year 01/01/2017 to 12/31/2017

\* Warrant Date 01/01/2017

Bill No. Sequence No. Page No.

000970 973

1 of 1

#### MAKE CHECKS PAYABLE TO:

Betty Jane Horning, Collector Town of Mansfield 7691 Toad Hollow Rd Little Valley, NY 14755 716-938-9360 716-257-9288

#### TO PAY IN PERSON

Monday 9:30AM-3:30PM Thursday 5PM-8PM Saturday 9AM-1PM At Mansfield Town Hall 7691 Toad Hollow Rd

National Fuel Gas Dist Attn: Real Property Tax Servic 6363 Main St Williamsville, NY 14221-5887

SWIS S/B/L ADDRESS & LEGAL DESCRIPTION & CK DIGIT

560.000-9910-123.700/288 046000

Address: Special Franchise Town of: Mansfield Catt-LV Central School:

NYS Tax & Finance School District Code:

861 - Elec & gas Roll Sect. 5 0.01

Parcel Acreage: Account No.

**Bank Code** 

CNTY 21,300,484 **Estimated State Aid:** 

63.009

TOWN 143,891

The Total Assessed Value of this property is:

PROPERTY TAXPAYER'S BILL OF RIGHTS

The Uniform Percentage of Value used to establish assessments in your municipality was: 100.00 The assessor estimates the Full Market Value of this property as of July 1, 2015 was: 63.009

If you feel your assessment is too high, you have the right to seek a reduction in the future. For further information, please talk to your assessor or go to www.cattco.org/real\_property. Please note that the period for filing complaints on the above assessment has passed.

For more information, call your assessor at 716/307-3959

Value Tax Purpose Full Value Estimate Value Exemption Exemption Tax Purpose Full Value Estimate

PROPERTY TAXE Taxing Purpose	<u> </u>	Total Tax Levy	% Change From <u>Prior Year</u>	Taxable Assessed Value or Units	Rates per \$1000 or per Unit	Tax Amount
County Tax - 2017		54,596,538	2.2	63,009.00	12.855235	810.00
Town Tax - 2017		609,801	10.4	63,009.00	5.099040	321.29
Fire	TOTAL	55,000	1.0	63,009.00	1.249200	78.71
If 65 or over, and this is your primary residence, you may be						
eligible for a Sr. Citi	zen exemption.	You must apply by 3/1.				

Property description(s): Town Of Mansfield 0.9500 Catt/l Valley

PENALTY SCHEDULE	Penalty/Interest	<b>Amount</b>	Total Due	
Due By: 01/31/2017	0.00	1,210.00	1,210.00	
02/28/2017	12.10	1,210.00	1,222.10	
03/31/2017	24.20	1.210.00	1.234.20	

TOTAL TAXES DUE

\$1,210.00

Apply For Third Party Notification By: 11/01/2017

#### CHECK BOX [ ] AND RETURN ENTIRE BILL FOR RECEIPT

Bill No. 000970 2017 TOWN & COUNTY TAXES 560.000-9910-123.700/288 RECEIVER'S STUB 046000 Mansfield Town of: **Bank Code** Pay By: 01/31/2017 0.00 1,210.00 1.210.00 School: Catt-LV Central 02/28/2017 12.10 1,210.00 1,222.10 Property Address: TOTAL TAXES DUE Special Franchise 03/31/2017 24.20 1,210.00 1,234.20 \$1,210.00

National Fuel Gas Dist Attn: Real Property Tax Servic 6363 Main St Williamsville, NY 14221-5887



\* For Fiscal Year 01/01/2017 to 12/31/2017

\* Warrant Date 01/01/2017

Bill No. Sequence No.

000971 974

Page No. 974

#### **MAKE CHECKS PAYABLE TO:**

Betty Jane Horning, Collector Town of Mansfield 7691 Toad Hollow Rd Little Valley, NY 14755 716-938-9360 716-257-9288

#### TO PAY IN PERSON

Monday 9:30AM-3:30PM Thursday 5PM-8PM Saturday 9AM-1PM At Mansfield Town Hall 7691 Toad Hollow Rd

Niagara Mohawk Power Corp Attn: Real Estate Tax Dept 300 Erie Blvd West Syracuse, NY 13202

#### SWIS S/B/L ADDRESS & LEGAL DESCRIPTION & CK DIGIT

046000 560.000-9906-132.350/188

Address: Special Franchise
Town of: Mansfield
School: Ellicottville Cent

NYS Tax & Finance School District Code:

345,725

861 - Elec & gas **Roll Sect.** 5

Parcel Acreage: 0.01 Account No. 0702

Bank Code

**Estimated State Aid:** 

CNTY 21,300,484

TOWN 143,891

PROPERTY TAXPAYER'S BILL OF RIGHTS
The Total Assessed Value of this property is:

The **Uniform Percentage of Value** used to establish assessments in your municipality was: 100.00
The assessor estimates the **Full Market Value** of this property **as of July 1, 2015 was:** 345,725

If you feel your assessment is too high, you have the right to seek a reduction in the future. For further information, please talk to your assessor or go to www.cattco.org/real\_property. Please note that the period for filing complaints on the above assessment has passed.

Exemption Value Tax Purpose Full Value Estimate Exemption Value Tax Purpose Full Value Estimate

PROPERTY TAXE Taxing Purpose	<u>S</u>	Total Tax Levy	% Change From <u>Prior Year</u>	<b>Taxable Assessed Value or Units</b>	Rates per \$1000 or per Unit	Tax Amount
County Tax - 2017		54,596,538	2.2	345,725.00	12.855235	4,444.38
Town Tax - 2017		609,801	10.4	345,725.00	5.099040	1,762.87
Fire	TOTAL	55,000	1.0	345,725.00	1.249200	431.88
If 65 or over, and this	s is your prima	ry residence, you may be				
eligible for a Sr. Citiz	zen exemption	You must apply by 3/1.				

Property description(s): Town Of Mansfield 0.4400 Ellicottville

For more information, call your assessor at 716/307-3959

PENALTY SCHEDULE	renaity/interest	Amount	Total Due
Due By: 01/31/2017	0.00	6,639.13	6,639.13
02/28/2017	66.39	6,639.13	6,705.52
03/31/2017	132.78	6,639.13	6,771.91

TOTAL TAXES DUE

\$6,639.13

Apply For Third Party Notification By: 11/01/2017

Taxes paid by \_\_\_\_\_CA CH

#### CHECK BOX [ ] AND RETURN ENTIRE BILL FOR RECEIPT

Bill No. 000971 2017 TOWN & COUNTY TAXES 560.000-9906-132.350/188 RECEIVER'S STUB 046000 Mansfield Town of: Pay By: 01/31/2017 Bank Code 0.00 6,639,13 6,639.13 School: Ellicottville Cent 02/28/2017 66.39 6,639.13 6,705.52 Property Address: TOTAL TAXES DUE Special Franchise 03/31/2017 132.78 6,639.13 6,771.91 \$6,639.13

Niagara Mohawk Power Corp Attn: Real Estate Tax Dept 300 Erie Blvd West Syracuse, NY 13202



\* For Fiscal Year 01/01/2017 to 12/31/2017

\* Warrant Date 01/01/2017

Bill No. Sequence No. Page No.

000972 975

1 of 1

MAKE CHECKS PAYABLE TO:

Betty Jane Horning, Collector Town of Mansfield 7691 Toad Hollow Rd Little Valley, NY 14755 716-938-9360 716-257-9288

#### TO PAY IN PERSON

Monday 9:30AM-3:30PM Thursday 5PM-8PM Saturday 9AM-1PM At Mansfield Town Hall 7691 Toad Hollow Rd

Niagara Mohawk Power Corp Attn: Real Estate Tax Dept 300 Erie Blvd West Syracuse, NY 13202

## SWIS S/B/L ADDRESS & LEGAL DESCRIPTION & CK DIGIT

560.000-9910-132.350/188 046000

Address: Special Franchise Town of: Mansfield Catt-LV Central School:

NYS Tax & Finance School District Code:

440.013

100.00

440.013

861 - Elec & gas Roll Sect. 5 0.01

Parcel Acreage: Account No.

**Bank Code** 

CNTY 21,300,484 **Estimated State Aid:** 

TOWN 143,891

PROPERTY TAXPAYER'S BILL OF RIGHTS

The Total Assessed Value of this property is:

For more information, call your assessor at 716/307-3959

The Uniform Percentage of Value used to establish assessments in your municipality was: The assessor estimates the Full Market Value of this property as of July 1, 2015 was:

If you feel your assessment is too high, you have the right to seek a reduction in the future. For further information, please talk to your assessor or go to www.cattco.org/real\_property. Please note that the period for filing complaints on the above assessment has passed.

Value Tax Purpose Full Value Estimate Value Exemption Exemption Tax Purpose Full Value Estimate

PROPERTY TAXE Taxing Purpose	E <u>S</u>	Total Tax Levy	% Change From <u>Prior Year</u>	Taxable Assessed Value or Units	Rates per \$1000 or per Unit	Tax Amount	
County Tax - 2017		54,596,538	2.2	440,013.00	12.855235	5,656.47	
Town Tax - 2017		609,801	10.4	440,013.00	5.099040	2,243.64	
Fire	TOTAL	55,000	1.0	440,013.00	1.249200	549.66	
If 65 or over, and this is your primary residence, you may be							
eligible for a Sr. Citizen exemption. You must apply by 3/1.							

Property description(s): Town Of Mansfield 0.5600 Catt/l Valley

PENALTY SCHEDULE Penalty/Interest Amount **Total Due** Due By: 01/31/2017 0.00 8,449.77 8,449.77 02/28/2017 84.50 8,449.77 8,534.27 03/31/2017 169.00 8,449.77 8,618.77

TOTAL TAXES DUE

\$8,449.77

000972

\$8,449.77

Apply For Third Party Notification By: 11/01/2017

#### CHECK BOX [ ] AND RETURN ENTIRE BILL FOR RECEIPT

Bill No. 2017 TOWN & COUNTY TAXES 560.000-9910-132.350/188 RECEIVER'S STUB 046000 Mansfield Town of: **Bank Code** Pay By: 01/31/2017 0.00 8,449.77 8,449.77 School: Catt-LV Central 02/28/2017 84.50 8,449.77 8,534.27 Property Address: TOTAL TAXES DUE Special Franchise 03/31/2017 169.00 8,449.77 8,618.77

Niagara Mohawk Power Corp Attn: Real Estate Tax Dept 300 Erie Blvd West Syracuse, NY 13202

\* For Fiscal Year 01/01/2017 to 12/31/2017

\* Warrant Date 01/01/2017

Bill No. Sequence No.

000973

Page No.

976 1 of 1

MAKE CHECKS PAYABLE TO:

Town of Mansfield

7691 Toad Hollow Rd

Little Valley, NY 14755

Betty Jane Horning, Collector 716-938-9360 716-257-9288

TO PAY IN PERSON

Monday 9:30AM-3:30PM Thursday 5PM-8PM Saturday 9AM-1PM At Mansfield Town Hall 7691 Toad Hollow Rd

Springville 194

Time Warner Cable DTS

PO Box 7467

Charlotte, NC 28241-7467

SWIS S/B/L ADDRESS & LEGAL DESCRIPTION & CK DIGIT

560.000-9906-999.984/188 046000

Address: Special Franchise

Town of: Mansfield Ellicottville Cent **School:** 

NYS Tax & Finance School District Code:

32,866

100.00

32,866

869 - Television Roll Sect. 5

0.01

Parcel Acreage: Account No. 0756

**Bank Code** 

**Estimated State Aid:** 

CNTY 21,300,484

TOWN 143,891

PROPERTY TAXPAYER'S BILL OF RIGHTS

The Total Assessed Value of this property is:

The Uniform Percentage of Value used to establish assessments in your municipality was:

The assessor estimates the Full Market Value of this property as of July 1, 2015 was:

If you feel your assessment is too high, you have the right to seek a reduction in the future. For further information, please talk to your assessor or go to www.cattco.org/real\_property. Please note that the period for filing complaints

on the above assessment has passed.

For more information, call your assessor at 716/307-3959

Value Tax Purpose Full Value Estimate Value Exemption Exemption Tax Purpose Full Value Estimate

PROPERTY TAXES <u>Taxing Purpose</u>		Total Tax Levy	% Change From <u>Prior Year</u>	<b>Taxable Assessed Value or Units</b>	Rates per \$1000 or per Unit	Tax Amount
County Tax - 2017		54,596,538	2.2	32,866.00	12.855235	422.50
Town Tax - 2017		609,801	10.4	32,866.00	5.099040	167.59
Fire	TOTAL	55,000	1.0	32,866.00	1.249200	41.06
If 65 or over, and this is your primary residence, you may be						
eligible for a Sr. Citizen exemption. You must apply by 3/1.						

Property description(s): Town Of Mansfield 1.0000 Ellicottville

Penalty/Interest	Amount	<u> 1 otal Due</u>
0.00	631.15	631.15
6.31	631.15	637.46
12.62	631.15	643.77
	<b>0.00</b> 6.31	<b>0.00 631.15</b> 6.31 631.15

TOTAL TAXES DUE

\$631.15

\$631.15

Apply For Third Party Notification By: 11/01/2017

## CHECK BOX [ ] AND RETURN ENTIRE BILL FOR RECEIPT

Bill No. 000973 2017 TOWN & COUNTY TAXES 560.000-9906-999.984/188 RECEIVER'S STUB 046000 Mansfield Town of: **Bank Code** Pay By: 01/31/2017 0.00 631.15 631.15 School: Ellicottville Cent 02/28/2017 6.31 631.15 637.46 Property Address: TOTAL TAXES DUE Special Franchise 631.15 03/31/2017 643.77 12.62

Springville 194 Time Warner Cable DTS PO Box 7467 Charlotte, NC 28241-7467



\* For Fiscal Year 01/01/2017 to 12/31/2017

\* Warrant Date 01/01/2017

Bill No. Sequence No.

000974 977

Page No.

1 of 1

## MAKE CHECKS PAYABLE TO:

Betty Jane Horning, Collector Town of Mansfield 7691 Toad Hollow Rd Little Valley, NY 14755 716-938-9360 716-257-9288

#### TO PAY IN PERSON

Monday 9:30AM-3:30PM Thursday 5PM-8PM Saturday 9AM-1PM At Mansfield Town Hall 7691 Toad Hollow Rd

SWIS S/B/L ADDRESS & LEGAL DESCRIPTION & CK DIGIT

560.000-9906-631.900/188 046000

Address: Special Franchise Town of: Mansfield Ellicottville Cent School:

NYS Tax & Finance School District Code:

866 - Telephone Roll Sect. 5

Parcel Acreage: 0.01 Account No.

**Bank Code** 

CNTY 21,300,484 **Estimated State Aid:** 40,626

TOWN 143,891

PROPERTY TAXPAYER'S BILL OF RIGHTS

Verizon New York Inc

C/O Duff & Phelps PO Box 2749

Addison, TX 75001

The Total Assessed Value of this property is:

The Uniform Percentage of Value used to establish assessments in your municipality was: 100.00 The assessor estimates the Full Market Value of this property as of July 1, 2015 was: 40,626

If you feel your assessment is too high, you have the right to seek a reduction in the future. For further information, please talk to your assessor or go to www.cattco.org/real\_property. Please note that the period for filing complaints

on the above assessment has passed.

For more information, call your assessor at 716/307-3959

Value Tax Purpose Full Value Estimate Value Exemption Exemption Tax Purpose Full Value Estimate

PROPERTY TAXES Taxing Purpose	<u>S</u>	Total Tax Levy	% Change From <u>Prior Year</u>	Taxable Assessed Value or Units	Rates per \$1000 or per Unit	Tax Amount	
County Tax - 2017		54,596,538	2.2	40,626.00	12.855235	522.26	
Town Tax - 2017		609,801	10.4	40,626.00	5.099040	207.15	
Fire	TOTAL	55,000	1.0	40,626.00	1.249200	50.75	
If 65 or over, and this is your primary residence, you may be							
eligible for a Sr. Citizen exemption. You must apply by 3/1.							

Property description(s): Town Of Mansfield 0.4700 Ellicottville

Penaity/Interest	Amount	<u> 1 otai Due</u>
0.00	780.16	780.16
7.80	780.16	787.96
15.60	780.16	795.76
	<b>0.00</b> 7.80	<b>0.00 780.16</b> 7.80 780.16

TOTAL TAXES DUE

\$780.16

Apply For Third Party Notification By: 11/01/2017

## CHECK BOX [ ] AND RETURN ENTIRE BILL FOR RECEIPT

Bill No. 000974 2017 TOWN & COUNTY TAXES 560.000-9906-631.900/188 RECEIVER'S STUB 046000 Mansfield Town of: Pay By: 01/31/2017 Bank Code 0.00 780.16 780.16 School: Ellicottville Cent 02/28/2017 7.80 780.16 787.96 Property Address: TOTAL TAXES DUE Special Franchise 03/31/2017 15.60 780.16 795.76 \$780.16

Verizon New York Inc C/O Duff & Phelps PO Box 2749 Addison, TX 75001



\* For Fiscal Year 01/01/2017 to 12/31/2017

\* Warrant Date 01/01/2017

Bill No. Sequence No.

000975 978

nence No. 978 Page No. 1 of 1

# MAKE CHECKS PAYABLE TO:

Betty Jane Horning, Collector Town of Mansfield 7691 Toad Hollow Rd Little Valley, NY 14755 716-938-9360 716-257-9288

#### TO PAY IN PERSON

Monday 9:30AM-3:30PM Thursday 5PM-8PM Saturday 9AM-1PM At Mansfield Town Hall 7691 Toad Hollow Rd SWIS S/B/L ADDRESS & LEGAL DESCRIPTION & CK DIGIT

046000 560.000-9910-631.900/188

Address: Special Franchise
Town of: Mansfield
School: Catt-LV Central

NYS Tax & Finance School District Code:

866 - Telephone Roll Sect. 5

Parcel Acreage: 0.01 Account No. 0553

Bank Code

**Estimated State Aid:** CNTY 21,300,484

45.812

TOWN 143,891

PROPERTY TAXPAYER'S BILL OF RIGHTS

Verizon New York Inc

PO Box 152206 Irving, TX 75015-2206

The Total Assessed Value of this property is:

The **Uniform Percentage of Value** used to establish assessments in your municipality was: 100.00

The assessor estimates the **Full Market Value** of this property **as of July 1, 2015 was:** 45,812

If you feel your assessment is too high, you have the right to seek a reduction in the future. For further information, please talk to your assessor or go to www.cattco.org/real\_property. Please note that the period for filing complaints

on the above assessment has passed.

For more information, call your assessor at 716/307-3959

<u>Exemption</u> <u>Value Tax Purpose</u> <u>Full Value Estimate</u> <u>Exemption</u> <u>Value Tax Purpose</u> <u>Full Value Estimate</u>

PROPERTY TAXES Taxing Purpose	Total Tax Levy	% Change From Prior Year	<b>Taxable Assessed Value or Units</b>	Rates per \$1000 or per Unit	Tax Amount	
Taxing Turpose	Total Tax Levy	11101 Tear		or per cint	1 ax Amount	
County Tax - 2017	54,596,538	2.2	45,812.00	12.855235	588.92	
Town Tax - 2017	609,801	10.4	45,812.00	5.099040	233.60	
Fire TO	TAL 55,000	1.0	45,812.00	1.249200	57.23	
If 65 or over, and this is your primary residence, you may be						
eligible for a Sr. Citizen exemption. You must apply by 3/1.						

Property description(s): Town Of Mansfield 0.5300 Catt/l Valley

PENALTY SCHEDULE	renaity/interest	Amount	Total Due
Due By: 01/31/2017	0.00	879.75	879.75
02/28/2017	8.80	879.75	888.55
03/31/2017	17.60	879.75	897.35

TOTAL TAXES DUE

\$879.75

Apply For Third Party Notification By: 11/01/2017

Taxes paid by \_\_\_\_\_CA CH

## CHECK BOX [ ] AND RETURN ENTIRE BILL FOR RECEIPT

Bill No. 000975 2017 TOWN & COUNTY TAXES 560.000-9910-631.900/188 RECEIVER'S STUB 046000 Mansfield Town of: Pay By: 01/31/2017 879.75 Bank Code 0.00 879.75 School: Catt-LV Central 02/28/2017 8.80 879.75 888.55 Property Address: TOTAL TAXES DUE Special Franchise 897.35 03/31/2017 879.75 17.60 \$879.75

Verizon New York Inc PO Box 152206 Irving, TX 75015-2206



\* For Fiscal Year 01/01/2017 to 12/31/2017

\* Warrant Date 01/01/2017

Bill No. Sequence No.

000976 979

Page No.

1 of 1

## MAKE CHECKS PAYABLE TO:

Betty Jane Horning, Collector Town of Mansfield 7691 Toad Hollow Rd Little Valley, NY 14755 716-938-9360 716-257-9288

#### TO PAY IN PERSON

Monday 9:30AM-3:30PM Thursday 5PM-8PM Saturday 9AM-1PM At Mansfield Town Hall 7691 Toad Hollow Rd

National Fuel Gas Dist Attn: Real Property Tax Servic 6363 Main St Williamsville, NY 14221-5887

SWIS S/B/L ADDRESS & LEGAL DESCRIPTION & CK DIGIT

660.000-9906-123.700/288 046000

Address: Outside Plant Town of: Mansfield Ellicottville Cent School:

NYS Tax & Finance School District Code:

150.535

885 - Gas Outside Roll Sect. 6

Parcel Acreage: 0.01 Account No.

**Bank Code** 

CNTY 21,300,484 **Estimated State Aid:** 

TOWN 143,891

PROPERTY TAXPAYER'S BILL OF RIGHTS The Total Assessed Value of this property is:

The Uniform Percentage of Value used to establish assessments in your municipality was: 100.00 The assessor estimates the Full Market Value of this property as of July 1, 2015 was: 150.535

If you feel your assessment is too high, you have the right to seek a reduction in the future. For further information, please talk to your assessor or go to www.cattco.org/real\_property. Please note that the period for filing complaints on the above assessment has passed.

For more information, call your assessor at 716/307-3959

Value Tax Purpose Full Value Estimate Value Exemption Exemption Tax Purpose Full Value Estimate

PROPERTY TAXI Taxing Purpose	<u>ES</u>	Total Tax Levy	% Change From <u>Prior Year</u>	<b>Taxable Assessed Value or Units</b>	Rates per \$1000 or per Unit	Tax Amount	
County Tax - 2017		54,596,538	2.2	150,535.00	12.855235	1,935.16	
Town Tax - 2017		609,801	10.4	150,535.00	5.099040	767.58	
Fire	TOTAL	55,000	1.0	150,535.00	1.249200	188.05	
If 65 or over, and this is your primary residence, you may be							
eligible for a Sr. Citizen exemption. You must apply by 3/1.							

Property description(s): Loc	: #888888	0.5600 Ellicottville	Gas Dist
PENALTY SCHEDULE	Penalty/Interest	<b>Amount</b>	<b>Total Due</b>
Due By: 01/31/2017	0.00	2,890.79	2,890.79
02/28/2017	28.91	2,890.79	2,919.70
03/31/2017	57.82	2,890.79	2,948.61

TOTAL TAXES DUE

57.82

\$2,890.79

000976

\$2,890.79

Apply For Third Party Notification By: 11/01/2017

2,948.61

CHECK BOX [ ] AND RETURN ENTIRE BILL FOR RECEIPT

Bill No. 2017 TOWN & COUNTY TAXES 660.000-9906-123.700/288 RECEIVER'S STUB 046000 Mansfield Town of: Pay By: 01/31/2017 Bank Code 0.00 2,890.79 2,890.79 School: Ellicottville Cent 02/28/2017 28.91 2,890.79 2,919.70 Property Address: TOTAL TAXES DUE Outside Plant

03/31/2017

National Fuel Gas Dist Attn: Real Property Tax Servic 6363 Main St Williamsville, NY 14221-5887



2,890.79

\* For Fiscal Year 01/01/2017 to 12/31/2017

PROPERTY TAXPAYER'S BILL OF RIGHTS

For more information, call your assessor at 716/307-3959

\* Warrant Date 01/01/2017

Bill No. Sequence No.

000977 980

Page No.

1 of 1

MAKE CHECKS PAYABLE TO:

Betty Jane Horning, Collector Town of Mansfield 7691 Toad Hollow Rd Little Valley, NY 14755 716-938-9360 716-257-9288

#### TO PAY IN PERSON

Monday 9:30AM-3:30PM Thursday 5PM-8PM Saturday 9AM-1PM At Mansfield Town Hall 7691 Toad Hollow Rd

National Fuel Gas Dist Attn: Real Property Tax Servic 6363 Main St Williamsville, NY 14221-5887

SWIS S/B/L ADDRESS & LEGAL DESCRIPTION & CK DIGIT

660.000-9910-123.700/288 046000

Address: Outside Plant Town of: Mansfield Catt-LV Central School:

NYS Tax & Finance School District Code:

885 - Gas Outside Roll Sect. 6 0.01

Parcel Acreage: Account No.

**Bank Code** 

CNTY 21,300,484 **Estimated State Aid:** 88.145

100.00

88.145

TOWN 143,891

The Total Assessed Value of this property is: The Uniform Percentage of Value used to establish assessments in your municipality was: The assessor estimates the Full Market Value of this property as of July 1, 2015 was:

If you feel your assessment is too high, you have the right to seek a reduction in the future. For further information, please talk to your assessor or go to www.cattco.org/real\_property. Please note that the period for filing complaints on the above assessment has passed.

Value Tax Purpose Full Value Estimate Value Exemption Exemption Tax Purpose Full Value Estimate

PROPERTY TAXE	<u>S</u>		% Change From	Taxable Assessed Value or Units	Rates per \$1000		
Taxing Purpose		Total Tax Levy	Prior Year		or per Unit	Tax Amount	
County Tax - 2017		54,596,538	2.2	88,145.00	12.855235	1,133.12	
Town Tax - 2017		609,801	10.4	88,145.00	5.099040	449.45	
Fire	TOTAL	55,000	1.0	88,145.00	1.249200	110.11	
If 65 or over, and this is your primary residence, you may be							
eligible for a Sr. Citizen exemption. You must apply by 3/1.							

Property description(s): Loc	#888888	0.4400 Catt/l Valley	Gas Dist
PENALTY SCHEDULE	Penalty/Interest	<b>Amount</b>	<b>Total Due</b>
Due By: 01/31/2017	0.00	1,692.68	1,692.68
02/28/2017	16.93	1,692.68	1,709.61
03/31/2017	33.85	1,692.68	1,726.53

TOTAL TAXES DUE

\$1,692.68

Apply For Third Party Notification By: 11/01/2017

## CHECK BOX [ ] AND RETURN ENTIRE BILL FOR RECEIPT

Bill No. 000977 2017 TOWN & COUNTY TAXES 660.000-9910-123.700/288 RECEIVER'S STUB 046000 Mansfield Town of: Pay By: 01/31/2017 Bank Code 0.00 1,692,68 1,692.68 School: Catt-LV Central 02/28/2017 16.93 1,692.68 1,709.61 Property Address: TOTAL TAXES DUE Outside Plant 1,692.68 1,726.53 03/31/2017 33.85 \$1,692.68

National Fuel Gas Dist Attn: Real Property Tax Servic 6363 Main St Williamsville, NY 14221-5887



\* For Fiscal Year 01/01/2017 to 12/31/2017

Bill No. Sequence No.

000978 981

Roll Sect. 6

Page No. 1 of 1

MAKE CHECKS PAYABLE TO:

\* Warrant Date 01/01/2017

Betty Jane Horning, Collector Town of Mansfield 7691 Toad Hollow Rd Little Valley, NY 14755 716-938-9360 716-257-9288

#### TO PAY IN PERSON

Monday 9:30AM-3:30PM Thursday 5PM-8PM Saturday 9AM-1PM At Mansfield Town Hall 7691 Toad Hollow Rd

National Fuel Gas Supply Attn: Real Property Tax Svcs 6363 Main St Buffalo, NY 14221

## SWIS S/B/L ADDRESS & LEGAL DESCRIPTION & CK DIGIT

45.004-1-1.2 046000 Address: Kidney Rd Town of: Mansfield Catt-LV Central School:

NYS Tax & Finance School District Code:

883 - Gas Trans Im

Parcel Acreage: 4.26

12,500

100.00

Account No.

**Estimated State Aid:** 

**Bank Code** 

CNTY 21,300,484

TOWN 143,891

## PROPERTY TAXPAYER'S BILL OF RIGHTS

The Total Assessed Value of this property is:

The Uniform Percentage of Value used to establish assessments in your municipality was:

The assessor estimates the Full Market Value of this property as of July 1, 2015 was: 12,500 If you feel your assessment is too high, you have the right to seek a reduction in the future. For further information,

please talk to your assessor or go to www.cattco.org/real\_property. Please note that the period for filing complaints on the above assessment has passed.

Value Tax Purpose Full Value Estimate Value Exemption Exemption Tax Purpose Full Value Estimate

PROPERTY TAXE Taxing Purpose	<u>S</u>	Total Tax Levy	% Change From <u>Prior Year</u>	<b>Taxable Assessed Value or Units</b>	Rates per \$1000 or per Unit	Tax Amount	
County Tax - 2017		54,596,538	2.2	12,500.00	12.855235	160.69	
Town Tax - 2017		609,801	10.4	12,500.00	5.099040	63.74	
Fire	TOTAL	55,000	1.0	12,500.00	1.249200	15.62	
If 65 or over, and this is your primary residence, you may be							
eligible for a Sr. Citizen exemption. You must apply by 3/1.							

Property description(s): Rs 3T Land Only 1.0000 Catt/l Valley

For more information, call your assessor at 716/307-3959

r enaity/interest	Amount	Total Due
0.00	240.05	240.05
2.40	240.05	242.45
4.80	240.05	244.85
	<b>0.00</b> 2.40	2.40 240.05

TOTAL TAXES DUE

\$240.05

Apply For Third Party Notification By: 11/01/2017

## CHECK BOX [ ] AND RETURN ENTIRE BILL FOR RECEIPT

Bill No. 000978 2017 TOWN & COUNTY TAXES 046000 45.004-1-1.2 RECEIVER'S STUB Mansfield Town of: 240.05 Bank Code Pay By: 01/31/2017 0.00 240.05 School: Catt-LV Central 02/28/2017 2.40 240.05 242.45 Property Address: TOTAL TAXES DUE Kidney Rd 03/31/2017 4.80 240.05 244.85 \$240.05

National Fuel Gas Supply Attn: Real Property Tax Svcs 6363 Main St Buffalo, NY 14221



\* For Fiscal Year 01/01/2017 to 12/31/2017

\* Warrant Date 01/01/2017

Bill No. Sequence No.

000979 982

Page No.

982 1 of 1

# MAKE CHECKS PAYABLE TO:

Betty Jane Horning, Collector Town of Mansfield 7691 Toad Hollow Rd Little Valley, NY 14755 716-938-9360 716-257-9288

#### TO PAY IN PERSON

Monday 9:30AM-3:30PM Thursday 5PM-8PM Saturday 9AM-1PM At Mansfield Town Hall 7691 Toad Hollow Rd

National Fuel Gas Supply Attn: Real Property Tax Svcs 6363 Main St Buffalo, NY 14221

#### SWIS S/B/L ADDRESS & LEGAL DESCRIPTION & CK DIGIT

046000 660.000-9910-123.710/201

Address: Dublin & Bedient Hl

Town of: Mansfield School: Catt-LV Central

NYS Tax & Finance School District Code:

22,708

100.00

22,708

873 - Gas Meas Sta **Roll Sect.** 6 **Parcel Dimensions:** 25.00 X 100.00

Account No. 0704

Bank Code

**Estimated State Aid:** 

CNTY 21,300,484

TOWN 143,891

PROPERTY TAXPAYER'S BILL OF RIGHTS

The Total Assessed Value of this property is:

For more information, call your assessor at 716/307-3959

The **Uniform Percentage of Value** used to establish assessments in your municipality was:

The assessor estimates the **Full Market Value** of this property **as of July 1, 2015 was:** 

If you feel your assessment is too high, you have the right to seek a reduction in the future. For further information, please talk to your assessor or go to www.cattco.org/real\_property. Please note that the period for filing complaints on the above assessment has passed.

**Total Due** 

**436.08** 440.44 444.80

Exemption Value Tax Purpose Full Value Estimate Exemption Value Tax Purpose Full Value Estimate

PROPERTY TAX Taxing Purpose	<u>ES</u>	Total Tax Levy	% Change From <u>Prior Year</u>	Taxable Assessed Value or Units	Rates per \$1000 or per Unit	Tax Amount
County Tax - 2017		54,596,538	2.2	22,708.00	12.855235	291.92
Town Tax - 2017		609,801	10.4	22,708.00	5.099040	115.79
Fire	TOTAL	55,000	1.0	22,708.00	1.249200	28.37
If 65 or over, and this is your primary residence, you may be						
eligible for a Sr. Ci	tizen exemption	You must apply by 3/1				

Property description(s):		1.0000 Catt/l Valley		
PENALTY SCHEDULE		Penalty/Interest	Amount	
Due By:	01/31/2017	0.00	436.08	
	02/28/2017	4.36	436.08	
	03/31/2017	8.72	436.08	

TOTAL TAXES DUE

\$436.08

Apply For Third Party Notification By: 11/01/2017

Taxes paid by \_\_\_\_\_CA CH

## CHECK BOX [ ] AND RETURN ENTIRE BILL FOR RECEIPT

Bill No. 000979 2017 TOWN & COUNTY TAXES 660.000-9910-123.710/201 RECEIVER'S STUB 046000 Mansfield Town of: Pay By: 01/31/2017 Bank Code 0.00 436.08 436.08 School: Catt-LV Central 02/28/2017 4.36 436.08 440.44 Property Address: TOTAL TAXES DUE Dublin & Bedient Hl 444.80 03/31/2017 8.72 436.08 \$436.08

National Fuel Gas Supply Attn: Real Property Tax Svcs 6363 Main St Buffalo, NY 14221



\* For Fiscal Year 01/01/2017 to 12/31/2017

\* Warrant Date 01/01/2017

Bill No. Sequence No.

000980 983 1 of 1

Page No.

## MAKE CHECKS PAYABLE TO:

Betty Jane Horning, Collector Town of Mansfield 7691 Toad Hollow Rd Little Valley, NY 14755 716-938-9360 716-257-9288

#### TO PAY IN PERSON

Monday 9:30AM-3:30PM Thursday 5PM-8PM Saturday 9AM-1PM At Mansfield Town Hall 7691 Toad Hollow Rd

National Fuel Gas Supply Attn: Real Property Tax Svcs 6363 Main St Buffalo, NY 14221

#### SWIS S/B/L ADDRESS & LEGAL DESCRIPTION & CK DIGIT

660.000-9910-123.710/288 046000

Address: Op & Mrs Equip Town of: Mansfield School: Catt-LV Central

NYS Tax & Finance School District Code:

1.865,418

1,865,418

100.00

883 - Gas Trans Im Roll Sect. 6

Parcel Acreage: 0.01 Account No.

**Bank Code** 

CNTY 21,300,484 **Estimated State Aid:** 

TOWN 143,891

PROPERTY TAXPAYER'S BILL OF RIGHTS

The Total Assessed Value of this property is:

The Uniform Percentage of Value used to establish assessments in your municipality was: The assessor estimates the Full Market Value of this property as of July 1, 2015 was:

If you feel your assessment is too high, you have the right to seek a reduction in the future. For further information, please talk to your assessor or go to www.cattco.org/real\_property. Please note that the period for filing complaints on the above assessment has passed.

For more information, call your assessor at 716/307-3959

Value Tax Purpose Full Value Estimate Value Exemption Exemption Tax Purpose Full Value Estimate

PROPERTY TAXES Taxing Purpose	<u>S</u>	Total Tax Levy	% Change From <u>Prior Year</u>	Taxable Assessed Value or Units	Rates per \$1000 or per Unit	Tax Amount
County Tax - 2017		54,596,538	2.2	1865,418.00	12.855235	23,980.39
Town Tax - 2017		609,801	10.4	1865,418.00	5.099040	9,511.84
Fire	TOTAL	55,000	1.0	1865,418.00	1.249200	2,330.28
If 65 or over, and this is your primary residence, you may be						
eligible for a Sr. Citizen exemption. You must apply by 3/1.						

Property description(s): Loc #888888, 13063& 13065 1.0000 Catt/I Valley Gas Trans

PENALTY SCHEDULE	Penalty/Interest	Amount	Total Due	TOTAL TAVEC DIE
Due By: 01/31/2017	0.00	35,822.51	35,822.51	TOTAL TAXES DUE
02/28/2017	358.23	35,822.51	36,180.74	
03/31/2017	716.45	35,822.51	36,538.96	

\$35,822.51

Apply For Third Party Notification By: 11/01/2017

## CHECK BOX [ ] AND RETURN ENTIRE BILL FOR RECEIPT

Bill No. 000980 2017 TOWN & COUNTY TAXES 660.000-9910-123.710/288 RECEIVER'S STUB 046000 Mansfield Town of: Pay By: 01/31/2017 Bank Code 0.00 35.822.51 35,822.51 School: Catt-LV Central 02/28/2017 358.23 35,822.51 36,180.74 Property Address: TOTAL TAXES DUE Op & Mrs Equip 716.45 35,822.51 36,538.96 03/31/2017 \$35,822.51

National Fuel Gas Supply Attn: Real Property Tax Svcs 6363 Main St Buffalo, NY 14221



\* For Fiscal Year 01/01/2017 to 12/31/2017

\* Warrant Date 01/01/2017

Bill No. Sequence No.

000981 984

nence No. 984
Page No. 1 of 1

## **MAKE CHECKS PAYABLE TO:**

Betty Jane Horning, Collector Town of Mansfield 7691 Toad Hollow Rd Little Valley, NY 14755 716-938-9360 716-257-9288

#### TO PAY IN PERSON

Monday 9:30AM-3:30PM Thursday 5PM-8PM Saturday 9AM-1PM At Mansfield Town Hall 7691 Toad Hollow Rd

National Fuel Gas Supply Corp Attn: Real Property Tax Svcs 6363 Main St Williamsville, NY 14221-5887 SWIS S/B/L ADDRESS & LEGAL DESCRIPTION & CK DIGIT

046000 660.000-9910-123.710/200

Address: STA.MF-RMIT W/O ELLICOTTV

Town of: Mansfield School: Catt-LV Central

NYS Tax & Finance School District Code:

2,619

2,619

100.00

873 - Gas Meas Sta Roll Sect. 6

Parcel Acreage: 0.00

Account No. 1138

Bank Code

**Estimated State Aid:** 

CNTY 21,300,484

TOWN 143,891

PROPERTY TAXPAYER'S BILL OF RIGHTS

The Total Assessed Value of this property is:

For more information, call your assessor at 716/307-3959

The **Uniform Percentage of Value** used to establish assessments in your municipality was:

The assessor estimates the **Full Market Value** of this property **as of July 1, 2015 was:** 

If you feel your assessment is too high, you have the right to seek a reduction in the future. For further information, please talk to your assessor or go to www.cattco.org/real\_property. Please note that the period for filing complaints on the above assessment has passed.

<u>Exemption</u> <u>Value</u> <u>Tax Purpose</u> <u>Full Value Estimate</u> <u>Exemption</u> <u>Value</u> <u>Tax Purpose</u> <u>Full Value Estimate</u>

PROPERTY TA	<u>XES</u>		% Change From	Taxable Assessed Value or Units	Rates per \$1000		
Taxing Purpose		Total Tax Levy	Prior Year		or per Unit	Tax Amount	
County Tax - 201	7	54,596,538	2.2	2,619.00	12.855235	33.67	
Town Tax - 2017		609,801	10.4	2,619.00	5.099040	13.35	
Fire	TOTAL	55,000	1.0	2,619.00	1.249200	3.27	
If 65 or over, and	If 65 or over, and this is your primary residence, you may be						
eligible for a Sr. C	Citizen exemption.	You must apply by 3/1.					

PENALTY SCHEDULE	Penalty/Interest	Amount	<b>Total Due</b>	TOTAL TAVES DUE	¢50.20
Due By: 01/31/2017	0.00	50.29	50.29	TOTAL TAXES DUE	\$50.29
02/28/2017	0.50	50.29	50.79		
03/31/2017	1.01	50.29	51.30		

Apply For Third Party Notification By: 11/01/2017

Taxes paid by\_\_\_\_\_CA\_CH

#### CHECK BOX [ ] AND RETURN ENTIRE BILL FOR RECEIPT

Bill No. 000981 2017 TOWN & COUNTY TAXES 660.000-9910-123.710/200 RECEIVER'S STUB 046000 Mansfield Town of: Pay By: 01/31/2017 Bank Code 0.00 50.29 50.29 School: Catt-LV Central 02/28/2017 0.50 50.29 50.79 Property Address: STA.MF-RMIT W/O ELLICOTTV TOTAL TAXES DUE 03/31/2017 1.01 50.29 51.30 \$50.29

National Fuel Gas Supply Corp Attn: Real Property Tax Svcs 6363 Main St Williamsville, NY 14221-5887



\* For Fiscal Year 01/01/2017 to 12/31/2017

MAKE CHECKS PAYABLE TO:

\* Warrant Date 01/01/2017

Bill No. Sequence No. Page No.

000982

985 1 of 1

TO PAY IN PERSON

Betty Jane Horning, Collector Town of Mansfield 7691 Toad Hollow Rd Little Valley, NY 14755 716-938-9360 716-257-9288

Monday 9:30AM-3:30PM Thursday 5PM-8PM Saturday 9AM-1PM At Mansfield Town Hall 7691 Toad Hollow Rd

Niagara Mohawk Power Corp Attn: Real Estate Tax Dept 300 Erie Blvd West Syracuse, NY 13202

SWIS S/B/L ADDRESS & LEGAL DESCRIPTION & CK DIGIT

660.000-9906-132.350/188 046000

Address: Outside Plant Eld Town of: Mansfield Ellicottville Cent School:

NYS Tax & Finance School District Code:

751.542

100.00

751.542

884 - Elec Dist Ou Roll Sect. 6

Parcel Acreage: 0.01 Account No.

**Estimated State Aid:** 

**Bank Code** 

CNTY 21,300,484

TOWN 143,891

PROPERTY TAXPAYER'S BILL OF RIGHTS

The Total Assessed Value of this property is:

For more information, call your assessor at 716/307-3959

The Uniform Percentage of Value used to establish assessments in your municipality was:

The assessor estimates the Full Market Value of this property as of July 1, 2015 was:

If you feel your assessment is too high, you have the right to seek a reduction in the future. For further information, please talk to your assessor or go to www.cattco.org/real\_property. Please note that the period for filing complaints on the above assessment has passed.

Value Tax Purpose Full Value Estimate Value Exemption Exemption Tax Purpose Full Value Estimate

PROPERTY TAXES	m . 1m . v	% Change From	Taxable Assessed Value or Units	Rates per \$1000	<b></b>	
Taxing Purpose	Total Tax Levy	<u>Prior Year</u>		<u>or per Unit</u>	Tax Amount	
County Tax - 2017	54,596,53	3 2.2	751,542.00	12.855235	9,661.25	
Town Tax - 2017	609,80	10.4	751,542.00	5.099040	3,832.14	
Fire TC	OTAL 55,00	1.0	751,542.00	1.249200	938.83	
If 65 or over, and this is your primary residence, you may be						
eligible for a Sr. Citizen exemption. You must apply by 3/1.						

Property of	description(s): Loc	#888888	0.4872 Ellicottville	Elec Dist
PENALT	Y SCHEDULE	Penalty/Interest	<b>Amount</b>	<b>Total Due</b>
Due By:	01/31/2017	0.00	14,432.22	14,432.22
	02/28/2017	144.32	14,432.22	14,576.54
	03/31/2017	288.64	14,432.22	14,720.86

TOTAL TAXES DUE

\$14,432.22

Apply For Third Party Notification By: 11/01/2017

## CHECK BOX [ ] AND RETURN ENTIRE BILL FOR RECEIPT

Bill No. 000982 2017 TOWN & COUNTY TAXES 660.000-9906-132.350/188 RECEIVER'S STUB 046000 Mansfield Town of: Pay By: 01/31/2017 Bank Code 0.00 14,432,22 14,432,22 School: Ellicottville Cent 02/28/2017 144.32 14,432.22 14,576.54 Property Address: Outside Plant Eld TOTAL TAXES DUE 288.64 14,432.22 14,720.86 03/31/2017 \$14,432.22

Niagara Mohawk Power Corp Attn: Real Estate Tax Dept 300 Erie Blvd West Syracuse, NY 13202



\* For Fiscal Year 01/01/2017 to 12/31/2017

\* Warrant Date 01/01/2017

Bill No. Sequence No.

000983 986

Page No.

1 of 1

#### SWIS S/B/L ADDRESS & LEGAL DESCRIPTION & CK DIGIT TO PAY IN PERSON

MAKE CHECKS PAYABLE TO: Betty Jane Horning, Collector Town of Mansfield 7691 Toad Hollow Rd Little Valley, NY 14755 716-938-9360 716-257-9288

Monday 9:30AM-3:30PM Thursday 5PM-8PM Saturday 9AM-1PM At Mansfield Town Hall 7691 Toad Hollow Rd

Niagara Mohawk Power Corp Attn: Real Estate Tax Dept 300 Erie Blvd West Syracuse, NY 13202

660.000-9910-132.350/100 046000

Address: Elec Trans Line Town of: Mansfield Catt-LV Central **School:** 

NYS Tax & Finance School District Code:

28,631

100.00

28,631

882 - Elec Trans I Roll Sect. 6

0.01

Parcel Acreage: Account No.

**Estimated State Aid:** 

**Bank Code** 

CNTY 21,300,484

TOWN 143,891

PROPERTY TAXPAYER'S BILL OF RIGHTS

The Total Assessed Value of this property is:

For more information, call your assessor at 716/307-3959

The Uniform Percentage of Value used to establish assessments in your municipality was: The assessor estimates the Full Market Value of this property as of July 1, 2015 was:

If you feel your assessment is too high, you have the right to seek a reduction in the future. For further information, please talk to your assessor or go to www.cattco.org/real\_property. Please note that the period for filing complaints on the above assessment has passed.

Value Tax Purpose Full Value Estimate Value Exemption Exemption Tax Purpose Full Value Estimate

PROPERTY TAXE	<u>S</u>		% Change From	Taxable Assessed Value or Units	Rates per \$1000	
Taxing Purpose		Total Tax Levy	Prior Year		or per Unit	Tax Amount
County Tax - 2017		54,596,538	2.2	28,631.00	12.855235	368.06
Town Tax - 2017		609,801	10.4	28,631.00	5.099040	145.99
Fire	TOTAL	55,000	1.0	28,631.00	1.249200	35.77
If 65 or over, and this is your primary residence, you may be						
eligible for a Sr. Citiz	zen exemption.	You must apply by 3/1.				

Property description(s): Loc #712389 1.0000 Catt/l Valley Dake Hill-Wsal #816

PENALTY SCHEDULE	Penalty/Interest	<b>Amount</b>	<b>Total Due</b>	TOTAL TAVECDIE
Due By: 01/31/2017	0.00	549.82	549.82	TOTAL TAXES DUE
02/28/2017	5.50	549.82	555.32	
03/31/2017	11.00	549.82	560.82	

\$549.82

Apply For Third Party Notification By: 11/01/2017

CHECK BOX [ ] AND RETURN ENTIRE BILL FOR RECEIPT

Bill No. 000983 2017 TOWN & COUNTY TAXES 660.000-9910-132.350/100 RECEIVER'S STUB 046000 Mansfield Town of: **Bank Code** Pay By: 01/31/2017 0.00 549.82 549.82 School: Catt-LV Central 02/28/2017 5.50 549.82 555.32 Property Address: Elec Trans Line TOTAL TAXES DUE 03/31/2017 549.82 560.82 11.00 \$549.82

Niagara Mohawk Power Corp Attn: Real Estate Tax Dept 300 Erie Blvd West Syracuse, NY 13202



\* For Fiscal Year 01/01/2017 to 12/31/2017

\* Warrant Date 01/01/2017

Bill No. Sequence No.

000984 987

Page No. 1 of 1

# MAKE CHECKS PAYABLE TO:

Betty Jane Horning, Collector Town of Mansfield 7691 Toad Hollow Rd Little Valley, NY 14755 716-938-9360 716-257-9288

#### TO PAY IN PERSON

Monday 9:30AM-3:30PM Thursday 5PM-8PM Saturday 9AM-1PM At Mansfield Town Hall 7691 Toad Hollow Rd

Niagara Mohawk Power Corp Attn: Real Estate Tax Dept 300 Erie Blvd West Syracuse, NY 13202

#### SWIS S/B/L ADDRESS & LEGAL DESCRIPTION & CK DIGIT

660.000-9910-132.350/188 046000

Address: Outside Plant Town of: Mansfield Catt-LV Central School:

NYS Tax & Finance School District Code:

440.058

100.00

440.058

884 - Elec Dist Ou Roll Sect. 6 0.01

Parcel Acreage: Account No.

**Estimated State Aid:** 

**Bank Code** 

CNTY 21,300,484

TOWN 143,891

## PROPERTY TAXPAYER'S BILL OF RIGHTS

The Total Assessed Value of this property is:

For more information, call your assessor at 716/307-3959

The Uniform Percentage of Value used to establish assessments in your municipality was:

The assessor estimates the Full Market Value of this property as of July 1, 2015 was:

If you feel your assessment is too high, you have the right to seek a reduction in the future. For further information, please talk to your assessor or go to www.cattco.org/real\_property. Please note that the period for filing complaints on the above assessment has passed.

Value Tax Purpose Full Value Estimate Value Exemption Exemption Tax Purpose Full Value Estimate

PROPERTY TAXES Taxing Purpose	Total Tax Levy	% Change From Prior Year	<b>Taxable Assessed Value or Units</b>	Rates per \$1000 or per Unit	Tax Amount	
	<del></del>			<del></del>		
County Tax - 2017	54,596,538	2.2	440,058.00	12.855235	5,657.05	
Town Tax - 2017	609,801	10.4	440,058.00	5.099040	2,243.87	
Fire TOTAL	55,000	1.0	440,058.00	1.249200	549.72	
If 65 or over, and this is your primary residence, you may be						
eligible for a Sr. Citizen exemption. You must apply by 3/1.						

Property of	description(s): Loc	: #888888	0.5128 Catt/l Valley	Elec Dist
PENALT	Y SCHEDULE	Penalty/Interest	<b>Amount</b>	<b>Total Due</b>
<b>Due By:</b>	01/31/2017	0.00	8,450.64	8,450.64
	02/28/2017	84.51	8,450.64	8,535.15
	03/31/2017	169.01	8,450.64	8,619.65

TOTAL TAXES DUE

\$8,450.64

Apply For Third Party Notification By: 11/01/2017

## CHECK BOX [ ] AND RETURN ENTIRE BILL FOR RECEIPT

Mansfield Town of: School: Catt-LV Central Property Address:

Syracuse, NY 13202

Outside Plant

Niagara Mohawk Power Corp Attn: Real Estate Tax Dept 300 Erie Blvd West

2017 TOWN & COUNTY TAXES RECEIVER'S STUB Pay By: 01/31/2017 0.00 8,450.64 8,450.64

02/28/2017 84.51 8,450.64 169.01 03/31/2017

8,450.64 8,535.15 8,619.65

046000

Bill No. 000984 660.000-9910-132.350/188 Bank Code

TOTAL TAXES DUE

\$8,450.64



\* For Fiscal Year 01/01/2017 to 12/31/2017

\* Warrant Date 01/01/2017

Bill No. Sequence No.

Page No.

000985

988 1 of 1

## MAKE CHECKS PAYABLE TO:

Betty Jane Horning, Collector Town of Mansfield 7691 Toad Hollow Rd Little Valley, NY 14755 716-938-9360 716-257-9288

#### TO PAY IN PERSON

Monday 9:30AM-3:30PM Thursday 5PM-8PM Saturday 9AM-1PM At Mansfield Town Hall 7691 Toad Hollow Rd

# SWIS S/B/L ADDRESS & LEGAL DESCRIPTION & CK DIGIT

54.001-2-6.2 046000

Address: 6389 Kahler Hill Rd

Town of: Mansfield Catt-LV Central School:

NYS Tax & Finance School District Code:

831 - Tele Comm Roll Sect. 6

1.68

Parcel Acreage:

Account No.

**Bank Code** 

CNTY 21,300,484 **Estimated State Aid:** 

80,000

100.00

80,000

TOWN 143,891

PROPERTY TAXPAYER'S BILL OF RIGHTS

Verizon New York Inc

PO Box 152206 Irving, TX 75015-2206

The Total Assessed Value of this property is:

The Uniform Percentage of Value used to establish assessments in your municipality was: The assessor estimates the Full Market Value of this property as of July 1, 2015 was:

If you feel your assessment is too high, you have the right to seek a reduction in the future. For further information, please talk to your assessor or go to www.cattco.org/real\_property. Please note that the period for filing complaints

on the above assessment has passed.

For more information, call your assessor at 716/307-3959

Value Tax Purpose Full Value Estimate Value Exemption Exemption Tax Purpose Full Value Estimate

PROPERTY TAXES	<u></u>		% Change From	Taxable Assessed Value or Units	Rates per \$1000	
Taxing Purpose		Total Tax Levy	Prior Year	Tunus Tabbesseu Vuide 62 Cinus	or per Unit	Tax Amount
County Tax - 2017		54,596,538	2.2	80,000.00	12.855235	1,028.42
Town Tax - 2017		609,801	10.4	80,000.00	5.099040	407.92
L.v. Fire Protection	TOTAL	21,500	0.0	80,000.00	.696210	55.70
If 65 or over, and this is your primary residence, you may be						
eligible for a Sr. Citizen exemption. You must apply by 3/1.						

Property description(s): Loc #Unknown 1.0000 Catt/l Valley Land & Building

PENALTY SCHEDULE	Penalty/Interest	<b>Amount</b>	Total Due	TOTAL TAVECDIE
Due By: 01/31/2017	0.00	1,492.04	1,492.04	TOTAL TAXES DUE
02/28/2017	14.92	1,492.04	1,506.96	
03/31/2017	29.84	1.492.04	1,521.88	

\$1,492.04

Apply For Third Party Notification By: 11/01/2017

## CHECK BOX [ ] AND RETURN ENTIRE BILL FOR RECEIPT

Bill No. 000985 2017 TOWN & COUNTY TAXES 046000 54.001-2-6.2 RECEIVER'S STUB Mansfield Town of: Pay By: 01/31/2017 **Bank Code** 0.00 1,492.04 1,492.04 School: Catt-LV Central 02/28/2017 14.92 1,492.04 1,506.96 Property Address: 6389 Kahler Hill Rd TOTAL TAXES DUE 1,492.04 03/31/2017 29.84 1,521.88 \$1,492.04

Verizon New York Inc PO Box 152206 Irving, TX 75015-2206



\* For Fiscal Year 01/01/2017 to 12/31/2017

\* Warrant Date 01/01/2017

Bill No. Sequence No.

000986

989

Page No. 1 of 1 SWIS S/B/L ADDRESS & LEGAL DESCRIPTION & CK DIGIT

## MAKE CHECKS PAYABLE TO:

Betty Jane Horning, Collector Town of Mansfield 7691 Toad Hollow Rd Little Valley, NY 14755 716-938-9360 716-257-9288

## TO PAY IN PERSON

Monday 9:30AM-3:30PM Thursday 5PM-8PM Saturday 9AM-1PM At Mansfield Town Hall 7691 Toad Hollow Rd

Ellicottville Cent School: NYS Tax & Finance School District Code:

Outside Plant

Mansfield

836 - Telecom. eq. Roll Sect. 6

660.000-9906-631.900/188

Parcel Acreage: 0.01 Account No.

**Bank Code** 

046000

Address:

Town of:

CNTY 21,300,484 **Estimated State Aid:** 84.373

TOWN 143,891

PROPERTY TAXPAYER'S BILL OF RIGHTS

Verizon New York Inc

C/O Duff & Phelps PO Box 2749

Addison, TX 75001

The Total Assessed Value of this property is:

For more information, call your assessor at 716/307-3959

The Uniform Percentage of Value used to establish assessments in your municipality was:

100.00 The assessor estimates the Full Market Value of this property as of July 1, 2015 was: 84.373 If you feel your assessment is too high, you have the right to seek a reduction in the future. For further information,

please talk to your assessor or go to www.cattco.org/real\_property. Please note that the period for filing complaints on the above assessment has passed.

Value Tax Purpose Full Value Estimate Value Exemption Exemption Tax Purpose Full Value Estimate

PROPERTY TAXE	<u>S</u>		% Change From	Taxable Assessed Value or Units	Rates per \$1000	
Taxing Purpose		Total Tax Levy	Prior Year		or per Unit	Tax Amount
County Tax - 2017		54,596,538	2.2	84,373.00	12.855235	1,084.63
Town Tax - 2017		609,801	10.4	84,373.00	5.099040	430.22
Fire	TOTAL	55,000	1.0	84,373.00	1.249200	105.40
If 65 or over, and thi	s is your prima	ry residence, you may be				
eligible for a Sr. Citi	zen exemption	You must apply by 3/1.				

Poles, Wire, Cable, Etc Property description(s): Loc #888888 0.3300 Ellicottville

PENALTY SCHEDULE Penalty/Interest Amount **Total Due** TOTAL TAXES DUE Due By: 01/31/2017 0.00 1.620.25 1,620.25 02/28/2017 1,620.25 1,636.45 16.20 03/31/2017 32.41 1,620.25 1,652.66

\$1,620.25

Apply For Third Party Notification By: 11/01/2017

#### CHECK BOX [ ] AND RETURN ENTIRE BILL FOR RECEIPT

Bill No. 000986 2017 TOWN & COUNTY TAXES 660.000-9906-631.900/188 RECEIVER'S STUB 046000 Mansfield Town of: Pay By: 01/31/2017 **Bank Code** 0.00 1,620,25 1.620.25 School: Ellicottville Cent 02/28/2017 16.20 1,620.25 1,636.45 Property Address: TOTAL TAXES DUE Outside Plant 03/31/2017 32.41 1,620.25 1,652.66 \$1,620.25

Verizon New York Inc C/O Duff & Phelps PO Box 2749 Addison, TX 75001



\* For Fiscal Year 01/01/2017 to 12/31/2017

\* Warrant Date 01/01/2017

Bill No. Sequence No.

000987 990

Page No. 1 of 1

## MAKE CHECKS PAYABLE TO:

Betty Jane Horning, Collector Town of Mansfield 7691 Toad Hollow Rd Little Valley, NY 14755 716-938-9360 716-257-9288

#### TO PAY IN PERSON

Monday 9:30AM-3:30PM Thursday 5PM-8PM Saturday 9AM-1PM At Mansfield Town Hall 7691 Toad Hollow Rd

# SWIS S/B/L ADDRESS & LEGAL DESCRIPTION & CK DIGIT

660.000-9910-631.900/188 046000

Address: Outside Plant Town of: Mansfield Catt-LV Central School:

NYS Tax & Finance School District Code:

836 - Telecom. eq. Roll Sect. 6

Parcel Acreage: 0.01 Account No.

**Bank Code** 

CNTY 21,300,484 **Estimated State Aid:** 43,445

100.00

43,445

TOWN 143,891

PROPERTY TAXPAYER'S BILL OF RIGHTS

Verizon New York Inc

PO Box 152206 Irving, TX 75015-2206

The Total Assessed Value of this property is:

The Uniform Percentage of Value used to establish assessments in your municipality was: The assessor estimates the Full Market Value of this property as of July 1, 2015 was:

If you feel your assessment is too high, you have the right to seek a reduction in the future. For further information, please talk to your assessor or go to www.cattco.org/real\_property. Please note that the period for filing complaints

on the above assessment has passed.

For more information, call your assessor at 716/307-3959

Value Tax Purpose Full Value Estimate Value Exemption Exemption Tax Purpose Full Value Estimate

PROPERTY TAXES	<u>S</u>		% Change From	Taxable Assessed Value or Units	Rates per \$1000	
Taxing Purpose		Total Tax Levy	Prior Year		or per Unit	Tax Amount
County Tax - 2017		54,596,538	2.2	43,445.00	12.855235	558.50
Town Tax - 2017		609,801	10.4	43,445.00	5.099040	221.53
Fire	TOTAL	55,000	1.0	43,445.00	1.249200	54.27
If 65 or over, and this is your primary residence, you may be						
eligible for a Sr. Citizen exemption. You must apply by 3/1.						

Property description(s): Loc #888888 0.6700 Catt/l Valley Poles, Wire, Cable, Etc

PENALTY SCHEDULE	Penalty/Interest	<u>Amount</u>	Total Due	TOTAL TAYES DIE
Due By: 01/31/2017	0.00	834.30	834.30	TOTAL TAXES DUE
02/28/2017	8.34	834.30	842.64	
03/31/2017	16.69	834.30	850.99	

\$834.30

Apply For Third Party Notification By: 11/01/2017

CHECK BOX [ ] AND RETURN ENTIRE BILL FOR RECEIPT

Bill No. 000987 2017 TOWN & COUNTY TAXES 660.000-9910-631.900/188 RECEIVER'S STUB 046000 Mansfield Town of: Pay By: 01/31/2017 Bank Code 0.00 834.30 834.30 School: Catt-LV Central 02/28/2017 8.34 834.30 842.64 Property Address: TOTAL TAXES DUE Outside Plant 03/31/2017 834.30 850.99 16.69 \$834.30

Verizon New York Inc PO Box 152206 Irving, TX 75015-2206

